

Churchill Downs Park Stormwater Project Co-Hosts

Harry Sheehan – Washtenaw County

Jen Lawson - Ann Arbor Water Quality Mgr.

Adam Fercho – Ann Arbor Park Planner

Steve Roznowski - Spicer Group (consulting engineer)

Design Update

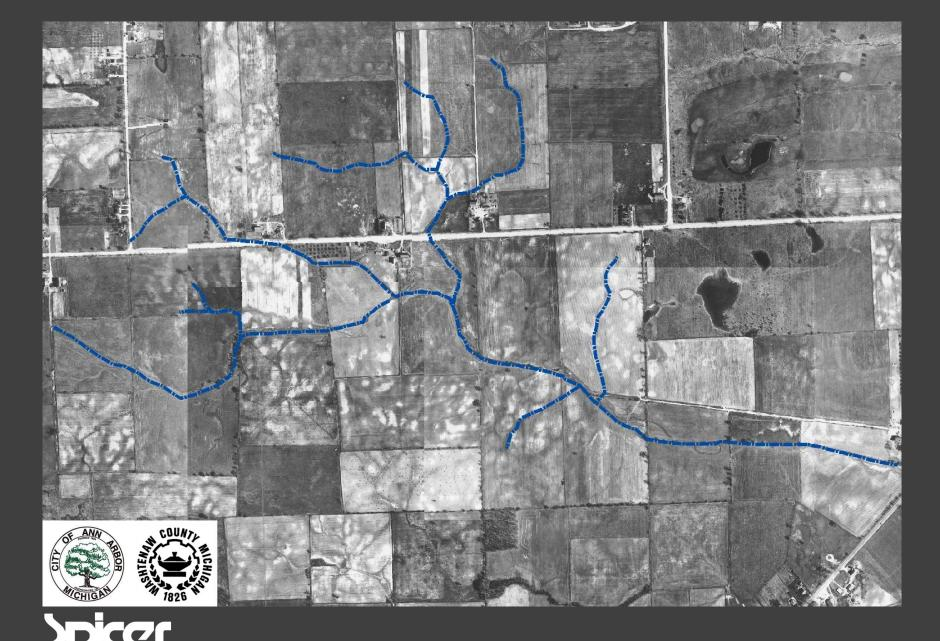
Construction Timetable

Final Hurdles

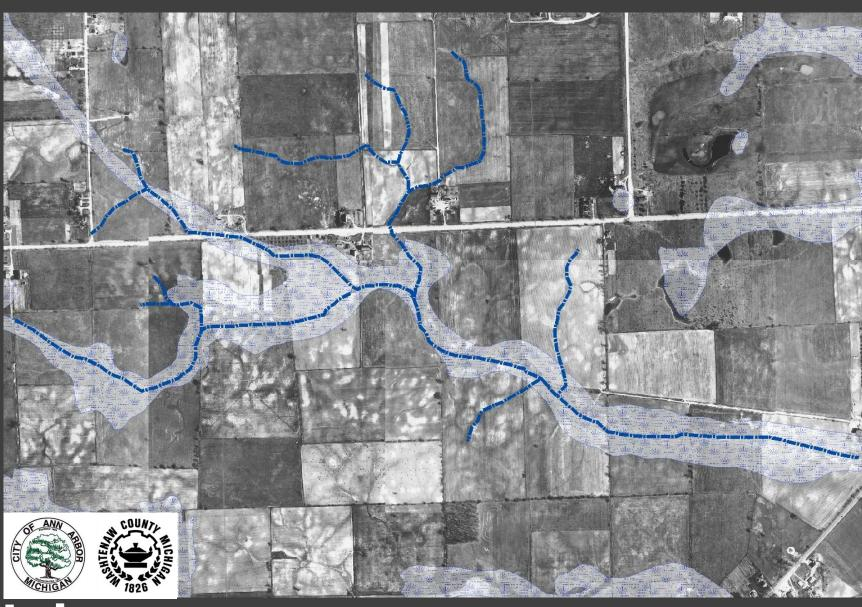
Design Update

Construction Timetable

Final Hurdles



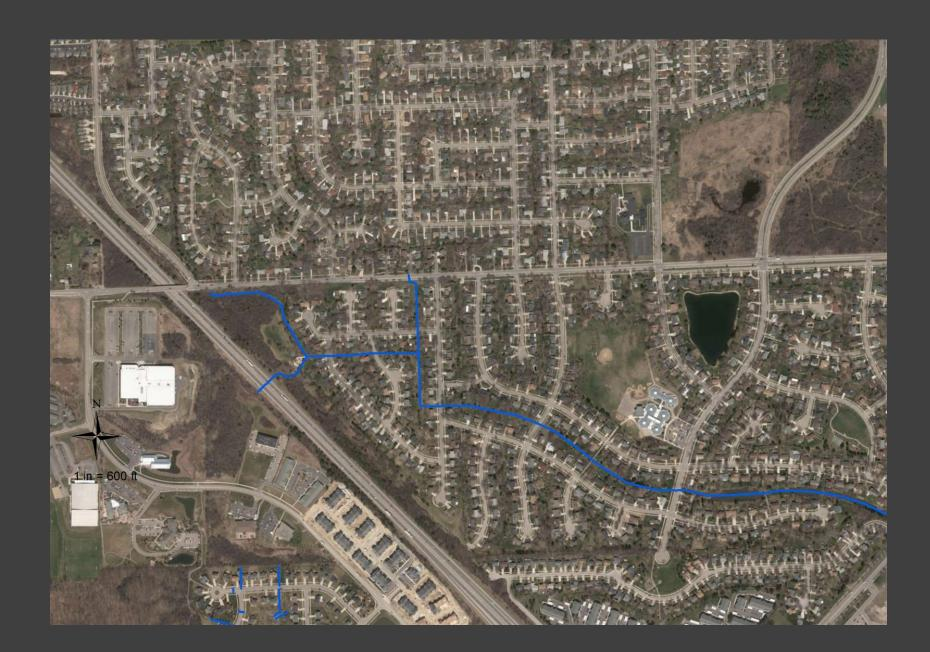
group

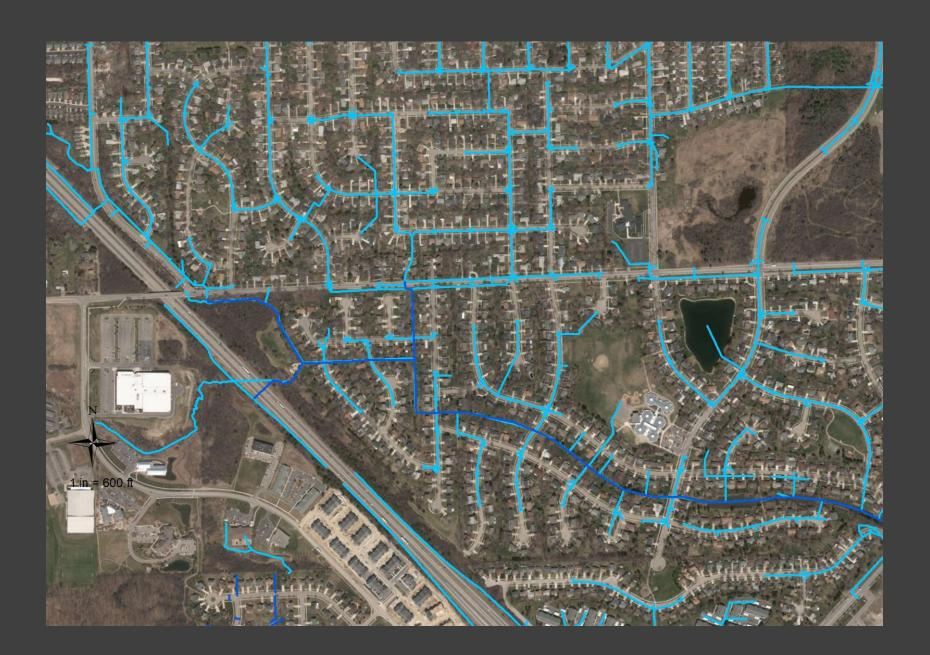


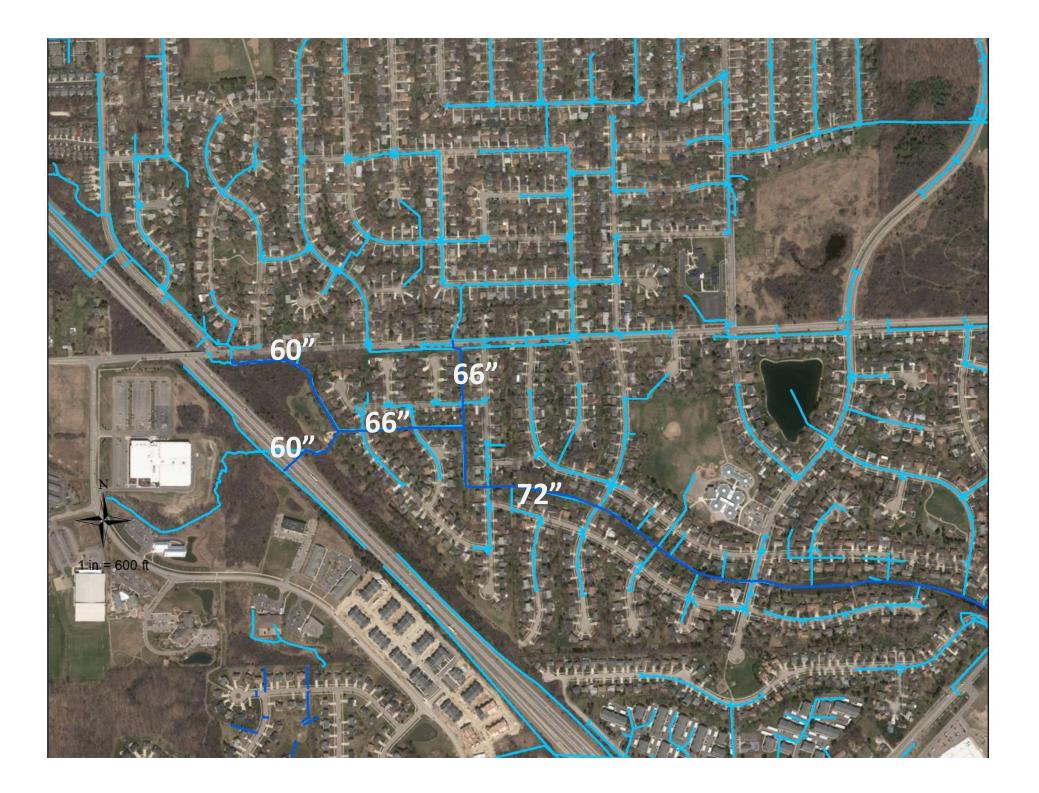
















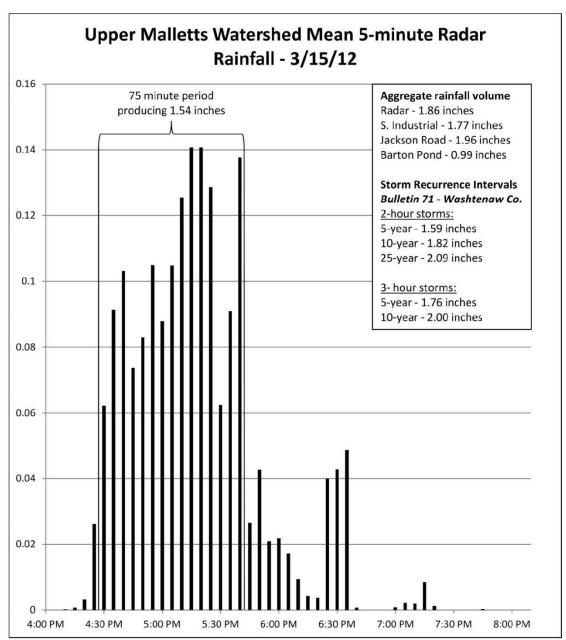
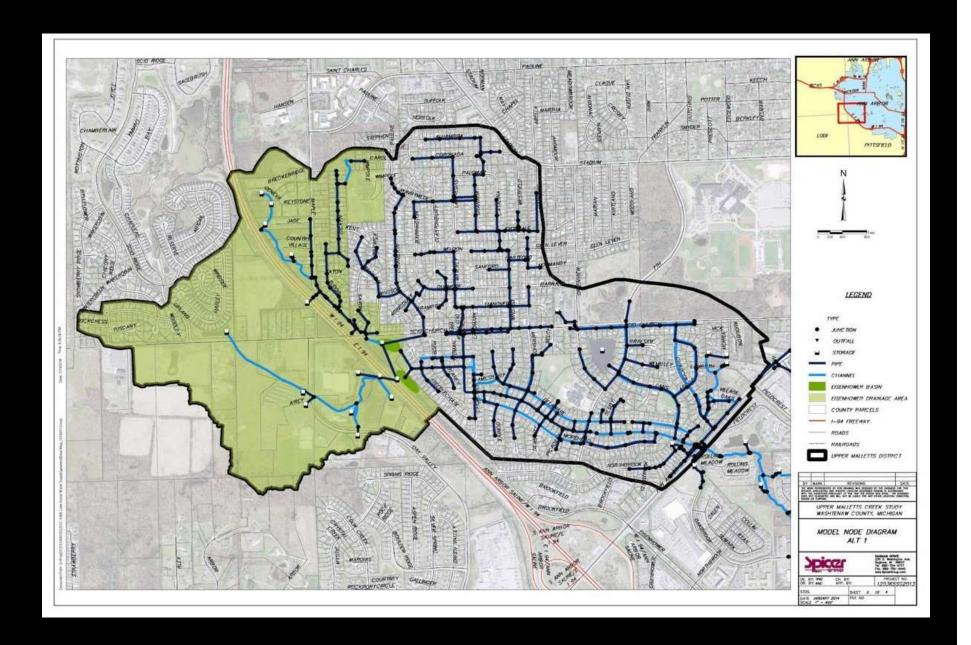
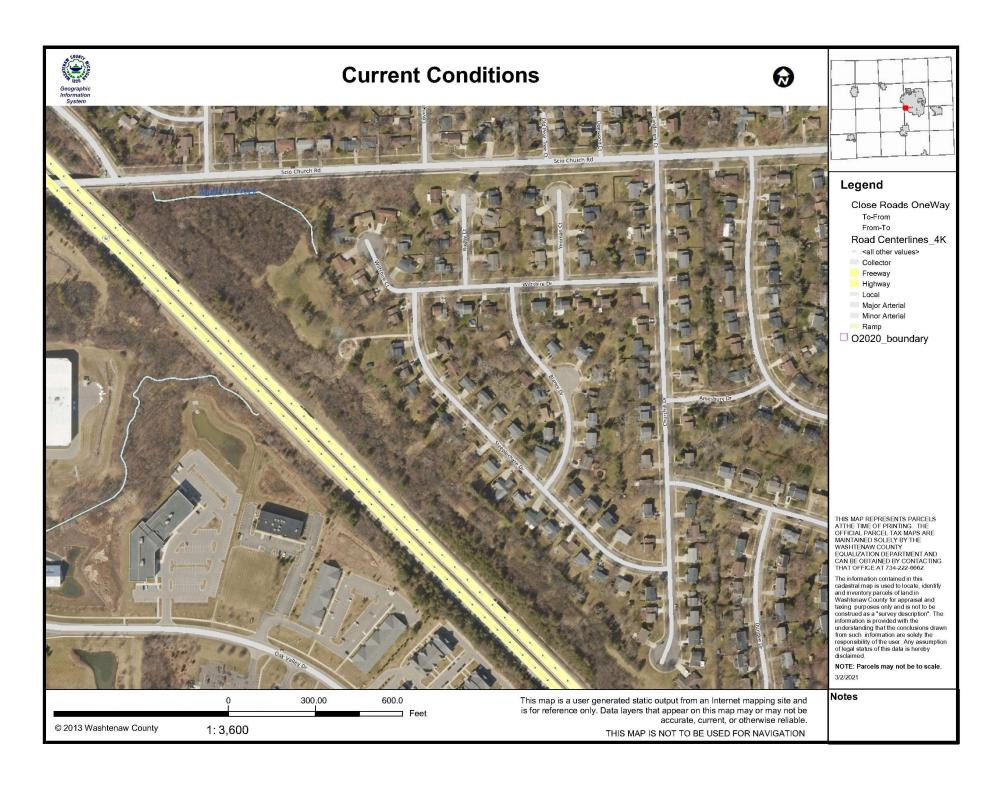


Figure II-5: Rainfall Data





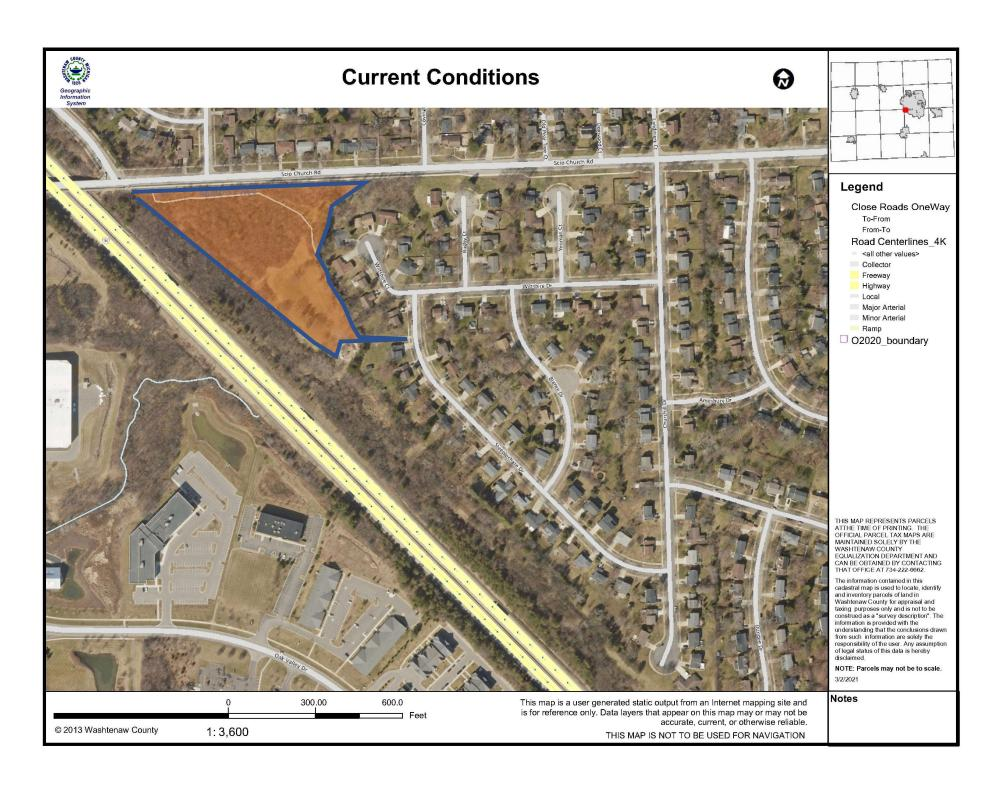




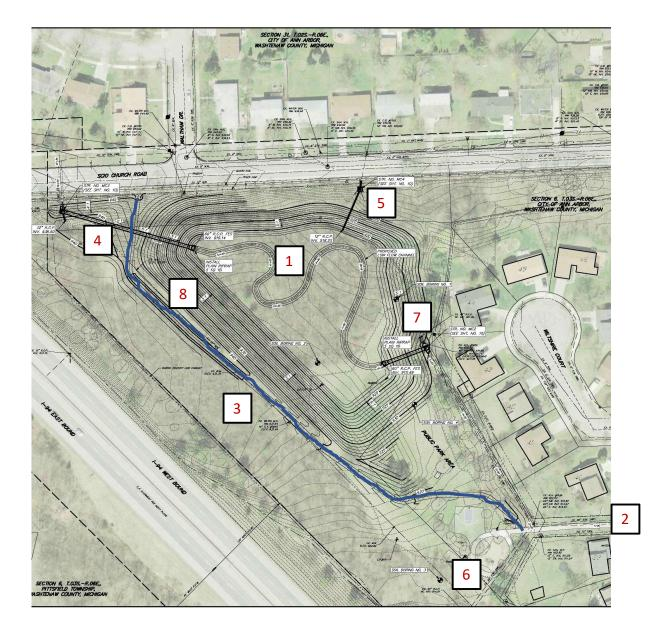
Design Update

Construction Timetable

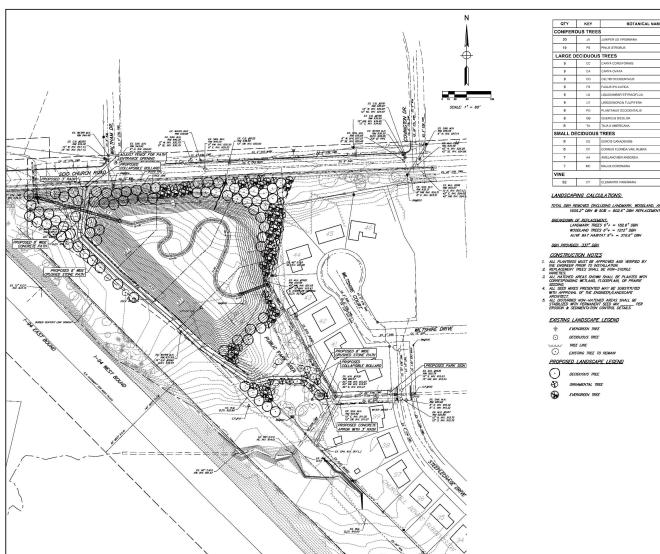
Final Hurdles



- 1. Basin
- 2. Sewer Work
- 3. Pathway
- 4. 60" Pipe
- 5. 12" Pipe
- 6. Playground
- 7. Outlet
- 8. Fence







QTY	KEY	BOTANICAL NAME	COMMON NAME	SIZE	NOTES
CONIFER	OUS TREE	S			
20	JV	JUNIPER US VIRGINIANA E	EASTERN RED CEDAR	97	
19	PS	PINUS STROBUS	EASTERN WHITE PINE	6"	
LARGE D	ECIDUOUS	TREES			
9	cc	CARYA CORDIFORMIS	BITTERNUT HICKORY	2 W B\$B	
9	CA	CARYA OVATA	SHAGBARK HICKORY	2 W B8B	
9	CD	CELTIS OCCIDENTALIS	COMMON HACKBERRY	2 1/2 888	
9	FB	FAGUS SYLVATICA E	EUROPEAN BEECH	2 1/2 858	
9	LB	LIQUIDAMBAR STYRACIFLUA	AMERICAN SWEET GUM	2 W B8B	
9	LT	URIDDENDRON TULIPIFERA 1	TULIP TREE	2 1/2 888	
8	PO	PLANTANUS OCCIDENTALIS	SYCAMORE	2 W 888	
8	08	QUERCUS BICOLOR 8	SWAMP WHITE OAK	2 W 888	
8	TA	TILIA X AMERICANA	AMERICAN LINDEN	2 %' 98B	
SMALL DE	ECIDUOUS	TREES			
8	CE	CERCIS CANADENSIS E	EASTERN REDBUD	130 888	
8	CF	CORNUS FLORIDA VAR. RUBRA	CHEROKEE BRAVE DOGWOOD	1 1/1 B8B	
7	AA	ANELANCHIER ARBOREA	DOWNY SERVICEBERRY	1 % 888	
7	MC	MALUS CORONARIA S	SWEET CRABAPPLE	1 1/2 888	
VINE					
62	CY	CLEMANTIS VIRGINIANA	VIRGIN'S BOWER	QT	

TOTAL DBH REMOVED (INCLUDING LANDMARK, WOODLAND, AND POTENTIAL BAT HABITAT TREES) = 1603.2" DBH 1605.2" DBH & 50% = 802.6" DBH REPLACEMENT

PRELIMINARY

BY MARK REVISIONS DATE
THE WAS REPECTANT OF THE DRAWN WAS CERORED BY THE EVANCE FOR THE
PECTAL PROJUMENT AND STREETING CONTRIBUTION OF STREETING PARTICIPATION AND STREETING CONTRIBUTION AND STREETING CONTRIBUTION OF STREETING THE CONTRIBUTION OF STREETING CONTRIBUTION OF STREETING CONTRIBUTION OF STREETING CONTRIBUTION OF STREETING CONTRIBUTIONS. UPPER MALLETTS CREEK DRAIN CHURCHILL DOWNS NATURAL FLOODPLAIN AREA WASHTENAW COUNTY, MICHIGAN

PARK RESTORATION AND PLANTING PLAN



CH. BY: SKR PROJECT 1245533 SIDS. SHEET 13 OF 19 DR
DATE OCTOBER, 2020 FILE NO.
SCALE 1' - 60' FILE NO.
DR-3353-13 13

Design Update

Construction Timetable

Final Hurdles

Timetable



Design Update

Construction Timetable

Final Hurdles

State of Michigan Department of Environment, Great Lakes, and Energy

Water Resources Division Jackson District Office 301 East Louis Glick Highway Jackson, Michigan 49201-1535 517-416-7001

Site Name: 81-Churchill Downs Park-Ann Arbor

Submission Number: HP1-4RV1-1CE64 Date: February 3, 2021

PUBLIC NOTICE

Washtenaw County Water Resources, Attn: Harry Sheehan, P.O. Box 8645, Ann Arbor, Michigan 48107, has applied to this office for a permit under authority of Part 301, Inland Lakes and Streams, of the Natural Resources and Environmental Protection Act, 1994 PA 451, as amended (NREPA). The applicant proposes to place approximately 1,368 cubic yards of fill within Malletts Creek Drain to abandon 693 linear feet of channel. Construct a new 647 linear foot long, 4 foot wide stream channel in upland. Construct a floodplain area around the new channel to provide 10.2 acre-feet of flood storage. Enclose 206 linear feet of stream within a 60-inch diameter storm sewer at the upstream end of the project area. Enclose 64 linear feet of stream within a 60-inch diameter storm sewer at the downstream end of the project area. Place 4 cubic yards of riprap within the stream at each enclosure to stabilize the outlets. The proposed project is intended to manage storm water and reduce the probability of flooding within the Upper Malletts Creek watershed. The project is located in T03S, R06E, Section 06, City of Ann Arbor, Washtenaw County, Michigan. Plans submitted with the application may be reviewed by following the instructions below.

THIS NOTICE IS NOT A PERMIT

The proposed project may also be regulated by one or more additional parts of the NREPA that are administered by the Michigan Department of Environment, Great Lakes, and Energy (EGLE), Water Resources Division (WRD). The requirements of all applicable parts are considered in determining if a permit can be issued. When a permit application is received requesting authorization to work in or over the inland waters of the State of Michigan, pursuant to Part 301 of the NREPA, the NREPA provides that EGLE submit copies for review to the department of public health; the city, village, or township and county where the project is to be located; the local soil conservation district; and any local watershed council organized under Part 311, Local River Management, of the NREPA. Additional notification is provided to certain persons as required by statute or determined by EGLE.

Those persons wanting to make comments on the proposed project shall furnish this office with their written comments no later than 20 days from the date of this notice. Written comments will be made part of the record and should reference the above application number. Objections must be factual, specific, and fully describe the reasons upon which any objection is founded. Unless a written request is filed with EGLE within the 20-day public comment period, EGLE may make a decision on the application without a public hearing. The determination as to whether a permit will be issued or a public hearing held will be based on an evaluation of all relevant

- Timeframe
- Conditions

PROJECT OVERVIEW *

 Scio Church Rd., west of S. Maple Rd. to west of S. Seventh St.







QUESTIONS & DISCUSSION

Also: please put your email in the chat or email me to get on the contact list sheehanh@washtenaw.org