

CITY OF ANN ARBOR **ENGINEERING**

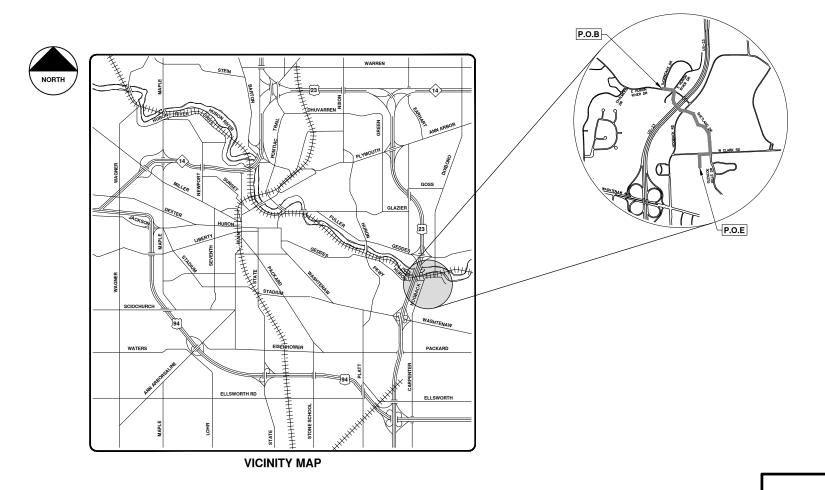
FOR PROTECTION OF UNDERGROUND UTILITIES AND IN CONFORMANCE WITH PUBLIC ACT 174 OF 2013, THE CONTRACTOR SHALL CALL 811 OR 1-800-482-7171 A MINIMUM OF THREE FULL WORKING DAYS, EXCLUDING SATURDAYS, SUNDAYS, AND HOLIDAYS, PRIOR TO BEGINNING EACH EXCAVATION IN AREAS WHERE PUBLIC UTILITIES HAVE NOT BEEN PREVIOUSLY LOCATED. MEMBERS WILL THUS BE ROUTINELY NOTIFIED. THIS DOES NOT RELIEVE THE CONTRACTOR OF THE RESPONSIBILITY OF NOTIFYING UTILITY OWNERS WHO MAY NOT BE A PART OF THE "MISS DIG" ALERT SYSTEM.

THE UNDERGROUND LOCATIONS SHOWN FOR NATURAL GAS, TELEPHONE, ELECTRICAL POWER, CABLE TV AND FIBER OPTIC LINES ARE APPROXIMATE. THE CITY OF ANN ARBOR ASSUMES NO RESPONSIBILITY FOR THEIR ACCURATE REPRESENTATION IN THIS DRAWING. MISS DIG MUST BE CONTACTED PRIOR TO CONSTRUCTION TO LOCATE THESE UTILITIES.

1994 EDITION OF THE CITY OF ANN ARBOR PUBLIC SERVICES DEPARTMENT STANDARD SPECIFICATIONS, IT'S DETAILS, WHICH ARE INCLUDED BY REFERENCE, AND THIS PROJECT'S CONTRACT DOCUMENTS. THE OMISSION OF ANY CURRENT STANDARD DETAIL DOES NOT RELIEVE THE CONTRACTOR

SWIFT RUN SEWER LINING PROJECT

ITB 4651, FILE No. 2020041



PREPARED UNDER THE SUPERVISION OF

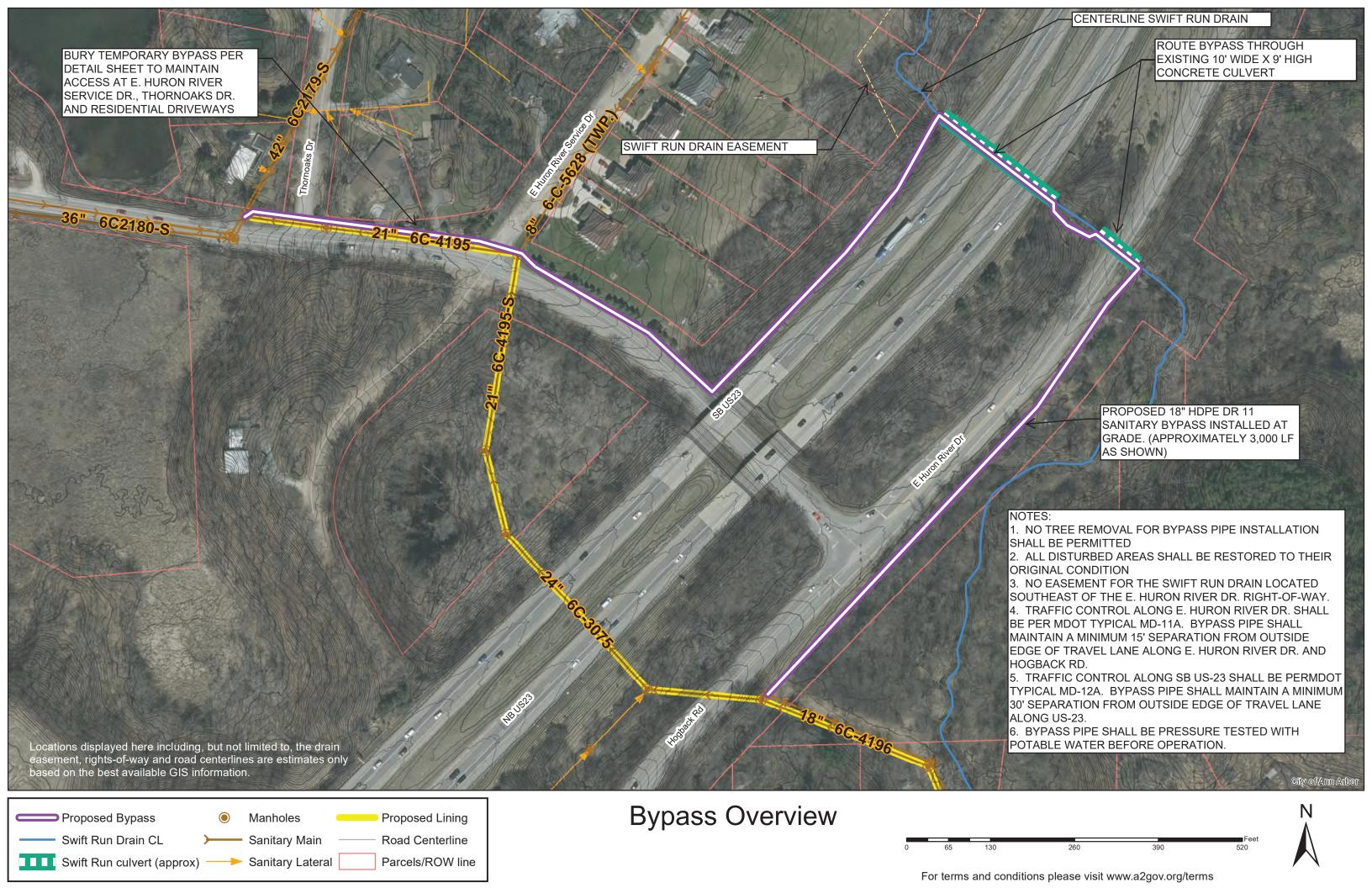
IGOR V. KOTLYAR, P.E. - MI LICENSE No. 4328' PROJECT MANAGER

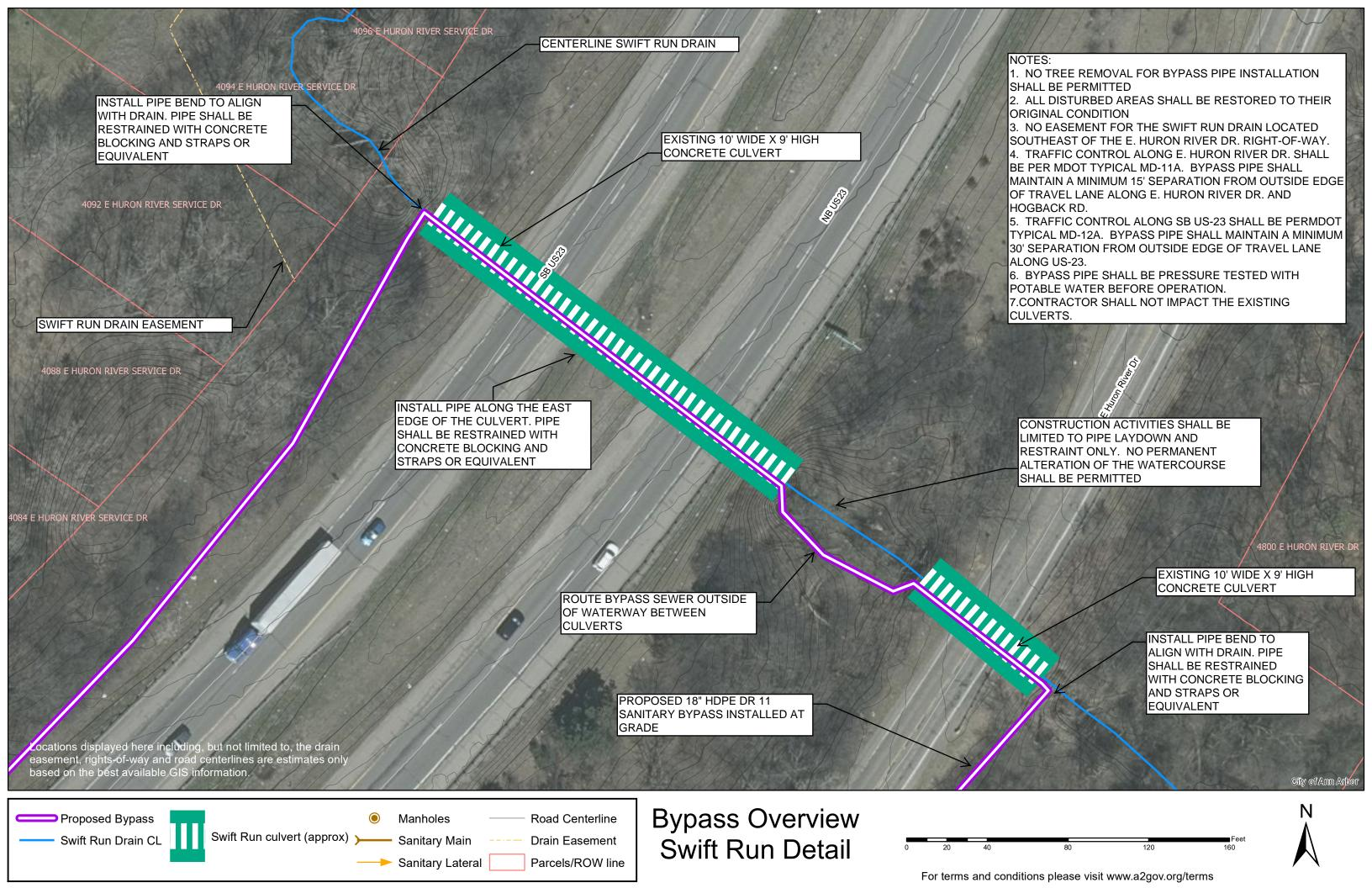
12/07/2020

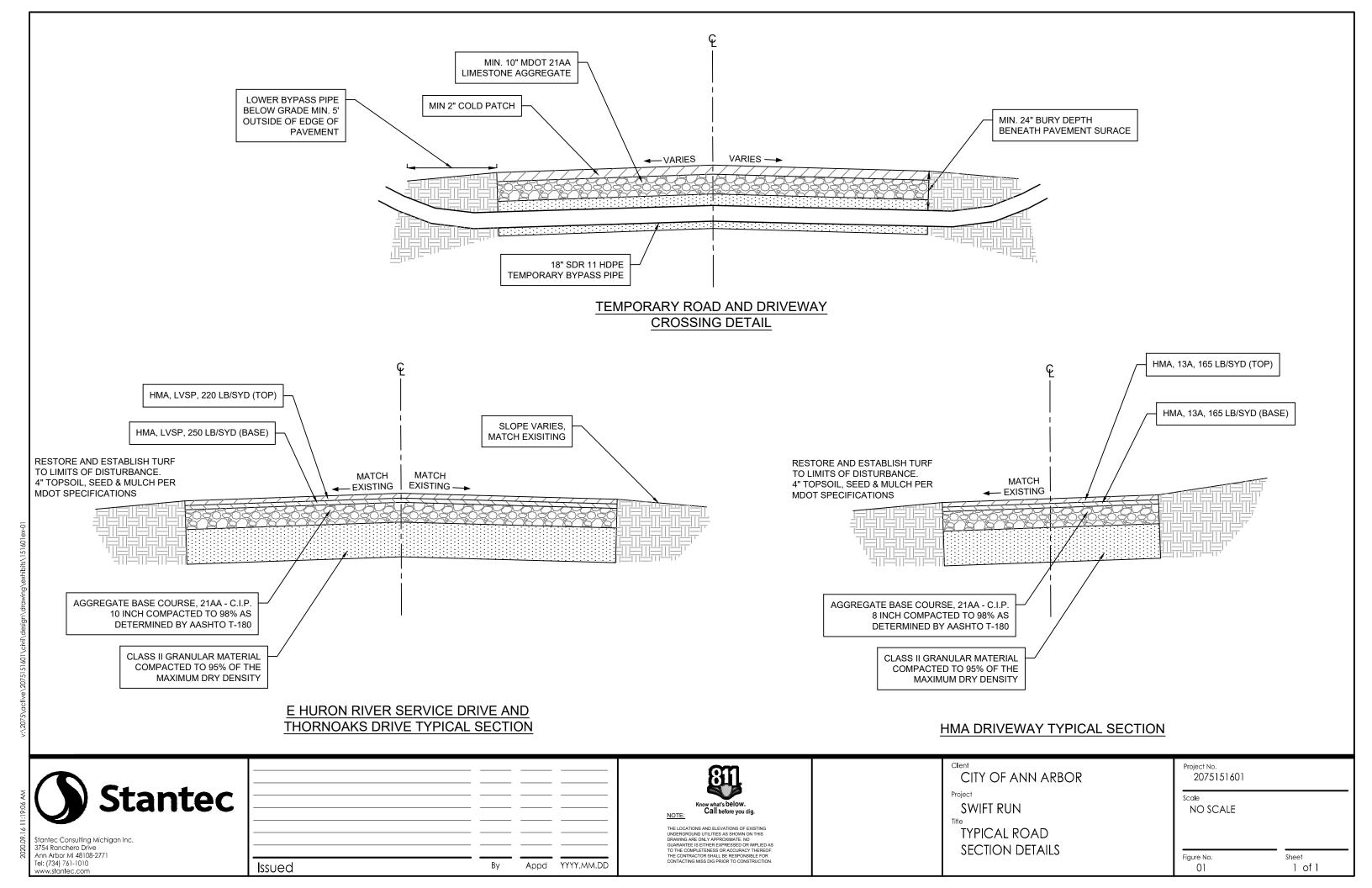


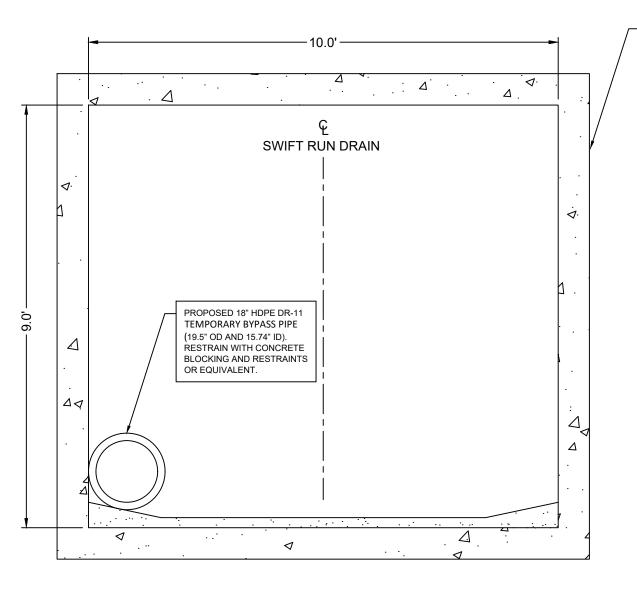








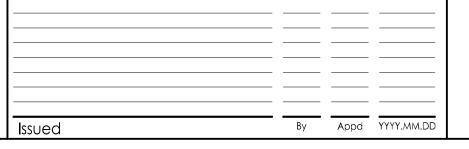




BOX CULVERT W/ BYPASS DETAIL

Stantec

Stantec Consulting Michigan Inc. 3754 Ranchero Drive Ann Arbor MI 48108-2771 Tel: (734) 761-1010 www.stantec.com



Know what's below.
Call before you dig.

THE LOCATIONS AND ELEVATIONS OF EXISTING UNDERGROUND UTILITIES AS SHOWN ON THIS DRAWING ARE ONLY APPROXIMATE. NO GUARANTEE IS EITHER EXPRESSED OR IMPLIED AS TO THE COMPLETENESS OR ACCURACY THEREOF. THE CONTRACTOR SHALL BE RESPONSIBLE FOR CONTACTING MISS DIG PRIOR TO CONSTRUCTION.

Client
CITY OF ANN ARBOR
Project
SWIFT RUN
Title
CONSTRUCTION DETAILS

EXISTING 10' WIDE X 9' CONCRETE BOX CULVERT BENEATH E. HURON RIVER DRIVE AND US-23.

Project No. 2075151601

Scale 1/2" = 1' - 0"

Figure No. Sheet

1 of 1

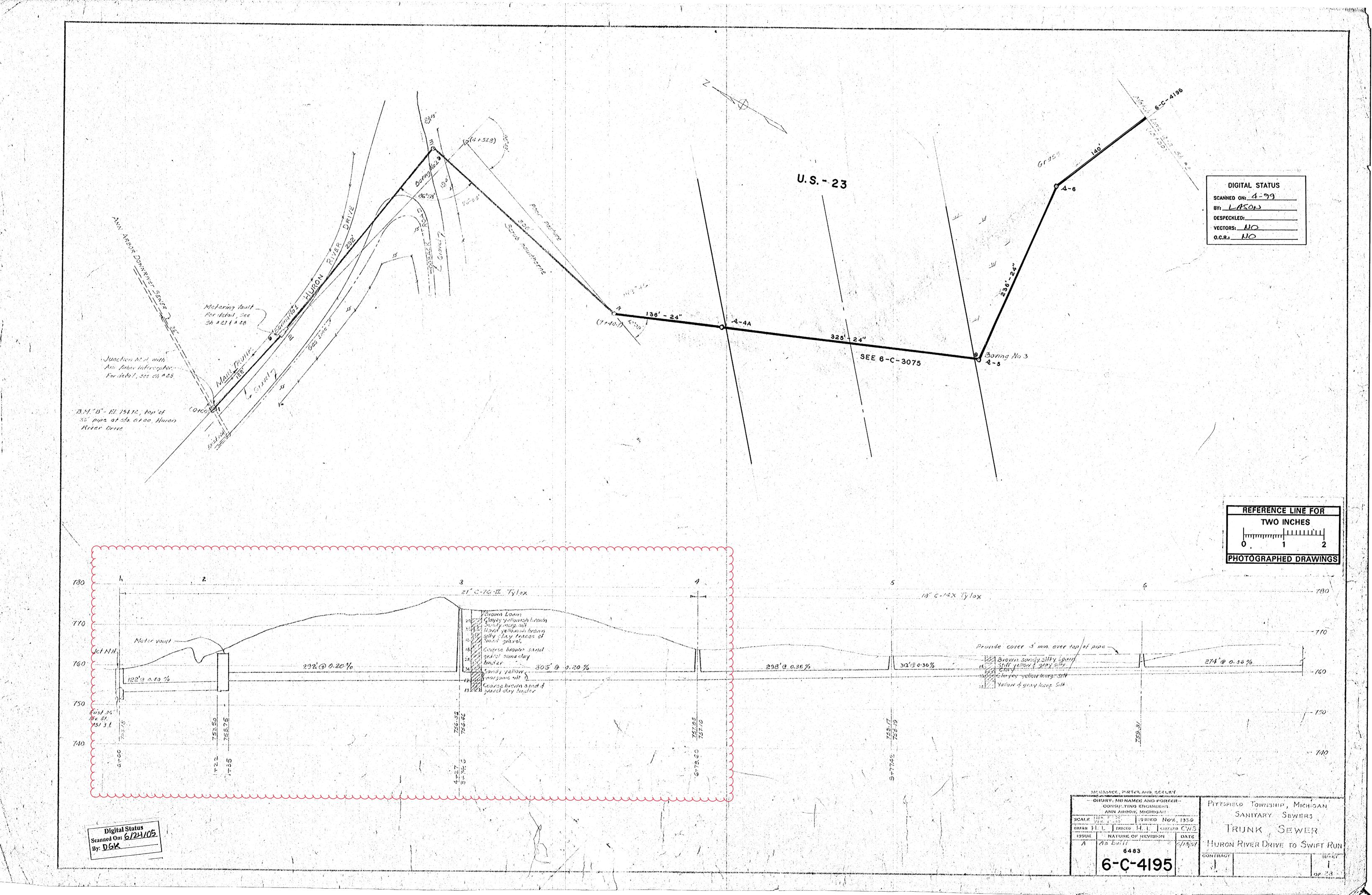


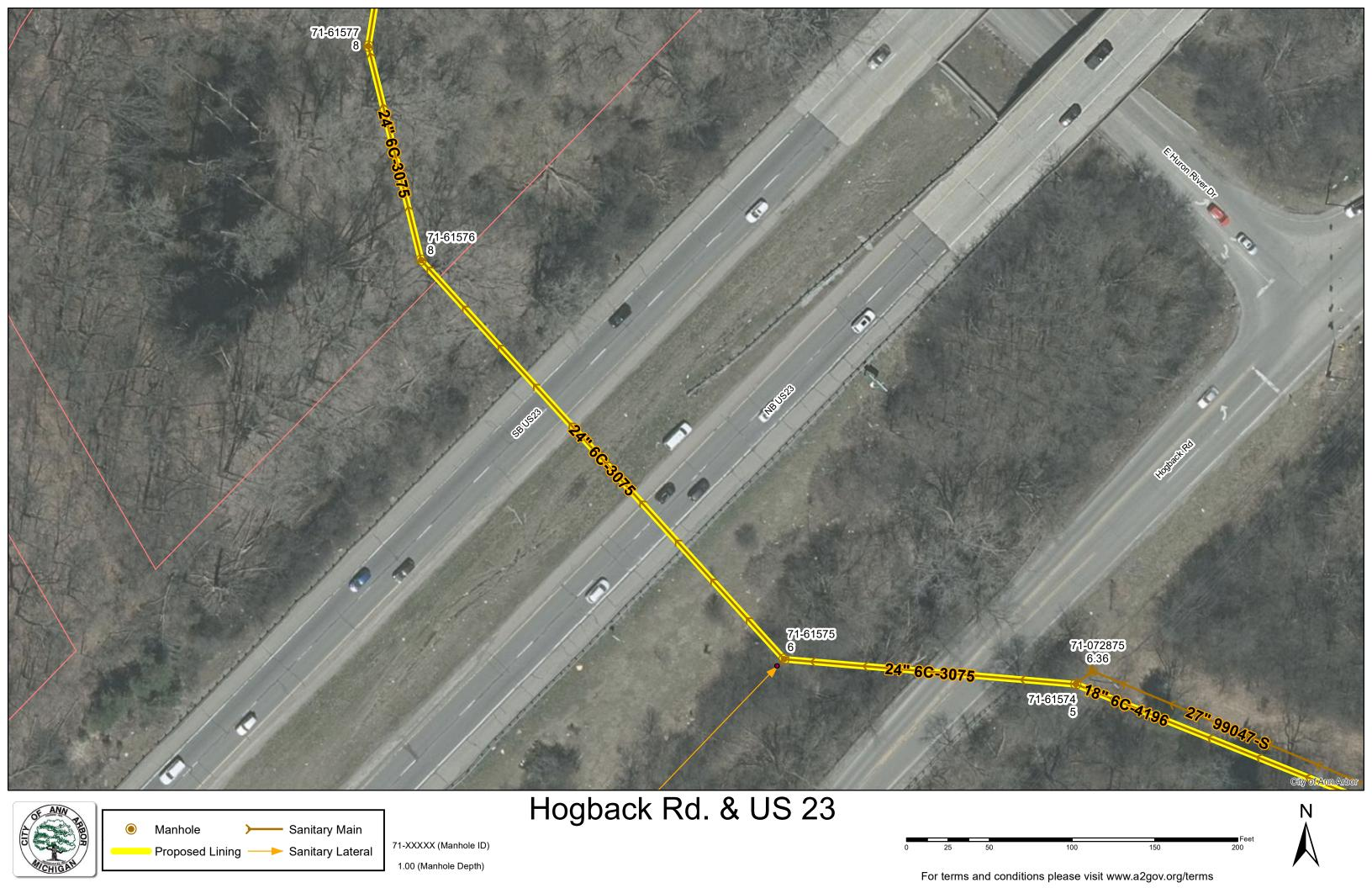


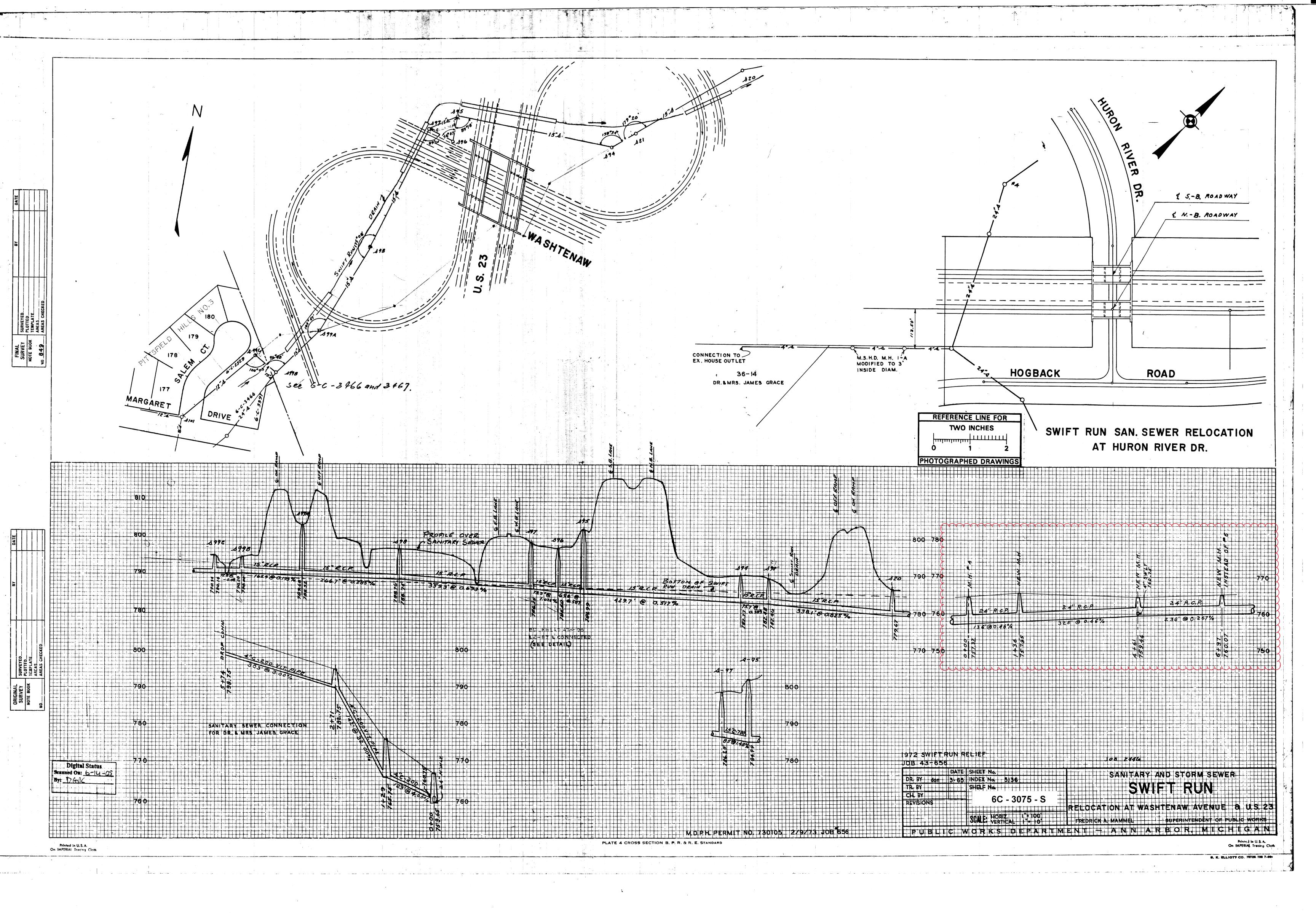


1.00 (Manhole Depth)











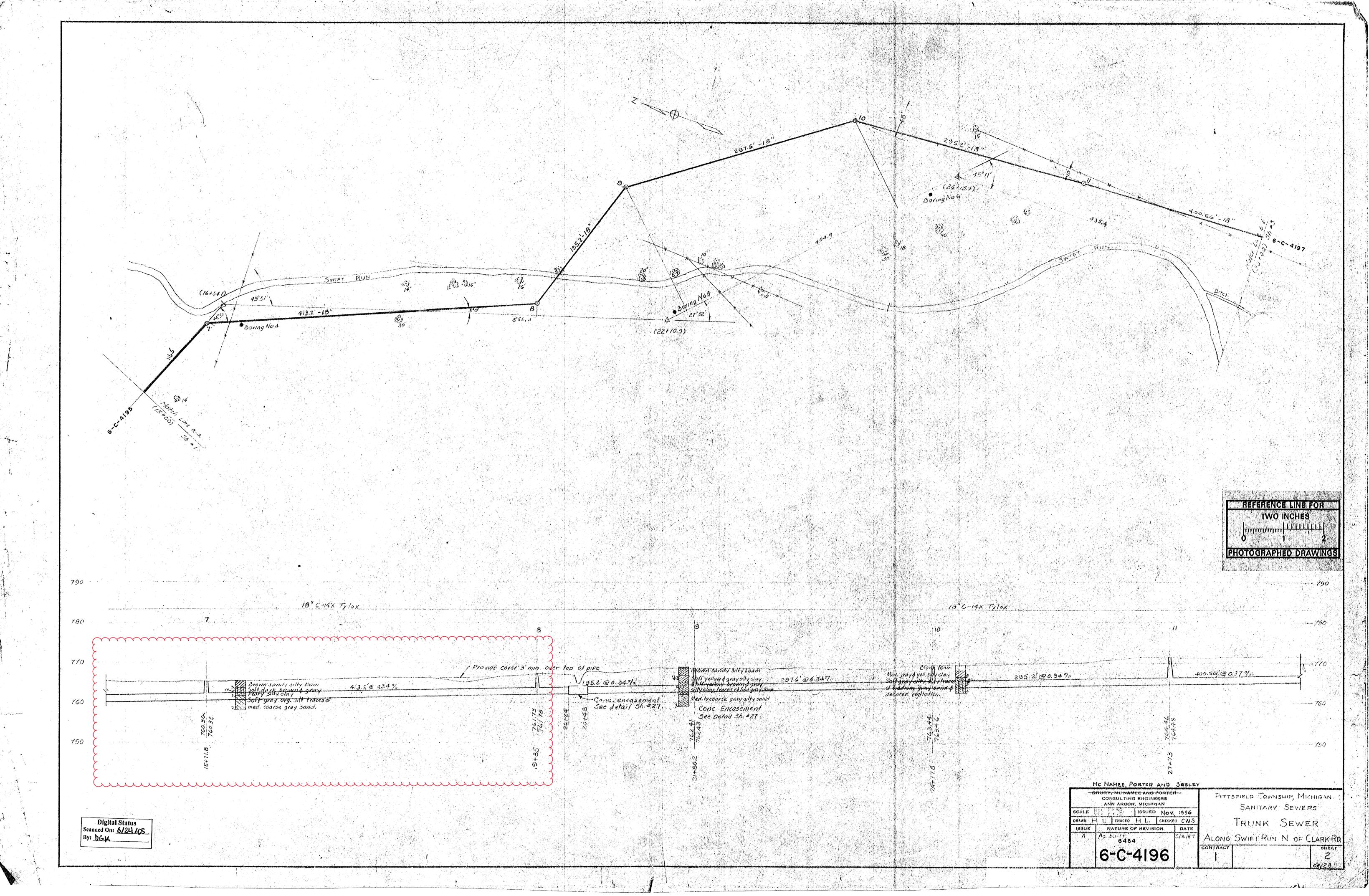


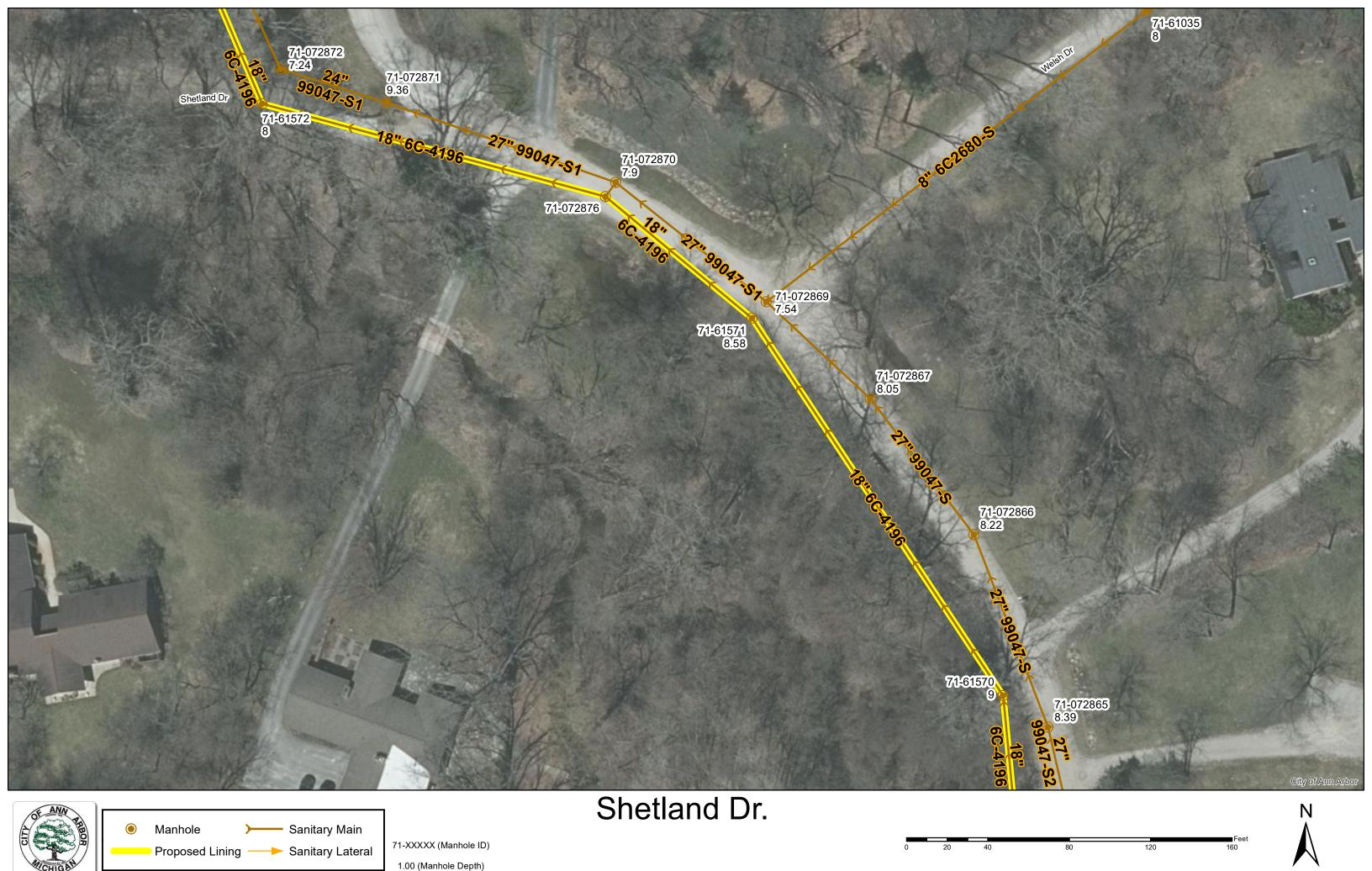


71-XXXXX (Manhole ID)

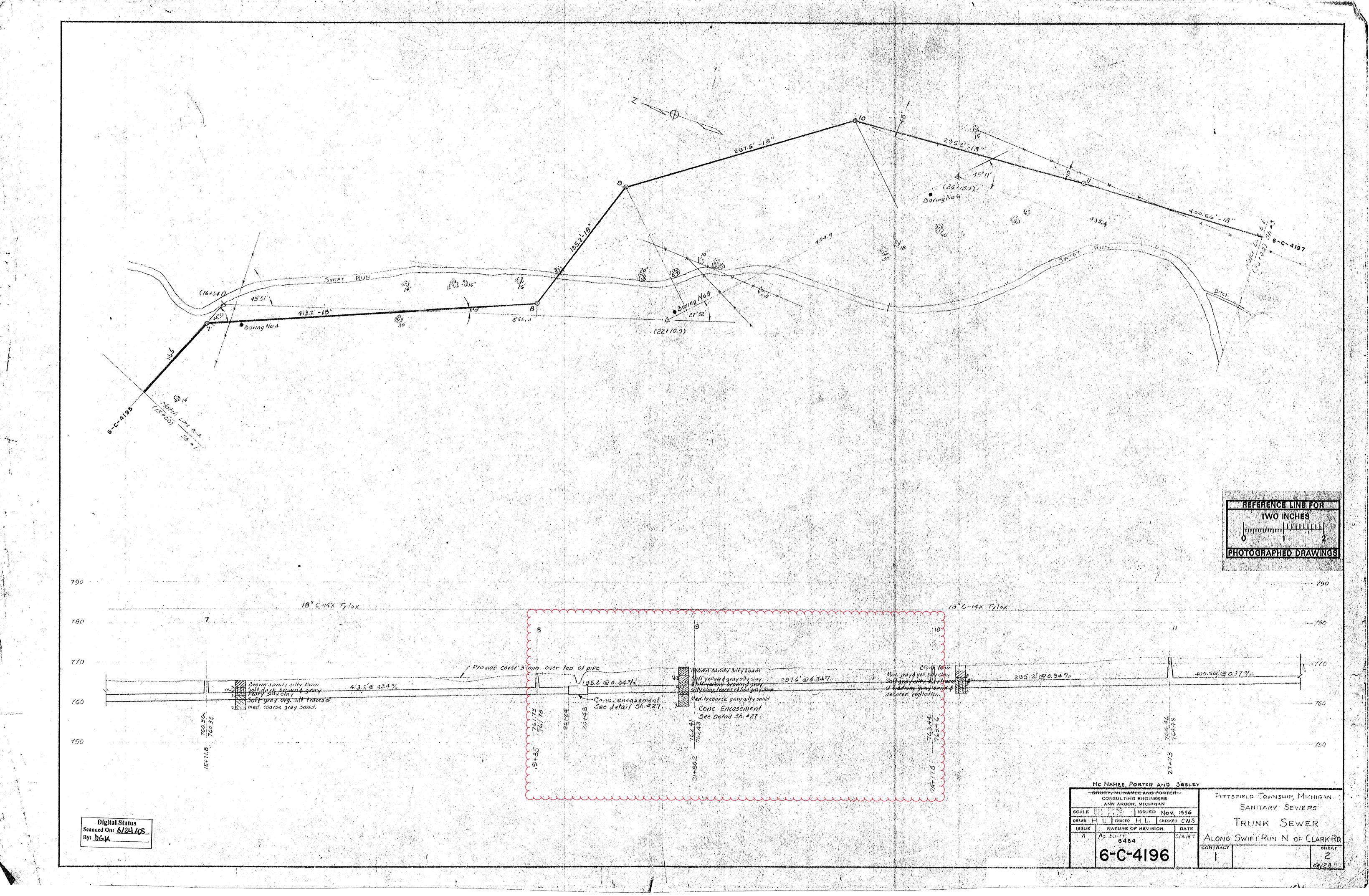
1.00 (Manhole Depth)



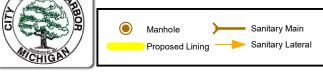




For terms and conditions please visit www.a2gov.org/terms

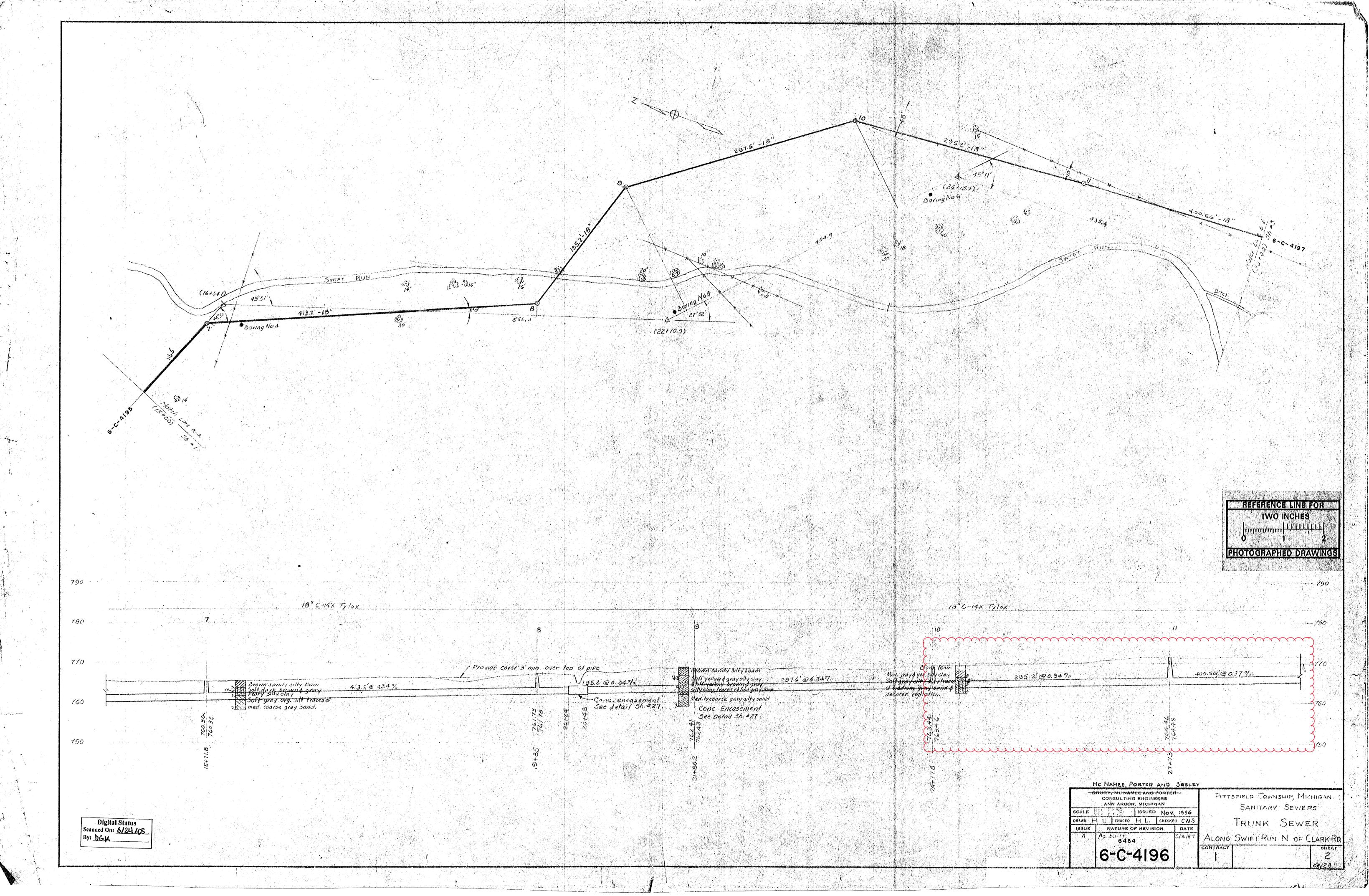






71-XXXXX (Manhole ID)

1.00 (Manhole Depth)









Glencole Hills Dr.

