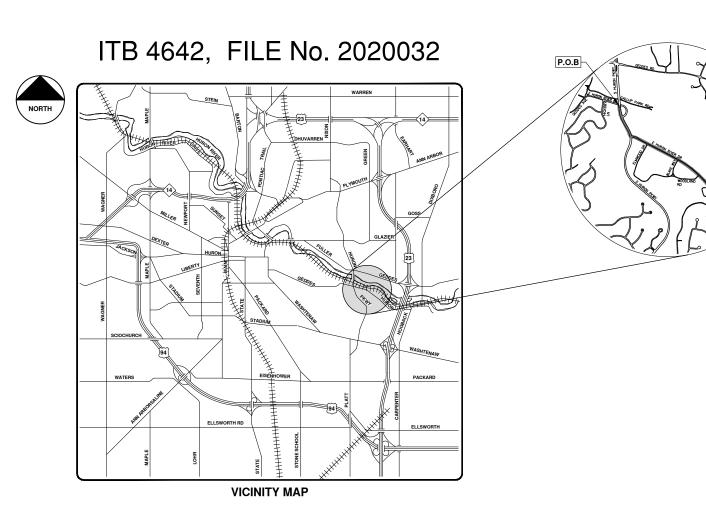


CITY OF ANN ARBOR ENGINEERING

SOUTHSIDE INTERCEPTOR SEWER **LINING PROJECT - PHASE VI**



NOTES:


FOR PROTECTION OF UNDERGROUND LITUTIES AND IN CONFORMANCE WIT FOR PROTECTION OF UNDERGROUND UTILITIES AND IN CONFORMANCE WITH PUBLIC ACT 174 OF 2013, THE CONTRACTOR SHALL CALL 811 OR 1-800-482-7171 A MINIMUM OF THREE FULL WORKING DAYS, EXCLUDING SATURDAYS, SUNDAYS, AND HOLIDAYS, PRIOR TO BEGINNING EACH EXCAVATION IN AREAS WHERE PUBLIC UTILITIES HAVE NOT BEEN PREVIOUSLY LOCATED. MEMBERS WILL THUS BE ROUTINELY NOTIFIED. THIS DOES NOT RELIEVE THE CONTRACTOR OF THE RESPONSIBILITY OF NOTIFYING UTILITY OWNERS WHO MAY NOT BE A PART OF THE "MISS DIG ALERT SYSTEM

THE UNDERGROUND LOCATIONS SHOWN FOR NATURAL GAS, TELEPHONE, ELECTRICAL POWER, CABLE TV AND FIBER OPTIC LINES ARE APPROXIMATE. THE CITY OF ANN ARBOR ASSUMES NO RESPONSIBILITY FOR THEIR ACCURATE REPRESENTATION IN THIS DRAWING. MISS DIG MUST BE CONTACTED PRIOR TO CONSTRUCTION TO LOCATE THESE UTILITIES.

CONSTRUCTION COVERED BY THESE PLANS SHALL CONFORM TO 1994 EDITION OF THE CITY OF ANN ARBOR PUBLIC SERVICES DEPARTMENT STANDARD SPECIFICATIONS, IT'S DETAILS, WHICH ARE INCLUDED BY REFERENCE, AND THIS PROJECT'S CONTRACT DOCUMENTS. THE OMISSION OF ANY CURRENT STANDARD DETAIL DOES NOT RELIEVE THE CONTRACTOR FROM THIS REQUIREMENT





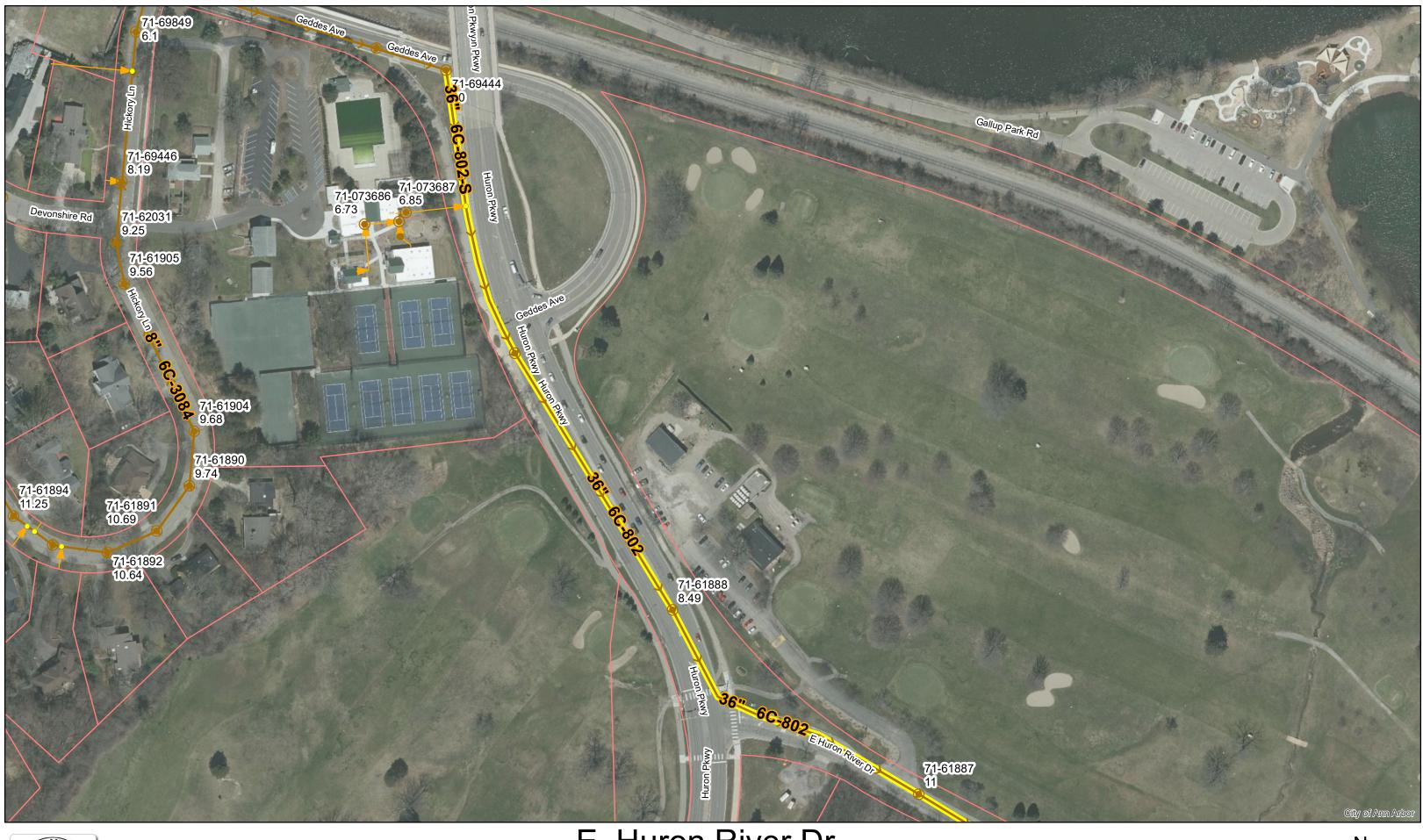


20

PREPARED UNDER THE SUPERVISION OF



DATE







71-XXXXX (Manhole ID) 1.00 (Manhole Depth)

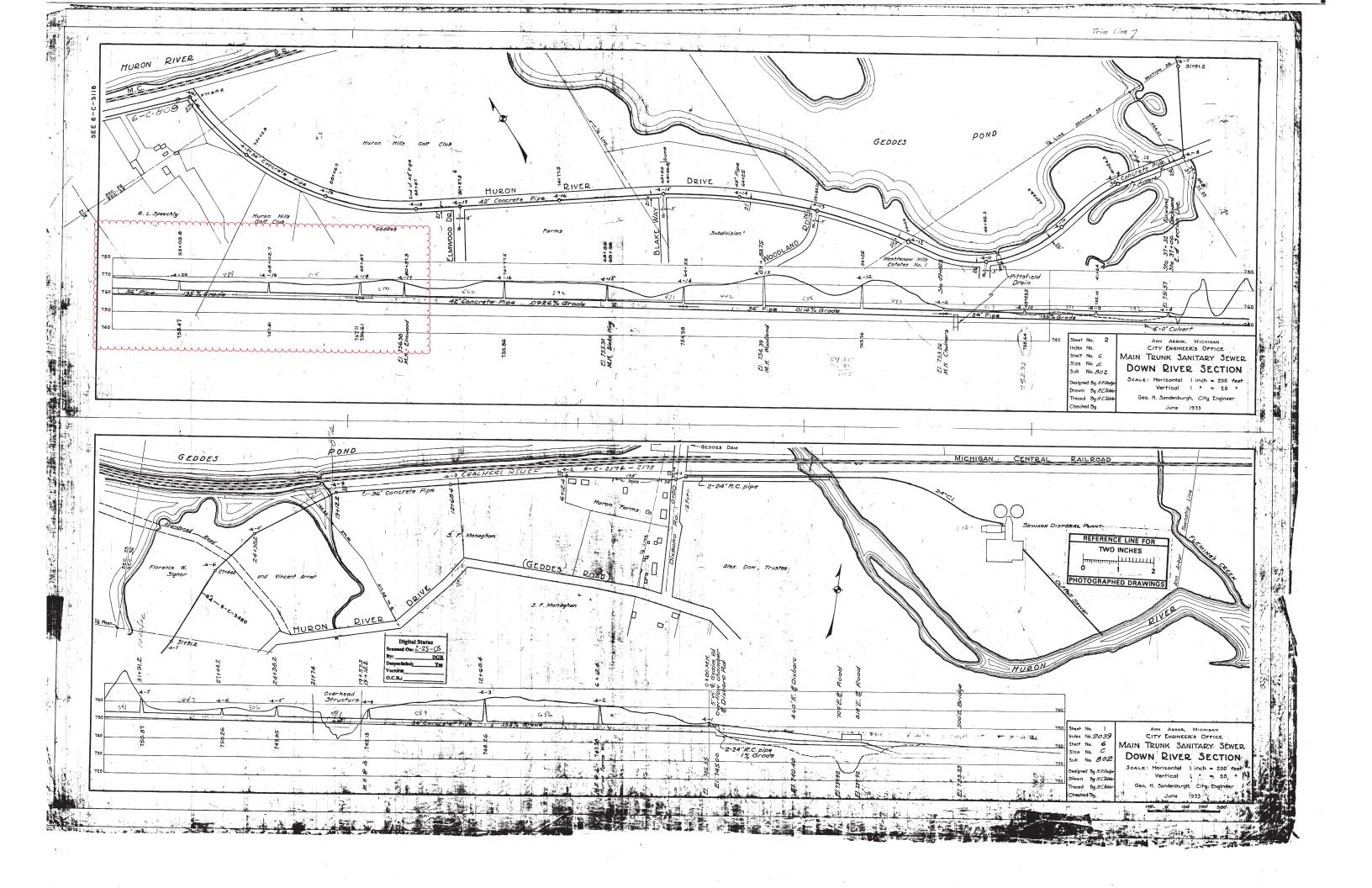
E. Huron River Dr.

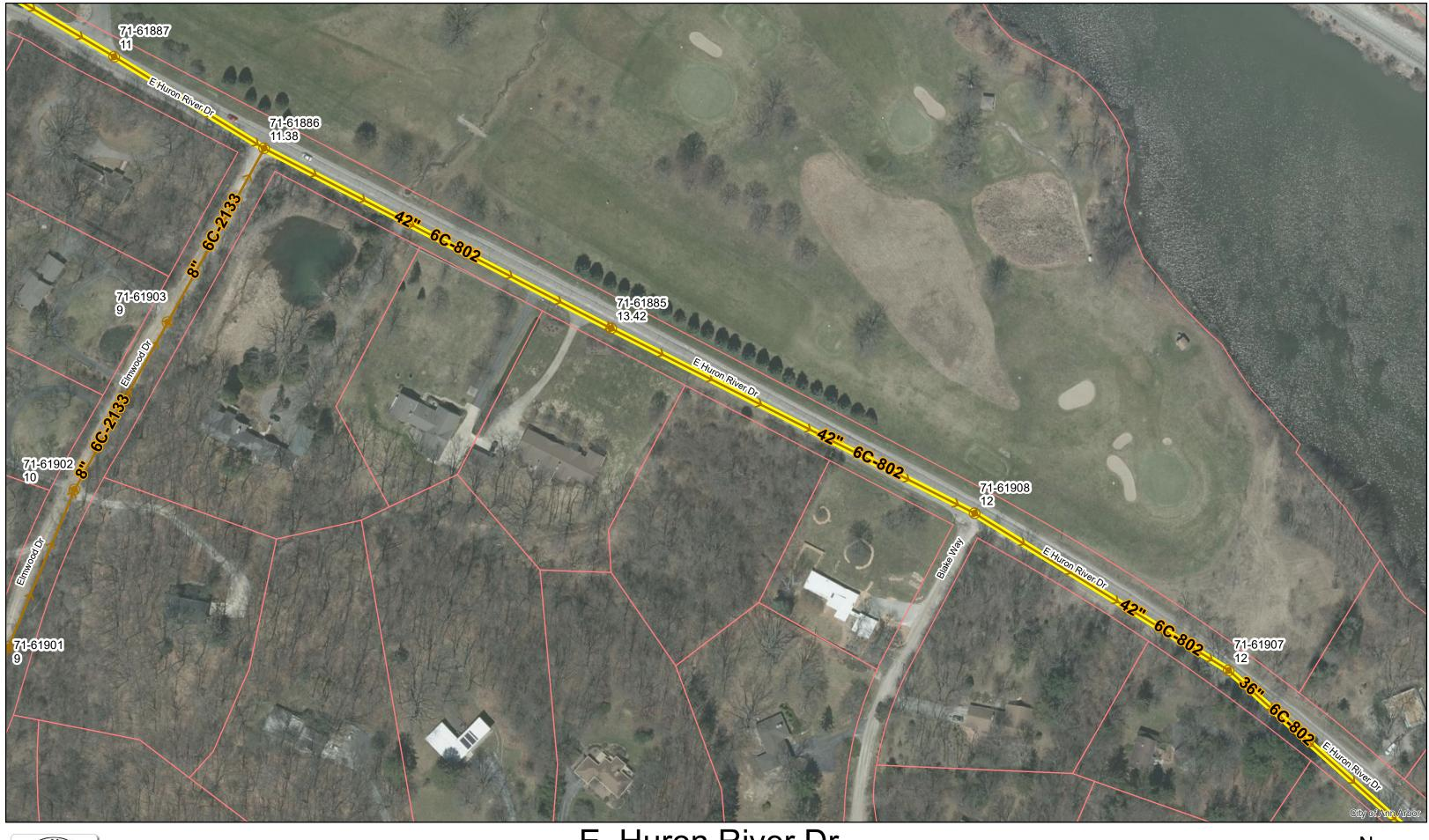




420

For terms and conditions please visit www.a2gov.org/terms









71-XXXXX (Manhole ID) 1.00 (Manhole Depth)

E. Huron River Dr.

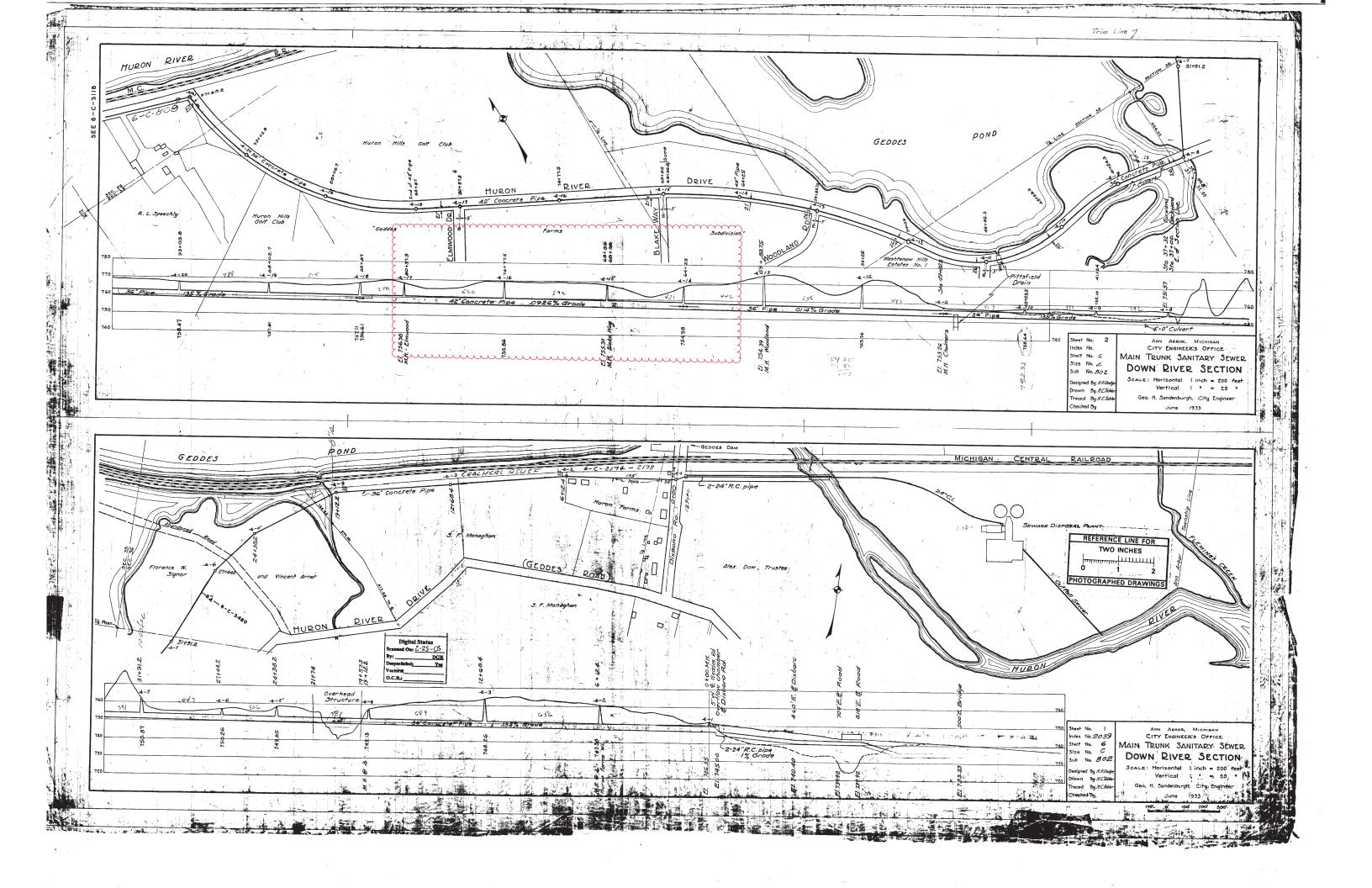


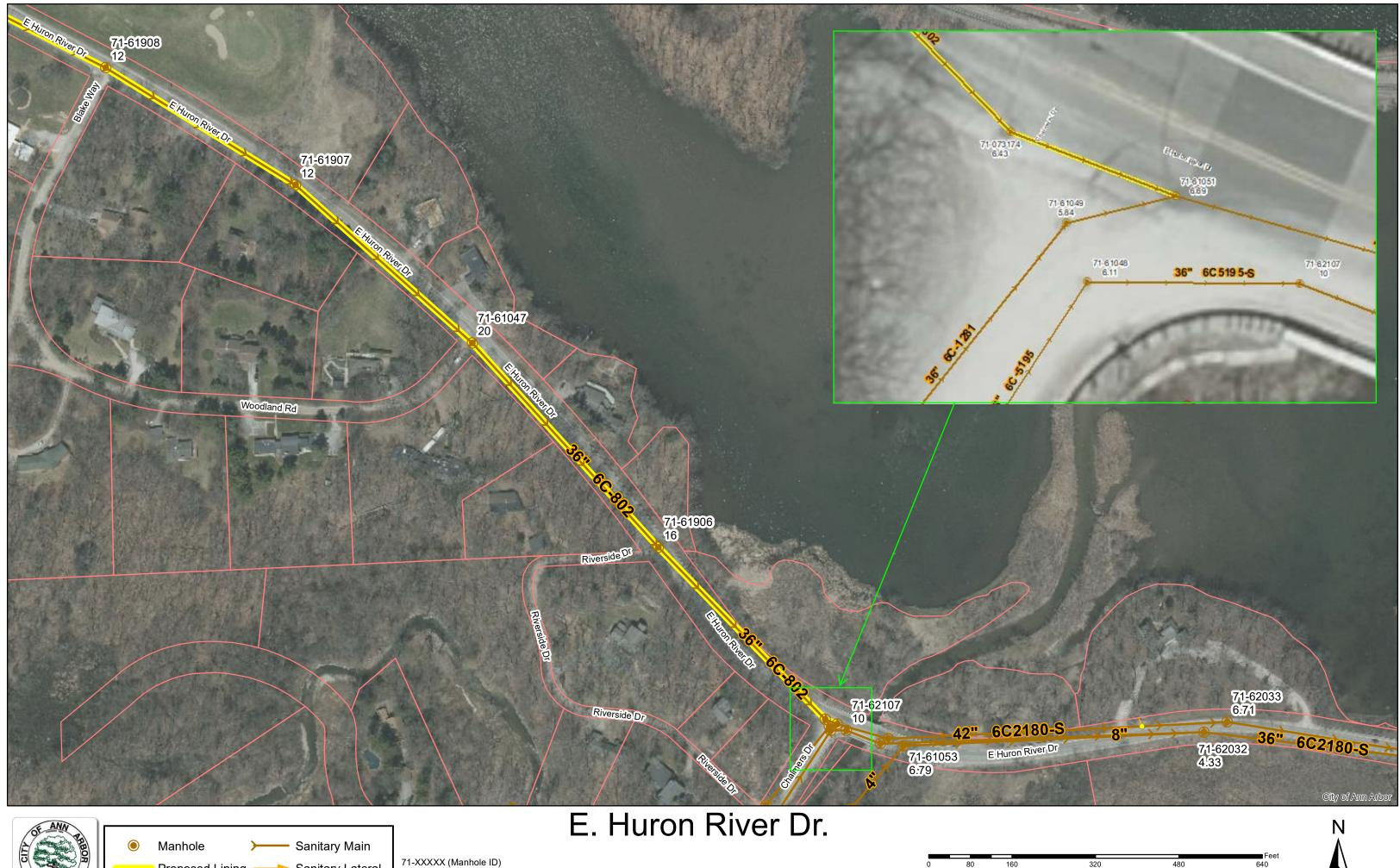


250

375

For terms and conditions please visit www.a2gov.org/terms










71-XXXXX (Manhole ID) 1.00 (Manhole Depth)



For terms and conditions please visit www.a2gov.org/terms

