

SHEET

NUMBER

5 - 6

SHEET TITLE

LOCATION MAP

CITY OF ANN ARBOR **ENGINEERING**

FOR PROTECTION OF UNDERGROUND UTILITIES AND IN CONFORMANCE WITH PUBLIC ACT 174 OF 2013, THE CONTRACTOR SHALL CALL 811 OR 1-800-482-7171 A MINIMUM OF THREE FULL WORKING DAYS, EXCLUDING SATURDAYS, SUNDAYS, AND HOLIDAYS, PRIOR TO BEGINNING EACH EXCAVATION IN AREAS WHERE PUBLIC UTILITIES HAVE NOT BEEN PREVIOUSLY LOCATED. MEMBERS WILL THUS BE ROUTINELY NOTIFIED. THIS DOES NOT RELIEVE THE CONTRACTOR OF THE RESPONSIBILITY OF NOTIFYING UTILITY OWNERS WHO MAY NOT BE A PART OF THE "MISS DIG" ALERT SYSTEM.

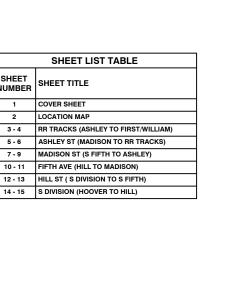
THE UNDERGROUND LOCATIONS SHOWN FOR NATURAL GAS, TELEPHONE, ELECTRICAL POWER, CABLE TV AND FIBER OPTIC LINES ARE APPROXIMATE. THE CITY OF ANN ARBOR ASSUMES NO RESPONSIBILITY FOR THEIR ACCURATE REPRESENTATION IN THIS DRAWING. MISS DIG MUST BE CONTACTED PRIOR TO CONSTRUCTION TO LOCATE THESE UTILITIES.

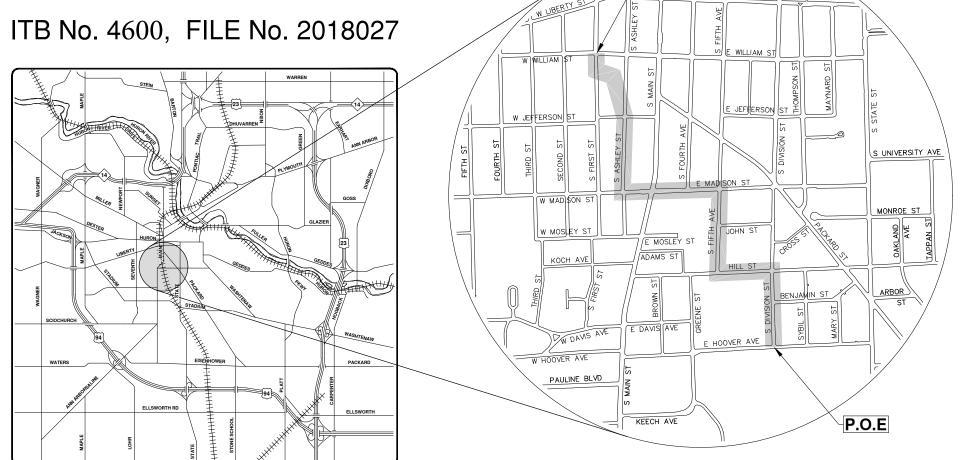
P.O.B

1994 EDITION OF THE CITY OF ANN ARBOR PUBLIC SERVICES DEPARTMENT STANDARD SPECIFICATIONS, IT'S DETAILS, WHICH ARE INCLUDED BY REFERENCE, AND THIS PROJECT'S CONTRACT DOCUMENTS. THE OMISSION OF ANY CURRENT STANDARD DETAIL DOES NOT RELIEVE THE CONTRACTOR

HIGH LEVEL TRUNKLINE SANITARY SEWER REHAB

VICINITY MAP





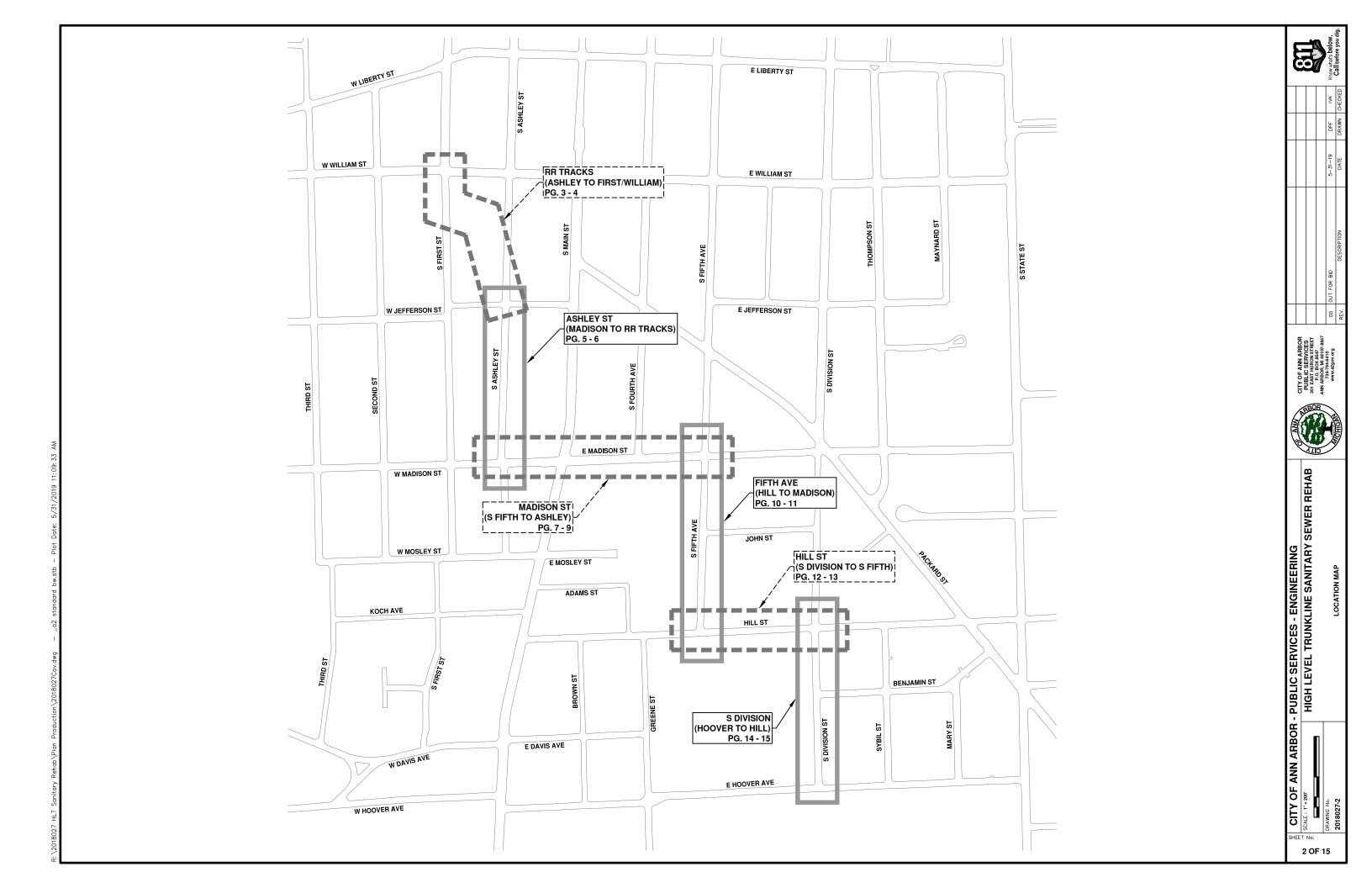
PREPARED UNDER THE SUPERVISION OF

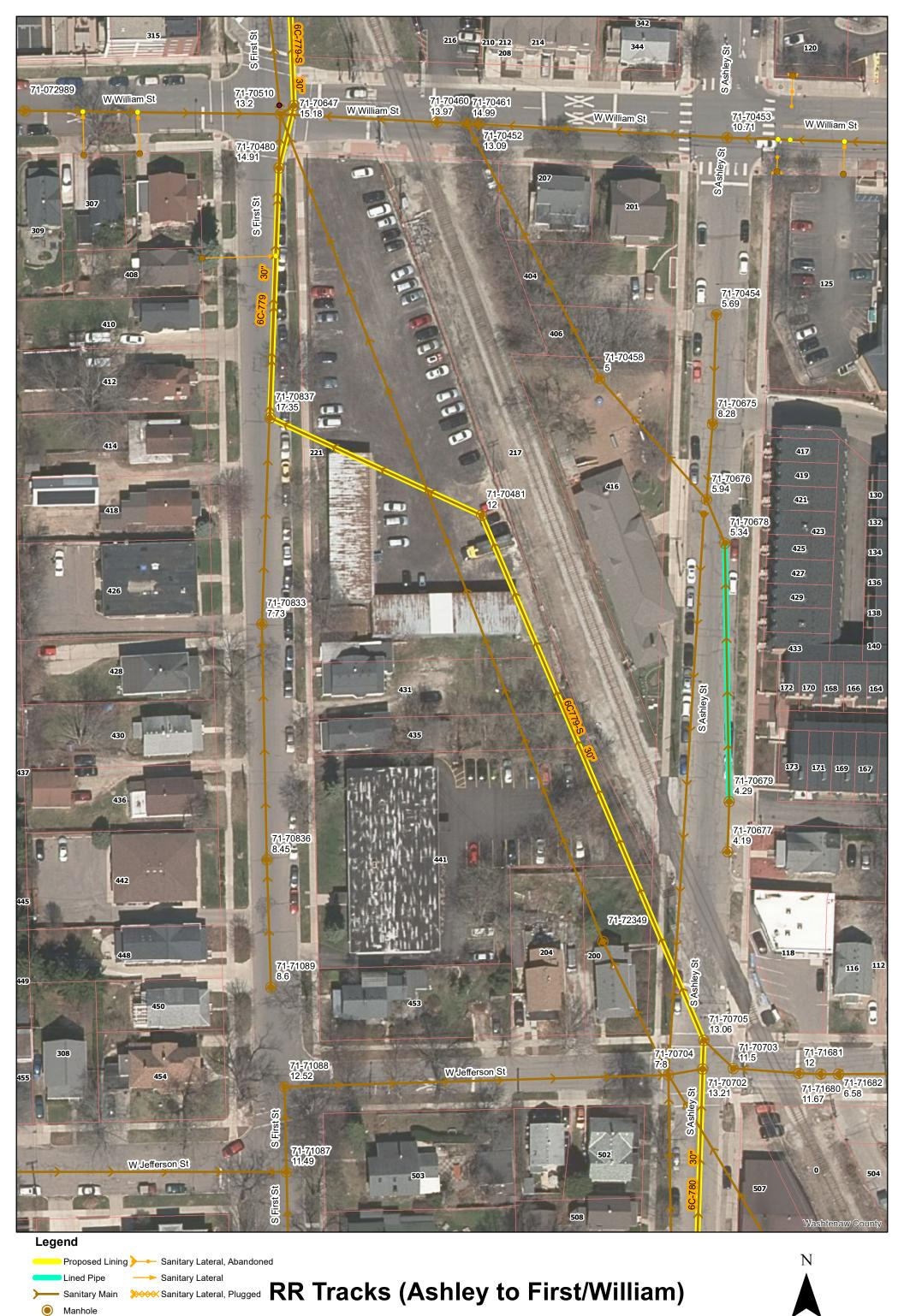
Wellyour IGOR V. KOTLYAR, P.E. - MI LICENSE No. 43287

5/31/2019



OF ANN ARBOR - PUBLIC SERVICES - ENGINEERING CITY (



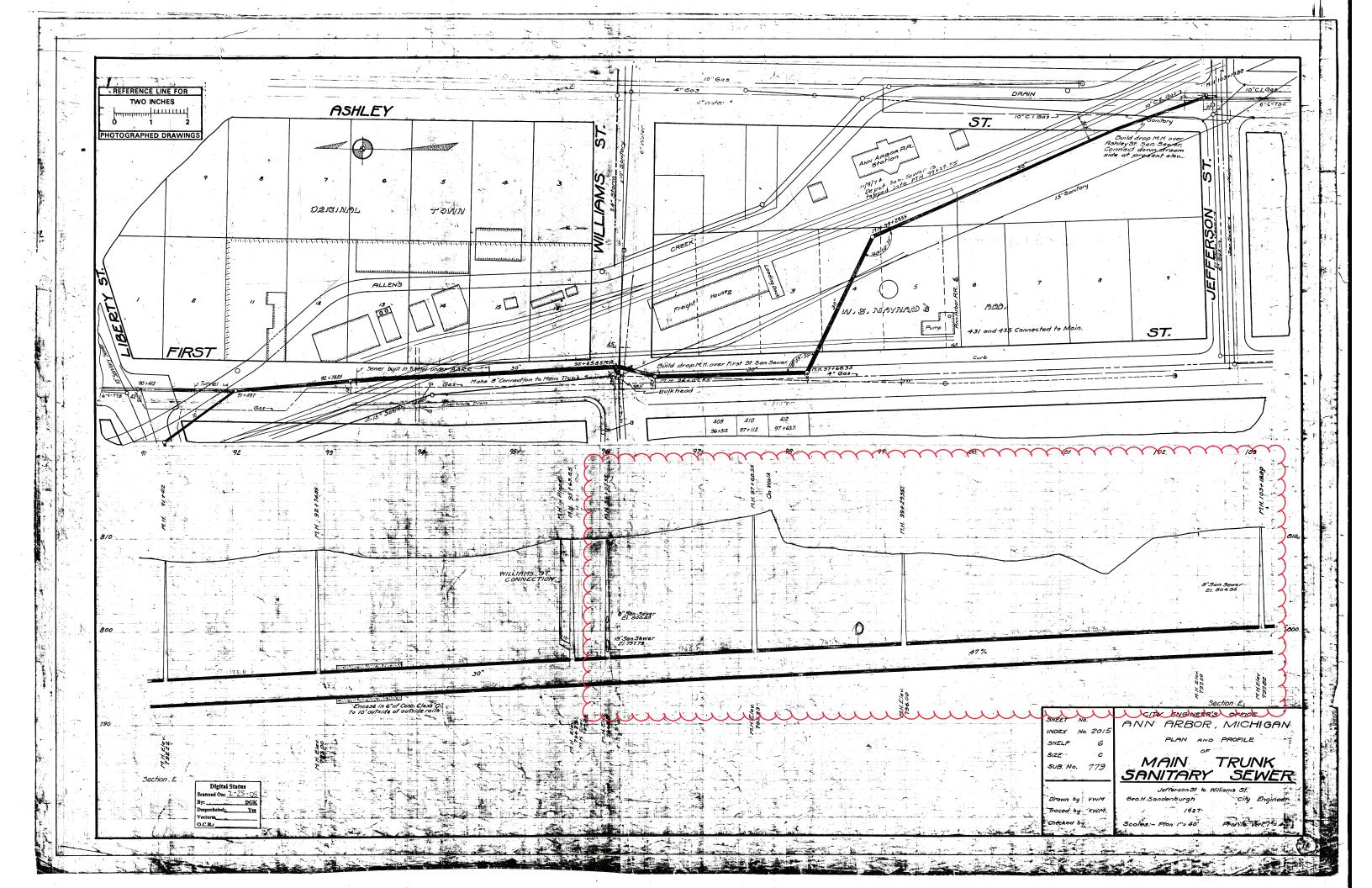


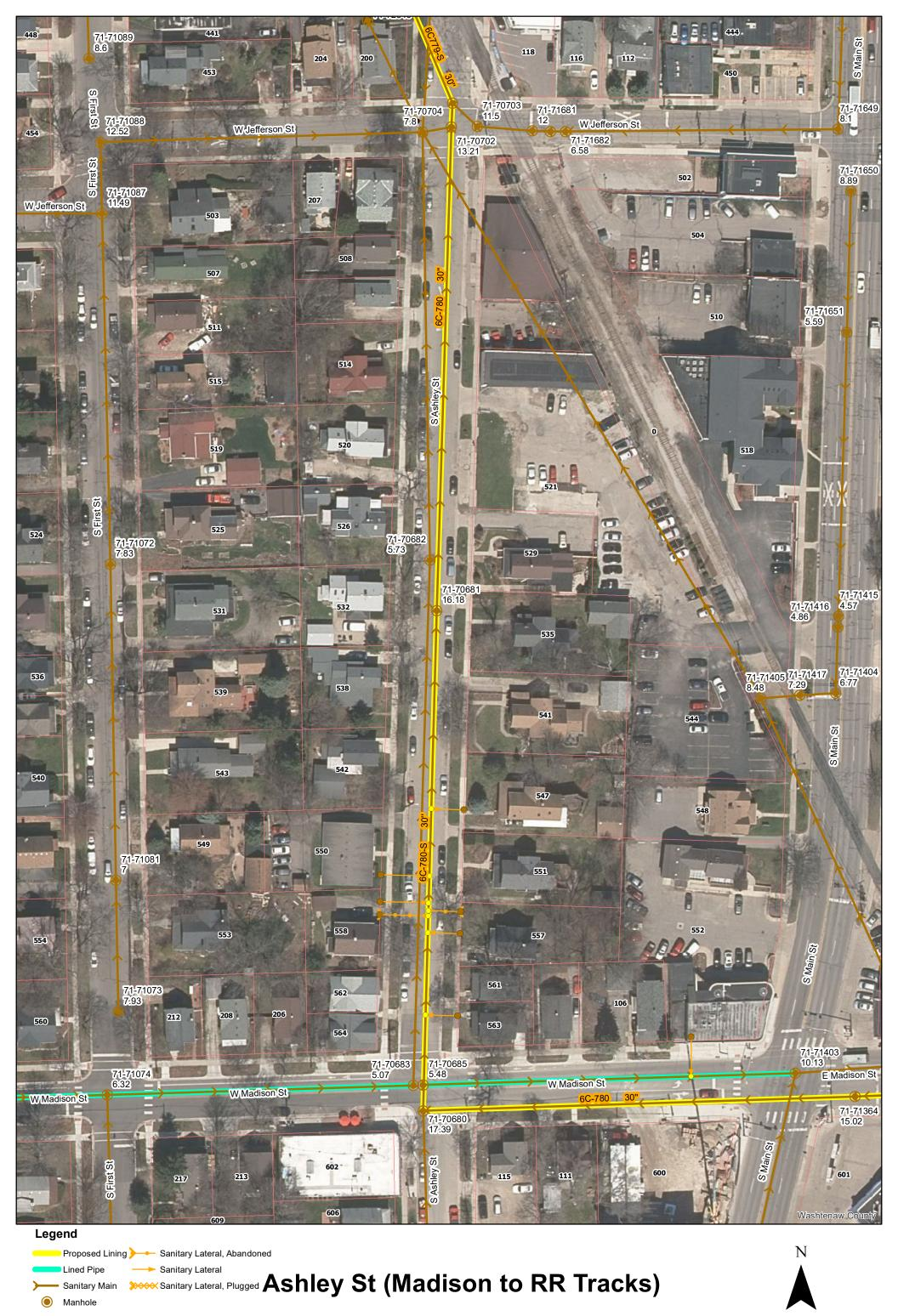
Example: 5.07 (Manhole Depth)

0 37.5

75

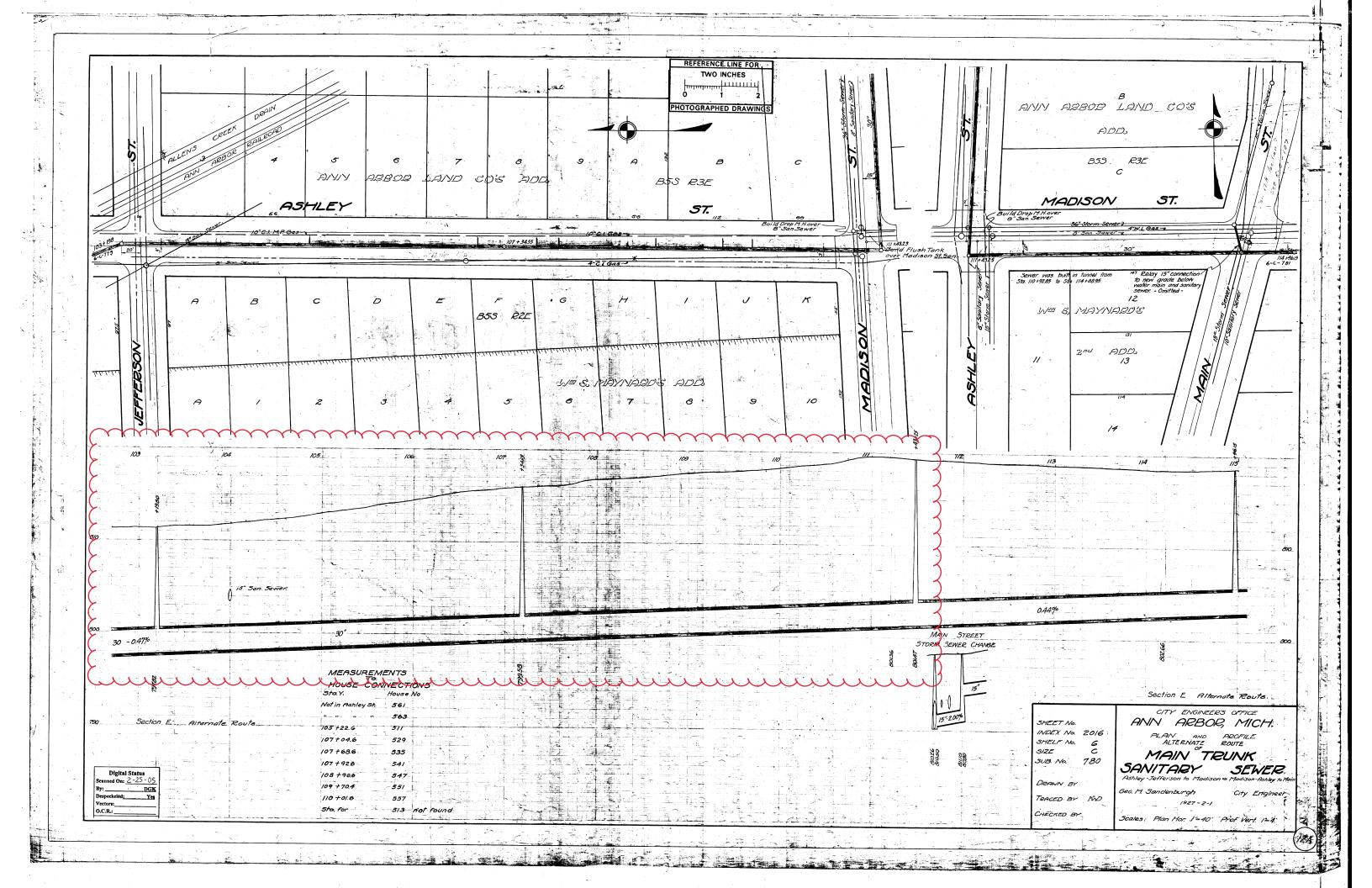
150 Feet





Example: 5.07 (Manhole Depth)

40 80 160 For terms and conditions of use see www.a2gov.org/terms ■ Feet





Sanitary Main

Manhole

→ Sanitary Lateral

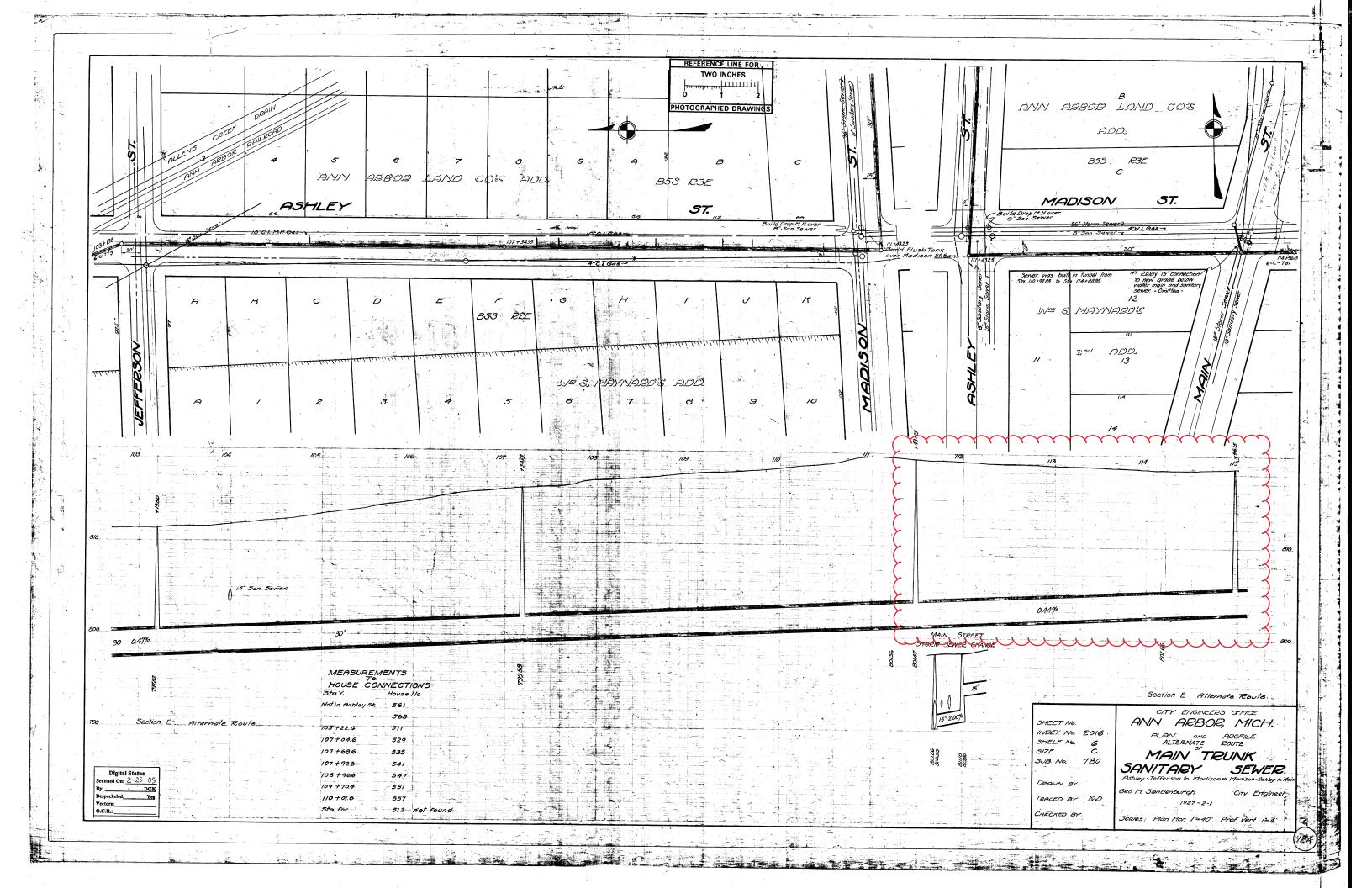
Sanitary Lateral, Plugged

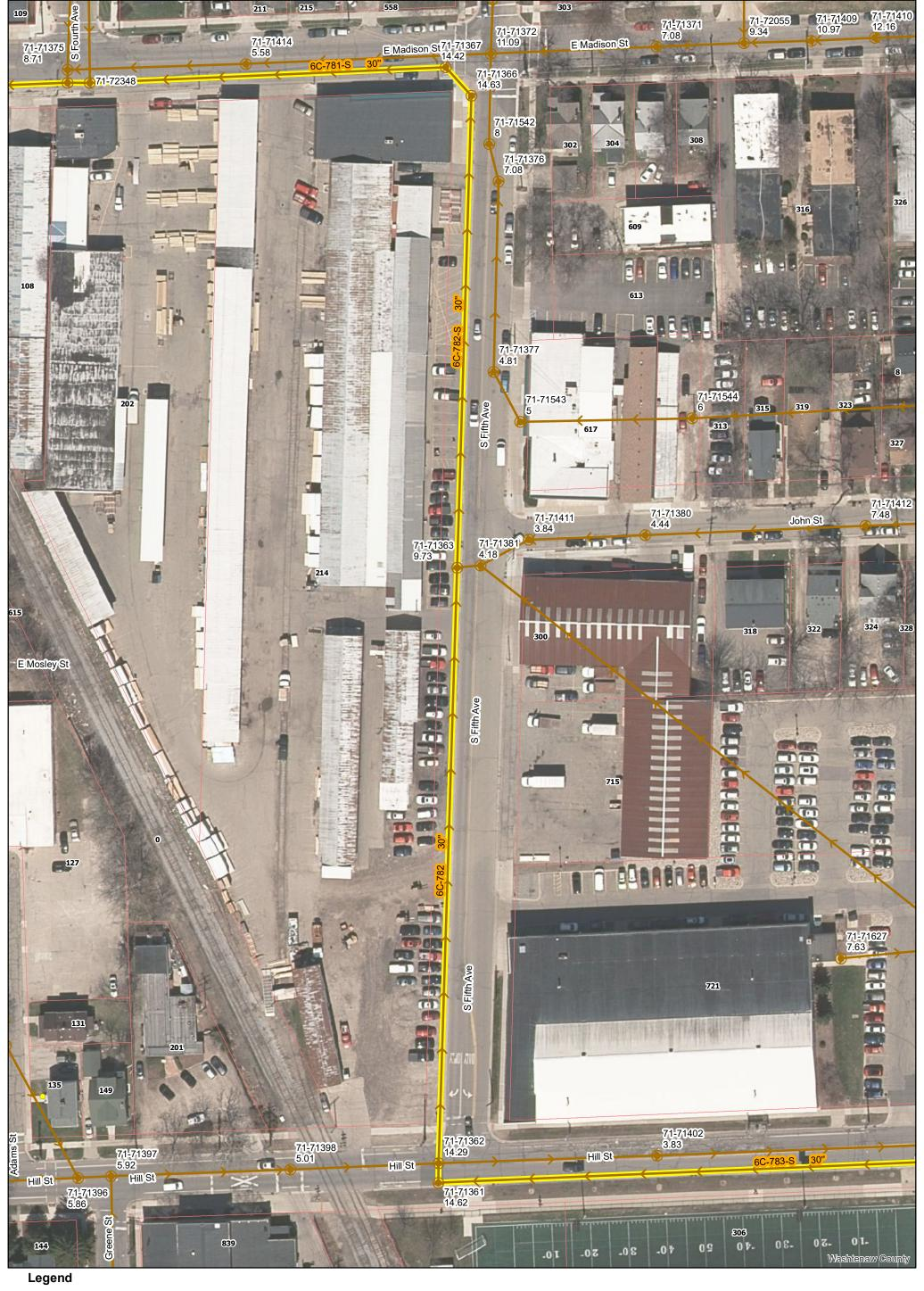
Example: 5.07 (Manhole Depth)

Madison St (S Fifth to Ashley)









Manhole

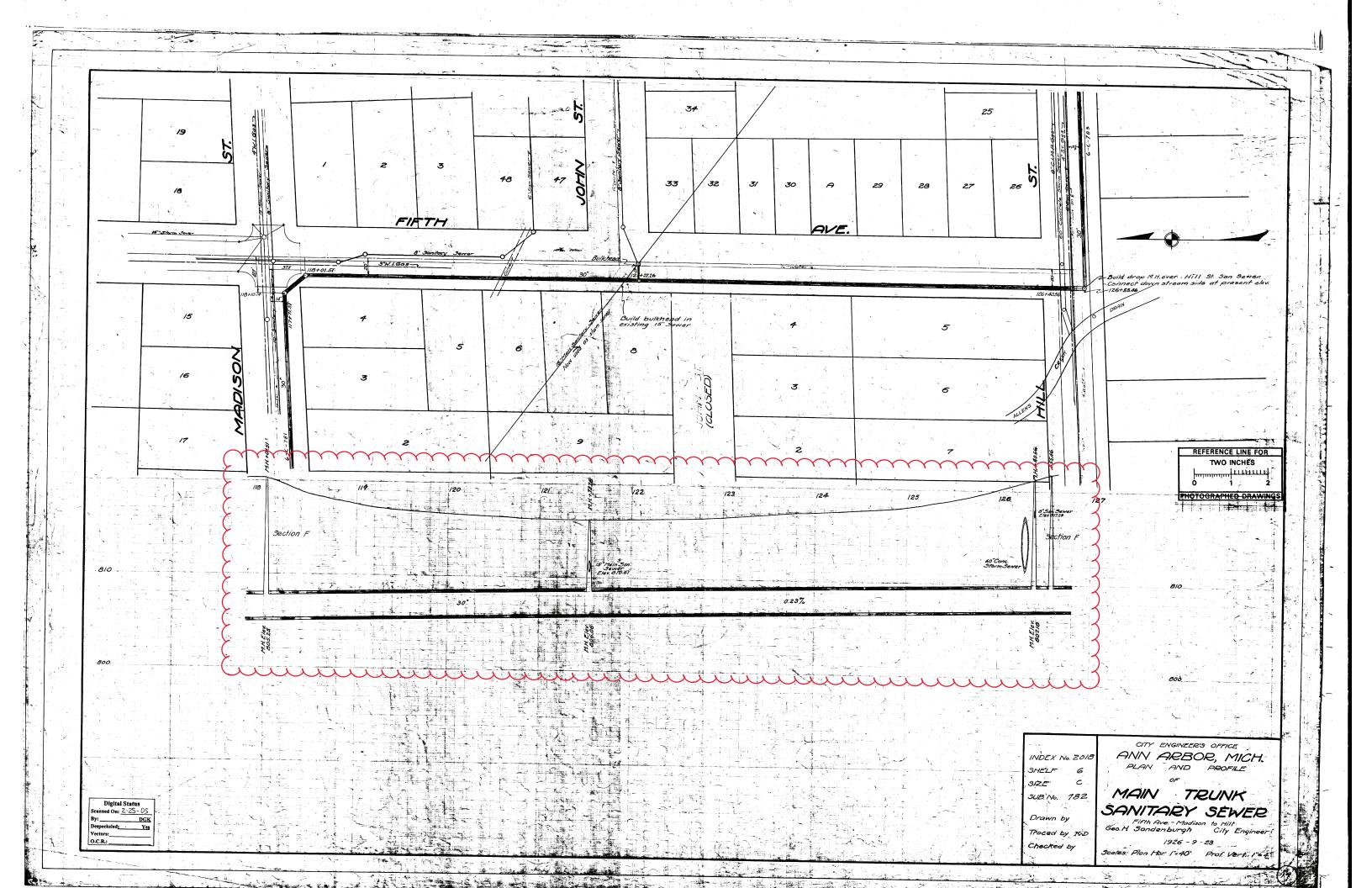
Proposed Lining Sanitary Lateral, Abandoned Lined Pipe Sanitary Lateral Sanitary Main Sanitary Lateral, Plugged


Fifth Ave (Hill to Madison)



Example: 71-70682 (Manhole ID)

Example: 5.07 (Manhole Depth)





Sanitary Main

Manhole

── Sanitary Lateral

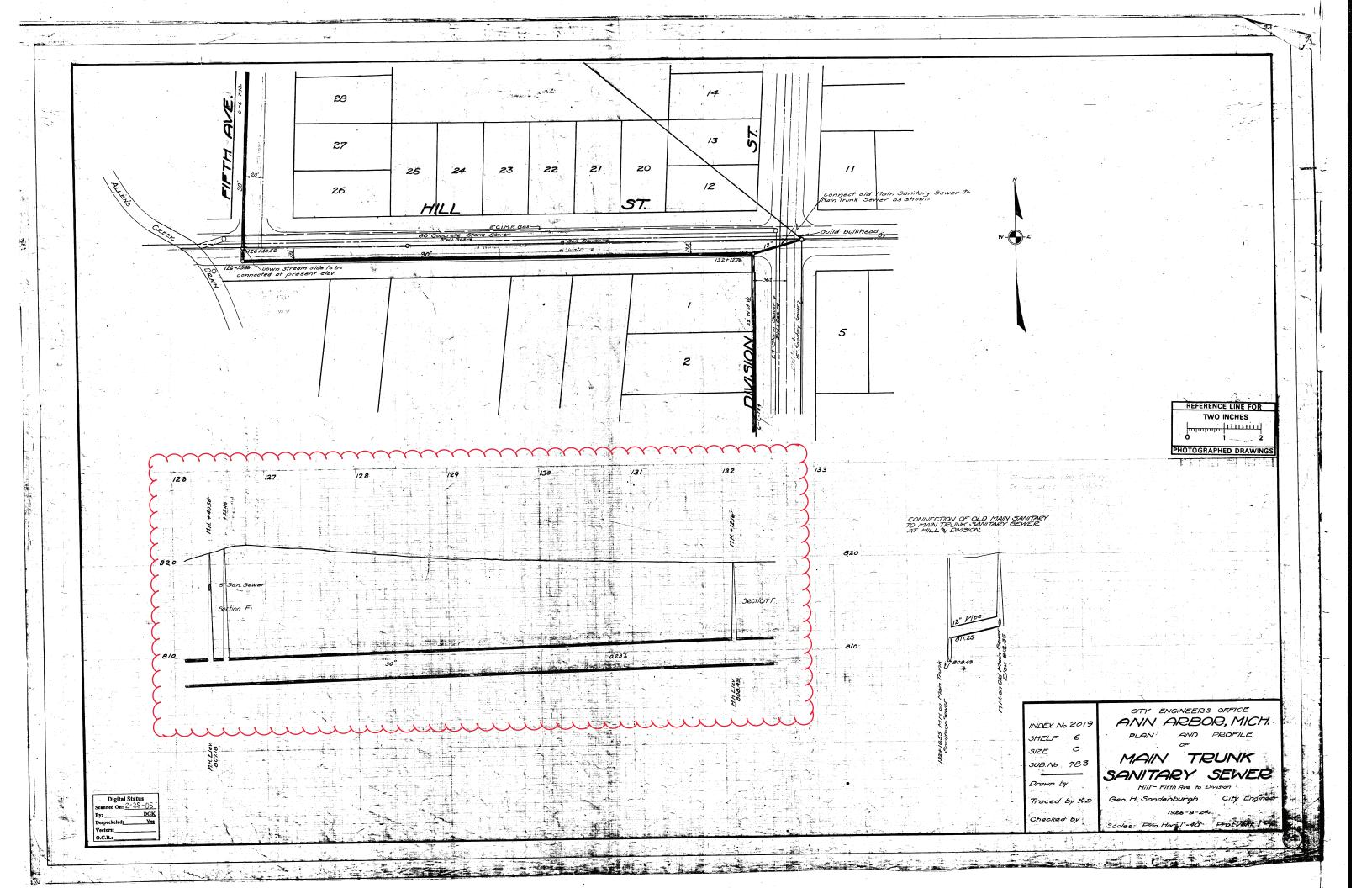
>>>> Sanitary Lateral, Plugged

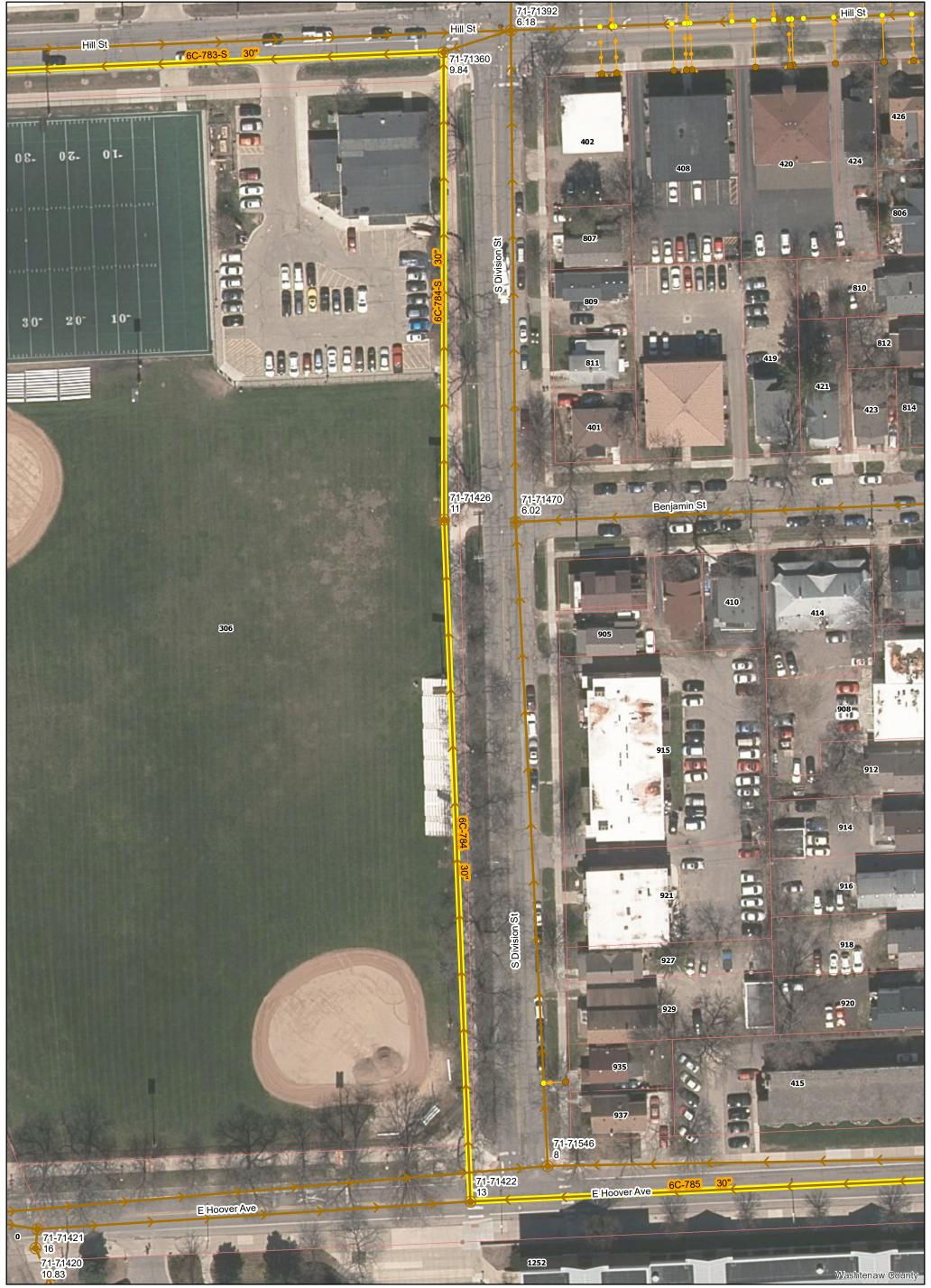
Example: 5.07 (Manhole Depth)

Hill St (S Division to S Fifth)



0 25 50 100 Feet







Proposed Lining Sanitary Lateral, Abandoned

Lined Pipe Sanitary Lateral

Sanitary Main Sanitary Lateral, Plugged

Manhole

Example: 71-70682 (Manhole ID)

Example: 5.07 (Manhole Depth)

S Division (Hoover to Hill)



