

Appendix B includes the following Project Lists:

- » Sidewalk Gaps
- » Uncontrolled Crosswalk Locations
- » Bike Intersections
- » Focus Corridors & Intersections
- » 2013 Non-Motorized Transportation Plan Long-Term Opportunities

PROJECT LISTS

Project Lists

Sidewalk Gaps

The city uses a variety of criteria to identify the highest priority sidewalk gaps the city should work to address first. Ann Arbor has been systematically installing new sidewalks based on the prioritization results from the 2013 Non-Motorized Transportation Plan (an update from the 2007 Non-Motorized Transportation Plan) and should begin prioritizing the remaining gaps along major streets. Where sidewalks cannot be constructed on a reasonable schedule, gaps in sidewalk coverage could be applied to lower priority gaps so that safety is improved in the near term while waiting for permanent upgrades.

Near-Term Sidewalk Gaps

Street	Miles	Street
7th St	0.17	Emerald Av
Ann Arbor Saline Rd	0.20	Fernwood
Arlington Blvd	1.14	Fuller Rd
Barton Dr	0.35	Geddes Rd
Barton Shore Dr	0.14	Green Rd
Beal Ave	0.40	Hilldale Dr
Birch Hollow Dr	0.37	Hubbard S
Bishop Ave	0.21	Huron Rive
Boardwalk St	0.21	Independe
Brede Pl	0.04	Jackson Av
Brooks St	0.34	Jewett St
Campus Dr	0.26	Jones Dr
Cram Cir	0.34	Lakeshore
Depot St	0.25	Liberty Rd
Devonshire Rd	0.89	Liberty St
Dexter Ave	0.36	Maiden Ln
Dexter Rd	0.86	Main St
Dhu Varren Rd	1.36	Maple Rd
Duffield Dr	0.07	McIntyre S
Earhart Rd	1.23	Miller Ave
Edgewood Dr	0.31	Miller Rd
Eisenhower Pl	0.06	Murfin Ave
Ellsworth Rd	1.43	Newport R

	Miles
è	0.21
t	0.42
	1.12
	0.60
	0.21
	0.16
Dr	1.40
ice Blvd	0.33
	0.65
	0.45
	0.41
)r	0.07
	0.77
	0.21
	0.27
	1.21
	0.84
	0.62
	0.41
	0.56
	0.22
	0.20

Street	Miles
Nixon Rd	0.64
Oakbrook Extensioin	0.59
Olmesaad Dr	0.31
Packard St	0.22
Page Ave	0.20
Platt Rd	0.13
Plymouth Rd	0.07
Pontiac Trl	0.79
Scio Church Rd	0.58
Spring St	0.17
Stadium Blvd	0.52
State St	0.71
Stone School Rd	0.83
Sunset Rd	1.08
Traver Rd	0.76
Victoria Ave	0.07
Victors Way	0.22
Wagner Rd	0.29
Washtenaw Ave	0.28
Wildt St	0.13





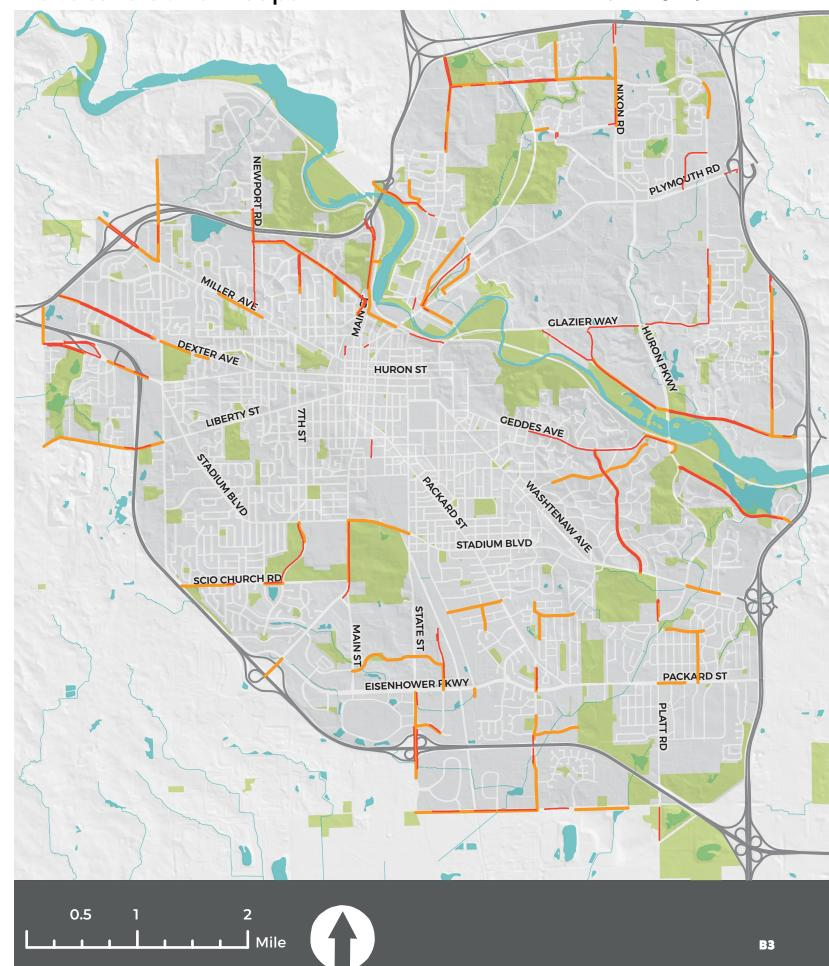


Sidewalk Gaps Along Major Streets

Street	Miles
1st St	0.02
Arlington Blvd	2.32
Barton Dr	0.44
Boardwalk Dr	0.40
Briarwood Cir	0.31
Broadway St	0.02
Brooks St	0.39
Commonwealth Blvd	0.35
Devonshire Rd	0.23
Dexter Rd	1.51
Dhu Varren Rd	1.28
Earhart Rd	0.51
Ellsworth Rd	1.21
Fourth Ave	0.02
Fuller Ct	0.60
Fuller Rd	1.18
Geddes Ave	1.06
Geddes Rd	1.71
Glazier Way	0.58
Green Rd	0.70
Huron Parkway	0.03
Huron River Dr	1.92
Jackson Ave	1.39
Kingsley St	0.22
Leslie Park Cir	0.11
Liberty St	0.18
Madison St	0.14
Maiden Ln	0.02
Main St	0.97

Street	Miles
Maple Rd	0.15
Miller Ave	0.67
Newport Rd	0.78
Nixon Rd	0.23
Platt Rd	0.02
Plymouth Rd	0.66
Pontiac Trl	0.59
Scio Church Rd	0.20
Shadowood Dr	0.01
Stadium Blvd	1.03
State St	0.42
Stone School Rd	0.30
Sunset Rd	1.36
Traver Blvd	0.03
Traver Rd	0.07
Victors Way	0.10
Wasthenaw Ave	0.17
Wildt St	0.04

Critical Sidewalk Gaps



Near-Term Sidewalk Gaps Sidewalk Gaps along Major Streets

Priority of Locations for New Uncontrolled Crosswalks

Uncontrolled Crosswalk Locations

In addition to enhancing existing uncontrolled crosswalks, there are still locations around the city that require new uncontrolled crosswalks to increase convenience and safety for people walking. The Pedestrian Crossing Survey included a map-based activity where respondents could identify places where new crosswalks are needed. Using this input, 26 priority locations for new uncontrolled crosswalks were identified based on the location's distance from an existing crosswalk or signalized intersection and crash history.

Intersection

Scio Church Rd & Covington Dr

Scio Church Rd & Winsted Ct

Scio Church Rd & Marra Dr

Washtenaw Ave& Arlington Blvd

Washtenaw Ave between Huron Pkwy & Glenwood Rd

Platt Rd & Norwood St

Packard St between Chesterfield Dr & Nordman Rd

Industrial Hwy at AAATA/ TheRide Office

Delaware Dr & Mershon Dr

Dexter Ave & Center Dr

Maple Rd & Foss St

University Ave & Oakland Ave

Earhart Rd at Concordia University Stadium

Plymouth Rd & Prairie St

Green Rd at United States Postal Service south of Burbank Dr

Main St between Depot St & Huronview Blvd

Jackson Ave & Virginia Ave

Huron St & Arbana Dr

Huron St between 7th St & 3rd St

Nixon Rd at Sandalwood Cir (Enhance)

Granger Ave between White St & Packard St

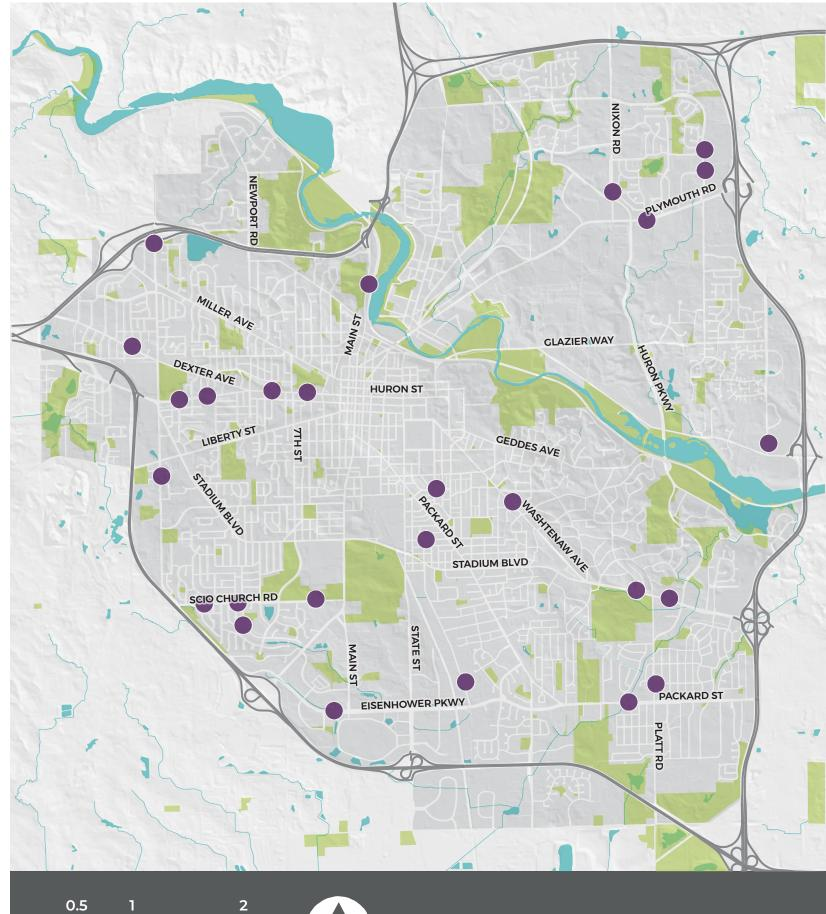
Maple St & Russell St

Jackson Ave & Burwood Ave

Washtenaw Ave & Wayne St

Eisenhower Pkwy at Cranbrook Park Trail

Green Rd & Commonwealth Blvd



New Uncontrolled Crosswalks

Bike Intersections

The following key bike intersections interventions will have the biggest impact on improving the overall bike network, both in terms of safety and connectivity. Key intersections (11 high priority intersections and 68 secondary priority intersections) along the proposed all ages and abilities bike network were identified.

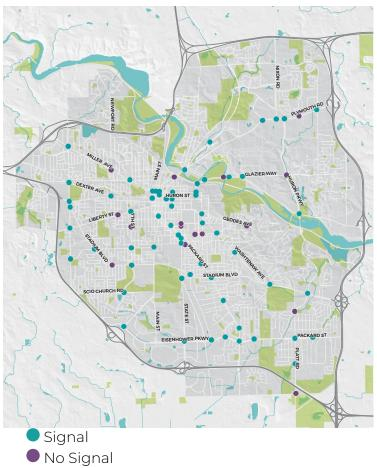
Intersection	Туре
Platt Rd & Ellsworth Rd	Major, Unsignalized
Platt Rd & Lorraine St	Major, Signalized
Eisenhower Pkwy & State St	Major, Signalized
Eisenhower Pkwy & Stone School Rd	Major, Signalized
Eisenhower Pkwy & Industrial Hwy	Major, Signalized
Eisenhower Pkwy & Packard St	Major, Signalized
Packard St & Platt Rd	Major, Signalized
Eisenhower Pkwy & King George Rd	Minor, Signalized
Packard St & Fernwood Ave	Major, Signalized
Eisenhower Pkwy & Ann Arbor Saline Rd	Major, Signalized
Packard St & Stone School Rd	Major, Signalized
Platt Rd & Cantebury Rd	Major, Unsignalized
Packard St & Jewett Ave	Major, Signalized
Scio Church Rd & 7th St	Major, Signalized
Washtenaw Ave & Huron Pkwy	Major, Signalized
Washtenaw Ave & Sheridan Dr	Major, Signalized
State St & Stimson St	Major, Signalized

Intersection	Туре
Packard St & Stadium Blvd	Major, Signalized
Stadium Blvd & Industrial Hwy	Major, Signalized
Stadium Blvd & Ardmoor Ave	Major, Unsignalized
Maple Rd & Pauline Blvd	Minor, Signalized
Washtenaw Ave & Devonshire Rd	Major, Signalized
Stadium Blvd & Pauline Blvd	Major, Signalized
Stadium Blvd & 7th St	Major, Signalized
Pauline Blvd & S Main St	Major, Signalized
Packard St & Arch St	Major, Unsignalized
State St & Hoover Ave	Major, Signalized
Packard St & Arbor St	Major, Signalized
Packard St & Hill St	Major, Signalized
E University Ave & Hill St	Major, Unsignalized
Hill St & Forest Ave	Major, Unsignalized
Washtenaw Ave & Hill St	Major, Signalized
Liberty St & Maple Rd	Major, Signalized
Madison St & 7th St	Minor, Unsignalized
Madison St & State St	Major, Unsignalized
Packard St & Division St	Major, Signalized
State St & University Ave	Major, Unsignalized
Packard St & S Main St	Major, Signalized
Liberty St & Crest Ave	Major, Unsignalized
Geddes Ave & Washtenaw Ave	Major, Signalized
Liberty St & 7th St	Major, Signalized
Geddes Rd & Huron Pkwy	Major, Signalized
Stadium Blvd & Maple Rd	Major, Signalized

Intersection	Туре
Maple Rd & Jackson Ave	Major, Signalized
Huron St & Division St	Major, Signalized
Huron St & 5th Ave	Major, Signalized
Huron St & 1st St	Major, Signalized
Huron St & Revena Rd	Major, Signalized
Division St & Ann St	Minor, Unsignalized
Ann St & Main St	Major, Signalized
Ann St & Glen Ave	Major, Signalized
Catherine St & Division St	Minor, Signalized
Catherine St & Glen Ave	Major, Signalized
Catherine St & Miller Ave	Major, Signalized
Miller Ave & Ashley St	Major, Signalized
Maple Ave & Dexter St	Major, Signalized
Fuller St & Fuller Rd	Major, Signalized
Miller Ave & 7th St	Minor, Signalized
Fuller Rd & Medical Center Drive	Major, Signalized
Fuller Rd over Huron River	Major, Unsignalized
Fuller Rd & Cedar Bend Dr	Major, Signalized
Division St & Beakes St/ Broadway St	Minor, Unsignalized
Fuller Rd & Fuller Ct/ Bonisteel Blvd	Major, Signalized
Miller Ave & Newport Rd	Minor, Unsignalized
Broadway St & Pontiac Trail	Major, Signalized
Miller Ave & Maple Rd	Major, Signalized
Plymouth Rd & Barton Dr	Major, Signalized
Plymouth Rd & Traverwood Dr	Major, Signalized
Plymouth Rd & Traverwood Dr	Major, Signalized

Intersection	Туре
Plymouth Rd & Huron Pkwy	Major, Signalized
Plymouth Rd & Georgetown Blvd	Major, Unsignalized
Plymouth Rd & Green Rd	Major, Signalized
Pauline Blvd & 7th St	Minor, Signalized
Packard St & Granger Ave	Major, Signalized
Geddes Ave & Hill St	Minor, Unsignalized
S University Ave & Forest Ave	Minor, Signalized
Liberty St & Division St	Minor, Signalized
Miller Ave & 1st St	Major, Signalized
Glazier Way & Huron Pkwy	Minor, Unsignalized

Key Intersections for People Biking



, 👌 🏠 🏌 🔺

B7

Focus Corridors & Intersections

The focus corridors and intersections referenced in Strategy 1 are listed below:

Tier 1 Focus Corridors

- 1. Plymouth Road (Murfin Avenue to US-23)
- 2. Miller Avenue (Downtown to M-14)
- Washtenaw Avenue (Huron Street to US-23)
- 4. S Main Street (Huron Street to Eisenhower Parkway)
- 5. S State Street (Huron Street to Ellsworth Road)
- 6. Packard Street (Main Street to Stone School Road)
- 7. Division Street (Liberty Street to Hoover Street)

Tier 2 Focus Corridors

- 1. Ann St (N Main Street to Observatory Street)
- 2. Catherine Street (N Main Street to UM Medical Center)
- Liberty Street (S Main Street to S State Street)
- 4. Washington Street (S Main Street to Fletcher Street)
- 5. Fuller Street (Bonisteel Boulevard to Depot Street)
- 6. Geddes Avenue (N University Avenue to Huron Parkway)
- 7. Glen Avenue (Huron Street to Fuller Street)
- 8. N University Avenue (S State Street to Geddes Avenue)
- 9. Fifth Avenue (Huron Street to Hill Street)

- 10. S University Avenue (S State Street to Oxford Road)
- Eisenhower Parkway (Main Street to Packard Road)
- 12. Ellsworth Road (S State Street to US-94)
- Huron Street (Main Street to Washtenaw Avenue)
- 14. Stadium Boulevard (S Main Street to Washtenaw Avenue)
- 15. Hill Street (S Main Street to Geddes Avenue)
- 16. Huron Parkway (Tuebingen Parkway to Washtenaw Avenue)
- 17. N Main Street (Huronview Boulevard to Huron Street)
- 18. Maple Road (M-14 to Jackson Avenue)
- Packard Road (Stone School Road to US-23)
- 20. Platt Road (Washtenaw Avenue south to city border)
- 21. Huron Street (Revena Boulevard to Main Street)
- 22. Liberty Street (Wagner Road to S Main Street)
- 23. Stadium Boulevard (Maple Road to S Main Street)

Tier 1 Focus Intersections

- 1. Washtenaw Avenue and Platt Street
- 2. Washtenaw Avenue and Devonshire Street
- 3. Washtenaw Avenue and Hill Street
- 4. Washtenaw Avenue and Geddes Avenue
- 5. State Street and Huron Street
- 6. S State Street and N University Avenue
- 7. S State Street and S University Avenue
- 8. Liberty Street and Division Street
- 9. Fuller Road and Glen Avenue
- 10. Ann Street and Glen Avenue
- 11. 1st Street and Huron Street

Tier 2 Focus Intersections

- 1. Packard Street & Platt Road
- 2. Washtenaw Avenue & Stadium Boulevard
- 3. Ellsworth Road & Platt Road
- 4. Division Street & Huron Street
- 5. Forest Avenue & Hill Street
- 6. Main Street & Catherine Street



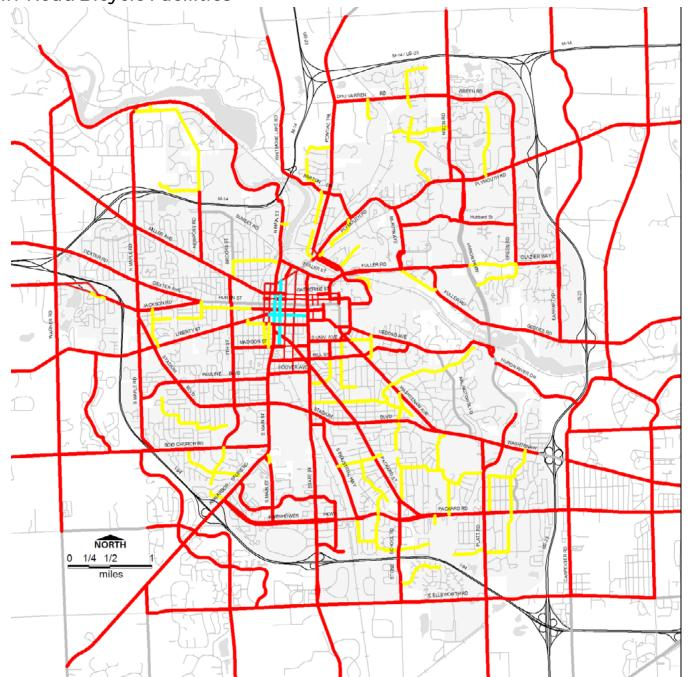




2013 Long-Term Opportunities

The following maps present the long-term opportunities identified in the 2013 Non-Motorized Transportation Plan. These are incorporated here for reference and for consideration of future investments.

In-Road Bicycle Facilities



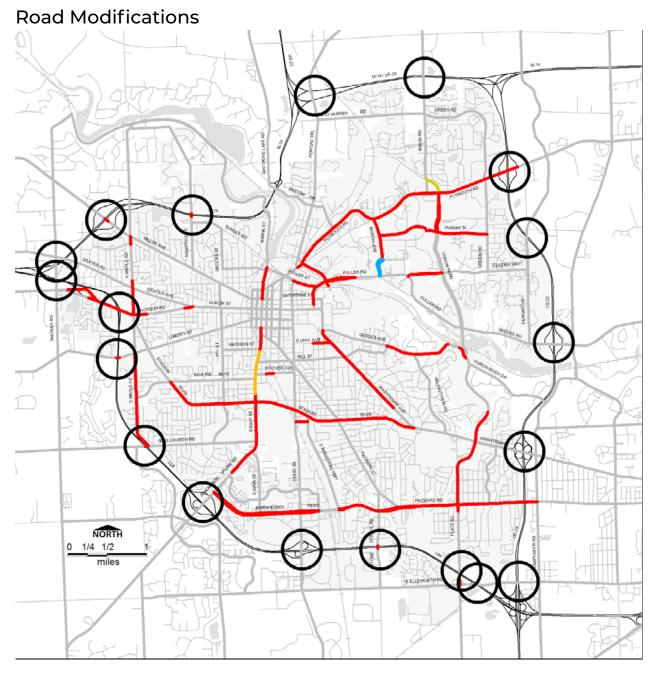
Legend

Long-term In-Road Bike Facilities



ANDAN MAAING TAGETHEN

The Long-term Plan proposes a total of 76 miles of Bike Lanes in the City on the primary road system. This would result in Bike Lanes on 85% of the primary road system.



Legend



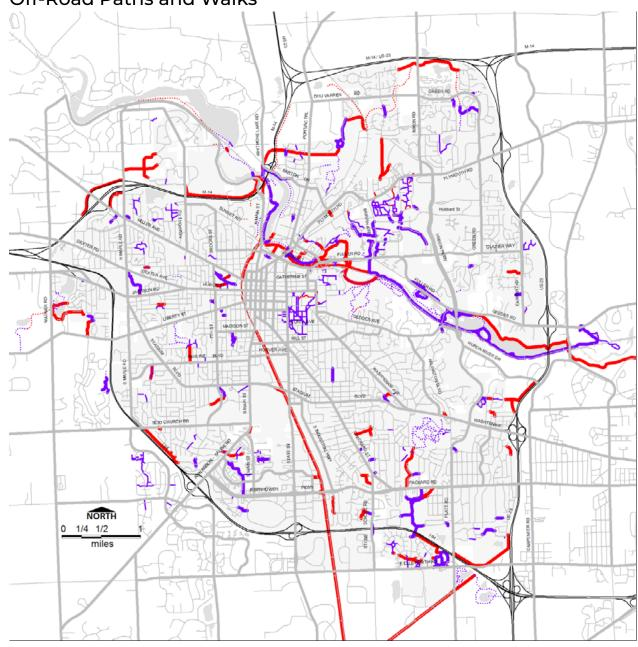
Some of the roads indicated for widening in the Long-term such as Packard Road and parts of Stadium Boulevard are candidates for adding Bicycle Lanes in the Near-term Opportunities through narrowing the lanes if sub-11' motor vehicle lanes are considered acceptable for these roads.







Off-Road Paths and Walks



Legend

Off-road Paths and Walks: Existing Foot Trail Existing Shared-use Path Existing Walk

Proposed Foot Trail
Proposed Shared-use Path
Proposed Walk

Legend

Long-term Parking Changes:

Remove Parking on 1 Side

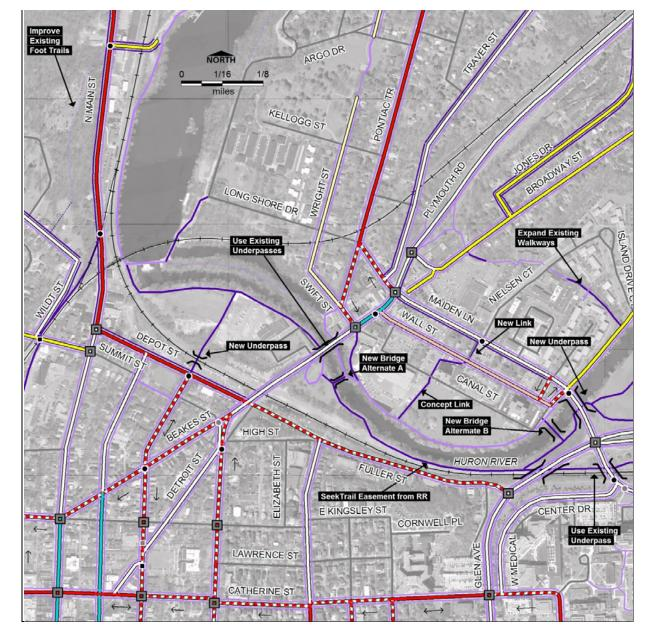
As bicycle use increases downtown it may be desirable to remove some on-street parking to make room for additional bike lanes on key corridors. The routing of some of the paths shown is conceptual and requires further refinement. The surface of the Proposed Shared-use Paths is not defined in this study. Appropriate surfaces include asphalt, concrete, crushed fines and stabilized fines.

The highlighted key Off-Road Pathways are discussed on the following page.

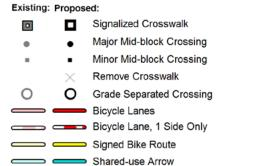




West Riverfront Detail



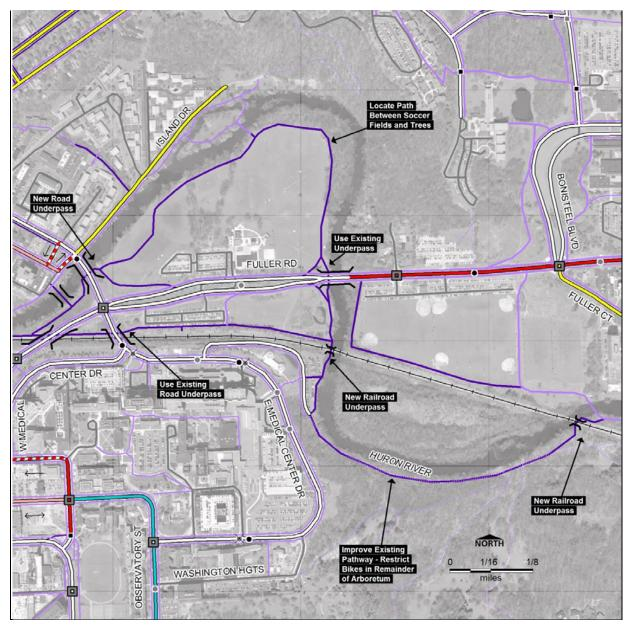
Legend:



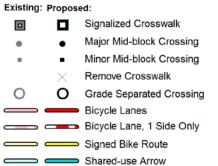
Existing:	Proposed:
Entre in gr	rioposeu.



Central Riverfront Detail



Legend:



Existing: Proposed:

	Sidewalk / Walkway (< 8' wide)
	Shared-use Path (8 - 10' wide) includes Bridges and Boardwalks
	Foot Trail
Other Features:	
	Local Road
	Freeway
++	Railroad
	No Improvements Near-term







