environmental consulting solutions 523 W. Sunnybrook Drive, Royal Oak, Michigan 48073

August 9, 2022

Jennifer Hall Executive Director Ann Arbor Housing Commission 2000 S. Industrial Ann Arbor MI 48104

Re: Phase I Environmental Site Assessment Broadway Terrace Apartments 1504 -1508 Broadway Ann Arbor, Washtenaw county, Michigan ECS Project A108-0016

Dear Ms. Hall:

Environmental Consulting Solutions, LLC (ECS) has completed the Phase I Environmental Site Assessment (ESA) of the above referenced property in the City of Ann Arbor, Washtenaw County, Michigan.

The project includes one parcel of land currently operated as the Broadway Terrace Apartments, located along Broadway Street in the Northside area of Ann Arbor. The results of the Phase I ESA are presented in the attached Report.

We are pleased to provide this service and hope that we can be of service in the future. Should you have any questions or require further information, please do not hesitate to call Mr. Foerg at (248) 763-3639.

Sincerely, Environmental Consulting Solutions, LLC

Andrew J. Foerg, CPG President

## PHASE I ENVIRONMENTAL SITE ASSESSMENT

# BROADWAY TERRACE APARTMENTS 1504-1508 BROADWAY ANN ARBOR, WASHTENAW COUNTY, MICHIGAN



ECS PROJECT A108-0016 August 9, 2022

**Prepared for:** 

JENNIFER HALL EXECUTIVE DIRECTOR ANN ARBOR HOUSING COMMISSION 2000 S. INDUSTRIAL, ANN ARBOR MI 48104

Submitted by:

ecs

environmental consulting solutions

523 W. SUNNYBROOK DRIVE ROYAL OAK, MICHIGAN 48073 (248) 763-3639 www.environmentalconsultingsolutions.com

Project Name:	Broadway Terrace Apartments			
Project Address:	1504-1508 Broadway Street, Ann Arbor, MI			
Sponsors Name:	ААНС	Sponsor E- mail:	JHa	ll@a2gov.org
Consulting Firm:	Environmental Consult	ing Solutions (ECS	)	
Consultant Phone:	(248 )763-3639	E-mail:	afoerg	@environmentalconsultingsolutions.com
Consultant Project #:	A108-0016	Report I	Date:	08/09/2022

Additional Site Info (please complete if known)								
Site area:	~1.07	(a	acres)		# Units planned: NA			
Vacant land:		Develop	ped:	X	x     If developed, # existing buildings: 20			
# Vacant struct	cant structure(s): NA Date(s) of construction for existing structures: ~1956							
Single Site:     X     Scattered sites:     If scattered, # sites:								
Rehab of e	Rehab of existing structure(s):       New Construction with planned demolition of existing structure(s):							
	Adaptive	Re-Use:	e-Use: New Construction <u>without</u> planned demolition of existing structure(s):					
No physica	I changes	planned:	X	Comments: Acquisition from City of Ann Arbor				

Please answer all questions below, noting the appropriate page or appendix in your report that contains the supporting documentation. Summary Cover Sheets containing unknown or incomplete responses will not be processed and will be returned for correction.

#### **REPORT FINDINGS**

a. <b>RECs</b> - The Phase I ESA revealed a REC(s).	Yes XI	No (See Sec. IV) <sup>P</sup> g. 1
b. The site contains a <b>wetland</b> area(s).	Yes 🏹 I	No (See Sec. IV, H.5) Pg. 23, Section 10.7
c. The site or a portion of the site is in the <b>Spec</b>		ard Area. No (See Sec. IV, H.4) Pg. 23, Section 10.7
d. The site contains a <b>UST(s)</b> .	Yes XI	No (See Sec. IV, I) Pg. 25
e. This site contains a <b>AST(s)</b> .	Yes XI	No (See Sec. IV, H.10) Pg. 25
e. <b>EMF</b> - There are high power electrical transm		ithin 100 yds. of the subject site. e Sec. IV, H.6) Pg. 23
f. <b>HP GAS</b> - There are buried high-pressure gas t within 1,000 feet of the subject site.		nes (4" in diameter and 400 psi or greater) Io (See Sec. IV, H.7) Pg. 23

Х

g. <b>NOISE</b> - The subject site is near a busy roadway or within 100 3,000 feet of a rail line, or within 15 miles of an airport.	00 feet of a limited access freeway or
X Yes No	p. 23
Was a noise assessmer	nt performed?
Yes X No	(See Sec. IV, H.8) p. 23
If Yes, were any asbest	ruction. Was a NESHAP-compliant
i. <b>LEAD</b> - For structures built before January 1, 1978, a combina satisfying state and federal requirements is required. Was a cor Assessment/Inspection performed?	
Not required (Post-1977 Date of Construction)	Yes X No P. 22, Section 10.7
If Yes, was Lead Based Paint identified?	Yes X No (See Sec. IV, H.2)
j. <b>RADON</b> - For developments in Michigan counties where 25% the EPA action level of 4.0 pCi/L, as depicted by the Michigan I <i>Calhoun, Cass, Clinton, Dickinson, Easton, Hillsdale, Ionia, Iron, Jac</i> <i>Livingston, Monroe, Oakland, Otsego, Ottawa, St. Joseph, Shiawassee</i> assessment conducted by a Radon Professional was performed Not required: Not in >25% county. If Yes, was Radon above EPA action level?	EGLE radon map (Barry, Berrien, Branch, kson, Kalamazoo, Lapeer, Lenawee, e, Tuscola and Washtenaw) was a radon
k. A "Recorded Land Records" search was performed?	X Yes No (See Sec. IV, C) P. 8, Section 10.6
I. A Phase II investigation is required?	Yes X No (See Sec. V) P. 20
m. A Tier I and non-invasive Tier II Vapor Encroachment Screen	were preformed? X Yes No (See Sec. IV, H.9) P. 24
If yes, was a Vapor Encroachment Condition (VEC) identi recommended.	fied and an invasive Tier II investigation is
2. Report Documentation Check List. If any of the responses	below are "NO," do not submit report.
a. MSHDA Phase I Letter of Reliance completed?	X Yes No Section 10.9

b. User's Disclosure Statement completed?	X Yes	No	Section 10.6
c. Compliant ACORD 25 Certificate of insurance included?	X Yes	No	Section 10.10
d. FEMA Flood Plain Map Included?	X Yes	No	Section 10.7
e. Fire Insurance Maps or No Coverage Letter Included?	X Yes	No	Section 10.4
f. Development Site Plan Included?	X Yes	No	Section 10.2
g. Site boundaries indicated on all maps and photos?	X Yes	No	Sections 10.1-10.3
h. Unsecured PDF version of report uploaded to MSHDA Sharepoint, or a CD/flash drive with PDF has been included?	X Yes	🗌 No	
i. For sites with nearby or adjoining industrial uses, has a separate evaluation report been included (Section IV.D)?	Yes	No	X N/A

I represent that this Summary Cover Sheet accurately reflects the environmental information contained in the above captioned document.

mr J. 70

08/10/2022

Andrew J. Foerg

Signature of Environmental Professional Date

Print or Type Legal Name

## TABLE OF CONTENTS

#### MSHDA PHASE I SUMMARY COVER SHEET

SECTION 1.0: EXECUTIVE SUMMARY	1
Section 1.1: Phase I ESA Summary and Conclusions	. 1
Section 1.2: Identified Data Gaps	2
Section 1.3: Liens or Activity and Use Limitations	2
SECTION 2.0: INTRODUCTION	4
Section 2.1: Purpose	4
Section 2.2: Detailed Scope of Services	4
Section 2.3: Significant Assumptions	. 5
Section 2.4: Limitations and Exceptions	. 5
Section 2.5: Special Terms and Conditions	. 5
Section 2.6: User Reliance	
SECTION 3.0: SITE DESCRIPTION	6
Section 3.1: Location and Legal Description	. 6
Section 3.2: Site and Vicinity Characteristics	6
Section 3.3: Current Use of the Property	
Section 3.4: Descriptions of Structures, Roads and Other Improvements on the Property.	6
Section 3.5: Current Uses of Adjoining Properties	. 7
SECTION 4.0: USER PROVIDED INFORMATION	8
Section 4.1: Title Records	
Section 4.2: Environmental Liens or Activity and Use Limitations	. 8
Section 4.3: Specialized Knowledge of the User	
Section 4.4: Commonly Known or Reasonably Ascertainable Information	
Section 4.5: Valuation Reduction for Environmental Issues	
Section 4.6: Reason for Performing this Phase I ESA	
Section 4.7: Other	
SECTION 5.0: RECORDS REVIEW	
Section 5.1: Standard Environmental Record Sources	
Section 5.1.1: Site and Occupant Listings	
Section 5.1.2: Adjoining and Nearby Sites	10
Section 5.1.3: Orphan Sites	
Section 5.2: Additional Environmental Records Sources	
Section5.2.1: Municipal Records	
Section 5.2.2: Zoning Department Records	
Section 5.2.3: Previous Site Investigations	
Section 5.3: Physical Setting Source(s)	
Section 5.4: Historical Use Information on the Property	
Section 5.4.1: Aerial Photographs for the Site	12
Section 5.4.2: Historical Sanborn Maps for the Site	12
Section 5.4.3: Local Street Directories for the Site	
Section 5.5: Historical Use Information on the Adjoining Properties	13
Section 5.5.1: Aerial Photographs for the Adjoining Properties	
Section 5.5.2: Historical Sanborn Maps for the Adjoining Properties	
Section 5.5.3: Local Street Directories for the Adjoining Properties	
SECTION 6.0: SITE RECONNAISSANCE	16

Section 6.1: Methodology and Limiting Conditions	
Section 6.2: General Site Setting	
Section 6.3: Exterior Observations	
Section 6.4: Interior Observations	
SECTION 7.0: INTERVIEWS Section 7.1: Interview with Owner	
Section 7.2: Interview with "Key Site Manager"	
Section 7.3: Interview with Occupants Section7.4: Interview with Local Government Officials	
Section 7.4.1: Local Fire Department.	
Section 7.4.2: Local Health Department	
Section 7.5: Interview with Others	
SECTION 8.0: EVALUATION AND REPORT PREPARATION	10
Section 8.1: Findings	
Section 8.2: Opinion	
Section 8.3: Additional Investigation	
Section 8.4: Data Gaps	
Section 8.5: Conclusions	
Section 8.6: Additional Services	
Section 8.7: Deviations	
Section 8.8: References	-
Section 8.9: Signature of Environmental Professional(s)	
Section 8.10: Qualification(s) of Environmental Professional(s)	
SECTION 9.0: NON-SCOPE CONSIDERATIONS	
Section 9.1: Friable and Non-friable Asbestos Containing Materials (ACMs)	
Section 9.2: Lead-Based Paint	
Section 9.2: Radon	
Section 9.4: Special Flood Hazard Area	
I I I I I I I I I I I I I I I I I I I	
Section 9.5: Wetlands	
Section 9.6: Electromagnetic Fields	
Section 9.7: High Pressure Buried Gas Lines	
Section 9.8: Noise Analysis	23
Section 9.9: Assessment of Potential Vapor Encroachment Conditions (VECs)	23
Section 9.10: USTs and ASTs	
Section 9.11: Development Site Plan Requirements	25
SECTION 10.0: APPENDICES	
Section 10.1: Site Location Map	
Section 10.2: Site Plan	
Section 10.3: Site Photographs	
Section 10.4: Historical Research Documentation	
Section 10.5: Regulatory Records Documentation	
Section 10.6: Interview Documentation	
Section 10.7: Special Contractual Conditions between User and EP	
Section 10.8: Qualifications of the Environmental Professionals	
Section 10.9: MSHDA Phase I Letter of Reliance	
Section 10.10: Environmental Professional Insurance Certificates	

## **APPENDICES**

- Section 10.1: Figure 1: Site Location Map
- Section 10.2: Figure 2: Aerial Site Map Figure 3: ALTA Survey Map
- Section 10.3: Site Photographs
- Section 10.4: Aerial Photographs Historical Sanborn Maps City Directory Report Topographic Maps
- Section 10.5: Environmental Database Report

Section 10.6: User Disclosure Statement Owner/Operator Questionnaire Title Documentation and Legal Description Municipal Documentation

- Section 10.7: Non-Scope Items
- Section 10.8: Environmental Professional(s) Profiles
- Section 10.9: MSHDA Phase I Letter of Reliance
- Section 10.10: Professional Liability Insurance Certificates Signed Proposal

## **SECTION 1.0: EXECUTIVE SUMMARY**

#### Section 1.1: Phase I ESA Summary and Conclusions

Environmental Consulting Solutions, LLC (ECS) has completed a Phase I Environmental Site Assessment (ESA) of the Broadway Terrace Apartments located at 1504-1508 Broadway Street in Ann Arbor, Washtenaw County, Michigan (hereafter referred to as the "subject property"). This Phase I ESA was conducted in general accordance with:

- The United States Environmental Protection Agency (USEPA) Standards and Practices for All Appropriate Inquiries {(AAI), 40 CFR Part 312};
- Guidelines established by the American Society for Testing and Materials (ASTM) in the *Standard Practice for Environmental Site Assessments: Phase I Environmental Site Assessment Process / Designation E 1527-13* (ASTM Standard Practice E 1527-13);
- ASTM Standard Practice for Vapor Encroachment Screening on Property involved in Real Estate Transactions / Designation E 2600-15 (ASTM Standard Practice E 2600-15); and,
- MSHDA's 2022 Environmental Review Requirements.

The Report was prepared for the exclusive use by the Ann Arbor Housing Commission, City of Ann Arbor, and the Michigan State Housing Development Authority, each of whom may rely on the Report's contents.

A summary of the parcel as provided by the Client and the City of Ann Arbor online information is as follows:

Parcel Number	Address	Details	Owner
09-09-21-302-001	1504, 1506 & 1508	~1.07 Acres Parcel, 3 apartment	City of Ann Arbor
	Broadway	buildings	

Reasonably ascertainable records for the Site extended back to approximately 1902. Data failure occurred prior to that date. Standard historical sources were unable to document the first developed use of the subject property. Local municipal files were limited and/or not reasonably ascertainable.

The subject property was developed for apparent residential/farmstead use prior to redevelopment for multi-family housing circa 1950's. Site uses appear primarily residential in nature. The City Directory listings did identify "trucking" in addition to residential use circa 1937 through 1942. Based on the identification of "trucking" in the City Directory, ECS reviewed the aerial photographs from 1937 through 1949. No obvious evidence of commercial activities were noted (i.e. no evidence of truck parking, no exterior storage, no surface disruption). It is mostly likely that small-scale for-hire trucking operations were based out of the residential property.

In the professional opinion of ECS, an appropriate level of inquiry has been made into the previous ownership and uses of the property consistent with good commercial and customary practice in an effort to minimize liability.

#### This assessment has revealed no evidence of RECs in connection with the Site.

The following items were also identified that do not meet the definition of an REC, but may warrant further discussion.

- Residential dwellings and/or farm structures were formerly located on the subject property. Information pertaining to former basements was not available. Fill material of unknown origin may have been used for backfill material if basements were present.
- The subject property was developed for residential use sometime prior to 1902. Historic heat source is unknown. Heating oil may have been used for heat source.

## Conclusions

ECS has performed an Environmental Site Assessment in conformance with the scope and limitations of ASTM Practice E-1527-13, ASTM Practice E 2600-15 and the Michigan State Housing Development Authority (MSHDA) Environmental Review Guidelines for 2022 of the Broadway Terrace Apartments in Ann Arbor, Washtenaw County, Michigan. Any exceptions to or deletions from this practice are described in the Limitations section of this report.

Evidence or indication of RECs have not been revealed associated with the subject property.

## Section 1.2: Identified Data Gaps

ECS did not identify significant data gaps during the completion of this Phase I ESA, with the exception of the following:

- Requests were made to the City of Ann Arbor Assessing, Building and Fire Departments to review available historical records for the subject parcels. Only limited information was available.
- Reasonably ascertainable records for the subject property extended back to approximately 1902. Data failure occurred prior to that date. Standard historical sources were unable to document the first developed use of the Site.

No other data gaps were identified during the completion of this Phase I ESA. Based on the results of ECS's assessment and additional information gathered, these limiting conditions are not considered to be significant by ASTM standards and ECS was able to draw a conclusion in regard to the prior use of the Site from the sources reviewed.

## Section 1.3: Liens or Activity and Use Limitations

The Client did not report any environmental cleanup liens against the subject property that are filed or recorded under federal, tribal, state, or local law. The Client did provide ECS with a copy of a Title Search issued by Absolute Titel, Inc. dated December 2012. Schedule B, Part II, Exceptions, did not identify any activity and use limitations (AULs), such as engineering controls, land use restrictions or institutional controls, that are in place at the subject property associated with environmental concerns. There is an exception identified associated with the Broadway Historic District Ordinance as record in Washtenaw County Records.

ECS obtained a copy of the current EGLE <u>*Remediation and Redevelopment Division Perfected</u></u> <u><i>Lien List*</u>. There was no information regarding environmental liens encumbering the subject property.</u>

Evaluation of the EGLE Environmental Mapper on line database did not identify AULs associated with the subject property.

The summary presented above is general in nature and should not be considered apart from the entire text of the report, which contains the qualifications, considerations and subject property details mentioned herein. Details of findings and conclusions are elaborated upon in this report.

## **SECTION 2.0: INTRODUCTION**

Environmental Consulting Solutions, LLC (ECS) has completed a Phase I Environmental Site Assessment (ESA) of the Broadway Terrace Apartments located on Broadway Street in Ann Arbor, Washtenaw County, Michigan (hereafter referred to as the "subject property"). This Phase I ESA was conducted in general accordance with:

- The United States Environmental Protection Agency (USEPA) Standards and Practices for All Appropriate Inquiries {(AAI), 40 CFR Part 312};
- Guidelines established by the American Society for Testing and Materials (ASTM) in the *Standard Practice for Environmental Site Assessments: Phase I Environmental Site Assessment Process / Designation E 1527-13* (ASTM Standard Practice E 1527-13);
- ASTM Standard Practice for Vapor Encroachment Screening on Property involved in Real Estate Transactions / Designation E 2600-15 (ASTM Standard Practice E 2600-15); and,
- MSHDA's 2022 Environmental Review Requirements.

## Section 2.1: Purpose

ECS was retained to conduct this Phase I ESA of the Site to assist the Client in a prospective property transaction. The ESA was designed to be consistent with the All Appropriate Inquiries regulations of USEPA and ASTM Standard E1527-13 and to provide the Client an objective, professional opinion of environmental risks, if any, associated with the property through the identification of RECs, to the extent feasible pursuant to the process prescribed in the Standard.

As defined in the ASTM Designation E 1527-13, the term Recognized Environmental Condition means, "..." the presence or likely presence of any hazardous substances or petroleum products in, on, or at a property: (1) due to any release to the environment; (2) under conditions indicative of a release to the environment; or (3) under conditions that pose a material threat of a future release to the environment."

## Section 2.2: Detailed Scope of Services

ECS's scope-of-services is based on its proposal dated July 11, 2022 and authorized July 11, 2022 and the terms and conditions of that agreement. This Phase I ESA included the following:

- A visual survey of the property to identify areas of potential environmental concern. Color photographs taken to document the Site conditions at the time of the reconnaissance are included in this Report.
- A visual observation of neighboring properties or facilities to assess whether surface conditions on these properties may have adverse environmental impact on the Site.
- Historical land use review of the Site back to 1940 or the first developed use, whichever occurred earlier.
- Collection and review of existing published information relating to general geology, hydrogeology, and topographical information for the Site.
- A regulatory agency file search to identify federal and state listed sites of known or potential environmental concerns located within the minimum search distances from the

Site as specified in ASTM E1527-13 and EPA's All Appropriate Inquiry codified in federal regulation - 40 CFR, Part 312.

- Interviews with the Site owner, the owner's representative(s), representatives of the state, county, and local regulatory agencies, or other persons with knowledge of the site.
- Vapor Encroachment Screen (VES).
- Evaluation of compiled information and preparation of a report.

## Section 2.3: Significant Assumptions

ECS assumes the information reviewed in this assessment (including government records and environmental databases, prior ESAs, and historical sources) are reliable and accurate. We also assume all interviewees have responded truthfully and to the extent of their knowledge.

## **Section 2.4: Limitations and Exceptions**

The information gathered for this Phase I ESA is limited to information that is publicly available, obtainable within reasonable time and cost constraints, and is practically reviewable. It is also limited to conspicuous visual indicators encountered during the Site reconnaissance. The ESA interpretations are made within the context of these limitations.

There were no deletions from the ASTM Standard

The findings of this report are valid as of August 9, 2022 subject to the Phase I ESA Limitations listed above.

## Section 2.5: Special Terms and Conditions

To the best of ECS's knowledge, no special terms or conditions apply to the preparation of this Phase I ESA.

## Section 2.6: User Reliance

The Report was prepared for the exclusive use of the Ann Arbor Housing Commission, City of Ann Arbor, and the Michigan State Housing Development Authority, each of whom may rely on the Report's contents.

ECS acknowledges that these parties may rely on the contents and conclusions presented in this report. Unless stated otherwise in writing, ECS makes no other warranty, representation, or extension of reliance upon the findings of this report to any other entity or third party.

## SECTION 3.0: SITE DESCRIPTION

#### Section 3.1: Location and Legal Description

The subject property consists of one parcel of developed land currently operated as Broadway Terrace apartments. The Site is located in Section 21, Township 2 South, Range 6 East, Ann Arbor, Washtenaw County, Michigan.

A summary of the parcel as provided by the Client and the City of Ann Arbor online information is as follows:

Parcel Number	Address	Details	Owner
09-09-21-302-001	1504, 1506 & 1508	~1.07 Acres Parcel, 3 apartment	City of Ann Arbor
	Broadway	buildings	-

The legal description of the subject property is presented in Section 10.6. The table below presents the legal description as obtained from the Client provided ALTA Title Commitment:

#### Legal Description

Lots 66 and 67, according to the Plat of Traver's Addition to the Village (now City) of Ann Arbor, recorded in Liber L of Deeds, Page 36, Washtenaw County Records, also, commencing at the South Y4 comer of Section 21, T2S, R6E, City of Ann Arbor, Washtenaw County, Michigan; thence along the North and South Y4line of the Section North 1 °42' East 1879.23 feet for a Place of Beginning; thence North 75°40'00" West 236.58 feet; thence along the Southeasterly line of Traver's Addition to the City of Ann Arbor, as recorded in Liber L of Deeds, Page 36, Washtenaw County Records, North 57°54' East 267.0 feet to the southeast comer of Lot 67 of Traver's Addition; thence South 32°02'30" East 154.80 feet; thence South 57°54' West 92.68 feet; thence along the North and South Y4line of the Section South 1 °42' West 20.0 feet to the Place of Beginning, being a part of Section 21.

#### Section 3.2: Site and Vicinity Characteristics

The subject property is located in the Northside area of Ann Arbor situated on the south side of Broadway, between Jones Drive and Cedar Bend. Adjoining properties include residential properties and heavy vegetation.

Refer to ECS Figure 2, Aerial Site Map included in Section 10.2, which depicts the general layout of the subject property.

#### **Section 3.3: Current Use of the Property**

The parcel is developed as Broadway Terrace apartments, owned and operated by the City of Ann Arbor.

#### Section 3.4: Descriptions of Structures, Roads and Other Improvements on the Property

There are three apartment structures on the subject property. Each structure is two-stories with brick construction. Due to the sloping topography across the parcel, each of the buildings is designed with a walk-out construction.

Green space and parking adjoins the apartment buildings. A driveway at the northwest corner of the parcel provides vehicle access from Broadway Street.

## **Section 3.5: Current Uses of Adjoining Properties**

Adjoining properties were viewed from the subject property and/or public roadways.

	Adjoining Properties
North	Broadway Street, followed by residential dwellings
South	Trees/heavy vegetation, followed by multi-family residential apartments
East	Residential property with a barn fronting Broadway Street, trees/heavy vegetation.
West	Residential property fronting Broadway Street, trees/heavy vegetation

No obvious visual evidence of any potential environmental concerns were noted on any of the adjoining properties as observed from the property boundaries.

## SECTION 4.0: USER PROVIDED INFORMATION

ECS provided the User with a copy of MSHDA's User's Environmental Questionnaire and Disclosure Statement. Jennifer Hall, representing the City of Ann Arbor Housing Commission, provided a completed questionnaire dated July 15, 2022.

## Section 4.1: Title Records

A chain of title or title abstract was not provided.

The User did provide ECS with a copy of an ALTA Commitment for Title Insurance dated October 28, 2021 issued by Absolute Title, Inc. Current property owner was identified as the City of Ann Arbor.

#### Section 4.2: Environmental Liens or Activity and Use Limitations

The Client did not report any environmental cleanup liens against the property that are filed or recorded under federal, tribal, state, or local law. The Client did provide ECS with a copy of a Title Search issued by Absolute Titel, Inc. dated December 2012. Schedule B, Part II, Exceptions, did not identify any activity and use limitations (AULs), such as engineering controls, land use restrictions or institutional controls, that are in place at the subject property associated with environmental concerns. There is an exception identified associated with the Broadway Historic District Ordinance as recorded in Washtenaw County Records.

ECS obtained a copy of the current EGLE <u>*Remediation and Redevelopment Division Perfected*</u> <u>*Lien List*</u>. There was no information regarding environmental liens encumbering the subject property.

Evaluation of the EGLE Environmental Mapper on line database did not identify any AUL on the subject property.

#### Section 4.3: Specialized Knowledge of the User

The User did not report any other specialized knowledge or experience that is material to identifying recognized environmental conditions in connection with the subject property.

#### Section 4.4: Commonly Known or Reasonably Ascertainable Information

The User did not report knowledge of any commonly known or reasonably ascertainable information within the local community that is material to RECs in connection with the Site.

#### Section 4.5: Valuation Reduction for Environmental Issues

The User did not report knowledge of, or reason to anticipate, a reduction in the value of the property for environmental issues. Ms. Hall did note transfer of ownership for \$1 from City of Ann Arbor to Ann Arbor Housing Commission.

# Section 4.6: Reason for Performing this Phase I ESA

According to the client, this Phase I ESA was conducted to fulfill due diligence requirements associated with a prospective property transfer as well as MSHDA requirements associated with potential MSHDA funding.

#### Section 4.7: Other

No other information was provided by the User.

## SECTION 5.0: RECORDS REVIEW

#### Section 5.1: Standard Environmental Record Sources

ECS retained Environmental Data Resources Inc. (EDR) to provide current environmental database information compiled by a variety of federal and state regulatory agencies. A copy of the database report is included in Section 10.5. The purpose of obtaining this data was to evaluate potential environmental risks associated with the Site, adjoining sites, and other sites that are within varying distances of up to one mile from the Site.

## Section 5.1.1: Site and Occupant Listings

The EDR Report does not identify the subject property in any of the database listings.

## Section 5.1.2: Adjoining and Nearby Sites

The review of the referenced databases considered the potential or likelihood of contamination from adjoining and nearby sites. Only those sites that are judged to present a potential environmental risk to the subject property and/or warrant additional clarification are further evaluated.

With respect to the Standard Environmental Records reviewed and the additional environmental records reviewed, there were a total of 48 federal, state or tribal listings identified within their respective search distances. A breakdown of properties identified within various search distances from the subject property is as follows:

Number o		OR Radius Map Repo within search distan		t Property
<1/8 mile	1/8 to ¼ mile	¼ to ½ mile	½ to 1 mile	> 1 mile
3	0	30	15	0

ECS further reviewed the EDR database lightbox online tool for sites identified within 500 feet from the subject property. No nearby properties were identified. Based on the obvious topographic gradient in the area of the subject property, ECS also evaluated the locations of potentially upgradient properties. Four properties were identified to the northeast of the subject property, at distances greater than 2,500 feet. Based on the distance from the site, the listings located in an upgradient direction do not appear to present the potential to negatively impact the subject property.

ECS eliminated the remaining properties listed in the EDR database from further consideration based the separation distance and down or cross gradient locations. Therefore, the remaining properties are unlikely to significantly impact the Site.

## Section 5.1.3: Orphan Sites

Four Orphan Sites were listed in the EDR Radius Report database. ECS was able to further evaluate the location of the orphan sites. Based on the distance from the subject property, these sites do not appear to present a concern to the subject property.

## Section 5.2: Additional Environmental Records Sources

#### Section 5.2.1: Municipal Records

ECS submitted a Freedom of Information Act (FOIA) request to the City of Ann Arbor to receive and/or review the historical and current Assessing, Building and Fire Department records for the parcel. ECS also reviewed the current on-line municipal documentation. On August 3, 2022, a response was received from the City of Ann Arbor City Clerk. A current assessing record card was provided, as well as a limited amount of historic records.

A review of the available municipal documentation indicated the following:

- Historic record cards identified former private ownership with a transfer to the City of Ann Arbor in June 1968. Assessment summary identified the property as exempt from 1970.
- A year built date of 1956 was identified associated with the apartments. Heat source for the apartments was listed as forced air gas.
- Fire Department records provided did not note any obvious environmental concerns.
- A link to the online Building Department permits was provided; permits were electrical, plumbing and mechanical in nature (no environmental concerns noted).
- A link to the online Building Plans was provided; plans included renovations to existing apartments (no environmental concerns noted).

Copies of available municipal records are provided in Section 10.6.

## Section 5.2.2: Zoning Department Records

ECS reviewed the Ann Arbor online interactive Zoning Map providing general property details. The subject property parcel zoning is identified as R4B – Multiple Family Dwellings. Adjoining properties include R2A – Two Family Dwellings and R4A – Multiple Family Dwellings.

## **Section 5.2.3: Previous Site Investigations**

ECS was not provided with any previous site investigations.

Based on the EDR Radius Map report, the subject property and nearby properties were not listed, hence a FOIA request to EGLE for records was not warranted.

## Section 5.3: Physical Setting Source(s)

The United States Geological Survey Division (U.S.G.S.) 7.5-Minute Topographic Map of the Ann Arbor East, Michigan Quadrangle for the subject property was reviewed in accordance with the ASTM standards (ECS Figure 1). Based on the topographic map, the subject property is situated on a gradient that slopes to the southwest, with elevations from approximately 840 to 800 feet above mean sea level.

ECS evaluated the EGLE GeoWebFace online resource) for geological information regarding the property (http://ww2.deq.state.mi.us/GeoWebFace/). According to the EGLE GeoWebFace

database, in this area of Washtenaw County, bedrock geology is composed of Coldwater Shale. Quaternary geology consists of glacial outwash sand and gravel and postglacial alluvium.

ECS also evaluated dominant soil composition in the area of the subject property as reported in the EDR Radius Report. The soils were identified as "Houghton" soils; mucky soils that are very poorly drained.

## Section 5.4: Historical Use Information on the Property

### Section 5.4.1: Aerial Photographs for the Site

Aerial photographs of the subject property and surrounding area, provided by EDR from 1937-2016, were reviewed. A summary of the aerial photographs is provided below.

Year	Aerial Photograph Description
1937 - 1955	The subject property appears to be developed with one or more structures fronting
	Broadway Street. The subject property appears to be residential and/or farmstead.
1962	The subject property is developed with three apartment buildings (same configuration as the present) and associated parking.
	The present) and associated parking.
1969-2016	No significant changes are noted.

Except as discussed, the scale and resolution of the aerial photographs limited observation of special site features, such as relief, areas of staining, soil disturbances or areas of outdoor storage.

The subject property was developed sometime prior to 1937. Type of historic use is unable to be confirmed, but appears to be residential and/or farmstead in nature. The subject property was developed for multi-family apartments sometime between 1955 and 1962.

A copy of the aerial photographs is presented in Section 10.4.

## Section 5.4.2: Historical Sanborn Maps for the Site

Sanborn Fire Insurance Maps of the subject property were requested from EDR. The subject property was located in an unmapped area.

A copy of the Sanborn Map Report is presented in Section 10.4.

## Section 5.4.3: Local Street Directories for the Site

ECS retained EDR to conduct a search of local street directories for the parcel addresses. Historic city directories from 1932 through 2017 were evaluated. Historic city directory sources included the EDR Digital Archive and Polk's City Directory.

Year	City Directory Listings	
1932	Residential	
1937-1942	Mixed use residential and trucking	
1947-1955	Residential	
1960-2017	Residential apartments	

The listings in the City Directory resources identified the subject property was residential as early as 1932. The subject property was also the base of a trucking business from 1937-1942. The property was redeveloped as multi-family apartments between 1955 and 1960.

Based on the identification of "trucking" in the City Directory, ECS reviewed the aerial photographs from 1937 through 1949. No obvious evidence of commercial activities was noted (i.e. no evidence of truck parking, no exterior storage, no surface disruption). It is mostly likely that small-scale for-hire trucking operations were based out of the subject property.

A copy of the City Directory abstract is presented in Section 10.4.

## Section 5.4.4: Topographic Maps for the Site

Historical topographic maps of the subject property and surrounding area, were provided by EDR. The topographic maps depicted the following:

- 1902-1908: The subject property is located to the northeast of downtown Ann Arbor, north of the Huron River. The subject property is depicted as developed with a small structure fronting Broadway Street. The topography is sloping to the southwest, towards the nearby river.
- 1965-1983: The subject property is depicted as urban land development (shaded pink).
- 2014-2019: The most recent topographic maps do not depict any buildings or structures.

No indications of obvious RECs were identified on the historical topographic maps reviewed. Copies of the historical topographic maps in presented in Section 10.4.

## Section 5.5: Historical Use Information on the Adjoining Properties

#### Section 5.5.1: Aerial Photographs for the Adjoining Properties

Aerial photographs of the adjoining properties, provided by EDR from 1937-2016, were reviewed. The aerial photographs indicated that the surrounding area was heavily developed sometime prior to 1937.

Year	Aerial Photograph Description			
1937-1955	The adjoining properties along Broadway Street are developed. Type of uses are difficult			
	to discern, but appear to be primarily residential and/or farmsteads.			
1962	The adjoining properties along Broadway Street remain residential in nature. Apartments			
	are developed southwest of the subject property.			
1969	No significant changes are noted. Additional apartments are developed to the southeast.			
1973	Adjoining properties are residential (single and multi-family) with areas of heavy			
	vegetation.			
1978-2016	No significant changes.			

Based on the scale of the photographs, details regarding historic site uses are limited. The adjoining properties along Broadway street appear residential in nature. No evidence of non-residential uses was noted (i.e. no evidence of exterior parking, storage areas, etc.).

A copy of the aerial photographs is presented in Section 10.4.

#### Section 5.5.2: Historical Sanborn Maps for the Adjoining Properties

Sanborn Fire Insurance Maps for the area were requested from EDR. According to EDR, the area is unmapped.

A copy of the Sanborn Map Report is presented in Section 10.4.

#### Section 5.5.3: Local Street Directories for the Adjoining Properties

ECS retained EDR to conduct a search of local street directories for the adjoining properties. Historic city directories from 1932 through 2017 were evaluated. Historic city directory sources included the EDR Digital Archive and Polk's City Directory. Adjoining addresses along Broadway Street were evaluated.

	City Directory Listings – Adjoining Properties			
Year	Adjoining West (1448)	Adjoining North (1501-1509)	Adjoining East (1510-1520)	
1932	Residential	Mixed use residential and trucking	Mixed use residential and fruit grower	
1937	Mixed use residential and trucking	Mixed use residential and trucking	Residential	
1942	Mixed use residential and trucking	Residential	Residential	
1947-1951	Mixed use residential and trucking	Mixed use residential and trucking	Residential	
1955	Residential	Residential	Residential	
1960	Mixed use residential and White Plastering Co.	Mixed use residential and trucking	Residential	
1964	Residential	Mixed use residential and trucking	Residential	
1969	Not Listed	Mixed use residential and trucking	Residential	
1974	Residential	Mixed use residential and trucking	Residential	
1979-1995	Residential	Residential	Residential	
2000	Residential	Not Listed	Residential	
2005-2017	Residential	Residential	Residential	

The listings in the City Directory resources identified adjoining properties were residential use as early as 1932. The adjoining properties were also the base of trucking business(es), a fruit grower and a plastering company.

Similar to the subject property, some non-residential occupations were listed with residential use. Further evaluation of the aerial photographs indicated that no evidence of commercial type orchards were noted on the adjoining property to the east, and no obvious evidence of commercial activities were noted associated with trucking (i.e. no evidence of truck parking, no exterior storage, no surface disruption). A copy of the City Directory abstract is presented in Section 10.4.

#### Section 5.5.4: Topographic Maps for the Adjoining Properties

Historical topographic maps of the surrounding area, provided by EDR. The topographic maps depicted the following:

- 1902-1908: The subject property is located to the northeast of downtown Ann Arbor, north of the Huron River. The adjoining properties are depicted as developed with small structures fronting Broadway Street. The topography is sloping to the southwest, towards the nearby river.
- 1965-1983: The adjoining properties are depicted as urban land development (shaded pink).
- 2014-2019: The most recent topographic maps do not depicted any buildings or structures.

No indications of obvious RECs were identified on the historical topographic maps reviewed. Copies of the historical topographic maps in presented in Section 10.4.

## SECTION 6.0: SITE RECONNAISSANCE

#### Section 6.1: Methodology and Limiting Conditions

The site reconnaissance was completed in a meander and search pattern and consisted of visual and/or physical observations of the subject property and improvements, adjoining properties as viewed from the site boundaries, and the surrounding area based on visual observations made from adjacent public thoroughfares.

Julie Pratt of ECS conducted the site reconnaissance on July 19, 2022. At the time of the site reconnaissance, weather conditions were sunny with warm temperatures. Photographs taken during the reconnaissance of the subject property are presented in Section 10.3.

No significant portions of the subject property were inaccessible or excluded from this survey with the following exceptions:

• The basement utility/mechanical room(s) was unable to be unlocked at the time of the site visit.

Based on the results of ECS's assessment and additional information gathered, this limiting condition is not considered to be significant.

#### Section 6.2: General Site Setting

The subject property is located in the Northside area of Ann Arbor situated on the south side of Broadway, between Jones Drive and Cedar Bend. Adjoining properties include residential properties and heavy vegetation.

#### **Section 6.3: Exterior Observations**

There are three apartment structures on the property, surrounded by areas of grass, landscaping and paved parking. There is an obvious topographic gradient across the property, sloping in a southwesterly direction.

ECS did not observe evidence of illicit dumping and debris across the site, such as tires, household trash and/or building debris.

No ponds, or lagoons were identified on the Site during the site reconnaissance.

ECS did not observe any obvious evidence of PCB containing equipment or transformers on the Site.

ECS did not observe any evidence of USTs (i.e. fill ports, vent pipes, etc.), ASTs, or chemical storage containers during the site reconnaissance. No stained soil or obvious evidence of leaks or spills was observed.

Photographs are included in Appendix 10.3.

#### **Section 6.4: Interior Observations**

The property is developed with three apartment buildings. One vacant apartment unit was accessed to confirm typical apartment residential use. The only community area identified was a laundry room located in the basement of the 1506 building. The laundry room included coin operated washers/dryers and a laundry sink.

Access to the utility/mechanical room(s) was unavailable; the area was unable to be unlocked at the time of the site visit.

#### **SECTION 7.0: INTERVIEWS**

#### **Section 7.1: Interview with Owner**

ECS provided a questionnaire to the Client for completion by an owner/operator representative. Ms. Jennifer Hall completed the questionnaire representing Ann Arbor Housing Commission (AAHC) as Manager of the property.

#### Section 7.2: Interview with "Key Site Manager"

Ms. Hall indicated that the AAHC has managed the property since 1968. Questions were answered by Ms. Hall as "no" or "unknown". No obvious environmental concerns were noted.

Prior ownership was identified as Gordon and Betty Schott & DV & Mary Lighthammer; years of ownership was unknown, noting the apartments were built in 1956. The City of Ann Arbor has owned the property from 1968 to the present.

#### **Section 7.3: Interview with Occupants**

Occupants were not interviewed.

#### Section7.4: Interview with Local Government Officials

Interviews with local government officials were summarized in previous sections and in the paragraphs below and on the following page.

#### Section 7.4.1: Local Fire Department

ECS submitted a FOIA request to the City of Ann Arbor regarding records available for the subject property. Limited information was provided by the Fire Department; no environmental concerns were noted.

#### Section 7.4.2: Local Health Department

ECS submitted a FOIA request to the Washtenaw County Health Department. As of the date of this report, a response has not been received.

#### **Section 7.5: Interview with Others**

No other interviews were conducted.

## **SECTION 8.0: EVALUATION AND REPORT PREPARATION**

#### **Section 8.1: Findings**

In the professional opinion of ECS, an appropriate level of inquiry has been made into the previous ownership and uses of the property consistent with good commercial and customary practice in an effort to minimize liability.

The subject property was developed for apparent residential/farmstead use prior to redevelopment for multi-family housing circa 1950's. Site uses appear primarily residential in nature. The City Directory listings did identify "trucking" in addition to residential use circa 1937 through 1942. Based on the identification of "trucking" in the City Directory, ECS reviewed the aerial photographs from 1937 through 1949. No obvious evidence of commercial activities were noted (i.e. no evidence of truck parking, no exterior storage, no surface disruption). It is mostly likely that small-scale for-hire trucking operations were based out of the residential property.

#### This assessment has revealed no evidence of RECs in connection with the Site.

The following items were also identified that do not meet the definition of an REC, but may warrant further discussion.

- Residential dwellings and/or farmstead structures were formerly located on the Site. Information pertaining to former basements was not available. Fill material of unknown origin may have been used for backfill material if basements were present.
- The Site was developed for residential use sometime prior to 1902. Historic heat source is unknown. Heating oil may have been used for heat source.

## Section 8.2: Opinion

ECS has performed an Environmental Site Assessment in conformance with the scope and limitations of ASTM Practice E-1527-13, ASTM Practice E 2600-15 and the Michigan State Housing Development Authority (MSHDA) Environmental Review Guidelines for 2022 of the Broadway Terrace Apartments on Broadway Street in Ann Arbor, Washtenaw County, Michigan. Any exceptions to or deletions from this practice are described in the Limitations section of this report.

Evidence or indication of RECs have not been revealed associated with historical operations at the subject property.

#### Section 8.3: Additional Investigation

No further assessment appears warranted at this time.

## Section 8.4: Data Gaps

ECS did not identify or encounter any instances of significant data gaps during the course of this ESA. The absence of complete documentation from the municipal Assessing, Building and Fire Departments are limiting conditions, but ECS was able to draw a conclusion in regard to the prior

use of the Site from the sources reviewed.

No significant portions of the Site were inaccessible or excluded from this survey with the following exceptions:

- Reasonably ascertainable records for the Site extended back to approximately 1902. Data failure occurred prior to that date. Standard historical sources were unable to document the first developed use of the Site.
- Access to the utility/mechanical room was locked at the time of the site visit.

Based on the results of ECS's assessment and additional information gathered, this limiting condition is not considered to be significant.

#### Section 8.5: Conclusions

ECS has performed an Environmental Site Assessment in conformance with the scope and limitations of ASTM Practice E-1527-13, ASTM Practice E 2600-15 and the Michigan State Housing Development Authority (MSHDA) Environmental Review Guidelines for 2022 of the Broadway Terrace Apartments on Broadway Street in Ann Arbor, Washtenaw County, Michigan.

Any exceptions to or deletions from this practice are described in the Limitations section of this report.

Evidence or indication of RECs have not been revealed associated with the historical uses at the subject property or adjoining properties.

## **Section 8.6: Additional Services**

No additional services were included in the scope of work for this Phase I ESA.

## Section 8.7: Deviations

ECS did not deviate from ASTM Standard Practice E 1527-13 or MSHDA's 2022 Environmental Review Requirements when performing this Phase I ESA.

## Section 8.8: References

The information contained in this report reflects that obtained from the following sources:

- Reconnaissance/walk-through of the Site conducted on July 19, 2022;
- Interviews (through written and verbal correspondence) with Ms. Jennifer Hall, representing the User/Client.
- Review of aerial photography obtained from Environmental Data Resources, Inc. (EDR)
- Review of Sanborn Fire Insurance Maps obtained from EDR
- Review of City Directory Listings obtained from EDR
- Review of reasonably ascertainable records from the City of Ann Arbor

- Review of United States Geological Survey Division (U.S.G.S.) Topographic Maps obtained from Environmental Data Resources, Inc. (EDR)
- Review of the EGLE online resources
- Review of federal and state regulatory records as part of the ASTM Standard Environmental Record Sources, provided by EDR.
- Review of Vapor Encroachment as part of the services provided by EDR

## Section 8.9: Signature of Environmental Professional(s)

We declare that, to the best of our professional knowledge and belief, we meet the definition of *Environmental professional* as defined in §312.10 of 40 CFR 312 and we have the specific qualifications based on education, training, and experience to assess a property of the nature, history, and setting of the Site.

We have completed the all appropriate inquires in conformance with the standards and practices set forth in 40 CFR Part 312.

Andrew J. Foerg, CPG President

Yulie Pratt Senior Project Professional

## Section 8.10: Qualification(s) of Environmental Professional(s)

The qualifications of the environmental professionals are outlined on the profiles presented in Section 10.8.

## **SECTION 9.0: NON-SCOPE CONSIDERATIONS**

## Section 9.1: Friable and Non-friable Asbestos Containing Materials (ACMs)

A limited Asbestos-Containing Materials Inspection Report dated November 11, 2013 was provided by the Client. ASTI Environmental (ASTI) conducted an inspection of all units at the property in October 2013. According to the report, the ACM inspection was done in accordance with the National Emissions Standards for Hazardous Air Pollutants (NESHAP) requirements and ASTME2356-10 Standard Practice for Comprehensive Building Asbestos surveys. Based on the results of the ACM inspection completed, no materials were identified as ACM.

A copy of the ACM report is included as an attachment in Section 10.7.

## Section 9.2: Lead-Based Paint

A Lead-Based Paint Inspection Report dated March 2016 was provided by the Client. ASTI conducted a Lead-Based Paint (LBP) inspection in accordance with HUD Guidelines for the Evaluation and Control of Lead-Based Paint Hazards in Housing (2012) and the Michigan Lead Hazard Control Rules. The results of the inspection indicated the property contains LBP, including some LBP hazards. ASTI recommendations included the preparation of an O&M Plan along with recommendations for abatement and/or interim controls.

Documentation pertaining to LBP abatement is required.

A copy of the LBP Inspection report is included as an attachment in Section 10.7.

## Section 9.3: Radon

The Site is located Washtenaw County. The EGLE Radon Map by County identifies Washtenaw County as having 38% of homes tested equal to or above 4pCi/L guidance. Refer to Section 10.7 for the EGLE Radon Map by County.

ASTI also conducted radon testing at the subject property. The testing was conducted in accordance with HUD Notice 2013-03 guidelines and the American Association of Radon Scientists and Technologists (AARST), ANSI/MAMF-2102, Protocol for Conducting Radon and Radon Decay Product Measurements in Multifamily Buildings.

Testing was conducted in 25% of the apartment units and included one duplicate analysis. Testing was conducted in March 2016. Test results revealed each result was below the EPA action level of 4.0 pCi/L.

A copy of the radon testing is included as an attachment in Section 10.7.

#### Section 9.4: Special Flood Hazard Area

The subject property is not located within a Special Flood Hazara Area. A copy of the existing FEMA Flood hazard map, including Community Panel Number is included in Section 10.7.

#### Section 9.5: Wetlands

No wetlands are located on the subject property. A copy of the wetlands information is included in Section 10.7.

## Section 9.6: Electromagnetic Fields

Power transmission lines in close proximity to the subject property were not identified by ECS during site reconnaissance. ECS further evaluated online GIS mapping and did not identify power transmission lines in close proximity to the subject property.

ECS did not observe any current building-mounted cell phone antennae arrays on the property buildings. ECS is not aware of proposed plans for any building mounted cell phone arrays. Should an array be proposed, documentation (Radio Frequency Safety Study) will be required demonstrating compliance with FCC requirements.

## Section 9.7: High Pressure Buried Gas Lines

High pressure buried gas lines were not identified by ECS during site reconnaissance. ECS further evaluated the National Pipeline Mapping System (NPMS) and did not identify high pressure buried gas lines within 1,000 feet of the subject property.

#### Section 9.8: Noise Analysis

A noise analysis is required for sites located within: 1) 1,000 feet of a limited access highway or "busy roadway" (see definition), or 2) 3,000 feet of a railroad line, or 3) 15 miles of a civil or military airport. The noise analysis was completed following the procedures contained in the "HUD Noise Guidebook".

SEMCOG online resources for Average Daily Trips (ADT) were evaluated; two busy roadways (roads with reported road counts) were identified within 1,000 feet of the Site. Please note that based on the location of the subject property in a heavily developed area (no line of site to the roadways), as well as topography of the area, the two roadways are not a source at the subject property.

ECS searched for civil and/or military airports within 15 miles of the Site. ESC also evaluated the Michigan list of NPIAS Airports (National Plan of Integrated Airport Systems) for further information. No military airports were located within 15 miles of the project. Three airports were identified within 15 miles from the Site.

Airport	Distance	Contour Available	Noise Source
Ann Arbor Municipal	4.7 Miles	Yes	No
Willow Run	10.2 Miles	Yes	No
Belleville	12.4 Miles	No	No

Based on the distance and noise contours available, airport noise is not a source at the Site. Noise contours were not available for the smaller airports, however, based on the size and configuration of the airports and comparison to available contour maps, airport noise should not be a concern at the Site.

Two railroads were identified within 3,000 feet of the Site. Please note that based on the location of the subject property in a heavily developed area (no line of site to the railroads), as well as topography of the area, the railroads do not appear to be a noise source at the subject property.

As the project is already developed, it is encouraged that noise attenuation measures be utilized during modernization and/or rehabilitation of the apartments.

## Section 9.9: Assessment of Potential Vapor Encroachment Conditions (VECs)

ECS completed a Tier I and non-invasive Tier II Vapor Encroachment Screen (VES) of the target property. The Tier I and non-invasive Tier II VES was conducted in general accordance with the guidelines established by the American Society for Testing and Materials (ASTM) in the *Standard Practice for Assessment of Vapor Intrusion into Structures on Property Involved in Real Estate Transactions Designation E 2600-10* (ASTM Standard Practice E 2600-10).

The purpose of the VES was to determine if potential Vapor Encroachment Concerns (pVECs) or Vapor Encroachment Concerns (VECs) exist in association with the target property. ASTM's Standard Practice E 2600-10 defines the term VEC as the presence or likely presence of any contaminant of concern (COC) in the indoor air environment of existing or planned structures on a property caused by the release of vapor from contaminated soil or groundwater either on the property or within close proximity to the property, at a concentration that presents or may present an unacceptable health risk to occupants. A VEC can be further defined as any COC within 100 feet for soil impacts or ground water impacts of an existing/planned structure or to the target property boundary if there are no planned structures.

The scope of this Tier I VES included a review of the geologic, hydrologic, hydrogeologic, topographic maps, aerial photography, city directories, Sanborn Fire Insurance Maps, a review of previous site investigations, regulatory databases and other pertinent data obtained during the preparation of the Phase I.

The Tier II component of this VES included the use of professional judgment for additional nearby properties outside of the scope of a typical Phase I records review. No subsurface investigation of the property was undertaken as part of this Tier I and non-invasive Tier II VES.

ECS performed an initial search of all ASTM E 2600-10 standard government record databases and EDR proprietary historical records related to former dry cleaners, gas stations and manufactured gas plants within the 1/3-mile maximum distance defined in ASTM E 2600-10 for COC-contaminated sites. The initial screen for pVECs within the default Area of Concern (AOC) did identify pVECs.

ECS further evaluated the VECs. Each of the pVECs were identified at distances ranging from 600 to 1,700 feet from the subject property, and at locations downgradient from the subject property. The potential for vapor encroachment from an offsite property appears minimal.

## Section 9.10: USTs and ASTs

There are no known USTs or ASTs identified on the Site.

ECS evaluated the Environmental Database Reports specific to ASTs located in the vicinity of hazardous industrial operations handling fuel or chemicals of an explosive or flammable nature. ASTs were not identified within ¼ mile of the subject property.

As the project is already developed and the project does not include new construction or rehabilitation that will increase residential densities or conversion, the subject property is in compliance with HUD explosive and flammable hazards.

#### Section 9.11: Development Site Plan Requirements

There are no proposed development site plans. Figures 2 and 3 provide an aerial map and survey map, respectively, depicting current site features.

#### **SECTION 10.0: APPENDICES**

#### Section 10.1: Site Location Map

The Site Location Map is presented as Figure 1 in Section 10.1.

#### Section 10.2: Site Plan

An Aerial Site Map is presented as Figure 2 in Section 10.2 A Survey Map is presented as Figure 3 in Section 10.2

#### Section 10.3: Site Photographs

The Site Photographs are presented in Section 10.3.

#### Section 10.4: Historical Research Documentation

The following historical research documentation is presented in Section 10.4: Aerial Photographs Historical Sanborn Maps City Directory Report Topographic Maps

#### Section 10.5: Regulatory Records Documentation

The Environmental Database Report is presented in Section 10.5.

#### **Section 10.6: Interview Documentation**

The following documentation is presented in Section 10.6:

The User Disclosure Statement Owner/Operator Questionnaire Title Documentation and legal description Municipal Documentation

#### Section 10.7: Special Contractual Conditions between User and EP

The following non-scope documentation was completed and is presented in Section 10.7.

ACM Inspection Report LBP Inspection Report Radon Testing FEMA FIRMette Wetlands Map NPMS map

#### Section 10.8: Qualifications of the Environmental Professionals

The profile of the EP involved in this Phase I ESA is presented in Section 10.8.

#### Section 10.9: MSHDA Phase I Letter of Reliance

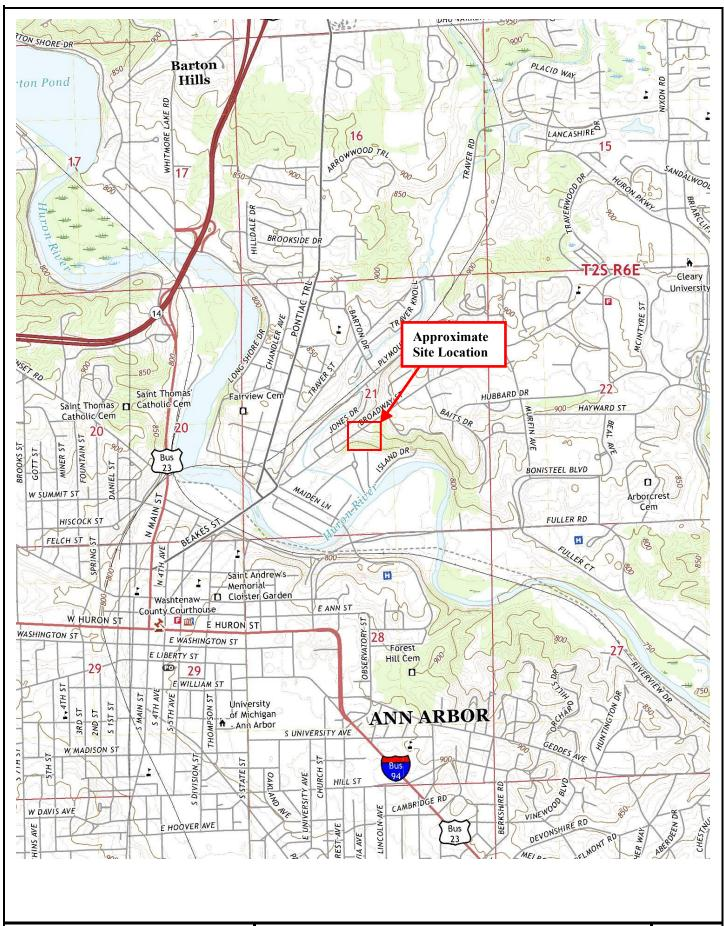
The MSHDA Phase I Letter of Reliance is presented at the beginning of this Report and in Section 10.9.

#### Section 10.10: Environmental Professional Insurance Certificates

The Professional Liability Insurance Certificate and signed proposal are presented in Section 10.10.

SECTION 10.1

Figure 1: Site Location Map



environmental consulting solutions

Figure 1: Site Location Map

1504-1508 Broadway Ann Arbor, Michigan ECS Project A108-0016 Source: Ann Arbor East 2019 USGS Maps



# SECTION 10.2

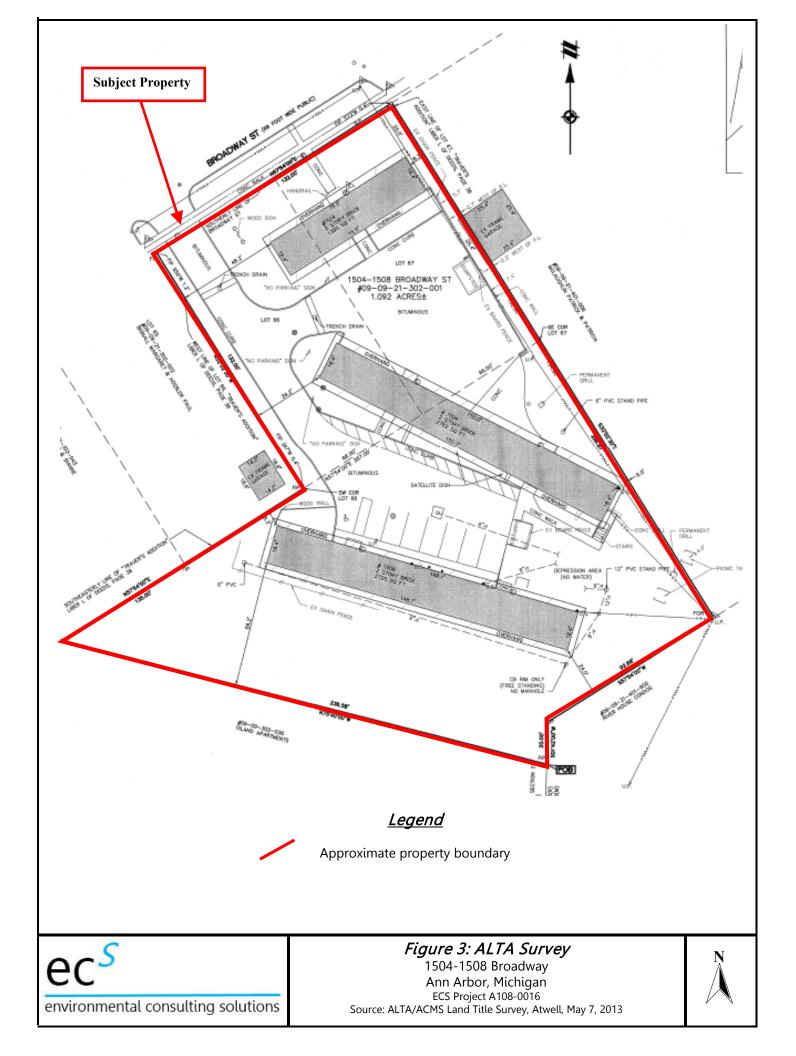
Figure 2: Aerial Site Map Figure 3: Survey Map





*Figure 2: Aerial Site Map* 1504-1508 Broadway Ann Arbor, Michigan ECS Project A108-0016 Source: Ann Arbor GIS Parcel Viewer





**SECTION 10.3** 

Site Photographs



Photograph 1: View from the entrance fronting Broadway.



Photograph 2: View of north building (1504) fronting Broadway.





Photograph 3: Side elevation (northeast) of building 1504 (adjoining barn in background).



Photograph 4: View from Broadway looking southeast towards 1506 and 1508.





Photograph 5: View of the west/south 1504 building elevation.



Photograph 6: View of the central apartment building 1506 and adjoining parking.





Photograph 7: View looking across the north parking area.



Photograph 8: View looking northwest along the 1506 north building elevation (adjoining heavy vegetation).

C	
ec	
environment	al consulting solutions



Photograph 9: Towards the east corner of the property looking south towards building 1508.



Photograph 10: Near the east corner of the property looking west across the site.

environmental consulting solutions		Project: A108-0016 Photos taken: July 19, 2022 Taken by: J. Pratt	Site Photographs (Page 5 of 11)
------------------------------------	--	---	------------------------------------



Photograph 11: Looking west across the rear of building 1508 (south building elevation).



Photograph 12: View of the north building elevation of 1508.





Photograph 13: Looking east across the parking area between 1506 (left) and 1508 (right).



Photograph 14: Rear of building 1508 (southern building elevation).





Photograph 15: Near the southwest corner looking north.



Photograph 16: Interior view, vacant apartment unit.



Photograph 17: Interior view, vacant apartment unit.



Photograph 18: Interior view community laundry room.



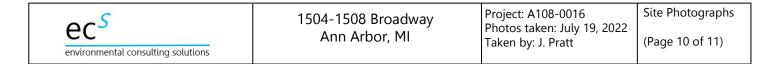
Inter



Photograph 19: Residential dwellings along Broadway.



Photograph 20: Adjoining barn and residential property to the east on Broadway.





Photograph 21: View of heavy vegetation and topographic gradient to the south.

environmental consulting solutions	1504-1508 Broadway Ann Arbor, Ml	Project: A108-0016 Photos taken: July 19, 2022 Taken by: J. Pratt	Site Photographs (Page 11 of 11)
------------------------------------	-------------------------------------	---	-------------------------------------

## **SECTION 10.4**

Aerial Photographs Historical Sanborn Maps City Directory Report Topographic Maps

### **Broadway Terrace**

1504-1506 Broadway Ann Arbor, MI 48105

Inquiry Number: 7055670.8 July 18, 2022

# **The EDR Aerial Photo Decade Package**



6 Armstrong Road, 4th floor Shelton, CT 06484 Toll Free: 800.352.0050 www.edrnet.com

## EDR Aerial Photo Decade Package

#### Site Name:

#### Client Name:

07/18/22

Broadway Terrace 1504-1506 Broadway Ann Arbor, MI 48105 EDR Inquiry # 7055670.8

#### Environmental Consulting Solutions, LLC 523 W. Sunnybrook Drive Royal Oak, MI 48073 Contact: Julie Pratt



Environmental Data Resources, Inc. (EDR) Aerial Photo Decade Package is a screening tool designed to assist environmental professionals in evaluating potential liability on a target property resulting from past activities. EDR's professional researchers provide digitally reproduced historical aerial photographs, and when available, provide one photo per decade.

Search	h Results:		
<u>Year</u>	Scale	Details	Source
2016	1"=500'	Flight Year: 2016	USDA/NAIP
2012	1"=500'	Flight Year: 2012	USDA/NAIP
2009	1"=500'	Flight Year: 2009	USDA/NAIP
2006	1"=500'	Flight Year: 2006	USDA/NAIP
2000	1"=500'	Acquisition Date: April 25, 2000	USGS/DOQQ
1993	1"=500'	Flight Date: April 23, 1993	USDA
1987	1"=500'	Flight Date: June 05, 1987	USDA
1983	1"=500'	Flight Date: May 05, 1983	USDA
1978	1"=500'	Flight Date: June 28, 1978	USDA
1973	1"=500'	Flight Date: December 01, 1973	USGS
1969	1"=500'	Flight Date: March 19, 1969	USDA
1962	1"=500'	Flight Date: April 18, 1962	DTE
1955	1"=500'	Flight Date: September 12, 1955	USDA
1949	1"=500'	Flight Date: April 29, 1949	DTE
1940	1"=500'	Flight Date: October 09, 1940	USDA
1937	1"=500'	Flight Date: July 05, 1937	USDA

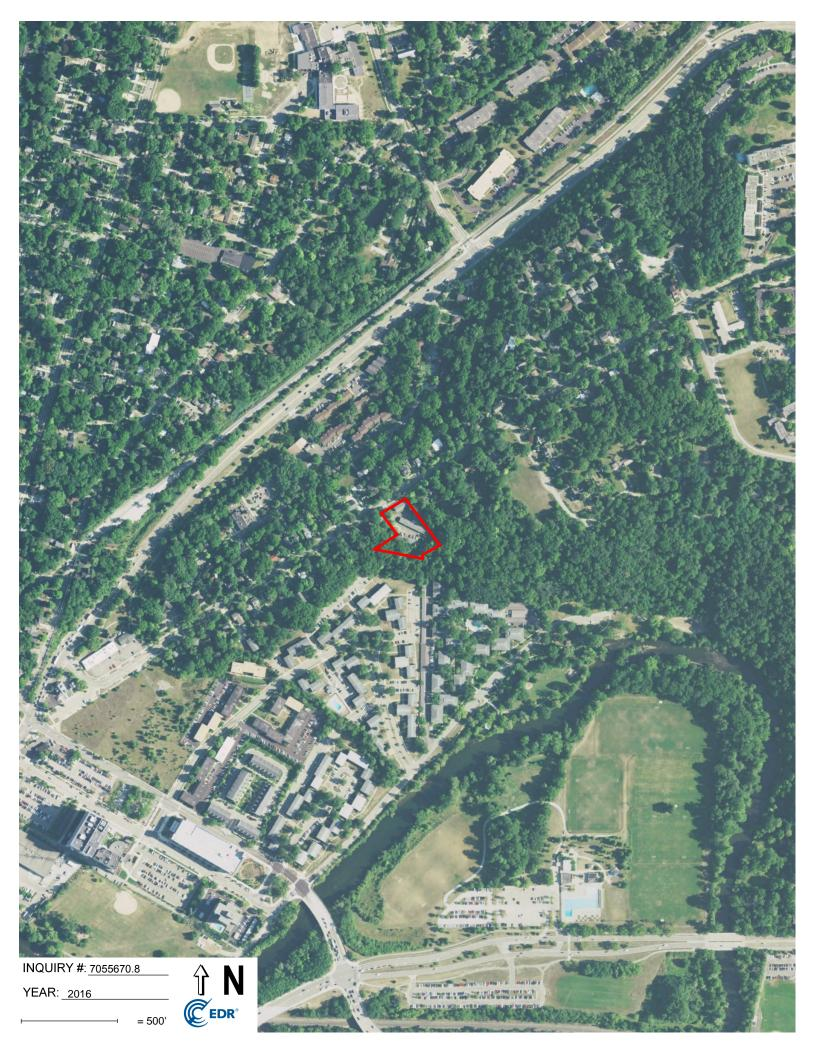
When delivered electronically by EDR, the aerial photo images included with this report are for ONE TIME USE ONLY. Further reproduction of these aerial photo images is prohibited without permission from EDR. For more information contact your EDR Account Executive.

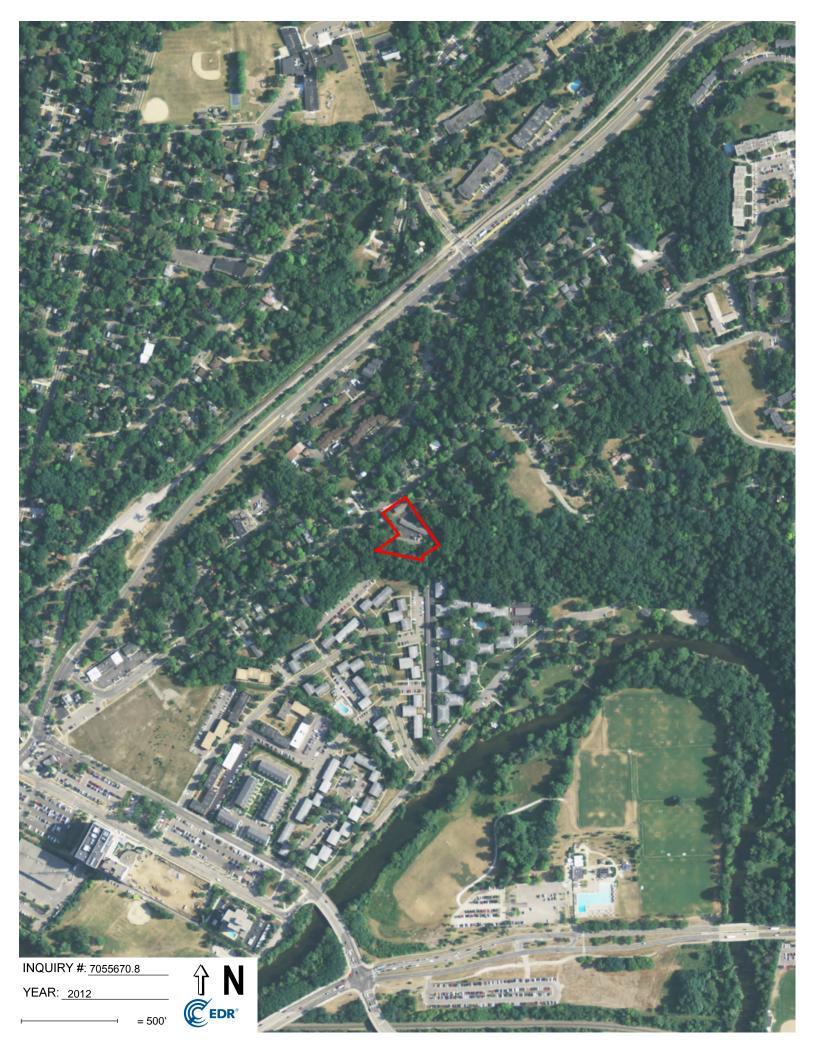
#### **Disclaimer - Copyright and Trademark Notice**


This Report contains certain information obtained from a variety of public and other sources reasonably available to Environmental Data Resources, Inc. It cannot be concluded from this Report that coverage information for the target and surrounding properties does not exist from other sources. NO WARRANTY EXPRESSED OR IMPLIED, IS MADE WHATSOEVER IN CONNECTION WITH THIS REPORT. ENVIRONMENTAL DATA RESOURCES, INC. SPECIFICALLY DISCLAIMS THE MAKING OF ANY SUCH WARRANTIES, INCLUDING WITHOUT LIMITATION, MERCHANTABILITY OR FITNESS FOR A PARTICULAR USE OR PURPOSE. ALL RISK IS ASSUMED BY THE USER. IN NO EVENT SHALL ENVIRONMENTAL DATA RESOURCES, INC. BE LIABLE TO ANYONE, WHETHER ARISING OUT OF ERRORS OR OMISSIONS, NEGLIGENCE, ACCIDENT OR ANY OTHER CAUSE, FOR ANY LOSS OF DAMAGE, INCLUDING, WITHOUT LIMITATION, SPECIAL, INCIDENTAL, CONSEQUENTIAL, OR EXEMPLARY DAMAGES. ANY LIABILITY ON THE PART OF ENVIRONMENTAL DATA RESOURCES, INC. IS STRICTLY LIMITED TO A REFUND OF THE AMOUNT PAID FOR THIS REPORT. Purchaser accepts this Report "AS IS". Any analyses, estimates, ratings, environmental risk levels or risk codes provided in this Report are provided for illustrative purposes only, and are not intended to provide, nor should they be interpreted as providing any facts regarding, or prediction or forecast of, any environmental risk for any property. Additionally, the information provided in this Report is not to be construed as legal advice.


Copyright 2022 by Environmental Data Resources, Inc. All rights reserved. Reproduction in any media or format, in whole or in part, of any report or map of Environmental Data Resources, Inc., or its affiliates, is prohibited without prior written permission.

EDR and its logos (including Sanborn and Sanborn Map) are trademarks of Environmental Data Resources, Inc. or its affiliates. All other trademarks used herein are the property of their respective owners.







































Broadway Terrace 1504-1506 Broadway Ann Arbor, MI 48105

Inquiry Number: 7055670.3 July 18, 2022

# **Certified Sanborn® Map Report**



6 Armstrong Road, 4th floor Shelton, CT 06484 Toll Free: 800.352.0050 www.edrnet.com

# 07/18/22 Site Name: 07/18/22 Site Name: Client Name:

The Sanborn Library has been searched by EDR and maps covering the target property location as provided by Environmental Consulting Solutions, LLC were identified for the years listed below. The Sanborn Library is the largest, most complete collection of fire insurance maps. The collection includes maps from Sanborn, Bromley, Perris & Browne, Hopkins, Barlow, and others. Only Environmental Data Resources Inc. (EDR) is authorized to grant rights for commercial reproduction of maps by the Sanborn Library LLC, the copyright holder for the collection. Results can be authenticated by visiting www.edrnet.com/sanborn.

The Sanborn Library is continually enhanced with newly identified map archives. This report accesses all maps in the collection as of the day this report was generated.

#### Certified Sanborn Results:

Certification # C880-47A0-9D2C

PO# NA

Project A108-0016

#### **UNMAPPED PROPERTY**

This report certifies that the complete holdings of the Sanborn Library, LLC collection have been searched based on client supplied target property information, and fire insurance maps covering the target property were not found.



Sanborn® Library search results Certification #: C880-47A0-9D2C

The Sanborn Library includes more than 1.2 million fire insurance maps from Sanborn, Bromley, Perris & Browne, Hopkins, Barlow and others which track historical property usage in approximately 12,000 American cities and towns. Collections searched:

	Library of Congress	
-		

University Publications of America

EDR Private Collection

The Sanborn Library LLC Since 1866™

#### Limited Permission To Make Copies

Environmental Consulting Solutions, LLC (the client) is permitted to make up to FIVE photocopies of this Sanborn Map transmittal and each fire insurance map accompanying this report solely for the limited use of its customer. No one other than the client is authorized to make copies. Upon request made directly to an EDR Account Executive, the client may be permitted to make a limited number of additional photocopies. This permission is conditioned upon compliance by the client, its customer and their agents with EDR's copyright policy; a copy of which is available upon request.

#### **Disclaimer - Copyright and Trademark Notice**

This Report contains certain information obtained from a variety of public and other sources reasonably available to Environmental Data Resources, Inc. It cannot be concluded from this Report that coverage information for the target and surrounding properties does not exist from other sources. NO WARRANTY EXPRESSED OR IMPLIED, IS MADE WHATSOEVER IN CONNECTION WITH THIS REPORT. ENVIRONMENTAL DATA RESOURCES, INC. SPECIFICALLY DISCLAIMS THE MAKING OF ANY SUCH WARRANTIES, INCLUDING WITHOUT LIMITATION, MERCHANTABILITY OR FITNESS FOR A PARTICULAR USE OR PURPOSE. ALL RISK IS ASSUMED BY THE USER. IN NO EVENT SHALL ENVIRONMENTAL DATA RESOURCES, INC. BE LIABLE TO ANYONE, WHETHER ARISING OUT OF ERRORS OR OMISSIONS, NEGLIGENCE, ACCIDENT OR ANY OTHER CAUSE, FOR ANY LOSS OF DAMAGE, INCLUDING, WITHOUT LIMITATION, SPECIAL, INCIDENTAL, CONSEQUENTIAL, OR EXEMPLARY DAMAGES. ANY LIABILITY ON THE PART OF ENVIRONMENTAL DATA RESOURCES, INC. IS STRICTLY LIMITED TO A REFUND OF THE AMOUNT PAID FOR THIS REPORT. Purchaser accepts this Report "AS IS". Any analyses, estimates, ratings, environmental risk levels or risk codes provided in this Report are provided for illustrative purposes only, and are not intended to provide, nor should they be interpreted as providing any facts regarding, or prediction or forecast of, any environmental risk for any property. Only a Phase I Environmental Site Assessment performed by an environmental professional can provide information regarding the environmental risk for any property. Additionally, the information provide in this Report is not to be construed as legal advice.

Copyright 2022 by Environmental Data Resources, Inc. All rights reserved. Reproduction in any media or format, in whole or in part, of any report or map of Environmental Data Resources, Inc., or its affiliates, is prohibited without prior written permission.

EDR and its logos (including Sanborn and Sanborn Map) are trademarks of Environmental Data Resources, Inc. or its affiliates. All other trademarks used herein are the property of their respective owners.

# **Broadway Terrace**

1504-1506 Broadway Ann Arbor, MI 48105

Inquiry Number: 7055670.5 July 20, 2022

# The EDR-City Directory Image Report



6 Armstrong Road Shelton, CT 06484 800.352.0050 www.edrnet.com

# **TABLE OF CONTENTS**

### **SECTION**

Executive Summary

Findings

**City Directory Images** 

*Thank you for your business.* Please contact EDR at 1-800-352-0050 with any questions or comments.

### **Disclaimer - Copyright and Trademark Notice**

This Report contains certain information obtained from a variety of public and other sources reasonably available to Environmental Data Resources, Inc. It cannot be concluded from this Report that coverage information for the target and surrounding properties does not exist from other sources. NO WARRANTY EXPRESSED OR IMPLIED, IS MADE WHATSOEVER IN CONNECTION WITH THIS REPORT. ENVIRONMENTAL DATA RESOURCES, INC. SPECIFICALLY DISCLAIMS THE MAKING OF ANY SUCH WARRANTIES, INCLUDING WITHOUT LIMITATION, MERCHANTABILITY OR FITNESS FOR A PARTICULAR USE OR PURPOSE ALL RISK IS ASSUMED BY THE USER. IN NO EVENT SHALL ENVIRONMENTAL DATA RESOURCES, INC. BE LIABLE TO ANYONE, WHETHER ARISING OUT OF ERRORS OR OMISSIONS, NEGLIGENCE, ACCIDENT OR ANY OTHER CAUSE, FOR ANY LOSS OR DAMAGE, INCLUDING, WITHOUT LIMITATION, SPECIAL, INCIDENTAL, CONSEQUENTIAL, OR EXEMPLARY DAMAGES. ANY LIABILITY ON THE PART OF ENVIRONMENTAL DATA RESOURCES, INC. IS STRICTLY LIMITED TO A REFUND OF THE AMOUNT PAID FOR THIS REPORT. Purchaser accepts this Report "AS IS". Any analyses, estimates, ratings, environmental risk levels or risk codes provided in this Report are provided for illustrative purposes only, and are not intended to provide, nor should they be interpreted as providing any facts regarding, or prediction orforecast of, any environmental risk for any property. Only a Phase I Environmental Site Assessment performed by an environmental professional can provide information regarding the environmental risk for any property. Additionally, the information provided in this Report is not to be construed as legal advice.

Copyright 2020 by Environmental Data Resources, Inc. All rights reserved. Reproduction in any media or format, in whole or in part, of any report or map of Environmental Data Resources, Inc. or its affiliates is prohibited without prior written permission.

EDR and its logos (including Sanborn and Sanborn Map) are trademarks of Environmental Data Resources, Inc. or its affiliates. All other trademarks used herein are the property of their respective owners.

# **EXECUTIVE SUMMARY**

### DESCRIPTION

Environmental Data Resources, Inc.'s (EDR) City Directory Report is a screening tool designed to assist environmental professionals in evaluating potential liability on a target property resulting from past activities. EDR's City Directory Report includes a search of available city directory data at 5 year intervals.

### **RECORD SOURCES**

EDR's Digital Archive combines historical directory listings from sources such as Cole Information and Dun & Brad street. These standard sources of property information complement and enhance each other to provide a more comprehensive report.

EDR is licensed to reproduce certain City Directory works by the copyright holders of those works. The purchaser of this EDR City Directory Report may include it in report(s) delivered to a customer. Reproduction of City Directories without permission of the publisher or licensed vendor may be a violation of copyright.



### **RESEARCH SUMMARY**

The following research sources were consulted in the preparation of this report. A check mark indicates where information was identified in the source and provided in this report.

<u>Year</u>	<u>Target Street</u>	<u>Cross Street</u>	<u>Source</u>
2017	$\checkmark$		EDR Digital Archive
2014	$\checkmark$		EDR Digital Archive
2010	$\checkmark$		EDR Digital Archive
2005	$\checkmark$		EDR Digital Archive
2000	$\checkmark$		EDR Digital Archive
1995	$\checkmark$		EDR Digital Archive
1992	$\checkmark$		EDR Digital Archive
1988	$\checkmark$		Polk's City Directory
1984	$\checkmark$		Polk's City Directory
1979	$\checkmark$		Polk's City Directory
1974	$\checkmark$		Polk's City Directory
1969	$\checkmark$		Polk's City Directory
1964	$\checkmark$		Polk's City Directory
1960	$\checkmark$		Polk's City Directory
1955	$\checkmark$		Polk's City Directory
1951	$\checkmark$		Polk's City Directory
1947	$\checkmark$		Polk's City Directory
1942	$\checkmark$		Polk's City Directory
1937	$\checkmark$		Polk's City Directory

# EXECUTIVE SUMMARY Year Target Street Cross Street Source 1932 Image: Construction of the street o

# FINDINGS

### TARGET PROPERTY STREET

1504-1506 Broadway Ann Arbor, MI 48105

<u>Year</u>	<u>CD Image</u>	<u>Source</u>		
BROADWAY ST				
2017	pg A1	EDR Digital Archive		
2014	pg A2	EDR Digital Archive		
2010	pg A4	EDR Digital Archive		
2005	pg A6	EDR Digital Archive		
2000	pg A8	EDR Digital Archive		
1995	pg A10	EDR Digital Archive		
1992	pg A12	EDR Digital Archive		
1988	pg A13	Polk's City Directory		
1988	pg A14	Polk's City Directory		
1984	pg A15	Polk's City Directory		
1979	pg A16	Polk's City Directory		
1979	pg A17	Polk's City Directory		
1974	pg A18	Polk's City Directory		
1974	pg A19	Polk's City Directory		
1969	pg A20	Polk's City Directory		
1969	pg A21	Polk's City Directory		
1964	pg A22	Polk's City Directory		
1964	pg A23	Polk's City Directory		
1960	pg A24	Polk's City Directory		
1955	pg A25	Polk's City Directory		
1955	pg A26	Polk's City Directory		
1951	pg A27	Polk's City Directory		
1947	pg A28	Polk's City Directory		
1947	pg A29	Polk's City Directory		
1942	pg A30	Polk's City Directory		
1942	pg A31	Polk's City Directory		
1937	pg A32	Polk's City Directory		

# FINDINGS

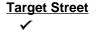
<u>CD Image</u>	<u>Source</u>
pg A33	Polk's City Directory
pg A34	Polk's City Directory
pg A35	Polk's City Directory
	pg A33 pg A34

# **FINDINGS**

### **CROSS STREETS**

No Cross Streets Identified

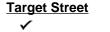
**City Directory Images** 



-

Source EDR Digital Archive

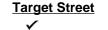
1000	
1288	ENGELKE, CARL G NEALE, DYLAN
1300	ENGLUND, MELISSA
1300	WU, JENNY Y
1305	PINCH, ADELA N
1305	PRZEPIORA, GARY E
1312	LEGGETT, GEOFFREY C RINGOLD, JAMES A
1317	
1324	CHAO, VICTOR F
1327	STROWE, ANDREW M
1328	DALLAS, PATTI
1400	CARTER, ROBERT G
1411	SCHULTZ, WILLIAM J
1418	DAVID CAHILL ATTY
1422	REILLY, CHRISTOPHER D
1423	ROSEN, PIERCE D
1426	DUFFY, FRANCIS J
1427	LUO, QI
	STRANE, DOUGLAS J
1430	ELMORE, MARILYN
1441	CALVERT, DONALD E
1447	STRETCH, THOMAS D
1448	HOSSLER, PAUL A
1501	KRUGER, ALYSSA N
4504	
1504	ANDERSON, GALIVA A
1504	DAVIS, LARRY L
	DAVIS, LARRY L FINCH, AARON D
1504 1506	DAVIS, LARRY L FINCH, AARON D HADLEY, BOBBIE J
	DAVIS, LARRY L FINCH, AARON D HADLEY, BOBBIE J PATTERSON, VIRGINIA
1506	DAVIS, LARRY L FINCH, AARON D HADLEY, BOBBIE J PATTERSON, VIRGINIA SCHOEN, TIMOTHY Q
	DAVIS, LARRY L FINCH, AARON D HADLEY, BOBBIE J PATTERSON, VIRGINIA SCHOEN, TIMOTHY Q CHRISTOPHER, SEAN R
1506	DAVIS, LARRY L FINCH, AARON D HADLEY, BOBBIE J PATTERSON, VIRGINIA SCHOEN, TIMOTHY Q CHRISTOPHER, SEAN R DAVIS, LARRY L
1506	DAVIS, LARRY L FINCH, AARON D HADLEY, BOBBIE J PATTERSON, VIRGINIA SCHOEN, TIMOTHY Q CHRISTOPHER, SEAN R DAVIS, LARRY L EKO, MARILYN K
1506	DAVIS, LARRY L FINCH, AARON D HADLEY, BOBBIE J PATTERSON, VIRGINIA SCHOEN, TIMOTHY Q CHRISTOPHER, SEAN R DAVIS, LARRY L EKO, MARILYN K MCKELVIE, DOUG D
1506	DAVIS, LARRY L FINCH, AARON D HADLEY, BOBBIE J PATTERSON, VIRGINIA SCHOEN, TIMOTHY Q CHRISTOPHER, SEAN R DAVIS, LARRY L EKO, MARILYN K MCKELVIE, DOUG D REEDER, WILLIE M
1506 1508	DAVIS, LARRY L FINCH, AARON D HADLEY, BOBBIE J PATTERSON, VIRGINIA SCHOEN, TIMOTHY Q CHRISTOPHER, SEAN R DAVIS, LARRY L EKO, MARILYN K MCKELVIE, DOUG D REEDER, WILLIE M RICHARDSON, STEPHEN
1506 1508 1509	DAVIS, LARRY L FINCH, AARON D HADLEY, BOBBIE J PATTERSON, VIRGINIA SCHOEN, TIMOTHY Q CHRISTOPHER, SEAN R DAVIS, LARRY L EKO, MARILYN K MCKELVIE, DOUG D REEDER, WILLIE M RICHARDSON, STEPHEN KERR, NORMAN C
1506 1508 1509 1517	DAVIS, LARRY L FINCH, AARON D HADLEY, BOBBIE J PATTERSON, VIRGINIA SCHOEN, TIMOTHY Q CHRISTOPHER, SEAN R DAVIS, LARRY L EKO, MARILYN K MCKELVIE, DOUG D REEDER, WILLIE M RICHARDSON, STEPHEN KERR, NORMAN C WILLIAMS, KAREN C
1506 1508 1509 1517 1520	DAVIS, LARRY L FINCH, AARON D HADLEY, BOBBIE J PATTERSON, VIRGINIA SCHOEN, TIMOTHY Q CHRISTOPHER, SEAN R DAVIS, LARRY L EKO, MARILYN K MCKELVIE, DOUG D REEDER, WILLIE M RICHARDSON, STEPHEN KERR, NORMAN C WILLIAMS, KAREN C MCLAUGHLIN, BILL
1506 1508 1509 1517 1520 1525	DAVIS, LARRY L FINCH, AARON D HADLEY, BOBBIE J PATTERSON, VIRGINIA SCHOEN, TIMOTHY Q CHRISTOPHER, SEAN R DAVIS, LARRY L EKO, MARILYN K MCKELVIE, DOUG D REEDER, WILLIE M RICHARDSON, STEPHEN KERR, NORMAN C WILLIAMS, KAREN C MCLAUGHLIN, BILL DUERR, ANDREW J
1506 1508 1509 1517 1520 1525 1529	DAVIS, LARRY L FINCH, AARON D HADLEY, BOBBIE J PATTERSON, VIRGINIA SCHOEN, TIMOTHY Q CHRISTOPHER, SEAN R DAVIS, LARRY L EKO, MARILYN K MCKELVIE, DOUG D REEDER, WILLIE M RICHARDSON, STEPHEN KERR, NORMAN C WILLIAMS, KAREN C MCLAUGHLIN, BILL DUERR, ANDREW J KIRSHNER, ANDREW J
1506 1508 1509 1517 1520 1525 1529 1533	DAVIS, LARRY L FINCH, AARON D HADLEY, BOBBIE J PATTERSON, VIRGINIA SCHOEN, TIMOTHY Q CHRISTOPHER, SEAN R DAVIS, LARRY L EKO, MARILYN K MCKELVIE, DOUG D REEDER, WILLIE M RICHARDSON, STEPHEN KERR, NORMAN C WILLIAMS, KAREN C MCLAUGHLIN, BILL DUERR, ANDREW J KIRSHNER, ANDREW J DOLATA, ANDRZEJ L
1506 1508 1509 1517 1520 1525 1529 1533 1540	DAVIS, LARRY L FINCH, AARON D HADLEY, BOBBIE J PATTERSON, VIRGINIA SCHOEN, TIMOTHY Q CHRISTOPHER, SEAN R DAVIS, LARRY L EKO, MARILYN K MCKELVIE, DOUG D REEDER, WILLIE M RICHARDSON, STEPHEN KERR, NORMAN C WILLIAMS, KAREN C MCLAUGHLIN, BILL DUERR, ANDREW J KIRSHNER, ANDREW J DOLATA, ANDRZEJ L CALLUM, MORAY S
1506 1508 1509 1517 1520 1525 1529 1533 1540 1541	DAVIS, LARRY L FINCH, AARON D HADLEY, BOBBIE J PATTERSON, VIRGINIA SCHOEN, TIMOTHY Q CHRISTOPHER, SEAN R DAVIS, LARRY L EKO, MARILYN K MCKELVIE, DOUG D REEDER, WILLIE M RICHARDSON, STEPHEN KERR, NORMAN C WILLIAMS, KAREN C MCLAUGHLIN, BILL DUERR, ANDREW J KIRSHNER, ANDREW J DOLATA, ANDRZEJ L CALLUM, MORAY S CHEEK, TIMOTHY M
1506 1508 1509 1517 1520 1525 1529 1533 1540 1541 1548	DAVIS, LARRY L FINCH, AARON D HADLEY, BOBBIE J PATTERSON, VIRGINIA SCHOEN, TIMOTHY Q CHRISTOPHER, SEAN R DAVIS, LARRY L EKO, MARILYN K MCKELVIE, DOUG D REEDER, WILLIE M RICHARDSON, STEPHEN KERR, NORMAN C WILLIAMS, KAREN C MCLAUGHLIN, BILL DUERR, ANDREW J KIRSHNER, ANDREW J DOLATA, ANDRZEJ L CALLUM, MORAY S CHEEK, TIMOTHY M TRIM, BRIAN J
1506 1508 1509 1517 1520 1525 1529 1533 1540 1541 1548 1553	DAVIS, LARRY L FINCH, AARON D HADLEY, BOBBIE J PATTERSON, VIRGINIA SCHOEN, TIMOTHY Q CHRISTOPHER, SEAN R DAVIS, LARRY L EKO, MARILYN K MCKELVIE, DOUG D REEDER, WILLIE M RICHARDSON, STEPHEN KERR, NORMAN C WILLIAMS, KAREN C MCLAUGHLIN, BILL DUERR, ANDREW J KIRSHNER, ANDREW J DOLATA, ANDRZEJ L CALLUM, MORAY S CHEEK, TIMOTHY M TRIM, BRIAN J LUDWIG, CAROL J
1506 1508 1508 1517 1520 1525 1529 1533 1540 1541 1548 1553 1611	DAVIS, LARRY L FINCH, AARON D HADLEY, BOBBIE J PATTERSON, VIRGINIA SCHOEN, TIMOTHY Q CHRISTOPHER, SEAN R DAVIS, LARRY L EKO, MARILYN K MCKELVIE, DOUG D REEDER, WILLIE M RICHARDSON, STEPHEN KERR, NORMAN C WILLIAMS, KAREN C MCLAUGHLIN, BILL DUERR, ANDREW J KIRSHNER, ANDREW J DOLATA, ANDRZEJ L CALLUM, MORAY S CHEEK, TIMOTHY M TRIM, BRIAN J LUDWIG, CAROL J WHEELER, ROBERTA W
1506 1508 1509 1517 1520 1525 1529 1533 1540 1541 1548 1553	DAVIS, LARRY L FINCH, AARON D HADLEY, BOBBIE J PATTERSON, VIRGINIA SCHOEN, TIMOTHY Q CHRISTOPHER, SEAN R DAVIS, LARRY L EKO, MARILYN K MCKELVIE, DOUG D REEDER, WILLIE M RICHARDSON, STEPHEN KERR, NORMAN C WILLIAMS, KAREN C MCLAUGHLIN, BILL DUERR, ANDREW J KIRSHNER, ANDREW J DOLATA, ANDRZEJ L CALLUM, MORAY S CHEEK, TIMOTHY M TRIM, BRIAN J LUDWIG, CAROL J



-

Source EDR Digital Archive

1300	FULLENKAMP, ALLISON M
1300	GOMEZ, LUIS J
	TOUSSANT, JUSTIN M
	WU, YONG Y
1305	PINCH, ADELA N
1308	ANTHOUARD, REBECCA
1309	PRZEPIORA, GARY E
1312	CARON, DAVID H
1314	STOLL, PHILIP J
1317	RINGOLD, JAMES A
1324	CHAO, VICTOR F
1327	STROWE, ANDREW M
1328	WILT, ELLEN B
1400	CARTER, ROBERT G
1404	KORTESOJA, PAUL A
1407	AMMERMANN, FREDERICK R
1410	OMNAAS, REMMERS A
1411	SCHULTZ, WILLIAM J
1418	
1422	CAHILL, BRIERE S BENZINGER, MICHAEL M
1422	KRIPPNER, TIMOTHY
1424	OCCUPANT UNKNOWN,
1426	DUFFY, FRANCIS J
1427	GUO, WEIXIA
	VIDIKAN, ANDREW
1430	ELMORE, MARILYN
1435	BLACKBURN, PATRICK J
1440	SHEFFIELD, ERIC R
1441	OCCUPANT UNKNOWN,
1447	STRETCH, THOMAS D
1448	BIGNALL, MARGARET C
1501	OCCUPANT UNKNOWN,
1504	ANDERSON, GALIVA A
1506	DAVIS, LARRY L
1506	BOER, DEANNA M BROWN, JOAN E
	HADLEY, BOBBIE J
	HARRIS, NANCY
	MULLINS, DALE T
	SCHOEN, TIMOTHY Q
1508	BELL, KENNETH
	EKO, MARILYN K
	MCKELVIE, DOUG
	OMELI, RAPHAEL E
	REESE, GREGORY R
	SCOTT-DUBOSE, CRYSTAL N
1509	KERR, NORMAN C
1517	WILLIAMS, KAREN C
1520	MCLAUGHLIN, BILL




-

Source EDR Digital Archive

(Cont'd)

- 1524 RANDLES, AARON J 1525 DUERR, ANDREW J
- 1529 KIRSHNER, ANDREW J
- 1533 CARROLL, LIAM
- 1540 CALLUM, MORAY S1541 CHEEK, TIMOTHY M
- 1548 TRIM, BRIAN J
- 1549 SOREN, HERMANSSON
- 1553 LUDWIG, CAROL J
- 1601 OCCUPANT UNKNOWN,
- 1611 KNOX, ROBERTA
- 1612 BEAMAN, RANDALL W



-

<ul> <li>1288 BOHARD, KATIE</li> <li>1300 MOFFATT, DANIEL TURNER, LAROICE</li> <li>1305 PINCH, ADELA N</li> <li>1308 ADHIKARY, ROSHANI</li> <li>1309 OCCUPANT UNKNOWN,</li> <li>1312 CARON, DAVID H</li> <li>1314 STOLL, PHILIP L</li> <li>1317 RINGOLD, JAMES A</li> <li>1324 CHAO, VICTOR F</li> <li>1327 STROWE, ANDREW M</li> <li>1328 WILT, ELLEN B</li> <li>1400 CARTER, ROBERT G</li> <li>1404 KORTESOJA, PAUL A</li> <li>1407 CONLIN, GREGORY A</li> <li>1410 OMNAAS, REMMERS A</li> <li>1411 SCHULTZ, WILLIAM J</li> <li>1418 BRIERE, SABRA C DAVID CAHILL LAW OFFICE</li> <li>1422 STAMM, KIMBER L</li> <li>1424 HIGGINS, MAL</li> <li>1426 DUFFY, FRANCIS J</li> <li>1427 FACER, JAMES F</li> <li>1430 WRIGHT, ZENOBIA M</li> <li>1435 BLACKBURN, PATRICK J</li> <li>1440 OCCUPANT UNKNOWN,</li> <li>1441 CALVERT, DONALD E</li> <li>1447 STRETCH, THOMAS D</li> <li>1448 BIGNALL, MARGARET C</li> <li>1501 TANNER, WESLEY B</li> <li>1504 BRAND, DAVID M JONES, DESHANAY</li> <li>1506 BROWN, JOAN CUYLER, EVER H GARSTECKI, THOMAS MAXWELL, TERRIE MULLINS, DALE SCHOEN, TIMOTHY Q TERRY, EDGAR WOODS, JAKE WRIGHT, ALISHA</li> <li>1508 BELL, WALTER CARD, SONYA CHRISTOPHER, SEAN R DAVIS, LARRY L MCKELVIE, JOHN D OMELI, RAPHAEL E</li> </ul>	1300 1305 1308 1309 1312 1314 1317 1324 1327 1328 1400 1404 1407 1410 1411 1418 1422 1424 1426 1427 1430	MOFFATT, DANIEL TURNER, LAROICE PINCH, ADELA N ADHIKARY, ROSHANI OCCUPANT UNKNOWN, CARON, DAVID H STOLL, PHILIP L RINGOLD, JAMES A CHAO, VICTOR F STROWE, ANDREW M WILT, ELLEN B CARTER, ROBERT G KORTESOJA, PAUL A CONLIN, GREGORY A
TURNER, LAROICE 1305 PINCH, ADELA N 1308 ADHIKARY, ROSHANI 1309 OCCUPANT UNKNOWN, 1312 CARON, DAVID H 1314 STOLL, PHILIP L 1317 RINGOLD, JAMES A 1324 CHAO, VICTOR F 1327 STROWE, ANDREW M 1328 WILT, ELLEN B 1400 CARTER, ROBERT G 1404 KORTESOJA, PAUL A 1407 CONLIN, GREGORY A 1410 OMNAAS, REMMERS A 1411 SCHULTZ, WILLIAM J 1418 BRIERE, SABRA C DAVID CAHILL LAW OFFICE 1422 STAMM, KIMBER L 1424 HIGGINS, MAL 1426 DUFFY, FRANCIS J 1427 FACER, JAMES F 1430 WRIGHT, ZENOBIA M 1435 BLACKBURN, PATRICK J 1440 OCCUPANT UNKNOWN, 1441 CALVERT, DONALD E 1447 STRETCH, THOMAS D 1448 BIGNALL, MARGARET C 1501 TANNER, WESLEY B 1504 BRAND, DAVID M JONES, DESHANAY 1506 BROWN, JOAN CUYLER, EVER H GARSTECKI, THOMAS MAXWELL, TERRIE MULLINS, DALE SCHOEN, TIMOTHY Q TERRY, EDGAR WOODS, JAKE WRIGHT, ALISHA 1508 BELL, WALTER CARD, SONYA CHRISTOPHER, SEAN R DAVIS, LARRY L MCKELVIE, JOHN D	1305 1308 1309 1312 1314 1317 1324 1327 1328 1400 1404 1407 1410 1411 1418 1422 1424 1426 1427 1430	TURNER, LAROICE PINCH, ADELA N ADHIKARY, ROSHANI OCCUPANT UNKNOWN, CARON, DAVID H STOLL, PHILIP L RINGOLD, JAMES A CHAO, VICTOR F STROWE, ANDREW M WILT, ELLEN B CARTER, ROBERT G KORTESOJA, PAUL A CONLIN, GREGORY A
<ul> <li>1305 PINCH, ADELA N</li> <li>1308 ADHIKARY, ROSHANI</li> <li>1309 OCCUPANT UNKNOWN,</li> <li>1312 CARON, DAVID H</li> <li>1314 STOLL, PHILIP L</li> <li>1317 RINGOLD, JAMES A</li> <li>1324 CHAO, VICTOR F</li> <li>1327 STROWE, ANDREW M</li> <li>1328 WILT, ELLEN B</li> <li>1400 CARTER, ROBERT G</li> <li>1404 KORTESOJA, PAUL A</li> <li>1407 CONLIN, GREGORY A</li> <li>1410 OMNAAS, REMMERS A</li> <li>1411 SCHULTZ, WILLIAM J</li> <li>1418 BRIERE, SABRA C</li> <li>DAVID CAHILL LAW OFFICE</li> <li>1422 STAMM, KIMBER L</li> <li>1424 HIGGINS, MAL</li> <li>1426 DUFFY, FRANCIS J</li> <li>1427 FACER, JAMES F</li> <li>1430 WRIGHT, ZENOBIA M</li> <li>1435 BLACKBURN, PATRICK J</li> <li>1440 OCCUPANT UNKNOWN,</li> <li>1441 CALVERT, DONALD E</li> <li>1447 STRETCH, THOMAS D</li> <li>1448 BIGNALL, MARGARET C</li> <li>1504 BRAND, DAVID M</li> <li>JONES, DESHANAY</li> <li>1506 BROWN, JOAN</li> <li>CUYLER, EVER H</li> <li>GARSTECKI, THOMAS</li> <li>MAXWELL, TERRIE</li> <li>MULLINS, DALE</li> <li>SCHOEN, TIMOTHY Q</li> <li>TERRY, EDGAR</li> <li>WOODS, JAKE</li> <li>WRIGHT, ALISHA</li> <li>1508 BELL, WALTER</li> <li>CARD, SONYA</li> <li>CHRISTOPHER, SEAN R</li> <li>DAVIS, LARRY L</li> <li>MCKELVIE, JOHN D</li> </ul>	1305 1308 1309 1312 1314 1317 1324 1327 1328 1400 1404 1407 1410 1411 1418 1422 1424 1426 1427 1430	PINCH, ADELA N ADHIKARY, ROSHANI OCCUPANT UNKNOWN, CARON, DAVID H STOLL, PHILIP L RINGOLD, JAMES A CHAO, VICTOR F STROWE, ANDREW M WILT, ELLEN B CARTER, ROBERT G KORTESOJA, PAUL A CONLIN, GREGORY A
<ul> <li>ADHIKARY, ROSHANI</li> <li>OCCUPANT UNKNOWN,</li> <li>CARON, DAVID H</li> <li>STOLL, PHILIP L</li> <li>RINGOLD, JAMES A</li> <li>CHAO, VICTOR F</li> <li>STROWE, ANDREW M</li> <li>RINGOLD, JAMES A</li> <li>WILT, ELLEN B</li> <li>CARTER, ROBERT G</li> <li>KORTESOJA, PAUL A</li> <li>CONLIN, GREGORY A</li> <li>CONLIN, GREGORY A</li> <li>CONLIN, GREGORY A</li> <li>SCHULTZ, WILLIAM J</li> <li>SCHUCT, WARARA C</li> <li>DAVID CAHILL LAW OFFICE</li> <li>STAMM, KIMBER L</li> <li>SCHOEN, MAL</li> <li>SCHOER, JAMES F</li> <li>WRIGHT, ZENOBIA M</li> <li>SBLACKBURN, PATRICK J</li> <li>WRIGHT, ZENOBIA M</li> <li>SBLACKBURN, PATRICK J</li> <li>WRIGHT, ZENOBIA M</li> <li>SBLACKBURN, PATRICK J</li> <li>MURICHT, TONALD E</li> <li>SCHOEN, THOMAS D</li> <li>BRAND, DAVID M</li> <li>JONES, DESHANAY</li> <li>SOB BROWN, JOAN</li> <li>CUYLER, EVER H</li> <li>GARSTECKI, THOMAS</li> <li>MAXWELL, TERRIE</li> <li>MULLINS, DALE</li> <li>SCHOEN, TIMOTHY Q</li> <li>TERRY, EDGAR</li> <li>WOODS, JAKE</li> <li>WRIGHT, ALISHA</li> <li>SOB BELL, WALTER</li> <li>CARD, SONYA</li> <li>CHRISTOPHER, SEAN R</li> <li>DAVIS, LARRY L</li> <li>MCKELVIE, JOHN D</li> </ul>	1308 1309 1312 1314 1317 1324 1327 1328 1400 1404 1407 1410 1411 1418 1422 1424 1426 1427 1430	ADHIKARY, ROSHANI OCCUPANT UNKNOWN, CARON, DAVID H STOLL, PHILIP L RINGOLD, JAMES A CHAO, VICTOR F STROWE, ANDREW M WILT, ELLEN B CARTER, ROBERT G KORTESOJA, PAUL A CONLIN, GREGORY A
<ul> <li>1309 OCCUPANT UNKNOWN,</li> <li>1312 CARON, DAVID H</li> <li>1314 STOLL, PHILIP L</li> <li>1317 RINGOLD, JAMES A</li> <li>1324 CHAO, VICTOR F</li> <li>1327 STROWE, ANDREW M</li> <li>1328 WILT, ELLEN B</li> <li>1400 CARTER, ROBERT G</li> <li>1404 KORTESOJA, PAUL A</li> <li>1407 CONLIN, GREGORY A</li> <li>1410 OMNAAS, REMMERS A</li> <li>1411 SCHULTZ, WILLIAM J</li> <li>1418 BRIERE, SABRA C</li> <li>DAVID CAHILL LAW OFFICE</li> <li>1422 STAMM, KIMBER L</li> <li>1424 HIGGINS, MAL</li> <li>1426 DUFFY, FRANCIS J</li> <li>1427 FACER, JAMES F</li> <li>1430 WRIGHT, ZENOBIA M</li> <li>1435 BLACKBURN, PATRICK J</li> <li>1440 OCCUPANT UNKNOWN,</li> <li>1441 CALVERT, DONALD E</li> <li>1447 STRETCH, THOMAS D</li> <li>1448 BIGNALL, MARGARET C</li> <li>1501 TANNER, WESLEY B</li> <li>1504 BRAND, DAVID M</li> <li>JONES, DESHANAY</li> <li>1506 BROWN, JOAN</li> <li>CUYLER, EVER H</li> <li>GARSTECKI, THOMAS</li> <li>MAXWELL, TERRIE</li> <li>MULLINS, DALE</li> <li>SCHOEN, TIMOTHY Q</li> <li>TERRY, EDGAR</li> <li>WOODS, JAKE</li> <li>WRIGHT, ALISHA</li> <li>1508 BELL, WALTER</li> <li>CARD, SONYA</li> <li>CHRISTOPHER, SEAN R</li> <li>DAVIS, LARRY L</li> <li>MCKELVIE, JOHN D</li> </ul>	1309 1312 1314 1317 1324 1327 1328 1400 1404 1407 1410 1411 1418 1422 1424 1426 1427 1430	OCCUPANT UNKNOWN, CARON, DAVID H STOLL, PHILIP L RINGOLD, JAMES A CHAO, VICTOR F STROWE, ANDREW M WILT, ELLEN B CARTER, ROBERT G KORTESOJA, PAUL A CONLIN, GREGORY A
<ul> <li>1312 CARON, DAVID H</li> <li>1314 STOLL, PHILIP L</li> <li>1317 RINGOLD, JAMES A</li> <li>1324 CHAO, VICTOR F</li> <li>1327 STROWE, ANDREW M</li> <li>1328 WILT, ELLEN B</li> <li>1400 CARTER, ROBERT G</li> <li>1404 KORTESOJA, PAUL A</li> <li>1407 CONLIN, GREGORY A</li> <li>1410 OMNAAS, REMMERS A</li> <li>1411 SCHULTZ, WILLIAM J</li> <li>1418 BRIERE, SABRA C</li> <li>DAVID CAHILL LAW OFFICE</li> <li>1422 STAMM, KIMBER L</li> <li>1424 HIGGINS, MAL</li> <li>1426 DUFFY, FRANCIS J</li> <li>1427 FACER, JAMES F</li> <li>1430 WRIGHT, ZENOBIA M</li> <li>1435 BLACKBURN, PATRICK J</li> <li>1440 OCCUPANT UNKNOWN,</li> <li>1441 CALVERT, DONALD E</li> <li>1447 STRETCH, THOMAS D</li> <li>1448 BIGNALL, MARGARET C</li> <li>1501 TANNER, WESLEY B</li> <li>1504 BRAND, DAVID M</li> <li>JONES, DESHANAY</li> <li>1506 BROWN, JOAN</li> <li>CUYLER, EVER H</li> <li>GARSTECKI, THOMAS</li> <li>MAXWELL, TERRIE</li> <li>MULLINS, DALE</li> <li>SCHOEN, TIMOTHY Q</li> <li>TERRY, EDGAR</li> <li>WOODS, JAKE</li> <li>WRIGHT, ALISHA</li> <li>1508 BELL, WALTER</li> <li>CARD, SONYA</li> <li>CHRISTOPHER, SEAN R</li> <li>DAVIS, LARRY L</li> <li>MCKELVIE, JOHN D</li> </ul>	1312 1314 1317 1324 1327 1328 1400 1404 1407 1410 1411 1418 1422 1424 1426 1427 1430	CARON, DAVID H STOLL, PHILIP L RINGOLD, JAMES A CHAO, VICTOR F STROWE, ANDREW M WILT, ELLEN B CARTER, ROBERT G KORTESOJA, PAUL A CONLIN, GREGORY A
<ul> <li>1314 STOLL, PHILIP L</li> <li>1317 RINGOLD, JAMES A</li> <li>1324 CHAO, VICTOR F</li> <li>1327 STROWE, ANDREW M</li> <li>1328 WILT, ELLEN B</li> <li>1400 CARTER, ROBERT G</li> <li>1404 KORTESOJA, PAUL A</li> <li>1407 CONLIN, GREGORY A</li> <li>1410 OMNAAS, REMMERS A</li> <li>1411 SCHULTZ, WILLIAM J</li> <li>1418 BRIERE, SABRA C</li> <li>DAVID CAHILL LAW OFFICE</li> <li>1422 STAMM, KIMBER L</li> <li>1424 HIGGINS, MAL</li> <li>1426 DUFFY, FRANCIS J</li> <li>1427 FACER, JAMES F</li> <li>1430 WRIGHT, ZENOBIA M</li> <li>1435 BLACKBURN, PATRICK J</li> <li>1440 OCCUPANT UNKNOWN,</li> <li>1441 CALVERT, DONALD E</li> <li>1447 STRETCH, THOMAS D</li> <li>148 BIGNALL, MARGARET C</li> <li>1501 TANNER, WESLEY B</li> <li>1504 BRAND, DAVID M</li> <li>JONES, DESHANAY</li> <li>1506 BROWN, JOAN</li> <li>CUYLER, EVER H</li> <li>GARSTECKI, THOMAS</li> <li>MAXWELL, TERRIE</li> <li>MULLINS, DALE</li> <li>SCHOEN, TIMOTHY Q</li> <li>TERRY, EDGAR</li> <li>WOODS, JAKE</li> <li>WRIGHT, ALISHA</li> <li>1508 BELL, WALTER</li> <li>CARD, SONYA</li> <li>CHRISTOPHER, SEAN R</li> <li>DAVIS, LARRY L</li> <li>MCKELVIE, JOHN D</li> </ul>	1314 1317 1324 1327 1328 1400 1404 1407 1410 1411 1418 1422 1424 1426 1427 1430	STOLL, PHILIP L RINGOLD, JAMES A CHAO, VICTOR F STROWE, ANDREW M WILT, ELLEN B CARTER, ROBERT G KORTESOJA, PAUL A CONLIN, GREGORY A
<ul> <li>1317 RINGOLD, JAMES A</li> <li>1324 CHAO, VICTOR F</li> <li>1327 STROWE, ANDREW M</li> <li>1328 WILT, ELLEN B</li> <li>1400 CARTER, ROBERT G</li> <li>1404 KORTESOJA, PAUL A</li> <li>1407 CONLIN, GREGORY A</li> <li>1410 OMNAAS, REMMERS A</li> <li>1411 SCHULTZ, WILLIAM J</li> <li>1418 BRIERE, SABRA C</li> <li>DAVID CAHILL LAW OFFICE</li> <li>1422 STAMM, KIMBER L</li> <li>1424 HIGGINS, MAL</li> <li>1426 DUFFY, FRANCIS J</li> <li>1427 FACER, JAMES F</li> <li>1430 WRIGHT, ZENOBIA M</li> <li>1435 BLACKBURN, PATRICK J</li> <li>1440 OCCUPANT UNKNOWN,</li> <li>1441 CALVERT, DONALD E</li> <li>1447 STRETCH, THOMAS D</li> <li>1448 BIGNALL, MARGARET C</li> <li>1501 TANNER, WESLEY B</li> <li>1504 BRAND, DAVID M</li> <li>JONES, DESHANAY</li> <li>1506 BROWN, JOAN</li> <li>CUYLER, EVER H</li> <li>GARSTECKI, THOMAS</li> <li>MAXWELL, TERRIE</li> <li>MULLINS, DALE</li> <li>SCHOEN, TIMOTHY Q</li> <li>TERRY, EDGAR</li> <li>WOODS, JAKE</li> <li>WRIGHT, ALISHA</li> <li>1508 BELL, WALTER</li> <li>CARD, SONYA</li> <li>CHRISTOPHER, SEAN R</li> <li>DAVIS, LARRY L</li> <li>MCKELVIE, JOHN D</li> </ul>	1317 1324 1327 1328 1400 1404 1407 1410 1411 1418 1422 1424 1426 1427 1430	RINGOLD, JAMES A CHAO, VICTOR F STROWE, ANDREW M WILT, ELLEN B CARTER, ROBERT G KORTESOJA, PAUL A CONLIN, GREGORY A
<ul> <li>1317 RINGOLD, JAMES A</li> <li>1324 CHAO, VICTOR F</li> <li>1327 STROWE, ANDREW M</li> <li>1328 WILT, ELLEN B</li> <li>1400 CARTER, ROBERT G</li> <li>1404 KORTESOJA, PAUL A</li> <li>1407 CONLIN, GREGORY A</li> <li>1410 OMNAAS, REMMERS A</li> <li>1411 SCHULTZ, WILLIAM J</li> <li>1418 BRIERE, SABRA C</li> <li>DAVID CAHILL LAW OFFICE</li> <li>1422 STAMM, KIMBER L</li> <li>1424 HIGGINS, MAL</li> <li>1426 DUFFY, FRANCIS J</li> <li>1427 FACER, JAMES F</li> <li>1430 WRIGHT, ZENOBIA M</li> <li>1435 BLACKBURN, PATRICK J</li> <li>1440 OCCUPANT UNKNOWN,</li> <li>1441 CALVERT, DONALD E</li> <li>1447 STRETCH, THOMAS D</li> <li>1448 BIGNALL, MARGARET C</li> <li>1501 TANNER, WESLEY B</li> <li>1504 BRAND, DAVID M</li> <li>JONES, DESHANAY</li> <li>1506 BROWN, JOAN</li> <li>CUYLER, EVER H</li> <li>GARSTECKI, THOMAS</li> <li>MAXWELL, TERRIE</li> <li>MULLINS, DALE</li> <li>SCHOEN, TIMOTHY Q</li> <li>TERRY, EDGAR</li> <li>WOODS, JAKE</li> <li>WRIGHT, ALISHA</li> <li>1508 BELL, WALTER</li> <li>CARD, SONYA</li> <li>CHRISTOPHER, SEAN R</li> <li>DAVIS, LARRY L</li> <li>MCKELVIE, JOHN D</li> </ul>	1317 1324 1327 1328 1400 1404 1407 1410 1411 1418 1422 1424 1426 1427 1430	RINGOLD, JAMES A CHAO, VICTOR F STROWE, ANDREW M WILT, ELLEN B CARTER, ROBERT G KORTESOJA, PAUL A CONLIN, GREGORY A
<ul> <li>1324 CHAO, VICTOR F</li> <li>1327 STROWE, ANDREW M</li> <li>1328 WILT, ELLEN B</li> <li>1400 CARTER, ROBERT G</li> <li>1404 KORTESOJA, PAUL A</li> <li>1407 CONLIN, GREGORY A</li> <li>1410 OMNAAS, REMMERS A</li> <li>1411 SCHULTZ, WILLIAM J</li> <li>1418 BRIERE, SABRA C</li> <li>DAVID CAHILL LAW OFFICE</li> <li>1422 STAMM, KIMBER L</li> <li>1424 HIGGINS, MAL</li> <li>1426 DUFFY, FRANCIS J</li> <li>1427 FACER, JAMES F</li> <li>1430 WRIGHT, ZENOBIA M</li> <li>1435 BLACKBURN, PATRICK J</li> <li>1440 OCCUPANT UNKNOWN,</li> <li>1441 CALVERT, DONALD E</li> <li>1447 STRETCH, THOMAS D</li> <li>1448 BIGNALL, MARGARET C</li> <li>1501 TANNER, WESLEY B</li> <li>1504 BRAND, DAVID M</li> <li>JONES, DESHANAY</li> <li>1506 BROWN, JOAN</li> <li>CUYLER, EVER H</li> <li>GARSTECKI, THOMAS</li> <li>MAXWELL, TERRIE</li> <li>MULLINS, DALE</li> <li>SCHOEN, TIMOTHY Q</li> <li>TERRY, EDGAR</li> <li>WOODS, JAKE</li> <li>WRIGHT, ALISHA</li> <li>1508 BELL, WALTER</li> <li>CARD, SONYA</li> <li>CHRISTOPHER, SEAN R</li> <li>DAVIS, LARRY L</li> <li>MCKELVIE, JOHN D</li> </ul>	1324 1327 1328 1400 1404 1407 1410 1411 1418 1422 1424 1426 1427 1430	CHAO, VICTOR F STROWE, ANDREW M WILT, ELLEN B CARTER, ROBERT G KORTESOJA, PAUL A CONLIN, GREGORY A
<ul> <li>1327 STROWE, ANDREW M</li> <li>1328 WILT, ELLEN B</li> <li>1400 CARTER, ROBERT G</li> <li>1404 KORTESOJA, PAUL A</li> <li>1407 CONLIN, GREGORY A</li> <li>1410 OMNAAS, REMMERS A</li> <li>1411 SCHULTZ, WILLIAM J</li> <li>1418 BRIERE, SABRA C</li> <li>DAVID CAHILL LAW OFFICE</li> <li>1422 STAMM, KIMBER L</li> <li>1424 HIGGINS, MAL</li> <li>1426 DUFFY, FRANCIS J</li> <li>1427 FACER, JAMES F</li> <li>1430 WRIGHT, ZENOBIA M</li> <li>1435 BLACKBURN, PATRICK J</li> <li>1440 OCCUPANT UNKNOWN,</li> <li>1441 CALVERT, DONALD E</li> <li>1447 STRETCH, THOMAS D</li> <li>148 BIGNALL, MARGARET C</li> <li>1501 TANNER, WESLEY B</li> <li>1504 BRAND, DAVID M</li> <li>JONES, DESHANAY</li> <li>1506 BROWN, JOAN</li> <li>CUYLER, EVER H</li> <li>GARSTECKI, THOMAS</li> <li>MAXWELL, TERRIE</li> <li>MULLINS, DALE</li> <li>SCHOEN, TIMOTHY Q</li> <li>TERRY, EDGAR</li> <li>WOODS, JAKE</li> <li>WRIGHT, ALISHA</li> <li>1508 BELL, WALTER</li> <li>CARD, SONYA</li> <li>CHRISTOPHER, SEAN R</li> <li>DAVIS, LARRY L</li> <li>MCKELVIE, JOHN D</li> </ul>	1327 1328 1400 1404 1407 1410 1411 1418 1422 1424 1426 1427 1430	STROWE, ANDREW M WILT, ELLEN B CARTER, ROBERT G KORTESOJA, PAUL A CONLIN, GREGORY A
<ul> <li>1328 WILT, ELLEN B</li> <li>1400 CARTER, ROBERT G</li> <li>1404 KORTESOJA, PAUL A</li> <li>1407 CONLIN, GREGORY A</li> <li>1410 OMNAAS, REMMERS A</li> <li>1411 SCHULTZ, WILLIAM J</li> <li>1418 BRIERE, SABRA C DAVID CAHILL LAW OFFICE</li> <li>1422 STAMM, KIMBER L</li> <li>1424 HIGGINS, MAL</li> <li>1426 DUFFY, FRANCIS J</li> <li>1427 FACER, JAMES F</li> <li>1430 WRIGHT, ZENOBIA M</li> <li>1435 BLACKBURN, PATRICK J</li> <li>1440 OCCUPANT UNKNOWN,</li> <li>1441 CALVERT, DONALD E</li> <li>1447 STRETCH, THOMAS D</li> <li>1448 BIGNALL, MARGARET C</li> <li>1501 TANNER, WESLEY B</li> <li>1504 BRAND, DAVID M JONES, DESHANAY</li> <li>1506 BROWN, JOAN CUYLER, EVER H GARSTECKI, THOMAS MAXWELL, TERRIE MULLINS, DALE SCHOEN, TIMOTHY Q TERRY, EDGAR WOODS, JAKE WRIGHT, ALISHA</li> <li>1508 BELL, WALTER CARD, SONYA CHRISTOPHER, SEAN R DAVIS, LARRY L MCKELVIE, JOHN D</li> </ul>	1328 1400 1404 1407 1410 1411 1418 1422 1422 1424 1426 1427 1430	WILT, ELLEN B CARTER, ROBERT G KORTESOJA, PAUL A CONLIN, GREGORY A
<ul> <li>1400 CARTER, ROBERT G</li> <li>1404 KORTESOJA, PAUL A</li> <li>1407 CONLIN, GREGORY A</li> <li>1410 OMNAAS, REMMERS A</li> <li>1411 SCHULTZ, WILLIAM J</li> <li>1418 BRIERE, SABRA C</li> <li>DAVID CAHILL LAW OFFICE</li> <li>1422 STAMM, KIMBER L</li> <li>1424 HIGGINS, MAL</li> <li>1426 DUFFY, FRANCIS J</li> <li>1427 FACER, JAMES F</li> <li>1430 WRIGHT, ZENOBIA M</li> <li>1435 BLACKBURN, PATRICK J</li> <li>1440 OCCUPANT UNKNOWN,</li> <li>1441 CALVERT, DONALD E</li> <li>1447 STRETCH, THOMAS D</li> <li>148 BIGNALL, MARGARET C</li> <li>1501 TANNER, WESLEY B</li> <li>1504 BRAND, DAVID M</li> <li>JONES, DESHANAY</li> <li>1506 BROWN, JOAN</li> <li>CUYLER, EVER H</li> <li>GARSTECKI, THOMAS</li> <li>MAXWELL, TERRIE</li> <li>MULLINS, DALE</li> <li>SCHOEN, TIMOTHY Q</li> <li>TERRY, EDGAR</li> <li>WOODS, JAKE</li> <li>WRIGHT, ALISHA</li> <li>1508 BELL, WALTER</li> <li>CARD, SONYA</li> <li>CHRISTOPHER, SEAN R</li> <li>DAVIS, LARRY L</li> <li>MCKELVIE, JOHN D</li> </ul>	1400 1404 1407 1410 1411 1418 1422 1424 1426 1427 1430	CARTER, ROBERT G KORTESOJA, PAUL A CONLIN, GREGORY A
<ul> <li>1404 KORTESOJA, PAUL A</li> <li>1407 CONLIN, GREGORY A</li> <li>1410 OMNAAS, REMMERS A</li> <li>1411 SCHULTZ, WILLIAM J</li> <li>1418 BRIERE, SABRA C DAVID CAHILL LAW OFFICE</li> <li>1422 STAMM, KIMBER L</li> <li>1424 HIGGINS, MAL</li> <li>1426 DUFFY, FRANCIS J</li> <li>1427 FACER, JAMES F</li> <li>1430 WRIGHT, ZENOBIA M</li> <li>1435 BLACKBURN, PATRICK J</li> <li>1440 OCCUPANT UNKNOWN,</li> <li>1441 CALVERT, DONALD E</li> <li>1447 STRETCH, THOMAS D</li> <li>1448 BIGNALL, MARGARET C</li> <li>1501 TANNER, WESLEY B</li> <li>1504 BRAND, DAVID M JONES, DESHANAY</li> <li>1506 BROWN, JOAN CUYLER, EVER H GARSTECKI, THOMAS MAXWELL, TERRIE MULLINS, DALE SCHOEN, TIMOTHY Q TERRY, EDGAR WOODS, JAKE WRIGHT, ALISHA</li> <li>1508 BELL, WALTER CARD, SONYA CHRISTOPHER, SEAN R DAVIS, LARRY L MCKELVIE, JOHN D</li> </ul>	1404 1407 1410 1411 1418 1422 1424 1426 1427 1430	KORTESOJA, PAUL A CONLIN, GREGORY A
<ul> <li>1407 CONLIN, GREGORY A</li> <li>1410 OMNAAS, REMMERS A</li> <li>1411 SCHULTZ, WILLIAM J</li> <li>1418 BRIERE, SABRA C DAVID CAHILL LAW OFFICE</li> <li>1422 STAMM, KIMBER L</li> <li>1424 HIGGINS, MAL</li> <li>1426 DUFFY, FRANCIS J</li> <li>1427 FACER, JAMES F</li> <li>1430 WRIGHT, ZENOBIA M</li> <li>1435 BLACKBURN, PATRICK J</li> <li>1440 OCCUPANT UNKNOWN,</li> <li>1441 CALVERT, DONALD E</li> <li>1447 STRETCH, THOMAS D</li> <li>1448 BIGNALL, MARGARET C</li> <li>1501 TANNER, WESLEY B</li> <li>1504 BRAND, DAVID M JONES, DESHANAY</li> <li>1506 BROWN, JOAN CUYLER, EVER H GARSTECKI, THOMAS MAXWELL, TERRIE MULLINS, DALE SCHOEN, TIMOTHY Q TERRY, EDGAR WOODS, JAKE WRIGHT, ALISHA</li> <li>1508 BELL, WALTER CARD, SONYA CHRISTOPHER, SEAN R DAVIS, LARRY L MCKELVIE, JOHN D</li> </ul>	1407 1410 1411 1418 1422 1424 1426 1427 1430	CONLIN, GREGORY A
<ul> <li>1410 OMNAAS, REMMERS A</li> <li>1411 SCHULTZ, WILLIAM J</li> <li>1418 BRIERE, SABRA C DAVID CAHILL LAW OFFICE</li> <li>1422 STAMM, KIMBER L</li> <li>1424 HIGGINS, MAL</li> <li>1426 DUFFY, FRANCIS J</li> <li>1427 FACER, JAMES F</li> <li>1430 WRIGHT, ZENOBIA M</li> <li>1435 BLACKBURN, PATRICK J</li> <li>1440 OCCUPANT UNKNOWN,</li> <li>1441 CALVERT, DONALD E</li> <li>1447 STRETCH, THOMAS D</li> <li>1448 BIGNALL, MARGARET C</li> <li>1501 TANNER, WESLEY B</li> <li>1504 BRAND, DAVID M JONES, DESHANAY</li> <li>1506 BROWN, JOAN CUYLER, EVER H GARSTECKI, THOMAS MAXWELL, TERRIE MULLINS, DALE SCHOEN, TIMOTHY Q TERRY, EDGAR WOODS, JAKE WRIGHT, ALISHA</li> <li>1508 BELL, WALTER CARD, SONYA CHRISTOPHER, SEAN R DAVIS, LARRY L MCKELVIE, JOHN D</li> </ul>	1410 1411 1418 1422 1424 1426 1427 1430	
<ul> <li>1411 SCHULTZ, WILLIAM J</li> <li>1418 BRIERE, SABRA C DAVID CAHILL LAW OFFICE</li> <li>1422 STAMM, KIMBER L</li> <li>1424 HIGGINS, MAL</li> <li>1426 DUFFY, FRANCIS J</li> <li>1427 FACER, JAMES F</li> <li>1430 WRIGHT, ZENOBIA M</li> <li>1435 BLACKBURN, PATRICK J</li> <li>1440 OCCUPANT UNKNOWN,</li> <li>1441 CALVERT, DONALD E</li> <li>1447 STRETCH, THOMAS D</li> <li>1448 BIGNALL, MARGARET C</li> <li>1501 TANNER, WESLEY B</li> <li>1504 BRAND, DAVID M JONES, DESHANAY</li> <li>1506 BROWN, JOAN CUYLER, EVER H GARSTECKI, THOMAS MAXWELL, TERRIE MULLINS, DALE SCHOEN, TIMOTHY Q TERRY, EDGAR WOODS, JAKE WRIGHT, ALISHA</li> <li>1508 BELL, WALTER CARD, SONYA CHRISTOPHER, SEAN R DAVIS, LARRY L MCKELVIE, JOHN D</li> </ul>	1411 1418 1422 1424 1426 1427 1430	OMNAAS, REMMERS A
<ul> <li>1418 BRIERE, SABRA C DAVID CAHILL LAW OFFICE</li> <li>1422 STAMM, KIMBER L</li> <li>1424 HIGGINS, MAL</li> <li>1426 DUFFY, FRANCIS J</li> <li>1427 FACER, JAMES F</li> <li>1430 WRIGHT, ZENOBIA M</li> <li>1435 BLACKBURN, PATRICK J</li> <li>1440 OCCUPANT UNKNOWN,</li> <li>1441 CALVERT, DONALD E</li> <li>1447 STRETCH, THOMAS D</li> <li>1448 BIGNALL, MARGARET C</li> <li>1501 TANNER, WESLEY B</li> <li>1504 BRAND, DAVID M JONES, DESHANAY</li> <li>1506 BROWN, JOAN CUYLER, EVER H GARSTECKI, THOMAS MAXWELL, TERRIE MULLINS, DALE SCHOEN, TIMOTHY Q TERRY, EDGAR WOODS, JAKE WRIGHT, ALISHA</li> <li>1508 BELL, WALTER CARD, SONYA CHRISTOPHER, SEAN R DAVIS, LARRY L MCKELVIE, JOHN D</li> </ul>	1418 1422 1424 1426 1427 1430	
DAVID CAHILL LAW OFFICE 1422 STAMM, KIMBER L 1424 HIGGINS, MAL 1426 DUFFY, FRANCIS J 1427 FACER, JAMES F 1430 WRIGHT, ZENOBIA M 1435 BLACKBURN, PATRICK J 1440 OCCUPANT UNKNOWN, 1441 CALVERT, DONALD E 1447 STRETCH, THOMAS D 1448 BIGNALL, MARGARET C 1501 TANNER, WESLEY B 1504 BRAND, DAVID M JONES, DESHANAY 1506 BROWN, JOAN CUYLER, EVER H GARSTECKI, THOMAS MAXWELL, TERRIE MULLINS, DALE SCHOEN, TIMOTHY Q TERRY, EDGAR WOODS, JAKE WRIGHT, ALISHA 1508 BELL, WALTER CARD, SONYA CHRISTOPHER, SEAN R DAVIS, LARRY L MCKELVIE, JOHN D	1422 1424 1426 1427 1430	
<ul> <li>1422 STAMM, KIMBER L</li> <li>1424 HIGGINS, MAL</li> <li>1426 DUFFY, FRANCIS J</li> <li>1427 FACER, JAMES F</li> <li>1430 WRIGHT, ZENOBIA M</li> <li>1435 BLACKBURN, PATRICK J</li> <li>1440 OCCUPANT UNKNOWN,</li> <li>1441 CALVERT, DONALD E</li> <li>1447 STRETCH, THOMAS D</li> <li>1448 BIGNALL, MARGARET C</li> <li>1501 TANNER, WESLEY B</li> <li>1504 BRAND, DAVID M</li> <li>JONES, DESHANAY</li> <li>1506 BROWN, JOAN</li> <li>CUYLER, EVER H</li> <li>GARSTECKI, THOMAS</li> <li>MAXWELL, TERRIE</li> <li>MULLINS, DALE</li> <li>SCHOEN, TIMOTHY Q</li> <li>TERRY, EDGAR</li> <li>WOODS, JAKE</li> <li>WRIGHT, ALISHA</li> <li>1508 BELL, WALTER</li> <li>CARD, SONYA</li> <li>CHRISTOPHER, SEAN R</li> <li>DAVIS, LARRY L</li> <li>MCKELVIE, JOHN D</li> </ul>	1422 1424 1426 1427 1430	
<ul> <li>1424 HIGGINS, MAL</li> <li>1426 DUFFY, FRANCIS J</li> <li>1427 FACER, JAMES F</li> <li>1430 WRIGHT, ZENOBIA M</li> <li>1435 BLACKBURN, PATRICK J</li> <li>1440 OCCUPANT UNKNOWN,</li> <li>1441 CALVERT, DONALD E</li> <li>1447 STRETCH, THOMAS D</li> <li>1448 BIGNALL, MARGARET C</li> <li>1501 TANNER, WESLEY B</li> <li>1504 BRAND, DAVID M JONES, DESHANAY</li> <li>1506 BROWN, JOAN CUYLER, EVER H GARSTECKI, THOMAS MAXWELL, TERRIE MULLINS, DALE SCHOEN, TIMOTHY Q TERRY, EDGAR WOODS, JAKE WRIGHT, ALISHA</li> <li>1508 BELL, WALTER CARD, SONYA CHRISTOPHER, SEAN R DAVIS, LARRY L MCKELVIE, JOHN D</li> </ul>	1424 1426 1427 1430	
<ul> <li>1426 DUFFY, FRANCIS J</li> <li>1427 FACER, JAMES F</li> <li>1430 WRIGHT, ZENOBIA M</li> <li>1435 BLACKBURN, PATRICK J</li> <li>1440 OCCUPANT UNKNOWN,</li> <li>1441 CALVERT, DONALD E</li> <li>1447 STRETCH, THOMAS D</li> <li>1448 BIGNALL, MARGARET C</li> <li>1501 TANNER, WESLEY B</li> <li>1504 BRAND, DAVID M</li> <li>JONES, DESHANAY</li> <li>1506 BROWN, JOAN</li> <li>CUYLER, EVER H</li> <li>GARSTECKI, THOMAS</li> <li>MAXWELL, TERRIE</li> <li>MULLINS, DALE</li> <li>SCHOEN, TIMOTHY Q</li> <li>TERRY, EDGAR</li> <li>WOODS, JAKE</li> <li>WRIGHT, ALISHA</li> <li>1508 BELL, WALTER</li> <li>CARD, SONYA</li> <li>CHRISTOPHER, SEAN R</li> <li>DAVIS, LARRY L</li> <li>MCKELVIE, JOHN D</li> </ul>	1426 1427 1430	
<ul> <li>1427 FACER, JAMES F</li> <li>1430 WRIGHT, ZENOBIA M</li> <li>1435 BLACKBURN, PATRICK J</li> <li>1440 OCCUPANT UNKNOWN,</li> <li>1441 CALVERT, DONALD E</li> <li>1447 STRETCH, THOMAS D</li> <li>1448 BIGNALL, MARGARET C</li> <li>1501 TANNER, WESLEY B</li> <li>1504 BRAND, DAVID M</li> <li>JONES, DESHANAY</li> <li>1506 BROWN, JOAN</li> <li>CUYLER, EVER H</li> <li>GARSTECKI, THOMAS</li> <li>MAXWELL, TERRIE</li> <li>MULLINS, DALE</li> <li>SCHOEN, TIMOTHY Q</li> <li>TERRY, EDGAR</li> <li>WOODS, JAKE</li> <li>WRIGHT, ALISHA</li> <li>1508 BELL, WALTER</li> <li>CARD, SONYA</li> <li>CHRISTOPHER, SEAN R</li> <li>DAVIS, LARRY L</li> <li>MCKELVIE, JOHN D</li> </ul>	1427 1430	
<ul> <li>1430 WRIGHT, ZENOBIA M</li> <li>1435 BLACKBURN, PATRICK J</li> <li>1440 OCCUPANT UNKNOWN,</li> <li>1441 CALVERT, DONALD E</li> <li>1447 STRETCH, THOMAS D</li> <li>1448 BIGNALL, MARGARET C</li> <li>1501 TANNER, WESLEY B</li> <li>1504 BRAND, DAVID M</li> <li>JONES, DESHANAY</li> <li>1506 BROWN, JOAN</li> <li>CUYLER, EVER H</li> <li>GARSTECKI, THOMAS</li> <li>MAXWELL, TERRIE</li> <li>MULLINS, DALE</li> <li>SCHOEN, TIMOTHY Q</li> <li>TERRY, EDGAR</li> <li>WOODS, JAKE</li> <li>WRIGHT, ALISHA</li> <li>1508 BELL, WALTER</li> <li>CARD, SONYA</li> <li>CHRISTOPHER, SEAN R</li> <li>DAVIS, LARRY L</li> <li>MCKELVIE, JOHN D</li> </ul>	1430	
<ul> <li>1435 BLACKBURN, PATRICK J</li> <li>1440 OCCUPANT UNKNOWN,</li> <li>1441 CALVERT, DONALD E</li> <li>1447 STRETCH, THOMAS D</li> <li>1448 BIGNALL, MARGARET C</li> <li>1501 TANNER, WESLEY B</li> <li>1504 BRAND, DAVID M JONES, DESHANAY</li> <li>1506 BROWN, JOAN CUYLER, EVER H GARSTECKI, THOMAS MAXWELL, TERRIE</li> <li>MULLINS, DALE SCHOEN, TIMOTHY Q TERRY, EDGAR</li> <li>WOODS, JAKE WRIGHT, ALISHA</li> <li>1508 BELL, WALTER</li> <li>CARD, SONYA CHRISTOPHER, SEAN R DAVIS, LARRY L MCKELVIE, JOHN D</li> </ul>		
<ul> <li>1440 OCCUPANT UNKNOWN,</li> <li>1441 CALVERT, DONALD E</li> <li>1447 STRETCH, THOMAS D</li> <li>1448 BIGNALL, MARGARET C</li> <li>1501 TANNER, WESLEY B</li> <li>1504 BRAND, DAVID M JONES, DESHANAY</li> <li>1506 BROWN, JOAN CUYLER, EVER H GARSTECKI, THOMAS MAXWELL, TERRIE MULLINS, DALE SCHOEN, TIMOTHY Q TERRY, EDGAR WOODS, JAKE WRIGHT, ALISHA</li> <li>1508 BELL, WALTER CARD, SONYA CHRISTOPHER, SEAN R DAVIS, LARRY L MCKELVIE, JOHN D</li> </ul>		
<ul> <li>1441 CALVERT, DONALD E</li> <li>1447 STRETCH, THOMAS D</li> <li>1448 BIGNALL, MARGARET C</li> <li>1501 TANNER, WESLEY B</li> <li>1504 BRAND, DAVID M JONES, DESHANAY</li> <li>1506 BROWN, JOAN CUYLER, EVER H GARSTECKI, THOMAS MAXWELL, TERRIE MULLINS, DALE SCHOEN, TIMOTHY Q TERRY, EDGAR WOODS, JAKE WRIGHT, ALISHA</li> <li>1508 BELL, WALTER CARD, SONYA CHRISTOPHER, SEAN R DAVIS, LARRY L MCKELVIE, JOHN D</li> </ul>		-
<ul> <li>1447 STRETCH, THOMAS D</li> <li>1448 BIGNALL, MARGARET C</li> <li>1501 TANNER, WESLEY B</li> <li>1504 BRAND, DAVID M JONES, DESHANAY</li> <li>1506 BROWN, JOAN CUYLER, EVER H GARSTECKI, THOMAS MAXWELL, TERRIE MULLINS, DALE SCHOEN, TIMOTHY Q TERRY, EDGAR WOODS, JAKE WRIGHT, ALISHA</li> <li>1508 BELL, WALTER CARD, SONYA CHRISTOPHER, SEAN R DAVIS, LARRY L MCKELVIE, JOHN D</li> </ul>		
<ul> <li>1448 BIGNALL, MARGARET C</li> <li>1501 TANNER, WESLEY B</li> <li>1504 BRAND, DAVID M JONES, DESHANAY</li> <li>1506 BROWN, JOAN CUYLER, EVER H GARSTECKI, THOMAS MAXWELL, TERRIE MULLINS, DALE SCHOEN, TIMOTHY Q TERRY, EDGAR WOODS, JAKE WRIGHT, ALISHA</li> <li>1508 BELL, WALTER CARD, SONYA CHRISTOPHER, SEAN R DAVIS, LARRY L MCKELVIE, JOHN D</li> </ul>		
<ul> <li>1501 TANNER, WESLEY B</li> <li>1504 BRAND, DAVID M JONES, DESHANAY</li> <li>1506 BROWN, JOAN CUYLER, EVER H GARSTECKI, THOMAS MAXWELL, TERRIE MULLINS, DALE SCHOEN, TIMOTHY Q TERRY, EDGAR WOODS, JAKE WRIGHT, ALISHA</li> <li>1508 BELL, WALTER CARD, SONYA CHRISTOPHER, SEAN R DAVIS, LARRY L MCKELVIE, JOHN D</li> </ul>		
<ul> <li>1504 BRAND, DAVID M JONES, DESHANAY</li> <li>1506 BROWN, JOAN CUYLER, EVER H GARSTECKI, THOMAS MAXWELL, TERRIE MULLINS, DALE SCHOEN, TIMOTHY Q TERRY, EDGAR WOODS, JAKE WRIGHT, ALISHA</li> <li>1508 BELL, WALTER CARD, SONYA CHRISTOPHER, SEAN R DAVIS, LARRY L MCKELVIE, JOHN D</li> </ul>		
JONES, DESHANAY 1506 BROWN, JOAN CUYLER, EVER H GARSTECKI, THOMAS MAXWELL, TERRIE MULLINS, DALE SCHOEN, TIMOTHY Q TERRY, EDGAR WOODS, JAKE WRIGHT, ALISHA 1508 BELL, WALTER CARD, SONYA CHRISTOPHER, SEAN R DAVIS, LARRY L MCKELVIE, JOHN D		
<ul> <li>1506 BROWN, JOAN CUYLER, EVER H GARSTECKI, THOMAS MAXWELL, TERRIE MULLINS, DALE SCHOEN, TIMOTHY Q TERRY, EDGAR WOODS, JAKE WRIGHT, ALISHA</li> <li>1508 BELL, WALTER CARD, SONYA CHRISTOPHER, SEAN R DAVIS, LARRY L MCKELVIE, JOHN D</li> </ul>		
CUYLER, EVER H GARSTECKI, THOMAS MAXWELL, TERRIE MULLINS, DALE SCHOEN, TIMOTHY Q TERRY, EDGAR WOODS, JAKE WRIGHT, ALISHA 1508 BELL, WALTER CARD, SONYA CHRISTOPHER, SEAN R DAVIS, LARRY L MCKELVIE, JOHN D		
GARSTECKI, THOMAS MAXWELL, TERRIE MULLINS, DALE SCHOEN, TIMOTHY Q TERRY, EDGAR WOODS, JAKE WRIGHT, ALISHA 1508 BELL, WALTER CARD, SONYA CHRISTOPHER, SEAN R DAVIS, LARRY L MCKELVIE, JOHN D		
MAXWELL, TERRIE MULLINS, DALE SCHOEN, TIMOTHY Q TERRY, EDGAR WOODS, JAKE WRIGHT, ALISHA 1508 BELL, WALTER CARD, SONYA CHRISTOPHER, SEAN R DAVIS, LARRY L MCKELVIE, JOHN D		
MULLINS, DALE SCHOEN, TIMOTHY Q TERRY, EDGAR WOODS, JAKE WRIGHT, ALISHA 1508 BELL, WALTER CARD, SONYA CHRISTOPHER, SEAN R DAVIS, LARRY L MCKELVIE, JOHN D		
SCHOEN, TIMOTHY Q TERRY, EDGAR WOODS, JAKE WRIGHT, ALISHA 1508 BELL, WALTER CARD, SONYA CHRISTOPHER, SEAN R DAVIS, LARRY L MCKELVIE, JOHN D		
TERRY, EDGAR WOODS, JAKE WRIGHT, ALISHA 1508 BELL, WALTER CARD, SONYA CHRISTOPHER, SEAN R DAVIS, LARRY L MCKELVIE, JOHN D		
WOODS, JAKE WRIGHT, ALISHA 1508 BELL, WALTER CARD, SONYA CHRISTOPHER, SEAN R DAVIS, LARRY L MCKELVIE, JOHN D		
WRIGHT, ALISHA 1508 BELL, WALTER CARD, SONYA CHRISTOPHER, SEAN R DAVIS, LARRY L MCKELVIE, JOHN D		
1508 BELL, WALTER CARD, SONYA CHRISTOPHER, SEAN R DAVIS, LARRY L MCKELVIE, JOHN D		
CARD, SONYA CHRISTOPHER, SEAN R DAVIS, LARRY L MCKELVIE, JOHN D		
CHRISTOPHER, SEAN R DAVIS, LARRY L MCKELVIE, JOHN D		-
DAVIS, LARRY L MCKELVIE, JOHN D		
MCKELVIE, JOHN D		
OMELI, RAPHAEL E		
		-
		OMELI, RAPHAEL E
		OMELI, RAPHAEL E REESE, GREGORY
	1509	OMELI, RAPHAEL E




-

Source EDR Digital Archive

(Cont'd)

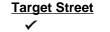
- 1517 WILLIAMS, KAREN C
- 1520 OCCUPANT UNKNOWN,
- 1525 HENDRICKS, JAYNE A
- 1529 KIRSHNER, ANDREW J
- 1533 CARROLL, LIAM
- 1540 NEWMAN, MARK
- 1541 CHEEK, TIMOTHY M
- 1548 TRIM, BRIAN J
- 1549 HERMANSSON, SOREN
- 1601 OCCUPANT UNKNOWN,
- 1611 KNOX, JAMES E



-

Source EDR Digital Archive

<ul> <li>1300 HUANG, JIN</li> <li>1305 KEANE, EDWARD W</li> <li>1308 ABRAMSON, DAVID</li> <li>1309 KRUZ, JAMES A</li> <li>1312 CARON, DAVID H</li> </ul>	
1308ABRAMSON, DAVID1309KRUZ, JAMES A	
1309 KRUZ, JAMES A	
1312 CARON, DAVID H	
1314 STOLL, PHILIP L	
1317 OCCUPANT UNKNOWN,	
1324 CHAO, VICTOR F	
1327 STROWE, ANDREW M	
1328 WILT, ELLEN B	
1400 CARTER, ROBERT G	
1404 KORTESOJA, PAUL A	
1410 OMNAAS, JOHN R	
1411 SCHULTZ, WILLIAM J	
1417 OCCUPANT UNKNOWN,	
1418 BRIERE, SABRA C	
DAVID CAHILL	
1419 WALKER, DANIEL C	
1422 HANIFORD, LAURA C	
1423 BOWSER, RODGER M	
GEEBEE	
1424 COHEN, RHONDA B	
1426 DUFFY, FRANCIS J	
1427 BLOME, JASON A	
REALE, STEVEN M	
ZIMMERMAN, ERIC	
1430 IRELAND, MATT A	
1435 BLACKBURN, PATRICK J	
1441 ARXX INSULATED CONC	RETE
CALVERT, DONALD E	
1447 STRETCH, THOMAS D	
1448 BIGNALL, MARGARET C	_
1504 CHAMBERS, ROBYN	- 1
	- I
	- I
	- I
PEREZ, RICHARD P	- I
1506 BELL, WALTER	- 1
	- I
	- I
SCHOEN, TIMOTHY Q	- I
SUTTON, DIAN J	- I
	- I
1508 DRUMMER, HENRY L	
MCKELVIE, JOHN D	
SHEPPARD, KEITH R	
SHIPP, JACKIE	



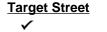
-

Source EDR Digital Archive

# BROADWAY ST 2005

(Cont'd)

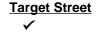
1509	KERR, NORMAN C
1517	WILLIAMS, KAREN C
1520	MCLAUGHLIN, DANIEL D
1525	GARDNER, ROSMARY
1529	ROWDEN, STEPHANIE G
1533	CARROLL, LEE M
1540	OWENS, LARRY T
1541	CHEEK, TIMOTHY M
1548	ANN ARBOR THEATRE & CULTURAL
	TRIM, BRIAN J
1549	HERMANSSON, SOREN
1553	BUCKBEE, JOHN W
1601	GUINN, LESLIE W
1602	DAWSON, DAVID L
1611	KNOX, JAMES E
1612	ALEXANDER, PEARL



-

Source EDR Digital Archive

1300	OCCUPANT UNKNOWN,
1305	KEANE, EDWARD W
	PINCH, ADELA
1308	ADHIKARY, G
1309	AXELROOD, DEBBIE
	KRUZ PHOTOGRAPHICS
	KRUZ, JIM
1312	CARON, DAVID
1314	STOLL, NANCY
1324	CHAO, VICTOR
1327	STROWE, ANDREW
1328	WILT, ELLEN B
1400	CARTER, ROBERT G
1404	KORTESOJA, PAUL
1407	CONLIN, GREGORY
1407	OCCUPANT UNKNOWN,
1409	OMNAAS, JOHN
1410	REMMERS, ANN E
1411	SCHULTZ, JAMES W
1411	WALKER, JOHANNA
1417	
1410	BRIERE, SABRA
	CAHILL DAVID ATTORNEY
1 1 1 0	CAHILL, D
1419	WALKER, DANIEL
1422	RODA, KIRK
1423	MEPHAM, RACHEL A
1424	BRIGGS, C
1426	DUFFY, FRANCIS
4.407	SHERMAN, WILLIAM
1427	POLLINA, ROBERT G
	ZIMMERMAN, ERIC H
1430	FELIX, C
1432	MILLER, ANDREA A
1435	BLACKBURN, PATRICK J
1440	OCCUPANT UNKNOWN,
1447	STRETCH, THOMAS D
1448	BIGNALL, M C
1504	FOUTCH, KATHRYN
1506	BEST, JOHN L
	DANIELS, GREGORY
	FALLETICH, THOMAS L
	WITTEN, REX
	WOODS, JAKE
1508	EKO, MARILYN
	MCKELVIE, DOUG
	SHEPPARD, KEITH R
	SMITH, CLINTON L
1509	OCCUPANT UNKNOWN,
1510	OCCUPANT UNKNOWN,
1517	WILLIAMS, KAREN C




-

Source EDR Digital Archive

# BROADWAY ST 2000


(Cont'd)

1520	MCLAUGHLIN, BILL
1529	CORON, STEVEN P
1533	BRETT, ANNE M
	CARROLL, LEE
1540	OWENS, DAVID H
1541	CHEEK, TIMOTHY
	SCHNEGGENBURGER, ELAINE W
1548	TRIM, BRIAN
1549	DAVIES, DOUGLAS D
	HANNA-DAVIES, TOBI
1553	ARBOR CARE
	GREENE, EARL W
1601	GUINN, LESLIE W
1611	KNOX, JAMES E
1612	BRISENO, A F
	HABEL, DANA R
	MARTIN, JARED T
	MCPEAK, DANIEL L



-

1300	SIBERT, HAROLD A
1305	YABLO, STEPHEN
1308	BROADWY BRDNG KNNL
	MRS B E MILLER
	OCCUPANT UNKNOWNN
1309	AXELROOD, DEBBIE
	EWALD MOTION PCTRS
	EWALD MOTION PICTURES
	KRUZ PHOTOGRAPHICS
	KRUZ, JIM
1312	ABRAMSON, DAVID
1314	LINCOLN, NANCY
	STOLL, PHILIP
1317	OCCUPANT UNKNOWNN
1324	BALLIET, JEAN L
	CHAO, VICTOR
	EARLE, MICHAEL
1327	STROWE, ANDREW
1328	WILT, ELLEN B
1400	OCCUPANT UNKNOWNN
1407	MAKI, EUGENE
1410	OMNAAS, JOHN
	REMMERS, ANN E
1411	SCHULTZ, JAMES W
1417	KECK, THOMAS J
1418	BRIERE, SABRA
1419	OCCUPANT UNKNOWNN
1423	ROTH, ARI
1424	
1426	
1427	NIETHAMMER, LYCIA SCHNEGGENBURGER, DAVID
	•••••••••••••••••••••••••••••••••••••••
1420	ZIMMERMAN, ERIC H
1430	MONTAGUE, P C
1432	TURNER, L
1435 1440	BLACKBURN, PATRICK J
1440	LANDRY, JOSEPH CALVERTS INDUSTRIAL SVC
1441	STRETCH, THOMAS D
1447	HOSSLER, PAUL A
1501	HOUGH, CHRIS
1501	FOUTCH, KATHRYN
1004	TESSMER, RICHARD
1506	BELL, HESTER
.000	GONZALEZ, EDWARD
	MORGAN, DONALD
	SLAVIK&ASSOCS
	THOMAS, RAYMOND



-

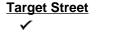
Source EDR Digital Archive

# BROADWAY ST 1995

W

(Cont'd)

1508	DAIGLE, DONALD
	GINYARD, C
	PILLER, DARLENE L
	ROBINSON, GOIN
	SMITH, DOROTHY
	WALLACE. DAISY
1509	MAJORS, STEVEN
1517	WILLIAMS, KAREN C
1520	MCLAUGHLIN, BILL
1525	HENDRICKS, R A
1529	CORON, STEVEN P
1533	BRETT, ANNE M
	CARROLL, LEE
1540	OWENS, DAVID H
1541	CHEEK, TIMOTHY
	SCHNEGGENBURGER, ELAINE
1548	TRIM, BRIAN
1549	HANNADAVIES, TOBI
1553	ARBOR CARE
	GREENE, EARL W
1601	GUINN, LESLIE W
1610	OCCUPANT UNKNOWNN
1611	KNOX, JAMES E
1612	BALGOYEN, MARVIN
	ELWYN, TODD
	ORANGE, RICHARD J
	VOORHEES, PETER
	WEINER, STEVE



-

1300	NOVESS, MARY
	SIBERT, HAROLD A
1305	TOTHFEJEL, S
1308	BROADWY BRDNG KNNL
	MILLER, B E
	MRS B E MILLER
1309	AXELROOD, DEBBIE
	KRUZ PHOTOGRPHCS
	KRUZ, JIM
1312	ABRAMSON, DAVID
1317	NELSON, WARREN
1324	BALLIET, JEAN L
	CHAO, VICTOR
1327	STROWE, ANDREW
1328	GHITALLA, ARMANDO A
1400	CARTER, ROBERT G
1407	MAKI, EUGENE
1410	PETERS, JAMES M
1411	SCHULTZ, JAMES W
1417	KECK, THOMAS J
1418	BRIERE, SABRA
	CAHILL, DAVID
1423	CRITTENDEN CNSLTNG
	FOLD IT
1424	STEWART, G
1426	MAHLER, KRISTIN
1427	KERWIN, MARY L
	ZIMMERMAN, ERIC H
1435	BLACKBURN, PATRICK J
	SCHNEGGENBURGER, DAVID
1447	STRETCH, THOMAS D
1501	HOUGH, R E
1506	DUPSLAFF, WILLIAM
1520	MCLAUGHLIN, BILL
1529	CORON, STEVEN P
1533	BRETT, ANNE M
	CARROLL, LEE
1540	OWENS, DAVID H
1541	SCHNEGGENBURGER, ELAINE W
1548	TRIM, BRIAN
1549	DAVIES, DOUGLAS D
	HANNADAVIES, TOBI
1553	ARBOR CARE
	GREENE, EARL W
	MCCULLOUGH, JAMES C
1601	GUINN, LESLIE W
1611	
•	KNOX, JAMES E
15068	HARRIS, LULAMAE
15081	HARRIS, LULAMAE FOUTCH, KATHRYN
	HARRIS, LULAMAE FOUTCH, KATHRYN

Target Street  $\checkmark$ 

Source Polk's City Directory

### BROADWAY ST 1988

1164 Dayringer Bakery sls 662-5210 1166-68 Wright & Filippis Inc artificial limbs-hosp equip 662-6668 1170 Penthouse Hair Designs 663-4896 1201 Opipari Antony 665-1316 1203 Quint Lizabeth A 1206 Vacant 1207 Naturale Fran 995-2084 1209 Crane Joan R 769-7644 1210 Vacant 1213 Mahler Kevin Z 996-4659 1215 Baisch Con L 668-1027 1216 Moss Lawrence S 769-1360 1219 No Return 1221 Spatafora Jas L 665-4341 1222 Dybdahl Ryan 996-1746 1225 Lim Lily 994-3795 1227 Grills Norma J @ 665-5219 1230 Stark John D 995-2710 JONES DR BEGINS 1300 Novess Mary 662-1919 Sibert Harold A @ 662-1573 1305 Winney Bertha M Mrs @ 668-6439 1308 Broadway Boarding Kennels 662-0740 Miller Phyllis Mrs 1309 Axelrod Deborah 668-7974 1312#Abramson David 668-0955 1314 Vacant 1317 Clem L W Mrs @ 662-1853 1324 Burchard Robt J 1327 Strowe Andrew M 665-8980 1328 Ghitalla Amando A O 1400 Carter Robt G @ 761-8619 1404 Kortesoja Paul 994-4497 1407 Maki Eug W @ 761-7989 1410 Peters James M @ 665-5848 1411 Vacant 1417 Roberts Winifred 662-0895 1418 Cahill David P © 769-0753 1419 Bailey Wm H 761-8520 1422 Vacant 1423 Mackey Jas T 665-3970 1424 Rogers Richd 662-6187 1426 Pointon Douglas G @ 747-9015 1427 Zimmerman Eric 665-2513 Kerwin M L 682-2838



### <u>Source</u>

Polk's City Directory

# **BROADWAY ST** 1988

BROADWAY ST-Contd 1430 Stepka David 668-0516 1432 Sockow T L 662-4446 1435 Blackburn Patk J @ 668-7641 1440 Kirschner Robt 995-3268 1441 Calvert Donald E 996-8834 1447 Stretch Thos D 665-0054 1448 Bignall Margt C 1501 Hough R Christopher 662-3830 504 Broadway Terrace Aparti Al Vacant A2 Vacant A3 Riley Rita 994-0614 A4 Walker S 668-7461 1506 Apartments **B1** Vacant B2 Askew Wm 996-8419 B3 Ginyard C 665-0461 B4 Huesman Erwin B5#Harper M B6 Dupstaff Wm 668-1340 **B7** Vacant B8 Harris Lulamae 665-5130 1508 Apartments C1 Hall M L 663-3642 C2 Mc Clain Mae 668-0479 C3#Harmon Steve C4 Wallace Daisy 668-8876 1509#Clauson Lee B @ 663-7058 1517 Burnham Wm @ 663-1240 1520 Freedman David N @ 662-1818 1525 Vacant 1529 Coron Steven 668-1620 1533 Brett Anne M 665-7890 1540 Owens David H @ 662-5253 1541 Schneggenburger Elaine W Mrs © 662-1407 1548 Vacant 1549 Justin A 1553#Greene Earl 662-8307 ★Mc Cullough Jas S 662-8307 CEDAR BEND DR BEGINS CITY PARK BEGINS 1601 Rehberg Elsa D Mrs @ 668-8268 1611 Larson Steve L 761-6744 1612 Corcoran Patk 769-5769 LEAIRD DR ENDS 1628 Cash Travis R © 668-6250 1628½★Krzywozycki Brian M 662-7915 1636 Ziph Benj 996-1241 1638 Varone Alice E Mrs © 769-5096 Osment Michl 995-0283 1640 Heirich Max A 668-1008 1643 Marshall David 1647 Tejada Irene B @ 662-2677 1653 Mayer Elmer E @ 662-3402 1660#Hyzy Robt C 769-0875 No Return Lambrix Brice 668-7961 ★Woodward Jas 769-0875 1667 Pettiford Ida M @ 662-8603 1673 Gause Lawrence Jr © 665-8375 1674 Mainwaring B W Jr © 662-0516 1675 Mcobertson Gary N 662-3432 1676 Yang Wei-Hsuh © 662-3866 1677 Bertoni J 665-0752 1679 Saint Aidan's Episcopal Church 663-5503 Northside Presbyterian Church 663-5503 1681 Highland Apartments The 769-3672 101#Chambers Evan 663-8959 102 No Return 103 Chang Kee-Mar 761-1130 104 Fisher Margt A 761-1824 201 Warren Kevin 747-7595 202★Molenda K 203#Kilar Karen 662-0892 204 Hess John O 761-5002 301#Thowen Paul 747-9847 302#Mitchel Billie 662-8748 303 Dodge Jas M 761-6317 304 Dunn Gregory 995-9097 401 Sami Miles 662-0033 402#Hayes Todd 973-7284

403#Kim R 665-5458 404 Longworth Peter 662-7479 1683 Highland Apts The 769-3672 101 Herrmann Eliz 996-5507 102 Peterson Michl 996-0427 103 Kammerfelle Andrew 747-6794 104 Biedron Robt 769-2566 201 Kauffman Sonna L 761-6411 202 Dunn Brian J 747-7341 203 Poschel Paul 663-4420 204 Brackett David B 665-2570 301 Barker 302 No Return 302 Suna Antoni 303 Jackson Jane 995-3618 304 Vacant 401 Brown Kenneth 662-8579 402 Mc Iver Frances P 996-5829 403 Bernner Suanne 995-5964 404 Stebleton Michelle M 995-8767 1685 Highland Apts The 101 Wagner W C 761-6275 102 Bolander John E 662-7638 103 Tutt Marcel N 747-6716 104 Overr Harold K 663-6185 201 Morton Juan 663-0272 202 Christianson E M 761-5734 203 Sheets Kalan 761-2606 204 Meyer Roberta M 747-1215 302#Garrison V 303 Posey Kelly L 662-9775 304 Hannibal Mark C 665-8356 401 Webber Jas G 665-1129 402 Palmer John D 995-0935 403 Koziol Wladyslaw W 994-4465 404 Lennon Lisa A 995-1334 1687 Highland Apts The 769-3672 101 Grant Robt 665-5057 102 No Return 103 Eastin Lynn J 761-9026 104 Lee David 994-3112 201 Middleton Wanda 668-7599 202 Meeuwsen Jeffery L 994-4090 204 Dickey Marc R 761-5002 301 Mitchell Bill 668-7564 302★Riepma Susan 303 Bohne Jas E 747-6351 304 Hass John O 761-5002 401 Clark Chas T 996-0374 402 No Return 403 Hyung Joo-Kim 747-6563 1693 Highland Apts The 769-3672 001 Ecomides Jason 761-9480 002 Harokopus Wm P Jr 747-9788 101 Ladehoff Paul H 761-7093 102#Anderson Timothy 761-7420 103 Chung Wen-Tuen 663-3531 104 Doornink Chas 665-2716 201 White Ruth 747-7481 202\*Gurin Michl H 761-1813 203#Glockzin Donna J 665-2716 204 Carlin Jay R 747-8936 301 Frisch M F 662-4626 302 Cowan Bonita 994-9198 303 White Walter 747-7481 304 Bergmar David 994-5085 401 Majunder R 665-9328 402 Jameson Kathy 994-3712 403 Hicks Kathleen 995-7241 404 Artonakas Cath 662-3795 1695 Highland Apts The 769-7632 101 No Return 102 Oliver Alice N 996-9071 103 Desai Rajiv S 769-7271 104 Aboushaer Osama 201 Mc Kee Eric J 747-8359 202#Sutherland Sharon 662-4195 202 Lynes Kristin A 747-9614 203 Lynes Kristin A 747-9614 204#Otter Duane E 995-0543 301#Smiejel David 995-2784 302 Melvyn Mary B 769-2451 303 Deutsch Nicholas 662-7617 304 Feiranova Mary E 761-7536 401 Bower Gary A 994-8602



Source

Polk's City Directory

# BROADWAY ST 1984

BROADWAY ST-Contd Freedman I Company junk dealer 662-0317 1115 Broadway Gift Center The gifts & cards 761-4280 1120 Broadway Norge Indry self serv 995-2767 1123 Root Brothers Collection Service 769-2600 1133 Dictaphone Corporation 761-1333 1135 Dictaphone Corp addl sp 1137 State Farm Insurance 995-9288 1139 Jumbo Steak Hoagie restr 769-3524 1140 Kroger Company (Br) 665-0979 1141 Domino's Pizza 769-5511 1145 State Rehabilitation Services (Med Serv Dist Ofc) 763-1534 1149 Thrift Shop used clo 662-6771 1151 Broadway Fried Chicken 761-8611 1156 National Bank & Trust Co Of Ann Arbor (Br) 995-8060 1160 D J's Pizza 665-7777 1162 Manna International Foods & Gifts 663-6868 1166-68 Wright & Filippis artificial limbs 662-6668 1170 Penthouse Hair Designs 663-4896 1201 No Return 1203 Sottini Joe 1206 Vacant 1207 Naturale Fran 995-1610 1209 No Return 1210 Carrington Clarence W Rev © 668-8046 1213\*Long Raymond 996-5877 1215 Vacant 1216 Ward David L 769-0836 1219 Liever Daman M 769-3202 1221\*Ross Ellen 1222 Vacant 1225 Lamp Mark K 994-4299 1227 Grills Norma J © 665-5219 1230 Stark John D 995-2710 JONES DR BEGINS 1300 Novess Mary 662-1919 Sibert Harold A © 662-1573 1305 Winney Bertha M Mrs © 668-6439 1308 Broadway Boarding Kennels 662-0740 Miller Phyllis Mrs 1309 Harker Christian 662-3939 1312 Sibert Donald E ◎ 663-8381 1314 Jickling Julia J 761-4809 1317 Clem L W Mrs © 662-1853 1324 Sandford Kerry A 761-6112 1327 Strowe Andrew M 665-8980 1328 Peregon Kenneth @ 994-6215 1400 Carter Robt G @ 761-8619 1404+Clark Walter J 1407 Maki Eug W © 761-7989 1410 Peters James M © 665-5848 1411 Brooks Michl 1417 Keck Tom 1418 Young Lorna 996-2854 1419 Stern Claudette 1422 Scott Ninona Mrs © 665-9825 1423 Kupp L Herbert 663-5562 1424 Rogers Richd 1426 Camp B 1427 Zimmerman Eric 665-2513 Vacant 1430 Stepka David 668-0516 1432 Carlson Barbara 662-2009 1435 Blackburn Patk J © 668-7641 1440 No Return 1441 Calvert Donald E @ 996-8234 1447 Stretch Thos D 665-0054 1448 Bignall Margt C 1501\*Mollov Carl J 1504 Broadway Terrace Apartments A1\*Matt Geo A2 Bradley Linda A3 Riley Rita A4 Huesman Erwin **1506** Apartments **B1** Williams Barry

B2 Askew Wm 996-8419 **B3** Vacant B4 Binkowski Stan J 769-1819 B5 Stevenson Hattie 662-2425 B6 Dupstaff Wm B7\*Tucker F 761-2405 B8 Harris Lula 665-5130 Apartments C1 Vacant C2 Vacant C3 Harmon S Wallace Daisy 668-8876 1509 Stratos Violet C Mrs @ 994-012 1517 Burnham Wm @ 663-1240 1520 Freedman David N © 662-1818 1525\*Walker James J 1529 Takahashi Takashi 1533 Wolf Theo 665-8430 1540 Faye Edie M Mrs © 662-1282 1541 Schneggenburger Elaine W Mrs © 662-1407 1548 Aldridge Alexandra 996-4555 1549 Davies Douglas D 662-7869 1553 Greene Earl W 662-8307 CEDAR BEND DR BEGINS CITY PARK BEGINS 1601 Rehberg Elsa D Mrs © 668-8268 1611 Larson Steve L 662-3452 1612 Corcoran Patk 769-5769 LEAIRD DR ENDS 1628 Cash Demaris E Mrs © 668-6250 1628<sup>1</sup>/<sub>2</sub> \*Mc Alinden Sean P 662-2665 1636 Ziph Benj 996-1241 1638 Varone Alice E Mrs © 769-5096 Osment Michl 1640 Heirich Max A 668-1008 1643 Pommerening Ann © 668-8895 1647 Tejada Irene B © 662-2677 1653 Mayer Elmer E © 662-3402 1660 No Return Keegstra Danl J Lambrix Brice 668-7961 De Munoz Leonor 1667 Pettiford Ida M @ 662-8603 1673 Gause Lawrence Jr @ 665-8375 1674 Mainwaring B W Jr @ 662-0516 1675\*Macarus Kimmer 761-3061 1676 Garver Hugh C @ 662-5377 1677 Bertoni J 665-0752 1679 Saint Aidan's Episcopal Church 663-5503 Northside Presbyterian Church 663-5503 1681 Highland Apartments The 769-3672 101 Stern Robin L 665-2384 102\*Hutnik Gary 103\*Newton Lawrence 995-2988 104 Hille Charles R 663-4198 201\*Brown Gary 202\*Glick Danl 203\*Katsarelis Tomas 204 Miskey N 301\*Kang J 302+Borgert Alan 303\*Meyers Dan 304\*Kaptain Lacy 401 Agopian Aram 662-3380 402 Pulgram C 403 Dunn G 404 Crawford N 663-2042 1683 Highland Apts The 101 Herrmann Eliz 996-5507 102 Gyure Mark F 769-7021 103\*Chappell D 104 Buslee Wm 663-2396 201 Kauffman Donna L 761-6411 202 Lewis Steve 996-0564 203 Poschel T 204\*Catlin Geo 301\*Gagnon Morris 302\*Jackson Ron 303\*Anderson P 663-0975 304 Boyk Danl 996-0051 401★Brown Frank 402\*Sung An

403+Kronik Lauren 404 Symanow Robt 1685 Highland Apts The 101\*Ray Richd 102\*Gesina Tony 103 Castillon Lynne D 104 Zahn Walburga 663-4842 201 Ruth Rebecca 769-3403 202\*Guest John 203 Brophy W 204 Ballantine Keith 301 Bixler Danae 995-5274 302 Goram Shioihian 994-6654 303★Mc Call T 304+Falahee A 401\*Peters T 402\*Lineback Erin 403\*Mc Govern Geo 668-1875 404 Haase Tracey A 995-9210 1687 Highland Apts The 101 Grant Robt 665-5057 102★Schneggenburger S 103\*Jaeger M 104 Lai P 201\*Jansson Mark 202\*Chamberlain R 203\*Kilar R 204 Lang F 301\*Jackson P 302\*Wagner Ted 303 Voth Deana 304\*Caldwell Edw 401\*Richter D 402 Hayes Dawn 761-2234 403 Hatten Robt S 668-8357 404 Thompson D 1693 Highland Apts The 001 Wisner P 668-7448 002\*Mears B 101 Stauffer S 102 White R 103 Malaska D 104 Werner M 201\*Ryoo S 202 Snyder Bradford 203 Miller J Jr 204**\***Graf S 301 Caplan S 662-4626 302 Rogers Thos 663-5123 303 Rhine E 304+Trumble C 401 Jackson J 665-9328 402\*Carter K 403 Heinz Lori 404 Mc Kenny M 761-8327 1695 Highland Apts The 101\*Goedert H 102 Al-Awar Nakim 663-8039 103\*Schreibram S 104+Flaxbart P 201 Squires M 996-9521 202\*Baron T 203**\***Folta Anne 204 Moody Mildred 994-1237 301 Dec John E 662-4195 302\*Miskolczy J 303+Johnston M 304 Taylor Christine 662-5391 401\*Hueber Lawrence 402 Boxer S 403 Thomson D 404★Manuel J 1697 Highland Apts The 101+Halinski T 102 Larkin Patricia 761-8546 103 Pierson G 104★El-Awar A 201 Crawford E 202**\***Blakenship J 203\*Morningstar S 204\*Abston Derwin L 662-5826 301\*Nispel D 302\*Muratti P 303 Hall Stephanie 665-5718 304 + Oui-Du Dico 665-4589

Target Street

Cross Street

Source Polk's City Directory

### BROADWAY ST 1979

1160 D J's Pizza 665-7777 1162 Manna Oriental Food & Gifts 663-6868 1166 Wright & Filippis lbr 662-6668 1168 Wright & Filippis (Addn Sp) 1170 Magnetic One hairstyling 662-0982 1210 Carrington Clarence W Rev © 668-8046 1211 Vacant 1216 No Return 1221 Under Constn 1222 Vacant 1230 No Return JONES DR BEGINS 1300 Novess Mary J 662-1919 Sibert Harold A @ 662-1573 1305\*Winney Bertha M Mrs @ 668-6439 1308 Broadway Boarding Kennels 662-0740 Miller Phyllis Mrs 
NO2-0740 1309 Strowe Andrew 665-8980 1312 Sibert Donald E @ 663-8381 1314\*Jickling Julia J 1317 Clem Josephine Mrs @ 612-1853 1324 Sandford Kerry A 761-6112 1327 Mac Donald Roderick 662-1857 Vacant 1328 Willet John M @ 994-0440 1400 Carter Robt G @ 761-8619 1404 Simon Michl R @ 994-0966 1407 Maki Eug W @ 761-7989 1410 Peters James M @ 665-5848 1411 No Return 1417 Roberts Winifred B Mrs @ 662-0895 1418 Moncrieff Nancy J 1419\*Bloomfield Gary \*Paffenbarger Ralph 1422 Scott Ninona Mrs @ 665-0187 1423\*Capp Herbert 1424 Bates Randall 1426 Walsh Pete 1427\*Dubnoff Steven J 668-2466 1430 No Return 1432\*Michels Barbara 662-5893 1435 Blackburn Patk J @ 668-7641 **\***Serwell Tom 1440 Matteson Chad @ 761-7690 1441 Calvert Donald E @ 761-4519 1447 Stretch Thos D 665-0054 1448 Bailey Sharon 761-8075 1501\*Mills Geo P @ 769-2629 1504 Broadway Terrace Apartments A1 Harris Lula M 665-5130 A2 Vacant

### Target Street Cross Street $\checkmark$

-

### <u>Source</u> Polk's City Directory

ROADWAY ST-Contd	202*Horner Richd A 995-1547
A3+Johnson Willie	203 Poschel P
A4+Huesman Erwin	204 Prochera Charles 668-7598
B1 Vacant	301 Berman Sidney M 995-2189
B2*Sears Elnora B3 Markham Saml 769-1241	302★Merte S 995-1467
B4+Binkowski Stan J	303 Behm H L 769-2342
B5 Stephenson Hattie 662-2425	304 Petchsen
B6 Askew Wm	401 Gresick Todd J 663-7283
7 Bell Clifford 662-9338	402★Leeser L 995-0684
B8 Cameron Mandy Mrs 663-0655	403 Kwon Hansup 663-5403 404 Levenson E L 769-1302
Cl*Adrian Maggie 995-2713	.685 Highland Apts The
C2 Lark Ann 665-2104	101+Zahn C
C3 Humphries Jessie	102*Mimo L
C4 Wallace Daisy 668-8876	103 Castellon L D 769-0810
C5 Harris Eloise M Mrs	104*Johns R
C6 Riley Rita 995-0614	201 Hinkley Jack 994-4094
C7 Batts Katie M	202 Williams Geo 761-8833
C8 Hall Mattie 663-3642	203+Olson Eric 665-5436
US STRATOS VIOLET C MIRS @ NUZ-1728	204+Henderson Jeffrey J 995-15
517 No Return	301*Lazarchuk Peter W 995-401
520 Freedman David N 662-1818	302*Gorman Sidhan R 994-6654
525 Vacant	303 Griesinger C A 665-6438
529 Takahashi Takashi Mrs 662-8657	304 Covington Jeanette 769-1394
533 Wolfe Theo E 665-8430	401 Isack Alan 665-0630
540 Faye Gerald E @ 662-1282	402+Westerbrook L
541 Schneggenburger Roger G @ 662-1407	403 Finlay Gordon 995-2677
548 Vacant	404*Waite R
549 Schauer Lottie J Mrs @ 995-0736	1687 Highland Apts The
553 Mc Cullough James C 662-8307	101 Grant Robt 665-5057
CEDAR BEND DR INTERSECTS	102 Fritz Wm 769-5822
CITY PARK BEGINS	103*Verklin Robt M Jr 663-123
601 Rehberg Elsa D 💿 NO8-8268	104★Freelon L
611 Waterman Ida M Mrs © NO2-3452	201 Jensen N
612 Johnson Laura © 662-4603	202 Wood Janice 663-3538
LEAIRD DR ENDS	203 Stachel M
628 Cash Travis R 🐵 668-6250	204 Thomsen K M 994-5273
628½ *Benitez Pamela R 663-1203	301 Johnson C
636 Bazner Terrence 665-2225	302 Hensley John 769-3364
638 Varone Alice E Mrs © 769-5096	303*Sciortino Joseph 662-8427
*Inman Mark G 663-4601	304 Hatch John K 665-0710
640 Dunham Arth © 769-1686	401*Prystowsky L
643 Pommerening Ann  NO8-8895	402 Thorwaldsen J 663-5881
647 Tejada Irene B 💿 662-2677	403*Yogus Ronn 665-9605
653 Mayer Elmer E @ 662-3402	404*Fleming L
660 Arwin Leslie	1693 Highland Apts The
★Huffer Krystal 665-3684	001+Jacques Theo 665-8881
*Lui Fredk 666*Gershon Charles R 994-6421	101*Pincus Barry D 663-4577 102*Morgan T
	103 Kelly A
1667 Pettiford Ida M © 662-8603 1673 Gause Lawrence Jr © 665-8375	104+Clevanger F
	201+Gossling Wm F 662-0470
674 Mainwaring B W Jr © 662-0516	202 Johnson L
675 Kubly Loyd C	203+Braun L
676 No Return	204 Robinson M 663-4772
677*Bertoni J 665-0752	301*Markou Theo 994-6459
★Robertson Gary 665-0752 679 Saint Aidan's Espicopal Ch 663-5503	302 Rogers John
Northside Presbyterian Ch 663-5503	303+Oyster T
1681 Highland Apartments The	304*Raptis Constantin 994-3351
101*Kapila V M 665-6672	401 Vacant
101*Kapila V M 665-6672	402 Blake Richd A 665-0140
103 Lim Sue S 665-7070	403*Fruchtman L 994-0986
103 Lin Sue S 665-7070	404+Hadley R
201+Vanhoet L	1695 Highland Apts The
201 Roese Janis M 662-7336	101 Quayle W
201 Roese Janis M 662-7356 202*Holly N 995-8461	102#Land K 663-4742
203*Meeker M J 663-6646	103#Yang N Cheng
204 Hutchinson Myra 761-1952	104 Vacant
301+Hackenbruch T	201 Kawai Asaho
302+Hendrickson R	202*Mc Grath Bob 665-7255
303+Sidwell D 66-3666	203 Moody M
304 Shokoofeh Soosan 995-2513	204 Peoples K 994-9174
401 Mikkelsen M P 769-3367	301 Young D
402 La Clair Paul 761-2015	302*Loud Philip 662-5647
403 Warner N S 665-9336	303*Etemady R
404+Hodge M S 994-0515	304 Watson Richd I 769-4064
404*Reisner A S 994-0515	401 <b> ⇔</b> Hootman N
1683 Highland Apts The	402 Mc Nish Neal 769-3449
101+Thor A	403+Brynildsen Dean S 995-285
102 Romero A	404 Zuellig L M 662-2302
103+Otten Timothy 662-7126	1697 Highland Apts The
104 Zaccarelli Lauren 662-7276	101+Eisenhardt A H 663-1010
201*Smith A	102#Sobota Richd E 665-0195
-ve-Gummer 11	103+Lirette Thos J 662-4301



# BROADWAY ST 1974

1149 Stop-N-Go Foods 668-8602 1151 Famous Recipe Fried Chicken restr 761-8611 1156 National Bank & Trust Co Of Ann Arbor Mich (Br) 796-8111 1160 Town Club Beverage Br No 18 668-9516 1162 Manna Oriental Food & Gifts 663-6858 1164 No Return 1166 Vacant (3 Bldg 1166-80) 1206 Harper Wm @ NO3-5827 1210 Carrington Clarence W Rev @ NO8-8046 1211 Hickson Peter 1222 Gray Ronald L 1230 \* Hines David M 763-6190 JONES DR BEGINS 1300 Novess Mary J 662-1919 Sibert Harold A @ NO2-1573 1305 Wisney Bertha M Mrs © 668-6439 1308 Broadway Boarding Kennels 662-0740 Miller Phyllis Mrs 

NO2-0740 1309 Reynolds Jeff S @ 665-5913 1312 Sibert Donald E @ 663-8381 1314 Ankli Richd J 662-5662 1317 Clem Josephine Mrs @ NO2-1853 1324 \* Phardel Tom Barton Darley L 761-0838 1327 Miller Robt W 662-0613 1328 Peacock Phyllis 1400 Carter Robt G @ 761-8619 1404 \* Murray C K 769-1937 1407 \* Maki Eug W 761-7989 1410 Smock Nuel E 
 NO3-1981 1411 Brooks Michl 1417 Roberts Winifred B Mrs 662-0895 1418 \* O'Rourke M Kathleen 1419 Lowery Wm E 761-6596

Target Street Cross Street ✓

-

BROADWAY ST-Contd
1422 Scott Winona Mrs @ 665-0187
1423 Kapp Herbert L 663-5562
1424 Morrison Fred
1426 ★ Sproat Elaine 662-9613
1427 * Foster Harold M 763-6741
1430 <b>*</b> Todd Thos N 763-6740
1432 * Oison Steven T 668-7974
1435 Blackburn Patk J © 668-7641
1440 Mc Keone John 761-7690
1441 Calvert Donald E © 761-4519
1447 Stretch Thos D
1448 Bailey Sharon 761-8075
1501 * Wood James 662-5802
1504 Broadway Terrace Apartments
A1*Tucker Andrew 665-5130
AT & TUCKET ANUTEW 000-5100
A2  Haylow Marguerite 769-2892
A3 * Volver Thos
A4 * Bell Florence 663-8892
B1 Cass Richd 769-9290
B2★Asken Wm 761-7775
B3 Markham Saml 769-1241
B4 ± Larrington Ethel
B5
B6*Lewis Helen S
B8 Cameron Mandy 663-0655
C1 Vacant
C2 Lark Ann 665-2104
C3 Vacant
C4 Vacant
C5★Randall Thos
C6 * Webb Charles
C7★Curtis David
C7★Curtis David C8★Bright Ann M
C7★Curtis David C8★Bright Ann M 1509 Stratos Wm trucking © NO2-1728
C7★Curtis David C8★Bright Ann M 1509 Stratos Wm trucking © NO2-1728 1517 Schneider Carl W © 663-7060
C7★Curtis David C8★Bright Ann M 1509 Stratos Wm trucking © NO2-1728 1517 Schneider Carl W © 663-7060
C7★Curtis David C8★Bright Ann M 1509 Stratos Wm trucking © NO2-1728 1517 Schneider Carl W © 663-7060 1520★Freedman David N 662-1818
C7 ★ Curtis David C8 ★ Bright Ann M 1509 Stratos Wm trucking © NO2-1728 1517 Schneider Carl W © 663-7060 1520 ★ Freedman David N 662-1818 1525 Pack Roger A © NO3-3782
C7★Curtis David C8★Bright Ann M 1509 Stratos Wm trucking © NO2-1728 1517 Schneider Carl W © 663-7060 1520★Freedman David N 662-1818
C7 ★ Curtis David C8 ★ Bright Ann M 1509 Stratos Wm trucking © NO2-1728 1517 Schneider Carl W © 663-7060 1520 ★ Freedman David N 662-1818 1525 Pack Roger A © NO3-3782 1529 Takahashi Kath H Mrs 662-8657
C7 ★ Curtis David C8 ★ Bright Ann M 1509 Stratos Wm trucking © NO2-1728 1517 Schneider Carl W © 663-7060 1520 ★ Freedman David N 662-1818 1525 Pack Roger A © NO3-3782 1529 Takahashi Kath H Mrs 662-8657 1533 Wahl Barbara Mrs ©
C7 ★ Curtis David C8 ★ Bright Ann M 1509 Stratos Wm trucking © NO2-1728 1517 Schneider Carl W © 663-7060 1520 ★ Freedman David N 662-1818 1525 Pack Roger A © NO3-3782 1529 Takahashi Kath H Mrs 662-8657 1533 Wahl Barbara Mrs © 1540 Faye Gerald E © 662-1282
C7 ★ Curtis David C8 ★ Bright Ann M 1509 Stratos Wm trucking © NO2-1728 1517 Schneider Carl W © 663-7060 1520 ★ Freedman David N 662-1818 1525 Pack Roger A © NO3-3782 1529 Takahashi Kath H Mrs 662-8657 1533 Wahl Barbara Mrs ©
C7 ★ Curtis David C8 ★ Bright Ann M 1509 Stratos Wm trucking © NO2-1728 1517 Schneider Carl W © 663-7060 1520 ★ Freedman David N 662-1818 1525 Pack Roger A © NO3-3782 1529 Takahashi Kath H Mrs 662-8657 1533 Wahl Barbara Mrs © 1540 Faye Gerald E © 662-1282 1541 Jones Robt D © 665-9417
C7 ★ Curtis David C8 ★ Bright Ann M 1509 Stratos Wm trucking © NO2-1728 1517 Schneider Carl W © 663-7060 1520 ★ Freedman David N 662-1818 1525 Pack Roger A © NO3-3782 1529 Takahashi Kath H Mrs 662-8657 1533 Wahl Barbara Mrs © 1540 Faye Gerald E © 662-1282 1541 Jones Robt D © 665-9417 1548 Karpp Frank C © NO2-2287
C7 ★ Curtis David C8 ★ Bright Ann M 1509 Stratos Wm trucking © NO2-1728 1517 Schneider Carl W © 663-7060 1520 ★ Freedman David N 662-1818 1525 Pack Roger A © NO3-3782 1529 Takahashi Kath H Mrs 662-8657 1533 Wahl Barbara Mrs © 1540 Faye Gerald E © 662-1282 1541 Jones Robt D © 665-9417 1548 Karpp Frank C © NO2-2287 1549 Schauer Lottie J Mrs © 665-6023
C7 ★ Curtis David C8 ★ Bright Ann M 1509 Stratos Wm trucking © NO2-1728 1517 Schneider Carl W © 663-7060 1520 ★ Freedman David N 662-1818 1525 Pack Roger A © NO3-3782 1529 Takahashi Kath H Mrs 662-8657 1533 Wahl Barbara Mrs © 1540 Faye Gerald E © 662-1282 1541 Jones Robt D © 665-9417 1548 Karpp Frank C © NO2-2287 1549 Schauer Lottie J Mrs © 665-6023 1553 ★ Mc Cullough James C 662-8307
C7 ★ Curtis David C8 ★ Bright Ann M 1509 Stratos Wm trucking © NO2-1728 1517 Schneider Carl W © 663-7060 1520 ★ Freedman David N 662-1818 1525 Pack Roger A © NO3-3782 1529 Takahashi Kath H Mrs 662-8657 1533 Wahl Barbara Mrs © 1540 Faye Gerald E © 662-1282 1541 Jones Robt D © 665-9417 1548 Karpp Frank C © NO2-2287 1549 Schauer Lottie J Mrs © 665-6023 1553 ★ Mc Cullough James C 662-8307
C7 ★ Curtis David C8 ★ Bright Ann M 1509 Stratos Wm trucking © NO2-1728 1517 Schneider Carl W © 663-7060 1520 ★ Freedman David N 662-1818 1525 Pack Roger A © NO3-3782 1529 Takahashi Kath H Mrs 662-8657 1533 Wahl Barbara Mrs © 1540 Faye Gerald E © 662-1282 1541 Jones Robt D © 665-9417 1548 Karpp Frank C © NO2-2287 1549 Schauer Lottie J Mrs © 665-6023 1553 ★ Mc Cullough James C 662-8307 CEDAR BEND DR BEGINS
C7 ★ Curtis David C8 ★ Bright Ann M 1509 Stratos Wm trucking © NO2-1728 1517 Schneider Carl W © 663-7060 1520 ★ Freedman David N 662-1818 1525 Pack Roger A © NO3-3782 1529 Takahashi Kath H Mrs 662-8657 1533 Wahl Barbara Mrs © 1540 Faye Gerald E © 662-1282 1541 Jones Robt D © 665-9417 1548 Karpp Frank C © NO2-2287 1549 Schauer Lottie J Mrs © 665-6023 1553 ★ Mc Cullough James C 662-8307 CEDAR BEND DR BEGINS CITY PARK BEGINS
C7 ★ Curtis David C8 ★ Bright Ann M 1509 Stratos Wm trucking © NO2-1728 1517 Schneider Carl W © 663-7060 1520 ★ Freedman David N 662-1818 1525 Pack Roger A © NO3-3782 1529 Takahashi Kath H Mrs 662-8657 1533 Wahl Barbara Mrs © 1540 Faye Gerald E © 662-1282 1541 Jones Robt D © 665-9417 1548 Karpp Frank C © NO2-2287 1549 Schauer Lottie J Mrs © 665-6023 1553 ★ Mc Cullough James C 662-8307 CEDAR BEND DR BEGINS CITY PARK BEGINS 1601 Rehberg Carl E © NO8-8268
C7 ★ Curtis David C8 ★ Bright Ann M 1509 Stratos Wm trucking © NO2-1728 1517 Schneider Carl W © 663-7060 1520 ★ Freedman David N 662-1818 1525 Pack Roger A © NO3-3782 1529 Takahashi Kath H Mrs 662-8657 1533 Wahl Barbara Mrs © 1540 Faye Gerald E © 662-1282 1541 Jones Robt D © 665-9417 1548 Karpp Frank C © NO2-2287 1549 Schauer Lottie J Mrs © 665-6023 1553 ★ Mc Cullough James C 662-8307 CEDAR BEND DR BEGINS CITY PARK BEGINS 1601 Rehberg Carl E © NO8-8268 1611 Waterman Ida M Mrs © NO2-3452
C7 ★ Curtis David C8 ★ Bright Ann M 1509 Stratos Wm trucking © NO2-1728 1517 Schneider Carl W © 663-7060 1520 ★ Freedman David N 662-1818 1525 Pack Roger A © NO3-3782 1529 Takahashi Kath H Mrs 662-8657 1533 Wahl Barbara Mrs © 1540 Faye Gerald E © 662-1282 1541 Jones Robt D © 665-9417 1548 Karpp Frank C © NO2-2287 1549 Schauer Lottie J Mrs © 665-6023 1553 ★ Mc Cullough James C 662-8307 CEDAR BEND DR BEGINS CITY PARK BEGINS 1601 Rehberg Carl E © NO8-8268
C7 ★ Curtis David C8 ★ Bright Ann M 1509 Stratos Wm trucking © NO2-1728 1517 Schneider Carl W © 663-7060 1520 ★ Freedman David N 662-1818 1525 Pack Roger A © NO3-3782 1529 Takahashi Kath H Mrs 662-8657 1533 Wahl Barbara Mrs © 1540 Faye Gerald E © 662-1282 1541 Jones Robt D © 665-9417 1548 Karpp Frank C © NO2-2287 1549 Schauer Lottie J Mrs © 665-6023 1553 ★ Mc Cullough James C 662-8307 CEDAR BEND DR BEGINS CITY PARK BEGINS 1601 Rehberg Carl E © NO8-8268 1611 Waterman Ida M Mrs © NO2-3452 LEAIRD DR ENDS
C7 ★ Curtis David C8 ★ Bright Ann M 1509 Stratos Wm trucking © NO2-1728 1517 Schneider Carl W © 663-7060 1520 ★ Freedman David N 662-1818 1525 Pack Roger A © NO3-3782 1529 Takahashi Kath H Mrs 662-8657 1533 Wahl Barbara Mrs © 1540 Faye Gerald E © 662-1282 1541 Jones Robt D © 665-9417 1548 Karpp Frank C © NO2-2287 1549 Schauer Lottie J Mrs © 665-6023 1553 ★ Mc Cullough James C 662-8307 CEDAR BEND DR BEGINS CITY PARK BEGINS 1601 Rehberg Carl E © NO8-8268 1611 Waterman Ida M Mrs © NO2-3452 LEAIRD DR ENDS 1612 Nevins Carlton R © 662-4603
C7 ★ Curtis David C8 ★ Bright Ann M 1509 Stratos Wm trucking © NO2-1728 1517 Schneider Carl W © 663-7060 1520 ★ Freedman David N 662-1818 1525 Pack Roger A © NO3-3782 1529 Takahashi Kath H Mrs 662-8657 1533 Wahl Barbara Mrs © 1540 Faye Gerald E © 662-1282 1541 Jones Robt D © 665-9417 1548 Karpp Frank C © NO2-2287 1549 Schauer Lottie J Mrs © 665-6023 1553 ★ Mc Cullough James C 662-8307 CEDAR BEND DR BEGINS CITY PARK BEGINS 1601 Rehberg Carl E © NO8-8268 1611 Waterman Ida M Mrs © NO2-3452 LEAIRD DR ENDS 1612 Nevins Carlton R © 662-4603 1628 Cash Travis R © NO8-6250
C7 * Curtis David C8 * Bright Ann M 1509 Stratos Wm trucking © NO2-1728 1517 Schneider Carl W © 663-7060 1520 * Freedman David N 662-1818 1525 Pack Roger A © NO3-3782 1529 Takahashi Kath H Mrs 662-8657 1533 Wahl Barbara Mrs © 1540 Faye Gerald E © 662-1282 1541 Jones Robt D © 665-9417 1548 Karpp Frank C © NO2-2287 1549 Schauer Lottie J Mrs © 665-6023 1553 * Mc Cullough James C 662-8307 CEDAR BEND DR BEGINS CITY PARK BEGINS 1601 Rehberg Carl E © NO8-8268 1611 Waterman Ida M Mrs © NO2-3452 LEAIRD DR ENDS 1612 Nevins Carlton R © 662-4603 1628 Cash Travis R © NO8-6250 1628½ Gerry L James
C7 ★ Curtis David C8 ★ Bright Ann M 1509 Stratos Wm trucking © NO2-1728 1517 Schneider Carl W © 663-7060 1520 ★ Freedman David N 662-1818 1525 Pack Roger A © NO3-3782 1529 Takahashi Kath H Mrs 662-8657 1533 Wahl Barbara Mrs © 1540 Faye Gerald E © 662-1282 1541 Jones Robt D © 665-9417 1548 Karpp Frank C © NO2-2287 1549 Schauer Lottie J Mrs © 665-6023 1553 ★ Mc Cullough James C 662-8307 CEDAR BEND DR BEGINS CITY PARK BEGINS 1601 Rehberg Carl E © NO8-8268 1611 Waterman Ida M Mrs © NO2-3452 LEAIRD DR ENDS 1612 Nevins Carlton R © 662-4603 1628 Cash Travis R © NO8-6250
C7 ★ Curtis David C8 ★ Bright Ann M 1509 Stratos Wm trucking © NO2-1728 1517 Schneider Carl W © 663-7060 1520 ★ Freedman David N 662-1818 1525 Pack Roger A © NO3-3782 1529 Takahashi Kath H Mrs 662-8657 1533 Wahl Barbara Mrs © 1540 Faye Gerald E © 662-1282 1541 Jones Robt D © 665-9417 1548 Karpp Frank C © NO2-2287 1549 Schauer Lottie J Mrs © 665-6023 1553 ★ Mc Cullough James C 662-8307 CEDAR BEND DR BEGINS CITY PARK BEGINS 1601 Rehberg Carl E © NO8-8268 1611 Waterman Ida M Mrs © NO2-3452 LEAIRD DR ENDS 1612 Nevins Carlton R © 662-4603 1628 Cash Travis R © NO8-6250 1628½ Gerry L James 1636 ★ Morse Susan 663-8787
C7 * Curtis David C8 * Bright Ann M 1509 Stratos Wm trucking $@$ NO2-1728 1517 Schneider Carl W $@$ 663-7060 1520 * Freedman David N 662-1818 1525 Pack Roger A $@$ NO3-3782 1529 Takahashi Kath H Mrs 662-8657 1533 Wahl Barbara Mrs $@$ 1540 Faye Gerald E $@$ 662-1282 1541 Jones Robt D $@$ 665-9417 1548 Karpp Frank C $@$ NO2-2287 1549 Schauer Lottie J Mrs $@$ 665-6023 1553 * Mc Cullough James C 662-8307 CEDAR BEND DR BEGINS CITY PARK BEGINS 1601 Rehberg Carl E $@$ NO8-8268 1611 Waterman Ida M Mrs $@$ NO2-3452 LEAIRD DR ENDS 1612 Nevins Carlton R $@$ 662-4603 1628 Cash Travis R $@$ NO8-6250 1628½ Gerry L James 1636 * Morse Susan 663-8787 1638 * Auer Thos C 665-5042
C7 * Curtis David C8 * Bright Ann M 1509 Stratos Wm trucking $@$ NO2-1728 1517 Schneider Carl W $@$ 663-7060 1520 * Freedman David N 662-1818 1525 Pack Roger A $@$ NO3-3782 1529 Takahashi Kath H Mrs 662-8657 1533 Wahl Barbara Mrs $@$ 1540 Faye Gerald E $@$ 662-1282 1541 Jones Robt D $@$ 665-9417 1548 Karpp Frank C $@$ NO2-2287 1549 Schauer Lottie J Mrs $@$ 665-6023 1553 * Mc Cullough James C 662-8307 CEDAR BEND DR BEGINS CITY PARK BEGINS 1601 Rehberg Carl E $@$ NO8-8268 1611 Waterman Ida M Mrs $@$ NO2-3452 LEAIRD DR ENDS 1612 Nevins Carlton R $@$ 662-4603 1628 Cash Travis R $@$ NO8-6250 1628½ Gerry L James 1636 * Morse Susan 663-8787 1638 * Auer Thos C 665-5042 1640 Dunham Arth $@$ 769-1686
C7 * Curtis David C8 * Bright Ann M 1509 Stratos Wm trucking $@$ NO2-1728 1517 Schneider Carl W $@$ 663-7060 1520 * Freedman David N 662-1818 1525 Pack Roger A $@$ NO3-3782 1529 Takahashi Kath H Mrs 662-8657 1533 Wahl Barbara Mrs $@$ 1540 Faye Gerald E $@$ 662-1282 1541 Jones Robt D $@$ 665-9417 1548 Karpp Frank C $@$ NO2-2287 1549 Schauer Lottie J Mrs $@$ 665-6023 1553 * Mc Cullough James C 662-8307 CEDAR BEND DR BEGINS CITY PARK BEGINS 1601 Rehberg Carl E $@$ NO8-8268 1611 Waterman Ida M Mrs $@$ NO2-3452 LEAIRD DR ENDS 1612 Nevins Carlton R $@$ 662-4603 1628 Cash Travis R $@$ NO8-6250 1628½ Gerry L James 1636 * Morse Susan 663-8787 1638 * Auer Thos C 665-5042
C7 * Curtis David C8 * Bright Ann M 1509 Stratos Wm trucking $@$ NO2-1728 1517 Schneider Carl W $@$ 663-7060 1520 * Freedman David N 662-1818 1525 Pack Roger A $@$ NO3-3782 1529 Takahashi Kath H Mrs 662-8657 1533 Wahl Barbara Mrs $@$ 1540 Faye Gerald E $@$ 662-1282 1541 Jones Robt D $@$ 665-9417 1548 Karpp Frank C $@$ NO2-2287 1549 Schauer Lottie J Mrs $@$ 665-6023 1553 * Mc Cullough James C 662-8307 CEDAR BEND DR BEGINS CITY PARK BEGINS 1601 Rehberg Carl E $@$ NO8-8268 1611 Waterman Ida M Mrs $@$ NO2-3452 LEAIRD DR ENDS 1612 Nevins Carlton R $@$ 662-4603 1628 Cash Travis R $@$ NO8-6250 1628½ Gerry L James 1636 * Morse Susan 663-8787 1638 * Auer Thos C 665-5042 1640 Dunham Arth $@$ 769-1686 1643 Pommerening Ann $@$ NO8-8895
C7 * Curtis David C8 * Bright Ann M 1509 Stratos Wm trucking $@$ NO2-1728 1517 Schneider Carl W $@$ 663-7060 1520 * Freedman David N 662-1818 1525 Pack Roger A $@$ NO3-3782 1529 Takahashi Kath H Mrs 662-8657 1533 Wahl Barbara Mrs $@$ 1540 Faye Gerald E $@$ 662-1282 1541 Jones Robt D $@$ 665-9417 1548 Karpp Frank C $@$ NO2-2287 1549 Schauer Lottie J Mrs $@$ 665-6023 1553 * Mc Cullough James C 662-8307 CEDAR BEND DR BEGINS CITY PARK BEGINS 1601 Rehberg Carl E $@$ NO8-8268 1611 Waterman Ida M Mrs $@$ NO2-3452 LEAIRD DR ENDS 1612 Nevins Carlton R $@$ 662-4603 1628 Cash Travis R $@$ NO8-6250 1628½ Gerry L James 1636 * Morse Susan 663-8787 1638 * Auer Thos C 665-5042 1640 Dunham Arth $@$ 769-1686 1643 Pommerening Ann $@$ NO8-8895 1647 Vacant
C7 * Curtis David C8 * Bright Ann M 1509 Stratos Wm trucking $@$ NO2-1728 1517 Schneider Carl W $@$ 663-7060 1520 * Freedman David N 662-1818 1525 Pack Roger A $@$ NO3-3782 1529 Takahashi Kath H Mrs 662-8657 1533 Wahl Barbara Mrs $@$ 1540 Faye Gerald E $@$ 662-1282 1541 Jones Robt D $@$ 665-9417 1548 Karpp Frank C $@$ NO2-2287 1549 Schauer Lottie J Mrs $@$ 665-6023 1553 * Mc Cullough James C 662-8307 CEDAR BEND DR BEGINS CITY PARK BEGINS 1601 Rehberg Carl E $@$ NO8-8268 1611 Waterman Ida M Mrs $@$ NO2-3452 LEAIRD DR ENDS 1612 Nevins Carlton R $@$ 662-4603 1628 Cash Travis R $@$ NO8-6250 1628½ Gerry L James 1636 * Morse Susan 663-8787 1638 * Auer Thos C 665-5042 1640 Dunham Arth $@$ 769-1686 1643 Pommerening Ann $@$ NO8-8895 1647 Vacant 1653 Mayer Elmer E $@$ 662-3402
C7 * Curtis David C8 * Bright Ann M 1509 Stratos Wm trucking $@$ NO2-1728 1517 Schneider Carl W $@$ 663-7060 1520 * Freedman David N 662-1818 1525 Pack Roger A $@$ NO3-3782 1529 Takahashi Kath H Mrs 662-8657 1533 Wahl Barbara Mrs $@$ 1540 Faye Gerald E $@$ 662-1282 1541 Jones Robt D $@$ 665-9417 1548 Karpp Frank C $@$ NO2-2287 1549 Schauer Lottie J Mrs $@$ 665-6023 1553 * Mc Cullough James C 662-8307 CEDAR BEND DR BEGINS CITY PARK BEGINS 1601 Rehberg Carl E $@$ NO8-8268 1611 Waterman Ida M Mrs $@$ NO2-3452 LEAIRD DR ENDS 1612 Nevins Carlton R $@$ 662-4603 1628 Cash Travis R $@$ NO8-6250 1628½ Gerry L James 1636 * Morse Susan 663-8787 1638 * Auer Thos C 665-5042 1640 Dunham Arth $@$ 769-1686 1643 Pommerening Ann $@$ NO8-8895 1647 Vacant 1653 Mayer Elmer E $@$ 662-3402 1660 * Waters Robt T 665-8064
C7 * Curtis David C8 * Bright Ann M 1509 Stratos Wm trucking $@$ NO2-1728 1517 Schneider Carl W $@$ 663-7060 1520 * Freedman David N 662-1818 1525 Pack Roger A $@$ NO3-3782 1529 Takahashi Kath H Mrs 662-8657 1533 Wahl Barbara Mrs $@$ 1540 Faye Gerald E $@$ 662-1282 1541 Jones Robt D $@$ 665-9417 1548 Karpp Frank C $@$ NO2-2287 1549 Schauer Lottie J Mrs $@$ 665-6023 1553 * Mc Cullough James C 662-8307 CEDAR BEND DR BEGINS CITY PARK BEGINS 1601 Rehberg Carl E $@$ NO8-8268 1611 Waterman Ida M Mrs $@$ NO2-3452 LEAIRD DR ENDS 1612 Nevins Carlton R $@$ 662-4603 1628 Cash Travis R $@$ NO8-6250 1628½ Gerry L James 1636 * Morse Susan 663-8787 1638 * Auer Thos C 665-5042 1640 Dunham Arth $@$ 769-1686 1643 Pommerening Ann $@$ NO8-8895 1647 Vacant 1653 Mayer Elmer E $@$ 662-3402
C7 * Curtis David C8 * Bright Ann M 1509 Stratos Wm trucking $@$ NO2-1728 1517 Schneider Carl W $@$ 663-7060 1520 * Freedman David N 662-1818 1525 Pack Roger A $@$ NO3-3782 1529 Takahashi Kath H Mrs 662-8657 1533 Wahl Barbara Mrs $@$ 1540 Faye Gerald E $@$ 662-1282 1541 Jones Robt D $@$ 665-9417 1548 Karpp Frank C $@$ NO2-2287 1549 Schauer Lottie J Mrs $@$ 665-6023 1553 * Mc Cullough James C 662-8307 CEDAR BEND DR BEGINS CITY PARK BEGINS 1601 Rehberg Carl E $@$ NO8-8268 1611 Waterman Ida M Mrs $@$ NO2-3452 LEAIRD DR ENDS 1612 Nevins Carlton R $@$ 662-4603 1628 Cash Travis R $@$ NO8-6250 1628½ Gerry L James 1636 * Morse Susan 663-8787 1638 * Auer Thos C 665-5042 1640 Dunham Arth $@$ 769-1686 1643 Pommerening Ann $@$ NO8-8895 1647 Vacant 1653 Mayer Elmer E $@$ 662-3402 1660 * Waters Robt T 665-8064 * Robinson Dennis J
C7 * Curtis David C8 * Bright Ann M 1509 Stratos Wm trucking $@$ NO2-1728 1517 Schneider Carl W $@$ 663-7060 1520 * Freedman David N 662-1818 1525 Pack Roger A $@$ NO3-3782 1529 Takahashi Kath H Mrs 662-8657 1533 Wahl Barbara Mrs $@$ 1540 Faye Gerald E $@$ 662-1282 1541 Jones Robt D $@$ 665-9417 1548 Karpp Frank C $@$ NO2-2287 1549 Schauer Lottie J Mrs $@$ 665-6023 1553 * Mc Cullough James C 662-8307 CEDAR BEND DR BEGINS CITY PARK BEGINS 1601 Rehberg Carl E $@$ NO8-8268 1611 Waterman Ida M Mrs $@$ NO2-3452 LEAIRD DR ENDS 1612 Nevins Carlton R $@$ 662-4603 1628 Cash Travis R $@$ NO8-6250 1628½ Gerry L James 1636 * Morse Susan 663-8787 1638 * Auer Thos C 665-5042 1640 Dunham Arth $@$ 769-1686 1643 Pommerening Ann $@$ NO8-8895 1647 Vacant 1653 Mayer Elmer E $@$ 662-3402 1660 * Waters Robt T 665-8064 * Robinson Dennis J 1666 * Zang C L 665-8759
C7 * Curtis David C8 * Bright Ann M 1509 Stratos Wm trucking $@$ NO2-1728 1517 Schneider Carl W $@$ 663-7060 1520 * Freedman David N 662-1818 1525 Pack Roger A $@$ NO3-3782 1529 Takahashi Kath H Mrs 662-8657 1533 Wahl Barbara Mrs $@$ 1540 Faye Gerald E $@$ 662-1282 1541 Jones Robt D $@$ 665-9417 1548 Karpp Frank C $@$ NO2-2287 1549 Schauer Lottie J Mrs $@$ 665-6023 1553 * Mc Cullough James C 662-8307 CEDAR BEND DR BEGINS CITY PARK BEGINS 1601 Rehberg Carl E $@$ NO8-8268 1611 Waterman Ida M Mrs $@$ NO2-3452 LEAIRD DR ENDS 1612 Nevins Carlton R $@$ 662-4603 1628 Cash Travis R $@$ NO8-6250 1628½ Gerry L James 1636 * Morse Susan 663-8787 1638 * Auer Thos C 665-5042 1640 Dunham Arth $@$ 769-1686 1643 Pommerening Ann $@$ NO8-8895 1647 Vacant 1653 Mayer Elmer E $@$ 662-3402 1660 * Waters Robt T 665-8064
C7 * Curtis David C8 * Bright Ann M 1509 Stratos Wm trucking $@$ NO2-1728 1517 Schneider Carl W $@$ 663-7060 1520 * Freedman David N 662-1818 1525 Pack Roger A $@$ NO3-3782 1529 Takahashi Kath H Mrs 662-8657 1533 Wahl Barbara Mrs $@$ 1540 Faye Gerald E $@$ 662-1282 1541 Jones Robt D $@$ 665-9417 1548 Karpp Frank C $@$ NO2-2287 1549 Schauer Lottie J Mrs $@$ 665-6023 1553 * Mc Cullough James C 662-8307 CEDAR BEND DR BEGINS CITY PARK BEGINS 1601 Rehberg Carl E $@$ NO8-8268 1611 Waterman Ida M Mrs $@$ NO2-3452 LEAIRD DR ENDS 1612 Nevins Carlton R $@$ 662-4603 1628 Cash Travis R $@$ NO8-6250 1628½ Gerry L James 1636 * Morse Susan 663-8787 1638 * Auer Thos C 665-5042 1640 Dunham Arth $@$ 769-1686 1643 Pommerening Ann $@$ NO8-8895 1647 Vacant 1653 Mayer Elmer E $@$ 662-3402 1660 * Waters Robt T 665-8064 * Robinson Dennis J 1666 * Zang C L 665-8759

```
Target StreetCross Street
 ✓
```

-

<pre>1141 DOMINO'S PIZZA INC 769-5511 1145 FRUEHLING JAMES W 663-7330 1149 STOP-N-GO FOODS 668-9325 1151 SMITH'S GRANDMA'S TAKE-HOME 761-8611 1156 NATIONAL BANK &amp; TRUST CO OF ANN ARBOR (BR) 663-3331 1206 HARPER WM • NO3-5827 1210 CARRINGTON CLARENCE W REV • N08-8046 1211 NO RETURN 1216 PATTERSON ETTA MRS NURSING HOME • NO2-0170 1222 MC EWEN ERNEST JR NO3-3524 1229 VACANT 1230 NO RETURNJONES DR BEGINS 1300 SIBERT HAROLD A • NO2-1573 1305 WINNEY BERTHA M MRS • N02-0740 MILLER PHYLLIS MRS • N02-0740 1309 WILKINS HERBERT • 1312 SIBERT DONALD E • N03-8381 1314 TRIGGS THOS J 662-5662 1317 CLEM JOSEPHINE MRS • N02-1853 1324 MAIR PETER K 761-6323 1327 VACANT 1328 VACANT 1400 CARTER ROBT G • 761-8619 1404 ROBERTS KENNETH R 761-8530 1407 JONES CHARLES E • 662-4148 1410 SMOCK NUEL E • N03-1981 1417 ROBERTS WINIFRED B MRS 1418 NO RETURN 1417 ROBERTS WINIFRED B MRS 1448 NO RETURN 1417 ROBERTS WINIFRED B MRS 1448 NO RETURN 1435 WALWORTH FRANK C • N08-7641 1447 STRETCH DELIGHT MRS • N08-6179 1448 NO RETURN 1500 DYCKMAN RICHD 1506 BROADWAY TERRACE APARTMENTS A1 ROBINSON V A2 HAYLOW J A3 NORWEATHER THOS </pre>		BROADWAT OF 1505
<ul> <li>1145 FRUEHLING JAMES W 663-7330</li> <li>1149 STOP-N-GO FOODS 668-9325</li> <li>1151 SMITH*S GRANDMA*S TAKE-HOME T61-8611</li> <li>1156 NATIONAL BANK &amp; TRUST CO OF ANN ARBOR (BR) 663-3331</li> <li>1206 HARPER WM • N03-5827</li> <li>1210 CARRINGTON CLARENCE W REV • NO8-8046</li> <li>1211 NO RETURN</li> <li>1216 PATTERSON ETTA MRS NURSING HOME • N02-0170</li> <li>1222 MC EWEN ERNEST JR N03-3524</li> <li>1229 VACANT</li> <li>1230 NO RETURN</li> <li>JONES DR BEGINS</li> <li>1300 SIBERT HAROLD A • N02-1573</li> <li>1305 WINNEY BERTHA M MRS • N08-6439</li> <li>1308 BROADWAY BOARDING KENNELS N02-0740 MILLER PHYLLIS MRS • N02-0740</li> <li>1312 SIBERT DONALD E • N03-8381</li> <li>1314 TRIGGS THOS J 662-5662</li> <li>1317 CLEM JOSEPHINE MRS • N02-1853</li> <li>1324 MAIR PETER K 761-6323</li> <li>1327 VACANT</li> <li>1400 CARTER ROBT G • 761-8619</li> <li>1404 ROBERTS KENNETH R 761-8530</li> <li>1407 JONES CHARLES E • 662-4148</li> <li>1410 SMOCK NUEL E • N03-1981</li> <li>1411 NO RETURN</li> <li>1417 ROBERTS WINIFRED B MRS</li> <li>1418 NO RETURN</li> <li>1419 LOWERY WM E 761-6596</li> <li>1422 SCOTT CHARLES E • N02-5716</li> <li>1423 KAPP LOUIS H • N03-5562</li> <li>1424 SHACKETT FRANK 761-9254</li> <li>1426 HANSON WAYNE E 662-1663</li> <li>1427 HORTON MICHL L 769-0880</li> <li>1435 WALWORTH FRANK C • N08-7641 MANSON WAYNE H 761-3221</li> <li>1440 PRYOR EUGENE E 761-6640</li> <li>1441 CALVERT DONALD E • 663-1074</li> <li>1447 STRETCH DELIGHT MRS • N08-6179</li> <li>1448 NO RETURN</li> <li>1501 DYCKMAN RICHD</li> </ul>		1141 DOMINOUS PIZZA INC ZEO FELL
<ul> <li>1149 STOP-N-GO FOODS 668-9325</li> <li>1151 SMITH'S GRANDMA'S TAKE-HOME 761-8611</li> <li>1156 NATIONAL BANK &amp; TRUST CO OF ANN ARBOR (BR) 663-3331</li> <li>1206 HARPER WM • NO3-5827</li> <li>1210 CARRINGTON CLARENCE W REV • NO8-8046</li> <li>1211 NO RETURN</li> <li>1216 PATTERSON ETTA MRS NURSING HOME • NO2-0170</li> <li>1222 MC EWEN ERNEST JR NO3-3524</li> <li>1230 NO RETURN</li> <li>JONES DR BEGINS</li> <li>1300 SIBERT HAROLD A • NO2-1573</li> <li>1305 WINNEY BERTHA M MRS • NO8-6439</li> <li>1308 BROADWAY BOARDING KENNELS NO2-0740 MILLER PHYLLIS MRS • NO2-0740</li> <li>1312 SIBERT DONALD E • NO3-8381</li> <li>1314 TRIGGS THOS J 662-5662</li> <li>1317 CLEM JOSEPHINE MRS • NO2-1853</li> <li>1327 VACANT</li> <li>1328 VACANT</li> <li>1328 VACANT</li> <li>1328 VACANT</li> <li>1400 CARTER ROBT G • 761-8619</li> <li>1404 ROBERTS KENNETH R 761-8530</li> <li>1407 JONES CHARLES E • 662-4148</li> <li>1410 SMOCK NUEL E • NO3-1981</li> <li>1411 NO RETURN</li> <li>1419 LOWERY WM E 761-6596</li> <li>1422 SCOTT CHARLES E • NO2-5716</li> <li>1423 KAPP LOUIS H • NO3-5562</li> <li>1424 SHACKETT FRANK 761-9254</li> <li>1426 HANSON WAYNE E 662-1663</li> <li>1427 HORTON MICHL L 769-0880</li> <li>1435 WALWORTH FRANK C • N08-7641 HANSON WAYNE H 761-3221</li> <li>1440 PRYOR EUGENE E 761-6640</li> <li>1431 CALVERT DONALD E • 663-1074</li> <li>1447 STRETCH DELIGHT MRS • NO8-6179</li> <li>1448 NO RETURN</li> <li>1448 NO RETURN</li> <li>1440 PRYOR EUGENE E 761-6640</li> <li>1441 CALVERT DONALD E • 663-1074</li> <li>1447 STRETCH DELIGHT MRS • NO8-6179</li> <li>1448 NO RETURN</li> <li>1448 NO RETURN</li> <li>1501 DYCKMAN RICHD</li> </ul>		
<ul> <li>1151 SMITH*S GRANDMA*S TAKE-HOME 761-8611</li> <li>1156 NATIONAL BANK &amp; TRUST CO OF ANN ARBOR (BR) 663-3331</li> <li>1206 HARPER WM • N03-5827</li> <li>1210 CARRINGTON CLARENCE W REV • N08-8046</li> <li>1211 NO RETURN</li> <li>1216 PATTERSON ETTA MRS NURSING HOME • N02-0170</li> <li>1222 MC EWEN ERNEST JR N03-3524</li> <li>1229 VACANT</li> <li>1230 NO RETURN</li> <li>JONES DR BEGINS</li> <li>1300 SIBERT HAROLD A • N02-1573</li> <li>1305 WINNEY BERTHA M MRS • N08-6439</li> <li>1308 BROADWAY BOARDING KENNELS N02-0740 MILLER PHYLLIS MRS • N02-0740</li> <li>1312 SIBERT DONALD E • N03-8381</li> <li>1314 TRIGGS THOS J 662-5662</li> <li>1317 CLEM JOSEPHINE MRS • N02-1853</li> <li>1324 MAIR PETER K 761-6323</li> <li>1327 VACANT</li> <li>1328 VACANT</li> <li>1328 VACANT</li> <li>1400 CARTER ROBT G • 761-8619</li> <li>1404 ROBERTS KENNETH R 761-8530</li> <li>1407 JONES CHARLES E • 662-4148</li> <li>1410 SMOCK NUEL E • N03-1981</li> <li>1411 NO RETURN</li> <li>1412 COURY WM E 761-6596</li> <li>1422 SCOTT CHARLES E • N02-5716</li> <li>1423 KAPP LOUIS H • N03-5562</li> <li>1424 SHACKETT FRANK 761-9254</li> <li>1426 HANSON WAYNE E 662-1663</li> <li>1427 HORTON MICHL L 769-0880</li> <li>1435 WALWORTH FRANK C • N08-7641 MANSON WAYNE H 761-3221</li> <li>1440 PRYOR EUGENE E 761-6640</li> <li>1431 KURRTH FRANK C • N08-7641 MANSON WAYNE H 761-3221</li> <li>1440 PRYOR EUGENE E 761-6640</li> <li>1441 CALVERT DONALD E • 663-1074</li> <li>1447 STRETCH DELIGHT MRS • N08-6179</li> <li>1448 NO RETURN</li> <li>1501 DYCKMAN RICHD</li> <li>1501 DYCKMAN RICHD</li> </ul>		
761-8611 1156 NATIONAL BANK & TRUST CO OF ANN ARBOR (BR) 663-3331 1206 HARPER WM • NO3-5827 1210 CARRINGTON CLARENCE W REV • NO8-8046 1211 NO RETURN 1216 PATTERSON ETTA MRS NURSING HOME • NO2-0170 1222 MC EWEN ERNEST JR NO3-3524 1229 VACANT 1230 NO RETURN JONES DR BEGINS 1300 SIBERT HAROLD A • NO2-1573 1305 WINNEY BERTHA M MRS • NO8-6439 1308 BROADWAY BOARDING KENNELS NO2-0740 MILLER PHYLLIS MRS • NO2-0740 1309 WILKINS HERBERT • 1312 SIBERT DONALD E • NO3-8381 1314 TRIGGS THOS J 662-5662 1317 CLEM JOSEPHINE MRS • NO2-1853 1324 MAIR PETER K 761-6323 1327 VACANT 1328 VACANT 1400 CARTER ROBT G • 761-8619 1404 ROBERTS KENNETH R 761-8530 1407 JONES CHARLES E • 662-4148 1410 SMOCK NUEL E • NO3-1981 1411 NO RETURN 1417 ROBERTS WINIFRED B MRS 1418 NO RETURN 1419 LOWERY WM E 761-6596 1422 SCOTT CHARLES E • NO2-5716 1423 KAPP LOUIS H • NO3-5562 1424 SHACKETT FRANK 761-9254 1426 HANSON WAYNE E 662-1663 1427 HORTON MICHL L 769-0880 1435 WALWORTH FRANK C • NO8-7641 HANSON WAYNE H 761-3221 1440 PRYOR EUGENE E 761-6640 1441 CALVERT DONALD E • 663-1074 1447 STRETCH DELIGHT MRS • NO8-6179 1448 NO RETURN 1501 DYCKMAN RICHD 1506 BROADWAY TERRACE APARTMENTS A1 ROBINSON V A2 HAYLOW J		1149 STUP-N-GO FOODS 668-9325
<pre>1156 NATIONAL BANK &amp; TRUST CO OF ANN ARBOR (BR) 663-3331 1206 HARPER WM • N03-5827 1210 CARRINGTON CLARENCE W REV • N08-8046 1211 NO RETURN 1216 PATTERSON ETTA MRS NURSING HOME • N02-0170 1222 MC EWEN ERNEST JR N03-3524 1229 VACANT 1230 NO RETURN JONES DR BEGINS 1300 SIBERT HAROLD A • N02-1573 1305 WINNEY BERTHA M MRS • N08-6439 1308 BROADWAY BOARDING KENNELS N02-0740 MILLER PHYLLIS MRS • N02-0740 1309 WILKINS HERBERT • 1312 SIBERT DONALD E • N03-8381 1314 TRIGGS THOS J 662-5662 1317 CLEM JOSEPHINE MRS • N02-1853 1324 MAIR PETER K 761-6323 1327 VACANT 1400 CARTER ROBT G • 761-8619 1404 ROBERTS KENNETH R 761-8530 1407 JONES CHARLES E • 662-4148 1411 NO RETURN 1417 ROBERTS WINIFRED B MRS 1418 NO RETURN 1419 LOWERY WM E 761-6596 1422 SCOTT CHARLES E • N03-1981 1411 NO RETURN 1419 LOWERY WM E 761-6596 1422 SCOTT CHARLES E • N03-5562 1424 HACKETT FRANK 761-9254 1426 HANSON WAYNE E 662-1663 1427 HORTON MICHL L 769-0880 1435 WALWORTH FRANK C • N08-7641 HANSON WAYNE H 761-3221 1440 PRYOR EUGENE E 761-6640 1435 WALWORTH FRANK C • N08-7641 HANSON WAYNE H 761-3221 1440 PRYOR EUGENE E 761-6640 1441 CALVERT DONALD E • 663-1074 1447 STRETCH DELIGHT MRS • N08-6179 1448 NO RETURN 1501 DYCKMAN RICHD 1506 BROADWAY TERRACE APARTMENTS A1 ROBINSON V A2 HAYLOW J</pre>		
ANN ARBOR (BR) 663-3331 1206 HARPER WM • N03-5827 1210 CARRINGTON CLARENCE W REV • N08-8046 1211 NO RETURN 1216 PATTERSON ETTA MRS NURSING HOME • N02-0170 1222 MC EWEN ERNEST JR N03-3524 1229 VACANT 1230 NO RETURN JONES DR BEGINS 1300 SIBERT HAROLD A • N02-1573 1305 WINNEY BERTHA M MRS • N08-6439 1308 BROADWAY BOARDING KENNELS N02-0740 MILLER PHYLLIS MRS • N02-0740 1309 WILKINS HERBERT • 1312 SIBERT DONALD E • N03-8381 1314 TRIGGS THOS J 662-5662 1317 CLEM JOSEPHINE MRS • N02-1853 1324 MAIR PETER K 761-6323 1327 VACANT 1328 VACANT 1400 CARTER ROBT G • 761-8619 1404 ROBERTS KENNETH R 761-8530 1407 JONES CHARLES E • 662-4148 1410 SMOCK NUEL E • N03-1981 1411 NO RETURN 1417 ROBERTS WINIFRED B MRS 1418 NO RETURN 1419 LOWERY WM E 761-6596 1422 SCOTT CHARLES E • N02-5716 1423 KAPP LOUIS H • N03-5562 1424 SHACKETT FRANK 761-9254 1426 HANSON WAYNE E 662-1663 1427 HORTON MICHL L 769-0880 1435 WALWORTH FRANK C • N08-7641 HANSON WAYNE H 761-3221 1440 PRYOR EUGENE E 761-6640 1441 CALVERT DONALD E • 663-1074 1447 STRETCH DELIGHT MRS • N08-6179 1448 NO RETURN 1501 DYCKMAN RICHD 1506 BROADWAY TERRACE APARTMENTS A1 ROBINSON V A2 HAYLOW J		761-8611
ANN ARBOR (BR) 663-3331 1206 HARPER WM • N03-5827 1210 CARRINGTON CLARENCE W REV • N08-8046 1211 NO RETURN 1216 PATTERSON ETTA MRS NURSING HOME • N02-0170 1222 MC EWEN ERNEST JR N03-3524 1229 VACANT 1230 NO RETURN JONES DR BEGINS 1300 SIBERT HAROLD A • N02-1573 1305 WINNEY BERTHA M MRS • N08-6439 1308 BROADWAY BOARDING KENNELS N02-0740 MILLER PHYLLIS MRS • N02-0740 1309 WILKINS HERBERT • 1312 SIBERT DONALD E • N03-8381 1314 TRIGGS THOS J 662-5662 1317 CLEM JOSEPHINE MRS • N02-1853 1324 MAIR PETER K 761-6323 1327 VACANT 1328 VACANT 1400 CARTER ROBT G • 761-8619 1404 ROBERTS KENNETH R 761-8530 1407 JONES CHARLES E • 662-4148 1410 SMOCK NUEL E • N03-1981 1411 NO RETURN 1417 ROBERTS WINIFRED B MRS 1418 NO RETURN 1419 LOWERY WM E 761-6596 1422 SCOTT CHARLES E • N02-5716 1423 KAPP LOUIS H • N03-5562 1424 SHACKETT FRANK 761-9254 1426 HANSON WAYNE E 662-1663 1427 HORTON MICHL L 769-0880 1435 WALWORTH FRANK C • N08-7641 HANSON WAYNE H 761-3221 1440 PRYOR EUGENE E 761-6640 1441 CALVERT DONALD E • 663-1074 1447 STRETCH DELIGHT MRS • N08-6179 1448 NO RETURN 1501 DYCKMAN RICHD 1506 BROADWAY TERRACE APARTMENTS A1 ROBINSON V A2 HAYLOW J		1156 NATIONAL BANK & TRUST CO OF
<ul> <li>1206 HARPER WM • N03-5827</li> <li>1210 CARRINGTON CLARENCE W REV • N08-8046</li> <li>1211 NO RETURN</li> <li>1216 PATTERSON ETTA MRS NURSING HOME • N02-0170</li> <li>1222 MC EWEN ERNEST JR N03-3524</li> <li>1229 VACANT</li> <li>1230 NO RETURN</li> <li>JONES DR BEGINS</li> <li>1300 SIBERT HAROLD A • N02-1573</li> <li>1305 WINNEY BERTHA M MRS • N08-6439</li> <li>1308 BROADWAY BOARDING KENNELS N02-0740</li> <li>MILLER PHYLLIS MRS • N02-0740</li> <li>1312 SIBERT DONALD E • N03-8381</li> <li>1314 TRIGGS THOS J 662-5662</li> <li>1317 CLEM JOSEPHINE MRS • N02-1853</li> <li>1324 MAIR PETER K 761-6323</li> <li>1327 VACANT</li> <li>1328 VACANT</li> <li>1400 CARTER ROBT G • 761-8619</li> <li>1404 ROBERTS KENNETH R 761-8530</li> <li>1407 JONES CHARLES E • 662-4148</li> <li>1410 SMOCK NUEL E • N03-1981</li> <li>1411 NO RETURN</li> <li>1417 ROBERTS WINIFRED B MRS</li> <li>1418 NO RETURN</li> <li>1419 LOWERY WM E 761-6596</li> <li>1422 SCOTT CHARLES E • N02-5716</li> <li>1423 KAPP LOUIS H • N03-5562</li> <li>1424 SHACKETT FRANK 761-9254</li> <li>1426 HANSON WAYNE E 662-1663</li> <li>1427 HORTON MICHL L 769-0880</li> <li>1435 WALWORTH FRANK C • N08-7641 HANSON WAYNE H 761-3221</li> <li>1440 PRYOR EUGENE E 761-6640</li> <li>1441 CALVERT DONALD E • 663-1074</li> <li>1447 STRETCH DELIGHT MRS • N08-6179</li> <li>1448 NO RETURN</li> <li>1501 DYCKMAN RICHD</li> </ul>		
<ul> <li>1210 CARRINGTON CLARENCE W REV • NO8-8046</li> <li>1211 NO RETURN</li> <li>1216 PATTERSON ETTA MRS NURSING HOME • NO2-0170</li> <li>1222 MC EWEN ERNEST JR NO3-3524</li> <li>1229 VACANT</li> <li>1230 NO RETURN</li> <li>JONES DR BEGINS</li> <li>1300 SIBERT HAROLD A • NO2-1573</li> <li>1305 WINNEY BERTHA M MRS • NO8-6439</li> <li>1308 BROADWAY BOARDING KENNELS NO2-0740</li> <li>MILLER PHYLLIS MRS • NO2-0740</li> <li>1312 SIBERT DONALD E • NO3-8381</li> <li>1314 TRIGGS THOS J 662-5662</li> <li>1317 CLEM JOSEPHINE MRS • NO2-1853</li> <li>1327 VACANT</li> <li>1328 VACANT</li> <li>1328 VACANT</li> <li>1400 CARTER ROBT G • 761-8619</li> <li>1404 ROBERTS KENNETH R 761-8530</li> <li>1407 JONES CHARLES E • 662-4148</li> <li>1410 SMOCK NUEL E • N03-1981</li> <li>1411 NO RETURN</li> <li>1417 ROBERTS WINIFRED B MRS</li> <li>1418 NO RETURN</li> <li>1419 LOWERY WM E 761-6596</li> <li>1422 SCOTT CHARLES E • N02-5716</li> <li>1423 KAPP LOUIS H • N03-5562</li> <li>1424 SHACKETT FRANK 761-9254</li> <li>1426 HANSON WAYNE E 662-1663</li> <li>1427 HORTON MICHL L 769-0880</li> <li>1435 WALWORTH FRANK C • N08-7641 HANSON WAYNE H 761-3221</li> <li>1440 PRYOR EUGENE E 761-6640</li> <li>1441 CALVERT DONALD E • 663-1074</li> <li>1447 STRETCH DELIGHT MRS • N08-6179</li> <li>1448 NO RETURN</li> <li>1501 DYCKMAN RICHD</li> </ul>		
N08-8046 1211 NO RETURN 1216 PATTERSON ETTA MRS NURSING HOME • N02-0170 1222 MC EWEN ERNEST JR N03-3524 1229 VACANT 1230 NO RETURN JONES DR BEGINS 1300 SIBERT HAROLD A • N02-1573 1305 WINNEY BERTHA M MRS • N08-6439 1308 BROADWAY BOARDING KENNELS N02-0740 MILLER PHYLLIS MRS • N02-0740 1309 WILKINS HERBERT • 1312 SIBERT DONALD E • N03-8381 1314 TRIGGS THOS J 662-5662 1317 CLEM JOSEPHINE MRS • N02-1853 1324 MAIR PETER K 761-6323 1327 VACANT 1328 VACANT 1400 CARTER ROBT G • 761-8619 1404 ROBERTS KENNETH R 761-8530 1407 JONES CHARLES E • 662-4148 1410 SMOCK NUEL E • N03-1981 1411 NO RETURN 1417 ROBERTS WINIFRED B MRS 1418 NO RETURN 1419 LOWERY WM E 761-6596 1422 SCOTT CHARLES E • N02-5716 1423 KAPP LOUIS H • N03-5562 1424 SHACKETT FRANK 761-9254 1426 HANSON WAYNE E 662-1663 1427 HORTON MICHL L 769-0880 1435 WALWORTH FRANK C • N08-7641 HANSON WAYNE H 761-3221 1440 PRYOR EUGENE E 761-6640 1441 CALVERT DONALD E • 663-1074 1447 STRETCH DELIGHT MRS • N08-6179 1448 NO RETURN 1501 DYCKMAN RICHD 1506 BROADWAY TERRACE APARTMENTS A1 ROBINSON V A2 HAYLOW J		
<ul> <li>1211 NO RETURN</li> <li>1216 PATTERSON ETTA MRS NURSING HOME • NO2-0170</li> <li>1222 MC EWEN ERNEST JR NO3-3524</li> <li>1229 VACANT</li> <li>1230 NO RETURN</li> <li>JONES DR BEGINS</li> <li>1300 SIBERT HAROLD A • NO2-1573</li> <li>1305 WINNEY BERTHA M MRS • NO8-6439</li> <li>1308 BROADWAY BOARDING KENNELS NO2-0740 MILLER PHYLLIS MRS • NO2-0740</li> <li>1309 WILKINS HERBERT •</li> <li>1312 SIBERT DONALD E • NO3-8381</li> <li>1314 TRIGGS THOS J 662-5662</li> <li>1317 CLEM JOSEPHINE MRS • NO2-1853</li> <li>1324 MAIR PETER K 761-6323</li> <li>1327 VACANT</li> <li>1308 CACANT</li> <li>1400 CARTER ROBT G • 761-8619</li> <li>1404 ROBERTS KENNETH R 761-8530</li> <li>1407 JONES CHARLES E • 662-4148</li> <li>1410 SMOCK NUEL E • NO3-1981</li> <li>1411 NO RETURN</li> <li>1417 ROBERTS WINIFRED B MRS</li> <li>1418 NO RETURN</li> <li>1419 LOWERY WM E 761-6596</li> <li>1422 SCOTT CHARLES E • N02-5716</li> <li>1423 KAPP LOUIS H • N03-5562</li> <li>1424 SHACKETT FRANK 761-9254</li> <li>1426 HANSON WAYNE E 662-1663</li> <li>1427 HORTON MICHL L 769-0880</li> <li>1435 WALWORTH FRANK C • N08-7641 HANSON WAYNE H 761-3221</li> <li>1440 PRYOR EUGENE E 761-6640</li> <li>1441 CALVERT DONALD E • 663-1074</li> <li>1443 NO RETURN</li> <li>1501 DYCKMAN RICHD</li> <li>1506 BROADWAY TERRACE APARTMENTS AI ROBINSON V A2 HAYLOW J</li> </ul>		
<ul> <li>1216 PATTERSON ETTA MRS NURSING HOME • NO2-0170</li> <li>1222 MC EWEN ERNEST JR NO3-3524</li> <li>1229 VACANT</li> <li>1230 NO RETURNJONES DR BEGINS</li> <li>1300 SIBERT HAROLD A • NO2-1573</li> <li>1305 WINNEY BERTHA M MRS • NO8-6439</li> <li>1308 BROADWAY BOARDING KENNELS NO2-0740</li> <li>MILLER PHYLLIS MRS • NO2-0740</li> <li>1309 WILKINS HERBERT •</li> <li>1312 SIBERT DONALD E • NO3-8381</li> <li>1314 TRIGGS THOS J 662-5662</li> <li>1317 CLEM JOSEPHINE MRS • NO2-1853</li> <li>1324 MAIR PETER K 761-6323</li> <li>1327 VACANT</li> <li>1328 VACANT</li> <li>1328 VACANT</li> <li>1400 CARTER ROBT G • 761-8619</li> <li>1404 ROBERTS KENNETH R 761-8530</li> <li>1407 JONES CHARLES E • 662-4148</li> <li>1410 SMOCK NUEL E • NO3-1981</li> <li>1411 NO RETURN</li> <li>1417 ROBERTS WINIFRED B MRS</li> <li>1418 NO RETURN</li> <li>1419 LOWERY WM E 761-6596</li> <li>1422 SCOTT CHARLES E • NO2-5716</li> <li>1423 KAPP LOUIS H • NO3-5562</li> <li>1424 SHACKETT FRANK 761-9254</li> <li>1426 HANSON WAYNE E 662-1663</li> <li>1427 HORTON MICHL L 769-0880</li> <li>1435 WALWORTH FRANK C • NO8-7641 HANSON WAYNE H 761-3221</li> <li>1440 PRYOR EUGENE E 761-6640</li> <li>1447 STRETCH DELIGHT MRS • NO8-6179</li> <li>1448 NO RETURN</li> <li>1501 DYCKMAN RICHD</li> <li>1506 BROADWAY TERRACE APARTMENTS AI ROBINSON V A2 HAYLOW J</li> </ul>		
HOME • NO2-0170 1222 MC EWEN ERNEST JR NO3-3524 1229 VACANT 1230 NO RETURN JONES DR BEGINS 1300 SIBERT HAROLD A • NO2-1573 1305 WINNEY BERTHA M MRS • NO8-6439 1308 BROADWAY BOARDING KENNELS NO2-0740 MILLER PHYLLIS MRS • NO2-0740 1309 WILKINS HERBERT • 1312 SIBERT DONALD E • NO3-8381 1314 TRIGGS THOS J 662-5662 1317 CLEM JOSEPHINE MRS • NO2-1853 1324 MAIR PETER K 761-6323 1327 VACANT 1328 VACANT 1400 CARTER ROBT G • 761-8619 1404 ROBERTS KENNETH R 761-8530 1407 JONES CHARLES E • 662-4148 1410 SMOCK NUEL E • NO3-1981 1411 NO RETURN 1417 ROBERTS WINIFRED B MRS 1418 NO RETURN 1419 LOWERY WM E 761-6596 1422 SCOTT CHARLES E • N02-5716 1423 KAPP LOUIS H • N03-5562 1424 SHACKETT FRANK 761-9254 1426 HANSON WAYNE E 662-1663 1427 HORTON MICHL L 769-0880 1435 WALWORTH FRANK C • N08-7641 HANSON WAYNE H 761-3221 1440 PRYOR EUGENE E 761-6640 1441 CALVERT DONALD E • 663-1074 1447 STRETCH DELIGHT MRS • N08-6179 1448 NO RETURN 1501 DYCKMAN RICHD 1506 BROADWAY TERRACE APARTMENTS A1 ROBINSON V A2 HAYLOW J		1211 NO RETURN
HOME • NO2-0170 1222 MC EWEN ERNEST JR NO3-3524 1229 VACANT 1230 NO RETURN JONES DR BEGINS 1300 SIBERT HAROLD A • NO2-1573 1305 WINNEY BERTHA M MRS • NO8-6439 1308 BROADWAY BOARDING KENNELS NO2-0740 MILLER PHYLLIS MRS • NO2-0740 1309 WILKINS HERBERT • 1312 SIBERT DONALD E • NO3-8381 1314 TRIGGS THOS J 662-5662 1317 CLEM JOSEPHINE MRS • NO2-1853 1324 MAIR PETER K 761-6323 1327 VACANT 1328 VACANT 1400 CARTER ROBT G • 761-8619 1404 ROBERTS KENNETH R 761-8530 1407 JONES CHARLES E • 662-4148 1410 SMOCK NUEL E • NO3-1981 1411 NO RETURN 1417 ROBERTS WINIFRED B MRS 1418 NO RETURN 1419 LOWERY WM E 761-6596 1422 SCOTT CHARLES E • N02-5716 1423 KAPP LOUIS H • N03-5562 1424 SHACKETT FRANK 761-9254 1426 HANSON WAYNE E 662-1663 1427 HORTON MICHL L 769-0880 1435 WALWORTH FRANK C • N08-7641 HANSON WAYNE H 761-3221 1440 PRYOR EUGENE E 761-6640 1441 CALVERT DONALD E • 663-1074 1447 STRETCH DELIGHT MRS • N08-6179 1448 NO RETURN 1501 DYCKMAN RICHD 1506 BROADWAY TERRACE APARTMENTS A1 ROBINSON V A2 HAYLOW J		1216 PATTERSON ETTA MRS NURSING
1222 MC EWEN ERNEST JR N03-3524 1229 VACANT 1230 NO RETURN JONES DR BEGINS 1300 SIBERT HAROLD A • N02-1573 1305 WINNEY BERTHA M MRS • N08-6439 1308 BROADWAY BOARDING KENNELS N02-0740 MILLER PHYLLIS MRS • N02-0740 1309 WILKINS HERBERT • 1312 SIBERT DONALD E • N03-8381 1314 TRIGGS THOS J 662-5662 1317 CLEM JOSEPHINE MRS • N02-1853 1324 MAIR PETER K 761-6323 1327 VACANT 1328 VACANT 1328 VACANT 1400 CARTER ROBT G • 761-8619 1404 ROBERTS KENNETH R 761-8530 1407 JONES CHARLES E • 662-4148 1410 SMOCK NUEL E • N03-1981 1411 NO RETURN 1417 ROBERTS WINIFRED B MRS 1418 NO RETURN 1419 LOWERY WM E 761-6596 1422 SCOTT CHARLES E • N02-5716 1423 KAPP LOUIS H • N03-5562 1424 SHACKETT FRANK 761-9254 1426 HANSON WAYNE E 662-1663 1427 HORTON MICHL L 769-0880 1435 WALWORTH FRANK C • N08-7641 HANSON WAYNE H 761-3221 1440 PRYOR EUGENE E 761-6640 1441 CALVERT DONALD E • 663-1074 1447 STRETCH DELIGHT MRS • N08-6179 1448 NO RETURN 1501 DYCKMAN RICHD 1506 BROADWAY TERRACE APARTMENTS A1 ROBINSON V A2 HAYLOW J		
1229 VACANT 1230 NO RETURN JONES DR BEGINS 1300 SIBERT HAROLD A • NO2-1573 1305 WINNEY BERTHA M MRS • NO8-6439 1308 BROADWAY BOARDING KENNELS NO2-0740 MILLER PHYLLIS MRS • NO2-0740 1309 WILKINS HERBERT • 1312 SIBERT DONALD E • NO3-8381 1314 TRIGGS THOS J 662-5662 1317 CLEM JOSEPHINE MRS • NO2-1853 1324 MAIR PETER K 761-6323 1327 VACANT 1326 VACANT 1326 VACANT 1326 VACANT 1400 CARTER ROBT G • 761-8619 1404 ROBERTS KENNETH R 761-8530 1407 JONES CHARLES E • 662-4148 1410 SMOCK NUEL E • NO3-1981 1411 NO RETURN 1417 ROBERTS WINIFRED B MRS 1418 NO RETURN 1419 LOWERY WM E 761-6596 1422 SCOTT CHARLES E • NO2-5716 1423 KAPP LOUIS H • NO3-5562 1424 SHACKETT FRANK 761-9254 1426 HANSON WAYNE E 662-1663 1427 HORTON MICHL L 769-0880 1435 WALWORTH FRANK C • N08-7641 HANSON WAYNE H 761-3221 1440 PRYOR EUGENE E 761-6640 1441 CALVERT DONALD E • 663-1074 1447 STRETCH DELIGHT MRS • N08-6179 1448 NO RETURN 1501 DYCKMAN RICHD 1506 BROADWAY TERRACE APARTMENTS A1 ROBINSON V A2 HAYLOW J		
<ul> <li>1230 NO RETURN</li> <li>JONES DR BEGINS</li> <li>1300 SIBERT HAROLD A • NO2-1573</li> <li>1305 WINNEY BERTHA M MRS • NO8-6439</li> <li>1308 BROADWAY BOARDING KENNELS NO2-0740 MILLER PHYLLIS MRS • NO2-0740</li> <li>1309 WILKINS HERBERT •</li> <li>1312 SIBERT DONALD E • NO3-8381</li> <li>1314 TRIGGS THOS J 662-5662</li> <li>1317 CLEM JOSEPHINE MRS • NO2-1853</li> <li>1324 MAIR PETER K 761-6323</li> <li>1327 VACANT</li> <li>1328 VACANT</li> <li>1400 CARTER ROBT G • 761-8619</li> <li>1404 ROBERTS KENNETH R 761-8530</li> <li>1407 JONES CHARLES E • 662-4148</li> <li>1410 SMOCK NUEL E • NO3-1981</li> <li>1411 NO RETURN</li> <li>1418 NO RETURN</li> <li>1419 LOWERY WM E 761-6596</li> <li>1422 SCOTT CHARLES E • NO2-5716</li> <li>1423 KAPP LOUIS H • NO3-5562</li> <li>1424 SHACKETT FRANK 761-9254</li> <li>1426 HANSON WAYNE E 662-1663</li> <li>1427 HORTON MICHL L 769-0880</li> <li>1435 WALWORTH FRANK C • N08-7641 HANSON WAYNE H 761-3221</li> <li>1440 PRYOR EUGENE E 761-6640</li> <li>1441 CALVERT DONALD E • 663-1074</li> <li>1447 STRETCH DELIGHT MRS • NO8-6179</li> <li>1448 NO RETURN</li> <li>1506 BROADWAY TERRACE APARTMENTS A1 ROBINSON V A2 HAYLOW J</li> </ul>		
JONES DR BEGINS 1300 SIBERT HAROLD A • NO2-1573 1305 WINNEY BERTHA M MRS • NO8-6439 1308 BROADWAY BOARDING KENNELS NO2-0740 MILLER PHYLLIS MRS • NO2-0740 1309 WILKINS HERBERT • 1312 SIBERT DONALD E • NO3-8381 1314 TRIGGS THOS J 662-5662 1317 CLEM JOSEPHINE MRS • NO2-1853 1324 MAIR PETER K 761-6323 1327 VACANT 1328 VACANT 1400 CARTER ROBT G • 761-8619 1404 ROBERTS KENNETH R 761-8530 1407 JONES CHARLES E • 662-4148 1410 SMOCK NUEL E • NO3-1981 1411 NO RETURN 1417 ROBERTS WINIFRED B MRS 1418 NO RETURN 1419 LOWERY WM E 761-6596 1422 SCOTT CHARLES E • NO2-5716 1423 KAPP LOUIS H • NO3-5562 1424 SHACKETT FRANK 761-9254 1426 HANSON WAYNE E 662-1663 1427 HORTON MICHL L 769-0880 1435 WALWORTH FRANK C • NO8-7641 HANSON WAYNE H 761-3221 1440 PRYOR EUGENE E 761-6640 1441 CALVERT DONALD E • 663-1074 1447 STRETCH DELIGHT MRS • NO8-6179 1448 NO RETURN 1506 BROADWAY TERRACE APARTMENTS A1 ROBINSON V A2 HAYLOW J		
<ul> <li>1300 SIBERT HAROLD A • NO2-1573</li> <li>1305 WINNEY BERTHA M MRS • NO8-6439</li> <li>1308 BROADWAY BOARDING KENNELS NO2-0740 MILLER PHYLLIS MRS • NO2-0740</li> <li>1309 WILKINS HERBERT •</li> <li>1312 SIBERT DONALD E • NO3-8381</li> <li>1314 TRIGGS THOS J 662-5662</li> <li>1317 CLEM JOSEPHINE MRS • NO2-1853</li> <li>1324 MAIR PETER K 761-6323</li> <li>1327 VACANT</li> <li>1328 VACANT</li> <li>1328 VACANT</li> <li>1328 VACANT</li> <li>1400 CARTER ROBT G • 761-8619</li> <li>1404 ROBERTS KENNETH R 761-8530</li> <li>1407 JONES CHARLES E • 662-4148</li> <li>1410 SMOCK NUEL E • NO3-1981</li> <li>1411 NO RETURN</li> <li>1417 ROBERTS WINIFRED B MRS</li> <li>1418 NO RETURN</li> <li>1419 LOWERY WM E 761-6596</li> <li>1422 SCOTT CHARLES E • NO2-5716</li> <li>1423 KAPP LOUIS H • NO3-5562</li> <li>1424 SHACKETT FRANK 761-9254</li> <li>1426 HANSON WAYNE E 662-1663</li> <li>1427 HORTON MICHL L 769-0880</li> <li>1435 WALWORTH FRANK C • N08-7641 HANSON WAYNE H 761-3221</li> <li>1440 PRYOR EUGENE E 761-6640</li> <li>1441 CALVERT DONALD E • 663-1074</li> <li>1447 STRETCH DELIGHT MRS • N08-6179</li> <li>1448 NO RETURN</li> <li>1501 DYCKMAN RICHD</li> <li>1506 BROADWAY TERRACE APARTMENTS A1 ROBINSON V A2 HAYLOW J</li> </ul>		
<ul> <li>1305 WINNEY BERTHA M MRS • NO8-6439</li> <li>1308 BROADWAY BOARDING KENNELS NO2-0740 MILLER PHYLLIS MRS • NO2-0740</li> <li>1309 WILKINS HERBERT •</li> <li>1312 SIBERT DONALD E • NO3-8381</li> <li>1314 TRIGGS THOS J 662-5662</li> <li>1317 CLEM JOSEPHINE MRS • NO2-1853</li> <li>1324 MAIR PETER K 761-6323</li> <li>1327 VACANT</li> <li>1328 VACANT</li> <li>1328 VACANT</li> <li>1400 CARTER ROBT G • 761-8619</li> <li>1404 ROBERTS KENNETH R 761-8530</li> <li>1407 JONES CHARLES E • 662-4148</li> <li>1410 SMOCK NUEL E • NO3-1981</li> <li>1411 NO RETURN</li> <li>1417 ROBERTS WINIFRED B MRS</li> <li>1418 NO RETURN</li> <li>1419 LOWERY WM E 761-6596</li> <li>1422 SCOTT CHARLES E • NO2-5716</li> <li>1423 KAPP LOUIS H • NO3-5562</li> <li>1424 SHACKETT FRANK 761-9254</li> <li>1426 HANSON WAYNE E 662-1663</li> <li>1427 HORTON MICHL L 769-0880</li> <li>1435 WALWORTH FRANK C • N08-7641 HANSON WAYNE H 761-3221</li> <li>1440 PRYOR EUGENE E 761-6640</li> <li>1441 CALVERT DONALD E • 663-1074</li> <li>1447 STRETCH DELIGHT MRS • N08-6179</li> <li>1448 NO RETURN</li> <li>1501 DYCKMAN RICHD</li> <li>1506 BROADWAY TERRACE APARTMENTS A1 ROBINSON V A2 HAYLOW J</li> </ul>		
<ul> <li>1305 WINNEY BERTHA M MRS • NO8-6439</li> <li>1308 BROADWAY BOARDING KENNELS NO2-0740 MILLER PHYLLIS MRS • NO2-0740</li> <li>1309 WILKINS HERBERT •</li> <li>1312 SIBERT DONALD E • NO3-8381</li> <li>1314 TRIGGS THOS J 662-5662</li> <li>1317 CLEM JOSEPHINE MRS • NO2-1853</li> <li>1324 MAIR PETER K 761-6323</li> <li>1327 VACANT</li> <li>1328 VACANT</li> <li>1328 VACANT</li> <li>1400 CARTER ROBT G • 761-8619</li> <li>1404 ROBERTS KENNETH R 761-8530</li> <li>1407 JONES CHARLES E • 662-4148</li> <li>1410 SMOCK NUEL E • NO3-1981</li> <li>1411 NO RETURN</li> <li>1417 ROBERTS WINIFRED B MRS</li> <li>1418 NO RETURN</li> <li>1419 LOWERY WM E 761-6596</li> <li>1422 SCOTT CHARLES E • NO2-5716</li> <li>1423 KAPP LOUIS H • NO3-5562</li> <li>1424 SHACKETT FRANK 761-9254</li> <li>1426 HANSON WAYNE E 662-1663</li> <li>1427 HORTON MICHL L 769-0880</li> <li>1435 WALWORTH FRANK C • N08-7641 HANSON WAYNE H 761-3221</li> <li>1440 PRYOR EUGENE E 761-6640</li> <li>1441 CALVERT DONALD E • 663-1074</li> <li>1447 STRETCH DELIGHT MRS • N08-6179</li> <li>1448 NO RETURN</li> <li>1501 DYCKMAN RICHD</li> <li>1506 BROADWAY TERRACE APARTMENTS A1 ROBINSON V A2 HAYLOW J</li> </ul>		1300 SIBERT HAROLD A . NO2-1573
N08-6439 1308 BROADWAY BOARDING KENNELS N02-0740 MILLER PHYLLIS MRS • N02-0740 1309 WILKINS HERBERT • 1312 SIBERT DONALD E • N03-8381 1314 TRIGGS THOS J 662-5662 1317 CLEM JOSEPHINE MRS • N02-1853 1324 MAIR PETER K 761-6323 1327 VACANT 1328 VACANT 1400 CARTER ROBT G • 761-8619 1404 ROBERTS KENNETH R 761-8530 1407 JONES CHARLES E • 662-4148 1410 SMOCK NUEL E • N03-1981 1411 NO RETURN 1417 ROBERTS WINIFRED B MRS 1418 NO RETURN 1419 LOWERY WM E 761-6596 1422 SCOTT CHARLES E • N02-5716 1423 KAPP LOUIS H • N03-5562 1424 SHACKETT FRANK 761-9254 1426 HANSON WAYNE E 662-1663 1427 HORTON MICHL L 769-0880 1435 WALWORTH FRANK C • N08-7641 HANSON WAYNE H 761-3221 1440 PRYOR EUGENE E 761-6640 1441 CALVERT DONALD E • 663-1074 1447 STRETCH DELIGHT MRS • N08-6179 1448 NO RETURN 1501 DYCKMAN RICHD 1506 BROADWAY TERRACE APARTMENTS A1 ROBINSON V A2 HAYLOW J		
<ul> <li>1308 BROADWAY BOARDING KENNELS NO2-0740 MILLER PHYLLIS MRS • NO2-0740</li> <li>1309 WILKINS HERBERT •</li> <li>1312 SIBERT DONALD E • NO3-8381</li> <li>1314 TRIGGS THOS J 662-5662</li> <li>1317 CLEM JOSEPHINE MRS • NO2-1853</li> <li>1324 MAIR PETER K 761-6323</li> <li>1327 VACANT</li> <li>1328 VACANT</li> <li>1400 CARTER ROBT G • 761-8619</li> <li>1404 ROBERTS KENNETH R 761-8530</li> <li>1407 JONES CHARLES E • 662-4148</li> <li>1410 SMOCK NUEL E • NO3-1981</li> <li>1411 NO RETURN</li> <li>1417 ROBERTS WINIFRED B MRS</li> <li>1418 NO RETURN</li> <li>1419 LOWERY WM E 761-6596</li> <li>1422 SCOTT CHARLES E • N02-5716</li> <li>1423 KAPP LOUIS H • N03-5562</li> <li>1424 SHACKETT FRANK 761-9254</li> <li>1426 HANSON WAYNE E 662-1663</li> <li>1427 HORTON MICHL L 769-0880</li> <li>1435 WALWORTH FRANK C • N08-7641 HANSON WAYNE H 761-3221</li> <li>1440 PRYOR EUGENE E 761-6640</li> <li>1441 CALVERT DONALD E • 663-1074</li> <li>1447 STRETCH DELIGHT MRS • N08-6179</li> <li>1448 NO RETURN</li> <li>1501 DYCKMAN RICHD</li> <li>1506 BROADWAY TERRACE APARTMENTS A1 ROBINSON V A2 HAYLOW J</li> </ul>		
N02-0740 MILLER PHYLLIS MRS • N02-0740 1309 WILKINS HERBERT • 1312 SIBERT DONALD E • N03-8381 1314 TRIGGS THOS J 662-5662 1317 CLEM JOSEPHINE MRS • N02-1853 1324 MAIR PETER K 761-6323 1327 VACANT 1328 VACANT 1400 CARTER ROBT G • 761-8619 1404 ROBERTS KENNETH R 761-8530 1407 JONES CHARLES E • 662-4148 1410 SMOCK NUEL E • N03-1981 1411 NO RETURN 1417 ROBERTS WINIFRED B MRS 1418 NO RETURN 1419 LOWERY WM E 761-6596 1422 SCOTT CHARLES E • N02-5716 1423 KAPP LOUIS H • N03-5562 1424 SHACKETT FRANK 761-9254 1426 HANSON WAYNE E 662-1663 1427 HORTON MICHL L 769-0880 1435 WALWORTH FRANK C • N08-7641 HANSON WAYNE H 761-3221 1440 PRYOR EUGENE E 761-6640 1441 CALVERT DONALD E • 663-1074 1447 STRETCH DELIGHT MRS • N08-6179 1448 NO RETURN 1501 DYCKMAN RICHD 1506 BROADWAY TERRACE APARTMENTS A1 ROBINSON V A2 HAYLOW J		
MILLER PHYLLIS MRS • N02-0740 1309 WILKINS HERBERT • 1312 SIBERT DONALD E • N03-8381 1314 TRIGGS THOS J 662-5662 1317 CLEM JOSEPHINE MRS • N02-1853 1324 MAIR PETER K 761-6323 1327 VACANT 1328 VACANT 1400 CARTER ROBT G • 761-8619 1404 ROBERTS KENNETH R 761-8530 1407 JONES CHARLES E • 662-4148 1410 SMOCK NUEL E • N03-1981 1411 NO RETURN 1417 ROBERTS WINIFRED B MRS 1418 NO RETURN 1419 LOWERY WM E 761-6596 1422 SCOTT CHARLES E • N02-5716 1423 KAPP LOUIS H • N03-5562 1424 SHACKETT FRANK 761-9254 1426 HANSON WAYNE E 662-1663 1427 HORTON MICHL L 769-0880 1435 WALWORTH FRANK C • N08-7641 HANSON WAYNE H 761-3221 1440 PRYOR EUGENE E 761-6640 1441 CALVERT DONALD E • 663-1074 1447 STRETCH DELIGHT MRS • N08-6179 1448 NO RETURN 1501 DYCKMAN RICHD 1506 BROADWAY TERRACE APARTMENTS A1 ROBINSON V A2 HAYLOW J		
1309 WILKINS HERBERT • 1312 SIBERT DONALD E • N03-8381 1314 TRIGGS THOS J 662-5662 1317 CLEM JOSEPHINE MRS • N02-1853 1324 MAIR PETER K 761-6323 1327 VACANT 1328 VACANT 1400 CARTER ROBT G • 761-8619 1404 ROBERTS KENNETH R 761-8530 1407 JONES CHARLES E • 662-4148 1410 SMOCK NUEL E • N03-1981 1411 NO RETURN 1417 ROBERTS WINIFRED B MRS 1418 NO RETURN 1419 LOWERY WM E 761-6596 1422 SCOTT CHARLES E • N02-5716 1423 KAPP LOUIS H • N03-5562 1424 SHACKETT FRANK 761-9254 1426 HANSON WAYNE E 662-1663 1427 HORTON MICHL L 769-0880 1435 WALWORTH FRANK C • N08-7641 HANSON WAYNE H 761-3221 1440 PRYOR EUGENE E 761-6640 1441 CALVERT DONALD E • 663-1074 1447 STRETCH DELIGHT MRS • N08-6179 1448 NO RETURN 1501 DYCKMAN RICHD 1506 BROADWAY TERRACE APARTMENTS A1 ROBINSON V A2 HAYLOW J		
1312 SIBERT DONALD E • N03-8381 1314 TRIGGS THDS J 662-5662 1317 CLEM JDSEPHINE MRS • N02-1853 1324 MAIR PETER K 761-6323 1327 VACANT 1328 VACANT 1400 CARTER ROBT G • 761-8619 1404 ROBERTS KENNETH R 761-8530 1407 JONES CHARLES E • 662-4148 1410 SMOCK NUEL E • N03-1981 1411 NO RETURN 1417 ROBERTS WINIFRED B MRS 1418 NO RETURN 1419 LOWERY WM E 761-6596 1422 SCOTT CHARLES E • N02-5716 1423 KAPP LOUIS H • N03-5562 1424 SHACKETT FRANK 761-9254 1426 HANSON WAYNE E 662-1663 1427 HORTON MICHL L 769-0880 1435 WALWORTH FRANK C • N08-7641 HANSON WAYNE H 761-3221 1440 PRYOR EUGENE E 761-6640 1441 CALVERT DONALD E • 663-1074 1447 STRETCH DELIGHT MRS • N08-6179 1448 NO RETURN 1501 DYCKMAN RICHD 1506 BROADWAY TERRACE APARTMENTS A1 ROBINSON V A2 HAYLOW J		
1314 TRIGGS THOS J 662-5662 1317 CLEM JOSEPHINE MRS • NO2-1853 1324 MAIR PETER K 761-6323 1327 VACANT 1328 VACANT 1400 CARTER ROBT G • 761-8619 1404 ROBERTS KENNETH R 761-8530 1407 JONES CHARLES E • 662-4148 1410 SMOCK NUEL E • NO3-1981 1411 NO RETURN 1417 ROBERTS WINIFRED B MRS 1418 NO RETURN 1419 LOWERY WM E 761-6596 1422 SCOTT CHARLES E • NO2-5716 1423 KAPP LOUIS H • NO3-5562 1424 SHACKETT FRANK 761-9254 1426 HANSON WAYNE E 662-1663 1427 HORTON MICHL L 769-0880 1435 WALWORTH FRANK C • NO8-7641 HANSON WAYNE H 761-3221 1440 PRYOR EUGENE E 761-6640 1441 CALVERT DONALD E • 663-1074 1447 STRETCH DELIGHT MRS • NO8-6179 1448 NO RETURN 1501 DYCKMAN RICHD 1506 BROADWAY TERRACE APARTMENTS A1 ROBINSON V A2 HAYLOW J		
1314 TRIGGS THOS J 662-5662 1317 CLEM JOSEPHINE MRS • NO2-1853 1324 MAIR PETER K 761-6323 1327 VACANT 1328 VACANT 1400 CARTER ROBT G • 761-8619 1404 ROBERTS KENNETH R 761-8530 1407 JONES CHARLES E • 662-4148 1410 SMOCK NUEL E • NO3-1981 1411 NO RETURN 1417 ROBERTS WINIFRED B MRS 1418 NO RETURN 1419 LOWERY WM E 761-6596 1422 SCOTT CHARLES E • NO2-5716 1423 KAPP LOUIS H • NO3-5562 1424 SHACKETT FRANK 761-9254 1426 HANSON WAYNE E 662-1663 1427 HORTON MICHL L 769-0880 1435 WALWORTH FRANK C • NO8-7641 HANSON WAYNE H 761-3221 1440 PRYOR EUGENE E 761-6640 1441 CALVERT DONALD E • 663-1074 1447 STRETCH DELIGHT MRS • NO8-6179 1448 NO RETURN 1501 DYCKMAN RICHD 1506 BROADWAY TERRACE APARTMENTS A1 ROBINSON V A2 HAYLOW J		1312 SIBERT DONALD E • NO3-8381
1317 CLEM JOSEPHINE MRS • NO2-1853 1324 MAIR PETER K 761-6323 1327 VACANT 1328 VACANT 1400 CARTER ROBT G • 761-8619 1404 ROBERTS KENNETH R 761-8530 1407 JONES CHARLES E • 662-4148 1410 SMOCK NUEL E • NO3-1981 1411 NO RETURN 1417 ROBERTS WINIFRED B MRS 1418 NO RETURN 1419 LOWERY WM E 761-6596 1422 SCOTT CHARLES E • NO2-5716 1423 KAPP LOUIS H • NO3-5562 1424 SHACKETT FRANK 761-9254 1426 HANSON WAYNE E 662-1663 1427 HORTON MICHL L 769-0880 1435 WALWORTH FRANK C • NO8-7641 HANSON WAYNE H 761-3221 1440 PRYOR EUGENE E 761-6640 1441 CALVERT DONALD E • 663-1074 1447 STRETCH DELIGHT MRS • NO8-6179 1448 NO RETURN 1501 DYCKMAN RICHD 1506 BROADWAY TERRACE APARTMENTS A1 ROBINSON V A2 HAYLOW J		
1324 MAIR PETER K 761-6323 1327 VACANT 1328 VACANT 1400 CARTER ROBT G • 761-8619 1404 ROBERTS KENNETH R 761-8530 1407 JONES CHARLES E • 662-4148 1410 SMOCK NUEL E • NO3-1981 1411 NO RETURN 1417 ROBERTS WINIFRED B MRS 1418 NO RETURN 1419 LOWERY WM E 761-6596 1422 SCOTT CHARLES E • NO2-5716 1423 KAPP LOUIS H • NO3-5562 1424 SHACKETT FRANK 761-9254 1426 HANSON WAYNE E 662-1663 1427 HORTON MICHL L 769-0880 1435 WALWORTH FRANK C • NO8-7641 HANSON WAYNE H 761-3221 1440 PRYOR EUGENE E 761-6640 1441 CALVERT DONALD E • 663-1074 1447 STRETCH DELIGHT MRS • NO8-6179 1448 NO RETURN 1501 DYCKMAN RICHD 1506 BROADWAY TERRACE APARTMENTS A1 ROBINSON V A2 HAYLOW J		
1327 VACANT 1328 VACANT 1400 CARTER ROBT G • 761-8619 1404 ROBERTS KENNETH R 761-8530 1407 JONES CHARLES E • 662-4148 1410 SMOCK NUEL E • NO3-1981 1411 NO RETURN 1417 ROBERTS WINIFRED B MRS 1418 NO RETURN 1419 LOWERY WM E 761-6596 1422 SCOTT CHARLES E • NO2-5716 1423 KAPP LOUIS H • NO3-5562 1424 SHACKETT FRANK 761-9254 1426 HANSON WAYNE E 662-1663 1427 HORTON MICHL L 769-0880 1435 WALWORTH FRANK C • NO8-7641 HANSON WAYNE H 761-3221 1440 PRYOR EUGENE E 761-6640 1441 CALVERT DONALD E • 663-1074 1447 STRETCH DELIGHT MRS • NO8-6179 1448 NO RETURN 1501 DYCKMAN RICHD 1506 BROADWAY TERRACE APARTMENTS A1 ROBINSON V A2 HAYLOW J		
1328 VACANT 1400 CARTER ROBT G • 761-8619 1404 ROBERTS KENNETH R 761-8530 1407 JONES CHARLES E • 662-4148 1410 SMOCK NUEL E • N03-1981 1411 NO RETURN 1417 ROBERTS WINIFRED B MRS 1418 NO RETURN 1419 LOWERY WM E 761-6596 1422 SCOTT CHARLES E • N02-5716 1423 KAPP LOUIS H • N03-5562 1424 SHACKETT FRANK 761-9254 1426 HANSON WAYNE E 662-1663 1427 HORTON MICHL L 769-0880 1435 WALWORTH FRANK C • N08-7641 HANSON WAYNE H 761-3221 1440 PRYOR EUGENE E 761-6640 1441 CALVERT DONALD E • 663-1074 1447 STRETCH DELIGHT MRS • N08-6179 1448 NO RETURN 1501 DYCKMAN RICHD 1506 BROADWAY TERRACE APARTMENTS A1 ROBINSON V A2 HAYLOW J	1	
1400 CARTER ROBT G • 761-8619 1404 ROBERTS KENNETH R 761-8530 1407 JONES CHARLES E • 662-4148 1410 SMOCK NUEL E • NO3-1981 1411 NO RETURN 1417 ROBERTS WINIFRED B MRS 1418 NO RETURN 1419 LOWERY WM E 761-6596 1422 SCOTT CHARLES E • NO2-5716 1423 KAPP LOUIS H • NO3-5562 1424 SHACKETT FRANK 761-9254 1426 HANSON WAYNE E 662-1663 1427 HORTON MICHL L 769-0880 1435 WALWORTH FRANK C • NO8-7641 HANSON WAYNE H 761-3221 1440 PRYOR EUGENE E 761-6640 1441 CALVERT DONALD E • 663-1074 1447 STRETCH DELIGHT MRS • NO8-6179 1448 NO RETURN 1501 DYCKMAN RICHD 1506 BROADWAY TERRACE APARTMENTS A1 ROBINSON V A2 HAYLOW J		
1404 ROBERTS KENNETH R 761-8530 1407 JONES CHARLES E © 662-4148 1410 SMOCK NUEL E © N03-1981 1411 NO RETURN 1417 ROBERTS WINIFRED B MRS 1418 NO RETURN 1419 LOWERY WM E 761-6596 1422 SCOTT CHARLES E © N02-5716 1423 KAPP LOUIS H © N03-5562 1424 SHACKETT FRANK 761-9254 1426 HANSON WAYNE E 662-1663 1427 HORTON MICHL L 769-0880 1435 WALWORTH FRANK C © N08-7641 HANSON WAYNE H 761-3221 1440 PRYOR EUGENE E 761-6640 1441 CALVERT DONALD E © 663-1074 1447 STRETCH DELIGHT MRS © N08-6179 1448 NO RETURN 1501 DYCKMAN RICHD 1506 BROADWAY TERRACE APARTMENTS A1 ROBINSON V A2 HAYLOW J		
1407 JONES CHARLES E • 662-4148 1410 SMOCK NUEL E • N03-1981 1411 NO RETURN 1417 ROBERTS WINIFRED B MRS 1418 NO RETURN 1419 LOWERY WM E 761-6596 1422 SCOTT CHARLES E • N02-5716 1423 KAPP LOUIS H • N03-5562 1424 SHACKETT FRANK 761-9254 1426 HANSON WAYNE E 662-1663 1427 HORTON MICHL L 769-0880 1435 WALWORTH FRANK C • N08-7641 HANSON WAYNE H 761-3221 1440 PRYOR EUGENE E 761-6640 1441 CALVERT DONALD E • 663-1074 1447 STRETCH DELIGHT MRS • N08-6179 1448 NO RETURN 1501 DYCKMAN RICHD 1506 BROADWAY TERRACE APARTMENTS A1 ROBINSON V A2 HAYLOW J		
1410 SMOCK NUEL E • NO3-1981 1411 NO RETURN 1417 ROBERTS WINIFRED B MRS 1418 NO RETURN 1419 LOWERY WM E 761-6596 1422 SCOTT CHARLES E • NO2-5716 1423 KAPP LOUIS H • NO3-5562 1424 SHACKETT FRANK 761-9254 1426 HANSON WAYNE E 662-1663 1427 HORTON MICHL L 769-0880 1435 WALWORTH FRANK C • NO8-7641 HANSON WAYNE H 761-3221 1440 PRYOR EUGENE E 761-6640 1441 CALVERT DONALD E • 663-1074 1447 STRETCH DELIGHT MRS • NO8-6179 1448 NO RETURN 1501 DYCKMAN RICHD 1506 BROADWAY TERRACE APARTMENTS A1 ROBINSON V A2 HAYLOW J		
1411 NO RETURN 1417 ROBERTS WINIFRED B MRS 1418 NO RETURN 1419 LOWERY WM E 761-6596 1422 SCOTT CHARLES E • NO2-5716 1423 KAPP LOUIS H • NO3-5562 1424 SHACKETT FRANK 761-9254 1426 HANSON WAYNE E 662-1663 1427 HORTON MICHL L 769-0880 1435 WALWORTH FRANK C • NO8-7641 HANSON WAYNE H 761-3221 1440 PRYOR EUGENE E 761-6640 1441 CALVERT DONALD E • 663-1074 1447 STRETCH DELIGHT MRS • NO8-6179 1448 NO RETURN 1501 DYCKMAN RICHD 1506 BROADWAY TERRACE APARTMENTS A1 ROBINSON V A2 HAYLOW J		
1411 NO RETURN 1417 ROBERTS WINIFRED B MRS 1418 NO RETURN 1419 LOWERY WM E 761-6596 1422 SCOTT CHARLES E • NO2-5716 1423 KAPP LOUIS H • NO3-5562 1424 SHACKETT FRANK 761-9254 1426 HANSON WAYNE E 662-1663 1427 HORTON MICHL L 769-0880 1435 WALWORTH FRANK C • NO8-7641 HANSON WAYNE H 761-3221 1440 PRYOR EUGENE E 761-6640 1441 CALVERT DONALD E • 663-1074 1447 STRETCH DELIGHT MRS • NO8-6179 1448 NO RETURN 1501 DYCKMAN RICHD 1506 BROADWAY TERRACE APARTMENTS A1 ROBINSON V A2 HAYLOW J		1410 SMOCK NUEL E . NO3-1981
1417 ROBERTS WINIFRED B MRS 1418 NO RETURN 1419 LOWERY WM E 761-6596 1422 SCOTT CHARLES E • NO2-5716 1423 KAPP LOUIS H • NO3-5562 1424 SHACKETT FRANK 761-9254 1426 HANSON WAYNE E 662-1663 1427 HORTON MICHL L 769-0880 1435 WALWORTH FRANK C • NO8-7641 HANSON WAYNE H 761-3221 1440 PRYOR EUGENE E 761-6640 1441 CALVERT DONALD E • 663-1074 1447 STRETCH DELIGHT MRS • NO8-6179 1448 NO RETURN 1501 DYCKMAN RICHD 1506 BROADWAY TERRACE APARTMENTS A1 ROBINSON V A2 HAYLOW J		
1418 NO RETURN 1419 LOWERY WM E 761-6596 1422 SCOTT CHARLES E • ND2-5716 1423 KAPP LOUIS H • NO3-5562 1424 SHACKETT FRANK 761-9254 1426 HANSON WAYNE E 662-1663 1427 HORTON MICHL L 769-0880 1435 WALWORTH FRANK C • NO8-7641 HANSON WAYNE H 761-3221 1440 PRYOR EUGENE E 761-6640 1441 CALVERT DONALD E • 663-1074 1447 STRETCH DELIGHT MRS • NO8-6179 1448 NO RETURN 1501 DYCKMAN RICHD 1506 BROADWAY TERRACE APARTMENTS A1 ROBINSON V A2 HAYLOW J	1	
1419 LOWERY WM E 761-6596 1422 SCOTT CHARLES E • ND2-5716 1423 KAPP LOUIS H • NO3-5562 1424 SHACKETT FRANK 761-9254 1426 HANSON WAYNE E 662-1663 1427 HORTON MICHL L 769-0880 1435 WALWORTH FRANK C • NO8-7641 HANSON WAYNE H 761-3221 1440 PRYOR EUGENE E 761-6640 1441 CALVERT DONALD E • 663-1074 1447 STRETCH DELIGHT MRS • NO8-6179 1448 NO RETURN 1501 DYCKMAN RICHD 1506 BROADWAY TERRACE APARTMENTS A1 ROBINSON V A2 HAYLOW J		
1422 SCOTT CHARLES E • NO2-5716 1423 KAPP LOUIS H • NO3-5562 1424 SHACKETT FRANK 761-9254 1426 HANSON WAYNE E 662-1663 1427 HORTON MICHL L 769-0880 1435 WALWORTH FRANK C • NO8-7641 HANSON WAYNE H 761-3221 1440 PRYOR EUGENE E 761-6640 1441 CALVERT DONALD E • 663-1074 1447 STRETCH DELIGHT MRS • NO8-6179 1448 NO RETURN 1501 DYCKMAN RICHD 1506 BROADWAY TERRACE APARTMENTS A1 ROBINSON V A2 HAYLOW J		
1423 KAPP LOUIS H • N03-5562 1424 SHACKETT FRANK 761-9254 1426 HANSON WAYNE E 662-1663 1427 HORTON MICHL L 769-0880 1435 WALWORTH FRANK C • N08-7641 HANSON WAYNE H 761-3221 1440 PRYOR EUGENE E 761-6640 1441 CALVERT DONALD E • 663-1074 1447 STRETCH DELIGHT MRS • N08-6179 1448 NO RETURN 1501 DYCKMAN RICHD 1506 BROADWAY TERRACE APARTMENTS A1 ROBINSON V A2 HAYLOW J		
1424 SHACKETT FRANK 761-9254 1426 HANSON WAYNE E 662-1663 1427 HORTON MICHL L 769-0880 1435 WALWORTH FRANK C • N08-7641 HANSON WAYNE H 761-3221 1440 PRYOR EUGENE E 761-6640 1441 CALVERT DONALD E • 663-1074 1447 STRETCH DELIGHT MRS • N08-6179 1448 NO RETURN 1501 DYCKMAN RICHD 1506 BROADWAY TERRACE APARTMENTS A1 ROBINSON V A2 HAYLOW J		
1426 HANSON WAYNE E 662-1663 1427 HORTON MICHL L 769-0880 1435 WALWORTH FRANK C • N08-7641 HANSON WAYNE H 761-3221 1440 PRYOR EUGENE E 761-6640 1441 CALVERT DONALD E • 663-1074 1447 STRETCH DELIGHT MRS • N08-6179 1448 NO RETURN 1501 DYCKMAN RICHD 1506 BROADWAY TERRACE APARTMENTS A1 ROBINSON V A2 HAYLOW J		
1427 HORTON MICHL L 769-0880 1435 WALWORTH FRANK C • NO8-7641 HANSON WAYNE H 761-3221 1440 PRYOR EUGENE E 761-6640 1441 CALVERT DONALD E • 663-1074 1447 STRETCH DELIGHT MRS • NO8-6179 1448 NO RETURN 1501 DYCKMAN RICHD 1506 BROADWAY TERRACE APARTMENTS A1 ROBINSON V A2 HAYLOW J		
1427 HORTON MICHL L 769-0880 1435 WALWORTH FRANK C • NO8-7641 HANSON WAYNE H 761-3221 1440 PRYOR EUGENE E 761-6640 1441 CALVERT DONALD E • 663-1074 1447 STRETCH DELIGHT MRS • NO8-6179 1448 NO RETURN 1501 DYCKMAN RICHD 1506 BROADWAY TERRACE APARTMENTS A1 ROBINSON V A2 HAYLOW J		1426 HANSON WAYNE E 662-1663
1435 WALWORTH FRANK C • NO8-7641 HANSON WAYNE H 761-3221 1440 PRYOR EUGENE E 761-6640 1441 CALVERT DONALD E • 663-1074 1447 STRETCH DELIGHT MRS • NO8-6179 1448 NO RETURN 1501 DYCKMAN RICHD 1506 BROADWAY TERRACE APARTMENTS A1 ROBINSON V A2 HAYLOW J		1427 100701 11100
HANSON WAYNE H 761-3221 1440 PRYOR EUGENE E 761-6640 1441 CALVERT DONALD E • 663-1074 1447 STRETCH DELIGHT MRS • N08-6179 1448 NO RETURN 1501 DYCKMAN RICHD 1506 BROADWAY TERRACE APARTMENTS A1 ROBINSON V A2 HAYLOW J		1427 HURTUN MICHL L 769-0880
1440 PRYOR EUGENE E 761-6640 1441 CALVERT DONALD E • 663-1074 1447 STRETCH DELIGHT MRS • N08-6179 1448 NO RETURN 1501 DYCKMAN RICHD 1506 BROADWAY TERRACE APARTMENTS A1 ROBINSON V A2 HAYLOW J		
1441 CALVERT DONALD E • 663-1074 1447 STRETCH DELIGHT MRS • N08-6179 1448 NO RETURN 1501 DYCKMAN RICHD 1506 BROADWAY TERRACE APARTMENTS A1 ROBINSON V A2 HAYLOW J		HANSON WAYNE H 761-3221
1441 CALVERT DONALD E • 663-1074 1447 STRETCH DELIGHT MRS • N08-6179 1448 NO RETURN 1501 DYCKMAN RICHD 1506 BROADWAY TERRACE APARTMENTS A1 ROBINSON V A2 HAYLOW J	1	1440 PRYOR EUGENE E 761-6640
1447 STRETCH DELIGHT MRS © NO8-6179 1448 NO RETURN 1501 DYCKMAN RICHD 1506 BROADWAY TERRACE APARTMENTS A1 ROBINSON V A2 HAYLOW J		1441 CALVERT DONALD E @ 663-1074
NO8-6179 1448 NO RETURN 1501 DYCKMAN RICHD 1506 BROADWAY TERRACE APARTMENTS A1 ROBINSON V A2 HAYLOW J	1	1447 STRETCH DELIGHT MDS
1448 NO RETURN 1501 DYCKMAN RICHD 1506 BROADWAY TERRACE APARTMENTS A1 ROBINSON V A2 HAYLOW J	1	
1501 DYCKMAN RICHD 1506 BROADWAY TERRACE APARTMENTS A1 ROBINSON V A2 HAYLOW J		
1506 BROADWAY TERRACE APARTMENTS A1 ROBINSON V A2 HAYLOW J	1	
A1 ROBINSON V A2 HAYLOW J		
A1 ROBINSON V A2 HAYLOW J		1500 BRUADWAY TERRACE APARTMENTS
		A1 ROBINSON V
A3 NORWEATHER THOS		A2 HAYLOW J
		A3 NORWEATHER THOS
	Ľ	

Target StreetCross Street ✓

-

<u>Source</u> Polk's City Directory

BRO	ADWAY ST-CONTD ADWAY TERRACE APTS -CONTD
	A4 BYNUM SYLVIA B
	B1 GRIFFIN L
	B2 GLOVER ETHELEEN
-	B3 MARKHAM SAML
	B4 NO RETURN
	B5 MULLER MEL
	86 NASSAU THOS S 769-2712
	B7 VACANT
	B8 LAMERSON MANDY
	C1 MC FADDEN IMA
	C2 LARK ANN
	C3 VACANT
	C4 NO RETURN
	C5 KELL HOWARD
	C6 MC FADDEN JOE
	C7 WORDEN I
	C 0 00771 MARSHALL V 665-9494
150	9 STRATOS WM TRUCKING .
130	NO 2-1728
161	7 SCHNEIDER CARL W @ 663-7060
151	O TAYLOR ROY O . NO8-8683
152	5 PACK ROGER A . NO3-3782
152	9 TAKAHASHI KATH H MRS 662-8657
153	3 LEWIS MICHL D 0 761-1196
154	O FAYE GERALD E • 662-1282
	1 JONES ROBT D . 665-9417
154	8 KARPP FRANK C . NO2-2287
154	9 SCHAUER ALF F . ND8-6534
	3 ECKSTEIN HENRY C • NO8-8038
	CEDAR BEND DR BEGINS
	CITY PARK BEGINS
160	I REHBERG CARL E . ND8-8268
161	1 WATERMAN IDA M MRS . ND2-3452
	LEAIRD DR ENDS
	2 NEVINS CARLTON R . 662-4602
162	8 CASH TRAVIS R . NO8-6250
162	28% TRAUGOTT MICHL W 665-3197
163	6 TANABE THOS T . NO2-7478
163	B8 GARTNER JOSEPH W 665-0288
	O DUNHAM ARTH L
	3 POMMERENING WM K . NO8-8895
	7 SLACK ELIZ 665-3590
169	53 MAYER ELMER E
164	50 JACKSON HARRISON 663-0796
100	O'NEAL BERNADENE MRS 761-7647
	TAYLOR JACQUELINE MRS
	66 NO RETURN 67 PETTIFORD IDA M 662-8603
10	73 GAUSE LAWRENCE JR NO5-8375
16	TO GAUSE LAWRENCE JR NUS-0315
16	74 MANWARING BARWISE W
	NO2-0516
	75 KUBLY LOYD C . 662-7588
16	77 SUNDERMAN NORMAN A
	POWERS C DONALD 662-5286
16	79 SAINT ARDAN'S ESPICOPAL
	MISSION 663-5503
	EPISCOPAL CHAPEL OF THE NORTH
	SIDE
	99 NO RETURN
17	00 CHILDREN'S READJUSTMENT
	CENTER NO3-5011
17	03 PASSOW AMY A MRS . ND2-2487
	FLAKNE HELMER 0 663-2839
	05 WILLIAMS VERNARD
17	07 TANGRI SHANTI S 663-9530

Target Street ✓ Cross Street

Source Polk's City Directory

### BROADWAY ST 1964

E AYMOUTH A NOTHIN 1100 Armen Clns (br) clo NO5-5610 1102 Crandell Drug Store NO3-4909 1110 Friedman Israel © NO2-0317 1115 Northside Bapt Church 1116 Gadlin Howard 663-3070 1120 Broadway Norge self serv lndry 668-9293 1123 Anderson Dwight H Rev NO2-6351 1127 Russ Clayton S © 662-2918 Pace Jerry L 662-9618 1133 Fuchsman Herbert 663-4500 Sommers John W NO5-6380 1139 Taylor Patk 1140 Kroger Co (br) 1145 Buxton Frank C 665-4876 1149 Reynolds Norman O 1156 Natl Bank & Trust Co (Northgate br) NO3-3333 1206 Harper Wm © NO3-5827 1210 Carrington Clarence W Rev NOS-8046 1211 Hopper Chauncey M 
<sup>©</sup> NO3-4458 1216 Patterson Etta K Mrs 
<sup>©</sup> nursing home NO2-0170 1222 Noffsinger Mark 663-9275 1229 Bauer Louis C 

NO2-1169 1230 Gauthier David H @ 663-1020 Jones dr begins 1300 Sibert Harold A 

NO2-1573 1305 Winney Bertha M Mrs 

NO8-6439 1308 Miller Phyllis Mrs 
NO2-0740 **Broadway Boarding Kennels** NO2-0740 1309 Dorow Euthinia J Mrs © NO8-6500 1312 Sibert Donald © NO3-8381 1314 Smyth John L 662-4747 1317 Clem Marion J Mrs © NO2-1853 1324 Melgalirs John J 665-4217 1327 Reiss Felix A @ NO2-0613 1328 Tedder Paul A NO2-7169 Becker Russell P 665-5285 1400 Carter Robt G @ 663-9487 1404 Murphy Jas N 1407 Jones Margt © 662-0487 1410 Smock Nuel E 
 NO3-1981 1411 Brooks Anne Mrs NO2-4359 1417 Lowery Blanche M Mrs © NO2-0895 1418 Vacant 1419 Ogden Hugh S NO5-9297 1422 Stipe Robt L 665-8416

 
 Target Street
 Cross Street
 ✓

-

### <u>Source</u> Polk's City Directory

BROADWAY-Contd
DIGO V
1423 Kapp Louis H © NO3-5562
1424 Breyfogle Eva 663-9190
1426 Rottiers Donald V
Mathews Dwight 665-6548
1427 Smalley David A
1435 Walworth Frank C © NO8-7641
1440 McEwen Ernest jr 663-3524
1440 McEwen Efficiency of 663-1074
1441 Calvert Donald © 003 1011
1447 Stretch Delight Mrs © NO8-6179
1448 Taraway Carl G
1501 Brown Robt
1506 Broadway Terrace Apartments
Apartments:
A1 Semanske Diane
A2 Dahl Alton J 662-2280
A2 Dahl Alton J 602-2200
A3 Walker Chas F 663-0496
A4 Allen Herbert E 668-8172
B1 Minisee Shirley J 665-3459
B2 Coleman Curtis NO5-3339
B3 Schmidt Mary K
B4 Farran Chas F 663-8319
B5 Vacant
B6 Williams Chas H 665-6361
B7 Sawchuk Fred J 665-9617
B8 Santis Martin R 663-4990
C1 Pendery Jas M jr 665-7234
C2 Mason Wendell O
C3 Eastwood Chas S 665-0494
C3 Eastwood Chas 5 000-0401
C4 Strain G Craig 663-3982
C5 Jacobs Donald 662-0751
C6 Boning Clifford M 663-7249
C7 Neeley Rod NO2-1575
C8 Miller Abr H 665-3360
Street continued
1509 Stratos Wm © trucking NO2-1728
1509 Stratos will of fucining and NO3-2120
1517 Schneider Carl W & carp new 1
1520 Taylor Roy O © NO8-8683
1525 Pack Roger A © NO3-3782
1529 Rice Louise G Mrs © NO8-8491
1533 Bice E Stevens © NO2-1376
1540 D 11 Hat C @ 662-8203
1540 Davis Hilph C @ 002-0203
1540 Davis Hugh C © 662-8203
1541 Jones Bobt D ©
1541 Jones Robt D ©
1541 Jones Robt D © 1548 Karpp Frank C © NO2-2287 1549 Schauer Alf F © NO8-6534
1541 Jones Robt D © 1548 Karpp Frank C © NO2-2287 1549 Schauer Alf F © NO8-6534 1553 Eckstein Henry C © NO8-8038
1541 Jones Robt D © 1548 Karpp Frank C © NO2-2287 1549 Schauer Alf F © NO8-6534 1553 Eckstein Henry C © NO8-8038 Cedar Bend dr begins
1541 Jones Robt D © 1548 Karpp Frank C © NO2-2287 1549 Schauer Alf F © NO8-6534 1553 Eckstein Henry C © NO8-8038 Cedar Bend dr begins City Park begins
1541 Jones Robt D © 1548 Karpp Frank C © NO2-2287 1549 Schauer Alf F © NO8-6534 1553 Eckstein Henry C © NO8-8038 Cedar Bend dr begins City Park begins 1601 Bebberg Carl E © NO8-8268
1541 Jones Robt D © 1548 Karpp Frank C © NO2-2287 1549 Schauer Alf F © NO8-6534 1553 Eckstein Henry C © NO8-8038 Cedar Bend dr begins City Park begins 1601 Bebberg Carl E © NO8-8268
<ul> <li>1541 Jones Robt D ©</li> <li>1548 Karpp Frank C © NO2-2287</li> <li>1549 Schauer Alf F © NO8-6534</li> <li>1553 Eckstein Henry C © NO8-8038</li> <li>Cedar Bend dr begins</li> <li>City Park begins</li> <li>1601 Rehberg Carl E © NO8-8268</li> <li>1611 Waterman Ida M Mrs © NO2-3452</li> </ul>
1541 Jones Robt D © 1548 Karpp Frank C © NO2-2287 1549 Schauer Alf F © NO8-6534 1553 Eckstein Henry C © NO8-8038 Cedar Bend dr begins City Park begins 1601 Rehberg Carl E © NO8-8268 1611 Waterman Ida M Mrs © NO2-3452 Legird dr ends
<ul> <li>1541 Jones Robt D ©</li> <li>1548 Karpp Frank C © NO2-2287</li> <li>1549 Schauer Alf F © NO8-6534</li> <li>1553 Eckstein Henry C © NO8-8038</li> <li>Cedar Bend dr begins</li> <li>City Park begins</li> <li>1601 Rehberg Carl E © NO8-8268</li> <li>1611 Waterman Ida M Mrs © NO2-3452</li> <li>Leaird dr ends</li> <li>1612 Nevins Radio &amp; Telev Serv</li> </ul>
1541 Jones Robt D © 1548 Karpp Frank C © NO2-2287 1549 Schauer Alf F © NO8-6534 1553 Eckstein Henry C © NO8-8038 Cedar Bend dr begins City Park begins 1601 Rehberg Carl E © NO8-8268 1611 Waterman Ida M Mrs © NO2-3452 Leaird dr ends 1612 Nevins Radio & Telev Serv NO2-1247
<ul> <li>1541 Jones Robt D ©</li> <li>1548 Karpp Frank C © NO2-2287</li> <li>1549 Schauer Alf F © NO8-6534</li> <li>1553 Eckstein Henry C © NO8-8038</li> <li>Cedar Bend dr begins</li> <li>City Park begins</li> <li>1601 Rehberg Carl E © NO8-8268</li> <li>1611 Waterman Ida M Mrs © NO2-3452</li> <li>Leaird dr ends</li> <li>1612 Nevins Radio &amp; Telev Serv NO2-1247</li> <li>Nowing Carlton B © NO2-4603</li> </ul>
<ul> <li>1541 Jones Robt D ©</li> <li>1548 Karpp Frank C © NO2-2287</li> <li>1549 Schauer Alf F © NO8-6534</li> <li>1553 Eckstein Henry C © NO8-8038</li> <li>Cedar Bend dr begins</li> <li>City Park begins</li> <li>1601 Rehberg Carl E © NO8-8268</li> <li>1611 Waterman Ida M Mrs © NO2-3452</li> <li>Leaird dr ends</li> <li>1612 Nevins Radio &amp; Telev Serv NO2-1247</li> <li>Nowing Carlton B © NO2-4603</li> </ul>
<ul> <li>1541 Jones Robt D ©</li> <li>1548 Karpp Frank C © NO2-2287</li> <li>1549 Schauer Alf F © NO8-6534</li> <li>1553 Eckstein Henry C © NO8-8038</li> <li>Cedar Bend dr begins</li> <li>City Park begins</li> <li>1601 Rehberg Carl E © NO8-8268</li> <li>1611 Waterman Ida M Mrs © NO2-3452</li> <li>Leaird dr ends</li> <li>1612 Nevins Radio &amp; Telev Serv NO2-1247</li> <li>Nevins Carlton R © NO2-4603</li> <li>1628 Cash Travis R © NO8-6250</li> <li>1628 Lyany Bichd 665-8297</li> </ul>
1541 Jones Robt D $\textcircled{O}$ 1548 Karpp Frank C $\textcircled{O}$ NO2-2287 1549 Schauer Alf F $\textcircled{O}$ NO8-6534 1553 Eckstein Henry C $\textcircled{O}$ NO8-8038 Cedar Bend dr begins 1601 Rehberg Carl E $\textcircled{O}$ NO8-8268 1611 Waterman Ida M Mrs $\textcircled{O}$ NO2-3452 Leaird dr ends 1612 Nevins Radio & Telev Serv NO2-1247 Nevins Carlton R $\textcircled{O}$ NO2-4603 1628 Cash Travis R $\textcircled{O}$ NO8-6250 1628 <sup>1</sup> Ivany Richd 665-8297 1636 Tanabe Thos T $\textcircled{O}$ NO2-7478
1541 Jones Robt D $\textcircled{O}$ 1548 Karpp Frank C $\textcircled{O}$ NO2-2287 1549 Schauer Alf F $\textcircled{O}$ NO8-6534 1553 Eckstein Henry C $\textcircled{O}$ NO8-8038 Cedar Bend dr begins 1601 Rehberg Carl E $\textcircled{O}$ NO8-8268 1611 Waterman Ida M Mrs $\textcircled{O}$ NO2-3452 Leaird dr ends 1612 Nevins Radio & Telev Serv NO2-1247 Nevins Carlton R $\textcircled{O}$ NO2-4603 1628 Cash Travis R $\textcircled{O}$ NO8-6250 1628 <sup>1</sup> Ivany Richd 665-8297 1636 Tanabe Thos T $\textcircled{O}$ NO2-7478
1541 Jones Robt D $\textcircled{O}$ 1548 Karpp Frank C $\textcircled{O}$ NO2-2287 1549 Schauer Alf F $\textcircled{O}$ NO8-6534 1553 Eckstein Henry C $\textcircled{O}$ NO8-8038 <b>Cedar Bend dr begins</b> 1601 Rehberg Carl E $\textcircled{O}$ NO8-8268 1611 Waterman Ida M Mrs $\textcircled{O}$ NO2-3452 <b>Leaird dr ends</b> 1612 Nevins Radio & Telev Serv NO2-1247 Nevins Carlton R $\textcircled{O}$ NO2-4603 1628 Cash Travis R $\textcircled{O}$ NO8-6250 1628 <sup>1</sup> Ivany Richd 665-8297 1636 Tanabe Thos T $\textcircled{O}$ NO2-7478 1638 Pratt Wm S 665-3574 1640 Dunham Arth $\textcircled{O}$
1541 Jones Robt D $\textcircled{O}$ 1548 Karpp Frank C $\textcircled{O}$ NO2-2287 1549 Schauer Alf F $\textcircled{O}$ NO8-6534 1553 Eckstein Henry C $\textcircled{O}$ NO8-8038 <b>Cedar Bend dr begins</b> 1601 Rehberg Carl E $\textcircled{O}$ NO8-8268 1611 Waterman Ida M Mrs $\textcircled{O}$ NO2-3452 <b>Leaird dr ends</b> 1612 Nevins Radio & Telev Serv NO2-1247 Nevins Carlton R $\textcircled{O}$ NO2-4603 1628 Cash Travis R $\textcircled{O}$ NO8-6250 1628 <sup>1</sup> Ivany Richd 665-8297 1636 Tanabe Thos T $\textcircled{O}$ NO2-7478 1638 Pratt Wm S 665-3574 1640 Dunham Arth $\textcircled{O}$
1541 Jones Robt D $\textcircled{O}$ 1548 Karpp Frank C $\textcircled{O}$ NO2-2287 1549 Schauer Alf F $\textcircled{O}$ NO8-6534 1553 Eckstein Henry C $\textcircled{O}$ NO8-8038 Cedar Bend dr begins City Park begins 1601 Rehberg Carl E $\textcircled{O}$ NO8-8268 1611 Waterman Ida M Mrs $\textcircled{O}$ NO2-3452 Leaird dr ends 1612 Nevins Radio & Telev Serv NO2-1247 Nevins Carlton R $\textcircled{O}$ NO2-4603 1628 Cash Travis R $\textcircled{O}$ NO8-6250 1628 <sup>1</sup> Ivany Richd 665-8297 1636 Tanabe Thos T $\textcircled{O}$ NO2-7478 1638 Pratt Wm S 665-3574 1640 Dunham Arth $\textcircled{O}$ 1624-8895
1541 Jones Robt D $\textcircled{O}$ 1548 Karpp Frank C $\textcircled{O}$ NO2-2287 1549 Schauer Alf F $\textcircled{O}$ NO8-6534 1553 Eckstein Henry C $\textcircled{O}$ NO8-8038 Cedar Bend dr begins City Park begins 1601 Rehberg Carl E $\textcircled{O}$ NO8-8268 1611 Waterman Ida M Mrs $\textcircled{O}$ NO2-3452 Leaird dr ends 1612 Nevins Radio & Telev Serv NO2-1247 Nevins Carlton R $\textcircled{O}$ NO2-4603 1628 Cash Travis R $\textcircled{O}$ NO8-6250 1628 <sup>1</sup> / <sub>2</sub> Ivany Richd 665-8297 1636 Tanabe Thos T $\textcircled{O}$ NO2-7478 1638 Pratt Wm S 665-3574 1640 Dunham Arth $\textcircled{O}$ 1643 Pommerening Wm K $\textcircled{O}$ NO8-8895 1647 Slack E Eliz $\textcircled{O}$ NO8-9844
1541 Jones Robt D $\textcircled{o}$ 1548 Karpp Frank C $\textcircled{o}$ NO2-2287 1549 Schauer Alf F $\textcircled{o}$ NO8-6534 1553 Eckstein Henry C $\textcircled{o}$ NO8-8038 Cedar Bend dr begins City Park begins 1601 Rehberg Carl E $\textcircled{o}$ NO8-8268 1611 Waterman Ida M Mrs $\textcircled{o}$ NO2-3452 Leaird dr ends 1612 Nevins Radio & Telev Serv NO2-1247 Nevins Carlton R $\textcircled{o}$ NO2-4603 1628 Cash Travis R $\textcircled{o}$ NO8-6250 1628½ Ivany Richd 665-8297 1636 Tanabe Thos T $\textcircled{o}$ NO2-7478 1638 Pratt Wm S 665-3574 1640 Dunham Arth $\textcircled{o}$ 1643 Pommerening Wm K $\textcircled{o}$ NO8-8895 1647 Slack E Eliz $\textcircled{o}$ NO2-9844 1653 Mayer Elmer E $\textcircled{o}$ NO2-0582
1541 Jones Robt D $\textcircled{O}$ 1548 Karpp Frank C $\textcircled{O}$ NO2-2287 1549 Schauer Alf F $\textcircled{O}$ NO8-6534 1553 Eckstein Henry C $\textcircled{O}$ NO8-8038 Cedar Bend dr begins 1601 Rehberg Carl E $\textcircled{O}$ NO8-8268 1611 Waterman Ida M Mrs $\textcircled{O}$ NO2-3452 Leaird dr ends 1612 Nevins Radio & Telev Serv NO2-1247 Nevins Carlton R $\textcircled{O}$ NO2-4603 1628 Cash Travis R $\textcircled{O}$ NO8-6250 1628 <sup>1</sup> Ivany Richd 665-8297 1636 Tanabe Thos T $\textcircled{O}$ NO2-7478 1638 Pratt Wm S 665-3574 1640 Dunham Arth $\textcircled{O}$ 1643 Pommerening Wm K $\textcircled{O}$ NO8-8895 1647 Slack E Eliz $\textcircled{O}$ NO8-9844 1653 Mayer Elmer E $\textcircled{O}$ NO2-0978
1541 Jones Robt D $@$ 1548 Karpp Frank C $@$ NO2-2287 1549 Schauer Alf F $@$ NO8-6534 1553 Eckstein Henry C $@$ NO8-8038 <b>Cedar Bend dr begins</b> 1601 Rehberg Carl E $@$ NO8-8268 1611 Waterman Ida M Mrs $@$ NO2-3452 <b>Leaird dr ends</b> 1612 Nevins Radio & Telev Serv NO2-1247 Nevins Carlton R $@$ NO2-4603 1628 Cash Travis R $@$ NO8-6250 1628 <sup>1</sup> Ivany Richd 665-8297 1636 Tanabe Thos T $@$ NO2-7478 1638 Pratt Wm S 665-3574 1640 Dunham Arth $@$ 1643 Pommerening Wm K $@$ NO8-8895 1647 Slack E Eliz $@$ NO8-9844 1653 Mayer Elmer E $@$ NO2-0582 1660 Keresztesi Michl NO5-0978 Eccteau Major 662-1977
1541 Jones Robt D $\textcircled{O}$ 1548 Karpp Frank C $\textcircled{O}$ NO2-2287 1549 Schauer Alf F $\textcircled{O}$ NO8-6534 1553 Eckstein Henry C $\textcircled{O}$ NO8-8038 <b>Cedar Bend dr begins</b> 1601 Rehberg Carl E $\textcircled{O}$ NO8-8268 1611 Waterman Ida M Mrs $\textcircled{O}$ NO2-3452 <b>Leaird dr ends</b> 1612 Nevins Radio & Telev Serv NO2-1247 Nevins Carlton R $\textcircled{O}$ NO2-4603 1628 Cash Travis R $\textcircled{O}$ NO8-6250 1628 <sup>1</sup> Ivany Richd 665-8297 1636 Tanabe Thos T $\textcircled{O}$ NO2-7478 1638 Pratt Wm S 665-3574 1640 Dunham Arth $\textcircled{O}$ 1643 Pommerening Wm K $\textcircled{O}$ NO8-8895 1647 Slack E Eliz $\textcircled{O}$ NO8-9844 1653 Mayer Elmer E $\textcircled{O}$ NO2-0582 1660 Keresztesi Michl NO5-0978 Fecteau Major 662-1977 Hulse Christopher 662-9273
1541 Jones Robt D $\textcircled{o}$ 1548 Karpp Frank C $\textcircled{o}$ NO2-2287 1549 Schauer Alf F $\textcircled{o}$ NO8-6534 1553 Eckstein Henry C $\textcircled{o}$ NO8-8038 <b>Cedar Bend dr begins</b> 1601 Rehberg Carl E $\textcircled{o}$ NO8-8268 1611 Waterman Ida M Mrs $\textcircled{o}$ NO2-3452 <b>Leaird dr ends</b> 1612 Nevins Radio & Telev Serv NO2-1247 Nevins Carlton R $\textcircled{o}$ NO2-4603 1628 Cash Travis R $\textcircled{o}$ NO8-6250 1628 <sup>1</sup> Ivany Richd 665-8297 1636 Tanabe Thos T $\textcircled{o}$ NO2-7478 1638 Pratt Wm S 665-3574 1640 Dunham Arth $\textcircled{o}$ 1643 Pommerening Wm K $\textcircled{o}$ NO8-8895 1647 Slack E Eliz $\textcircled{o}$ NO8-9844 1653 Mayer Elmer E $\textcircled{o}$ NO2-0582 1660 Keresztesi Michl NO5-0978 Fecteau Major 662-1977 Hulse Christopher 662-9273 1666 Edmonds Ronald R 665-6255
1541 Jones Robt D $@$ 1548 Karpp Frank C $@$ NO2-2287 1549 Schauer Alf F $@$ NO8-6534 1553 Eckstein Henry C $@$ NO8-8038 <b>Cedar Bend dr begins</b> 1601 Rehberg Carl E $@$ NO8-8268 1611 Waterman Ida M Mrs $@$ NO2-3452 <b>Leaird dr ends</b> 1612 Nevins Radio & Telev Serv NO2-1247 Nevins Carlton R $@$ NO2-4603 1628 Cash Travis R $@$ NO8-6250 1628 <sup>1</sup> Ivany Richd 665-8297 1636 Tanabe Thos T $@$ NO2-7478 1638 Pratt Wm S 665-3574 1640 Dunham Arth $@$ 1643 Pommerening Wm K $@$ NO8-8895 1647 Slack E Eliz $@$ NO8-9844 1653 Mayer Elmer E $@$ NO2-0582 1660 Keresztesi Michl NO5-0978 Fecteau Major 662-1977 Hulse Christopher 662-9273 1666 Edmonds Ronald R 665-6255 1667 Pettiford Ida M 662-8603
1541 Jones Robt D $@$ 1548 Karpp Frank C $@$ NO2-2287 1549 Schauer Alf F $@$ NO8-6534 1553 Eckstein Henry C $@$ NO8-8038 <b>Cedar Bend dr begins</b> 1601 Rehberg Carl E $@$ NO8-8268 1611 Waterman Ida M Mrs $@$ NO2-3452 <b>Leaird dr ends</b> 1612 Nevins Radio & Telev Serv NO2-1247 Nevins Carlton R $@$ NO2-4603 1628 Cash Travis R $@$ NO8-6250 1628 <sup>1</sup> Ivany Richd 665-8297 1636 Tanabe Thos T $@$ NO2-7478 1638 Pratt Wm S 665-3574 1640 Dunham Arth $@$ 1643 Pommerening Wm K $@$ NO8-8895 1647 Slack E Eliz $@$ NO8-9844 1653 Mayer Elmer E $@$ NO2-0582 1660 Keresztesi Michl NO5-0978 Fecteau Major 662-1977 Hulse Christopher 662-9273 1666 Edmonds Ronald R 665-6255 1667 Pettiford Ida M 662-8603
1541 Jones Robt D $@$ 1548 Karpp Frank C $@$ NO2-2287 1549 Schauer Alf F $@$ NO8-6534 1553 Eckstein Henry C $@$ NO8-8038 Cedar Bend dr begins 1601 Rehberg Carl E $@$ NO8-8268 1611 Waterman Ida M Mrs $@$ NO2-3452 Leaird dr ends 1612 Nevins Radio & Telev Serv NO2-1247 Nevins Carlton R $@$ NO2-4603 1628 Cash Travis R $@$ NO8-6250 1628 <sup>1</sup> Ivany Richd 665-8297 1636 Tanabe Thos T $@$ NO2-7478 1638 Pratt Wm S 665-3574 1640 Dunham Arth $@$ 1643 Pommerening Wm K $@$ NO8-8895 1647 Slack E Eliz $@$ NO8-9844 1653 Mayer Elmer E $@$ NO2-0582 1660 Keresztesi Michl NO5-0978 Fecteau Major 662-1977 Hulse Christopher 662-9273 1666 Edmonds Ronald R 665-6255 1667 Pettiford Ida M 662-8603 1672 Gause Lawrence ir NO5-8375
1541 Jones Robt D $@$ 1548 Karpp Frank C $@$ NO2-2287 1549 Schauer Alf F $@$ NO8-6534 1553 Eckstein Henry C $@$ NO8-8038 <b>Cedar Bend dr begins</b> 1601 Rehberg Carl E $@$ NO8-8268 1611 Waterman Ida M Mrs $@$ NO2-3452 <b>Leaird dr ends</b> 1612 Nevins Radio & Telev Serv NO2-1247 Nevins Carlton R $@$ NO2-4603 1628 Cash Travis R $@$ NO8-6250 1628 <sup>1</sup> Ivany Richd 665-8297 1636 Tanabe Thos T $@$ NO2-7478 1638 Pratt Wm S 665-3574 1640 Dunham Arth $@$ 1643 Pommerening Wm K $@$ NO8-8895 1647 Slack E Eliz $@$ NO8-9844 1653 Mayer Elmer E $@$ NO2-0582 1660 Keresztesi Michl NO5-0978 Fecteau Major 662-1977 Hulse Christopher 662-9273 1666 Edmonds Ronald R 665-6255 1667 Pettiford Ida M 662-8603 1673 Gause Lawrence jr NO5-8375 1674 Manwaring Barwise W $@$ NO2-0516
1541 Jones Robt D $\textcircled{O}$ 1548 Karpp Frank C $\textcircled{O}$ NO2-2287 1549 Schauer Alf F $\textcircled{O}$ NO8-6534 1553 Eckstein Henry C $\textcircled{O}$ NO8-8038 <b>Cedar Bend dr begins</b> 1601 Rehberg Carl E $\textcircled{O}$ NO8-8268 1611 Waterman Ida M Mrs $\textcircled{O}$ NO2-3452 <b>Leaird dr ends</b> 1612 Nevins Radio & Telev Serv NO2-1247 Nevins Carlton R $\textcircled{O}$ NO2-4603 1628 Cash Travis R $\textcircled{O}$ NO8-6250 1628 <sup>1</sup> Ivany Richd 665-8297 1636 Tanabe Thos T $\textcircled{O}$ NO2-7478 1638 Pratt Wm S 665-3574 1640 Dunham Arth $\textcircled{O}$ 1643 Pommerening Wm K $\textcircled{O}$ NO8-8895 1647 Slack E Eliz $\textcircled{O}$ NO8-9844 1653 Mayer Elmer E $\textcircled{O}$ NO2-0582 1660 Keresztesi Michl NO5-0978 Fecteau Major 662-1977 Hulse Christopher 662-9273 1666 Edmonds Ronald R 665-6255 1667 Pettiford Ida M 662-8603 1673 Gause Lawrence jr NO5-8375 1674 Manwaring Barwise W $\textcircled{O}$ NO2-0516
1541 Jones Robt D $@$ 1548 Karpp Frank C $@$ NO2-2287 1549 Schauer Alf F $@$ NO8-6534 1553 Eckstein Henry C $@$ NO8-8038 <b>Cedar Bend dr begins</b> 1601 Rehberg Carl E $@$ NO8-8268 1611 Waterman Ida M Mrs $@$ NO2-3452 <b>Leaird dr ends</b> 1612 Nevins Radio & Telev Serv NO2-1247 Nevins Carlton R $@$ NO2-4603 1628 Cash Travis R $@$ NO8-6250 1628 <sup>1</sup> Ivany Richd 665-8297 1636 Tanabe Thos T $@$ NO2-7478 1638 Pratt Wm S 665-3574 1640 Dunham Arth $@$ 1643 Pommerening Wm K $@$ NO8-8895 1647 Slack E Eliz $@$ NO8-9844 1653 Mayer Elmer E $@$ NO2-0582 1660 Keresztesi Michl NO5-0978 Fecteau Major 662-1977 Hulse Christopher 662-9273 1666 Edmonds Ronald R 665-6255 1667 Pettiford Ida M 662-8603 1673 Gause Lawrence jr NO5-8375 1674 Manwaring Barwise W $@$ NO2-0516 1675 Kubly Loyd C $@$ 662-7588 1667 Nauman Jas C 663-7762
1541 Jones Robt D $\textcircled{O}$ 1548 Karpp Frank C $\textcircled{O}$ NO2-2287 1549 Schauer Alf F $\textcircled{O}$ NO8-6534 1553 Eckstein Henry C $\textcircled{O}$ NO8-8038 <b>Cedar Bend dr begins</b> 1601 Rehberg Carl E $\textcircled{O}$ NO8-8268 1611 Waterman Ida M Mrs $\textcircled{O}$ NO2-3452 <b>Leaird dr ends</b> 1612 Nevins Radio & Telev Serv NO2-1247 Nevins Carlton R $\textcircled{O}$ NO2-4603 1628 Cash Travis R $\textcircled{O}$ NO2-4603 1628 Cash Travis R $\textcircled{O}$ NO2-7478 1636 Tanabe Thos T $\textcircled{O}$ NO2-7478 1638 Pratt Wm S 665-3574 1640 Dunham Arth $\textcircled{O}$ 1643 Pommerening Wm K $\textcircled{O}$ NO8-8895 1647 Slack E Eliz $\textcircled{O}$ NO8-9844 1653 Mayer Elmer E $\textcircled{O}$ NO2-0582 1660 Keresztesi Michl NO5-0978 Fecteau Major 662-1977 Hulse Christopher 662-9273 1666 Edmonds Ronald R 665-6255 1667 Pettiford Ida M 662-8603 1673 Gause Lawrence jr NO5-8375 1674 Manwaring Barwise W $\textcircled{O}$ NO2-0516 1675 Kubly Loyd C $\textcircled{O}$ 662-7588 1677 Nauman Jas C 663-7762 Vorume Balbh 665-2744
1541 Jones Robt D $\textcircled{O}$ 1548 Karpp Frank C $\textcircled{O}$ NO2-2287 1549 Schauer Alf F $\textcircled{O}$ NO8-6534 1553 Eckstein Henry C $\textcircled{O}$ NO8-8038 <b>Cedar Bend dr begins</b> 1601 Rehberg Carl E $\textcircled{O}$ NO8-8268 1611 Waterman Ida M Mrs $\textcircled{O}$ NO2-3452 <b>Leaird dr ends</b> 1612 Nevins Radio & Telev Serv NO2-1247 Nevins Carlton R $\textcircled{O}$ NO2-4603 1628 Cash Travis R $\textcircled{O}$ NO2-4603 1628 Cash Travis R $\textcircled{O}$ NO2-7478 1636 Tanabe Thos T $\textcircled{O}$ NO2-7478 1638 Pratt Wm S 665-3574 1640 Dunham Arth $\textcircled{O}$ 1643 Pommerening Wm K $\textcircled{O}$ NO8-8895 1647 Slack E Eliz $\textcircled{O}$ NO8-9844 1653 Mayer Elmer E $\textcircled{O}$ NO2-0582 1660 Keresztesi Michl NO5-0978 Fecteau Major 662-1977 Hulse Christopher 662-9273 1666 Edmonds Ronald R 665-6255 1667 Pettiford Ida M 662-8603 1673 Gause Lawrence jr NO5-8375 1674 Manwaring Barwise W $\textcircled{O}$ NO2-0516 1675 Kubly Loyd C $\textcircled{O}$ 662-7588 1677 Nauman Jas C 663-7762 Vorume Balbh 665-2744
1541 Jones Robt D $\textcircled{O}$ 1548 Karpp Frank C $\textcircled{O}$ NO2-2287 1549 Schauer Alf F $\textcircled{O}$ NO8-6534 1553 Eckstein Henry C $\textcircled{O}$ NO8-8038 <b>Cedar Bend dr begins</b> 1601 Rehberg Carl E $\textcircled{O}$ NO8-8268 1611 Waterman Ida M Mrs $\textcircled{O}$ NO2-3452 <b>Leaird dr ends</b> 1612 Nevins Radio & Telev Serv NO2-1247 Nevins Carlton R $\textcircled{O}$ NO2-4603 1628 Cash Travis R $\textcircled{O}$ NO8-6250 1628 <sup>1</sup> Ivany Richd 665-8297 1636 Tanabe Thos T $\textcircled{O}$ NO2-7478 1638 Pratt Wm S 665-3574 1640 Dunham Arth $\textcircled{O}$ 1643 Pommerening Wm K $\textcircled{O}$ NO8-8895 1647 Slack E Eliz $\textcircled{O}$ NO8-9844 1653 Mayer Elmer E $\textcircled{O}$ NO2-0582 1660 Keresztesi Michl NO5-0978 Fecteau Major 662-1977 Hulse Christopher 662-9273 1666 Edmonds Ronald R 665-6255 1667 Pettiford Ida M 662-8603 1673 Gause Lawrence jr NO5-8375 1674 Manwaring Barwise W $\textcircled{O}$ NO2-0516 1675 Kubly Loyd C $\textcircled{O}$ 662-7588 1677 Nauman Jas C 663-7762 Young Ralph 665-2744 Robinson M John NO3-7230
1541 Jones Robt D $\textcircled{O}$ 1548 Karpp Frank C $\textcircled{O}$ NO2-2287 1549 Schauer Alf F $\textcircled{O}$ NO8-6534 1553 Eckstein Henry C $\textcircled{O}$ NO8-8038 Cedar Bend dr begins 1601 Rehberg Carl E $\textcircled{O}$ NO8-8268 1611 Waterman Ida M Mrs $\textcircled{O}$ NO2-3452 Leaird dr ends 1612 Nevins Radio & Telev Serv NO2-1247 Nevins Carlton R $\textcircled{O}$ NO2-4603 1628 Cash Travis R $\textcircled{O}$ NO8-6250 1628 <sup>1</sup> Ivany Richd 665-8297 1636 Tanabe Thos T $\textcircled{O}$ NO2-7478 1638 Pratt Wm S 665-3574 1640 Dunham Arth $\textcircled{O}$ 1643 Pommerening Wm K $\textcircled{O}$ NO8-8895 1647 Slack E Eliz $\textcircled{O}$ NO8-9844 1653 Mayer Elmer E $\textcircled{O}$ NO2-0582 1660 Keresztesi Michl NO5-0978 Fecteau Major 662-1977 Hulse Christopher 662-9273 1666 Edmonds Ronald R 665-6255 1667 Pettiford Ida M 662-8603 1673 Gause Lawrence jr NO5-8375 1674 Manwaring Barwise W $\textcircled{O}$ NO2-0516 1675 Kubly Loyd C $\textcircled{O}$ 662-7588 1677 Nauman Jas C 663-7762 Young Ralph 665-2744 Robinson M John NO3-7230 1699 Vacant
1541 Jones Robt D $\textcircled{0}$ 1548 Karpp Frank C $\textcircled{0}$ NO2-2287 1549 Schauer Alf F $\textcircled{0}$ NO8-6534 1553 Eckstein Henry C $\textcircled{0}$ NO8-8038 <b>Cedar Bend dr begins</b> 1601 Rehberg Carl E $\textcircled{0}$ NO8-8268 1611 Waterman Ida M Mrs $\textcircled{0}$ NO2-3452 <b>Leaird dr ends</b> 1612 Nevins Radio & Telev Serv NO2-1247 Nevins Carlton R $\textcircled{0}$ NO2-4603 1628 Cash Travis R $\textcircled{0}$ NO2-4603 1628 Cash Travis R $\textcircled{0}$ NO2-7478 1636 Tanabe Thos T $\textcircled{0}$ NO2-7478 1636 Pratt Wm S 665-3574 1640 Dunham Arth $\textcircled{0}$ 1643 Pommerening Wm K $\textcircled{0}$ NO8-8895 1647 Slack E Eliz $\textcircled{0}$ NO8-9844 1653 Mayer Elmer E $\textcircled{0}$ NO2-0582 1660 Keresztesi Michl NO5-0978 Fecteau Major 662-1977 Hulse Christopher 662-9273 1666 Edmonds Ronald R 665-6255 1667 Pettiford Ida M 662-8603 1673 Gause Lawrence jr NO5-8375 1674 Manwaring Barwise W $\textcircled{0}$ NO2-0516 1675 Kubly Loyd C $\textcircled{0}$ 662-7588 1677 Nauman Jas C 663-7762 Young Ralph 665-2744 Robinson M John NO3-7230 1699 Vacant 1700 Children's Readjustment Center
1541 Jones Robt D $\textcircled{0}$ 1548 Karpp Frank C $\textcircled{0}$ NO2-2287 1549 Schauer Alf F $\textcircled{0}$ NO8-6534 1553 Eckstein Henry C $\textcircled{0}$ NO8-8038 <b>Cedar Bend dr begins</b> 1601 Rehberg Carl E $\textcircled{0}$ NO8-8268 1611 Waterman Ida M Mrs $\textcircled{0}$ NO2-3452 <b>Leaird dr ends</b> 1612 Nevins Radio & Telev Serv NO2-1247 Nevins Carlton R $\textcircled{0}$ NO2-4603 1628 Cash Travis R $\textcircled{0}$ NO8-6250 1628 <sup>‡</sup> Ivany Richd 665-8297 1636 Tanabe Thos T $\textcircled{0}$ NO2-7478 1638 Pratt Wm S 665-3574 1640 Dunham Arth $\textcircled{0}$ 1643 Pommerening Wm K $\textcircled{0}$ NO8-8895 1647 Slack E Eliz $\textcircled{0}$ NO8-9844 1653 Mayer Elmer E $\textcircled{0}$ NO2-0582 1660 Keresztesi Michl NO5-0978 Fecteau Major 662-1977 Hulse Christopher 662-9273 1666 Edmonds Ronald R 665-6357 1674 Manwaring Barwise W $\textcircled{0}$ NO2-0516 1675 Kubly Loyd C $\textcircled{0}$ 662-7588 1677 Nauman Jas C 663-7762 Young Ralph 665-2744 Robinson M John NO3-7230 1699 Vacant 1700 Children's Readjustment Center NO3-5011
1541 Jones Robt D $\textcircled{0}$ 1548 Karpp Frank C $\textcircled{0}$ NO2-2287 1549 Schauer Alf F $\textcircled{0}$ NO8-6534 1553 Eckstein Henry C $\textcircled{0}$ NO8-8038 <b>Cedar Bend dr begins</b> 1601 Rehberg Carl E $\textcircled{0}$ NO8-8268 1611 Waterman Ida M Mrs $\textcircled{0}$ NO2-3452 <b>Leaird dr ends</b> 1612 Nevins Radio & Telev Serv NO2-1247 Nevins Carlton R $\textcircled{0}$ NO2-4603 1628 Cash Travis R $\textcircled{0}$ NO2-4603 1628 Cash Travis R $\textcircled{0}$ NO2-7478 1636 Tanabe Thos T $\textcircled{0}$ NO2-7478 1636 Pratt Wm S 665-3574 1640 Dunham Arth $\textcircled{0}$ 1643 Pommerening Wm K $\textcircled{0}$ NO8-8895 1647 Slack E Eliz $\textcircled{0}$ NO8-9844 1653 Mayer Elmer E $\textcircled{0}$ NO2-0582 1660 Keresztesi Michl NO5-0978 Fecteau Major 662-1977 Hulse Christopher 662-9273 1666 Edmonds Ronald R 665-6255 1667 Pettiford Ida M 662-8603 1673 Gause Lawrence jr NO5-8375 1674 Manwaring Barwise W $\textcircled{0}$ NO2-0516 1675 Kubly Loyd C $\textcircled{0}$ 662-7588 1677 Nauman Jas C 663-7762 Young Ralph 665-2744 Robinson M John NO3-7230 1699 Vacant 1700 Children's Readjustment Center



### <u>Source</u>

Polk's City Directory

BROADWAY ST 1960

ľ		and the local data in the loca
l		A3 Va
l	BROADWAY-Contd	A4 B
l	A partments -Contd	
l	2 Cilmore Jas ANU3-9100	B1 Ka
l	3 Ellis Maggie Mrs ANO5-	B2 V
l	4 No Return	1
l	5 No Return	B3 V
l	1133 Leacock Jas A © ANO3-2	B4 V
l	1120 Tampia Robt W (0) (NU0-	0000 I 105 T
l	1139 Kuney Maynard J @ 4NU	B6 N
l	1144 Hanselman Leon I S	B7 M
l	ANO2-4975	B8 V
l	1145 Schleh Paul G @	C1 L
l	Davis Dareld L ANO5-78	
l	1149 Wilson Joyce S Mrs ©	C2 L
l	ANO3-8379	$C_{2}^{-0.710}$ $C_{3}^{-0.710}$
l	1156 Hardwick Hoyd P @ ANO	$\frac{3-9710}{7}$ C4 O
l	1206 Harper Wm @ 4NO3-582	C5 J
l	1210 Carrington Clarence W F	C6 V
l	4NO8-8046	C7 S
l	1211 Hopper Chauncey M @	
l	ANO3-4458	nursing 1509 S
l	1216 Patterson Etta K Mrs @	
l	home ANO2-0170	1517 S
l	1229 Bauer Louis C @ ANO2-	1169   1520 T
l	1230 Gauthier David ANO3-10	20 1525 F
l	Jones dr begins	L 1529 B
l	1300 Sibert Harold H @ ANO2	-1573
l	1305 Winney Bertha M Mrs @	1533 F
l	ANO8-6439	1540 E
l	1306 Vacant	1541 J
l	1308 Miller Phyllis Mrs © AN	1548 F
l	Broadway Boarding Kenr	1549 S
l	ANO2-0740	500 1553 E
l	1309 Dorow Aug W @ ANO8-6	201
l	1312 Sibert Donald @ ANO3-8	301
l	1314 Brousalis Hazel Mrs ©	1601 F
l	ANO2-7151	NO2-1953 1611 V
l	1317 Clem Marion J Mrs © 4	022-1033
l	1324 Brownlee Jas L ANO3-3	-6015
l	Nicholson Sam1 O ANO5	-6915 1612 M
l	1327 Relss Felix A ANO2-061	1628 (
l	1328 Schindler Richd F @ AN	$02 - 4952$ 1628 $\frac{1}{2}$ S
l	1400 Martindale Jas A ©	1636
l	ANO3-1349	1638 4
l	1404 Kelly Leo C @ ANO2-76	
l	1407 Joues Margt © ANO2-04	1640 I
l	1410 Smock Nuel E @ ANO3-1	1643
l	1411 Vacant	
l	1417 Lowery Margt B Mrs 💿	1647 \$
I	ΔNO2-0895	1653 1
I	1418 O'Hara Leo S @ ANO3-1	1660 (
I	1419 Ross Stuart ANO2-6274	1666
l	1422 No Return	1667
l	1423 Kapp L Herbert @ ANOS	1673
l	1424 Parker Jas B ANO2-103	1674
l	1426 MacKenzie Jean ANO3-	2223
ļ	Anderson Robt R ANO5	1675
	1427 Smalley David A ANO3-	9494 1077
ŀ	1435 Walworth Frank C @ AN	VO8-7641
	1435 <sup>1</sup> / <sub>2</sub> Swanston D N ANO2-500	00-4142
	1440 Murphy Edw J jr © ANC	1696
	1441 Kitchen David @ stokers	s sis and 1699
	serv ANO2-3976	1700
	1447 Stretch Delight Mrs 🐵	
	ANO8-6179	100 8075
	1448 White Plastering Co AN	108-8075 1703
	White Garland K ANO8.	-8075
	1501 Einme Geo R ΔNO3-706	58 1705
	1506 Apartments	4 - 0 -
	A1 Zyfers Gerald J ANO5- A2 Kadenec Robt M ANO3-	0040
1	AZ KAMENEC KUDI WI 4NO3-	

acant rownell Frances Mrs ANO5-8220 ageff Burt K ANO2-0341 andenBosch Thos H ANO2-0341 acant acant aylor Arth F 4NO5-6517 o Return Aenz Sherrill E ANO3-9979 acant azerwitz Bernard M 4NO5-5377 arson Ronal W ANO2-6200 Maker Paul D ANO2-8811 O'Connor John R ANO2-7533 ohnston Jas O ANO2-3233 Jacant eguin Rosemarie T ANO2-0604 Paver Jere M ANO3-4521 tratos Wm © trucking ANO2-1728 Schneider Carl W © ANO3-2120 Taylor Roy O © ANO8-8683 Pack Roger A © ANO3-3782 Rice Louise G Mrs 💿 ANO8-8491 Rice Stevens E @  $\Delta NO2-1376$ Bury Virginia M © 4NO3-5058 Jones Robt D @ ANO3-2848 Karpp Frank C @ ANO2-2287 Schauer Alf F @ ANO8-6534 Eckstein Henry C © ANO8-8038 Cedar Bend dr begins City Park begins Rehberg Čarl E ©ÁNO8-8268 Waterman Ida M Mrs © ANO2-3452 Leaird dr ends Nevins Carlton R © ANO2-1247 Cash Travis R © ∆NO8-6250 Sherman Geo ANO3-8413 Tanabe Th**os** T ©ANO2-7478 Alton Earl R ANO2-0879 Davidson Scott ANO5-6443 Dunham Arth © ANO2-1471 Pommerening Wm K 💿 4NO8-8895 Slack E Eliz © ANO8-9844 Mayer Elmer E © ANO2-3402 Gillies Philip H @ ANO2-5029 Fink Clinton  $\triangle NO3 - 3245$ VanAmber @ ANO5-7135 Gause Lawrence jr Manwaring Barwise M 💿 ANO2-0516 Sweeney Jos A jr  $\triangle NO3-0413$ Ludwig Eliz A  $\triangle NO3-2881$ O'Neill Shirley M  $\triangle NO5-7609$ City limits Vacant English David C © 4NO2-0683 Children's Readjustment Center 4NO3-5011 Said Chas ANO5-5348 Passow Wm F @ ANO2-2487 Flakne Hellner ANO3-2839 Singer J David ANO3-6835

- 707 Niebergali Paul J ANO5-5959
  - Curry Betty ANO5-8338

Target Street

### Source Polk's City Directory

# BROADWAY ST 1955

11454 Schleh Paul G 🕥 1149∆Wilson Joyce Mrs 0 1156∆ Hardwick Hoyd B @ 1206∆ Harper Wm © 1210 Carrington Clarence W Rev 🛛 1211 Hopper Chauncey M @ 1229 Bauer Louis C @ 1230↓Benden Edw B Jones dr begins 1300∆Zahn Edwin C ⊚ ins 1305∆ Winney Phares E ⊚ 1306 Trombley Frank JO 1308∆ Miller Phyllis E Mrs 🔘 Broadway Boarding Kennels 13094 Dorow Aug W ◎ 13124 Sibert Donald @ 1314 Brousalis Steve @ 13174 Clem Loren W ⊚ 1324 Walker Earl H @ 1327 No Return 1328 Schindler Richd F @ 14004Emich Herbert 1404∆ Kelly Leo C ⊚ 1407∆ Jones Margt ⊚ 14104 Smock Nuel E @ 1411∆Robinson Olin C jr 14174 Lowery Saml @ 1418∆O'Hara Leo S @ 1419& Lowery Edw J @ 1422 Moore Ezra @ 1423∆Kapp Herbert L © 1424 No Return 1426 No Return 1427 Cox Robt W 1435 Walworth Frank CO 1435½∆Willis Wm 1440∆ Murphy Edw J @ 14414 Kitchen David stocker serv 1447 Stretch Delight Mrs 🛛 1448∆Apple Leo E ⊚ 1501 Vacant 1506∆ Holly John A 15094 Stratos Wm 🛛 1517∆Schneider Carl W ⊚ 15204 Taylor Roy O @ 1525∆Smock Nuel E jr 1529 ARice Louise G Mrs @ 1533∆Rice E Stevens ◎ ARice Louise C 1540∆Bury Virginia M @ 1541∆ Jones Robt D @ 1548∆Karpp Frank C ⊚ 1549∆Schauer Alf F ⊚ 1553∆Eckstein Henry C ⊚ Cedar Bond rd (City Park begins) 1601∆Rehberg Carl E ⊚ 16114 Waterman Ida M Mrs

Target Street

Cross Street

Source Polk's City Directory

### BROADWAY ST 1955

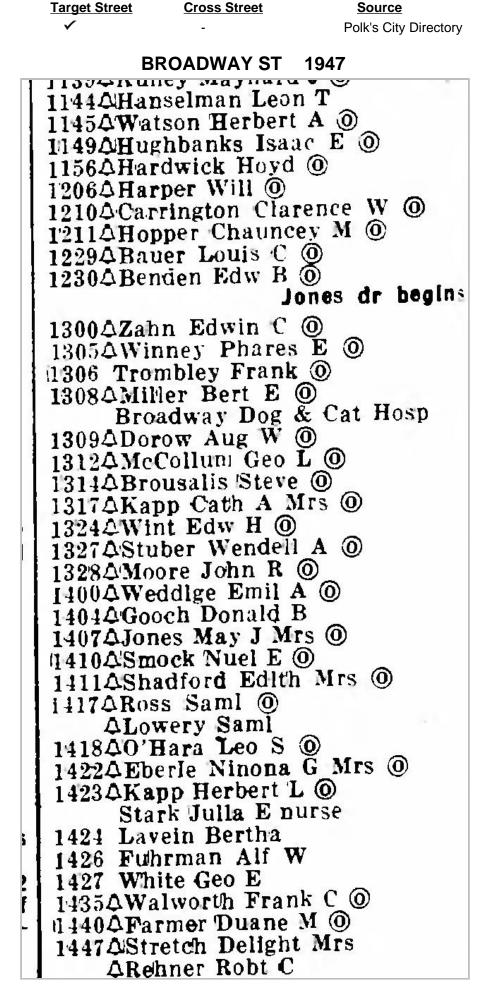
BROADWAY-Contd Leaird dr begins 16124 Nevins Carlton R @ 1628 Cash Travis R 🔘 1628<sup>1</sup>/<sub>2</sub> → Burdick Richd P 1636∆ Tanabe Thos T ⊚ 1638 No Return 16404 Dunham Arth 🔘 16434Pommerening Mathilda Mrs 💿 1647∆Slack E Eliz ⊚ Elenwoski Theresa nurse 16534 Mayer Elmer E 🎯 16604Kurshildgen J Wesley **∆Paige** Lyle O 1666 No Return 1667∆Oliver Wm J © 1673 Kaiser Richd H 1674∆ Manwaring Barwise W O 1675∆ Foster Howard W  $1677 \Delta Cuyler$  Louise E ∆ Ludwig Eliz A City limits 16964 Dixon Mary E Mrs 🔘 1699∆English David C ⊚ 1700∆Ann Arbor Sch The 1703∆Passow Wm F ⊚ ∆Flakne Hellner O pntr 1705 Paul Carl 1707∆Phillips Geo L © 1723 Passow Fred W 💿 1736∆Kampfert Wm J⊚ 1737 Chandler Robt W 1756 Kessler Alfrieda G Mrs @  $\triangle$  LeClair Keith C ins agt Plymouth rd intersects

Target StreetCross Street ✓

-

<u>Source</u> Polk's City Directory

	1324∆Wint Amanda Mrs
	1327∆Isberg Emil M ©
	13284Schlindler Richd F @
	1400∆Harary Frank ©
	1404∆Kelly Leo C ©
	14074 Jones Margt @
	1410 Smock Nuel E @
	1411AShadford Edith M Mrs
	1411AShadiord Editin M Miles
	1417 Lowery Saml ©
	14184O'Hara Leo S @
	1419∆Lowery Edw J ©
	1422ASteffen Wm 🖲
	1423∆Kapp Herbert L ⊚
	1424∆Jacobs James W jr ©
	1426\[] Snedden Alex @
	1427AMoncrieff Fredk E
	1435 Walworth Frank C 🛛
	1440 Murphy Edw J
	1441∆Kitchen David stoker
Ľ	service
L	1447∧Stretch Delight Mrs ⊚
1	1448∆Apple Leo E @ truck-
	ing
Į.	1501A Jobey T Worden @
I	1506∧ Apple Clyde ©
	1509∆Stratos Wm © truck-
	ing
ł	1517&Schneider Carl W ©
	1520∆Taylor Jay C ⊚
ľ	1525 Aughes Alice S
	1529ARice Louise G Mrs 🖭
1	1533∆Rice E Stevens ©
ļ	1540 Bury Richd A O
	15484Karpp Frank C @
1	1549ASchauer Alf F @
	1533∆Eckstein Henry C ⊚ Cedar Bond rd (City
	Park) begins
	Park, begins
1	1601 A Rehberg Carl E @
	1611AWaterman Ida M Mrs Leaird dr begins
	1612 A Nevins Carlton R ©
	1628&Cash Travis R @
1	$1628\frac{1}{2}\Delta$ Owre Oscar T
	16384Dechow Claude @ contr
	APierce Hugh F
	1640∆Barber Leslie C ⊚
	1643&Pommerening Mathilda
	Mrs ©
	16474Slack E Eliz © nurse
	1653∆Mayer Elmer E ⊚
	1666∆Greene Edw B ©
	1667 Barton Theo C @
	1673∆Tanabe Thos ©
	1674&Manwaring Barwise W
	1675 Maddy Richd
	1677 Vacant
	APannane Albert L
	Case Kenneth M
	City limits
	1696A Dixon Mary E Mrs @
	1699∆Owen Floyd W ⊚ real
	est
•	1700AA A Sch The
	1703∧Passow Wm F ◎
	1705∆Visel Clarence C
	1707APhillips Geo L 💿
	1723A Passow Fred W 💿
	1736∆Kampfert Wm J ©
	1737∧Zill Adolph L ©
	1756∆Kessler Clarence H @
	Plymouth rd inter-
	sects
	1/0





Cross Street

-

<u>Source</u> Polk's City Directory

# BROADWAY ST 1947

BROADWAY ST 1947
BROAOWAY—Contd
1448 Apple Leo E  O trucking
15014Lawson Martha Mrs @
15062 Apple Clyde (0)
1509&Stratos Wm (1) trucking
15174Schneider Carl W ()
15204Taylor Jay C ()
15254Lowery Edw J
15294Rice Louise G Mrs @
15334Rice E Stevens @
15404Bury Richd A O
15484Karpp Frank C @
1549ASchauer Alf F (0)
15534Eckstein Henry C 🔘
Cedar Bend rd (City Park)
begins
1601&Rehberg Carl E @
16114Waterman John B ()
Leaird dr begins
1612 ANevins Carlton R (0)
16284Cash Travis R @
Lennon Melvin E
1643 Pommerening Mathilda Mrs ()
1647 ASlack E Eliz () nurse
1653 AMayer Elmer E ()
1666 Smith Clare AEllis Gale
1667 Teachworth Robt B ()
1673 A Space Dalas 1 1674 A Manwaring Barwise W @
1875 Elbanomeld Might in @
1675 Elbanowski Michl jr @ 1677 Ælbanowski Michl L @ fruit
grower AHildinger Luther E
City limits
16964Dixon Mary E Mrs @
16994Owen Floyd W @
17004Kambly Viola M Mrs ()
A A Home & Sch for Handi-
capped Children
17(134Passow Wm F @
17054Becker Wilson
1707 Anderson Owen R @
1723 APassow Fred W @ 1736 AKampfert Wm J @
179707ill Adolph I
1737&Zill Adolph L @ 1756&Kessler Clarence F @
Plymouth rd intersects
LIAMARIA LA INTELSECTO
AA

7055670.5 Page: A29

Target Street ✓ Cross Street

-

Source Polk's City Directory

# BROADWAY ST 1942

BROADWAY ST 1942
151 (Anapp Caul A MIS U
1324 Wint Edw H @
1327 Rehberg Ernest 💿
AHauser Grover C
1328 Wint Milton plstr contr
14040 Rottles Frank H @ landress al
1404 Battles Frank H @ landscape gdnr
14074Jones Rembert ©
<sup>4</sup> Installation Engineers
1410 $\Delta$ Smoek Nuel E $\odot$
14114Stuber Wendell A
14174Ross Edith Mrs ()
∆Lowery Saml
14184O'Hara Leo S  book exchange
1422 AEberle Ninona G Mrs @
1423 A Kapp Herbert L @
Stark Inlia E nume
Stark Julia E nurse
14244Foa Piero P
1426 Pretzer Nora Mrs 💿
1427 Mason Christopher J
14354Walworth Frank C
Yarnell Jas E 🔘
1440 <sup>4</sup> Mason Geo <sup>©</sup>
1441 Streufert Albert H
1447 Stretch Hosea H 🔘
4Cook Paul C
1448 <sup>4</sup> Apple Leo E <sup>(1)</sup> trucking
1501 Lawson Martha M Mrs @
1506-Apple Clyde & Sons trucking
Apple Clyde @
15094Stratos Wm (0)
15174Shadford Edith M Mrs O
1520¢Taylor Jay C ◎
15254Lowery Edw J
15294Rice Louise G Mrs <sup>®</sup>
1540 <sup>4</sup> Bury Richd A <sup>(i)</sup>
1548 <sup>4</sup> Krapp Frank C
15494Criss Raymond B (
15534Eckstein Henry C 💿
Cedar Bend dr (City Park) begins
1601 <sup>A</sup> Rehberg Carl E (0)
1611 <sup>4</sup> Waterman John B (0)
1612 <sup>(A)</sup> Nevins Carlton R <sup>(O)</sup>
Leaird dr begins
16264Cash Travis R
Lennon Melvin E mkt gdnr
1643 <sup>()</sup> Pommerening Aug K ()
10474Slack E Eliz <sup>(0)</sup> nurse
1653≏Mayer Elmer E ©
1666 Vacant
1667 Teachworth Robt

Target Street

Cross Street

Source Polk's City Directory

## BROADWAY ST 1942

16734Space Dallas I 1674<sup>A</sup>Manwaring Barwise W © 1677 Elbanowski Michl L © fruit grower △Josselyn Henry E △Bowler Geo E **City** limits 16964Dixon Mary E Mrs O fruit grower 16994 Owen Floyd W @ 1700<sup>4</sup>Kambly Viola M Mrs <sup>(\*)</sup> AA Home & School for Handicapped Children 1703<sup>4</sup>Passow Wm F <sup>(0)</sup> plmbr 1705<sup>4</sup>McOmber C Wm 1707<sup>4</sup>Anderson Owen R <sup>(0)</sup> 1723<sup>4</sup>Passow Fred W jr <sup>(1)</sup> 1736<sup>4</sup>Kampfert Wm J 🔘 17374Zill Adolph L 🔘 17564Kessler Clarence F 🔘 **Plymouth rd intersects** 

✓

-

# BROADWAY ST 1937

DIVORDWAT OF 1957
1100 Kroger Gro & Bkg Co
1100 Broadway Barber Shon
1102 Broadway Barber Shop Crandell Drug Store
1110 Eniodesen Janoal jumb
1110 Friedman Israel junk
1115 Calvary Evangelical Church
1116 Ann Arbor Roofing Co
Wilson Jas C
1120 Luippold Christina Mrs
1123 Jewell Marvin R Rev
1126 Gutekunst Herman ©
Collins Leada Mrs
1127 Youngs Hannah S Mrs 1
Russ Clayton S
Cline Geo A
1128 Pier Clarence
Hinterman Werner A 0
Musson Madge Mrs
1133 Rinehart Lewis W
Rorabacher Edith T Mrs ©
1136 Temple Robt
Richards Floyd L
1139 Kuney Maynard J 🔘
1144 Besch Edw 💿
1145 Neithammer Margt V 💿
1149 Hughbanks Isaac E 💿
1156 Green John P pntr
1206 Baseler Barbara Mrs
1210 Folley Jesse
Carter Neitabell Mrs
Craig Geo A
1211 Hopper Chauncey M <sup>(a)</sup>
1219 Bauer Louis C
Enkemann Rose H Mrs (0)
1230 Thornberry Arth
Jones intersects
1300 Furthmueller Helen R Mrs
Zahn Christ J 🔘
1305 Winney Phares E
1306 Brooks Bertha A Mrs
Gregory Melville mkt gdnr

Target Street Cross Street ✓

-

<u>Source</u> Polk's City Directory

# BROADWAY ST 1937

1000 Miller Dent E @ Votoringr
1308 Miller Bert E © veterinary Broadway Dog & Cat Hosp
Broadway Dog & Cat Host
1509 DOLOW HUS W C
1309 Dorow Aug w 1312 McCollum Geo P 1314 Brown Harold 1317 Kapp Cath A 1324 Wint Edw H 1325 Debbarg Ernost A
1314 Brown Harold
1217 Kopp Cath A @
1511 Kapp Caul II
1324 Wint Edw H
1327 Rehberg Ernest A Hauser Grover E
Wauser Grover E
1328 Okey Robt W
1404 Battles Frank H landscape
gdnr
1407 Jones Rembert 🔍
Michigan Insulation Co
1410 Smock Nuel E @
1411 Miller Robt L
1411 Miller Robt L 1417 Ross Edith Mrs © 1418 O'Hara Leo S ©
1419 O'Horo Loo S @
1410 Unara Leo S
1422 Eberle Geo J
1423 Kapp Alvena P Mrs <sup>(1)</sup> 1426 Pretzer Chas F <sup>(1)</sup>
1126 Protzer Chas F @
1140 FICULCI VIIAS I
Hays Chetwyn G
1427 Dunlap Paul J
1435 Walworth Frank C
1455 Walwolth Flank O
Yarnell Jas E 🔍
1440 Mason Geo @
141 Mason Christopher I
1440 Mason Geo © 1441 Mason Christopher J
1449 Apple Leo E @ trucking
1701 Lorison Morthe M Mrs @
1447 Saunders Albert R 1448 Apple Leo E <sup>®</sup> trucking 1501 Lawson Martha M Mrs <sup>®</sup>
1506 Apple Clyde © trucking 1509 Stratos Wm trucking
1509 Stratos Wm trucking
1515 Chadfand Edith M Mrs (0)
1517 Shadiord Editi wi with S
1517 Shadiord Editi wi with S
1517 Shadiora Earth Minis @ 1520 Taylor Jay C @
1517 Shadlord Eath M Mis © 1520 Taylor Jay C © Taylor Roy O
1517 Shadiord Eath M Mis © 1520 Taylor Jay C © Taylor Roy O 1525 Gubbins Robt M
1517 Shadiord Eath M Mis © 1520 Taylor Jay C © Taylor Roy O 1525 Gubbins Robt M
1517 Shadlord Eath M Mis © 1520 Taylor Jay C © Taylor Roy O 1525 Gubbins Robt M 1529 Harvey Manning J
1517 Shadlord Eath M Mis © 1520 Taylor Jay C © Taylor Roy O 1525 Gubbins Robt M 1529 Harvey Manning J
1517 Shadiora Eath M Mis © 1520 Taylor Jay C © Taylor Roy O 1525 Gubbins Robt M 1529 Harvey Manning J 1540 Bury Richd A © 1548 Biggs Harold W Dr
1517 Shadiora Eath M Mis © 1520 Taylor Jay C © Taylor Roy O 1525 Gubbins Robt M 1529 Harvey Manning J 1540 Bury Richd A © 1548 Biggs Harold W Dr
1517 Shadlord Eath M Mis © 1520 Taylor Jay C © Taylor Roy O 1525 Gubbins Robt M 1529 Harvey Manning J 1540 Bury Richd A © 1548 Riggs Harold W Dr 1549 Taylor Ralph E
<ul> <li>1517 Shadiora Eath M Mis ©</li> <li>1520 Taylor Jay C ©</li> <li>Taylor Roy O</li> <li>1525 Gubbins Robt M</li> <li>1529 Harvey Manning J</li> <li>1540 Bury Richd A ©</li> <li>1548 Riggs Harold W Dr</li> <li>1549 Taylor Ralph E</li> <li>1553 Eckstein Henry C ©</li> </ul>
<ul> <li>1517 Shadiora Eath M Mis ©</li> <li>1520 Taylor Jay C ©</li> <li>Taylor Roy O</li> <li>1525 Gubbins Robt M</li> <li>1529 Harvey Manning J</li> <li>1540 Bury Richd A ©</li> <li>1548 Riggs Harold W Dr</li> <li>1549 Taylor Ralph E</li> <li>1553 Eckstein Henry C ©</li> </ul>
<ul> <li>1517 Shadlord Edith M Mis ©</li> <li>1520 Taylor Jay C ©</li> <li>Taylor Roy O</li> <li>1525 Gubbins Robt M</li> <li>1529 Harvey Manning J</li> <li>1540 Bury Richd A ©</li> <li>1548 Riggs Harold W Dr</li> <li>1549 Taylor Ralph E</li> <li>1553 Eckstein Henry C ©</li> <li>Cedar Bend dr (city park) begins</li> <li>1601 Rehberg Carl E</li> </ul>
<ul> <li>1517 Shadlord Edith M Mis ©</li> <li>1520 Taylor Jay C ©</li> <li>Taylor Roy O</li> <li>1525 Gubbins Robt M</li> <li>1529 Harvey Manning J</li> <li>1540 Bury Richd A ©</li> <li>1548 Riggs Harold W Dr</li> <li>1549 Taylor Ralph E</li> <li>1553 Eckstein Henry C ©</li> <li>Cedar Bend dr (city park) begins</li> <li>1601 Rehberg Carl E</li> </ul>
<ul> <li>1517 Shadlord Edith M Mis ©</li> <li>1520 Taylor Jay C ©</li> <li>Taylor Roy O</li> <li>1525 Gubbins Robt M</li> <li>1529 Harvey Manning J</li> <li>1540 Bury Richd A ©</li> <li>1548 Riggs Harold W Dr</li> <li>1549 Taylor Ralph E</li> <li>1553 Eckstein Henry C ©</li> <li>Cedar Bend dr (city park) begins</li> <li>1601 Rehberg Carl E</li> </ul>
<ul> <li>1517 Shadlord Edith M Mis ©</li> <li>1520 Taylor Jay C ©</li> <li>Taylor Roy O</li> <li>1525 Gubbins Robt M</li> <li>1529 Harvey Manning J</li> <li>1540 Bury Richd A ©</li> <li>1548 Riggs Harold W Dr</li> <li>1549 Taylor Ralph E</li> <li>1553 Eckstein Henry C ©</li> <li>Cedar Bend dr (city park) begins</li> <li>1601 Rehberg Carl E</li> </ul>
<ul> <li>1517 Shadlord Edith M Mis ©</li> <li>1520 Taylor Jay C ©</li> <li>Taylor Roy O</li> <li>1525 Gubbins Robt M</li> <li>1529 Harvey Manning J</li> <li>1540 Bury Richd A ©</li> <li>1548 Riggs Harold W Dr</li> <li>1549 Taylor Ralph E</li> <li>1553 Eckstein Henry C ©</li> <li>Cedar Bend dr (city park) begins</li> <li>1601 Rehberg Carl E</li> </ul>
<ul> <li>1517 Shadlord Edith M Mis ©</li> <li>1520 Taylor Jay C ©</li> <li>Taylor Roy O</li> <li>1525 Gubbins Robt M</li> <li>1529 Harvey Manning J</li> <li>1540 Bury Richd A ©</li> <li>1548 Riggs Harold W Dr</li> <li>1549 Taylor Ralph E</li> <li>1553 Eckstein Henry C ©</li> <li>Cedar Bend dr (city park) begins</li> <li>1601 Rehberg Carl E</li> </ul>
<ul> <li>1517 Shadiord Edith M Mis ©</li> <li>1520 Taylor Jay C ©</li> <li>Taylor Roy O</li> <li>1525 Gubbins Robt M</li> <li>1529 Harvey Manning J</li> <li>1540 Bury Richd A ©</li> <li>1548 Riggs Harold W Dr</li> <li>1549 Taylor Ralph E</li> <li>1553 Eckstein Henry C ©</li> <li>Cedar Bend dr (city park) begins</li> <li>1601 Rehberg Carl E</li> <li>1611 Waterman John B ©</li> <li>1628 Lennon Melvin E mkt gdnu</li> <li>1647 Slack E Eliz © nurse</li> <li>1666 Greene Edw B ©</li> </ul>
<ul> <li>1517 Snadlord Edith M Mis ©</li> <li>1520 Taylor Jay C ©</li> <li>Taylor Roy O</li> <li>1525 Gubbins Robt M</li> <li>1529 Harvey Manning J</li> <li>1540 Bury Richd A ©</li> <li>1548 Riggs Harold W Dr</li> <li>1549 Taylor Ralph E</li> <li>1553 Eckstein Henry C ©</li> <li>Cedar Bend dr (city park) begins</li> <li>1601 Rehberg Carl E</li> <li>1611 Waterman John B ©</li> <li>1628 Lennon Melvin E mkt gdnu</li> <li>1647 Slack E Eliz © nurse</li> <li>1666 Greene Edw B ©</li> <li>1667 Teachworth Wm H ©</li> </ul>
<ul> <li>1517 Snadlord Edith M Mis ©</li> <li>1520 Taylor Jay C ©</li> <li>Taylor Roy O</li> <li>1525 Gubbins Robt M</li> <li>1529 Harvey Manning J</li> <li>1540 Bury Richd A ©</li> <li>1548 Riggs Harold W Dr</li> <li>1549 Taylor Ralph E</li> <li>1553 Eckstein Henry C ©</li> <li>Cedar Bend dr (city park) begins</li> <li>1601 Rehberg Carl E</li> <li>1611 Waterman John B ©</li> <li>1628 Lennon Melvin E mkt gdnu</li> <li>1647 Slack E Eliz © nurse</li> <li>1666 Greene Edw B ©</li> <li>1667 Teachworth Wm H ©</li> </ul>
<ul> <li>1517 Snadlord Edith M Mis ©</li> <li>1520 Taylor Jay C ©</li> <li>Taylor Roy O</li> <li>1525 Gubbins Robt M</li> <li>1529 Harvey Manning J</li> <li>1540 Bury Richd A ©</li> <li>1548 Riggs Harold W Dr</li> <li>1549 Taylor Ralph E</li> <li>1553 Eckstein Henry C ©</li> <li>Cedar Bend dr (city park) begins</li> <li>1601 Rehberg Carl E</li> <li>1611 Waterman John B ©</li> <li>1628 Lennon Melvin E mkt gdnu</li> <li>1647 Slack E Eliz © nurse</li> <li>1666 Greene Edw B ©</li> <li>1667 Teachworth Wm H ©</li> </ul>
<ul> <li>1517 Snadlord Edith M Mis ©</li> <li>1520 Taylor Jay C ©</li> <li>Taylor Roy O</li> <li>1525 Gubbins Robt M</li> <li>1529 Harvey Manning J</li> <li>1540 Bury Richd A ©</li> <li>1548 Riggs Harold W Dr</li> <li>1549 Taylor Ralph E</li> <li>1553 Eckstein Henry C ©</li> <li>Cedar Bend dr (city park) begins</li> <li>1601 Rehberg Carl E</li> <li>1611 Waterman John B ©</li> <li>1628 Lennon Melvin E mkt gdnu</li> <li>1647 Slack E Eliz © nurse</li> <li>1666 Greene Edw B ©</li> <li>1667 Teachworth Wm H ©</li> <li>1673 Harvey Frank J pntr</li> <li>1674 Manwaring Barwise W ©</li> </ul>
<ul> <li>1517 Shadiora Edith M Mis ©</li> <li>1520 Taylor Jay C ©</li> <li>Taylor Roy O</li> <li>1525 Gubbins Robt M</li> <li>1529 Harvey Manning J</li> <li>1540 Bury Richd A ©</li> <li>1548 Riggs Harold W Dr</li> <li>1549 Taylor Ralph E</li> <li>1553 Eckstein Henry C ©</li> <li>Cedar Bend dr (city park) begins</li> <li>1601 Rehberg Carl E</li> <li>1611 Waterman John B ©</li> <li>1628 Lennon Melvin E mkt gdnu</li> <li>1647 Slack E Eliz © nurse</li> <li>1666 Greene Edw B ©</li> <li>1667 Teachworth Wm H ©</li> <li>1673 Harvey Frank J pntr</li> <li>1674 Manwaring Barwise W ©</li> <li>fruit grower</li> </ul>
<ul> <li>1517 Shadiora Edith M Mis ©</li> <li>1520 Taylor Jay C ©</li> <li>Taylor Roy O</li> <li>1525 Gubbins Robt M</li> <li>1529 Harvey Manning J</li> <li>1540 Bury Richd A ©</li> <li>1548 Riggs Harold W Dr</li> <li>1549 Taylor Ralph E</li> <li>1553 Eckstein Henry C ©</li> <li>Cedar Bend dr (city park) begins</li> <li>1601 Rehberg Carl E</li> <li>1611 Waterman John B ©</li> <li>1628 Lennon Melvin E mkt gdnu</li> <li>1647 Slack E Eliz © nurse</li> <li>1666 Greene Edw B ©</li> <li>1667 Teachworth Wm H ©</li> <li>1673 Harvey Frank J pntr</li> <li>1674 Manwaring Barwise W ©</li> </ul>
<ul> <li>1517 Shadiora Editi M Mis ©</li> <li>1520 Taylor Jay C ©</li> <li>Taylor Roy O</li> <li>1525 Gubbins Robt M</li> <li>1529 Harvey Manning J</li> <li>1540 Bury Richd A ©</li> <li>1548 Riggs Harold W Dr</li> <li>1549 Taylor Ralph E</li> <li>1553 Eckstein Henry C ©</li> <li>Cedar Bend dr (city park) begins</li> <li>1601 Rehberg Carl E</li> <li>1611 Waterman John B ©</li> <li>1628 Lennon Melvin E mkt gdnu</li> <li>1647 Slack E Eliz © nurse</li> <li>1666 Greene Edw B ©</li> <li>1667 Teachworth Wm H ©</li> <li>1673 Harvey Frank J pntr</li> <li>1674 Manwaring Barwise W ©</li> <li>fruit grower</li> <li>1677 Elbanowski Michl L © fruit</li> </ul>
<ul> <li>1517 Shadiord Edith M Mis ©</li> <li>1520 Taylor Jay C ©</li> <li>Taylor Roy O</li> <li>1525 Gubbins Robt M</li> <li>1529 Harvey Manning J</li> <li>1540 Bury Richd A ©</li> <li>1548 Riggs Harold W Dr</li> <li>1549 Taylor Ralph E</li> <li>1553 Eckstein Henry C ©</li> <li>Cedar Bend dr (city park) begins</li> <li>1601 Rehberg Carl E</li> <li>1611 Waterman John B ©</li> <li>1628 Lennon Melvin E mkt gdnu</li> <li>1647 Slack E Eliz © nurse</li> <li>1666 Greene Edw B ©</li> <li>1667 Teachworth Wm H ©</li> <li>1673 Harvey Frank J pntr</li> <li>1674 Manwaring Barwise W ©</li> <li>fruit grower</li> <li>1677 Elbanowski Michl L © fruit grower</li> </ul>
<ul> <li>1517 Shadiora Editi M Mis ©</li> <li>1520 Taylor Jay C ©</li> <li>Taylor Roy O</li> <li>1525 Gubbins Robt M</li> <li>1529 Harvey Manning J</li> <li>1540 Bury Richd A ©</li> <li>1548 Riggs Harold W Dr</li> <li>1549 Taylor Ralph E</li> <li>1553 Eckstein Henry C ©</li> <li>Cedar Bend dr (city park) begins</li> <li>1601 Rehberg Carl E</li> <li>1611 Waterman John B ©</li> <li>1628 Lennon Melvin E mkt gdnu</li> <li>1647 Slack E Eliz © nurse</li> <li>1666 Greene Edw B ©</li> <li>1667 Teachworth Wm H ©</li> <li>1673 Harvey Frank J pntr</li> <li>1674 Manwaring Barwise W ©</li> <li>fruit grower</li> <li>1677 Elbanowski Michl L © fruit</li> </ul>
<ul> <li>1517 Shadlord Edith M Mis ©</li> <li>1520 Taylor Jay C © Taylor Roy O</li> <li>1525 Gubbins Robt M</li> <li>1529 Harvey Manning J</li> <li>1540 Bury Richd A ©</li> <li>1548 Riggs Harold W Dr</li> <li>1549 Taylor Ralph E</li> <li>1553 Eckstein Henry C ©</li> <li>Cedar Bend dr (city park) begins</li> <li>1601 Rehberg Carl E</li> <li>1611 Waterman John B ©</li> <li>1628 Lennon Melvin E mkt gdnu</li> <li>1647 Slack E Eliz © nurse</li> <li>1666 Greene Edw B ©</li> <li>1667 Teachworth Wm H ©</li> <li>1673 Harvey Frank J pntr</li> <li>1674 Manwaring Barwise W ©</li> <li>fruit grower</li> <li>1677 Elbanowski Michl L © fruit grower</li> <li>Cook Arkell B</li> </ul>
<ul> <li>1517 Shadiord Edith M Mis ©</li> <li>1520 Taylor Jay C © Taylor Roy O</li> <li>1525 Gubbins Robt M</li> <li>1529 Harvey Manning J</li> <li>1540 Bury Richd A ©</li> <li>1548 Riggs Harold W Dr</li> <li>1549 Taylor Ralph E</li> <li>1553 Eckstein Henry C ©</li> <li>Cedar Bend dr (city park) begins</li> <li>1601 Rehberg Carl E</li> <li>1611 Waterman John B ©</li> <li>1628 Lennon Melvin E mkt gdnu</li> <li>1647 Slack E Eliz © nurse</li> <li>1666 Greene Edw B ©</li> <li>1667 Teachworth Wm H ©</li> <li>1673 Harvey Frank J pntr</li> <li>1674 Manwaring Barwise W ©</li> <li>fruit grower</li> <li>1677 Elbanowski Michl L © fruit grower</li> <li>Cook Arkell B</li> <li>City limits</li> </ul>
<ul> <li>1517 Shadiord Edith M Mis ©</li> <li>1520 Taylor Jay C © Taylor Roy O</li> <li>1525 Gubbins Robt M</li> <li>1529 Harvey Manning J</li> <li>1540 Bury Richd A ©</li> <li>1548 Riggs Harold W Dr</li> <li>1549 Taylor Ralph E</li> <li>1553 Eckstein Henry C ©</li> <li>Cedar Bend dr (city park) begins</li> <li>1601 Rehberg Carl E</li> <li>1611 Waterman John B ©</li> <li>1628 Lennon Melvin E mkt gdnu</li> <li>1647 Slack E Eliz © nurse</li> <li>1666 Greene Edw B ©</li> <li>1667 Teachworth Wm H ©</li> <li>1673 Harvey Frank J pntr</li> <li>1674 Manwaring Barwise W ©</li> <li>fruit grower</li> <li>1677 Elbanowski Michl L © fruit grower</li> <li>Cook Arkell B</li> <li>City limits</li> </ul>
<ul> <li>1517 Snadlord Edith M Mis ©</li> <li>1520 Taylor Jay C © Taylor Roy O</li> <li>1525 Gubbins Robt M</li> <li>1529 Harvey Manning J</li> <li>1540 Bury Richd A ©</li> <li>1548 Riggs Harold W Dr</li> <li>1549 Taylor Ralph E</li> <li>1553 Eckstein Henry C ©</li> <li>Cedar Bend dr (city park) begins</li> <li>1601 Rehberg Carl E</li> <li>1611 Waterman John B ©</li> <li>1628 Lennon Melvin E mkt gdm</li> <li>1647 Slack E Eliz © nurse</li> <li>1666 Greene Edw B ©</li> <li>1667 Teachworth Wm H ©</li> <li>1673 Harvey Frank J pntr</li> <li>1674 Manwaring Barwise W ©</li> <li>fruit grower</li> <li>1677 Elbanowski Michl L © fruit grower</li> <li>Cook Arkell B</li> <li>City limits</li> <li>1696 Dixon Mary E Mrs © fruit</li> </ul>
<ul> <li>1517 Snadlord Edith M Mis ©</li> <li>1520 Taylor Jay C © Taylor Roy O</li> <li>1525 Gubbins Robt M</li> <li>1529 Harvey Manning J</li> <li>1540 Bury Richd A ©</li> <li>1548 Riggs Harold W Dr</li> <li>1549 Taylor Ralph E</li> <li>1553 Eckstein Henry C ©</li> <li>Cedar Bend dr (city park) begins</li> <li>1601 Rehberg Carl E</li> <li>1611 Waterman John B ©</li> <li>1628 Lennon Melvin E mkt gdm</li> <li>1647 Slack E Eliz © nurse</li> <li>1666 Greene Edw B ©</li> <li>1667 Teachworth Wm H ©</li> <li>1673 Harvey Frank J pntr</li> <li>1674 Manwaring Barwise W ©</li> <li>fruit grower</li> <li>1677 Elbanowski Michl L © fruit grower</li> <li>Cook Arkell B</li> <li>City limits</li> <li>1696 Dixon Mary E Mrs © fruit grower</li> </ul>
<ul> <li>1517 Shadlord Edith M Mis ©</li> <li>1520 Taylor Jay C ©</li> <li>Taylor Roy O</li> <li>1525 Gubbins Robt M</li> <li>1529 Harvey Manning J</li> <li>1540 Bury Richd A ©</li> <li>1548 Riggs Harold W Dr</li> <li>1549 Taylor Ralph E</li> <li>1553 Eckstein Henry C ©</li> <li>Cedar Bend dr (city park) begins</li> <li>1601 Rehberg Carl E</li> <li>1611 Waterman John B ©</li> <li>1628 Lennon Melvin E mkt gdnu</li> <li>1647 Slack E Eliz © nurse</li> <li>1666 Greene Edw B ©</li> <li>1667 Teachworth Wm H ©</li> <li>1673 Harvey Frank J pntr</li> <li>1674 Manwaring Barwise W ©</li> <li>fruit grower</li> <li>1677 Elbanowski Michl L © fruit grower</li> <li>Cook Arkell B</li> <li>City limits</li> <li>1696 Dixon Mary E Mrs © fruit grower</li> <li>1699 Owen Floyd</li> </ul>
<ul> <li>1517 Shadlord Edith M Mis ©</li> <li>1520 Taylor Jay C ©</li> <li>Taylor Roy O</li> <li>1525 Gubbins Robt M</li> <li>1529 Harvey Manning J</li> <li>1540 Bury Richd A ©</li> <li>1548 Riggs Harold W Dr</li> <li>1549 Taylor Ralph E</li> <li>1553 Eckstein Henry C ©</li> <li>Cedar Bend dr (city park) begins</li> <li>1601 Rehberg Carl E</li> <li>1611 Waterman John B ©</li> <li>1628 Lennon Melvin E mkt gdnu</li> <li>1647 Slack E Eliz © nurse</li> <li>1666 Greene Edw B ©</li> <li>1667 Teachworth Wm H ©</li> <li>1673 Harvey Frank J pntr</li> <li>1674 Manwaring Barwise W ©</li> <li>fruit grower</li> <li>1677 Elbanowski Michl L © fruit grower</li> <li>Cook Arkell B</li> <li>City limits</li> <li>1696 Dixon Mary E Mrs © fruit grower</li> <li>1699 Owen Floyd</li> </ul>
<ul> <li>1517 Shadlord Edith M Mis ©</li> <li>1520 Taylor Jay C ©</li> <li>Taylor Roy O</li> <li>1525 Gubbins Robt M</li> <li>1529 Harvey Manning J</li> <li>1540 Bury Richd A ©</li> <li>1548 Riggs Harold W Dr</li> <li>1549 Taylor Ralph E</li> <li>1553 Eckstein Henry C ©</li> <li>Cedar Bend dr (city park) begins</li> <li>1601 Rehberg Carl E</li> <li>1611 Waterman John B ©</li> <li>1628 Lennon Melvin E mkt gdnu</li> <li>1647 Slack E Eliz © nurse</li> <li>1666 Greene Edw B ©</li> <li>1667 Teachworth Wm H ©</li> <li>1673 Harvey Frank J pntr</li> <li>1674 Manwaring Barwise W ©</li> <li>fruit grower</li> <li>1677 Elbanowski Michl L © fruit grower</li> <li>Cook Arkell B</li> <li>City limits</li> <li>1696 Dixon Mary E Mrs © fruit grower</li> <li>1699 Owen Floyd</li> </ul>
<ul> <li>1517 Shadlord Edith M Mis ©</li> <li>1520 Taylor Jay C ©</li> <li>Taylor Roy O</li> <li>1525 Gubbins Robt M</li> <li>1529 Harvey Manning J</li> <li>1540 Bury Richd A ©</li> <li>1548 Riggs Harold W Dr</li> <li>1549 Taylor Ralph E</li> <li>1553 Eckstein Henry C ©</li> <li>Cedar Bend dr (city park) begins</li> <li>1601 Rehberg Carl E</li> <li>1611 Waterman John B ©</li> <li>1628 Lennon Melvin E mkt gdnu</li> <li>1647 Slack E Eliz © nurse</li> <li>1666 Greene Edw B ©</li> <li>1667 Teachworth Wm H ©</li> <li>1673 Harvey Frank J pntr</li> <li>1674 Manwaring Barwise W ©</li> <li>fruit grower</li> <li>1677 Elbanowski Michl L © fruit grower</li> <li>Cook Arkell B</li> <li>City limits</li> <li>1696 Dixon Mary E Mrs © fruit grower</li> <li>1699 Owen Floyd</li> </ul>
<ul> <li>1517 Shadlord Edith M Mis ©</li> <li>1520 Taylor Jay C ©</li> <li>Taylor Roy O</li> <li>1525 Gubbins Robt M</li> <li>1529 Harvey Manning J</li> <li>1540 Bury Richd A ©</li> <li>1548 Riggs Harold W Dr</li> <li>1549 Taylor Ralph E</li> <li>1553 Eckstein Henry C ©</li> <li>Cedar Bend dr (city park) begins</li> <li>1601 Rehberg Carl E</li> <li>1611 Waterman John B ©</li> <li>1628 Lennon Melvin E mkt gdnu</li> <li>1647 Slack E Eliz © nurse</li> <li>1666 Greene Edw B ©</li> <li>1667 Teachworth Wm H ©</li> <li>1673 Harvey Frank J pntr</li> <li>1674 Manwaring Barwise W ©</li> <li>fruit grower</li> <li>1677 Elbanowski Michl L © fruit grower</li> <li>Cook Arkell B</li> <li>City limits</li> <li>1696 Dixon Mary E Mrs © fruit grower</li> <li>1699 Owen Floyd</li> </ul>
<ul> <li>1517 Shadiord Edith M Mis © Taylor Jay C © Taylor Roy O</li> <li>1525 Gubbins Robt M</li> <li>1529 Harvey Manning J</li> <li>1540 Bury Richd A ©</li> <li>1548 Riggs Harold W Dr</li> <li>1549 Taylor Ralph E</li> <li>1553 Eckstein Henry C ©</li> <li>Cedar Bend dr (city park) begins</li> <li>1601 Rehberg Carl E</li> <li>1611 Waterman John B ©</li> <li>1628 Lennon Melvin E mkt gdnu</li> <li>1647 Slack E Eliz © nurse</li> <li>1666 Greene Edw B ©</li> <li>1667 Teachworth Wm H ©</li> <li>1673 Harvey Frank J pntr</li> <li>1674 Manwaring Barwise W © fruit grower</li> <li>1677 Elbanowski Michl L © fruit grower</li> <li>1696 Dixon Mary E Mrs © fruit grower</li> <li>1699 Owen Floyd</li> <li>1703 Passow Wm F ©</li> <li>1723 Passow Fred W jr ©</li> <li>1736 Kempfert Wm J ©</li> <li>1737 Zill Adolph L ©</li> </ul>
<ul> <li>1517 Shadiord Edith M Mis © Taylor Jay C © Taylor Roy O</li> <li>1525 Gubbins Robt M</li> <li>1529 Harvey Manning J</li> <li>1540 Bury Richd A ©</li> <li>1548 Riggs Harold W Dr</li> <li>1549 Taylor Ralph E</li> <li>1553 Eckstein Henry C ©</li> <li>Cedar Bend dr (city park) begins</li> <li>1601 Rehberg Carl E</li> <li>1611 Waterman John B ©</li> <li>1628 Lennon Melvin E mkt gdnu</li> <li>1647 Slack E Eliz © nurse</li> <li>1666 Greene Edw B ©</li> <li>1667 Teachworth Wm H ©</li> <li>1673 Harvey Frank J pntr</li> <li>1674 Manwaring Barwise W ©</li> <li>fruit grower</li> <li>1677 Elbanowski Michl L © fruit grower</li> <li>1696 Dixon Mary E Mrs © fruit grower</li> <li>1699 Owen Floyd</li> <li>1703 Passow Wm F ©</li> <li>1723 Passow Fred W jr ©</li> </ul>

<u>Target</u>	Street
$\checkmark$	

Cross Street

Source Polk's City Directory

BROADWAY ST 1932
Heist Christopher
1210 Cox Sarah Mrs
1211 Hopper Chauncey M
1229 Enkemann Rose Mrs
Bauer Louis C
1230 Voice E Harold
Jones intersects
1300 Zahn Christian J
1305 Winney Phares E
1806 Brooks Chas W
1308 Miller Bert E veterinary
Broadway Dog & Cat Hosp
1309 Dorow Aug W
1312 McCollum Geo L
1314 Fitzgerald Floyd D
1317 Kapp Chas A
1324 Wint Edw H
1327 Rehberg Ernest
1328 Sperbeck Henry V
1404 Battles Frank H landscape
gdnr
1407 Jones Rembert
1410 Smoek Nuel E
1411 Vacant
1417 Ross Edith Mrs
1418 Flickinger Edna Mrs
O'Haro Leo
1422 Eberle Geo J
1423 Kapp Alvena P Mrs
Kapp L Herbert
1426 Pretzer Chas F
1427 Donegan Ellen Mrs
1435 Walworth Frank C

Target Street ✓

-

# BROADWAY ST 1932

1440 N ason Geo
1441 F ttit Paul D
1447 Gates Ellen V Mrs
1448 Apple Leo 1501 Smith Angelia M Mrs
1501 Smith Angelia M Mrs
1500 Apple Hardy K
1509 Stratos Wm trucking
1517 Shadford Edith M Mrs
1520 Taylor Jay C fruit grower
1525 Temple Robt W
1529 Grey Thurlow H
1540 Bury Richd A
1548 Zimmerman Martha Mrs ' 1549 Hoffman Geo F
1553 Eckstein Henry C
Cedar Bend dr begins
1611 Waterman John B
1628 Lennon Melvin E mkt gdnr
1647 Slack Eliz J Mrs
Slack Eliz E nurse
1666 Greene Edw B
Greene Nursery School
1667 Teachworth Wm H
1673 Vacant
1674 Manwaring Barwise W fruit
grower
1677 Elbanowski Michl L fruit
grower 1606 Divor Morris E. Maria
1696 Dixon Mary E Mrs fruit
1699 Passow Fred W
1703 Passow Wm F
1723 Passow Fred W jr
1736 Kampfert Wm J
1737 Munson Frank L
1756 Kessler Clarence F

Broadway Terrace 1504-1506 Broadway Ann Arbor, MI 48105

Inquiry Number: 7055670.4 July 18, 2022

# EDR Historical Topo Map Report with QuadMatch™



6 Armstrong Road, 4th floor Shelton, CT 06484 Toll Free: 800.352.0050 www.edrnet.com

EDR Historical Topo Map Report			
Site Name:	Client Name:		

## Broadway Terrace 1504-1506 Broadway Ann Arbor, MI 48105 EDR Inquiry # 7055670.4

Environmental Consulting Solutions, LLC 523 W. Sunnybrook Drive Royal Oak, MI 48073 Contact: Julie Pratt



EDR Topographic Map Library has been searched by EDR and maps covering the target property location as provided by Environmental Consulting Solutions, LLC were identified for the years listed below. EDR's Historical Topo Map Report is designed to assist professionals in evaluating potential liability on a target property resulting from past activities. EDRs Historical Topo Map Report includes a search of a collection of public and private color historical topographic maps, dating back to the late 1800s.

Search Results:		Coordinates:	
P.O.#	NA	Latitude:	42.292515 42° 17' 33" North
Project:	A108-0016	Longitude:	-83.731641 -83° 43' 54" West
-		UTM Zone:	Zone 17 North
		UTM X Meters:	274802.84
		UTM Y Meters:	4685868.49
		Elevation:	830.12' above sea level
Maps Provid	ded:		
2019	1906		
2017	1904		
2014	1902		
1983			
1978			
1973, 197	5		
1965			
1908			

#### **Disclaimer - Copyright and Trademark Notice**

This Report contains certain information obtained from a variety of public and other sources reasonably available to Environmental Data Resources, Inc. It cannot be concluded from this Report that coverage information for the target and surrounding properties does not exist from other sources. NO WARRANTY EXPRESSED OR IMPLIED, IS MADE WHATSOEVER IN CONNECTION WITH THIS REPORT. ENVIRONMENTAL DATA RESOURCES, INC. SPECIFICALLY DISCLAIMS THE MAKING OF ANY SUCH WARRANTIES, INCLUDING WITHOUT LIMITATION, MERCHANTABILITY OR FITNESS FOR A PARTICULAR USE OR PURPOSE. ALL RISK IS ASSUMED BY THE USER. IN NO EVENT SHALL ENVIRONMENTAL DATA RESOURCES, INC. BE LIABLE TO ANYONE, WHETHER ARISING OUT OF ERRORS OR OMISSIONS, NEGLIGENCE, ACCIDENT OR ANY OTHER CAUSE, FOR ANY LOSS OF DAMAGE, INCLUDING, WITHOUT LIMITATION, SPECIAL, INCIDENTAL, CONSEQUENTIAL, OR EXEMPLARY DAMAGES. ANY LIABILITY ON THE PART OF ENVIRONMENTAL DATA RESOURCES, INC. IS STRICTLY LIMITED TO A REFUND OF THE AMOUNT PAID FOR THIS REPORT. Purchaser accepts this Report "AS IS". Any analyses, estimates, ratings, environmental risk levels or risk codes provided in this Report are provided for illustrative purposes only, and are not intended to provide, nor should they be interpreted as providing any facts regarding, or prediction or forecast of, any environmental risk for any property. Only a Phase I Environmental Site Assessment performed by an environmental professional can provide information regarding the environmental risk for any property. Additionally, the information provide in this Report is not to be construed as legal advice.

Copyright 2022 by Environmental Data Resources, Inc. All rights reserved. Reproduction in any media or format, in whole or in part, of any report or map of Environmental Data Resources, Inc., or its affiliates, is prohibited without prior written permission.

EDR and its logos (including Sanborn and Sanborn Map) are trademarks of Environmental Data Resources, Inc. or its affiliates. All other trademarks used herein are the property of their respective owners.

## **Topo Sheet Key**

This EDR Topo Map Report is based upon the following USGS topographic map sheets.

#### **2019 Source Sheets**





Ann Arbor East 2019 7.5-minute, 24000

Ann Arbor West 2019 7.5-minute, 24000

#### 2017 Source Sheets





Ann Arbor East 2017 7.5-minute, 24000

Ann Arbor West 2017 7.5-minute, 24000

#### 2014 Source Sheets



Ann Arbor East 2014 7.5-minute, 24000



Ann Arbor West 2014 7.5-minute, 24000

#### **1983 Source Sheets**



Ann Arbor East 1983 7.5-minute, 24000 Aerial Photo Revised 1983



Ann Arbor West 1983 7.5-minute, 24000 Aerial Photo Revised 1982

### **Topo Sheet Key**

This EDR Topo Map Report is based upon the following USGS topographic map sheets.

#### **1978 Source Sheets**



Ann Arbor East 1978 7.5-minute, 24000 Aerial Photo Revised 1973

#### 1973, 1975 Source Sheets





Ann Arbor East 1973 7.5-minute, 24000 Aerial Photo Revised 1973

Ann Arbor West 1975 7.5-minute, 24000 Aerial Photo Revised 1975

#### **1965 Source Sheets**



Ann Arbor West 1965 7.5-minute, 24000 Aerial Photo Revised 1964

#### **1908 Source Sheets**



Ann Arbor 1908 30-minute, 125000




Ann Arbor East 1965 7.5-minute, 24000 Aerial Photo Revised 1964

## **Topo Sheet Key**

This EDR Topo Map Report is based upon the following USGS topographic map sheets.

#### **1906 Source Sheets**





Dexter 1906 15-minute, 62500

South Lyon 1906 15-minute, 62500

#### **1904 Source Sheets**



Ann Arbor 1904 30-minute, 125000

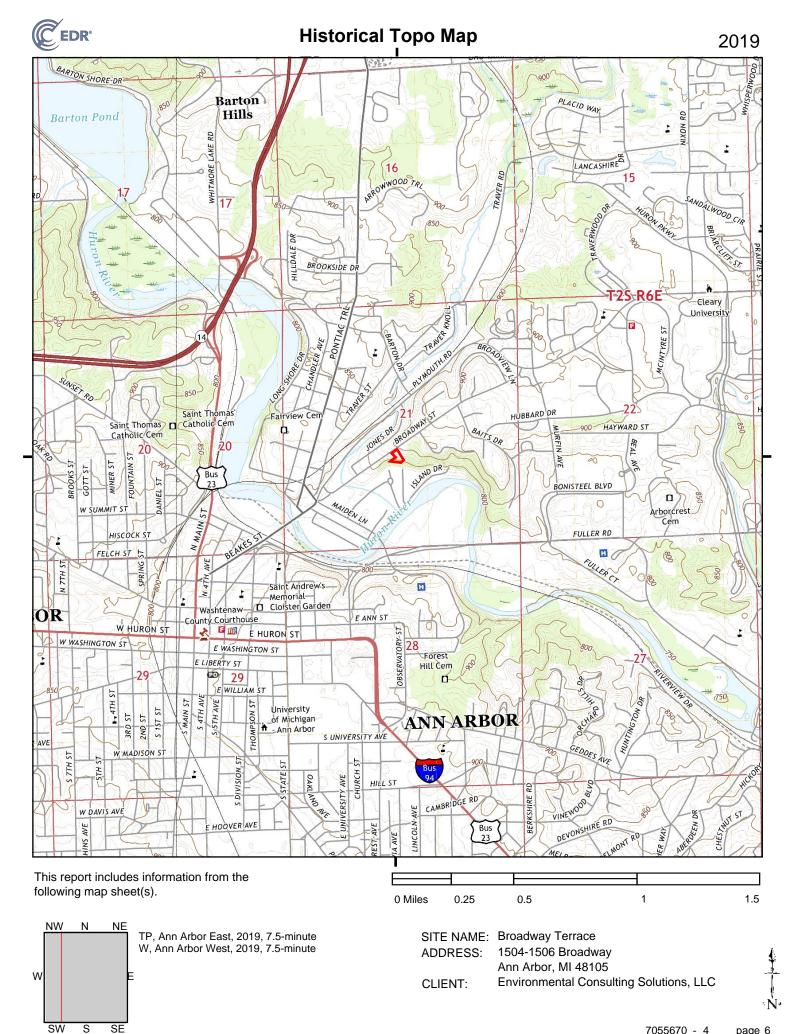
#### **1902 Source Sheets**



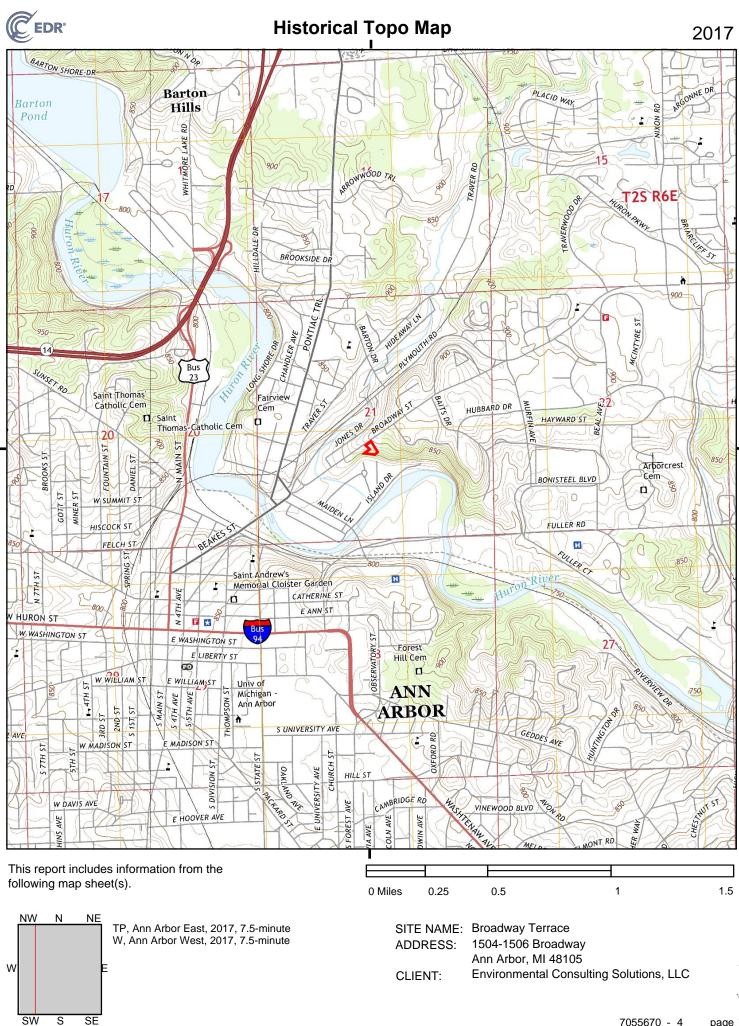
Dexter 1902 15-minute, 62500



South Lyon 1902 15-minute, 62500

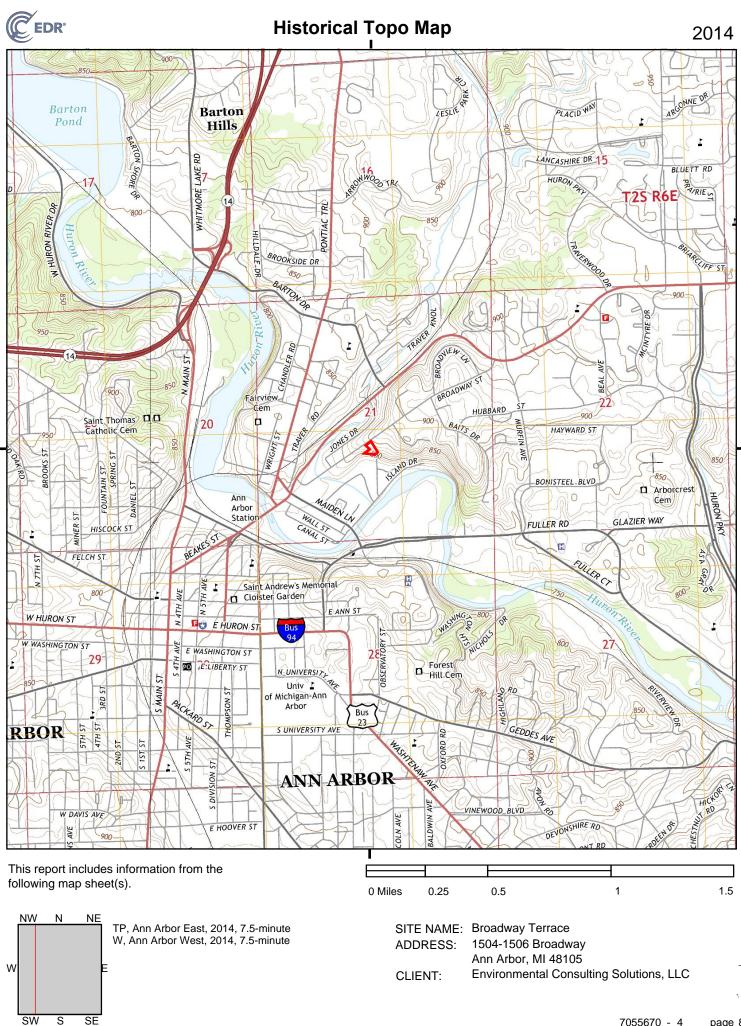


7055670 - 4 page 6

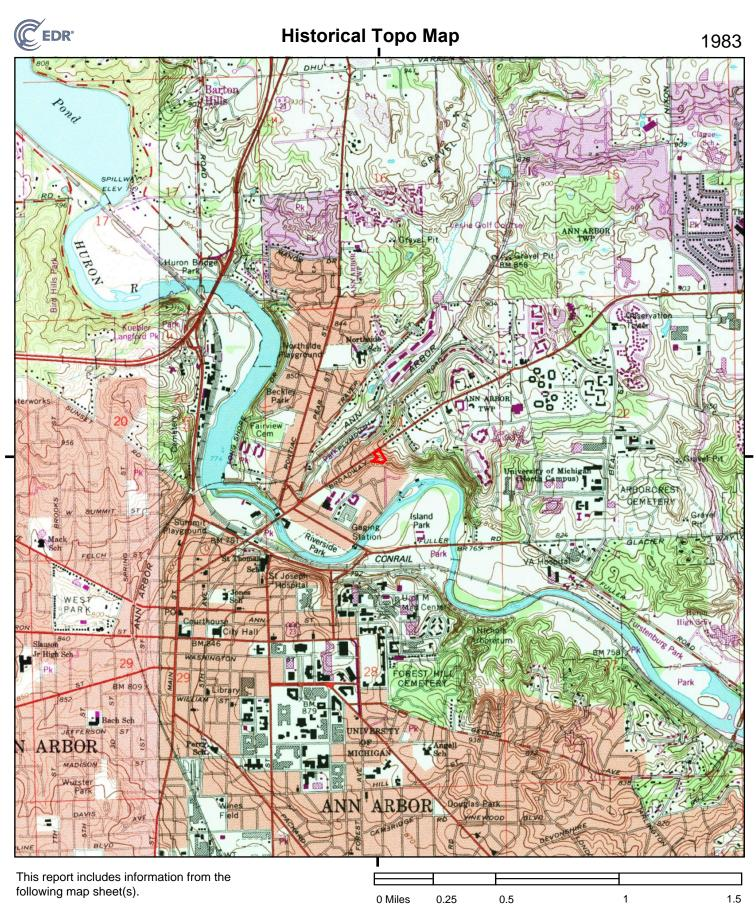


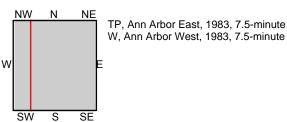
7055670 - 4

page 7

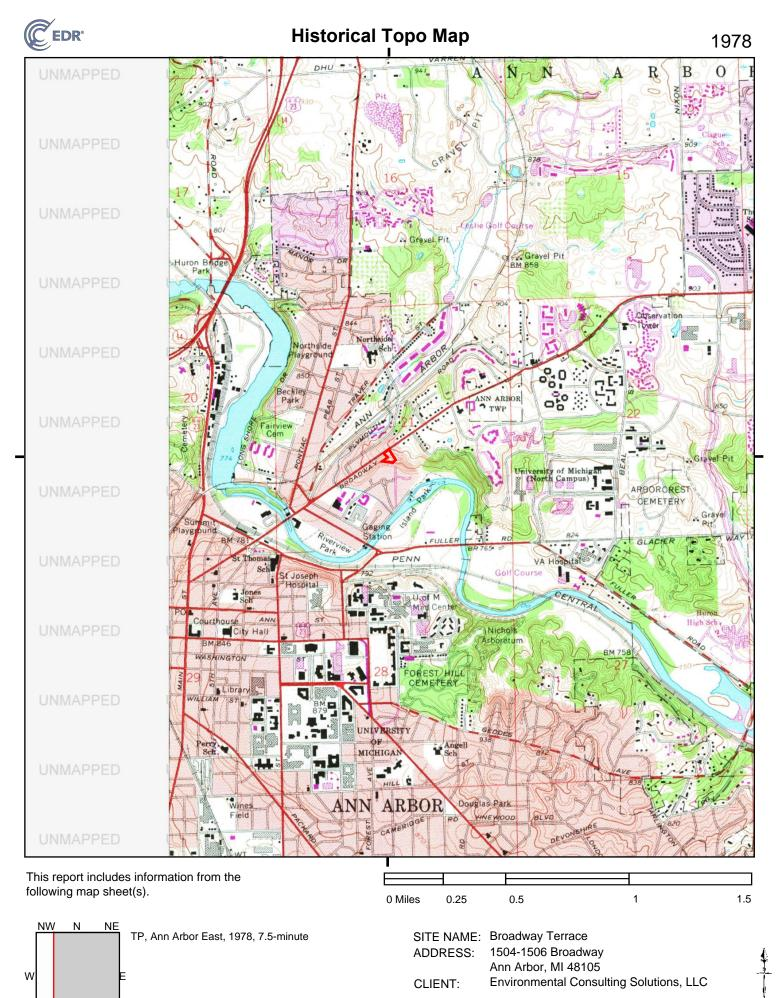


7055670 - 4 page 8









SŴ

S

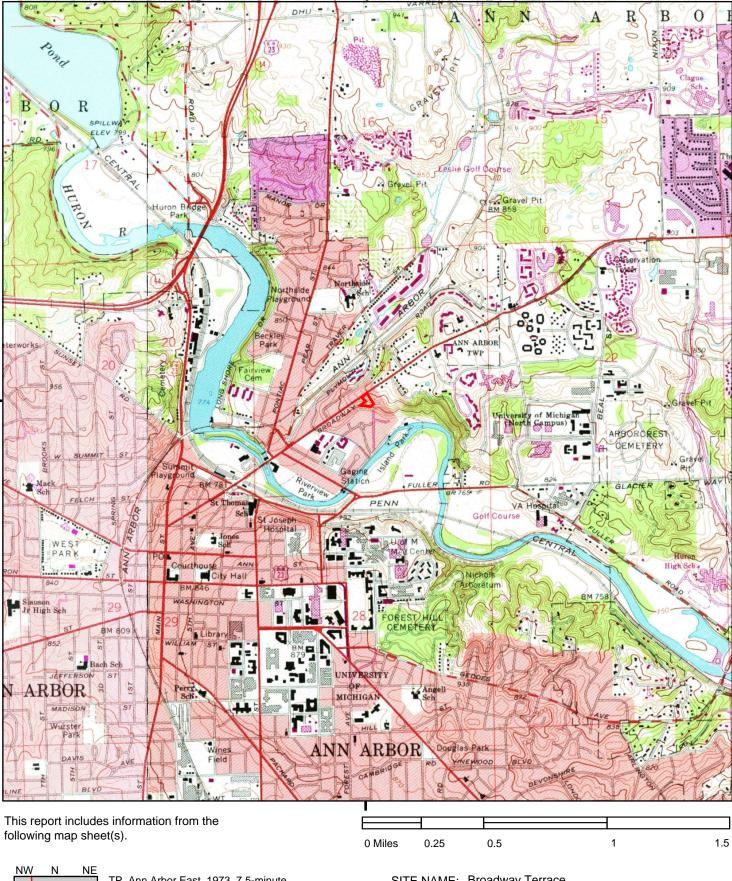
SE

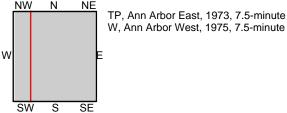
7055670 - 4



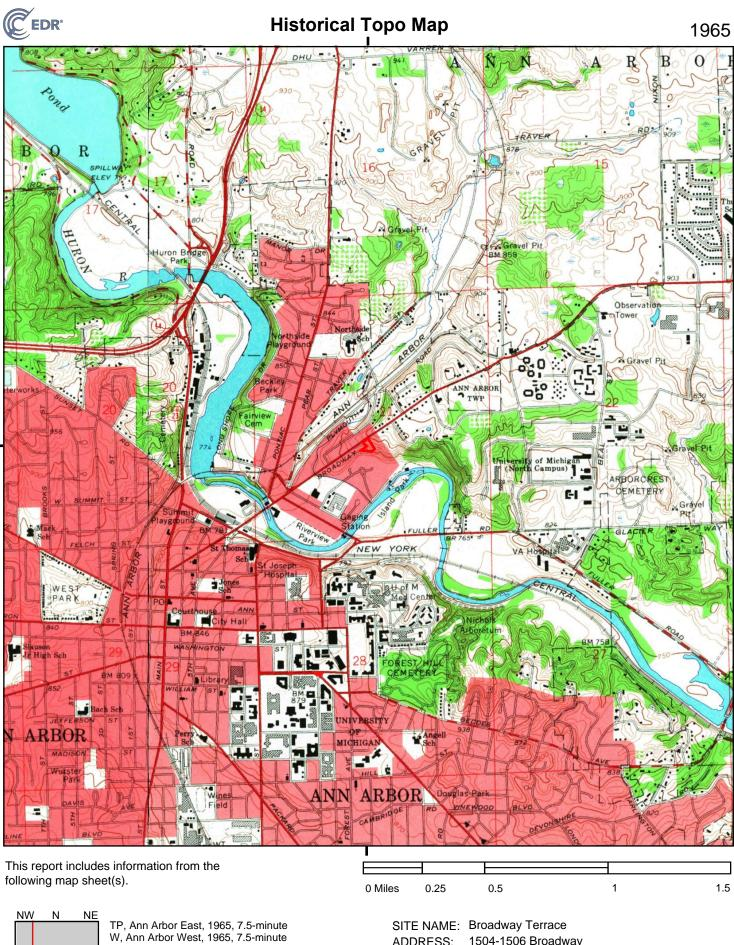
Historical Topo Map

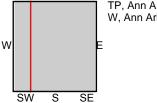
1973, 1975

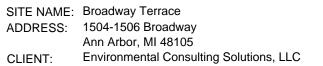


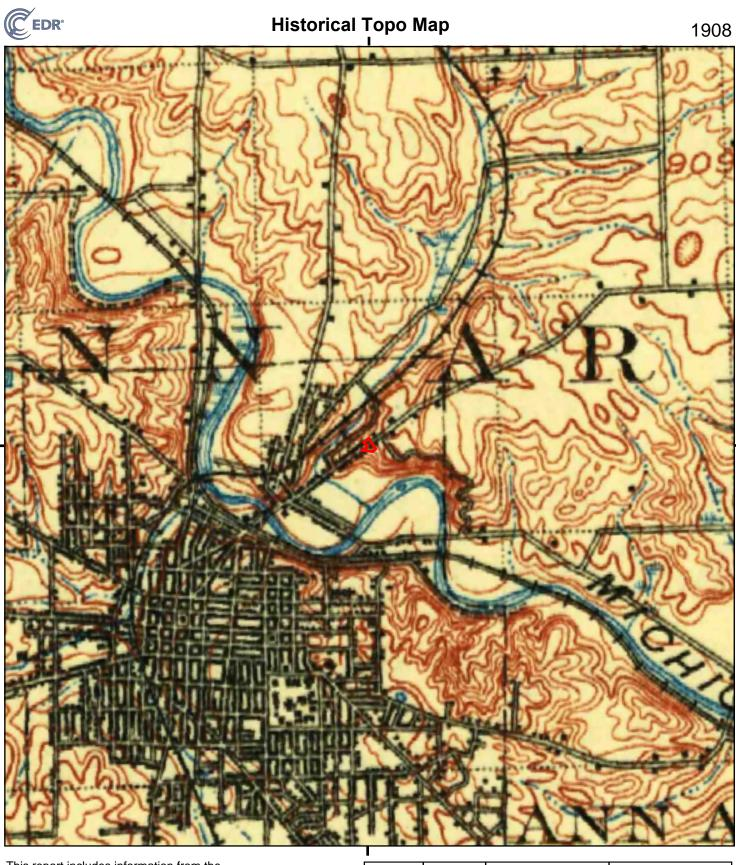










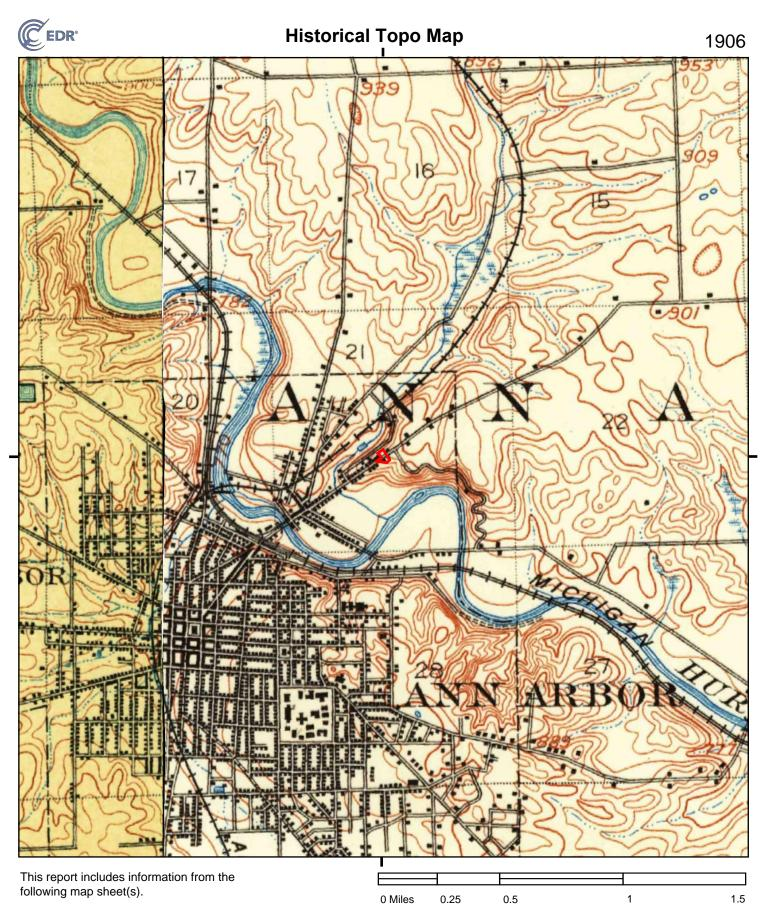


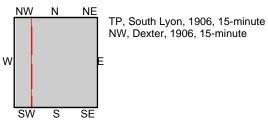
This report includes information from the following map sheet(s). 0.5 1.5 0 Miles 0.25 1 NW Ν NE TP, Ann Arbor, 1908, 30-minute SITE NAME: Broadway Terrace ADDRESS: 1504-1506 Broadway Ann Arbor, MI 48105 W Environmental Consulting Solutions, LLC CLIENT:

SW

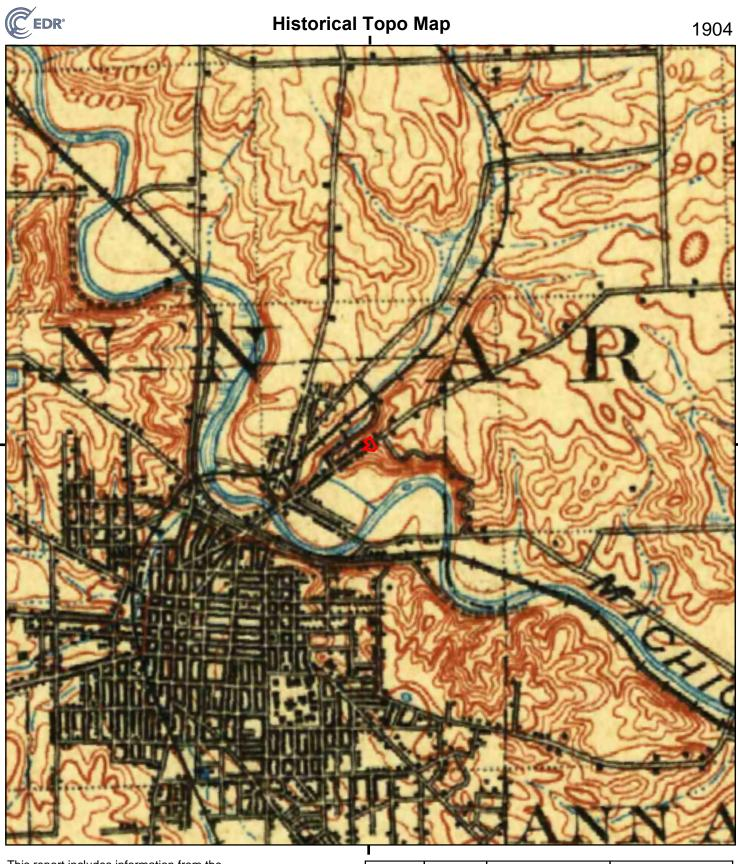
S

SE





SITE NAME:	Broadway Terrace
ADDRESS:	1504-1506 Broadway
	Ann Arbor, MI 48105
CLIENT:	Environmental Consulting Solutions, LLC



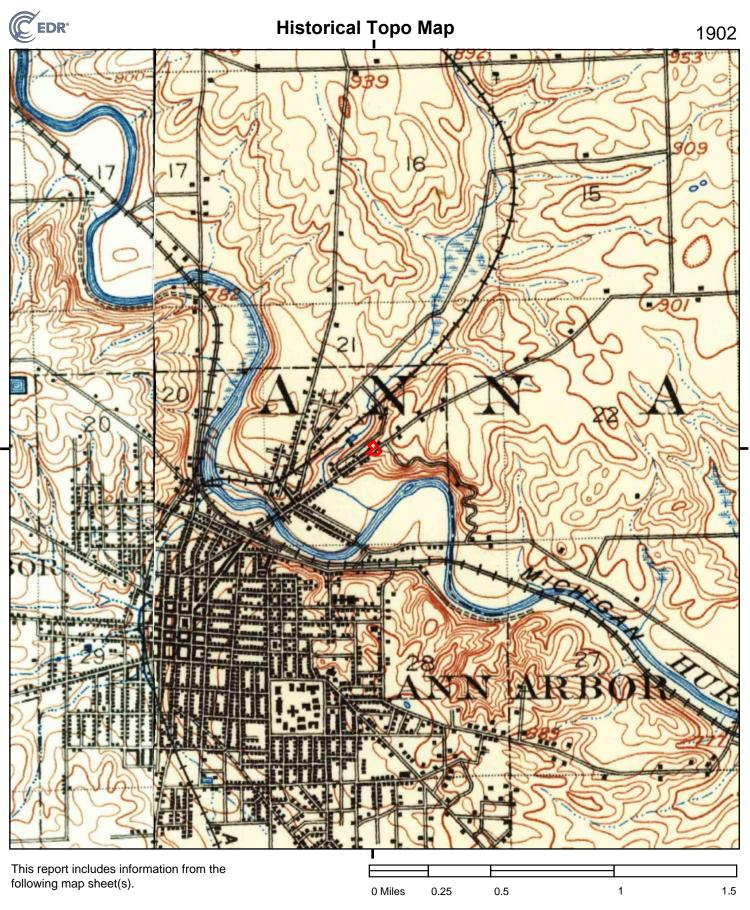
This report includes information from the following map sheet(s). 0.5 1.5 0 Miles 0.25 1 NW Ν NE TP, Ann Arbor, 1904, 30-minute SITE NAME: Broadway Terrace ADDRESS: 1504-1506 Broadway Ann Arbor, MI 48105 Environmental Consulting Solutions, LLC CLIENT:

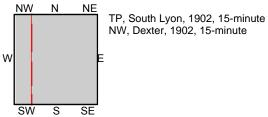
W

SW

S

SE





SITE NAME:	Broadway Terrace
ADDRESS:	1504-1506 Broadway
	Ann Arbor, MI 48105
CLIENT:	Environmental Consulting Solutions, LLC

٠N

**SECTION 10.5** 

**Environmental Database Report** 

# **Broadway Terrace**

1504-1506 Broadway Ann Arbor, MI 48105

Inquiry Number: 7055670.2s July 18, 2022

# The EDR Radius Map<sup>™</sup> Report with GeoCheck®



6 Armstrong Road, 4th floor Shelton, CT 06484 Toll Free: 800.352.0050 www.edrnet.com

# TABLE OF CONTENTS

#### SECTION

#### PAGE

Executive Summary	ES1
Overview Map	2
Detail Map	3
Map Findings Summary	4
Map Findings	8
Orphan Summary	112
Government Records Searched/Data Currency Tracking	GR-1

### **GEOCHECK ADDENDUM**

Physical Setting Source Addendum	A-1
Physical Setting Source Summary	A-2
Physical Setting Source Map	A-8
Physical Setting Source Map Findings	A-9
Physical Setting Source Records Searched	PSGR-1

*Thank you for your business.* Please contact EDR at 1-800-352-0050 with any questions or comments.

#### **Disclaimer - Copyright and Trademark Notice**

This Report contains certain information obtained from a variety of public and other sources reasonably available to Environmental Data Resources, Inc. It cannot be concluded from this Report that coverage information for the target and surrounding properties does not exist from other sources. NO WARRANTY EXPRESSED OR IMPLIED, IS MADE WHATSOEVER IN CONNECTION WITH THIS REPORT. ENVIRONMENTAL DATA RESOURCES, INC. SPECIFICALLY DISCLAIMS THE MAKING OF ANY SUCH WARRANTIES, INCLUDING WITHOUT LIMITATION, MERCHANTABILITY OR FITNESS FOR A PARTICULAR USE OR PURPOSE. ALL RISK IS ASSUMED BY THE USER. IN NO EVENT SHALL ENVIRONMENTAL DATA RESOURCES, INC. BE LIABLE TO ANYONE, WHETHER ARISING OUT OF ERRORS OR OMISSIONS, NEGLIGENCE, ACCIDENT OR ANY OTHER CAUSE, FOR ANY LOSS OF DAMAGE, INCLUDING, WITHOUT LIMITATION, SPECIAL, INCIDENTAL, CONSEQUENTIAL, OR EXEMPLARY DAMAGES. ANY LIABILITY ON THE PART OF ENVIRONMENTAL DATA RESOURCES, INC. IS STRICTLY LIMITED TO A REFUND OF THE AMOUNT PAID FOR THIS REPORT. Purchaser accepts this Report "AS IS". Any analyses, estimates, ratings, environmental risk levels or risk codes provided in this Report are provided for illustrative purposes only, and are not intended to provide, nor should they be interpreted as providing any facts regarding, or prediction or forecast of, any environmental risk for any property. Only a Phase I Environmental St Assessment performed by an environmental professional can provide information regarding the environmental risk for any property. Additionally, the information provided in this Report is not to be construed as legal advice.

Copyright 2020 by Environmental Data Resources, Inc. All rights reserved. Reproduction in any media or format, in whole or in part, of any report or map of Environmental Data Resources, Inc., or its affiliates, is prohibited without prior written permission.

EDR and its logos (including Sanborn and Sanborn Map) are trademarks of Environmental Data Resources, Inc. or its affiliates. All other trademarks used herein are the property of their respective owners.

A search of available environmental records was conducted by Environmental Data Resources, Inc (EDR). The report was designed to assist parties seeking to meet the search requirements of EPA's Standards and Practices for All Appropriate Inquiries (40 CFR Part 312), the ASTM Standard Practice for Environmental Site Assessments (E1527-21), the ASTM Standard Practice for Environmental Site Assessments for Forestland or Rural Property (E 2247-16), the ASTM Standard Practice for Limited Environmental Due Diligence: Transaction Screen Process (E 1528-14) or custom requirements developed for the evaluation of environmental risk associated with a parcel of real estate.

#### TARGET PROPERTY INFORMATION

#### ADDRESS

1504-1506 BROADWAY ANN ARBOR, MI 48105

#### COORDINATES

Latitude (North):	42.2925150 - 42 17 33.05"
Longitude (West):	83.7316410 - 83 43 53.90"
Universal Tranverse Mercator:	Zone 17
UTM X (Meters):	274796.6
UTM Y (Meters):	4685654.5
Elevation:	833 ft. above sea level

#### USGS TOPOGRAPHIC MAP ASSOCIATED WITH TARGET PROPERTY

Target Property Map:	14468119 ANN ARBOR EAST, MI
Version Date:	2019
West Map:	14468121 ANN ARBOR WEST, MI
Version Date:	2019

#### **AERIAL PHOTOGRAPHY IN THIS REPORT**

Portions of Photo from:	20140705
Source:	USDA

#### Target Property Address: 1504-1506 BROADWAY ANN ARBOR, MI 48105

Click on Map ID to see full detail.

MAP ID	SITE NAME	ADDRESS	DATABASE ACRONYMS	RELATIVE ELEVATION	DIST (ft. & mi.) DIRECTION
A1		1327 JONES DR	BEA	Lower	595, 0.113, West
A2	1327 JONES DR	1327 JONES DR	INVENTORY, BEA	Lower	595, 0.113, West
B3	1140 BROADWAY	1140 BROADWAY	US BROWNFIELDS	Lower	1445, 0.274, WSW
C4	MEDICAL CENTER COURT	1005 MAIDEN LANE	INVENTORY	Lower	1556, 0.295, SW
C5	999 MAIDEN LANE	999 MAIDEN LANE	INVENTORY, BEA	Lower	1578, 0.299, SW
<b>B</b> 6	BROADWAY COIN LAUNDR	1120 BROADWAY STREET	BROWNFIELDS, PART 201, INVENTORY, BEA	Lower	1635, 0.310, WSW
B7		1120 BROADWAY	BEA	Lower	1635, 0.310, WSW
B8	LOWERTOWN DEVELOPMEN	923 MAIDEN LN	LUST, UST	Lower	1659, 0.314, SW
<b>B</b> 9		923 MAIDEN LANE	BEA	Lower	1659, 0.314, SW
B10	LOWERTOWN DEVELOPMEN	923 MAIDEN LN	INVENTORY	Lower	1659, 0.314, SW
C11	KELLOGG EYE CENTER	1001 WALL ST	LUST, UST, INVENTORY	Lower	1765, 0.334, SW
D12	MARATHON UNIT #1102	1026 BROADWAY ST	LUST, UST, INVENTORY, WDS	Lower	1951, 0.370, WSW
D13	1031 BROADWAY	1031 BROADWAY	INVENTORY, BEA	Lower	1977, 0.374, WSW
D14	CLARK STORE #2121	1019 BROADWAY ST	LUST, UST, INVENTORY, BEA, WDS	Lower	2093, 0.396, WSW
E15	AMERICAN SUZUKI MOTO	1012 PONTIAC TRL	BEA, WDS	Lower	2107, 0.399, WSW
E16	1012 PONTIAC TRAIL	1012 PONTIAC TRAIL	RCRA-VSQG, US BROWNFIELDS, FINDS, ECHO	Lower	2107, 0.399, WSW
E17	1012 PONTIAC ST	1012 PONTIAC ST	INVENTORY, BEA	Lower	2107, 0.399, WSW
18	COMMERCIAL PROPERTY	990 BROADWAY ST	INVENTORY, BEA	Lower	2277, 0.431, WSW
F19	DTE ENERGY - ANN ARB	982 BROADWAY STREET	AUL	Lower	2357, 0.446, SW
F20	ANN ARBOR SERVICE CE	982 BROADWAY ST	LUST, UST, INVENTORY, Financial Assurance, WDS	Lower	2357, 0.446, SW
21	LESLIE SCIENCE CENTE	1831 TRAVER RD	LUST, UST, INVENTORY, DEL PART 201, WDS	Higher	2658, 0.503, North
22	UNIV OF MICH HOSPITA	FULLER RD.	PART 201, INVENTORY	Higher	2735, 0.518, SSE
23	THE ANN ARBOR GAS CO	BROADWAY STREET	EDR MGP	Lower	2770, 0.525, WSW
24	NORTH CAMPUS SHELL L	1800 PLYMOUTH RD	LUST, UST, AUL, PART 201, INVENTORY, Financial	Higher	3114, 0.590, NE
25	COUNTY OF WASHTENAW	841 BROADWAY ST	BROWNFIELDS, PART 201, INVENTORY, WDS	Lower	3220, 0.610, WSW
G26	CITY GAS WORKS	BEAKES STREET	EDR MGP	Lower	3352, 0.635, WSW
27	HIDEAWAY LANE	2000 AND 2018 TRAVER	INVENTORY, PART 201, BEA	Lower	3526, 0.668, NNE
G28	MICH CON - BEAKES ST	BEAKES STREET & EAST	INVENTORY, PART 201, BEA	Lower	3575, 0.677, WSW
29	UNIVERSITY OF MICH L	WASHINGTON HEIGHTS	PART 201, INVENTORY	Lower	3595, 0.681, SSE
30	DIEHLS AUTO	1771 PLYMOUTH RD	LUST, UST, INVENTORY, PART 201, BEA, WDS	Higher	3709, 0.702, ENE
31	MCKINLEY FOUNDATION	1100 N MAIN ST	INVENTORY, PART 201, WDS	Lower	3979, 0.754, West
32	SHEFFIELD PHARMACEUT	912 N MAIN ST	INVENTORY, PART 201, WDS	Lower	4030, 0.763, WSW
33	1254 N. MAIN/ LOTUS	1254 NORTH MAIN STRE	INVENTORY, PART 201, BEA	Lower	4041, 0.765, WNW
34	ANN ARBOR BEARING &	815 WILDT ST	PART 201, INVENTORY, BEA, WDS	Lower	4585, 0.868, WSW
35	H & K CAMPUS PROPERT	212 - 216 SOUTH STAT	PART 201, INVENTORY	Higher	5200, 0.985, SSW

#### TARGET PROPERTY SEARCH RESULTS

The target property was not listed in any of the databases searched by EDR.

#### DATABASES WITH NO MAPPED SITES

No mapped sites were found in EDR's search of available ("reasonably ascertainable ") government records either on the target property or within the search radius around the target property for the following databases:

#### STANDARD ENVIRONMENTAL RECORDS

#### Lists of Federal NPL (Superfund) sites

NPL	National Priority List
Proposed NPL	Proposed National Priority List Sites
NPL LIENS	

#### Lists of Federal Delisted NPL sites

Delisted NPL\_\_\_\_\_ National Priority List Deletions

#### Lists of Federal sites subject to CERCLA removals and CERCLA orders

FEDERAL FACILITY\_\_\_\_\_\_ Federal Facility Site Information listing SEMS\_\_\_\_\_\_ Superfund Enterprise Management System

#### Lists of Federal CERCLA sites with NFRAP

SEMS-ARCHIVE\_\_\_\_\_ Superfund Enterprise Management System Archive

#### Lists of Federal RCRA facilities undergoing Corrective Action

CORRACTS..... Corrective Action Report

#### Lists of Federal RCRA TSD facilities

RCRA-TSDF..... RCRA - Treatment, Storage and Disposal

#### Lists of Federal RCRA generators

RCRA-LQG	. RCRA - Large Quantity Generators
RCRA-SQG	RCRA - Small Quantity Generators
RCRA-VSQG	RCRA - Very Small Quantity Generators (Formerly Conditionally Exempt Small Quantity
	Generators)

#### Federal institutional controls / engineering controls registries

LUCIS...... Land Use Control Information System

	Engineering Controls Sites List Institutional Controls Sites List
Federal ERNS list	Emergency Response Notification System

#### Lists of state- and tribal hazardous waste facilities

SHWS\_\_\_\_\_\_ This state does not maintain a SHWS list. See the Federal CERCLIS list and Federal NPL list.

SWF/LF..... Solid Waste Facilities Database

#### Lists of state and tribal leaking storage tanks

INDIAN LUST..... Leaking Underground Storage Tanks on Indian Land

#### Lists of state and tribal registered storage tanks

FEMA UST	Underground Storage Tank Listing
	Underground Storage Tank Facility List
AST	
INDIAN UST	Underground Storage Tanks on Indian Land

#### Lists of state and tribal voluntary cleanup sites

INDIAN VCP...... Voluntary Cleanup Priority Listing

#### ADDITIONAL ENVIRONMENTAL RECORDS

#### Local Lists of Landfill / Solid Waste Disposal Sites

SWRCY	_ Recycling Facilities
HIST LF	Inactive Solid Waste Facilities
INDIAN ODI	Report on the Status of Open Dumps on Indian Lands
DEBRIS REGION 9	. Torres Martinez Reservation Illegal Dump Site Locations
ODI	Open Dump Inventory
IHS OPEN DUMPS	Open Dumps on Indian Land

#### Local Lists of Hazardous waste / Contaminated Sites

US HIST CDL	Delisted National Clandestine Laboratory Register
CDL	Clandestine Drug Lab Listing
US CDL	National Clandestine Laboratory Register
PFAS	PFAS Contaminated Sites Listing

#### Local Land Records

LIENS	Lien List
LIENS 2	CERCLA Lien Information

#### **Records of Emergency Release Reports**

HMIRS..... Hazardous Materials Information Reporting System

SPILLS..... Pollution Emergency Alerting System

#### Other Ascertainable Records

	DODA New Oswawstews (Ne Lawyer Dawilstad
RCRA NonGen / NLR	RCRA - Non Generators / No Longer Regulated
	Formerly Used Defense Sites
	Department of Defense Sites
	State Coalition for Remediation of Drycleaners Listing
	. Financial Assurance Information
EPA WATCH LIST	
	2020 Corrective Action Program List
	Toxic Substances Control Act
TRIS	Toxic Chemical Release Inventory System
SSTS	Section 7 Tracking Systems
ROD	Records Of Decision
RMP	Risk Management Plans
RAATS	RCRA Administrative Action Tracking System
PRP	Potentially Responsible Parties
	PCB Activity Database System
ICIS	Integrated Compliance Information System
FTTS	_ FIFRA/ TSCA Tracking System - FIFRA (Federal Insecticide, Fungicide, & Rodenticide
	Act)/TSCA (Toxic Substances Control Act)
MLTS	_ Material Licensing Tracking System
	. Steam-Electric Plant Operation Data
	Coal Combustion Residues Surface Impoundments List
	. PCB Transformer Registration Database
	_ Radiation Information Database
	- FIFRA/TSCA Tracking System Administrative Case Listing
DOT OPS	
	Superfund (CERCLA) Consent Decrees
INDIAN RESERV	
	Formerly Utilized Sites Remedial Action Program
UMTRA	Uranium Mill Tailings Sites
LEAD SMELTERS	Lead Smelter Sites
US AIRS	Aerometric Information Retrieval System Facility Subsystem
US MINES	
ABANDONED MINES	
FINDS	Facility Index System/Facility Registry System
UXO	Unexploded Ordnance Sites
ECHO	- Enforcement & Compliance History Information
DOCKET HWC	- Hazardous Waste Compliance Docket Listing
FUELS PROGRAM	_ EPA Fuels Program Registered Listing
	Permit and Emissions Inventory Data
ASBESTOS.	
COAL ASH	
DRYCLEANERS	
Financial Assurance	- Financial Assurance Information Listing
	Lead Safe Housing Registry
	List of Active NPDES Permits
	Underground Injection Wells Database
WDS	Wasta Data Svetam
	_ Mineral Resources Data System
	- minicial inconditions Data System

#### EDR HIGH RISK HISTORICAL RECORDS

#### EDR Exclusive Records

EDR Hist Auto\_\_\_\_\_ EDR Exclusive Historical Auto Stations

EDR Hist Cleaner...... EDR Exclusive Historical Cleaners

#### EDR RECOVERED GOVERNMENT ARCHIVES

#### Exclusive Recovered Govt. Archives

RGA PART 201	Recovered Government Archive State Hazardous Waste Facilities List
RGA LF	Recovered Government Archive Solid Waste Facilities List
RGA LUST	Recovered Government Archive Leaking Underground Storage Tank

#### SURROUNDING SITES: SEARCH RESULTS

Surrounding sites were identified in the following databases.

Elevations have been determined from the USGS Digital Elevation Model and should be evaluated on a relative (not an absolute) basis. Relative elevation information between sites of close proximity should be field verified. Sites with an elevation equal to or higher than the target property have been differentiated below from sites with an elevation lower than the target property. Page numbers and map identification numbers refer to the EDR Radius Map report where detailed

Page numbers and map identification numbers refer to the EDR Radius Map report where detailed data on individual sites can be reviewed.

Sites listed in **bold italics** are in multiple databases.

Unmappable (orphan) sites are not considered in the foregoing analysis.

#### STANDARD ENVIRONMENTAL RECORDS

#### Lists of state and tribal leaking storage tanks

LUST: The Leaking Underground Storage Tank Incident Reports contain an inventory of reported leaking underground storage tank incidents. The data come from the Department of Environmental Quality's Leaking Underground Storage Tank (LUST) Database.

A review of the LUST list, as provided by EDR, and dated 02/14/2022 has revealed that there are 5 LUST sites within approximately 0.5 miles of the target property.

Lower Elevation	Address	Direction / Distance	Map ID	Page
LOWERTOWN DEVELOPMEN Release Status: Open Substance Release: Unknown Facility Id: 50005325	923 MAIDEN LN	SW 1/4 - 1/2 (0.314 mi.)	B8	47
KELLOGG EYE CENTER Release Status: Closed Substance Release: Unknown Facility Id: 00037808	1001 WALL ST	SW 1/4 - 1/2 (0.334 mi.)	C11	51
MARATHON UNIT #1102 Release Status: Closed Substance Release: Gasoline,Gasoline, Facility Id: 00018158	1026 BROADWAY ST Gasoline,Used Oil	WSW 1/4 - 1/2 (0.370 mi.)	D12	53
CLARK STORE #2121 Release Status: Open Substance Release: Gasoline,Gasoline	1019 BROADWAY ST	WSW 1/4 - 1/2 (0.396 mi.)	D14	61

Facility Id: 00009881

#### ANN ARBOR SERVICE CE Release Status: Closed

Release Status: Closed Substance Release: Gasoline Facility Id: 00010778 982 BROADWAY ST

SW 1/4 - 1/2 (0.446 mi.)

F20 81

#### State and tribal institutional control / engineering control registries

AUL: A listing of sites with institutional and/or engineering controls in place.

A review of the AUL list, as provided by EDR, and dated 02/24/2022 has revealed that there is 1 AUL site within approximately 0.5 miles of the target property.

Lower Elevation	Address	Direction / Distance	Map ID	Page
DTE ENERGY - ANN ARB	982 BROADWAY STREET	SW 1/4 - 1/2 (0.446 mi.)	F19	80

#### Lists of state and tribal brownfield sites

BROWNFIELDS: Brownfields and USTfield Site Database.

A review of the BROWNFIELDS list, as provided by EDR, has revealed that there is 1 BROWNFIELDS site within approximately 0.5 miles of the target property.

Lower Elevation	Address	Direction / Distance	Map ID	Page
BROADWAY COIN LAUNDR	1120 BROADWAY STREET	WSW 1/4 - 1/2 (0.310 mi.)	B6	33
Database: BROWNFIELDS, Date of Gover	rnment Version: 01/15/2016			
Ernie Id Number: 81000497				

#### ADDITIONAL ENVIRONMENTAL RECORDS

#### Local Brownfield lists

US BROWNFIELDS: The EPA's listing of Brownfields properties from the Cleanups in My Community program, which provides information on Brownfields properties for which information is reported back to EPA, as well as areas served by Brownfields grant programs.

A review of the US BROWNFIELDS list, as provided by EDR, and dated 02/23/2022 has revealed that there are 2 US BROWNFIELDS sites within approximately 0.5 miles of the target property.

Lower Elevation	Address	Direction / Distance	Map ID	Page
1140 BROADWAY ACRES property ID: 239177 Cleanup Completion Date: -	1140 BROADWAY	WSW 1/4 - 1/2 (0.274 mi.)	B3	9
1012 PONTIAC TRAIL	1012 PONTIAC TRAIL	WSW 1/4 - 1/2 (0.399 mi.)	E16	69

ACRES property ID: 12395 Cleanup Completion Date: -Cleanup Completion Date: 8/1/2004

#### Local Lists of Hazardous waste / Contaminated Sites

PART 201: A Part 201 Listed site is a location that has been evaluated and scored by the DEQ using the Part 201 scoring model. The location is or includes a "facility" as defined by Part 201, where there has been a release of a hazardous substance(s) in excess of the Part 201 residential criteria, and/or where corrective actions have not been completed under Part 201 to meet the applicable cleanup criteria for unrestricted residential use. The Part 201 List does not include all of the sites of contamination that are subject to regulation under Part 201 because owners are not required to inform the DEQ about the sites and can pursue cleanup independently. Sites of environmental contamination that are not known to DEQ are not on the list, nor are sites with releases that resulted in low environmental impact.

A review of the PART 201 list, as provided by EDR, and dated 10/01/2013 has revealed that there are 13 PART 201 sites within approximately 1 mile of the target property.

Equal/Higher Elevation	Address	Direction / Distance	Map ID	Page
UNIV OF MICH HOSPITA Facility Status: Interim Response in prog Facility ID: 81000041	FULLER RD. Iress	SSE 1/2 - 1 (0.518 mi.)	22	86
NORTH CAMPUS SHELL L Facility Status: See Leaking Undergroun Facility ID: 81000126	1800 PLYMOUTH RD d Storage Tank Site Database	NE 1/2 - 1 (0.590 mi.)	24	87
DIEHLS AUTO Facility Status: Inactive - no actions take Facility ID: 81000412	1771 PLYMOUTH RD n to address contamination	ENE 1/2 - 1 (0.702 mi.)	30	102
H & K CAMPUS PROPERT Facility Status: Evaluation conducted Facility ID: 81000543	212 - 216 SOUTH STAT	SSW 1/2 - 1 (0.985 mi.)	35	110
Lower Elevation	Address	Direction / Distance	Map ID	Page
<b>BROADWAY COIN LAUNDR</b> Facility Status: Evaluation conducted Facility ID: 81000497	1120 BROADWAY STREET	WSW 1/4 - 1/2 (0.310 mi.)	B6	33
COUNTY OF WASHTENAW Facility Status: Interim Response in prog Facility ID: 81000025	841 BROADWAY ST press	WSW 1/2 - 1 (0.610 mi.)	25	94
HIDEAWAY LANE Facility Status: Evaluation conducted Facility ID: 81000542	2000 AND 2018 TRAVER	NNE 1/2 - 1 (0.668 mi.)	27	95
MICH CON - BEAKES ST Facility Status: Interim Response in prog Facility ID: 81000024	BEAKES STREET & EAST press	WSW 1/2 - 1 (0.677 mi.)	G28	96
UNIVERSITY OF MICH L Facility Status: Interim Response in prog Facility ID: 81000043	WASHINGTON HEIGHTS press	SSE 1/2 - 1 (0.681 mi.)	29	101
MCKINLEY FOUNDATION	1100 N MAIN ST	W 1/2 - 1 (0.754 mi.)	31	105

Facility Status: Interim Response in prog Facility ID: 81000093	ress			
SHEFFIELD PHARMACEUT Facility Status: Interim Response in prog Facility ID: 81000094	912 N MAIN ST ress	WSW 1/2 - 1 (0.763 mi.)	32	106
1254 N. MAIN/ LOTUS Facility Status: Evaluation conducted Facility ID: 81000547	1254 NORTH MAIN STRE	WNW 1/2 - 1 (0.765 mi.)	33	107
ANN ARBOR BEARING & Facility Status: Evaluation conducted Facility ID: 81000560	815 WILDT ST	WSW 1/2 - 1 (0.868 mi.)	34	109

INVENTORY: The Inventory of Facilities has three data sources: Facilities under Part 201, Environmental Remediation, of the Natural Resources and Environmental Protection Act, 1994 PA 451, as amended (NREPA) identified through state funded or private party response activities (Projects); Facilities under Part 213, Leaking Underground Storage Tanks of the NREPA; and Facilities identified through submittals of Baseline Environmental Assessments (BEA) submitted pursuant to Part 201 or Part 213 of the NREPA. The Part 201 Projects Inventory does not include all of the facilities that are subject to regulation under Part 201 because owners are not required to inform the Department of Environmental Quality (DEQ) about the facilities and can pursue cleanup independently. Facilities that are not known to DEQ are not on the Inventory, nor are locations with releases that resulted in low environmental impact. Part 213 facilities listed here may have more than one release; a list of releases for which corrective actions have been completed and list of releases for which corrective action has not been completed is located on the Leaking Underground Storage Tanks Site Search webpage. The DEQ may or may not have reviewed and concurred with the conclusion that the corrective actions described in a closure report meets criteria. A BEA is a document that new or prospective property owners/operations disclose to the DEQ identifying the property as a facility pursuant to Part 201 and Part 213. The Inventory of BEA Facilities overlaps in part with the Part 201 Projects facilities and Part 213 facilities. There may be more than one BEA for each facility.

A review of the INVENTORY list, as provided by EDR, and dated 01/19/2022 has revealed that there are 12 INVENTORY sites within approximately 0.5 miles of the target property.

Lower Elevation	Address	Direction / Distance	Map ID	Page
<b>1327 JONES DR</b> Facility ID: 81000691	1327 JONES DR	W 0 - 1/8 (0.113 mi.)	A2	8
MEDICAL CENTER COURT Facility ID: 81000621	1005 MAIDEN LANE	SW 1/4 - 1/2 (0.295 mi.)	C4	31
999 MAIDEN LANE Facility ID: 81000856	999 MAIDEN LANE	SW 1/4 - 1/2 (0.299 mi.)	C5	31
BROADWAY COIN LAUNDR Facility ID: 81000497	1120 BROADWAY STREET	WSW 1/4 - 1/2 (0.310 mi.)	B6	33
LOWERTOWN DEVELOPMEN Facility ID: 50005325	923 MAIDEN LN	SW 1/4 - 1/2 (0.314 mi.)	B10	50
KELLOGG EYE CENTER Facility ID: 37808	1001 WALL ST	SW 1/4 - 1/2 (0.334 mi.)	C11	51
MARATHON UNIT #1102 Facility ID: 18158	1026 BROADWAY ST	WSW 1/4 - 1/2 (0.370 mi.)	D12	53
1031 BROADWAY Facility ID: 81000912	1031 BROADWAY	WSW 1/4 - 1/2 (0.374 mi.)	D13	60
CLARK STORE #2121	1019 BROADWAY ST	WSW 1/4 - 1/2 (0.396 mi.)	D14	61

Facility ID: 9881			
1012 PONTIAC ST Facility ID: 81000674	1012 PONTIAC ST	WSW 1/4 - 1/2 (0.399 mi.) E17	78
COMMERCIAL PROPERTY Facility ID: 81000854	990 BROADWAY ST	WSW 1/4 - 1/2 (0.431 mi.) 18	79
ANN ARBOR SERVICE CE Facility ID: 10778 Facility ID: 81000617	982 BROADWAY ST	SW 1/4 - 1/2 (0.446 mi.) F20	81

DEL PART 201: A deleted site has been removed from the Part 201 List because information known to the DEQ at the time of the evaluation does not support inclusion on the Part 201 List. This designation is often applied to sites where changes in cleanup criteria resulted in a determination that the site no longer exceeds any applicable cleanup criterion. A delisted site has been removed from the Part 201 List because response actions have reduced the levels of contaminants to concentrations which meet or are below the criteria for unrestricted residential use.

A review of the DEL PART 201 list, as provided by EDR, and dated 08/01/2013 has revealed that there is 1 DEL PART 201 site within approximately 1 mile of the target property.

Equal/Higher Elevation	Address	Direction / Distance	Map ID	Page
LESLIE SCIENCE CENTE	1831 TRAVER RD	N 1/2 - 1 (0.503 mi.)	21	84
Facility Id: 81000135				

#### Other Ascertainable Records

BEA: A BEA is a document that new or prospective property owners/operations disclose to the DEQ identifying the property as a facility pursuant to Part 201 and Part 213. The Inventory of BEA Facilities overlaps in part with the Part 201 Projects facilities and Part 213 facilities. There may be more than one BEA for each facility.

A review of the BEA list, as provided by EDR, and dated 04/04/2022 has revealed that there are 11 BEA sites within approximately 0.5 miles of the target property.

Lower Elevation	Address	Direction / Distance	Map ID	Page
Not reported	1327 JONES DR	W 0 - 1/8 (0.113 mi.)	A1	8
1327 JONES DR	1327 JONES DR	W 0 - 1/8 (0.113 mi.)	A2	8
999 MAIDEN LANE	999 MAIDEN LANE	SW 1/4 - 1/2 (0.299 mi.)	C5	31
BROADWAY COIN LAUNDR	1120 BROADWAY STREET	WSW 1/4 - 1/2 (0.310 mi.)	B6	33
Not reported	1120 BROADWAY	WSW 1/4 - 1/2 (0.310 mi.)	B7	46
Not reported	923 MAIDEN LANE	SW 1/4 - 1/2 (0.314 mi.)	B9	49
1031 BROADWAY	1031 BROADWAY	WSW 1/4 - 1/2 (0.374 mi.)	D13	60
CLARK STORE #2121	1019 BROADWAY ST	WSW 1/4 - 1/2 (0.396 mi.)	D14	61
AMERICAN SUZUKI MOTO	1012 PONTIAC TRL	WSW 1/4 - 1/2 (0.399 mi.)	E15	68
1012 PONTIAC ST	1012 PONTIAC ST	WSW 1/4 - 1/2 (0.399 mi.)	E17	78
COMMERCIAL PROPERTY	990 BROADWAY ST	WSW 1/4 - 1/2 (0.431 mi.)	18	79

# **EXECUTIVE SUMMARY**

#### EDR HIGH RISK HISTORICAL RECORDS

#### **EDR Exclusive Records**

EDR MGP: The EDR Proprietary Manufactured Gas Plant Database includes records of coal gas plants (manufactured gas plants) compiled by EDR's researchers. Manufactured gas sites were used in the United States from the 1800's to 1950's to produce a gas that could be distributed and used as fuel. These plants used whale oil, rosin, coal, or a mixture of coal, oil, and water that also produced a significant amount of waste. Many of the byproducts of the gas production, such as coal tar (oily waste containing volatile and non-volatile chemicals), sludges, oils and other compounds are potentially hazardous to human health and the environment. The byproduct from this process was frequently disposed of directly at the plant site and can remain or spread slowly, serving as a continuous source of soil and groundwater contamination.

A review of the EDR MGP list, as provided by EDR, has revealed that there are 2 EDR MGP sites within approximately 1 mile of the target property.

Lower Elevation	Address	Direction / Distance	Map ID	Page
THE ANN ARBOR GAS CO	BROADWAY STREET	WSW 1/2 - 1 (0.525 mi.)	23	87
CITY GAS WORKS	BEAKES STREET	WSW 1/2 - 1 (0.635 mi.)	G26	95

# **EXECUTIVE SUMMARY**

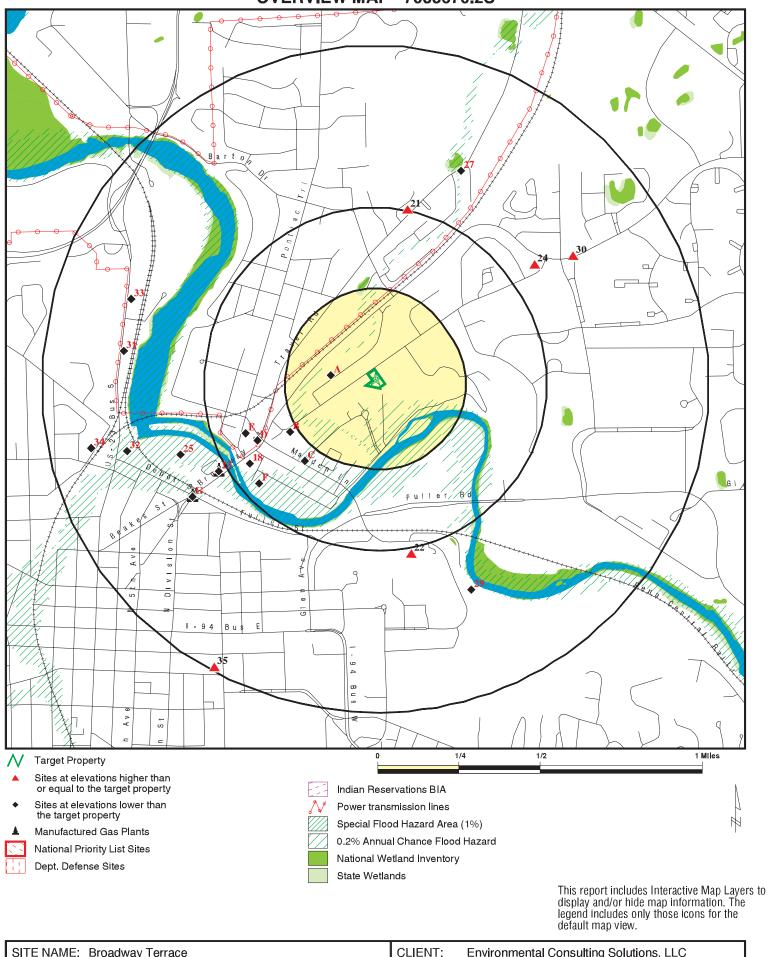
Due to poor or inadequate address information, the following sites were not mapped. Count: 4 records.

Site Name

MICHIGAN CONSOLIDATED COAL PLT #1 BROADWAY PARK WEST BROADWAY COIN LAUNDRY MICH CON BROADWAY ST Database(s)

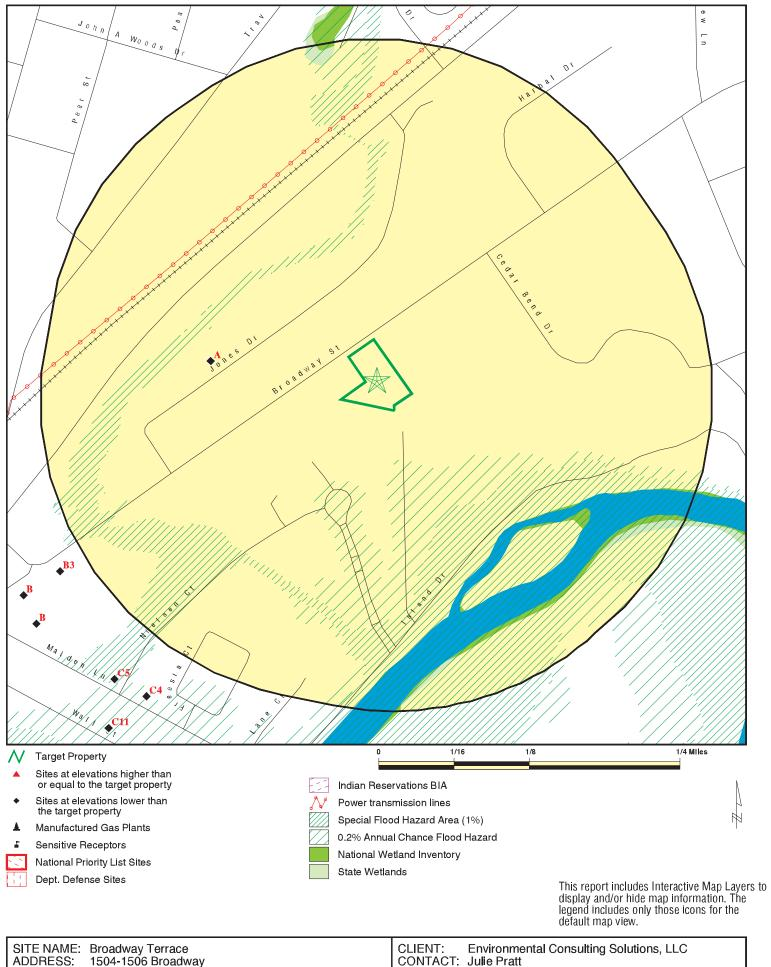
SEMS-ARCHIVE FINDS BEA RGA PART 201

**OVERVIEW MAP - 7055670.2S** 



ADDRESS:	1504-1506 Broadway	CONTACT: INQUIRY #:	

**DETAIL MAP - 7055670.2S** 



DDRESS:	1504-1506 Broadway Ann Arbor MI 48105	CONTACT: INQUIRY #:	
		Copyrig	ght © 2022 EDR, Inc. © 2015 TomTom Rel. 2015.

Database	Search Distance (Miles)	Target Property	< 1/8	1/8 - 1/4	1/4 - 1/2	1/2 - 1	> 1	Total Plotted
STANDARD ENVIRONMEN	TAL RECORDS							
Lists of Federal NPL (Su	ıperfund) site	s						
NPL Proposed NPL NPL LIENS	1.000 1.000 1.000		0 0 0	0 0 0	0 0 0	0 0 0	NR NR NR	0 0 0
Lists of Federal Delisted	d NPL sites							
Delisted NPL	1.000		0	0	0	0	NR	0
Lists of Federal sites su CERCLA removals and		ers						
FEDERAL FACILITY SEMS	0.500 0.500		0 0	0 0	0 0	NR NR	NR NR	0 0
Lists of Federal CERCL	A sites with N	FRAP						
SEMS-ARCHIVE	0.500		0	0	0	NR	NR	0
Lists of Federal RCRA for undergoing Corrective J								
CORRACTS	1.000		0	0	0	0	NR	0
Lists of Federal RCRA 1	SD facilities							
RCRA-TSDF	0.500		0	0	0	NR	NR	0
Lists of Federal RCRA g	enerators							
RCRA-LQG RCRA-SQG RCRA-VSQG	0.250 0.250 0.250		0 0 0	0 0 0	NR NR NR	NR NR NR	NR NR NR	0 0 0
Federal institutional con engineering controls re								
LUCIS US ENG CONTROLS US INST CONTROLS	0.500 0.500 0.500		0 0 0	0 0 0	0 0 0	NR NR NR	NR NR NR	0 0 0
Federal ERNS list								
ERNS	0.001		0	NR	NR	NR	NR	0
Lists of state- and tribal hazardous waste faciliti								
SHWS	1.000		0	0	0	0	NR	0
Lists of state and tribal and solid waste disposa								
SWF/LF	0.500		0	0	0	NR	NR	0
Lists of state and tribal	leaking storag	ge tanks						
LUST	0.500		0	0	5	NR	NR	5

Database	Search Distance (Miles)	Target Property	< 1/8	1/8 - 1/4	1/4 - 1/2	1/2 - 1	> 1	Total Plotted
INDIAN LUST	0.500		0	0	0	NR	NR	0
Lists of state and tribal	registered sto	orage tanks						
FEMA UST UST AST INDIAN UST	0.250 0.250 0.250 0.250		0 0 0 0	0 0 0 0	NR NR NR NR	NR NR NR NR	NR NR NR NR	0 0 0 0
State and tribal instituti control / engineering co		es						
AUL	0.500		0	0	1	NR	NR	1
Lists of state and tribal	voluntary clea	anup sites						
INDIAN VCP	0.500		0	0	0	NR	NR	0
Lists of state and tribal	brownfield sit	tes						
BROWNFIELDS	0.500		0	0	1	NR	NR	1
ADDITIONAL ENVIRONME	NTAL RECORD	<u>s</u>						
Local Brownfield lists								
US BROWNFIELDS	0.500		0	0	2	NR	NR	2
Local Lists of Landfill / Waste Disposal Sites	Solid							
SWRCY HIST LF INDIAN ODI DEBRIS REGION 9 ODI IHS OPEN DUMPS	0.500 0.500 0.500 0.500 0.500 0.500		0 0 0 0 0	0 0 0 0 0	0 0 0 0 0	NR NR NR NR NR	NR NR NR NR NR	0 0 0 0 0
Local Lists of Hazardou Contaminated Sites	is waste /							
US HIST CDL PART 201 INVENTORY CDL DEL PART 201 US CDL PFAS	0.001 1.000 0.500 0.001 1.000 0.001 0.500		0 0 1 0 0 0 0	NR 0 NR 0 NR 0	NR 1 NR 0 NR 0	NR 12 NR NR 1 NR NR	NR NR NR NR NR NR	0 13 12 0 1 0 0
Local Land Records								
LIENS LIENS 2	0.001 0.001		0 0	NR NR	NR NR	NR NR	NR NR	0 0
Records of Emergency	Release Repo	orts						
HMIRS SPILLS	0.001 0.001		0 0	NR NR	NR NR	NR NR	NR NR	0 0
Other Ascertainable Re	cords							
RCRA NonGen / NLR	0.250		0	0	NR	NR	NR	0

Database	Search Distance (Miles)	Target Property	< 1/8	1/8 - 1/4	1/4 - 1/2	1/2 - 1	> 1	Total Plotted
Database FUDS DOD SCRD DRYCLEANERS US FIN ASSUR EPA WATCH LIST 2020 COR ACTION TSCA TRIS SSTS ROD RMP RAATS PRP PADS ICIS FTTS MLTS COAL ASH DOE COAL ASH DOE COAL ASH EPA PCB TRANSFORMER RADINFO HIST FTTS DOT OPS CONSENT INDIAN RESERV FUSRAP UMTRA LEAD SMELTERS US AIRS US MINES ABANDONED MINES FINDS UXO ECHO DOCKET HWC FUELS PROGRAM AIRS ASBESTOS BEA COAL ASH DRYCLEANERS Financial Assurance LEAD NPDES UIC WDS MINES MRDS			< 1/8 0 0 0 0 0 0 0 0 0 0 0 0 0	1/8 - 1/4 0 0 0 NR 0 NR 0 NR NR NR NR NR 0 NR 0 N	1/4 - 1/2 0 0 0 NR NR NR O NR NR N	1/2 - 1 0 0 NR NR NR 0 R R R R R R R R R R R R R	> 1 NRR R R R R R R R R R R R R R R R R R R	
EDR HIGH RISK HISTORICAL RECORDS								
EDR Exclusive Records EDR MGP	1.000		0	0	0	2	NR	2
				5	C C	_		

Database	Search Distance (Miles)	Target Property	< 1/8	1/8 - 1/4	1/4 - 1/2	1/2 - 1	> 1	Total Plotted
EDR Hist Auto EDR Hist Cleaner	0.125 0.125		0 0	NR NR	NR NR	NR NR	NR NR	0 0
EDR RECOVERED GOVERNMENT ARCHIVES								
Exclusive Recovered Go	vt. Archives							
RGA PART 201 RGA LF RGA LUST	0.001 0.001 0.001		0 0 0	NR NR NR	NR NR NR	NR NR NR	NR NR NR	0 0 0
- Totals		0	3	0	30	15	0	48

# NOTES:

TP = Target Property

NR = Not Requested at this Search Distance

Sites may be listed in more than one database

Database(s)

EDR ID Number EPA ID Number

A1 West < 1/8 0.113 mi.	1327 JONES DR ANN ARBOR TOWNSHIP, MI		BEA	S105768054 N/A
595 ft.	Site 1 of 2 in cluster A			
Relative: Lower Actual: 798 ft.	BEA: Name: Address: City,State,Zip: Secondary Address: BEA Number: District: Date Received: Submitter Name: Petition Determination: Petition Determination: Petition Disclosure: Category: Determination 20107A: Reviewer: Division Assigned: Location ID: Submittal Type: Submittal Type: Submittal Type: Submittal Number: Approval Status: Date Submitted: Date Completed: Township: Work Unit: Comments: Organization: Contact: Contact Type:	Not reported 1327 JONES DR ANN ARBOR TOWNSHIP, MI Not reported 22 Jackson 03/29/1996 Douglas L. Smith & Carol Ann Smith Affirmed 1 N Pending temppm ERD Not reported Not reported		
A2 West < 1/8 0.113 mi.	1327 JONES DR 1327 JONES DR WASHTENAW (County), MI 48105		INVENTORY BEA	S127498712 N/A
595 ft.	Site 2 of 2 in cluster A			
Relative:	INVENTORY:			
Lower Actual: 798 ft.	Name:1327 JONES DRAddress:1327 JONES DRCity,State,Zip:MI 48105Township:Not reportedDistrict:JacksonData Source:Risks Not DeterminedLocation ID:75746Lust Name:Not reportedRegulatory Progra2001Release Status:Not reportedProject Manager:Tiernan, GeraldLatitude:42.2939Longitude:-83.7319			
	BEA: Name:	1327 JONES DR		
	Address:	1327 JONES DR		
			TC70	)55670.2s Page

Database(s)

EDR ID Number **EPA ID Number** 

S127498712

#### 1327 JONES DR (Continued)

City,State,Zip: Secondary Address: BEA Number: District: Date Received: Submitter Name: Petition Determination: Petition Disclosure: Category: Determination 20107A: Reviewer: Division Assigned: Location ID: Submittal Type: Submittal Number: Approval Status: Workflow Status: Date Submitted: Date Completed: Township: Work Unit: Comments: Organization: Contact: Contact Type:

MI 48105 Not reported Not reported Not reported 03/29/1996 Not reported 81000691 **Baseline Environmental Assessment** P199600022JK **RRD** Received Submitted 2004-01-31 07:29:04 Not reported Not reported Jackson RECORD MANAGER Douglas L. Smith & Carol Ann Smith Robert F. Wally Submitter Contact

US BROWNFIELDS	1025441940
	N/A

B3 WSW 1/4-1/2 0.274 m	1140 BROADWAY 1140 BROADWAY ANN ARBOR, MI 48105 i	US BROWNFIELDS	10254419 N/A
1445 ft.			
Relative Lower Actual: 772 ft.	Name:	1140 BROADWAY 1140 BROADWAY ANN ARBOR, MI 48105 Downriver Community Conference Assessment - 6.41 42.289821 -83.736438 - - Former Use: Dry cleaner with several releases - 239177 - - - - - - - - - - - - -	

Database(s)

EDR ID Number EPA ID Number

#### 1025441940

# 1140 BROADWAY (Continued)

Redev. Funding Source:	-
Redev. Funding Entity Name:	-
Redevelopment Start Date:	-
Assessment Funding Entity:	-
Cleanup Funding Entity:	-
Grant Type:	-
Accomplishment Type:	-
Accomplishment Count:	_
Cooperative Agreement Number:	00E01500
Start Date:	-
Ownership Entity:	_
Completion Date:	_
Current Owner:	
Did Owner Change:	_
Cleanup Required:	Ŷ
Video Available:	I
Photo Available:	-
Institutional Controls Required:	N
•	IN
IC Category Proprietary Controls:	-
IC Cat. Info. Devices:	-
IC Cat. Gov. Controls:	-
IC Cat. Enforcement Permit Tools:	-
IC in place date:	-
IC in place:	Ν
State/tribal program date:	-
State/tribal program ID:	-
State/tribal NFA date:	-
Air cleaned:	-
Asbestos found:	-
Asbestos cleaned:	-
Controled substance found:	-
Controled substance cleaned:	-
Drinking water affected:	-
Drinking water cleaned:	-
Groundwater affected:	Y
Groundwater cleaned:	-
Lead contaminant found:	Y
Lead cleaned up:	-
No media affected:	-
Unknown media affected:	-
Other cleaned up:	-
Other metals found:	Y
Other metals cleaned:	-
Other contaminants found:	-
Other contams found description:	-
PAHs found:	-
PAHs cleaned up:	-
PCBs found:	-
PCBs cleaned up:	-
Petro products found:	_
Petro products cleaned:	_
Sediments found:	-
Sediments cleaned:	-
Soil affected:	- Y
Soil cleaned up:	-
Surface water cleaned:	_
VOCs found:	×
	ſ

Database(s)

EDR ID Number EPA ID Number

#### 1140 BROADWAY (Continued)

140 B	ROADWAY (Continued)	
V	OCs cleaned:	-
	Cleanup other description:	-
	lum. of cleanup and re-dev. jobs:	-
	Past use greenspace acreage:	-
	ast use residential acreage:	_
	Surface Water:	
-	ast use commercial acreage:	
	Past use industrial acreage:	
	5	-
	uture use greenspace acreage: uture use residential acreage:	-
	-	-
	uture use commercial acreage: uture use industrial acreage:	-
	5	-
	Superfund Fed. landowner flag:	-
	rsenic cleaned up:	-
	Cadmium cleaned up:	-
	Chromium cleaned up:	-
	Copper cleaned up:	-
	on cleaned up:	-
	nercury cleaned up:	-
	lickel Cleaned Up:	-
	lo clean up:	-
	esticides cleaned up:	-
	elenium cleaned up:	-
	VOCs cleaned up:	-
	Inknown clean up:	-
	rsenic contaminant found:	Y
-	Cadmium contaminant found:	-
-	Chromium contaminant found:	-
	Copper contaminant found:	-
	on contaminant found:	-
	fercury contaminant found:	Y
	lickel contaminant found:	-
	lo contaminant found:	-
	Pesticides contaminant found:	-
-	elenium contaminant found:	-
-	VOCs contaminant found:	-
	Inknown contaminant found:	-
	uture Use: Multistory	-
	Andread	-
	fedia affected indoor air:	-
	uilding material media cleaned up:	-
	ndoor air media cleaned up:	-
	Inknown media cleaned up:	-
	Past Use: Multistory	-
	roperty Description:	Dry cleaner with several releases
	elow Poverty Number:	1079
	elow Poverty Percent:	30.01
	leidan Income:	4443
	leidan Income Number:	1640
	leidan Income Percent:	45.61
	acant Housing Number:	234
	acant Housing Percent:	11.49
	Inemployed Number:	114
U	Inemployed Percent:	3.17
	lama	
	lame:	
A	ddress:	1140 BROADWAY

Database(s) EF

EDR ID Number EPA ID Number

1025441940

#### 1140 BROADWAY (Continued)

City,State,Zip: ANN ARBOR, MI 48105 Recipient Name: Downriver Community Conference Grant Type: Assessment Property Number: Parcel size: 6.41 42.289821 Latitude: Longitude: -83.736438 HCM Label: Map Scale: Point of Reference: Highlights: Former Use: Dry cleaner with several releases Datum: 239177 Acres Property ID: IC Data Access: Start Date: . Redev Completition Date: -Completed Date: Acres Cleaned Up: **Cleanup Funding:** Cleanup Funding Source: Assessment Funding: Assessment Funding Source: Redevelopment Funding: Redev. Funding Source: Redev. Funding Entity Name: Redevelopment Start Date: Assessment Funding Entity: **Cleanup Funding Entity:** Grant Type: Accomplishment Type: Accomplishment Count: Cooperative Agreement Number: 00E01500 Start Date: **Ownership Entity:** -Completion Date: -Current Owner: -Did Owner Change: Cleanup Required: Υ Video Available: -Photo Available: -Institutional Controls Required: Ν IC Category Proprietary Controls: -IC Cat. Info. Devices: . IC Cat. Gov. Controls: IC Cat. Enforcement Permit Tools: IC in place date: IC in place: Ν State/tribal program date: State/tribal program ID: . State/tribal NFA date: Air cleaned: Asbestos found: Asbestos cleaned: Controled substance found: Controled substance cleaned: Drinking water affected: Drinking water cleaned:

Database(s)

EDR ID Number EPA ID Number

# 1140 BROADWAY (Continued)

Groundwater affected:	Y
Groundwater cleaned:	-
Lead contaminant found:	Υ
Lead cleaned up:	-
No media affected:	-
Unknown media affected:	-
Other cleaned up:	-
Other metals found:	Y
Other metals cleaned:	-
Other contaminants found:	-
Other contams found description:	-
PAHs found: PAHs cleaned up:	-
PCBs found:	-
PCBs cleaned up:	-
Petro products found:	-
Petro products iound. Petro products cleaned:	-
Sediments found:	-
Sediments cleaned:	-
Soil affected:	Ŷ
Soil cleaned up:	
Surface water cleaned:	-
VOCs found:	Y
VOCs cleaned:	
Cleanup other description:	-
Num. of cleanup and re-dev. jobs:	-
Past use greenspace acreage:	-
Past use residential acreage:	-
Surface Water:	-
Past use commercial acreage:	-
Past use industrial acreage:	-
Future use greenspace acreage:	-
Future use residential acreage:	-
Future use commercial acreage:	-
Future use industrial acreage:	-
Superfund Fed. landowner flag:	-
Arsenic cleaned up:	-
Cadmium cleaned up:	-
Chromium cleaned up:	-
Copper cleaned up:	-
Iron cleaned up:	-
mercury cleaned up:	-
Nickel Cleaned Up:	-
No clean up:	-
Pesticides cleaned up:	-
Selenium cleaned up:	-
SVOCs cleaned up:	-
Unknown clean up:	-
Arsenic contaminant found:	Y
Cadmium contaminant found:	-
Chromium contaminant found:	-
Copper contaminant found:	-
Iron contaminant found:	-
Mercury contaminant found:	Y
Nickel contaminant found:	-
No contaminant found:	-
Pesticides contaminant found:	-

Database(s)

EDR ID Number EPA ID Number

1025441940

#### 1140 BROADWAY (Continued)

Selenium contaminant found: SVOCs contaminant found: Unknown contaminant found: Future Use: Multistory Media affected Bluiding Material: Media affected indoor air: Building material media cleaned up: Indoor air media cleaned up: Unknown media cleaned up: Past Use: Multistory Property Description: Dry cleaner with several releases Below Poverty Number: 1079 Below Poverty Percent: 30.01 Meidan Income: 4443 Meidan Income Number: 1640 Meidan Income Percent: 45.61 Vacant Housing Number: 234 Vacant Housing Percent: 11.49 Unemployed Number: 114 Unemployed Percent: 3.17 1140 BROADWAY Name: Address: 1140 BROADWAY City,State,Zip: ANN ARBOR, MI 48105 Recipient Name: Downriver Community Conference Grant Type: Assessment Property Number: Parcel size: 6.41 Latitude: 42.289821 Longitude: -83.736438 HCM Label: Map Scale: Point of Reference: Highlights: Former Use: Dry cleaner with several releases Datum: Acres Property ID: 239177 IC Data Access: Start Date: 5/1/2018 Redev Completition Date: Completed Date: Acres Cleaned Up: Cleanup Funding: 1200000 Cleanup Funding Source: Developer Assessment Funding: Assessment Funding Source: . Redevelopment Funding: Redev. Funding Source: Redev. Funding Entity Name: Redevelopment Start Date: -Assessment Funding Entity: Cleanup Funding Entity: Private/Other Funding Grant Type: Accomplishment Type: Accomplishment Count: Cooperative Agreement Number: 00E01500 Start Date: **Ownership Entity:** 

Database(s)

EDR ID Number EPA ID Number

Completion Date:	-
Current Owner:	-
Did Owner Change:	-
Cleanup Required:	Υ
Video Available:	-
Photo Available:	-
Institutional Controls Required:	Ν
IC Category Proprietary Controls:	-
IC Cat. Info. Devices:	-
IC Cat. Gov. Controls:	-
IC Cat. Enforcement Permit Tools:	-
IC in place date:	-
IC in place:	Ν
State/tribal program date:	-
State/tribal program ID:	-
State/tribal NFA date:	-
Air cleaned:	-
Asbestos found:	_
Asbestos cleaned:	-
Controled substance found:	_
Controled substance cleaned:	_
Drinking water affected:	_
Drinking water cleaned:	
Groundwater affected:	v
Groundwater cleaned:	
Lead contaminant found:	v
Lead cleaned up:	
No media affected:	-
Unknown media affected:	
Other cleaned up:	- - Y
Other metals found:	-
Other metals cleaned:	T
	-
Other contaminants found: Other contams found description:	-
PAHs found:	-
	-
PAHs cleaned up: PCBs found:	-
	-
PCBs cleaned up: Petro products found:	-
1	-
Petro products cleaned: Sediments found:	-
Sediments round. Sediments cleaned:	-
Soil affected:	-
	r
Soil cleaned up:	-
Surface water cleaned:	-
VOCs found: VOCs cleaned:	Ŷ
	-
Cleanup other description:	-
Num. of cleanup and re-dev. jobs:	-
Past use greenspace acreage:	-
Past use residential acreage:	-
Surface Water:	-
Past use commercial acreage:	-
Past use industrial acreage:	-
Future use greenspace acreage:	-
Future use residential acreage:	-
Future use commercial acreage:	-

Database(s)

EDR ID Number EPA ID Number

UBROADWAY (Continued)	
Future use industrial acreage:	-
Superfund Fed. landowner flag:	-
Arsenic cleaned up:	-
Cadmium cleaned up:	-
Chromium cleaned up:	-
Copper cleaned up:	-
Iron cleaned up:	-
mercury cleaned up:	-
Nickel Cleaned Up:	-
No clean up:	-
Pesticides cleaned up:	-
Selenium cleaned up:	-
SVOCs cleaned up:	-
Unknown clean up:	-
Arsenic contaminant found:	Y
Cadmium contaminant found:	-
Chromium contaminant found:	-
Copper contaminant found:	-
Iron contaminant found:	-
Mercury contaminant found:	Y
Nickel contaminant found: No contaminant found:	
Pesticides contaminant found:	-
Selenium contaminant found:	
SVOCs contaminant found:	_
Unknown contaminant found:	_
Future Use: Multistory	-
Media affected Bluiding Material:	-
Media affected indoor air:	-
Building material media cleaned up:	-
Indoor air media cleaned up:	-
Unknown media cleaned up:	-
Past Use: Multistory	-
Property Description:	Dry cleaner with several releases
Below Poverty Number:	1079
Below Poverty Percent:	30.01
Meidan Income:	4443
Meidan Income Number:	1640
Meidan Income Percent:	45.61
Vacant Housing Number:	234
Vacant Housing Percent:	11.49
Unemployed Number:	114
Unemployed Percent:	3.17
Name:	1140 BROADWAY
Address:	1140 BROADWAY
City,State,Zip:	ANN ARBOR, MI 48105
Recipient Name:	Downriver Community Conference
Grant Type:	Assessment
Property Number:	-
Parcel size:	6.41
Latitude:	42.289821
Longitude:	-83.736438
HCM Label:	-
Map Scale:	-
Point of Reference:	-
Highlights:	Former Use: Dry cleaner with several releases

Database(s)

EDR ID Number EPA ID Number

# 1140 BROADWAY (Continued)

Datum:	-
Acres Property ID:	239177
IC Data Access:	-
Start Date:	-
Redev Completition Date:	_
Completed Date:	
•	-
Acres Cleaned Up:	-
Cleanup Funding:	-
Cleanup Funding Source:	-
Assessment Funding:	-
Assessment Funding Source:	-
Redevelopment Funding:	-
Redev. Funding Source:	-
Redev. Funding Entity Name:	-
Redevelopment Start Date:	-
Assessment Funding Entity:	_
<b>o</b> ,	
Cleanup Funding Entity:	-
Grant Type:	-
Accomplishment Type:	-
Accomplishment Count:	-
Cooperative Agreement Number:	00E01500
Start Date:	-
Ownership Entity:	-
Completion Date:	-
Current Owner:	-
Did Owner Change:	-
Cleanup Required:	Y
Video Available:	-
Dhoto Available:	
Photo Available:	- NI
Institutional Controls Required:	- N
Institutional Controls Required: IC Category Proprietary Controls:	- N -
Institutional Controls Required: IC Category Proprietary Controls: IC Cat. Info. Devices:	- N -
Institutional Controls Required: IC Category Proprietary Controls: IC Cat. Info. Devices: IC Cat. Gov. Controls:	- N - -
Institutional Controls Required: IC Category Proprietary Controls: IC Cat. Info. Devices: IC Cat. Gov. Controls: IC Cat. Enforcement Permit Tools:	- N - - -
Institutional Controls Required: IC Category Proprietary Controls: IC Cat. Info. Devices: IC Cat. Gov. Controls:	- N - - - -
Institutional Controls Required: IC Category Proprietary Controls: IC Cat. Info. Devices: IC Cat. Gov. Controls: IC Cat. Enforcement Permit Tools:	- N - - - - N
Institutional Controls Required: IC Category Proprietary Controls: IC Cat. Info. Devices: IC Cat. Gov. Controls: IC Cat. Enforcement Permit Tools: IC in place date: IC in place:	- - - -
Institutional Controls Required: IC Category Proprietary Controls: IC Cat. Info. Devices: IC Cat. Gov. Controls: IC Cat. Enforcement Permit Tools: IC in place date: IC in place: State/tribal program date:	- - - -
Institutional Controls Required: IC Category Proprietary Controls: IC Cat. Info. Devices: IC Cat. Gov. Controls: IC Cat. Enforcement Permit Tools: IC in place date: IC in place: State/tribal program date: State/tribal program ID:	- - - -
Institutional Controls Required: IC Category Proprietary Controls: IC Cat. Info. Devices: IC Cat. Gov. Controls: IC Cat. Enforcement Permit Tools: IC in place date: IC in place: State/tribal program date: State/tribal program ID: State/tribal NFA date:	- - - -
Institutional Controls Required: IC Category Proprietary Controls: IC Cat. Info. Devices: IC Cat. Gov. Controls: IC Cat. Enforcement Permit Tools: IC in place date: IC in place: State/tribal program date: State/tribal program ID: State/tribal NFA date: Air cleaned:	- - - -
Institutional Controls Required: IC Category Proprietary Controls: IC Cat. Info. Devices: IC Cat. Gov. Controls: IC Cat. Enforcement Permit Tools: IC in place date: IC in place: State/tribal program date: State/tribal program ID: State/tribal NFA date: Air cleaned: Asbestos found:	- - - -
Institutional Controls Required: IC Category Proprietary Controls: IC Cat. Info. Devices: IC Cat. Gov. Controls: IC Cat. Enforcement Permit Tools: IC in place date: IC in place: State/tribal program date: State/tribal program ID: State/tribal NFA date: Air cleaned: Asbestos found: Asbestos cleaned:	- - - -
Institutional Controls Required: IC Category Proprietary Controls: IC Cat. Info. Devices: IC Cat. Gov. Controls: IC Cat. Enforcement Permit Tools: IC in place date: IC in place: State/tribal program date: State/tribal program ID: State/tribal NFA date: Air cleaned: Asbestos found: Asbestos cleaned: Controled substance found:	- - - -
Institutional Controls Required: IC Category Proprietary Controls: IC Cat. Info. Devices: IC Cat. Gov. Controls: IC Cat. Enforcement Permit Tools: IC in place date: IC in place: State/tribal program date: State/tribal program ID: State/tribal NFA date: Air cleaned: Asbestos found: Asbestos cleaned: Controled substance found: Controled substance cleaned:	- - - -
Institutional Controls Required: IC Category Proprietary Controls: IC Cat. Info. Devices: IC Cat. Gov. Controls: IC Cat. Enforcement Permit Tools: IC in place date: IC in place: State/tribal program date: State/tribal program ID: State/tribal NFA date: Air cleaned: Asbestos found: Asbestos cleaned: Controled substance found: Controled substance cleaned: Drinking water affected:	- - - -
Institutional Controls Required: IC Category Proprietary Controls: IC Cat. Info. Devices: IC Cat. Gov. Controls: IC Cat. Enforcement Permit Tools: IC Cat. Enforcement Permit Tools: IC in place date: IC in place date: IC in place: State/tribal program date: State/tribal program ID: State/tribal program ID: State/tribal NFA date: Air cleaned: Asbestos found: Asbestos cleaned: Controled substance found: Controled substance cleaned: Drinking water affected: Drinking water cleaned:	- - - N - - - - - - - - -
Institutional Controls Required: IC Category Proprietary Controls: IC Cat. Info. Devices: IC Cat. Gov. Controls: IC Cat. Enforcement Permit Tools: IC in place date: IC in place: State/tribal program date: State/tribal program ID: State/tribal NFA date: Air cleaned: Asbestos found: Asbestos cleaned: Controled substance found: Controled substance cleaned: Drinking water affected:	- - - -
Institutional Controls Required: IC Category Proprietary Controls: IC Cat. Info. Devices: IC Cat. Gov. Controls: IC Cat. Enforcement Permit Tools: IC Cat. Enforcement Permit Tools: IC in place date: IC in place date: IC in place: State/tribal program date: State/tribal program ID: State/tribal program ID: State/tribal NFA date: Air cleaned: Asbestos found: Asbestos cleaned: Controled substance found: Controled substance cleaned: Drinking water affected: Drinking water cleaned:	- - - N - - - - - - - - -
Institutional Controls Required: IC Category Proprietary Controls: IC Cat. Info. Devices: IC Cat. Gov. Controls: IC Cat. Enforcement Permit Tools: IC Cat. Enforcement Permit Tools: IC in place date: IC in place: State/tribal program date: State/tribal program ID: State/tribal program ID: State/tribal NFA date: Air cleaned: Asbestos found: Asbestos cleaned: Controled substance found: Controled substance cleaned: Drinking water affected: Drinking water affected:	- - - N - - - - - - - - -
Institutional Controls Required: IC Category Proprietary Controls: IC Cat. Info. Devices: IC Cat. Gov. Controls: IC Cat. Enforcement Permit Tools: IC Cat. Enforcement Permit Tools: IC in place date: IC in place: State/tribal program date: State/tribal program ID: State/tribal NFA date: Air cleaned: Asbestos found: Asbestos cleaned: Controled substance found: Controled substance cleaned: Drinking water affected: Drinking water affected: Groundwater affected: Groundwater cleaned:	- - - N - - - - - - - - -
Institutional Controls Required: IC Category Proprietary Controls: IC Cat. Info. Devices: IC Cat. Gov. Controls: IC Cat. Enforcement Permit Tools: IC in place date: IC in place: State/tribal program date: State/tribal program ID: State/tribal NFA date: Air cleaned: Asbestos found: Asbestos cleaned: Controled substance found: Controled substance cleaned: Drinking water affected: Drinking water affected: Groundwater affected: Groundwater cleaned: Lead contaminant found: Lead cleaned up:	- - - N - - - - - - - - -
Institutional Controls Required: IC Category Proprietary Controls: IC Cat. Info. Devices: IC Cat. Gov. Controls: IC Cat. Enforcement Permit Tools: IC Cat. Enforcement Permit Tools: IC in place date: IC in place: State/tribal program date: State/tribal program ID: State/tribal program ID: State/tribal NFA date: Air cleaned: Asbestos found: Asbestos cleaned: Controled substance found: Controled substance cleaned: Drinking water affected: Drinking water affected: Groundwater affected: Groundwater cleaned: Lead contaminant found:	- - - N - - - - - - - - -
Institutional Controls Required: IC Category Proprietary Controls: IC Cat. Info. Devices: IC Cat. Gov. Controls: IC Cat. Enforcement Permit Tools: IC Cat. Enforcement Permit Tools: IC in place date: IC in place: State/tribal program date: State/tribal program ID: State/tribal NFA date: Air cleaned: Asbestos found: Asbestos cleaned: Controled substance found: Controled substance cleaned: Drinking water affected: Drinking water cleaned: Groundwater affected: Groundwater cleaned: Lead contaminant found: Lead cleaned up: No media affected:	- - - N - - - - - - - - -
Institutional Controls Required: IC Category Proprietary Controls: IC Cat. Info. Devices: IC Cat. Gov. Controls: IC Cat. Enforcement Permit Tools: IC Cat. Enforcement Permit Tools: IC in place date: IC in place: State/tribal program date: State/tribal program ID: State/tribal NFA date: Air cleaned: Asbestos found: Asbestos cleaned: Controled substance found: Controled substance cleaned: Drinking water affected: Drinking water cleaned: Groundwater affected: Groundwater cleaned: Lead contaminant found: Lead cleaned up: No media affected: Unknown media affected: Other cleaned up:	- - N - - - - - - - - - - - - - - - - -
Institutional Controls Required: IC Category Proprietary Controls: IC Cat. Info. Devices: IC Cat. Gov. Controls: IC Cat. Enforcement Permit Tools: IC Cat. Enforcement Permit Tools: IC in place date: IC in place: State/tribal program date: State/tribal program date: State/tribal program ID: State/tribal NFA date: Air cleaned: Asbestos found: Asbestos cleaned: Controled substance found: Controled substance cleaned: Drinking water affected: Drinking water cleaned: Groundwater affected: Groundwater cleaned: Lead contaminant found: Lead cleaned up: No media affected: Unknown media affected: Other cleaned up: Other metals found:	- - - N - - - - - - - - -
Institutional Controls Required: IC Category Proprietary Controls: IC Cat. Info. Devices: IC Cat. Gov. Controls: IC Cat. Enforcement Permit Tools: IC Cat. Enforcement Permit Tools: IC in place date: IC in place: State/tribal program date: State/tribal program date: State/tribal program ID: State/tribal NFA date: Air cleaned: Asbestos found: Asbestos cleaned: Controled substance found: Controled substance cleaned: Drinking water affected: Drinking water cleaned: Groundwater affected: Groundwater cleaned: Lead contaminant found: Lead cleaned up: No media affected: Unknown media affected: Other cleaned up: Other metals found: Other metals cleaned:	- - N - - - - - - - - - - - - - - - - -
Institutional Controls Required: IC Category Proprietary Controls: IC Cat. Info. Devices: IC Cat. Gov. Controls: IC Cat. Enforcement Permit Tools: IC Cat. Enforcement Permit Tools: IC in place date: IC in place: State/tribal program date: State/tribal program date: State/tribal program ID: State/tribal NFA date: Air cleaned: Asbestos found: Asbestos cleaned: Controled substance found: Controled substance cleaned: Drinking water affected: Drinking water cleaned: Groundwater affected: Groundwater cleaned: Lead contaminant found: Lead cleaned up: No media affected: Unknown media affected: Other cleaned up: Other metals found:	- - N - - - - - - - - - - - - - - - - -

Database(s)

EDR ID Number EPA ID Number

# 1140 BROADWAY (Continued)

BROADWAT (Continued)	
PAHs found:	-
PAHs cleaned up:	-
PCBs found:	-
PCBs cleaned up:	-
Petro products found:	-
Petro products cleaned:	-
Sediments found:	-
Sediments cleaned:	- Y - - Y
Soil affected:	Y
Soil cleaned up:	-
Surface water cleaned:	-
VOCs found:	Y
VOCs cleaned:	-
Cleanup other description:	-
Num. of cleanup and re-dev. jobs: Past use greenspace acreage:	-
Past use residential acreage:	-
Surface Water:	-
Past use commercial acreage:	-
Past use industrial acreage:	-
Future use greenspace acreage:	-
Future use residential acreage:	_
Future use commercial acreage:	-
Future use industrial acreage:	-
Superfund Fed. landowner flag:	-
Arsenic cleaned up:	-
Cadmium cleaned up:	-
Chromium cleaned up:	-
Copper cleaned up:	-
Iron cleaned up:	-
mercury cleaned up:	-
Nickel Cleaned Up:	-
No clean up:	-
Pesticides cleaned up:	-
Selenium cleaned up:	-
SVOCs cleaned up:	-
Unknown clean up:	-
Arsenic contaminant found:	Y
Cadmium contaminant found:	-
Chromium contaminant found:	-
Copper contaminant found:	-
Iron contaminant found:	- Y
Mercury contaminant found:	Y
Nickel contaminant found: No contaminant found:	-
Pesticides contaminant found:	-
Selenium contaminant found:	-
SVOCs contaminant found:	-
Unknown contaminant found:	-
Future Use: Multistory	-
Media affected Bluiding Material:	-
Media affected indoor air:	_
Building material media cleaned up:	-
Indoor air media cleaned up:	-
Unknown media cleaned up:	-
Past Use: Multistory	-
Property Description:	Dry cl
	, <u>,</u>

Dry cleaner with several releases

Database(s)

EDR ID Number **EPA ID Number** 

#### 1140 BROADWAY (Continued)

Below Poverty Number: Below Poverty Percent: Meidan Income: Meidan Income Number: Meidan Income Percent: Vacant Housing Number: Vacant Housing Percent: Unemployed Number: Unemployed Percent:	1079 30.01 4443 1640 45.61 234 11.49 114 3.17
Name:	1140 BROADWAY
Address:	1140 BROADWAY
City,State,Zip:	ANN ARBOR, MI 48105
Recipient Name:	Downriver Community Conference
Grant Type:	Assessment
Property Number:	-
Parcel size:	6.41
Latitude:	42.289821
Longitude:	-83.736438
HCM Label:	-
Map Scale:	-
Point of Reference:	- Former lies Druckson with according to be according
Highlights:	Former Use: Dry cleaner with several releases
Datum: Acres Property ID:	- 239177
IC Data Access:	-
Start Date:	_
Redev Completition Date:	_
Completed Date:	<u>.</u>
Acres Cleaned Up:	-
Cleanup Funding:	-
Cleanup Funding Source:	-
Assessment Funding:	10000
Assessment Funding Source:	EPA
Redevelopment Funding:	-
Redev. Funding Source:	-
Redev. Funding Entity Name:	-
Redevelopment Start Date:	-
Assessment Funding Entity:	US EPA - Brownfields Assessment Cooperative Agreement
Cleanup Funding Entity:	-
Grant Type:	- Cumplementel Assessment
Accomplishment Type: Accomplishment Count:	Supplemental Assessment Y
Cooperative Agreement Number:	00E01500
Start Date:	1/1/2016
Ownership Entity:	-
Completion Date:	9/30/2018
Current Owner:	-
Did Owner Change:	-
Cleanup Required:	Υ
Video Available:	-
Photo Available:	-
Institutional Controls Required:	Ν
IC Category Proprietary Controls:	-
IC Cat. Info. Devices:	-
IC Cat. Gov. Controls:	-
IC Cat. Enforcement Permit Tools:	-

Database(s)

EDR ID Number EPA ID Number

BROADWAT (Continued)	
IC in place date:	-
IC in place:	Ν
State/tribal program date:	-
State/tribal program ID:	-
State/tribal NFA date:	-
Air cleaned:	-
Asbestos found:	-
Asbestos cleaned:	-
Controled substance found:	-
Controled substance cleaned:	-
Drinking water affected:	-
Drinking water cleaned:	-
Groundwater affected:	Ŷ
Groundwater cleaned:	-
Lead contaminant found: Lead cleaned up:	Ŷ
No media affected:	-
Unknown media affected:	-
Other cleaned up:	-
Other metals found:	- - - - Y
Other metals cleaned:	
Other contaminants found:	_
Other contams found description:	-
PAHs found:	-
PAHs cleaned up:	-
PCBs found:	-
PCBs cleaned up:	-
Petro products found:	-
Petro products cleaned:	-
Sediments found:	-
Sediments cleaned:	-
Soil affected:	Υ
Soil cleaned up:	-
Surface water cleaned:	-
VOCs found:	Υ
VOCs cleaned:	-
Cleanup other description:	-
Num. of cleanup and re-dev. jobs:	-
Past use greenspace acreage:	-
Past use residential acreage:	-
Surface Water:	-
Past use commercial acreage:	-
Past use industrial acreage:	-
Future use greenspace acreage:	-
Future use residential acreage:	-
Future use commercial acreage:	-
Future use industrial acreage:	-
Superfund Fed. landowner flag: Arsenic cleaned up:	-
Cadmium cleaned up:	-
Chromium cleaned up:	-
Copper cleaned up:	-
Iron cleaned up:	_
mercury cleaned up:	_
Nickel Cleaned Up:	_
No clean up:	-
Pesticides cleaned up:	-

Database(s)

EDR ID Number EPA ID Number

# 1140 BROADWAY (Continued)

(,	
Selenium cleaned up:	-
SVOCs cleaned up:	-
Unknown clean up:	-
Arsenic contaminant found:	Y
Cadmium contaminant found:	-
Chromium contaminant found:	-
Copper contaminant found:	-
Iron contaminant found:	-
Mercury contaminant found:	Y
Nickel contaminant found:	-
No contaminant found:	-
Pesticides contaminant found:	-
Selenium contaminant found:	-
SVOCs contaminant found:	-
Unknown contaminant found:	-
Future Use: Multistory	-
Media affected Bluiding Material:	-
Media affected indoor air:	-
Building material media cleaned up:	-
Indoor air media cleaned up:	-
Unknown media cleaned up:	-
Past Use: Multistory	•
Property Description:	Dry cleaner with several releases
Below Poverty Number:	1079
Below Poverty Percent:	30.01
Meidan Income:	4443
Meidan Income Number:	1640
Meidan Income Percent:	45.61
Vacant Housing Number:	234
Vacant Housing Percent:	11.49
Unemployed Number:	114
Unemployed Percent:	3.17
Name:	1140 BROADWAY
Address:	1140 BROADWAY
City,State,Zip:	ANN ARBOR, MI 48105
Recipient Name:	Downriver Community Conference
Grant Type:	Assessment
Property Number:	Assessment
Parcel size:	6.41
Latitude:	-
	AD 289821
Longitude:	42.289821 -83.736438
Longitude: HCM Label:	42.289821 -83.736438 -
HCM Label:	
HCM Label: Map Scale:	
HCM Label: Map Scale: Point of Reference:	-83.736438 - - -
HCM Label: Map Scale: Point of Reference: Highlights:	
HCM Label: Map Scale: Point of Reference: Highlights: Datum:	-83.736438 - - Former Use: Dry cleaner with several releases -
HCM Label: Map Scale: Point of Reference: Highlights: Datum: Acres Property ID:	-83.736438 - - -
HCM Label: Map Scale: Point of Reference: Highlights: Datum: Acres Property ID: IC Data Access:	-83.736438 - - Former Use: Dry cleaner with several releases -
HCM Label: Map Scale: Point of Reference: Highlights: Datum: Acres Property ID: IC Data Access: Start Date:	-83.736438 - - Former Use: Dry cleaner with several releases -
HCM Label: Map Scale: Point of Reference: Highlights: Datum: Acres Property ID: IC Data Access: Start Date: Redev Completition Date:	-83.736438 - - Former Use: Dry cleaner with several releases -
HCM Label: Map Scale: Point of Reference: Highlights: Datum: Acres Property ID: IC Data Access: Start Date: Redev Completition Date: Completed Date:	-83.736438 - - Former Use: Dry cleaner with several releases -
HCM Label: Map Scale: Point of Reference: Highlights: Datum: Acres Property ID: IC Data Access: Start Date: Redev Completition Date: Completed Date: Acres Cleaned Up:	-83.736438 - - Former Use: Dry cleaner with several releases -
HCM Label: Map Scale: Point of Reference: Highlights: Datum: Acres Property ID: IC Data Access: Start Date: Redev Completition Date: Completed Date: Acres Cleaned Up: Cleanup Funding:	-83.736438 - - Former Use: Dry cleaner with several releases -
HCM Label: Map Scale: Point of Reference: Highlights: Datum: Acres Property ID: IC Data Access: Start Date: Redev Completition Date: Completed Date: Acres Cleaned Up: Cleanup Funding: Cleanup Funding Source:	-83.736438 - - Former Use: Dry cleaner with several releases -
HCM Label: Map Scale: Point of Reference: Highlights: Datum: Acres Property ID: IC Data Access: Start Date: Redev Completition Date: Completed Date: Acres Cleaned Up: Cleanup Funding:	-83.736438 - - Former Use: Dry cleaner with several releases -

Database(s)

EDR ID Number EPA ID Number

#### 1025441940

# 1140 BROADWAY (Continued)

(,	
Redevelopment Funding:	146000000
Redev. Funding Source:	Developer
Redev. Funding Entity Name:	Private/Other Funding
Redevelopment Start Date:	1/1/2016
Assessment Funding Entity:	-
Cleanup Funding Entity:	-
Grant Type:	-
Accomplishment Type:	-
Accomplishment Count:	-
Cooperative Agreement Number:	00E01500
Start Date:	-
Ownership Entity:	-
Completion Date:	-
Current Owner:	-
Did Owner Change:	-
Cleanup Required:	Y
Video Available:	-
Photo Available:	-
Institutional Controls Required:	Ν
IC Category Proprietary Controls:	-
IC Cat. Info. Devices:	-
IC Cat. Gov. Controls:	-
IC Cat. Enforcement Permit Tools:	-
IC in place date:	-
IC in place:	N
State/tribal program date:	-
State/tribal program ID:	-
State/tribal NFA date:	-
Air cleaned:	-
Asbestos found:	-
Asbestos cleaned:	-
Controled substance found:	-
Controled substance cleaned:	-
Drinking water affected:	-
Drinking water cleaned:	-
Groundwater affected:	Y
Groundwater cleaned:	-
Lead contaminant found:	Y
Lead cleaned up:	-
No media affected:	-
Unknown media affected:	-
Other cleaned up:	-
Other metals found:	Y
Other metals cleaned:	-
Other contaminants found:	-
Other contams found description:	-
PAHs found:	-
PAHs cleaned up:	-
PCBs found:	-
PCBs cleaned up:	-
Petro products found:	-
Petro products cleaned:	-
Sediments found:	-
Sediments cleaned:	-
Soil affected:	Y
Soil cleaned up:	-
Surface water cleaned:	-

Database(s)

EDR ID Number EPA ID Number

# 1140 BROADWAY (Continued)

140	BROADWAT (Continued)	
	VOCs found:	Y
	VOCs cleaned:	-
	Cleanup other description:	_
	Num. of cleanup and re-dev. jobs:	200
	Past use greenspace acreage:	-
	Past use residential acreage:	_
	Surface Water:	-
		-
	Past use commercial acreage:	-
	Past use industrial acreage:	-
	Future use greenspace acreage:	-
	Future use residential acreage:	-
	Future use commercial acreage:	-
	Future use industrial acreage:	-
	Superfund Fed. landowner flag:	-
	Arsenic cleaned up:	-
	Cadmium cleaned up:	-
	Chromium cleaned up:	-
	Copper cleaned up:	-
	Iron cleaned up:	-
	mercury cleaned up:	-
	Nickel Cleaned Up:	-
	No clean up:	-
	Pesticides cleaned up:	-
	Selenium cleaned up:	_
	SVOCs cleaned up:	_
	Unknown clean up:	_
	Arsenic contaminant found:	Y
	Cadmium contaminant found:	1
		-
	Chromium contaminant found:	-
	Copper contaminant found:	-
	Iron contaminant found:	-
	Mercury contaminant found:	Y
	Nickel contaminant found:	-
	No contaminant found:	-
	Pesticides contaminant found:	-
	Selenium contaminant found:	-
	SVOCs contaminant found:	-
	Unknown contaminant found:	-
	Future Use: Multistory	-
	Media affected Bluiding Material:	-
	Media affected indoor air:	-
	Building material media cleaned up:	-
	Indoor air media cleaned up:	-
	Unknown media cleaned up:	-
	Past Use: Multistory	-
	Property Description:	Dry cleaner with several releases
	Below Poverty Number:	1079
	Below Poverty Percent:	30.01
	Meidan Income:	4443
	Meidan Income Number:	1640
	Meidan Income Percent:	45.61
	Vacant Housing Number:	234
	Vacant Housing Percent:	11.49
	Unemployed Number:	114
	Unemployed Percent:	3.17
	News	
	Name:	1140 BROADWAY

Database(s)

EDR ID Number EPA ID Number

# 1140 BROADWAY (Continued)

0 BROADWAY (Continued)	
Address:	1140 BROADWAY
City,State,Zip:	ANN ARBOR, MI 48105
Recipient Name:	Downriver Community Conference
Grant Type:	Assessment
Property Number:	-
Parcel size:	6.41
Latitude:	42.289821
Longitude:	-83.736438
HCM Label:	-
Map Scale:	-
Point of Reference:	-
Highlights:	Former Use: Dry cleaner with several releases
Datum:	-
Acres Property ID:	239177
IC Data Access:	-
Start Date:	-
Redev Completition Date:	-
Completed Date:	-
Acres Cleaned Up:	-
Cleanup Funding:	-
Cleanup Funding Source:	-
Assessment Funding:	200000
Assessment Funding Source:	Developer
Redevelopment Funding:	-
Redev. Funding Source:	-
Redev. Funding Entity Name:	-
Redevelopment Start Date:	- Drivete (Other Funding
Assessment Funding Entity:	Private/Other Funding
Cleanup Funding Entity:	-
Grant Type:	- Currelementel Assessment
Accomplishment Type: Accomplishment Count:	Supplemental Assessment Y
•	00E01500
Cooperative Agreement Number: Start Date:	1/1/2016
Ownership Entity:	-
Completion Date:	9/30/2018
Current Owner:	-
Did Owner Change:	_
Cleanup Required:	Y
Video Available:	-
Photo Available:	-
Institutional Controls Required:	Ν
IC Category Proprietary Controls:	-
IC Cat. Info. Devices:	-
IC Cat. Gov. Controls:	-
IC Cat. Enforcement Permit Tools:	-
IC in place date:	-
IC in place:	Ν
State/tribal program date:	-
State/tribal program ID:	-
State/tribal NFA date:	-
Air cleaned:	-
Asbestos found:	-
Asbestos cleaned:	-
Controled substance found:	-
Controled substance cleaned:	-
Drinking water affected:	-

Database(s)

EDR ID Number EPA ID Number

# 1140 BROADWAY (Continued)

. ,	
Drinking water cleaned:	-
Groundwater affected:	Y
Groundwater cleaned:	-
Lead contaminant found:	Υ
Lead cleaned up:	-
No media affected:	-
Unknown media affected:	- - Y
Other cleaned up:	-
Other metals found:	Υ
Other metals cleaned:	-
Other contaminants found:	-
Other contams found description:	-
PAHs found:	-
PAHs cleaned up:	-
PCBs found:	-
PCBs cleaned up:	-
Petro products found:	-
Petro products cleaned:	-
Sediments found:	- - - - - Y
Sediments cleaned:	-
Soil affected:	Υ
Soil cleaned up:	-
Surface water cleaned:	-
VOCs found:	Υ
VOCs cleaned:	-
Cleanup other description:	-
Num. of cleanup and re-dev. jobs:	-
Past use greenspace acreage:	-
Past use residential acreage:	-
Surface Water:	-
Past use commercial acreage:	-
Past use industrial acreage:	-
Future use greenspace acreage:	-
Future use residential acreage:	-
Future use commercial acreage:	-
Future use industrial acreage:	-
Superfund Fed. landowner flag:	-
Arsenic cleaned up:	-
Cadmium cleaned up:	-
Chromium cleaned up:	-
Copper cleaned up:	-
Iron cleaned up:	-
mercury cleaned up:	-
Nickel Cleaned Up:	-
No clean up:	-
Pesticides cleaned up:	-
Selenium cleaned up:	-
SVOCs cleaned up:	-
Unknown clean up:	-
Arsenic contaminant found:	Υ
Cadmium contaminant found:	-
Chromium contaminant found:	-
Copper contaminant found:	-
Iron contaminant found:	-
Mercury contaminant found:	Υ
Nickel contaminant found:	-
No contaminant found:	-

Database(s)

EDR ID Number EPA ID Number

1025441940

#### 1140 BROADWAY (Continued)

Pesticides contaminant found: Selenium contaminant found: SVOCs contaminant found: Unknown contaminant found: Future Use: Multistory Media affected Bluiding Material: Media affected indoor air: Building material media cleaned up: Indoor air media cleaned up: Unknown media cleaned up: Past Use: Multistory Property Description: Dry cleaner with several releases Below Poverty Number: 1079 Below Poverty Percent: 30.01 Meidan Income: 4443 Meidan Income Number: 1640 Meidan Income Percent: 45.61 Vacant Housing Number: 234 Vacant Housing Percent: 11.49 Unemployed Number: 114 **Unemployed Percent:** 3.17 1140 BROADWAY Name: Address: 1140 BROADWAY City,State,Zip: ANN ARBOR, MI 48105 Recipient Name: **Downriver Community Conference** Grant Type: Assessment Property Number: Parcel size: 6.41 42.289821 Latitude: -83.736438 Longitude: HCM Label: Map Scale: Point of Reference: Highlights: Former Use: Dry cleaner with several releases Datum: Acres Property ID: 239177 IC Data Access: Start Date: Redev Completition Date: Completed Date: Acres Cleaned Up: **Cleanup Funding:** Cleanup Funding Source: Assessment Funding: 10000 Assessment Funding Source: Washtenaw County BRA Redevelopment Funding: Redev. Funding Source: Redev. Funding Entity Name: -Redevelopment Start Date: Assessment Funding Entity: Private/Other Funding Cleanup Funding Entity: Grant Type: Accomplishment Type: Supplemental Assessment Accomplishment Count: Υ Cooperative Agreement Number: 00E01500 Start Date: 1/1/2016

Database(s)

EDR ID Number EPA ID Number

( )	
Ownership Entity:	-
Completion Date:	9/30/2018
Current Owner:	-
Did Owner Change:	-
Cleanup Required:	Y
Video Available:	-
Photo Available:	-
Institutional Controls Required:	N
IC Category Proprietary Controls:	-
IC Cat. Info. Devices:	-
IC Cat. Gov. Controls:	-
IC Cat. Enforcement Permit Tools:	-
IC in place date:	-
IC in place:	N
State/tribal program date:	-
State/tribal program ID:	-
State/tribal NFA date:	-
Air cleaned:	-
Asbestos found:	-
Asbestos cleaned:	-
Controled substance found:	-
Controled substance cleaned:	-
Drinking water affected:	-
Drinking water cleaned:	-
Groundwater affected:	Y
Groundwater cleaned:	-
Lead contaminant found:	Y
Lead cleaned up:	-
No media affected:	-
Unknown media affected:	-
Other cleaned up:	-
Other metals found:	Y
Other metals cleaned:	-
Other contaminants found:	-
Other contams found description:	-
PAHs found:	-
PAHs cleaned up:	-
PCBs found:	-
PCBs cleaned up:	-
Petro products found:	-
Petro products cleaned:	-
Sediments found:	-
Sediments cleaned:	-
Soil affected:	Y
Soil cleaned up:	-
Surface water cleaned:	-
VOCs found:	Y
VOCs cleaned:	-
Cleanup other description:	-
Num. of cleanup and re-dev. jobs:	-
Past use greenspace acreage:	-
Past use residential acreage:	-
Surface Water:	-
Past use commercial acreage:	-
Past use industrial acreage:	-
Future use greenspace acreage:	-
Future use residential acreage:	-
-	

Database(s)

EDR ID Number EPA ID Number

BROADWAT (Continued)	
Future use commercial acreage:	-
Future use industrial acreage:	-
Superfund Fed. landowner flag:	-
Arsenic cleaned up:	-
Cadmium cleaned up:	-
Chromium cleaned up:	-
Copper cleaned up:	-
Iron cleaned up:	-
mercury cleaned up:	-
Nickel Cleaned Up:	-
No clean up:	-
Pesticides cleaned up:	-
Selenium cleaned up:	-
SVOCs cleaned up:	-
Unknown clean up:	-
Arsenic contaminant found:	Y
Cadmium contaminant found:	-
Chromium contaminant found:	-
Copper contaminant found:	-
Iron contaminant found:	- Y
Mercury contaminant found: Nickel contaminant found:	ř
No contaminant found:	-
Pesticides contaminant found:	-
Selenium contaminant found:	-
SVOCs contaminant found:	
Unknown contaminant found:	
Future Use: Multistory	_
Media affected Bluiding Material:	_
Media affected indoor air:	<u>-</u>
Building material media cleaned up:	-
Indoor air media cleaned up:	-
Unknown media cleaned up:	-
Past Use: Multistory	-
Property Description:	Dry cleaner with several releases
Below Poverty Number:	1079
Below Poverty Percent:	30.01
Meidan Income:	4443
Meidan Income Number:	1640
Meidan Income Percent:	45.61
Vacant Housing Number:	234
Vacant Housing Percent:	11.49
Unemployed Number:	114
Unemployed Percent:	3.17
Name:	1140 BROADWAY
Address:	1140 BROADWAY
City,State,Zip:	ANN ARBOR, MI 48105
Recipient Name:	Downriver Community Conference
Grant Type:	Assessment
Property Number:	-
Parcel size:	6.41
Latitude:	42.289821
Longitude:	-83.736438
HCM Label:	-
Map Scale: Point of Reference:	-
	-

EDR ID Number EPA ID Number

Database(s)

1140 BROADWAY (Continued)

0 BROADWAY (Continued)		102
Highlights: Datum:	Former Use: Dry cleaner with several releases	
Acres Property ID:	239177	
IC Data Access:	-	
Start Date:	5/1/2018	
Redev Completition Date:	3/1/2010	
Completed Date:		
Acres Cleaned Up:	-	
Cleanup Funding:	- 1000000	
Cleanup Funding. Cleanup Funding Source:	Michigan	
Assessment Funding:	Michigan	
Assessment Funding Source:	-	
Redevelopment Funding:		
Redev. Funding Source:	-	
	-	
Redev. Funding Entity Name:	-	
Redevelopment Start Date:	-	
Assessment Funding Entity:	- Drivete/Other Funding	
Cleanup Funding Entity:	Private/Other Funding	
Grant Type:	-	
Accomplishment Type:	-	
Accomplishment Count:	-	
Cooperative Agreement Number:	00E01500	
Start Date:	-	
Ownership Entity:	-	
Completion Date:	-	
Current Owner:	-	
Did Owner Change:	-	
Cleanup Required:	Y	
Video Available:	-	
Photo Available:	-	
Institutional Controls Required:	N	
IC Category Proprietary Controls:	-	
IC Cat. Info. Devices:	-	
IC Cat. Gov. Controls:	-	
IC Cat. Enforcement Permit Tools:	-	
IC in place date:	-	
IC in place:	Ν	
State/tribal program date:	-	
State/tribal program ID:	-	
State/tribal NFA date:	-	
Air cleaned:	-	
Asbestos found:	-	
Asbestos cleaned:	-	
Controled substance found:	-	
Controled substance cleaned:	-	
Drinking water affected:	-	
Drinking water cleaned:	-	
Groundwater affected:	Y	
Groundwater cleaned:	-	
Lead contaminant found:	Y	
Lead cleaned up:	-	
No media affected:	-	
Unknown media affected:	-	
Other cleaned up:	-	
Other metals found:	Υ	
Other metals cleaned:	-	
Other contaminants found:	-	

Database(s)

EDR ID Number EPA ID Number

,	BROADWAT (Continued)	
	Other contams found description:	-
	PAHs found:	-
	PAHs cleaned up:	-
	PCBs found:	-
	PCBs cleaned up:	-
	Petro products found: Petro products cleaned:	-
	Sediments found:	-
	Sediments cleaned:	-
	Soil affected:	v
	Soil cleaned up:	
	Surface water cleaned:	2
	VOCs found:	Ŷ
	VOCs cleaned:	
	Cleanup other description:	_
	Num. of cleanup and re-dev. jobs:	_
	Past use greenspace acreage:	_
	Past use residential acreage:	_
	Surface Water:	-
	Past use commercial acreage:	-
	Past use industrial acreage:	-
	Future use greenspace acreage:	-
	Future use residential acreage:	-
	Future use commercial acreage:	-
	Future use industrial acreage:	-
	Superfund Fed. landowner flag:	-
	Arsenic cleaned up:	-
	Cadmium cleaned up:	-
	Chromium cleaned up:	-
	Copper cleaned up:	-
	Iron cleaned up:	-
	mercury cleaned up:	-
	Nickel Cleaned Up:	-
	No clean up:	-
	Pesticides cleaned up: Selenium cleaned up:	-
	SVOCs cleaned up:	-
	Unknown clean up:	_
	Arsenic contaminant found:	v
	Cadmium contaminant found:	
	Chromium contaminant found:	_
	Copper contaminant found:	_
	Iron contaminant found:	-
	Mercury contaminant found:	Y
	Nickel contaminant found:	-
	No contaminant found:	-
	Pesticides contaminant found:	-
	Selenium contaminant found:	-
	SVOCs contaminant found:	-
	Unknown contaminant found:	-
	Future Use: Multistory	-
	Media affected Bluiding Material:	-
	Media affected indoor air:	-
	Building material media cleaned up:	-
	Indoor air media cleaned up:	-
	Unknown media cleaned up:	-
	Past Use: Multistory	-

Map ID Direction			MAP FINDINGS		
Distance Elevation	Site			Database(s)	EDR ID Number EPA ID Number
	1140 BROADWAY (Con	ntinued)			1025441940
	Property Description Below Poverty Num		Dry cleaner with several releases 1079		
	Below Poverty Perc		30.01		
	Meidan Income: Meidan Income Nur	mber:	4443 1640		
	Meidan Income Per Vacant Housing Nu		45.61 234		
	Vacant Housing Per		11.49		
	Unemployed Numbe Unemployed Percer		114 3.17		
C4 SW 1/4-1/2	MEDICAL CENTER COU 1005 MAIDEN LANE ANN ARBOR, MI 48105			INVENTORY	S120852412 N/A
0.295 mi. 1556 ft.	Site 1 of 3 in cluster C				
Relative:	INVENTORY:				
Lower Actual: 764 ft.	Name:MEDICAL CENTER COURT APARTMENTSAddress:1005 MAIDEN LANECity,State,Zip:ANN ARBOR, MI 48105Township:Ann Arbor CityDistrict:Jackson				
	Location ID: 7 Lust Name: N Regulatory Prograß Release Status: N	lot reported	ediate		
		2.289773 83.735165			
C5 SW 1/4-1/2 0.299 mi.	999 MAIDEN LANE 999 MAIDEN LANE WASHTENAW (County)	, MI 48105		INVENTORY BEA	S122898505 N/A
1578 ft.	Site 2 of 3 in cluster C				
Relative: Lower Actual: 766 ft.	Address:9City,State,Zip:MTownship:ADistrict:J:Data Source:RLocation ID:7Lust Name:NRegulatory PrografaRelease Status:NProject Manager:TLatitude:NLongitude:N	lot reported			
	BEA: Name:		999 MAIDEN LANE		
	Address:		999 MAIDEN LANE		
				TC705	5670.2s Page 31

Database(s)

EDR ID Number EPA ID Number

#### 999 MAIDEN LANE (Continued)

City,State,Zip: Secondary Address: BEA Number: District: Date Received: Submitter Name: Petition Determination: Petition Disclosure: Category: Determination 20107A: Reviewer: **Division Assigned:** Location ID: Submittal Type: Submittal Number: Approval Status: Workflow Status: Date Submitted: Date Completed: Township: Work Unit: Comments: Organization: Contact: Contact Type: Name: Address: City,State,Zip: Secondary Address: BEA Number: District: Date Received: Submitter Name: Petition Determination: Petition Disclosure: Category: Determination 20107A: Reviewer: **Division Assigned:** Location ID: Submittal Type: Submittal Number: **Approval Status:** Workflow Status: Date Submitted: Date Completed: Township: Work Unit: Comments: Organization: Contact: Contact Type:

MI 48105 Not reported Not reported Not reported 08/03/2018 Not reported 81000856 **Baseline Environmental Assessment** B201801675JK **RRD** Received Submitted 2018-08-07 16:07:23 Not reported Ann Arbor City Jackson Not reported Nine99 Condominium Association Jeffrey R. Lanier Submitter Contact 999 MAIDEN LANE 999 MAIDEN LANE MI 48105 Not reported Not reported Not reported 08/03/2018 Not reported 81000856 **Baseline Environmental Assessment** B201801674JK **RRD** Received Submitted 2018-08-07 15:44:40 Not reported Ann Arbor City Jackson Not reported Morningside Nine99 LLC Jeffre R. Lanier Submitter Contact

#### S122898505

Database(s)

EDR ID Number EPA ID Number

B6 WSW 1/4-1/2	BROADWAY COIN LA 1120 BROADWAY STI ANN ARBOR, MI 4810	REET			BROWNFIELDS PART 201 INVENTORY	S108417362 N/A
0.310 mi.					BEA	
1635 ft.	Site 2 of 6 in cluster E	5				
Relative: Lower Actual: 774 ft.	Facility ID:Not repRegion:1Status:Not repProperry Use:Not repBEA:No		Not repo Not repo	rted		
	PART 201: Facility ID: Facility Status: Source: SAM Score SAM Score Date: Township: Range: Section: Quarter: Quarter/Quarter: Pollutants: INVENTORY: Name: Address: City,State,Zip: Township: District: Data Source: Location ID: Lust Name: Regulatory Progra Release Status: Project Manager: Latitude: Longitude: BEA: Name: Address: City,State,Zip: Secondary Addre BEA Number: District: Date Received: Submitter Name: Petition Determin Petition Disclosur	BROADWAY ( 1120 BROADWAY ( 1120 BROADW ANN ARBOR, Not reported Jackson Risks Present 2714 Not reported Lesser, Ashley 42.290186 -83.737041 ss:	1000497 valuation ot reported 9 7/02/2004 2S 8E 1 W W ot reported COIN LAU WAY STRI MI 48105 but Not Im	conducted d NDRY EET mediate BROADWAY COIN LAUNDRY 1120 BROADWAY STREET ANN ARBOR, MI 48105 Not reported Not reported N		
	Category: Determination 20 Reviewer: Division Assigned Location ID:			Not reported Not reported Not reported Not reported 81000497		

Database(s)

EDR ID Number EPA ID Number

#### BROADWA

DADWAY COIN LAUNDRY (Contin	nued) S1084173
Submittal Type:	Baseline Environmental Assessment
Submittal Number:	B200300497JK
Approval Status:	RRD Received
Workflow Status:	Submitted
Date Submitted:	2004-01-31 00:00:00
Date Completed:	Not reported
Township:	Not reported
Work Unit:	Jackson
Comments:	10/22/03 - BEA assigned to Cheryl English, RRD-213 01/23/04 - BEA re-assigned to Peter Masson, RRD-201 01/02/17 - BEA re-assigned to
	Terry Hiske, RRD-213 (Filed w/FACID# 0-0040309) Japanese Auto
Organization:	Not reported
Contact:	Thomas Eckhardt, Migrate from ERNIE
Contact Type:	Submitter Contact
Name:	BROADWAY COIN LAUNDRY
Address:	1120 BROADWAY STREET
City,State,Zip:	ANN ARBOR, MI 48105
Secondary Address:	Not reported
BEA Number: District:	Not reported
Date Received:	Not reported 03/24/2017
Submitter Name:	Not reported
Petition Determination:	Not reported
Petition Disclosure:	Not reported
Category:	Not reported
Determination 20107A:	Not reported
Reviewer:	Not reported
Division Assigned:	Not reported
Location ID:	81000497
Submittal Type:	Baseline Environmental Assessment
Submittal Number:	B201701564JK
Approval Status:	RRD Received
Workflow Status:	Submitted
Date Submitted:	2017-03-01 00:00:00
Date Completed: Township:	Not reported Not reported
Work Unit:	Jackson
Comments:	Not reported
Organization:	Not reported
Contact:	Jeffrey Lainer, Migrate from ERNIE
Contact Type:	Submitter Contact
Name:	BROADWAY COIN LAUNDRY
Address:	1120 BROADWAY STREET
City,State,Zip:	ANN ARBOR, MI 48105
Secondary Address:	Not reported
BEA Number:	Not reported
District:	Not reported
Date Received:	08/03/2018
Submitter Name:	Not reported
Petition Determination:	Not reported
Petition Disclosure:	Not reported
Category:	Not reported
Determination 20107A: Reviewer:	Not reported
Reviewer: Division Assigned:	Not reported Not reported
Division Assigned.	NULTEPOLEO

Database(s) EPA ID Nu

EDR ID Number EPA ID Number

#### **BROADWAY COIN LAUNDRY (Continued)**

Location ID:

Submittal Type: Submittal Number:

Approval Status:

Workflow Status:

Date Submitted: Date Completed: Township: Work Unit: Comments: Organization: Contact: Contact Type: Name: Address: City,State,Zip: Secondary Address: **BEA Number:** District: Date Received: Submitter Name: Petition Determination: Petition Disclosure: Category: Determination 20107A: Reviewer: **Division Assigned:** Location ID: Submittal Type: Submittal Number: Approval Status: Workflow Status: Date Submitted: Date Completed: Township: Work Unit: Comments: Organization: Contact: Contact Type: Name: Address: City,State,Zip: Secondary Address: **BEA Number:** District: Date Received: Submitter Name: Petition Determination: Petition Disclosure: Category: Determination 20107A: Reviewer: **Division Assigned:** Location ID:

81000497 **Baseline Environmental Assessment** B201801670JK **RRD** Received Submitted 2018-08-07 00:00:00 Not reported Not reported Jackson Not reported Not reported Jeffery R.Lanier, Migrate from ERNIE Submitter Contact **BROADWAY COIN LAUNDRY** 1120 BROADWAY STREET ANN ARBOR, MI 48105 Not reported Not reported Not reported 08/03/2018 Not reported 81000497 **Baseline Environmental Assessment** B201801671JK **RRD** Received Submitted 2018-08-07 00:00:00 Not reported Not reported Jackson Not reported Not reported Jeffery R. Lanier, Migrate from ERNIE Submitter Contact **BROADWAY COIN LAUNDRY** 1120 BROADWAY STREET ANN ARBOR, MI 48105 Not reported Not reported Not reported 08/03/2018 Not reported Not reported Not reported

Not reported

Not reported

Not reported

Not reported

81000497

#### S108417362

Database(s)

EDR ID Number EPA ID Number

#### **BROADWAY COIN LAUNDRY (Continued)**

Submittal Type:

Submittal Number:

Approval Status:

Workflow Status:

Date Submitted:

Date Completed: Township: Work Unit: Comments: Organization: Contact: Contact Type: Name: Address: City,State,Zip: Secondary Address: BEA Number: District: Date Received: Submitter Name: Petition Determination: Petition Disclosure: Category: Determination 20107A: Reviewer: **Division Assigned:** Location ID: Submittal Type: Submittal Number: Approval Status: Workflow Status: Date Submitted: Date Completed: Township: Work Unit: Comments: Organization: Contact: Contact Type: Name: Address: City,State,Zip: Secondary Address: **BEA Number:** District: Date Received: Submitter Name: Petition Determination: Petition Disclosure: Category: Determination 20107A: Reviewer: **Division Assigned:** Location ID: Submittal Type:

**Baseline Environmental Assessment** B201801672JK **RRD** Received Submitted 2018-08-07 00:00:00 Not reported Not reported Jackson Not reported Not reported Jeffrey R. Lanier, Migrate from ERNIE Submitter Contact **BROADWAY COIN LAUNDRY** 1120 BROADWAY STREET ANN ARBOR, MI 48105 Not reported Not reported Not reported 08/03/2018 Not reported 81000497 **Baseline Environmental Assessment** B201801673JK **RRD** Received Submitted 2018-08-07 00:00:00 Not reported Not reported Jackson Not reported Not reported Jeffery R. Lanier, Migrate from ERNIE Submitter Contact **BROADWAY COIN LAUNDRY** 1120 BROADWAY STREET ANN ARBOR, MI 48105 Not reported Not reported Not reported 09/07/2018 Not reported 81000497

**Baseline Environmental Assessment** 

Database(s)

EDR ID Number EPA ID Number

#### **BROADWAY COIN LAUNDRY (Continued)**

Submittal Number:

Approval Status:

Workflow Status:

Date Submitted: Date Completed: Township: Work Unit: Comments: Organization: Contact: Contact Type: Name: Address: City,State,Zip: Secondary Address: **BEA Number:** District: Date Received: Submitter Name: Petition Determination: Petition Disclosure: Category: Determination 20107A: Reviewer: **Division Assigned:** Location ID: Submittal Type: Submittal Number: Approval Status: Workflow Status: Date Submitted: Date Completed: Township: Work Unit: Comments: Organization: Contact: Contact Type: Name: Address: City,State,Zip: Secondary Address: BEA Number:

BEA Number: District: Date Received: Submitter Name: Petition Determination: Petition Disclosure: Category: Determination 20107A: Reviewer: Division Assigned: Location ID: Submittal Type: Submittal Number: B201801682JK **RRD** Received Submitted 2018-09-14 00:00:00 Not reported Not reported Jackson Not reported Not reported Jeffrey Lanier, Migrate from ERNIE Submitter Contact **BROADWAY COIN LAUNDRY** 1120 BROADWAY STREET ANN ARBOR, MI 48105 Not reported Not reported Not reported 09/07/2018 Not reported 81000497 **Baseline Environmental Assessment** B201801683JK **RRD** Received Submitted 2018-09-14 00:00:00 Not reported Not reported Jackson Not reported Not reported Jeffrey Lanier, Migrate from ERNIE Submitter Contact **BROADWAY COIN LAUNDRY** 1120 BROADWAY STREET ANN ARBOR, MI 48105 Not reported Not reported Not reported 11/26/2003 Not reported

Not reported

Not reported Not reported

Not reported Not reported

Not reported

P200300507JK

**Baseline Environmental Assessment** 

81000497

#### S108417362

TC7055670.2s Page 37

Database(s)

EDR ID Number EPA ID Number

## BROAD

362

DADWAY COIN LAUNDRY	(Continued)	S1084173
Approval Status:		RRD Received
Workflow Status:		Submitted
Date Submitted:		2004-01-31 00:00:00
Date Completed:		Not reported
Township:		Not reported
Work Unit:		Jackson
Comments:		11/26/03: Accepted w/o check; fee rules expired. 12/9/03: Sent letter
		requesting changes to due care plan and minor comments on BEA.
		12/9/03: Requested changes to due care plan & additional info
		received.
Organization:		Not reported
Contact:		Thomas Eckhardt, Migrate from ERNIE
Contact Type:		Submitter Contact
Name:		BROADWAY COIN LAUNDRY
Address:		1120 BROADWAY STREET
City,State,Zip:		ANN ARBOR, MI 48105
Secondary Address:		Not reported
BEA Number:		Not reported
District:		Not reported
Date Received:		05/27/2005
Submitter Name:		Not reported
Petition Determination:		Not reported
Petition Disclosure:		Not reported
Category: Determination 20107A:		Not reported
Reviewer:		Not reported
Division Assigned:		Not reported Not reported
Location ID:		81000497
Submittal Type:		Baseline Environmental Assessment
Submittal Number:		P200500624JK
Approval Status:		RRD Received
Workflow Status:		Submitted
Date Submitted:		2005-05-16 00:00:00
Date Completed:		Not reported
Township:		Not reported
Work Unit:		Jackson
Comments:		5/12/05 - BEA originally submitted as Category N; should have been
		Category D. 5/27/05 - BEA resubmitted correctly as Category D. Later
		that same day, the Sec 20107a was rec'd. for determination also.
		Additional information requested for Due Care Plan, awaiting that data
Organization:		Not reported
Contact:		Thomas Eckhardt, Migrate from ERNIE
Contact Type:		Submitter Contact
Name:		BROADWAY COIN LAUNDRY
Address:		1120 BROADWAY STREET
City,State,Zip:		ANN ARBOR, MI 48105
Secondary Address:		Not reported
BEA Number:		Not reported
District:		Not reported
Date Received:		08/04/2005
Submitter Name:		Not reported
Petition Determination:		Not reported
Petition Disclosure:		Not reported
Category: Determination 20107A:		Not reported
		Not reported

Not reported

Not reported

Not reported Not reported

Not reported

Database(s)

EDR ID Number EPA ID Number

S108417362

#### **BROADWAY COIN LAUNDRY (Continued)**

Reviewer:

Location ID:

**Division Assigned:** 

Submittal Type: Submittal Number: Approval Status: Workflow Status: Date Submitted: Date Completed: Township: Work Unit: Comments: Organization: Contact: Contact Type: Name: Address: City,State,Zip: Secondary Address: **BEA Number:** District: Date Received: Submitter Name: Petition Determination: Petition Disclosure: Category: Determination 20107A: Reviewer: **Division Assigned:** Location ID: Submittal Type: Submittal Number: Approval Status: Workflow Status: Date Submitted: Date Completed: Township: Work Unit: Comments: Organization: Contact: Contact Type: Name: Address: City,State,Zip: Secondary Address: **BEA Number:** District: Date Received: Submitter Name: Petition Determination: Petition Disclosure: Category: Determination 20107A: Not reported Not reported 81000497 **Baseline Environmental Assessment** P200500641JK **RRD** Received Submitted 2005-08-08 00:00:00 Not reported Not reported Jackson Not reported Not reported Thomas Eckhardt, Migrate from ERNIE Submitter Contact **BROADWAY COIN LAUNDRY** 1120 BROADWAY STREET ANN ARBOR, MI 48105 Not reported Not reported Not reported 06/30/2006 Not reported 81000497 **Baseline Environmental Assessment** P200600753JK **RRD** Received Submitted 2006-06-30 00:00:00 Not reported Not reported Jackson 7/24/06 - Additional BEA info and revised affidavits rec'd; ok to approve. Not reported Thomas Eckhardt, Migrate from ERNIE Submitter Contact **BROADWAY COIN LAUNDRY** 1120 BROADWAY STREET ANN ARBOR, MI 48105 Not reported Not reported Not reported 01/31/2008

Database(s)

EDR ID Number EPA ID Number

#### **BROADWAY COIN LAUNDRY (Continued)**

Reviewer:

Location ID:

**Division Assigned:** 

Submittal Type: Submittal Number: Approval Status: Workflow Status: Date Submitted: Date Completed: Township: Work Unit: Comments: Organization: Contact: Contact Type: Name: Address: City,State,Zip: Secondary Address: **BEA Number:** District: Date Received: Submitter Name: Petition Determination: Petition Disclosure: Category: Determination 20107A: Reviewer: **Division Assigned:** Location ID: Submittal Type: Submittal Number: Approval Status: Workflow Status: Date Submitted: Date Completed: Township: Work Unit: Comments: Organization: Contact: Contact Type: Name: Address: City,State,Zip: Secondary Address: **BEA Number:** District: Date Received: Submitter Name: Petition Determination: Petition Disclosure: Category: Determination 20107A: Reviewer:

Not reported Not reported 81000497 **Baseline Environmental Assessment** P200800866JK **RRD** Received Submitted 2008-01-31 00:00:00 Not reported Not reported Jackson Not reported Not reported Thomas Eckhardt, Migrate from ERNIE Submitter Contact **BROADWAY COIN LAUNDRY** 1120 BROADWAY ANN ARBOR, MI 48105 Not reported Not reported Not reported 08/03/2018 Not reported 81000497 **Baseline Environmental Assessment** B201801673JK **RRD** Received Submitted 2018-08-07 15:23:47 Not reported Not reported Jackson Not reported Moningside Capital Investors LLC Jeffery R. Lanier Submitter Contact **BROADWAY COIN LAUNDRY** 1120 BROADWAY ANN ARBOR, MI 48105 Not reported Not reported Not reported 08/03/2018 Not reported Not reported

Not reported

Not reported

Not reported

Not reported

## S108417362

Database(s)

EDR ID Number EPA ID Number

#### **BROADWAY COIN LAUNDRY (Continued)**

**Division Assigned:** 

Location ID: Submittal Type: Submittal Number: Approval Status: Workflow Status: Date Submitted: Date Completed: Township: Work Unit: Comments: Organization: Contact: Contact Type: Name: Address: City,State,Zip: Secondary Address: **BEA Number:** District: Date Received: Submitter Name: Petition Determination: Petition Disclosure: Category: Determination 20107A: Reviewer: **Division Assigned:** Location ID: Submittal Type: Submittal Number: Approval Status: Workflow Status: Date Submitted: Date Completed: Township: Work Unit: Comments: Organization: Contact: Contact Type: Name: Address: City,State,Zip: Secondary Address: **BEA Number:** District: Date Received: Submitter Name: Petition Determination: Petition Disclosure: Category:

Determination 20107A:

Reviewer: Division Assigned: Not reported 81000497 **Baseline Environmental Assessment** B201801670JK **RRD** Received Submitted 2018-08-07 14:52:33 Not reported Not reported Jackson Not reported Morningside Lower Town Holdings LLC Jeffery R.Lanier Submitter Contact BROADWAY COIN LAUNDRY 1120 BROADWAY ANN ARBOR, MI 48105 Not reported Not reported Not reported 08/03/2018 Not reported 81000497 **Baseline Environmental Assessment** B201801672JK **RRD** Received Submitted 2018-08-07 15:18:47 Not reported Not reported Jackson Not reported Morningside Broadway LLC Jeffrey R. Lanier Submitter Contact **BROADWAY COIN LAUNDRY** 1120 BROADWAY ANN ARBOR, MI 48105 Not reported Not reported Not reported 08/03/2018 Not reported Not reported Not reported

Not reported

Not reported Not reported

Not reported

## S108417362

EDR ID Number Database(s) EPA ID Number

# BROADWAY COIN LAUNDRY (Continued)

Location ID:

Submittal Type: Submittal Number:

Approval Status:

Workflow Status: Date Submitted: Date Completed: Township: Work Unit: Comments: Organization: Contact: Contact Type: Name: Address: City,State,Zip: Secondary Address: **BEA Number:** District: Date Received: Submitter Name: Petition Determination: Petition Disclosure: Category: Determination 20107A: Reviewer: **Division Assigned:** Location ID: Submittal Type: Submittal Number: Approval Status: Workflow Status: Date Submitted: Date Completed: Township: Work Unit: Comments: Organization: Contact: Contact Type: Name: Address: City,State,Zip: Secondary Address: **BEA Number:** District: Date Received: Submitter Name: Petition Determination: Petition Disclosure: Category: Determination 20107A: Reviewer: **Division Assigned:** Location ID:

81000497 **Baseline Environmental Assessment** B201801671JK **RRD** Received Submitted 2018-08-07 15:12:09 Not reported Not reported Jackson Not reported Morningside Builders LLC Jeffery R. Lanier Submitter Contact **BROADWAY COIN LAUNDRY** 1120 BROADWAY ANN ARBOR, MI 48105 Not reported Not reported Not reported 09/07/2018 Not reported 81000497 **Baseline Environmental Assessment** B201801682JK **RRD** Received Submitted 2018-09-14 10:38:25 Not reported Not reported Jackson Not reported CIP 14 Morningside Broadway Holdings LLC Jeffrey Lanier Submitter Contact **BROADWAY COIN LAUNDRY** 1120 BROADWAY ANN ARBOR, MI 48105 Not reported Not reported Not reported 09/07/2018

Not reported

Not reported

Not reported Not reported

Not reported

Not reported

Not reported

81000497

#### S108417362

TC7055670.2s Page 42

Database(s)

EDR ID Number EPA ID Number

S108417362

#### **BROADWAY COIN LAUNDRY (Continued)**

Submittal Type:

Submittal Number:

Approval Status:

Workflow Status:

Date Submitted:

Date Completed:

Township: Work Unit: Comments: Organization: Contact: Contact Type: Name: Address: City,State,Zip: Secondary Address: BEA Number: District: Date Received: Submitter Name: Petition Determination: Petition Disclosure: Category: Determination 20107A: Reviewer: **Division Assigned:** Location ID: Submittal Type: Submittal Number: Approval Status: Workflow Status: Date Submitted: Date Completed: Township: Work Unit: Comments: Organization: Contact: Contact Type: Name: Address: City,State,Zip: Secondary Address: BEA Number: District: Date Received: Submitter Name: Petition Determination: Petition Disclosure: Category: Determination 20107A: Reviewer: **Division Assigned:** Location ID: Submittal Type:

**Baseline Environmental Assessment** B201801683JK **RRD** Received Submitted 2018-09-14 10:47:07 Not reported Not reported Jackson Not reported Morningside 1200 Investors LLC Jeffrey Lanier Submitter Contact **BROADWAY COIN LAUNDRY** 1120 BROADWAY ANN ARBOR, MI 48105 Not reported Not reported Not reported 03/24/2017 Not reported 81000497 **Baseline Environmental Assessment** B201701564JK **RRD** Received Submitted 2017-03-01 13:58:12 Not reported Not reported Jackson Not reported Morningside Lower Town, LLC Jeffrey Lainer Submitter Contact **BROADWAY COIN LAUNDRY** 1120 BROADWAY ANN ARBOR, MI 48105 Not reported Not reported Not reported 11/26/2003 Not reported 81000497

**Baseline Environmental Assessment** 

Database(s)

EDR ID Number EPA ID Number

## BROAD

7362

DADWAY COIN LAUNDRY (Continued)	S1084173
Submittal Number:	P200300507JK
Approval Status:	RRD Received
Workflow Status:	Submitted
Date Submitted:	2004-01-31 07:29:04
Date Completed:	Not reported
Township:	Not reported
Work Unit:	Jackson
Comments:	11/26/03: Accepted w/o check; fee rules expired. 12/9/03: Sent letter
	requesting changes to due care plan and minor comments on BEA.
	12/9/03: Requested changes to due care plan & additional info
Organization	received.
Organization: Contact:	Lowertown Development Group LLC Thomas Eckhardt
Contact Type:	Submitter Contact
Contact Type.	Submitter Contact
Name:	BROADWAY COIN LAUNDRY
Address:	1120 BROADWAY
City,State,Zip:	ANN ARBOR, MI 48105
Secondary Address:	Not reported
BEA Number:	Not reported
District:	Not reported
Date Received:	10/21/2003
Submitter Name:	Not reported
Petition Determination:	Not reported
Petition Disclosure:	Not reported
Category:	Not reported
Determination 20107A:	Not reported
Reviewer: Division Assigned:	Not reported Not reported
Location ID:	81000497
Submittal Type:	Baseline Environmental Assessment
Submittal Number:	B200300497JK
Approval Status:	RRD Received
Workflow Status:	Submitted
Date Submitted:	2004-01-31 07:29:04
Date Completed:	Not reported
Township:	Not reported
Work Unit:	Jackson
Comments:	10/22/03 - BEA assigned to Cheryl English, RRD-213 01/23/04 - BEA
	re-assigned to Peter Masson, RRD-201 01/02/17 - BEA re-assigned to
	Terry Hiske, RRD-213 (Filed w/FACID# 0-0040309) Japanese Auto
Organization:	Lowertown Development Group LLC
Contact:	Thomas Eckhardt
Contact Type:	Submitter Contact
Name:	BROADWAY COIN LAUNDRY
Address:	1120 BROADWAY
City,State,Zip:	ANN ARBOR, MI 48105
Secondary Address:	Not reported
BEA Number:	Not reported
District:	Not reported
Date Received:	05/27/2005
Submitter Name:	Not reported
Petition Determination:	Not reported
Petition Disclosure:	Not reported
Category:	Not reported
Determination 20107A:	Not reported

Database(s)

EDR ID Number **EPA ID Number** 

#### **BROADWAY COIN LAUNDRY (Continued)**

Reviewer:

Location ID:

Submittal Type:

**Division Assigned:** 

Submittal Number:

Approval Status:

Workflow Status:

Date Submitted:

Date Completed:

Township:

Work Unit:

Comments:

Organization:

Contact Type:

City,State,Zip:

**BEA Number:** 

Submitter Name:

Petition Disclosure:

**Division Assigned:** 

Contact:

Name: Address:

District: Date Received:

Category:

Reviewer:

Location ID:

Submittal Type: Submittal Number:

Approval Status:

Workflow Status:

Date Submitted: Date Completed:

Township:

Work Unit:

Comments:

Contact:

Name: Address:

District: Date Received:

Organization:

Contact Type:

City,State,Zip:

**BEA Number:** 

Submitter Name:

Petition Disclosure:

Not reported Not reported 81000497 **Baseline Environmental Assessment** P200500624JK **RRD** Received Submitted 2005-05-16 16:10:25 Not reported Not reported Jackson 5/12/05 - BEA originally submitted as Category N; should have been Category D. 5/27/05 - BEA resubmitted correctly as Category D. Later that same day, the Sec 20107a was rec'd. for determination also. Additional information requested for Due Care Plan, awaiting that data Lower Town Development Group LLC Thomas Eckhardt Submitter Contact **BROADWAY COIN LAUNDRY** 1120 BROADWAY ANN ARBOR, MI 48105 Secondary Address: Not reported Not reported Not reported 08/04/2005 Not reported Petition Determination: Not reported Not reported Not reported Determination 20107A: Not reported Not reported Not reported 81000497 **Baseline Environmental Assessment** P200500641JK **RRD** Received Submitted 2005-08-08 08:55:11 Not reported Not reported Jackson Not reported Lower Town Development Group LLC Thomas Eckhardt Submitter Contact **BROADWAY COIN LAUNDRY** 1120 BROADWAY ANN ARBOR, MI 48105 Secondary Address: Not reported Not reported Not reported 06/30/2006 Not reported Petition Determination: Not reported Not reported

#### S108417362

Database(s)

EDR ID Number **EPA ID Number** 

#### **BROADWAY COIN LAUNDRY (Continued)**

Category: Determination 20107A: Reviewer: **Division Assigned:** Location ID: Submittal Type: Submittal Number: Approval Status: Workflow Status: Date Submitted: Date Completed: Township: Work Unit: Comments: Organization: Contact: Contact Type: Name: Address: City,State,Zip: Secondary Address: **BEA Number:** District: Date Received: Submitter Name: Petition Determination: Petition Disclosure: Category: Determination 20107A: Reviewer: **Division Assigned:** Location ID: Submittal Type: Submittal Number: Approval Status: Workflow Status: Date Submitted: Date Completed: Township: Work Unit: Comments: Organization: Contact: Contact Type:

## Not reported Not reported Not reported Not reported 81000497 **Baseline Environmental Assessment** P200600753JK **RRD** Received Submitted 2006-06-30 12:10:37 Not reported Not reported Jackson 7/24/06 - Additional BEA info and revised affidavits rec'd; ok to approve. Lower Town Development Group LLC Thomas Eckhardt Submitter Contact **BROADWAY COIN LAUNDRY** 1120 BROADWAY ANN ARBOR, MI 48105 Not reported Not reported Not reported 01/31/2008 Not reported 81000497 **Baseline Environmental Assessment** P200800866JK **RRD** Received Submitted 2008-01-31 15:34:09 Not reported Not reported Jackson Not reported Lower Town Project LLC Thomas Eckhardt Submitter Contact

	В	7
1	_	-

wsw 1120 BROADWAY 1/4-1/2 ANN ARBOR CITY, MI 48105 0.310 mi. 1635 ft. Site 3 of 6 in cluster B Relative: BEA: Lower Name: Address: Actual: City,State,Zip: 774 ft. Secondary Address:

Not reported 1120 BROADWAY ANN ARBOR CITY, MI 48105 Not reported

BEA S106896580 N/A

S108417362

Map ID Direction Distance Elevation Site

Database(s)

EDR ID Number EPA ID Number

(Continu	ied)
----------	------

BEA Number: District: Date Received: Submitter Name: Petition Determination: Petition Disclosure: Category: Determination 20107A: Reviewer: Division Assigned: Location ID: Submittal Type: Submittal Number: Approval Status: Workflow Status: Date Submitted: Date Completed: Township: Work Unit: Comments: Organization: Contact: Contact Type:

## 624 Jackson 05/27/2005 Lower Town Development Group LLC Affirmed D Affirmed katkov ERD Not reported Not reported

B8 SW 1/4-1/2 0.314 mi. 1659 ft.	LOWERTOWN DEVELOPME 923 MAIDEN LN ANN ARBOR, MI 48105 Site 4 of 6 in cluster B	NT GROUP	LUST UST	U004181989 N/A
Relative: Lower	LUST:			
	Name:	LOWERTOWN DEVELOPMENT GROUP		
Actual: 771 ft.	Address: City,State,Zip: Facility ID: Source: Owner Name: Owner Address: Owner City,St,Zip: Owner Contact: Owner Phone: Country: District: Site Name: Latitude: Longitude: Date of Collection: Method of Collection: Accuracy: Accuracy Value Unit: Horizontal Data: Point Line Area: Desc Category: Regulatory Program: Risk Condition: Project Manager:	923 MAIDEN LN ANN ARBOR, MI 48105- 50005325 STATE OF MICHIGAN OWNERADDRESS UNKNOWN Not Recorded Not Recorded, MI 99999- Not reported USA Jackson Lowertown Development Group 42.28970 -83.73771 Not reported Interpolation-Map 15 METERS NAD83 POINT Not reported Not reported Not reported Not reported Not reported		
	Senate District: House District:	Not reported Not reported		

Database(s)

EDR ID Number EPA ID Number

## LOWERTOWN DEVELOPMENT GROUP (Continued)

US Congressional District: Not reported

Leak Number:	C-0456-03
Release Date:	10/29/2003
Substance Released:	Unknown
Release Status:	Open
Release Closed Date:	Not reported
Release Closed Date: UST: Name: Address: City,State,Zip: Facility Type: Facility ID: Owner Name: Owner Address: Owner City: Owner Contact: Owner Zip: Owner Contact: Owner Phone: Contact: Contact Phone: Date of Collection: Accuracy: Horizontal Datum: Accuracy Value Unit: Source: Point Line Area: Desc Category: Method of Collection: District: Tank ID: Capacity: Tank Status: Substance: Install Date: Remove Date: Tank Number: Tank Number: Tank Release Detection: Pipe Release Detection:	LOWERTOWN DEVELOPMENT GROUP 923 MAIDEN LN ANN ARBOR 48105-1901 CLOSED 50005325 OWNER ADDRESS UNKNOWN NOT RECORDED NOT RECORDED XX 99999 Not reported Not reported
Piping Material:	Not reported
Piping Type:	Not reported
Tank Construction:	Not reported
Impressed Device:	Not reported
Latitude:	Not reported
Longitude:	Not reported

### UST 2:

• • = •	
Name:	LOWERTOWN DEVELOPMENT GROUP
Address:	923 MAIDEN LN
City,State,Zip:	ANN ARBOR, MI 48105-1901
Region:	Not reported
Owner Name:	OWNER ADDRESS UNKNOWN
Owner Address:	Not Recorded
Owner City:	Not reported

Database(s)

EDR ID Number EPA ID Number

U004181989

## LOWERTOWN DEVELOPMENT GROUP (Continued)

Owner State:	Not reported
Owner Zip:	99999
Owner Phone:	Not reported
Record ID:	UTK-119043-15
Facility Status:	Not reported
Tank ID:	Not reported
Tank Status:	Non-Registered Tank
Tank Capacity:	Not reported
Tank Content:	Not reported
Install Date:	01/01/1900
Removal Date:	01/01/1900
Tank Release Detect:	Not reported
Pipe Release Detect:	Not reported
Tank Piping Material:	Not reported
Tank Constr. Material:	Not reported

В9

#### 

Relative: Lower Actual: 771 ft.

Name: Address: City,State,Zip: Secondary Address: BEA Number: District: Date Received: Submitter Name: Petition Determination: Petition Disclosure: Category: Determination 20107A:

Not reported 923 MAIDEN LANE ANN ARBOR CITY, MI 48105 Not reported 497 Jackson 10/21/2003 Lowertown Development Group LLC No Request 0 N No Request

### BEA S106096537 N/A

#### Map ID Direction Distance Elevation

#### MAP FINDINGS

Database(s)

EDR ID Number EPA ID Number

#### S106096537

(Continued)

Site

Reviewer: **Division Assigned:** Location ID: Submittal Type: Submittal Number: Approval Status: Workflow Status: Date Submitted: Date Completed: Township: Work Unit: Comments: Organization: Contact: Contact Type: Name: Address: City,State,Zip: Secondary Address: **BEA Number:** District: Date Received: Submitter Name: Petition Determination: Petition Disclosure: Category: Determination 20107A: Reviewer: **Division Assigned:** Location ID: Submittal Type: Submittal Number: Approval Status: Workflow Status: Date Submitted: Date Completed: Township: Work Unit: Comments: Organization: Contact: Contact Type:

massonp ERD Not reported 923 MAIDEN LANE ANN ARBOR CITY, MI 48105 Not reported 507 Jackson 11/26/2003 Lowertown Development Group LLC Affirmed 1 Ν Affirmed katkov ERD Not reported Not reported

#### B10 LOWERTOWN DEVELOPMENT GROUP SW 923 MAIDEN LN

## 1/4-1/2 ANN ARBOR, MI 48105

## 0.314 mi. 1659 ft.

# 559 ft. Site 6 of 6 in cluster B

Relative: Lower Actual: 771 ft.	INVENTORY: Name: Address: City,State,Zip: Township: District:	LOWERTOWN DEVELOPMENT GROUP 923 MAIDEN LN ANN ARBOR, MI 48105 Ann Arbor Jackson
	Data Source: Location ID:	Not reported 48440

INVENTORY S106097624 N/A

Database(s)

EDR ID Number EPA ID Number

Lust Name: Lovertown Development Group Regulatory Prograft 3 Bright Source Controls and a set of the set of		LOWERTOWN DEVELOPMENT GROUP (Continued)			S106097624
Regulatory Programs       Project Manager: Gouss, Ray         Lattude:       42.28970688         Longitude:       -3.73771585         LUST U0017777528         W 10017777528         W 100177777728         W 100177777728         W 100177777728         W 100177777728         W 100177777778         Address:         FORMER COLSPAN CONSTRE         Colspan="2">W 10017777777878         Address:         Colspan="2">W 10017777777777777777777777777777777777					
Release Status: Open Project Manager: Govus, Ray Lattude: 42.28970688 Longitude: 43.73771585					
Project Manager: Gows, Ray Lattude: 42.28970688 Longitude: 43.73771585 Term 14-1/2 ANN ARBOR, MI 43105 NA 1765 ft. Site 3 of 3 in cluster C Relative: LUST: Lower Name: KELLOGG EYE CENTER Actual: Address: 1001 WALL ST City, State, Zip: ANN ARBOR, MI 43105- Facility ID: 00037808 Source: STATE OF MICHIGAN Owner Address: Not reported Owner City, St.Zip: UNKNOWN, MI Owner Contact: Not reported Owner Contact: Not reported Owner Contact: Not reported Country: USA District: USA District: Not reported Accuracy Value Unit: FEET Horizontal Data: NADB3 Point Line Area: POINT Desc Category: Plant Enrance (Freight) Regulatory Program: Not reported Risk Condition: Not reported Senate District: Not reported Senate District: Not reported Risk Condition: Not reported Risk Condition: Not reported Senate District: Not reported Senate District: Not reported Senate District: Not reported Senate District: Not reported Risk Condition: Not reported Senate District: Not reported Senate District: Not reported Senate District: Not reported Risk Condition: Not reported Risk Condition: Not reported Risk Condition: Not reported Senate District: Not reported Senate District: Not reported Risk Condition: Not reported Risk Condition: Not reported Risk Condition: Not reported Senate District: Not reported Risk Condition: Not reported Risk Condi					
Longitude:       *37.3771585         C11       KELLOGG EYE CENTER       UST       U001777528         714-12       ANN ARBOR, MI 48105       INVENTORY       NA         7255 fr.       Site 3 of 3 in cluster C       INVENTORY       NA         Relative       LUST       Cluster C       Name:       KELLOGG EYE CENTER         Actual:       Address:       1001 WALL ST       Cluster C       Source:       Sour		Project Manager: Govus, F	Ray		
C11       KELLOGG EYE CENTER 1001 WALLST 1001 WALLST 1001 WALLST 1001 WALLST 1765 ft:       LUST UST NA         C122 C034 min 1766 ft:       LUST: LUST: Name:       KELLOGG EYE CENTER Address:       1001 WALLST 1001					
SW     1001 WALL ST     UST     NA       0.334 min     INVERTORY     INVENTORY     INVENTORY       0.334 min     Ste 3 of 3 in cluster C     INVENTORY     INVENTORY       1765 f.     LUST:     INTERNATIONAL ST     INVENTORY     INVENTORY       Chunal:     Address:     NON ARBOR, MI 48105-     INVENTORY     INVENTORY       Address:     NON ARBOR, MI 48105-     Facility ID:     00037208       Source:     STATE OF MICHIGAN     Owner Address:     Not reported       Owner Address:     Not reported     Owner City, St.Zp;     UNKNOWN, MI       Owner City, St.Zp;     UNKNOWN, MI     Owner Contet:     Not reported       Owner City, St.Zp;     UNKNOWN, MI     Owner Contet:     Jackson       Site Name:     Kellogg Eve Center     Latitude:     42.28893       Longitude:     43.373761     Date of Collection:     Address Matching-House Number       Accuracy:     1001     Address Matching-House Number     Inventor       Accuracy:     1001     Intel Entition:     Intel Entition:       Horizontal Data:     Not reported     Inventor:     Inventor:       Accuracy:     1001     Intel Entition:     Inventor:       Desc Category:     Plant Entitance (Freight)     Reported       Horizontal Da		Longitude: -83.7377	71585		
Relative: Lower Name: KELLOGG EYE CENTER Actual: Address: 1001 WALL ST 764 tt. City State, Zip: ANN ARBOR, MI 48105- Facility ID: 00037808 Source: STATE OF MICHIGAN Owner Karless: Not reported Owner Address: Not reported Owner Address: Not reported Owner City, St.Zip: UNKNOWN, MI Owner Contact: Not reported Owner Address: Address Matching-House Number Actual: Kellogg Eye Center Latitude: 42.2883 Longitude: -83.73761 Date of Collection: Address Matching-House Number Accuracy: 100 Accuracy: 100 Accuracy: 100 Accuracy: Plant Entrance (Freight) Regulatory Program Not reported Risk Condition: Not reported Risk Condition: Not reported Risk Condition: Not reported Senate District: Not reported US Congressional District: Not reported US Congressional District: Not reported Course: City St.Zip: UKKNOWN Release Status: Closed Release Closed Date: 03/02/1999 UST: Name: KELLOGG EYE CENTER Address: 1001 WALL ST City State, Zip: AAN ARBOR 48105-1911 Facility Tp: ACTIVE Facility Tp: AC	SW 1/4-1/2 0.334 mi.	1001 WALL ST ANN ARBOR, MI 48105		UST	
Lower     Name:     KELLOGG EYE CENTER       Actual:     Address:     1001 WALL ST       Address:     1001 WALL ST       Facility ID:     0003708       Source:     STATE OF MICHIGAN       Owner Name:     TRRegents of the University of Michig       Owner Address:     Not reported       Owner City, St.Zip:     UNKNOWN, MI       Owner City, St.Zip:     USK       District:     Usackson       District:     Usackson       Date of Collection:     Address Matching-House Number       Accuracy:     1011/1/2001       Method of Collection:     Address Matching-House Number       Accuracy:     Point Line Kee:       Point Line Krea:     POINT       Point Line Krea:     POINT       Point Line Krea:     POINT       Point Line Krea:     POINT       Regulatory Program:     Not reported       Sanate District:     Not reported       Sanate District:     Not reported       Substance Released:	1765 ft.	Site 3 of 3 in cluster C			
Actual:       T001 WALL ST         764 ft.       City.State.Zip:       ANN ARBOR, MI 49105-         Facility 1D:       00037808         Source:       STATE OF MICHIGAN         Owner Name:       TheRegenis of the University of Michig         Owner Address:       Not reported         Owner Address:       Not reported         Owner Contact:       Not reported         Owner Contact:       Not reported         Owner Phone:       Not reported         Country:       USA         District:       Jackson         Site Name:       Kellogg Eye Center         Latitude:       42.28893         Longitude:       43.73761         Date of Collection:       01/11/2001         Method of Collection:       01/11/2001         Accuracy:       100         Accurac		LUST:			
Total ti.       City, State, Zip:       ANN ARBOR, MI 48105-         Facility ID:       00037808         Source:       STATE OF MICHIGAN         Owner Address:       Not reported         Owner City, St.Zip:       UNKNOWN, MI         Owner Contact:       Not reported         Country:       USA         District:       Jackson         Site Name:       Kellogg Eye Center         Latitude:       42.28893         Longitude:       -83.73761         Date of Collection:       0/11/12001         Accuracy Value Unit:       FEET         Horizontal Data:       NADB3         Point Line Area:       POINT         Desc Category:       Plant Entrance (Freight)         Regulatory Program:       Not reported         Project Manager:       Not reported         Project Manager:       Not reported         Project Manager:       Not reported         Projec	Lower				
Facility ID:00037808Source:STATE OF MICHIGANOwner Name:TheRegents of the University of MichigOwner Address:Not reportedOwner Contact:Not reportedOwner Contact:Not reportedOwner Contact:Not reportedOwner Contact:Not reportedOwner Contact:Not reportedOwner Contact:Not reportedCountry:USADistrict:JacksonSite Name:Kellogg Eye CenterLatitude:42.28893Longitude:43.73761Date of Collection:01/11/2001Method of Collection:01/11/2001Method of Collection:10/11/2001Method of Collection:NAD83Point Line Area:POINTDesc Category:Plant Entrance (Freight)Regulatory Program:Not reportedRisk Condition:Not reportedRisk Condition:Not reportedHouse District:Not reportedHouse District:Not reportedLeak Number:C-132-96Release Date:12/28/1998Substance Released:UnknownRelease Closed Date:03/02/1999UST:KELLOGG EYE CENTERName:KELLOGG EYE CENTERAddress:1001 WALL STCity, State, Zip:ANN ARBOR 48105-1911Facility ID:00037808Owner Name:THE REGENTS OF THE UNIVERSITY OF MICHIGANOwner Name:THE REGENTS OF THE UNIVERSITY OF MICHIGANOwner Name:THE RE					
Sourose:STATE OF MICHIGANOwner Name:TheRegents of the University of MichigOwner Address:Not reportedOwner City, St. Zip:UNKNOWN, MIOwner Cottact:Not reportedOwner Phone:Not reportedOwner Cottact:USACountry:USADistrict:JacksonSite Name:Kellogg Eye CenterLatitude:42.28893Longitude:-93.73761Date of Collection:AddressAccuracy:100Accuracy:100Accuracy:100Accuracy:Plant Entrance (Freight)Regulatory Program:Not reportedPoint Line Area:POINTDesc Category:Plant Entrance (Freight)Regulatory Program:Not reportedProject Manager:Not reportedProject Manager:Not reportedVuse District:Not reportedVuse Collection:Not reportedHorase Status:ClosedRelease Status:ClosedRelease Closed Date:1/22/1998Substance Released:UnknownRelease Closed Date:1/22/1998Substance Released:Not ReportedUST:KELLOGG EYE CENTERAddress:1001 WALL STCity, State, Zip:ANN ARBOR 48105-1911Facility ID:00037808Owner Mane:THE REGENTS OF THE UNIVERSITY OF MICHIGANOwner Mare:THE REGENTS OF THE UNIVERSITY OF MICHIGANOwner Mane:THE REGENTS OF THE UNIVERSITY OF MICH	764 ft.		-		
Owner Name:TheRegents of the University of MichigOwner Address:Not reportedOwner Contact:Not reportedOwner Contact:Not reportedCountry:USADistrict:JacksonSite Name:Kellogg Eye CenterLatitude:42.28893Longitude:83.7781Date of Collection:01/11/2001Method of Collection:01/11/2001Method of Collection:01/11/2001Accuracy:100Accuracy:100Point Line Area:POINTDesc Category:Plant Entrance (Freight)Regulatory:Not reportedRisk Condition:Not reportedRisk Condition:Not reportedRisk Condition:Not reportedRelease District:Not reportedLoss Status:Closes -Release Status:Closes -Release Closed Date:03/02/1999UST:KelLOGG EYE CENTERAddress:1001 WALL STCity, State, Zip:ANN ARBOR 48105-1911Facility ID:ANN ARBOR 48105-1911Facility ID:00037808Owner Name:THE REGENTS OF THE UNIVERSITY OF MICHIGANOwner Kane:0037808Owner Kane:THE REGENTS OF THE UNIVERSITY OF MICHIGANOwner Kane:THE REGENTS OF THE UNIVERSITY OF MICHIGANO					
Owner Address:     Not reported       Owner Contact:     Not reported       Owner Phone:     Not reported       Country:     USA       District:     Jackson       Site Name:     Kellogg Eye Center       Latitude:     42.28893       Longitude:     43.73761       Date of Collection:     Address Matching-House Number       Accuracy:     100       Accuracy:     101       Accuracy:     100       Accuracy:     100       Accuracy:     Point Line Area:       Point Line Area:     POINT       Regulatory Program:     Not reported       Risk Condition:     Not reported       Risk Condition:     Not reported       Risk Condition:     Not reported       US Congressional District:     Not reported       US Congressional District:     Not reported       Leak Number:     C-1332-98       Release Date:     12/28/1998       Substance Released:     Unknown       Release Sistus:     Closed J       Release Closed Date:     03/02/1999       UST     Matres:       Name:     KELLOGG EYE CENTER       Address:     1001 WALL ST       City,State,Zip:     ANN ARBOR 48105-1911       Facility ID:     000378					
Owner City, St.Zip:UNKNOWN, MIOwner Contact:Not reportedOwner Phone:Not reportedCountry:USADistrict:JacksonSite Name:Kellogg Eye CenterLatitude:42.28893Longitude:-83.73761Date of Collection:01/11/2001Method of Collection:Address Matching-House NumberAccuracy:100Accuracy Value Unit:FEETHorizontal Data:NAD83Point Line Area:POINTDesc Category:Plant Entrance (Freight)Regulatory Program:Not reportedRisk Condition:Not reportedRisk Condition:Not reportedValues District:Not reportedValues Estatus:Not reportedRelease Date:12/28/1998Substance Released:UnknownRelease Sitatus:ClosedRelease Closed Date:03/02/1999UST:KELLOGG EYE CENTERAddress:1001 WALL STCity,State,Zip:AN ARBOR 48105-1911Facility ID:0037808Owner Name:THE REGENTS OF THE UNIVERSITY OF MICHIGANOwner Name::THE REGENTS OF THE UNIVERSITY OF MICHIGAN		Owner Address:			
Owner Phone:Not reportedCountry:USADistrict:JacksonSite Name:Kellogg Eye CenterLatitude:42.28893Longitude:-83.73761Date of Collection:01/11/2001Method of Collection:Address Matching-House NumberAccuracy:10Accuracy Value Unit:FEETHorizontal Data:NADB3Point Line Area:POINTDesc Category:Plant Entrance (Freight)Regulatory Program:Not reportedRegulatory Program:Not reportedPoint Line Area:Not reportedPoint Line Area:Not reportedRegulatory Program:Not reportedRegulatory Program:Not reportedRest Condition:Not reportedProject Manager:Not reportedVus Congressional District:Not reportedLeak Number:C-1332-98Release Date:12/28/1998Substance Released:UnknownRelease Closed Date:03/02/1999VST:Xame:Name:KELLOGG EYE CENTERAddress:1001 WALL STCity, State, Zip:ACTIVEFacility Type:ACTIVEFacility Type:ACTIVEFacility Type:ACTIVEFacility Type:ACTIVEFacility Type:12/28 KIPKE DR OSEH DEPTOwner Address:12/28 KIPKE DR OSEH DEPT		Owner City,St,Zip:			
Country:USADistrict:JacksonSite Name:Kellogg Eye CenterLatitude:42.28893Longitude:43.73761Date of Collection:01/11/2001Method of Collection:Address Matching-House NumberAccuracy:100Accuracy:100Accuracy:Piot Line Area:POint Line Area:POINTDesc Category:Plant Entrance (Freight)Regulatory Program:Not reportedRisk Condition:Not reportedProject Manager:Not reportedPoint Line Area:POINTDesc Category:Plant Entrance (Freight)Regulatory Program:Not reportedRisk Condition:Not reportedProject Manager:Not reportedVulse Congressional District:Not reportedUS Congressional District:Not reportedLeak Number:C-1332-98Release Date:12/28/1998Substance Released:UnknownRelease Status:ClosedRelease Status:ClosedRelease Status:03/02/1999UST:Mame:Name:KELLOGG EYE CENTERAddress:1001 WALL STCity, State, Zip:ANN ARBOR 48105-1911Facility ID:00037808Owner Address:1238 (KPK EDR OSEH DEPTOwner Address:1238 (KPK EDR OSEH DEPT					
DistrictJacksonSite Name:Kellogg Eye CenterLatitude:42.28893Longitude:-83.73761Date of Collection:01/11/2001Method of Collection:Address Matching-House NumberAccuracy:100Accuracy Value Unit:FEETHorizontal Data:NADB3Point Line Area:POINTDesc Category:Plant Entrance (Freight)Regulatory Program:Not reportedRisk Condition:Not reportedHouse District:Not reportedHouse District:Not reportedHouse District:Not reportedLeak Number:C-1332-98Release Date:12/28/1998Substance Released:UnKnownRelease Closed Date:03/02/1999UST:Name:Karlers:ClosedAddress:1001 WALL STCity,State,Zip:ANN ARBOR 48105-1911Facility Type:ACTIVEFacility ID:00337808Owner Address:123 KIPKE DR OSEH DEPT			•		
Site Name:Kellogg Eye CenterLatitude:42.28893Longitude:-83.73761Date of Collection:0/1/11/2001Method of Collection:Address Matching-House NumberAccuracy:100Accuracy Value Unit:FEETHorizontal Data:NAD83Point Line Area:POINTDesc Category:Plant Entrance (Freight)Regulatory Program:Not reportedRisk Condition:Not reportedSenate District:Not reportedSenate District:Not reportedSenate District:Not reportedVus Congressional District:Not reportedRelease Date:12/28/1998Substance Released:UnknownRelease Closed Date:03/02/1999UST:KELLOGG EYE CENTERAddress:Closed EYE CENTERAddress:Colo37808Owner Address:THE REGENTS OF THE UNIVERSITY OF MICHIGANOwner Address:THE REGENTS OF THE UNIVERSITY OF MICHIGANOwner Address:123 VIPKE DR OSEH DEPT		-			
Latitude: 42.2893 Longitude: -83.73761 Date of Collection: 01/11/2001 Method of Collection: Address Matching-House Number Accuracy: 100 Accuracy Value Unit: FEET Horizontal Data: NAD83 Point Line Area: POINT Desc Category: Plant Entrance (Freight) Regulatory Program: Not reported Risk Condition: Not reported Project Manager: Not reported Senate District: Not reported Senate District: Not reported US Congressional District: Not reported Leak Number: C-1332-98 Release Date: 12/28/1998 Substance Released: Unknown Release Closed Date: 03/02/1999 UST: Name: KELLOGG EYE CENTER Address: 1001 WALL ST City,State,Zip: ANN ARBOR 48105-1911 Facility Type: ACTIVE Facility ID: 00037808 Owner Name: THE REGENTS OF THE UNIVERSITY OF MICHIGAN Owner Address: 1238 KIPKE DR OSEH DEPT					
Longitude:-83.73761Date of Collection:01/11/2001Method of Collection:Address Matching-House NumberAccuracy:100Accuracy Value Unit:FEETHorizontal Data:NAD83Point Line Area:POINTDesc Category:Plant Entrance (Freight)Regulatory Program:Not reportedProject Manager:Not reportedProject Manager:Not reportedHouse District:Not reportedUS Congressional District:Not reportedLeak Number:C-1332-98Release Date:12/28/1998Substance Released:UnknownRelease Closed Date:03/02/1999UST:Name:KELLOGG EYE CENTERAddress:1001 WALL STCity, State, Zip:ANN ARBOR 48105-1911Facility Type:ACTIVEFacility Type:ACTIVEFacility ID:00037808Owner Address:1228 VIPKE DR OSEH DEPT					
Method of Collection:       Address Matching-House Number         Accuracy:       100         Accuracy Value Unit:       FEET         Horizontal Data:       NAD83         Point Line Area:       POINT         Desc Category:       Plant Entrance (Freight)         Regulatory Program:       Not reported         Risk Condition:       Not reported         Risk Condition:       Not reported         Project Manager:       Not reported         House District:       Not reported         House District:       Not reported         House District:       Not reported         House District:       Not reported         Leak Number:       C-1332-98         Release Date:       12/28/1998         Substance Released:       Unknown         Release Status:       Closed         Release Closed Date:       03/02/1999         UST:       Xame:         Name:       KELLOGG EYE CENTER         Address:       1001 WALL ST         City, State,Zip:       ANN ARBOR 48105-1911         Facility ID:       00037808         Owner Address:       1039 KIPKE DR OSEH DEPT		Longitude:			
Accuracy:       100         Accuracy:       100         Accuracy:       100         Accuracy:       100         Accuracy:       100         Accuracy:       Value Unit:         Fee       Fee         Horizontal Data:       NAD83         Point Line Area:       POINT         Desc Category:       Plant Entrance (Freight)         Regulatory Program:       Not reported         Risk Condition:       Not reported         Project Manager:       Not reported         Senate District:       Not reported         House District:       Not reported         House District:       Not reported         US Congressional District:       Not reported         Leak Number:       C-1332-98         Release Date:       12/28/1998         Substance Released:       Unknown         Release Status:       Closed         Release Closed Date:       03/02/1999         UST:       Name:         Name:       KELLOGG EYE CENTER         Address:       1001 WALL ST         City, State,Zip:       ANN ARBOR 48105-1911         Facility Type:       ACTIVE         Facility Tp:       O0037808<		Date of Collection:	01/11/2001		
Accuracy Value Unit:       FEET         Horizontal Data:       NAD83         Point Line Area:       POINT         Desc Category:       Plant Entrance (Freight)         Regulatory Program:       Not reported         Risk Condition:       Not reported         Project Manager:       Not reported         Senate District:       Not reported         House District:       Not reported         US Congressional District:       Not reported         Leak Number:       C-1332-98         Release Date:       12/28/1998         Substance Released:       Unknown         Release Status:       Closed         Release Closed Date:       03/02/1999         UST:       Name:       KELLOGG EYE CENTER         Address:       1001 WALL ST         City,State,Zip:       ANN ARBOR 48105-1911         Facility Type:       ACTIVE         Facility Type:       ACTIVE         Facility ID:       00037808         Owner Name:       THE REGENTS OF THE UNIVERSITY OF MICHIGAN         Owner Address:       1239 KIPKE DR OSEH DEPT		Method of Collection:	•		
Horizonial Data:       NAD83         Point Line Area:       POINT         Desc Category:       Plant Entrance (Freight)         Regulatory Program:       Not reported         Risk Condition:       Not reported         Risk Condition:       Not reported         Senate District:       Not reported         House District:       Not reported         House District:       Not reported         US Congressional District:       Not reported         US Congressional District:       Not reported         Leak Number:       C-1332-98         Release Date:       12/28/1998         Substance Released:       Unknown         Release Closed Date:       03/02/1999         UST:         Name:       KELLOGG EYE CENTER         Address:       1001 WALL ST         City, State, Zip:       ANN ARBOR 48105-1911         Facility Type:       ACTIVE         Facility ID:       0037808         Owner Name:       THE REGENTS OF THE UNIVERSITY OF MICHIGAN         Owner Address:       1239 KIPKE DR OSEH DEPT					
Point Line Area:       POINT         Desc Category:       Plant Entrance (Freight)         Regulatory Program:       Not reported         Risk Condition:       Not reported         Risk Condition:       Not reported         Project Manager:       Not reported         Senate District:       Not reported         House District:       Not reported         US Congressional District:       Not reported         Leak Number:       C-1332-98         Release Date:       12/28/1998         Substance Released:       Unknown         Release Status:       Closed         Release Closed Date:       03/02/1999         UST:       Xame:       KELLOGG EYE CENTER         Address:       1001 WALL ST         City,State,Zip:       ANN ARBOR 48105-1911         Facility Type:       ACTIVE         Facility ID:       00037808         Owner Name:       THE REGENTS OF THE UNIVERSITY OF MICHIGAN         Owner Address:       1239 KIPKE DR OSEH DEPT		2			
Desc Category:Plant Entrance (Freight)Regulatory Program:Not reportedRisk Condition:Not reportedProject Manager:Not reportedSenate District:Not reportedHouse District:Not reportedUS Congressional District:Not reportedLeak Number:C-1332-98Release Date:12/28/1998Substance Released:UnknownRelease Status:ClosedRelease Closed Date:03/02/1999UST:Name:KELLOGG EYE CENTERAddress:1001 WALL STCity, State, Zip:ANN ARBOR 48105-1911Facility ID:00037808Owner Name:THE REGENTS OF THE UNIVERSITY OF MICHIGANOwner Address:1239 KIPKE DR OSEH DEPT					
Regulatory Program:       Not reported         Risk Condition:       Not reported         Project Manager:       Not reported         Senate District:       Not reported         House District:       Not reported         US Congressional District:       Not reported         US Congressional District:       Not reported         Leak Number:       C-1332-98         Release Date:       12/28/1998         Substance Released:       Unknown         Release Status:       Closed         Release Closed Date:       03/02/1999         UST:       Name:         Name:       KELLOGG EYE CENTER         Address:       1001 WALL ST         City, State, Zip:       ANN ARBOR 48105-1911         Facility Type:       ACTIVE         Facility Type:       ACTIVE         Facility ID:       00037808         Owner Name:       THE REGENTS OF THE UNIVERSITY OF MICHIGAN         Owner Address:       1239 KIPKE DR OSEH DEPT					
Risk Condition:       Not reported         Project Manager:       Not reported         Senate District:       Not reported         House District:       Not reported         US Congressional District:       Not reported         Leak Number:       C-1332-98         Release Date:       12/28/1998         Substance Released:       Unknown         Release Status:       Closed         Release Closed Date:       03/02/1999         UST:       Name:         Name:       KELLOGG EYE CENTER         Address:       1001 WALL ST         City,State,Zip:       ANN ARBOR 48105-1911         Facility Type:       ACTIVE         Facility ID:       00037808         Owner Name:       THE REGENTS OF THE UNIVERSITY OF MICHIGAN         Owner Address:       1239 KIPKE DR OSEH DEPT		<b>3</b> ,			
Senate District:       Not reported         House District:       Not reported         US Congressional District:       Not reported         Leak Number:       C-1332-98         Release Date:       12/28/1998         Substance Released:       Unknown         Release Status:       Closed         Release Closed Date:       03/02/1999         UST:       KELLOGG EYE CENTER         Address:       1001 WALL ST         City, State, Zip:       ANN ARBOR 48105-1911         Facility Type:       ACTIVE         Facility ID:       00037808         Owner Name:       THE REGENTS OF THE UNIVERSITY OF MICHIGAN         Owner Address:       1239 KIPKE DR OSEH DEPT		<b>o</b> , <b>o</b>			
House District:       Not reported         US Congressional District:       Not reported         Leak Number:       C-1332-98         Release Date:       12/28/1998         Substance Released:       Unknown         Release Status:       Closed         Release Closed Date:       03/02/1999         UST:       KELLOGG EYE CENTER         Name:       KELLOGG EYE CENTER         Address:       1001 WALL ST         City,State,Zip:       ANN ARBOR 48105-1911         Facility Type:       ACTIVE         Facility ID:       00037808         Owner Name:       THE REGENTS OF THE UNIVERSITY OF MICHIGAN         Owner Address:       1239 KIPKE DR OSEH DEPT		Project Manager:	Not reported		
US Congressional District: Not reported Leak Number: C-1332-98 Release Date: 12/28/1998 Substance Released: Unknown Release Status: Closed Release Closed Date: 03/02/1999 UST: Name: KELLOGG EYE CENTER Address: 1001 WALL ST City, State, Zip: ANN ARBOR 48105-1911 Facility Type: ACTIVE Facility ID: 00037808 Owner Name: THE REGENTS OF THE UNIVERSITY OF MICHIGAN Owner Address: 1239 KIPKE DR OSEH DEPT			· · ·		
Leak Number:       C-1332-98         Release Date:       12/28/1998         Substance Released:       Unknown         Release Status:       Closed         Release Closed Date:       03/02/1999         UST:       Name:         Name:       KELLOGG EYE CENTER         Address:       1001 WALL ST         City,State,Zip:       ANN ARBOR 48105-1911         Facility Type:       ACTIVE         Facility ID:       00037808         Owner Name:       THE REGENTS OF THE UNIVERSITY OF MICHIGAN         Owner Address:       1239 KIPKE DR OSEH DEPT			•		
Release Date:       12/28/1998         Substance Released:       Unknown         Release Status:       Closed         Release Closed Date:       03/02/1999         UST:       KELLOGG EYE CENTER         Address:       1001 WALL ST         City,State,Zip:       ANN ARBOR 48105-1911         Facility Type:       ACTIVE         Facility ID:       00037808         Owner Name:       THE REGENTS OF THE UNIVERSITY OF MICHIGAN         Owner Address:       1239 KIPKE DR OSEH DEPT		US Congressional District:	Not reported		
Substance Released:       Unknown         Release Status:       Closed         Release Closed Date:       03/02/1999         UST:       Name:         Name:       KELLOGG EYE CENTER         Address:       1001 WALL ST         City,State,Zip:       ANN ARBOR 48105-1911         Facility Type:       ACTIVE         Facility ID:       00037808         Owner Name:       THE REGENTS OF THE UNIVERSITY OF MICHIGAN         Owner Address:       1239 KIPKE DR OSEH DEPT		Leak Number:	C-1332-98		
Release Status:       Closed         Release Closed Date:       03/02/1999         UST:       Name:         Name:       KELLOGG EYE CENTER         Address:       1001 WALL ST         City,State,Zip:       ANN ARBOR 48105-1911         Facility Type:       ACTIVE         Facility ID:       00037808         Owner Name:       THE REGENTS OF THE UNIVERSITY OF MICHIGAN         Owner Address:       1239 KIPKE DR OSEH DEPT			12/28/1998		
Release Closed Date:       03/02/1999         UST:       Name:       KELLOGG EYE CENTER         Address:       1001 WALL ST         City,State,Zip:       ANN ARBOR 48105-1911         Facility Type:       ACTIVE         Facility ID:       00037808         Owner Name:       THE REGENTS OF THE UNIVERSITY OF MICHIGAN         Owner Address:       1239 KIPKE DR OSEH DEPT					
UST: Name: Address: City,State,Zip: Facility Type: Facility ID: Owner Name: Owner Address: KELLOGG EYE CENTER ANN ARBOR 48105-1911 ANN ARBOR 48105-1911 Facility ID: O0037808 Owner Name: THE REGENTS OF THE UNIVERSITY OF MICHIGAN Owner Address: 1239 KIPKE DR OSEH DEPT					
Name:KELLOGG EYE CENTERAddress:1001 WALL STCity,State,Zip:ANN ARBOR 48105-1911Facility Type:ACTIVEFacility ID:00037808Owner Name:THE REGENTS OF THE UNIVERSITY OF MICHIGANOwner Address:1239 KIPKE DR OSEH DEPT		Release Closed Date:	03/02/1999		
Address:1001 WALL STCity,State,Zip:ANN ARBOR 48105-1911Facility Type:ACTIVEFacility ID:00037808Owner Name:THE REGENTS OF THE UNIVERSITY OF MICHIGANOwner Address:1239 KIPKE DR OSEH DEPT					
City,State,Zip:ANN ARBOR 48105-1911Facility Type:ACTIVEFacility ID:00037808Owner Name:THE REGENTS OF THE UNIVERSITY OF MICHIGANOwner Address:1239 KIPKE DR OSEH DEPT					
Facility Type:ACTIVEFacility ID:00037808Owner Name:THE REGENTS OF THE UNIVERSITY OF MICHIGANOwner Address:1239 KIPKE DR OSEH DEPT					
Facility ID:00037808Owner Name:THE REGENTS OF THE UNIVERSITY OF MICHIGANOwner Address:1239 KIPKE DR OSEH DEPT					
Owner Name:THE REGENTS OF THE UNIVERSITY OF MICHIGANOwner Address:1239 KIPKE DR OSEH DEPT					
		-		AN	
Owner City: ANN ARBOR					
		Owner City:	ANN ARBOR		

Database(s)

EDR ID Number EPA ID Number

#### **KELLOGG EYE CENTER (Continued)**

Owner State: Owner Zip: **Owner Contact:** Owner Phone: Contact: Contact Phone: Date of Collection: Accuracy: Horizontal Datum: Accuracy Value Unit: Source: Point Line Area: Desc Category: Method of Collection: District: Tank ID: Capacity: Tank Status: Substance: Install Date: Remove Date: Tank Number: Tank Details Compartments: Tank Release Detection: Pipe Release Detection: Piping Material: Piping Type: Tank Construction: Impressed Device: Latitude: Longitude: Name: Address: City,State,Zip: Facility Type: Facility ID: **Owner Name:** Owner Address: Owner City: **Owner State:** Owner Zip: **Owner Contact:** Owner Phone: Contact: Contact Phone: Date of Collection: Accuracy: Horizontal Datum: Accuracy Value Unit: Source: Point Line Area: Desc Category: Method of Collection: District: Tank ID: Capacity:

MI 48109 Not reported 7347635267 Timothy R Cullen (734) 763-5267 01/11/2001 100 NAD83 FEET STATE OF MICHIGAN POINT Plant Entrance (Freight) Address Matching-House Number Region 2 - Jackson District Office 8 1000 Removed from Ground Diesel 05/01/1984 10/15/1998 Not reported 42.28893 -83.73761 KELLOGG EYE CENTER 1001 WALL ST ANN ARBOR 48105-1911 ACTIVE 00037808 THE REGENTS OF THE UNIVERSITY OF MICHIGAN 1239 KIPKE DR OSEH DEPT ANN ARBOR MI 48109 Not reported 7347635267 Timothy R Cullen (734) 763-5267 01/11/2001 100 NAD83 FEET STATE OF MICHIGAN POINT Plant Entrance (Freight) Address Matching-House Number Region 2 - Jackson District Office 2 15000

Database(s)

EDR ID Number EPA ID Number

U001777528

## KELLOGG EYE CENTER (Continued)

#### INVENTORY: Nom

1	VENTORY:	
	Name:	KELLOGG EYE CENTER
	Address:	1001 WALL ST
	City,State,Zip:	ANN ARBOR, MI 48105
	Township:	Ann Arbor
	District:	Jackson
	Data Source:	Not reported
	Location ID:	63748
	Lust Name:	Kellogg Eye Center
Regulatory Progra@13		
	Release Status:	Closed
	Project Manager:	Hiske, Terry
	Latitude:	42.288937
	Longitude:	-83.737611

#### **MARATHON UNIT #1102** D12

WSW 1/4-1/2 0.370 mi. 1951 ft.	1026 BROADWAY ST ANN ARBOR, MI 48105 Site 1 of 3 in cluster D	
Relative: Lower Actual: 775 ft.	LUST: Name: Address: City,State,Zip: Facility ID: Source: Owner Name: Owner Address: Owner Cottact: Owner Contact: Owner Phone: Country: District: Site Name: Latitude: Longitude: Date of Collection: Method of Collection: Accuracy: Accuracy Value Unit: Horizontal Data:	MARATHON UNIT #1102 1026 BROADWAY ST ANN ARBOR, MI 48105- 00018158 STATE OF MICHIGAN MarathonPetroleum Co LP Not reported UNKNOWN, MI Not reported USA Jackson Marathon Unit #1102 42.28941 -83.73850 11/21/2003 GPS Code Meas. Standard Positioning Service SA Off 40 FEET NAD83

#### LUST U000266132 UST N/A

INVENTORY WDS

Database(s)

EDR ID Number EPA ID Number

## MARATHON UNIT #1102 (Continued)

Point Line Area: Desc Category: Regulatory Program: Risk Condition: Project Manager: Senate District: House District: US Congressional District: Leak Number: Release Date: Substance Released: Release Status:	POINT Plant Entrance (Freight) Not reported Not reported Not reported Not reported Not reported Not reported C-0252-05 09/06/2005 Gasoline,Gasoline,Used Oil Closed
Release Closed Date:	02/08/2006
UST:	
Name: Address: City,State,Zip: Facility Type: Facility ID: Owner Name: Owner Address: Owner City: Owner State: Owner Zip: Owner Contact: Owner Phone: Contact: Contact Phone: Date of Collection: Accuracy: Horizontal Datum: Accuracy Value Unit: Source: Point Line Area: Desc Category: Method of Collection: District: Tank ID: Capacity: Tank Status: Substance: Install Date: Remove Date: Tank Number: Tank Details Compartment Tank Release Detection: Pipe Release Detection: Piping Material: Piping Type: Tank Construction: Impressed Device: Latitude: Longitude:	MARATHON UNIT #1102 1026 BROADWAY ST ANN ARBOR 48105-1806 CLOSED 00018158 MARATHON PETROLEUM CO LP 539 S MAIN ST FINDLAY OH 45840 Not reported 4194212121 Not reported Not reported S50 Removed from Ground Used Oil 05/01/1986 08/11/2005 Not reported Not reported
Name: Address:	MARATHON UNIT #1102 1026 BROADWAY ST

Database(s)

EDR ID Number **EPA ID Number** 

#### MARATHON UNIT #1102 (Continued)

Name:

City,State,Zip: ANN ARBOR 48105-1806 Facility Type: CLOSED Facility ID: 00018158 Owner Name: MARATHON PETROLEUM CO LP **Owner Address:** 539 S MAIN ST Owner City: FINDLAY Owner State: OH 45840 Owner Zip: **Owner Contact:** Not reported Owner Phone: 4194212121 Contact: Not reported Not reported Contact Phone: Not reported Date of Collection: Accuracy: Not reported Horizontal Datum: Not reported Accuracy Value Unit: Not reported Not reported Source: Point Line Area: Not reported Desc Category: Not reported Method of Collection: Not reported District: Not reported Tank ID: G Capacity: 10000 Tank Status: Removed from Ground Substance: Gasoline Install Date: 05/01/1986 Remove Date: 08/11/2005 Tank Number: Not reported Tank Details Compartments: Not reported Tank Release Detection: Not reported Pipe Release Detection: Not reported Not reported Piping Material: Piping Type: Not reported Tank Construction: Not reported Impressed Device: Not reported Latitude: Not reported Longitude: Not reported MARATHON UNIT #1102 Address: 1026 BROADWAY ST City,State,Zip: ANN ARBOR 48105-1806 Facility Type: CLOSED Facility ID: 00018158 MARATHON PETROLEUM CO LP **Owner Name:** Owner Address: 539 S MAIN ST Owner City: FINDLAY **Owner State:** OH Owner Zip: 45840 **Owner Contact:** Not reported Owner Phone: 4194212121 Contact: Not reported Contact Phone: Not reported Not reported Date of Collection: Not reported Accuracy Horizontal Datum: Not reported Accuracy Value Unit: Not reported Source: Not reported

Database(s)

EDR ID Number EPA ID Number

#### MARATHON UNIT #1102 (Continued)

Point Line Area: Not reported Not reported Desc Category: Method of Collection: Not reported District: Not reported Tank ID: F Capacity: 10000 Removed from Ground Tank Status: Substance: Gasoline Install Date: 05/01/1986 Remove Date: 08/11/2005 Tank Number: Not reported Not reported Tank Details Compartments: Tank Release Detection: Not reported Pipe Release Detection: Not reported **Piping Material:** Not reported Piping Type: Not reported Tank Construction: Not reported Impressed Device: Not reported Latitude: Not reported Longitude: Not reported MARATHON UNIT #1102 Name: Address: 1026 BROADWAY ST City,State,Zip: ANN ARBOR 48105-1806 Facility Type: CLOSED 00018158 Facility ID: **Owner Name:** MARATHON PETROLEUM CO LP Owner Address: 539 S MAIN ST Owner City: FINDLAY Owner State: OH 45840 Owner Zip: **Owner Contact:** Not reported **Owner Phone:** 4194212121 Contact: Not reported Not reported Contact Phone: Not reported Date of Collection: Not reported Accuracy: Horizontal Datum: Not reported Accuracy Value Unit: Not reported Source: Not reported Point Line Area: Not reported Desc Category: Not reported Method of Collection: Not reported Not reported District: Tank ID: Е 10000 Capacity: Tank Status: Removed from Ground Substance: Gasoline Install Date: 05/01/1986 Remove Date: 08/11/2005 Tank Number: Not reported Tank Details Compartments: Not reported Not reported Tank Release Detection: Pipe Release Detection: Not reported **Piping Material:** Not reported Piping Type: Not reported Tank Construction: Not reported

Database(s)

EDR ID Number EPA ID Number

#### MARATHON UNIT #1102 (Continued)

Impressed Device: Not reported Not reported Latitude: Longitude: Not reported MARATHON UNIT #1102 Name: 1026 BROADWAY ST Address: ANN ARBOR 48105-1806 City,State,Zip: Facility Type: CLOSED Facility ID: 00018158 **Owner Name:** MARATHON PETROLEUM CO LP **Owner Address:** 539 S MAIN ST Owner City: FINDLAY Owner State: OH Owner Zip: 45840 **Owner Contact:** Not reported **Owner Phone:** 4194212121 Contact: Not reported Contact Phone: Not reported Date of Collection: Not reported Accuracy: Not reported Horizontal Datum: Not reported Accuracy Value Unit: Not reported Not reported Source: Point Line Area: Not reported Not reported Desc Category: Method of Collection: Not reported District: Not reported Tank ID: D 4000 Capacity: Tank Status: Removed from Ground Gasoline Substance: Install Date: 05/01/1960 Remove Date: 08/01/1986 Tank Number: Not reported Tank Details Compartments: Not reported Tank Release Detection: Not reported Pipe Release Detection: Not reported **Piping Material:** Not reported Piping Type: Not reported Tank Construction: Not reported Impressed Device: Not reported Latitude: Not reported Longitude: Not reported MARATHON UNIT #1102 Name: 1026 BROADWAY ST Address: City,State,Zip: ANN ARBOR 48105-1806 Facility Type: CLOSED Facility ID: 00018158 **Owner Name:** MARATHON PETROLEUM CO LP 539 S MAIN ST **Owner Address:** Owner City: FINDLAY ОН Owner State: Owner Zip: 45840 **Owner Contact:** Not reported Owner Phone: 4194212121 Contact: Not reported

Database(s)

EDR ID Number EPA ID Number

#### MARATHON UNIT #1102 (Continued)

Contact Phone: Not reported Not reported Date of Collection: Not reported Accuracy: Horizontal Datum: Not reported Accuracy Value Unit: Not reported Not reported Source: Not reported Point Line Area: Desc Category: Not reported Method of Collection: Not reported District: Not reported Tank ID: С 4000 Capacity: Removed from Ground Tank Status: Substance: Gasoline 05/01/1960 Install Date: Remove Date: 08/01/1986 Not reported Tank Number: Tank Details Compartments: Not reported Tank Release Detection: Not reported Pipe Release Detection: Not reported **Piping Material:** Not reported Piping Type: Not reported Tank Construction: Not reported Impressed Device: Not reported Not reported Latitude: Longitude: Not reported Name: MARATHON UNIT #1102 Address: 1026 BROADWAY ST City,State,Zip: ANN ARBOR 48105-1806 Facility Type: CLOSED Facility ID: 00018158 **Owner Name:** MARATHON PETROLEUM CO LP Owner Address: 539 S MAIN ST FINDLAY Owner City: ОН Owner State: 45840 Owner Zip: **Owner Contact:** Not reported 4194212121 Owner Phone: Contact: Not reported Not reported Contact Phone: Date of Collection: Not reported Accuracy: Not reported Not reported Horizontal Datum: Not reported Accuracy Value Unit: Source: Not reported Point Line Area: Not reported Desc Category: Not reported Method of Collection: Not reported District: Not reported Tank ID: В Capacity: 4000 Tank Status: Removed from Ground Substance: Gasoline Install Date: 05/01/1960 Remove Date: 08/01/1986 Tank Number: Not reported

Database(s)

EDR ID Number EPA ID Number

#### MARATHON UNIT #1102 (Continued)

Tank Details Compartments: Not reported Not reported Tank Release Detection: Pipe Release Detection: Not reported Piping Material: Not reported Piping Type: Not reported Tank Construction: Not reported Impressed Device: Not reported Latitude: Not reported Longitude: Not reported MARATHON UNIT #1102 Name: Address: 1026 BROADWAY ST ANN ARBOR 48105-1806 City,State,Zip: Facility Type: CLOSED Facility ID: 00018158 **Owner Name:** MARATHON PETROLEUM CO LP Owner Address: 539 S MAIN ST FINDLAY Owner City: Owner State: OH 45840 Owner Zip: **Owner Contact:** Not reported 4194212121 Owner Phone: Contact: Not reported Contact Phone: Not reported Not reported Date of Collection: Not reported Accuracy: Horizontal Datum: Not reported Accuracy Value Unit: Not reported Source: Not reported Point Line Area: Not reported Desc Category: Not reported Method of Collection: Not reported District: Not reported Tank ID: A 4000 Capacity: Tank Status: Removed from Ground Substance: Gasoline Install Date: 05/01/1960 08/01/1986 Remove Date: Tank Number: Not reported Not reported Tank Details Compartments: Tank Release Detection: Not reported Pipe Release Detection: Not reported Piping Material: Not reported Piping Type: Not reported Tank Construction: Not reported Impressed Device: Not reported Latitude: Not reported Longitude: Not reported

#### INVENTORY:

MARATHON UNIT #1102
1026 BROADWAY ST
ANN ARBOR, MI 48105
Ann Arbor
Jackson
Not reported

Database(s)

EDR ID Number EPA ID Number

## U000266132

## MARATHON UNIT #1102 (Continued)

Location ID: 41448 Lust Name: Marathon Unit #1102 Regulatory Progratent3 Release Status: Closed Project Manager: Hiske, Terry Latitude: 42.289418 Longitude: -83.738507

## WDS:

Name:	BROADWAY AUTO CARE
Address:	1026 BROADWAY ST
City,State,Zip:	ANN ARBOR, MI 48105
Site Id:	MIG000012103
WMD Id:	456198
Site Specific Name:	BROADWAY AUTO CARE
Mailing Address:	1026 BROADWAY ST
Mailing City/State/Zip:	48105
Mailing County:	WASHTENAW

## D13 1031 BROADWAY

## WSW 1031 BROADWAY

## 1/4-1/2 ANN ARBOR, MI 48105 0.374 mi.

## 1977 ft. Site 2 of 3 in cluster D

Relative: Lower	INVENTORY: Name:	1031 BROADWAY
Actual: 779 ft.	Name: Address: City,State,Zip: Township: District: Data Source: Location ID: Lust Name: Regulatory Progra	1031 BROADWAY ANN ARBOR, MI 48105 Not reported Jackson Risks Present but Not Immediate 83047 Not reported
	Release Status: Project Manager: Latitude: Longitude:	•

#### BEA:

Name:	1031 BROADWAY
Address:	1031 BROADWAY
City,State,Zip:	ANN ARBOR, MI 48105
Secondary Address:	Not reported
BEA Number:	Not reported
District:	Not reported
Date Received:	09/21/2021
Submitter Name:	Not reported
Petition Determination:	Not reported
Petition Disclosure:	Not reported
Category:	Not reported
Determination 20107A:	Not reported
Reviewer:	Not reported
Division Assigned:	Not reported
Location ID:	81000912
Submittal Type:	BEA

### INVENTORY S127819074 BEA N/A

81000912-BEA-1

Database(s)

EDR ID Number **EPA ID Number** 

S127819074

#### 1031 BROADWAY (Continued)

Submittal Number: Approval Status: Workflow Status: Date Submitted: Date Completed: Township: Work Unit: Comments: Organization: Contact: Contact Type:

Name: Address: City,State,Zip: Secondary Address: **BEA Number:** District: Date Received: Submitter Name: Petition Determination: Petition Disclosure: Category: Determination 20107A: Reviewer: **Division Assigned:** Location ID: Submittal Type: Submittal Number: Approval Status: Workflow Status: Date Submitted: Date Completed: Township: Work Unit: Comments: Organization: Contact: Contact Type:

Country:

In Review Submitted Not reported 00:00.0 Not reported Jackson Not reported KMICIC Not reported Not reported 1031 BROADWAY 1031 BROADWAY ANN ARBOR, MI 48105 Not reported Not reported Not reported 09/21/2021 Not reported 81000912 BEA 81000912-BEA-2 In Review Submitted Not reported 00:00.0 Not reported Jackson Not reported GBLAZYC Not reported Not reported

D14 WSW 1/4-1/2 0.396 mi. 2093 ft.	CLARK STORE #2121 1019 BROADWAY ST ANN ARBOR, MI 48105 Site 3 of 3 in cluster D		LUST UST INVENTORY BEA WDS	U0002 N/A
Relative: Lower Actual: 780 ft.	LUST: Name: Address: City,State,Zip: Facility ID: Source: Owner Name: Owner Address: Owner City,St,Zip: Owner Contact: Owner Phone:	CLARK STORE #2121 1019 BROADWAY ST ANN ARBOR, MI 48105- 00009881 STATE OF MICHIGAN ClarkRetail Enterprises Inc Not reported UNKNOWN, MI Not reported Not reported		

USA

# 0266127 Ά

Database(s)

EDR ID Number EPA ID Number

#### CLARK STORE #2121 (Continued)

Jackson District: Hop In #507 Site Name: 42.28958 Latitude: Longitude: -83.73911 Date of Collection: 01/11/2001 Method of Collection: Address Matching-House Number Accuracy: 100 Accuracy Value Unit: FEET Horizontal Data: NAD83 Point Line Area: POINT Desc Category: Plant Entrance (Freight) Regulatory Program: Not reported Risk Condition: Not reported Project Manager: Not reported Senate District: Not reported House District: Not reported US Congressional District: Not reported Leak Number: C-0382-02 07/01/2002 Release Date: Substance Released: Gasoline, Gasoline **Release Status:** Open Release Closed Date: Not reported C-2550-90 Leak Number: Release Date: 12/21/1990 Substance Released: Not reported **Release Status:** Open Release Closed Date: Not reported UST: CLARK STORE #2121 Name: Address: 1019 BROADWAY ST City,State,Zip: ANN ARBOR 48105-1805 Facility Type: CLOSED Facility ID: 00009881 Owner Name: CLARK RETAIL ENTERPRISES INC Owner Address: 3003 BUTTERFIELD RD Owner City: OAK BROOK IL **Owner State:** Owner Zip: 60523 **Owner Contact:** Not reported **Owner Phone:** 6303663000 Contact: Kathleen Clements Contact Phone: 630-366-3115 Date of Collection: 01/11/2001 Accuracy: 100 Horizontal Datum: NAD83 Accuracy Value Unit: FEET STATE OF MICHIGAN Source: Point Line Area: POINT Desc Category: Plant Entrance (Freight) Method of Collection: Address Matching-House Number Region 2 - Jackson District Office District: Tank ID: 7 Capacity: 10000 Tank Status: Removed from Ground Substance: Gasoline

Database(s)

EDR ID Number EPA ID Number

## CLARK STORE #2121 (Continued)

RK STORE #2121 (Continued)	
Install Date:	01/01/1981
Remove Date:	07/02/2002
Tank Number:	Not reported
Tank Details Compartments:	Not reported
Tank Release Detection:	Not reported
Pipe Release Detection:	Not reported
Piping Material:	Not reported
Piping Type:	Not reported
Tank Construction:	Not reported
Impressed Device:	Not reported
Latitude:	42.28958
Longitude:	-83.73911
Name:	CLARK STORE #2121
Address:	1019 BROADWAY ST
City,State,Zip:	ANN ARBOR 48105-1805
Facility Type:	CLOSED
Facility ID:	00009881
Owner Name:	CLARK RETAIL ENTERPRISES INC
Owner Address:	3003 BUTTERFIELD RD
Owner City:	OAK BROOK
Owner State:	IL
Owner Zip:	60523
Owner Contact:	Not reported
Owner Phone:	6303663000
Contact:	Kathleen Clements
Contact Phone:	630-366-3115
Date of Collection:	01/11/2001
Accuracy:	100
Horizontal Datum:	NAD83
Accuracy Value Unit:	FEET
Source:	STATE OF MICHIGAN
Point Line Area:	POINT
Desc Category:	Plant Entrance (Freight)
Method of Collection:	Address Matching-House Number
District:	Region 2 - Jackson District Office
Tank ID:	6
Capacity:	10000
Tank Status: Substance:	Removed from Ground
Install Date:	Gasoline 01/01/1981
Remove Date:	07/02/2002
Tank Number:	Not reported
Tank Details Compartments:	Not reported
Tank Release Detection:	Not reported
Pipe Release Detection:	Not reported
Piping Material:	Not reported
Piping Type:	Not reported
Tank Construction:	Not reported
Impressed Device:	Not reported
Latitude:	42.28958
Longitude:	-83.73911
5	
Name:	CLARK STORE #2121
Address:	1019 BROADWAY ST
City,State,Zip:	ANN ARBOR 48105-1805
Facility Type:	CLOSED

Database(s)

EDR ID Number EPA ID Number

#### CLARK STORE #2121 (Continued)

Facility ID: Owner Name: **Owner Address:** Owner City: **Owner State:** Owner Zip: Owner Contact: Owner Phone: Contact: Contact Phone: Date of Collection: Accuracy: Horizontal Datum: Accuracy Value Unit: Source: Point Line Area: Desc Category: Method of Collection: District: Tank ID: Capacity: Tank Status: Substance: Install Date: Remove Date: Tank Number: Tank Details Compartments: Tank Release Detection: Pipe Release Detection: **Piping Material:** Piping Type: Tank Construction: Impressed Device: Latitude: Longitude: Name: Address: City,State,Zip: Facility Type: Facility ID: Owner Name: Owner Address: Owner City: **Owner State:** Owner Zip: **Owner Contact:** Owner Phone: Contact: Contact Phone: Date of Collection: Accuracy: Horizontal Datum: Accuracy Value Unit: Source: Point Line Area:

Desc Category:

00009881 CLARK RETAIL ENTERPRISES INC 3003 BUTTERFIELD RD OAK BROOK IL 60523 Not reported 6303663000 Kathleen Clements 630-366-3115 01/11/2001 100 NAD83 FEET STATE OF MICHIGAN POINT Plant Entrance (Freight) Address Matching-House Number Region 2 - Jackson District Office 5 Not reported Removed from Ground Other(UNK) Not reported 01/09/1991 Not reported 42.28958 -83.73911 CLARK STORE #2121 1019 BROADWAY ST ANN ARBOR 48105-1805 CLOSED 00009881 CLARK RETAIL ENTERPRISES INC 3003 BUTTERFIELD RD OAK BROOK IL 60523 Not reported 6303663000 Kathleen Clements 630-366-3115 01/11/2001 100 NAD83 FEET STATE OF MICHIGAN POINT Plant Entrance (Freight)

Database(s)

EDR ID Number EPA ID Number

#### CLARK STORE #2121 (Continued)

Method of Collection: District: Tank ID: 4 Capacity: 10000 Tank Status: Gasoline Substance: 04/29/1967 Install Date: Remove Date: 01/09/1991 Tank Number: Tank Details Compartments: Tank Release Detection: Pipe Release Detection: Piping Material: Piping Type: Tank Construction: Impressed Device: Latitude: 42.28958 -83.73911 Longitude: Name: Address: City,State,Zip: Facility Type: CLOSED Facility ID: 00009881 Owner Name: Owner Address: Owner City: **Owner State:** IL Owner Zip: 60523 **Owner Contact:** Owner Phone: Contact: Contact Phone: Date of Collection: 01/11/2001 100 Accuracy: Horizontal Datum: NAD83 Accuracy Value Unit: FEET Source: Point Line Area: POINT Desc Category: Method of Collection: District: Tank ID: 3 10000 Capacity: Tank Status: Substance: Gasoline Install Date: 04/29/1967 Remove Date: 01/09/1991 Tank Number: Tank Details Compartments: Tank Release Detection: Pipe Release Detection: Piping Material: Piping Type: Tank Construction: Impressed Device: Not reported Latitude: 42.28958

Address Matching-House Number Region 2 - Jackson District Office Removed from Ground Not reported CLARK STORE #2121 1019 BROADWAY ST ANN ARBOR 48105-1805 CLARK RETAIL ENTERPRISES INC 3003 BUTTERFIELD RD OAK BROOK Not reported 6303663000 Kathleen Clements 630-366-3115 STATE OF MICHIGAN Plant Entrance (Freight) Address Matching-House Number Region 2 - Jackson District Office Removed from Ground Not reported Not reported Not reported Not reported Not reported Not reported Not reported

Database(s)

EDR ID Number EPA ID Number

#### CLARK STORE #2121 (Continued)

Longitude: Name: Address: City,State,Zip: Facility Type: Facility ID: Owner Name: Owner Address: Owner City: **Owner State:** Owner Zip: **Owner Contact:** Owner Phone: Contact: Contact Phone: Date of Collection: Accuracy: Horizontal Datum: Accuracy Value Unit: Source: Point Line Area: Desc Category: Method of Collection: District: Tank ID: Capacity: Tank Status: Substance: Install Date: Remove Date: Tank Number: Tank Details Compartments: Tank Release Detection: Pipe Release Detection: Piping Material: Piping Type: Tank Construction: Impressed Device: Latitude: Longitude: Name: Address: City,State,Zip: Facility Type: Facility ID: Owner Name: Owner Address: Owner City: **Owner State:** Owner Zip: **Owner Contact:** Owner Phone: Contact:

Contact Phone:

Date of Collection:

-83.73911 CLARK STORE #2121 1019 BROADWAY ST ANN ARBOR 48105-1805 CLOSED 00009881 CLARK RETAIL ENTERPRISES INC 3003 BUTTERFIELD RD OAK BROOK IL 60523 Not reported 6303663000 Kathleen Clements 630-366-3115 01/11/2001 100 NAD83 FEET STATE OF MICHIGAN POINT Plant Entrance (Freight) Address Matching-House Number Region 2 - Jackson District Office 2 4000 Removed from Ground Diesel 04/29/1967 01/09/1991 Not reported 42.28958 -83.73911 CLARK STORE #2121 1019 BROADWAY ST ANN ARBOR 48105-1805 CLOSED 00009881 CLARK RETAIL ENTERPRISES INC 3003 BUTTERFIELD RD OAK BROOK IL 60523 Not reported 6303663000 Kathleen Clements 630-366-3115 01/11/2001

100

Database(s)

EDR ID Number EPA ID Number

#### CLARK STORE #2121 (Continued)

Accuracy: Horizontal Datum: Accuracy Value Unit: Source: Point Line Area: Desc Category: Method of Collection: District: Tank ID: Capacity: Tank Status: Substance: Install Date: Remove Date: Tank Number: Tank Details Compartments: Tank Release Detection: Pipe Release Detection: **Piping Material:** Piping Type: Tank Construction: Impressed Device: Latitude: Longitude:

NAD83 FEET STATE OF MICHIGAN POINT Plant Entrance (Freight) Address Matching-House Number Region 2 - Jackson District Office 1 6000 Removed from Ground Gasoline 04/29/1967 01/09/1991 Not reported 42.28958 -83.73911

#### INVENTORY:

Name: CLARK STORE #2121 Address: 1019 BROADWAY ST City,State,Zip: ANN ARBOR, MI 48105 Township: Not reported District: Jackson Data Source: **Risks Present but Not Immediate** Location ID: 40920 Lust Name: Hop In #507 Regulatory Programt3 Release Status: Open Project Manager: Govus, Ray Latitude: 42.28961921 -83.73913526 Longitude:

#### BEA:

Name:	CLARK STORE #2121
Address:	1019 BROADWAY ST
City,State,Zip:	ANN ARBOR, MI 48105
Secondary Address:	Not reported
BEA Number:	Not reported
District:	Not reported
Date Received:	01/29/2016
Submitter Name:	Not reported
Petition Determination:	Not reported
Petition Disclosure:	Not reported
Category:	Not reported
Determination 20107A:	Not reported
Reviewer:	Not reported
Division Assigned:	Not reported
Location ID:	00009881

Database(s)

EDR ID Number **EPA ID Number** 

#### U000266127

#### CLARK STORE #2121 (Continued)

Submittal Type:	Baseline Environmental Assessment
Submittal Number:	B201601471JK
Approval Status:	RRD Received
Workflow Status:	Submitted
Date Submitted:	2016-01-29 15:37:19
Date Completed:	Not reported
Township:	Not reported
Work Unit:	Jackson
Comments:	RECORD MANAGER Category A1 Site ID 0-0009881 REVIEW CONCLUSION: BEA is entirely of previously identified concerns, and concerns have already
	been dealt with appropriately.
Organization:	BFTH, LLC
Contact:	Robert C. Anderson
Contact Type:	Submitter Contact
WDS:	
Name:	CLARK RETAIL ENTERPRISES INC

N Address: City,State,Zip: Site Id: WMD Id:

Site Specific Name:

Mailing City/State/Zip:

Mailing Address:

Mailing County:

1019 BROADWAY ST ANN ARBOR, MI 48105 MID985620988 405951 CLARK #2121 3003 BUTTERFIELD RD 60523 Not reported

E15	AMERICAN SUZUKI MOTOR CORP
WSW	1012 PONTIAC TRL

1/4-1/2	ANN ARBOR, MI 48105
0.399 mi.	
2107 ft.	Site 1 of 3 in cluster E

BEA:

Site 1 of 3 in cluster E

**Relative:** Lower

Actual: 790 ft.

Name: Address: City,State,Zip: Secondary Address: BEA Number: District: Date Received: Submitter Name: Petition Determination: Petition Disclosure: Category: Determination 20107A: Reviewer: **Division Assigned:** Location ID: Submittal Type: Submittal Number: Approval Status: Workflow Status: Date Submitted: Date Completed: Township: Work Unit: Comments:

Not reported 1012 PONTIAC ST ANN ARBOR CITY, MI 48105 Not reported 625 Jackson 05/20/2005 1012 Associates LLC Affirmed 1 Ν Affirmed katkov ERD Not reported Not reported

S106896579 BEA WDS N/A

TC7055670.2s Page 68

Database(s)

EDR ID Number **EPA ID Number** 

S106896579

Organization: Contact: Contact Type:

Not reported Not reported Not reported

## WDS:

AMERICAN SUZUKI MOTOR CORP Name: Address: 1012 PONTIAC TRL City,State,Zip: ANN ARBOR, MI 48105 Site Id: MI000083584 WMD Id: 390435 Site Specific Name: AMERICAN SUZUKI MOTOR CORP Mailing Address: 1012 PONTIAC TRL Mailing City/State/Zip: 48105 Mailing County: WASHTENAW

Smelting Melting and Refining Furnace Exemption:

#### **1012 PONTIAC TRAIL** E16

LIO	TOTZ FONTIAG TRAIL
WSW	1012 PONTIAC TRAIL
1/4-1/2	ANN ARBOR, MI 48105
0.399 mi.	
2107 ft.	Site 2 of 3 in cluster E
Relative:	RCRA-VSQG:
Lower	Date Form Received b

US BROWNFIELDS FINDS ECHO

RCRA-VSQG 1000865592 MI000083584

RCRA-VSQG:	
Date Form Received by Agency:	20011231
Handler Name:	AMERICAN SUZUKI MOTOR CORP
Handler Address:	1012 PONTIAC TRL
Handler City,State,Zip:	ANN ARBOR, MI 48105
EPA ID:	MI0000083584
Contact Name:	DWAYNE ESCKELSON
Contact Address:	1012 PONTIAC TRL
Contact City,State,Zip:	ANN ARBOR, MI 48105
Contact Telephone:	734-747-9840
Contact Fax:	Not reported
Contact Email:	Not reported
Contact Title:	Not reported
EPA Region:	05
Land Type:	Private
•	
	Not reported
	Not reported
, , , , , , , , , , , , , , , , , , ,	Not reported
	Handler Activities
	Not reported
	Not reported
•	1012 PONTIAC TRL
<b>0</b>	ANN ARBOR, MI 48105
	AMERICAN SUZUKI MOTOR CORP
	Private
•	AMERICAN SUZUKI MOTOR CORP
	Private
	No
	No
	No
	No
, , , , , , , , , , , , , , , , , , ,	No
, , ,	No
Small Quantity On-Site Burner Exem	ption: No
	Date Form Received by Agency: Handler Name: Handler Address: Handler City,State,Zip: EPA ID: Contact Name: Contact Address: Contact City,State,Zip: Contact City,State,Zip: Contact Telephone: Contact Telephone: Contact Fax: Contact Fax: Contact Email: Contact Title: EPA Region:

No

Database(s)

EDR ID Number EPA ID Number

## 1012 PONTIAC TRAIL (Continued)

Underground Injection Control:	No
Off-Site Waste Receipt:	No
Universal Waste Indicator:	No
Universal Waste Destination Facility:	No
Federal Universal Waste:	No
Active Site Fed-Reg Treatment Storage and Disposal Facility:	Not reported
Active Site Converter Treatment storage and Disposal Facility:	Not reported
Active Site State-Reg Treatment Storage and Disposal Facility:	Not reported
Active Site State-Reg Handler:	
Federal Facility Indicator:	Not reported
Hazardous Secondary Material Indicator:	NN
Sub-Part K Indicator:	Not reported
Commercial TSD Indicator:	No
Treatment Storage and Disposal Type:	Not reported
2018 GPRA Permit Baseline:	Not on the Baseline
2018 GPRA Renewals Baseline:	Not on the Baseline
Permit Renewals Workload Universe:	Not reported
Permit Workload Universe:	Not reported
Permit Progress Universe:	Not reported
Post-Closure Workload Universe:	Not reported
Closure Workload Universe:	Not reported
202 GPRA Corrective Action Baseline:	No
Corrective Action Workload Universe:	No
Subject to Corrective Action Universe:	No
Non-TSDFs Where RCRA CA has Been Imposed Universe:	No
TSDFs Potentially Subject to CA Under 3004 (u)/(v) Universe:	No
TSDFs Only Subject to CA under Discretionary Auth Universe:	No
Corrective Action Priority Ranking:	No NCAPS ranking
Environmental Control Indicator:	No
Institutional Control Indicator:	No
Human Exposure Controls Indicator:	N/A
Groundwater Controls Indicator:	N/A
Operating TSDF Universe:	Not reported
Full Enforcement Universe:	Not reported
Significant Non-Complier Universe:	No
Unaddressed Significant Non-Complier Universe:	No
Addressed Significant Non-Complier Universe:	No
Significant Non-Complier With a Compliance Schedule Universe:	No
Financial Assurance Required:	Not reported
Handler Date of Last Change:	20110303
Recognized Trader-Importer:	No
Recognized Trader-Exporter:	No
Importer of Spent Lead Acid Batteries:	No
Exporter of Spent Lead Acid Batteries:	
	No Not reported
Recycler Activity Without Storage: Manifest Broker:	Not reported
Sub-Part P Indicator:	Not reported
Sub-Fait P Indicator.	No

Hazardous Waste Summary: Waste Code: Waste Description:

D001 IGNITABLE WASTE

Handler - Owner Operator: Owner/Operator Indicator: Owner/Operator Name:

Owner AMERICAN SUZUKI MOTOR CORP 1000865592

#### Map ID Direction Distance Elevation Site

#### MAP FINDINGS

Database(s)

EDR ID Number **EPA ID Number** 

#### 1000865592

#### 1012 PONTIAC TRAIL (Continued)

Current Record:

Legal Status: Private 19880101 Date Became Current: Date Ended Current: Not reported Owner/Operator Address: Not reported Owner/Operator City,State,Zip: Not reported Owner/Operator Telephone: Not reported Not reported Owner/Operator Telephone Ext: Owner/Operator Fax: Not reported Owner/Operator Email: Not reported Owner/Operator Indicator: Operator Owner/Operator Name: AMERICAN SUZUKI MOTOR CORP Legal Status: Private Date Became Current: 19880101 Date Ended Current: Not reported Owner/Operator Address: Not reported Owner/Operator City,State,Zip: Not reported Owner/Operator Telephone: Not reported Owner/Operator Telephone Ext: Not reported Owner/Operator Fax: Not reported Owner/Operator Email: Not reported Owner/Operator Indicator: Operator Owner/Operator Name: AMERICAN SUZUKI MOTOR CORP Legal Status: Private Date Became Current: 19880101 Date Ended Current: Not reported Owner/Operator Address: Not reported Owner/Operator City,State,Zip: Not reported Owner/Operator Telephone: Not reported Owner/Operator Telephone Ext: Not reported Owner/Operator Fax: Not reported Owner/Operator Email: Not reported Owner/Operator Indicator: Owner Owner/Operator Name: AMERICAN SUZUKI MOTOR CORP Legal Status: Private Date Became Current: 19880101 Date Ended Current: Not reported Owner/Operator Address: Not reported Owner/Operator City,State,Zip: Not reported Owner/Operator Telephone: Not reported Owner/Operator Telephone Ext: Not reported **Owner/Operator Fax:** Not reported Owner/Operator Email: Not reported Historic Generators: 20011231 Receive Date: AMERICAN SUZUKI MOTOR CORP Handler Name: Federal Waste Generator Description: Conditionally Exempt Small Quantity Generator Not reported State District Owner: Large Quantity Handler of Universal Waste: No Recognized Trader Importer: No Recognized Trader Exporter: No Spent Lead Acid Battery Importer: No Spent Lead Acid Battery Exporter: No

Yes

Database(s)

EDR ID Number EPA ID Number

1012 PONTIAC TRAIL (Continued)		1000865592
Non Storage Recycler Activity: Electronic Manifest Broker:	Not reported Not reported	
Receive Date: Handler Name: AMERICAN Federal Waste Generator Description State District Owner: Large Quantity Handler of Universal V Recognized Trader Importer: Recognized Trader Exporter: Spent Lead Acid Battery Importer: Spent Lead Acid Battery Exporter: Current Record: Non Storage Recycler Activity: Electronic Manifest Broker:	Not reported	
List of NAICS Codes and Descriptions: NAICS Code: NAICS Description:	441221 MOTORCYCLE, ATV, AND PERSONAL WATERCRAFT DEALERS	
Facility Has Received Notices of Violation		
Evaluation Action Summary: Evaluations:	No Evaluations Found	
US BROWNFIELDS: Name: Address: City,State,Zip: Recipient Name: Grant Type: Property Number: Parcel size: Latitude: Longitude: HCM Label: Map Scale: Point of Reference: Highlights: Datum: Acres Property ID: IC Data Access: Start Date: Redev Completition Date: Completed Date: Acres Cleaned Up: Cleanup Funding: Cleanup Funding: Cleanup Funding: Assessment Funding: Redev. Funding Source: Redev. Funding Source: Redev. Funding Source:	1012 PONTIAC TRAIL 1012 PONTIAC TRAIL ANN ARBOR, MI 48105 Washtenaw County Assessment - 1.04 42.289737 -83.73969 - - - World Geodetic System of 1984 12395 - - - -	

Database(s)

EDR ID Number **EPA ID Number** 

1000865592

Redevelopment Start Date: Assessment Funding Entity: Cleanup Funding Entity: Grant Type: Accomplishment Type: Accomplishment Count: Cooperative Agreement Number: Start Date: Ownership Entity: Completion Date: 6/30/2004 Current Owner: Did Owner Change: Ν Cleanup Required: Υ Video Available: -Photo Available: Institutional Controls Required: U IC Category Proprietary Controls: -IC Cat. Info. Devices: IC Cat. Gov. Controls: IC Cat. Enforcement Permit Tools: IC in place date: IC in place: U State/tribal program date: State/tribal program ID: State/tribal NFA date: Air cleaned: Asbestos found: Asbestos cleaned: Controled substance found: Controled substance cleaned: Drinking water affected: Drinking water cleaned: Groundwater affected: Groundwater cleaned: Lead contaminant found: Lead cleaned up: No media affected: Unknown media affected: Other cleaned up: Other metals found: Other metals cleaned: Other contaminants found: Other contams found description: PAHs found: PAHs cleaned up: PCBs found: PCBs cleaned up: Petro products found: Petro products cleaned: Sediments found: Sediments cleaned: Soil affected: Soil cleaned up: Surface water cleaned: VOCs found: VOCs cleaned: Cleanup other description:

Phase I Environmental Assessment

Ν 97566401 6/30/2004

Database(s)

EDR ID Number EPA ID Number

# 1012 PONTIAC TRAIL (Continued)

· · ·	
Num. of cleanup and re-dev. jobs:	-
Past use greenspace acreage:	-
Past use residential acreage:	-
Surface Water:	-
Past use commercial acreage:	-
Past use industrial acreage:	-
Future use greenspace acreage:	-
Future use residential acreage:	-
Future use commercial acreage:	-
Future use industrial acreage:	-
Superfund Fed. landowner flag:	-
Arsenic cleaned up:	-
Cadmium cleaned up:	-
Chromium cleaned up:	-
Copper cleaned up:	-
Iron cleaned up:	-
mercury cleaned up:	-
Nickel Cleaned Up:	-
No clean up:	-
Pesticides cleaned up:	-
Selenium cleaned up:	-
SVOCs cleaned up:	-
Unknown clean up:	-
Arsenic contaminant found:	-
Cadmium contaminant found:	-
Chromium contaminant found:	-
Copper contaminant found:	-
Iron contaminant found:	-
Mercury contaminant found:	-
Nickel contaminant found:	-
No contaminant found:	-
Pesticides contaminant found:	-
Selenium contaminant found:	-
SVOCs contaminant found:	-
Unknown contaminant found:	-
Future Use: Multistory	-
Media affected Bluiding Material:	-
Media affected indoor air:	-
Building material media cleaned up:	-
Indoor air media cleaned up:	-
Unknown media cleaned up:	-
Past Use: Multistory Property Description:	-
	- 1534
Below Poverty Number:	
Below Poverty Percent: Meidan Income:	33.09 5961
Meidan Income Number:	2277
Meidan Income Percent:	49.12
Vacant Housing Number:	49.12 347
Vacant Housing Percent:	347 13.51
Unemployed Number:	142
Unemployed Percent:	3.06
	0.00
Name:	1012 F
Address:	1012 F

Name:	1012 PONTIAC TRAIL
Address:	1012 PONTIAC TRAIL
City,State,Zip:	ANN ARBOR, MI 48105
Recipient Name:	Washtenaw County

# 1000865592

Database(s)

EDR ID Number EPA ID Number

1000865592

# 1012 PONTIAC TRAIL (Continued)

Grant Type:	Assessment
Property Number:	-
Parcel size:	1.04
Latitude:	42.289737
Longitude:	-83.73969
HCM Label:	-
Map Scale:	-
Point of Reference:	-
Highlights:	-
Datum:	World Geodetic System of 1984
Acres Property ID:	12395
IC Data Access:	-
Start Date:	8/1/2004
Redev Completition Date:	-
Completed Date:	8/1/2004
Acres Cleaned Up:	-
Cleanup Funding:	-
Cleanup Funding Source:	-
Assessment Funding:	-
Assessment Funding Source:	-
Redevelopment Funding:	-
Redev. Funding Source:	-
Redev. Funding Entity Name:	-
Redevelopment Start Date:	-
Assessment Funding Entity:	-
Cleanup Funding Entity:	-
Grant Type:	-
Accomplishment Type:	-
Accomplishment Count:	-
Cooperative Agreement Number: Start Date:	97566401
	-
Ownership Entity:	-
Completion Date: Current Owner:	-
Did Owner Change:	- N
Cleanup Required:	Ý
Video Available:	-
Photo Available:	_
Institutional Controls Required:	U
IC Category Proprietary Controls:	-
IC Cat. Info. Devices:	_
IC Cat. Gov. Controls:	_
IC Cat. Enforcement Permit Tools:	_
IC in place date:	_
IC in place:	U
State/tribal program date:	-
State/tribal program ID:	-
State/tribal NFA date:	_
Air cleaned:	-
Asbestos found:	-
Asbestos cleaned:	-
Controled substance found:	-
Controled substance cleaned:	-
Drinking water affected:	-
Drinking water cleaned:	-
Groundwater affected:	-
Groundwater cleaned:	-

.

-

.

-

-

-

-

 Database(s)

EDR ID Number EPA ID Number

Lead contaminant found:
Lead cleaned up:
No media affected:
Unknown media affected:
Other cleaned up:
Other metals found:
Other metals cleaned:
Other contaminants found:
Other contams found description:
PAHs found:
PAHs cleaned up: PCBs found:
PCBs cleaned up:
Petro products found:
Petro products cleaned:
Sediments found:
Sediments cleaned:
Soil affected:
Soil cleaned up:
Surface water cleaned:
VOCs found:
VOCs cleaned:
Cleanup other description:
Num. of cleanup and re-dev. jobs:
Past use greenspace acreage:
Past use residential acreage:
Surface Water:
Past use commercial acreage:
Past use industrial acreage:
Future use greenspace acreage:
Future use residential acreage:
Future use commercial acreage:
Future use industrial acreage:
Superfund Fed. landowner flag:
Arsenic cleaned up:
Cadmium cleaned up:
Chromium cleaned up:
Copper cleaned up:
Iron cleaned up:
mercury cleaned up:
Nickel Cleaned Up:
No clean up:
Pesticides cleaned up: Selenium cleaned up:
Svocs cleaned up:
Unknown clean up: Arsenic contaminant found:
Cadmium contaminant found:
Chromium contaminant found:
Copper contaminant found:
Iron contaminant found:
Mercury contaminant found:
Nickel contaminant found:
No contaminant found:
Pesticides contaminant found:
Selenium contaminant found:
SVOCs contaminant found:

1000865592

Database(s)

EDR ID Number EPA ID Number

# 1000865592

#### 1012 PONTIAC TRAIL (Continued)

Unknown contaminant found:	-
Future Use: Multistory	-
Media affected Bluiding Material:	-
Media affected indoor air:	-
Building material media cleaned up:	-
Indoor air media cleaned up:	-
Unknown media cleaned up:	-
Past Use: Multistory	-
Property Description:	-
Below Poverty Number:	1534
Below Poverty Percent:	33.09
Meidan Income:	5961
Meidan Income Number:	2277
Meidan Income Percent:	49.12
Vacant Housing Number:	347
Vacant Housing Percent:	13.51
Unemployed Number:	142
Unemployed Percent:	3.06

# FINDS:

Registry ID: 110003561306

Click Here for FRS Facility Detail Report:

Environmental Interest/Information System:

RCRAInfo is a national information system that supports the Resource Conservation and Recovery Act (RCRA) program through the tracking of events and activities related to facilities that generate, transport, and treat, store, or dispose of hazardous waste. RCRAInfo allows RCRA program staff to track the notification, permit, compliance, and corrective action activities required under RCRA. 110039533332

Registry ID:

Click Here for FRS Facility Detail Report:

Environmental Interest/Information System:

US EPA Assessment, Cleanup and Redevelopment Exchange System (ACRES) is an federal online database for Brownfields Grantees to electronically submit data directly to EPA.

<u>Click this hyperlink</u> while viewing on your computer to access additional FINDS: detail in the EDR Site Report.

# ECHO:

Envid: Registry ID: DFR URL: Name: Address: City,State,Zip: 1000865592 110003561306 http://echo.epa.gov/detailed-facility-report?fid=110003561306 AMERICAN SUZUKI MOTOR CORP 1012 PONTIAC TRL ANN ARBOR, MI 48105

Database(s)

EDR ID Number EPA ID Number

E17 WSW 1/4-1/2 0.399 mi.	1012 PONTIAC ST 1012 PONTIAC ST WASHTENAW (County), MI 48105	INVENTORY S114021903 BEA N/A
2107 ft.	Site 3 of 3 in cluster E	
Relative: Lower Actual: 790 ft.	INVENTORY: Name: 1012 PONTIAC ST Address: 1012 PONTIAC ST City,State,Zip: MI 48105 Township: Ann Arbor City District: Jackson Data Source: Risks Not Determined Location ID: 75729 Lust Name: Not reported Regulatory Progra <b>201</b> Release Status: Not reported Project Manager: Tiernan, Gerald Latitude: 42.2896 Longitude: -83.7398	
	BEA: Name: Address: City,State,Zip: Secondary Address: BEA Number: District: Date Received: Submitter Name: Petition Determination: Petition Disclosure: Category: Determination 20107A: Reviewer: Division Assigned: Location ID: Submittal Type: Submittal Type: Submittal Number: Approval Status: Workflow Status: Date Submitted: Date Completed: Township: Work Unit: Comments: Organization: Contact: Contact Type:	1012 PONTIAC ST 1012 PONTIAC ST MI 48105 Not reported Not reported 05/20/2005 Not reported Not reported Not reported Not reported Not reported Not reported Not reported Not reported 81000674 Baseline Environmental Assessment P200500625JK RRD Received Submitted 2005-05-24 09:43:04 Not reported Ann Arbor City Jackson They needed to do additional sampling fro their Due Care Plan, thus they submitted later info on June 9, 13, 21 and 23, 2005. 1012 Associates LLC Edward Schaffran Submitter Contact

Database(s)

EDR ID Number EPA ID Number

18 WSW 1/4-1/2 0.431 mi. 2277 ft.	COMMERCIAL PROPERTY 990 BROADWAY ST ANN ARBOR CITY, MI 48105		INVENTORY BEA	S110300827 N/A
Relative: Lower Actual: 771 ft.	INVENTORY: Name: 990 BROADWAY ST Address: 990 BROADWAY ST City,State,Zip: MI 48105 Township: Ann Arbor City District: Jackson Data Source: Risks Not Determined Location ID: 75909 Lust Name: Not reported Regulatory Progra201 Release Status: Not reported Project Manager: Tiernan, Gerald Latitude: 42.2892 Longitude: -83.7391			
	BEA: Name: Address: City,State,Zip: Secondary Address: BEA Number: District: Date Received: Submitter Name: Petition Determination: Petition Determination: Petition Determination: Petition Determination: Petition Dotelosure: Category: Determination 20107A: Reviewer: Division Assigned: Location 1D: Submittal Type: Submittal Type: Submittal Type: Submittal Type: Submittal Number: Approval Status: Date Submitted: Date Completed: Township: Work Unit: Comments: Organization: Contact: Contact: Contact: Contact Type: Name: Address: City,State,Zip: Secondary Address: BEA Number: Date Received: Submitter Name: Petition Determination:	990 BROADWAY ST 990 BROADWAY ST MI 48105 Not reported Not reported 03/02/2010 Not reported Not reported Not reported Not reported Not reported Not reported Not reported Not reported 81000854 Baseline Environmental Assessment B201001015JK RRD Received Submitted 2010-03-04 15:13:05 Not reported Ann Arbor City Jackson Not reported Regents of the University of Michigan Timothy Cullen Submitter Contact COMMERCIAL PROPERTY 990 BROADWAY ST ANN ARBOR CITY, MI 48105 Not reported 1015 Jackson 03/02/2010 Regents of the University of Michigan Not reported		

0

Ν

No Request

Not reported

Not reported

Not reported

Not reported

Not reported Not reported

Not reported

Not reported

Not reported Not reported

Not reported

Not reported Not reported

katkov RRD

Database(s)

EDR ID Number **EPA ID Number** 

S110300827

Petition Disclosure: Category: Determination 20107A: Reviewer: Division Assigned: Location ID: Submittal Type: Submittal Number: Approval Status: Workflow Status: Date Submitted: Date Completed: Township: Work Unit: Comments: Organization: Contact: Contact Type:

#### F19 DTE ENERGY - ANN ARBOR SERVICE CENTER SW 982 BROADWAY STREET 1/4-1/2 ANN ARBOR CITY, MI 48105 0.446 mi. Site 1 of 2 in cluster F 2357 ft. Relative: А

Lower

Actual: 763 ft.

AUL:	
Name:	DTE ENERGY - ANN ARBOR SERVICE CENTER
Address:	982 BROADWAY STREET
City,State,Zip:	ANN ARBOR CITY, MI 48105
Status:	Pending
Site Name:	DTE Energy - Ann Arbor Service Center
Property:	On-Site
Land Use Restriction Type:	RC
Program Type:	Part 201
Program Support Assigned User:	Not reported
Program Support Assigned Date:	Not reported
Legal Description Of Property:	Site Address
Based On The Deq Ref #:	11120116078
MDEQ Reference Number:	RC-RRD-201-16-078
Property Or Description Restricted Area:	Not reported
Lead Division:	RRD
File Name Of Hyperlinked Legal Doc:	Not reported
Mapped Polygons Area In Acres:	Not reported
Mapped Polygons Area In Square Miles:	Not reported
Date Data Entry Started:	Not reported
Date Data Entry Finished:	Not reported
Individual Or Staff Assoc With The Mapping:	Not reported
Program Used To Map Restricted Features:	Not reported
Date Legal Paperwork Stamped/Filed/Register Of Deeds:	Not reported
Commercial I Land Use Restriction:	0
Commercial li Land Use Restriction:	0
Commercial lii Land Use Restriction:	0
Commercial Iv Land Use Restriction:	0
Industrial Land Use Restriction:	0
Residential Land Use Restriction:	0
Recreational Land Use Restriction:	0
Multiple Land-Use Restrictions:	0
Site Specific Restrictions:	0

N/A

# AUL S119713374

Map ID Direction	MAP FINDINGS	
Distance Elevation Site	Database(s)	EDR ID Number EPA ID Number
DTE ENERGY - ANN ARBOR SERVICE CEN	TER (Continued)	S119713374
Groundwater Consumption Restrictions:	0	
Groundwater Contact Restrictions: Special Well Construction Requirements:	0 0	
Special Weil Construction Requirements. Special Building Restrictions:	0	
Excavation And Soil Movement Restrictio		
Soil Movement Requirements: There Is A Restriction On All Constructior	0 n: 0	
Monitoring Well Protected, No Tampering		
There Is An Exposure Barrier In Place:	0	
There Is A Health And Safety Plan:	0	
There Is A Permanent Marker On The Sit		
	20161216 - Reference number was requested by Vincent Buenin Environmental Corporation - Nick Ekel	ng of TRC
	Not reported	
	•	
F20 ANN ARBOR SERVICE CENTER	LUST	U000266565
SW 982 BROADWAY ST	UST	N/A
1/4-1/2 ANN ARBOR, MI 48105	INVENTORY	
0.446 mi. 2357 ft. Site 2 of 2 in cluster F	Financial Assurance WDS	
Relative: LUST:		
	SERVICE CENTER	
Actual: Address: 982 BROADV 763 ft. City,State,Zip: ANN ARBOR		
Facility ID: 00010778		
Source: STATE OF M		
Owner Name: DTEEnergy L Owner Address: Not reported	LC	
Owner City,St,Zip: UNKNOWN,	MI	
Owner Contact: Not reported		
Owner Phone: Not reported		
Country: USA		
District: Jackson Site Name: Ann Arbor Se	ervice Center	
Latitude: 42.28908		
Longitude: -83.73889		
Date of Collection: 11/17/2003		
Method of Collection: GPS Code M Accuracy: 40	loss Standard Desitioning Sarviss SA Off	
,	leas. Standard Positioning Service SA Off	
Accuracy Value Unit: FEET	leas. Standard Positioning Service SA Off	
Horizontal Data: NAD83	leas. Standard Positioning Service SA Off	
Horizontal Data: NAD83 Point Line Area: POINT	Ū	
Horizontal Data: NAD83 Point Line Area: POINT Desc Category: Plant Entranc	Ū	
Horizontal Data: NAD83 Point Line Area: POINT	Ū	
Horizontal Data:NAD83Point Line Area:POINTDesc Category:Plant EntrancRegulatory Program:Not reportedRisk Condition:Not reportedProject Manager:Not reported	Ū	
Horizontal Data:NAD83Point Line Area:POINTDesc Category:Plant EntrancRegulatory Program:Not reportedRisk Condition:Not reportedProject Manager:Not reportedSenate District:Not reported	Ū	
Horizontal Data:NAD83Point Line Area:POINTDesc Category:Plant EntrancRegulatory Program:Not reportedRisk Condition:Not reportedProject Manager:Not reported	Ū	
Horizontal Data:NAD83Point Line Area:POINTDesc Category:Plant EntrancRegulatory Program:Not reportedRisk Condition:Not reportedProject Manager:Not reportedSenate District:Not reportedHouse District:Not reportedUS Congressional District:Not reportedLeak Number:C-1243-97	Ū	
Horizontal Data:NAD83Point Line Area:POINTDesc Category:Plant EntrancRegulatory Program:Not reportedRisk Condition:Not reportedProject Manager:Not reportedSenate District:Not reportedHouse District:Not reportedUS Congressional District:Not reportedLeak Number:C-1243-97Release Date:12/11/1997	Ū	
Horizontal Data:NAD83Point Line Area:POINTDesc Category:Plant EntrancRegulatory Program:Not reportedRisk Condition:Not reportedProject Manager:Not reportedSenate District:Not reportedHouse District:Not reportedUS Congressional District:Not reportedLeak Number:C-1243-97Release Date:12/11/1997Substance Released:Gasoline	Ū	
Horizontal Data:NAD83Point Line Area:POINTDesc Category:Plant EntrancRegulatory Program:Not reportedRisk Condition:Not reportedProject Manager:Not reportedSenate District:Not reportedHouse District:Not reportedUS Congressional District:Not reportedLeak Number:C-1243-97Release Date:12/11/1997	Ū	

Database(s)

EDR ID Number EPA ID Number

#### ANN ARBOR SERVICE CENTER (Continued)

Name: Address: City,State,Zip: Facility Type: Facility ID: **Owner Name:** Owner Address: Owner City: Owner State: Owner Zip: **Owner Contact:** Owner Phone: Contact: Contact Phone: Date of Collection: Accuracy Horizontal Datum: Accuracy Value Unit: Source: Point Line Area: Desc Category: Method of Collection: District: Tank ID: Capacity: Tank Status: Substance: Install Date: Remove Date: Tank Number: Tank Details Compartments: Tank Release Detection: Pipe Release Detection: **Piping Material:** Piping Type: Tank Construction: Impressed Device: Latitude: Longitude: Name: Address: City,State,Zip: Facility Type: Facility ID: **Owner Name:** Owner Address:

Owner City:

Owner Zip:

Contact: Contact Phone:

Accuracy: Horizontal Datum:

Owner State:

**Owner Contact:** 

Date of Collection:

Owner Phone:

ANN ARBOR SERVICE CENTER 982 BROADWAY ST ANN ARBOR 48105-1804 ACTIVE 00010778 DTE ENERGY LLC ONE ENERGY PLAZA 655 GO DETROIT MI 48226 Not reported 3132352745 Frank LeForce (313) 235-2745 11/17/2003 40 NAD83 FEET STATE OF MICHIGAN POINT Plant Entrance (Freight) GPS Code Meas. Standard Positioning Service SA Off Region 2 - Jackson District Office 405 12000 Currently In Use Diesel, Gasoline, Other (BULK HEADED) 11/14/1997 Not reported 42.28908 -83.73889 ANN ARBOR SERVICE CENTER 982 BROADWAY ST ANN ARBOR 48105-1804 ACTIVE 00010778 DTE ENERGY LLC ONE ENERGY PLAZA 655 GO DETROIT MI 48226 Not reported 3132352745 Frank LeForce (313) 235-2745 11/17/2003 40 NAD83

Database(s)

EDR ID Number EPA ID Number

# ANN

NN ARBOR SERVIC	E CENTER (Cont	inued)
Accuracy Value U Source: Point Line Area: Desc Category: Method of Collect District: Tank ID: Capacity: Tank Status: Substance: Install Date: Remove Date: Tank Number: Tank Number: Tank Neteails Com Tank Release Dee Pipe Release Dee Pipe Release Dee Pipe Release Dee Piping Material: Piping Type: Tank Constructio Impressed Device Latitude: Longitude:	tion: npartments: ntection: tection: n:	FEET STATE OF MICHIGAN POINT Plant Entrance (Freight) GPS Code Meas. Standard Positioning Service SA Off Region 2 - Jackson District Office 102 10000 Removed from Ground Gasoline 04/22/1970 11/10/1997 Not reported Not reported
INVENTORY: Name: Address: City,State,Zip: Township: District: Data Source: Location ID: Lust Name: Regulatory Progr. Release Status: Project Manager: Latitude: Longitude:	Open	ST 48105 ined
Name: Address: City,State,Zip: Township: District: Data Source: Location ID: Lust Name: Regulatory Progr. Release Status: Project Manager: Latitude: Longitude:	982 BROADWAY ANN ARBOR, MI Ann Arbor City Jackson Risks Present but 4261 Not reported a201 Not reported	48105
FINANCIAL ASSUR Name: Address: City,State,Zip:	Al 98	NN ARBOR SERVICE CENTER 32 BROADWAY ST NN ARBOR, MI 48105-1804

ANN ARBOR SERVICE CENTER (Continued)

Facility ID:

Project Manager:

Not reported

MAP FINDINGS

00010778

Database(s)

EDR ID Number EPA ID Number

	Exempt: Expiration Date: Bond Rating Tests: Commerical Insurance: Guarantee: Letter of Credit: Risk Retention Group: Self Insurance:	No 04/23/2022 Not reported Not reported Not reported Not reported CHECKED	
	State Funds: Surety Bond: Trust Funds: Year:	Not reported Not reported Not reported 2021	
	WDS: Name: Address: City,State,Zip: Site Id: WMD Id: Site Specific Name: Mailing Address: Mailing City/State/Zip: Mailing County:	DTE ELECTRIC COMPANY 982 BROADWAY ANN ARBOR, MI 48105 MID000721654 392571 DTE ANN ARBOR SERVICE CENTER 1 ENERGY PLZ 48226 WAYNE	
21 North 1/2-1	LESLIE SCIENCE CENTER 1831 TRAVER RD ANN ARBOR, MI 48105		LUST UST INVENTORY
0.503 mi. 2658 ft.	- ,		DEL PART 201 WDS
0.503 mi. 2658 ft. Relative:	LUST:		
0.503 mi. 2658 ft.	LUST: Name: Address:	LESLIE SCIENCE CENTER 1831 TRAVER RD	
0.503 mi. 2658 ft. Relative: Higher	LUST: Name: Address: City,State,Zip:	1831 TRAVER RD ANN ARBOR, MI 48105-	
0.503 mi. 2658 ft. Relative: Higher Actual:	LUST: Name: Address:	1831 TRAVER RD	
0.503 mi. 2658 ft. Relative: Higher Actual:	LUST: Name: Address: City,State,Zip: Facility ID: Source: Owner Name:	1831 TRAVER RD ANN ARBOR, MI 48105- 00010593 STATE OF MICHIGAN Cityof Ann Arbor	
0.503 mi. 2658 ft. Relative: Higher Actual:	LUST: Name: Address: City,State,Zip: Facility ID: Source:	1831 TRAVER RD ANN ARBOR, MI 48105- 00010593 STATE OF MICHIGAN	
0.503 mi. 2658 ft. Relative: Higher Actual:	LUST: Name: Address: City,State,Zip: Facility ID: Source: Owner Name: Owner Address: Owner City,St,Zip: Owner Contact:	1831 TRAVER RD ANN ARBOR, MI 48105- 00010593 STATE OF MICHIGAN Cityof Ann Arbor Not reported UNKNOWN, MI Not reported	
0.503 mi. 2658 ft. Relative: Higher Actual:	LUST: Name: Address: City,State,Zip: Facility ID: Source: Owner Name: Owner Address: Owner City,St,Zip:	1831 TRAVER RD ANN ARBOR, MI 48105- 00010593 STATE OF MICHIGAN Cityof Ann Arbor Not reported UNKNOWN, MI	
0.503 mi. 2658 ft. Relative: Higher Actual:	LUST: Name: Address: City,State,Zip: Facility ID: Source: Owner Name: Owner Name: Owner Address: Owner City,St,Zip: Owner Contact: Owner Phone: Country: District:	1831 TRAVER RD ANN ARBOR, MI 48105- 00010593 STATE OF MICHIGAN Cityof Ann Arbor Not reported UNKNOWN, MI Not reported Not reported USA Jackson	
0.503 mi. 2658 ft. Relative: Higher Actual:	LUST: Name: Address: City,State,Zip: Facility ID: Source: Owner Name: Owner Name: Owner Address: Owner City,St,Zip: Owner Contact: Owner Phone: Country: District: Site Name:	1831 TRAVER RD ANN ARBOR, MI 48105- 00010593 STATE OF MICHIGAN Cityof Ann Arbor Not reported UNKNOWN, MI Not reported Not reported USA Jackson Leslie Science Center	
0.503 mi. 2658 ft. Relative: Higher Actual:	LUST: Name: Address: City,State,Zip: Facility ID: Source: Owner Name: Owner Address: Owner City,St,Zip: Owner Contact: Owner Phone: Country: District: Site Name: Latitude: Longitude:	1831 TRAVER RD ANN ARBOR, MI 48105- 00010593 STATE OF MICHIGAN Cityof Ann Arbor Not reported UNKNOWN, MI Not reported Not reported USA Jackson	
0.503 mi. 2658 ft. Relative: Higher Actual:	LUST: Name: Address: City,State,Zip: Facility ID: Source: Owner Name: Owner Address: Owner City,St,Zip: Owner Contact: Owner Phone: Country: District: Site Name: Latitude: Longitude: Date of Collection:	1831 TRAVER RD ANN ARBOR, MI 48105- 00010593 STATE OF MICHIGAN Cityof Ann Arbor Not reported UNKNOWN, MI Not reported USA Jackson Leslie Science Center 42.30059 -83.72887 01/11/2001	
0.503 mi. 2658 ft. Relative: Higher Actual:	LUST: Name: Address: City,State,Zip: Facility ID: Source: Owner Name: Owner Address: Owner City,St,Zip: Owner Contact: Owner Phone: Country: District: Site Name: Latitude: Longitude:	1831 TRAVER RD ANN ARBOR, MI 48105- 00010593 STATE OF MICHIGAN Cityof Ann Arbor Not reported UNKNOWN, MI Not reported USA Jackson Leslie Science Center 42.30059 -83.72887	
0.503 mi. 2658 ft. Relative: Higher Actual:	LUST: Name: Address: City,State,Zip: Facility ID: Source: Owner Name: Owner Address: Owner City,St,Zip: Owner Contact: Owner Phone: Country: District: Site Name: Latitude: Longitude: Date of Collection: Method of Collection: Accuracy: Accuracy Value Unit:	1831 TRAVER RD ANN ARBOR, MI 48105- 00010593 STATE OF MICHIGAN Cityof Ann Arbor Not reported UNKNOWN, MI Not reported USA Jackson Leslie Science Center 42.30059 -83.72887 01/11/2001 Address Matching-House Number 100 FEET	
0.503 mi. 2658 ft. Relative: Higher Actual:	LUST: Name: Address: City,State,Zip: Facility ID: Source: Owner Name: Owner Address: Owner City,St,Zip: Owner Contact: Owner Phone: Country: District: Site Name: Latitude: Longitude: Date of Collection: Method of Collection: Accuracy: Accuracy Value Unit: Horizontal Data:	1831 TRAVER RD ANN ARBOR, MI 48105- 00010593 STATE OF MICHIGAN Cityof Ann Arbor Not reported UNKNOWN, MI Not reported USA Jackson Leslie Science Center 42.30059 -83.72887 01/11/2001 Address Matching-House Number 100 FEET NAD83	
0.503 mi. 2658 ft. Relative: Higher Actual:	LUST: Name: Address: City,State,Zip: Facility ID: Source: Owner Name: Owner Address: Owner City,St,Zip: Owner Contact: Owner Phone: Country: District: Site Name: Latitude: Longitude: Date of Collection: Method of Collection: Accuracy: Accuracy Value Unit: Horizontal Data: Point Line Area:	1831 TRAVER RD ANN ARBOR, MI 48105- 00010593 STATE OF MICHIGAN Cityof Ann Arbor Not reported UNKNOWN, MI Not reported USA Jackson Leslie Science Center 42.30059 -83.72887 01/11/2001 Address Matching-House Number 100 FEET NAD83 POINT	
0.503 mi. 2658 ft. Relative: Higher Actual:	LUST: Name: Address: City,State,Zip: Facility ID: Source: Owner Name: Owner Address: Owner City,St,Zip: Owner Contact: Owner Phone: Country: District: Site Name: Latitude: Longitude: Date of Collection: Method of Collection: Accuracy: Accuracy Value Unit: Horizontal Data:	1831 TRAVER RD ANN ARBOR, MI 48105- 00010593 STATE OF MICHIGAN Cityof Ann Arbor Not reported UNKNOWN, MI Not reported USA Jackson Leslie Science Center 42.30059 -83.72887 01/11/2001 Address Matching-House Number 100 FEET NAD83	

U000266565

U000266223

N/A

TC7055670.2s Page 84

Database(s)

EDR ID Number EPA ID Number

# LESLIE SCIENCE CENTER (Continued)

	Canada District	, Nat	
	Senate District:	Not repo	
	House District:	Not repo	
	US Congressional District:	NOT repo	neu
	Leak Number:	C-1223-8	39
	Release Date:	12/20/19	
	Substance Released:	Not repo	
	Release Status:	Closed	
	Release Closed Date:	08/23/19	94
03	ST: Name:		
	Address:		LESLIE SCIENCE CENTER 1831 TRAVER RD
	City,State,Zip:		ANN ARBOR 48105-1240
	Facility Type:		CLOSED
	Facility ID:		00010593
	Owner Name:		CITY OF ANN ARBOR
	Owner Address:		PO BOX 8647 100 N FIFTH AVE
	Owner City:		ANN ARBOR
	Owner State:		MI
	Owner Zip:		48107
	Owner Contact:		Not reported
	Owner Phone:		7347946000
	Contact:		EMILIE POLENS
	Contact Phone:		(734) 994-2780
	Date of Collection:		01/11/2001
	Accuracy:		100
	Horizontal Datum:		NAD83
	Accuracy Value Unit:		FEET
	Source:		STATE OF MICHIGAN
	Point Line Area:		POINT
	Desc Category:		Plant Entrance (Freight)
	Method of Collection:		Address Matching-House Number
	District:		Region 2 - Jackson District Office
	Tank ID:		1
	Capacity:		Not reported
	Tank Status:		Removed from Ground
	Substance:		Gasoline
	Install Date:		Not reported
	Remove Date:		12/01/1989
	Tank Number:		Not reported
	Tank Details Compartmen	ts:	Not reported
	Tank Release Detection:		Not reported
	Pipe Release Detection:		Not reported
	Piping Material:		Not reported
	Piping Type:		Not reported
	Tank Construction:		Not reported
	Impressed Device:		Not reported
	Latitude:		42.30059
	Longitude:		-83.72887
IN	VENTORY:		
	Name: LESLIE	SCIENCE	CENTER

IN	VE	NT	OR	`
IN	VE	NT	OR	ĺ

Name:	LESLIE SCIENCE CENTER
Address:	1831 TRAVER RD
City,State,Zip:	ANN ARBOR, MI 48105
Township:	Ann Arbor
District:	Jackson

Database(s)

EDR ID Number EPA ID Number

56

# LESLIE SCIENCE CENTER (Continued)

Data Source:Not reportedLocation ID:41324Lust Name:Leslie Science CenterRegulatory Progratt3Release Status:ClosedProject Manager:Hiske, TerryLatitude:42.300597Longitude:-83.728879

DEL\_PART201: Facility ID: Status:

81000135 Deleted - available documentation does not support listing

# WDS:

Name: Address: City,State,Zip: Site Id: WMD Id: Site Specific Name: Mailing Address: Mailing City/State/Zip: Mailing County: CITY OF ANN ARBOR PARKS & RECREATION 1831 TRAVER RD ANN ARBOR, MI 48105 MIK818325227 468621 LESLIE SCIENCE CENTER 1831 TRAVER RD 48105 WASHTENAW

22 SSE 1/2-1 0.518 mi. 2735 ft.	UNIV OF MICH HOSPI FULLER RD. ANN ARBOR, MI 4810		PART 201 INVENTORY	S10359505 N/A
Relative: Higher Actual: 835 ft.	PART 201: Facility ID: Facility Status: Source: SAM Score: SAM Score Date: Township: Range: Section: Quarter: Quarter: Pollutants:	81000041 Interim Response in progress Not reported 26 06/15/2004 02S 06E 28 NE NW NW Nitrate		
	INVENTORY: Name: Address: City,State,Zip: Township: District: Data Source: Location ID: Lust Name: Regulatory Progra Release Status: Project Manager: Latitude:			

Map ID Direction		MAP FINDINGS		
Distance Elevation	Site		Database(s)	EDR ID Number EPA ID Number
	UNIV OF MICH HOSPITAL FU Longitude: -83.729			S103595056
23 WSW 1/2-1 0.525 mi. 2770 ft.	THE ANN ARBOR GAS CO BROADWAY STREET ANN ARBOR, MI 48104		EDR MGP	1008408081 N/A
Relative: Lower Actual: 768 ft.	u	Iternate Name:THE WASHTENAW GAS CO. The former tilizing both the coal carbonization and carburetted water perated from approximately 1899 to the early 1940s		uced gas
24 NE 1/2-1 0.590 mi. 3114 ft. Relative:	NORTH CAMPUS SHELL LLC 1800 PLYMOUTH RD ANN ARBOR, MI 48105		LUST UST AUL PART 201 INVENTORY inancial Assurance WDS	U003102836 N/A
Higher Actual: 890 ft.	LUST: Name: Address: City,State,Zip: Facility ID: Source: Owner Name: Owner Address: Owner City,St,Zip: Owner Contact: Owner Phone: Country: District: Site Name: Latitude: Longitude: Date of Collection: Accuracy: Accuracy Value Unit: Horizontal Data: Point Line Area: Desc Category: Regulatory Program: Risk Condition: Project Manager: Senate District: House District: US Congressional District Leak Number: Release Date: Substance Released: Release Status: Release Closed Date:	NORTH CAMPUS SHELL LLC 1800 PLYMOUTH RD ANN ARBOR, MI 48105-1873 00010425 STATE OF MICHIGAN Equilon Enterprises Llc 41700 Gardenbrook Rd Ste 135 Novi, MI 48375- Not reported Not reported US Jackson Shell Oil 42.29777 -83.72183 10/21/2003 GPS Code Meas. Standard Positioning Service SA Off 100 FEET NAD83 POINT Plant Entrance (Freight) Not reported Not reported		

Database(s)

EDR ID Number EPA ID Number

# NORTH CAMPUS SHELL LLC (Continued)

	(commund)
Leak Number:	C-0861-90
Release Date:	05/16/1990
Substance Released:	Not reported
Release Status:	Open
Release Closed Date:	Not reported
Leak Number:	C-1070-95
Release Date:	09/27/1995
Substance Released:	Gasoline
Release Status:	Open
Release Closed Date:	Not reported
Leak Number:	C-1307-95
Release Date:	12/20/1995
Substance Released:	Gasoline
Release Status:	Open
Release Closed Date:	Not reported
Leak Number:	C-1949-90
Release Date:	10/03/1990
Substance Released:	Not reported
Release Status:	Open
Release Closed Date:	Not reported
UST:	
Name: Address: City,State,Zip: Facility Type: Facility ID: Owner Name: Owner Address: Owner Address: Owner City: Owner State: Owner State: Owner Zip: Owner Contact: Owner Phone: Contact: Contact Phone: Date of Collection: Accuracy: Horizontal Datum: Accuracy Value Unit: Source:	NORTH CAMPUS SHELL LLC 1800 PLYMOUTH RD ANN ARBOR 48105-1873 ACTIVE 00010425 Not reported 19855 W. OUTER DR. STE. 207 W DEARBORN MI 48124 Not reported 3136249911 Daryoush Zahrave Not reported 10/21/2003 100 NAD83 FEET STATE OF MICHIGAN
Point Line Area: Desc Category: Method of Collection: District: Tank ID: Capacity: Tank Status: Substance: Install Date: Remove Date: Tank Number: Tank Details Compartment Tank Release Detection: Pipe Release Detection:	POINT Plant Entrance (Freight) GPS Code Meas. Standard Positioning Service SA Off Region 2 - Jackson District Office 9 1000 Currently In Use Used Oil 12/01/1990 Not reported Not reported

Database(s)

EDR ID Number EPA ID Number

## NORTH CAMPUS SHELL LLC (Continued)

Piping Material: Not reported Not reported Piping Type: Tank Construction: Not reported Impressed Device: Not reported Latitude: Longitude: Name: Address: City,State,Zip: Facility Type: Facility ID: Owner Name: Owner Address: Owner City: Owner State: MI 48124 Owner Zip: **Owner Contact:** Owner Phone: Contact: Contact Phone: Date of Collection: 100 Accuracy: Horizontal Datum: Accuracy Value Unit: FEET Source: Point Line Area: Desc Category: Method of Collection: District: Tank ID: 5 Capacity: 550 Tank Status: Substance: Install Date: Remove Date: Tank Number: Tank Details Compartments: Tank Release Detection: Pipe Release Detection: Piping Material: Piping Type: Tank Construction: Impressed Device: Latitude: Longitude: Name: Address: City,State,Zip: Facility Type: Facility ID: **Owner Name:** Owner Address: Owner City: **Owner State:** MI Owner Zip: 48124

42.29777 -83.72183 NORTH CAMPUS SHELL LLC 1800 PLYMOUTH RD ANN ARBOR 48105-1873 ACTIVE 00010425 Not reported 19855 W. OUTER DR. STE. 207 W DEARBORN Not reported 3136249911 Daryoush Zahrave Not reported 10/21/2003 NAD83 STATE OF MICHIGAN POINT Plant Entrance (Freight) GPS Code Meas. Standard Positioning Service SA Off Region 2 - Jackson District Office Removed from Ground Used Oil 04/17/1963 11/30/1990 Not reported 42.29777 -83.72183 NORTH CAMPUS SHELL LLC 1800 PLYMOUTH RD ANN ARBOR 48105-1873 ACTIVE 00010425 Not reported 19855 W. OUTER DR. STE. 207 W DEARBORN

Database(s)

EDR ID Number **EPA ID Number** 

#### NORTH CAMPUS SHELL LLC (Continued)

Contact:

Accuracy

Source:

District: Tank ID:

Capacity:

Tank Status:

Substance:

Install Date:

Piping Type:

Latitude:

Name: Address:

Longitude:

Facility Type:

Facility ID:

Owner City:

Owner Zip:

Contact:

Accuracy:

Source:

District: Tank ID:

Capacity:

Tank Status:

Substance:

Owner State:

**Owner Contact:** Not reported Owner Phone: 3136249911 Daryoush Zahrave Contact Phone: Not reported Date of Collection: 10/21/2003 100 Horizontal Datum: NAD83 Accuracy Value Unit: FEET STATE OF MICHIGAN Point Line Area: POINT Desc Category: Plant Entrance (Freight) GPS Code Meas. Standard Positioning Service SA Off Method of Collection: Region 2 - Jackson District Office 4 8000 Currently In Use Gasoline 10/01/1971 Remove Date: Not reported Tank Number: Not reported Tank Details Compartments: Not reported Tank Release Detection: Not reported Pipe Release Detection: Not reported **Piping Material:** Not reported Not reported Tank Construction: Not reported Impressed Device: Not reported 42.29777 -83.72183 NORTH CAMPUS SHELL LLC 1800 PLYMOUTH RD City.State.Zip: ANN ARBOR 48105-1873 ACTIVE 00010425 Owner Name: Not reported Owner Address: 19855 W. OUTER DR. STE. 207 W DEARBORN MI 48124 **Owner Contact:** Not reported Owner Phone: 3136249911 Daryoush Zahrave Contact Phone: Not reported 10/21/2003 Date of Collection: 100 Horizontal Datum: NAD83 Accuracy Value Unit: FEET STATE OF MICHIGAN Point Line Area: POINT Desc Category: Plant Entrance (Freight) Method of Collection: GPS Code Meas. Standard Positioning Service SA Off Region 2 - Jackson District Office 3 10000 Currently In Use Gasoline

Database(s)

EDR ID Number EPA ID Number

## NORTH CAMPUS SHELL LLC (Continued)

Install Date: 04/16/1969 Not reported Remove Date: Tank Number: Not reported Tank Details Compartments: Not reported Tank Release Detection: Not reported Pipe Release Detection: Not reported Piping Material: Not reported Piping Type: Not reported Tank Construction: Not reported Impressed Device: Not reported Latitude: 42.29777 Longitude: -83.72183 Name: Address: City,State,Zip: Facility Type: ACTIVE Facility ID: 00010425 **Owner Name:** Not reported **Owner Address:** Owner City: DEARBORN Owner State: MI Owner Zip: 48124 **Owner Contact:** Not reported 3136249911 Owner Phone: Contact: Contact Phone: Not reported Date of Collection: 10/21/2003 Accuracy: 100 Horizontal Datum: NAD83 Accuracy Value Unit: FEET Source: Point Line Area: POINT Desc Category: Method of Collection: District: Tank ID: 2 Capacity: 10000 Tank Status: Gasoline Substance: Install Date: 04/16/1969 Remove Date: Not reported Tank Number: Not reported Not reported Tank Details Compartments: Not reported Tank Release Detection: Pipe Release Detection: Not reported **Piping Material:** Not reported Piping Type: Not reported Tank Construction: Not reported Impressed Device: Not reported Latitude: 42.29777 Longitude: -83.72183 Name:

ACTIVE

Address: City,State,Zip: Facility Type:

NORTH CAMPUS SHELL LLC 1800 PLYMOUTH RD ANN ARBOR 48105-1873 19855 W. OUTER DR. STE. 207 W Daryoush Zahrave STATE OF MICHIGAN Plant Entrance (Freight) GPS Code Meas. Standard Positioning Service SA Off Region 2 - Jackson District Office Currently In Use NORTH CAMPUS SHELL LLC 1800 PLYMOUTH RD ANN ARBOR 48105-1873

00010425

Database(s)

EDR ID Number EPA ID Number

#### NORTH CAMPUS SHELL LLC (Continued)

Facility ID: Owner Name: Owner Address: Owner City: **Owner State:** Owner Zip: Owner Contact: Owner Phone: Contact: Contact Phone: Date of Collection: Accuracy: Horizontal Datum: Accuracy Value Unit: Source: Point Line Area: Desc Category: Method of Collection: District: Tank ID: Capacity: Tank Status: Substance: Install Date: Remove Date: Tank Number: Tank Details Compartments: Tank Release Detection: Pipe Release Detection: **Piping Material:** Piping Type: Tank Construction: Impressed Device: Latitude: Longitude:

#### AUL:

Name: Address: City,State,Zip: Status: Site Name: Property: Land Use Restriction Type: Program Type: Program Support Assigned User: Program Support Assigned Date: Legal Description Of Property: Based On The Deq Ref #: MDEQ Reference Number: Property Or Description Restricted Area: Lead Division: File Name Of Hyperlinked Legal Doc: Mapped Polygons Area In Acres: Mapped Polygons Area In Square Miles: Date Data Entry Started: Date Data Entry Finished:

Not reported 19855 W. OUTER DR. STE. 207 W DEARBORN MI 48124 Not reported 3136249911 Daryoush Zahrave Not reported 10/21/2003 100 NAD83 FEET STATE OF MICHIGAN POINT Plant Entrance (Freight) GPS Code Meas. Standard Positioning Service SA Off Region 2 - Jackson District Office 1 6000 Currently In Use Gasoline 04/16/1969 Not reported 42.29777 -83.72183

> FORMER SHELL OWNED STATION 1800 PLYMOUTH ROAD ANN ARBOR CITY, MI 48105 Pending Not reported Off-Site Other IC Part 213 Not reported Not reported Not reported 10121317101 LROW-RRD-213-17-101 Not reported RRD Not reported Not reported Not reported Not reported Not reported

Database(s)

EDR ID Number EPA ID Number

# NORTH CAMPUS SHELL LLC (Continued)

NORTH CAMPUS SHE	LL LLC (Continued)	U003102836
Individual Or Staf	Assoc With The Mapping:	Not reported
	Map Restricted Features:	Not reported
	work Stamped/Filed/Register Of Deeds:	•
Commercial I Lan	d Use Restriction:	0
Commercial li Lar	nd Use Restriction:	0
Commercial lii La	nd Use Restriction:	0
Commercial Iv La	nd Use Restriction:	0
Industrial Land Us	se Restriction:	0
Residential Land		0
Recreational Land	d Use Restriction:	0
Multiple Land-Use		0
Site Specific Rest		0
	sumption Restrictions:	0
Groundwater Con		0
	struction Requirements:	0
Special Building F		0
	oil Movement Restrictions:	0
Soil Movement Re	•	0
	ction On All Construction:	0
	rotected, No Tampering Or Removal: sure Barrier In Place:	0
There Is A Health		0 0
	nent Marker On The Site:	0
Comment:		ence number was requested by Alison Bitel of AECOM -
Comment.	Nick Ekel	ence number was requested by Alison Diter of ALCOM -
Map Comments:	Not reported	
	Notroponou	
PART 201:		
Facility ID:	81000126	
Facility Status:		d Storage Tank Site Database
Source:	Gasoline Service Station	
SAM Score:	28	
SAM Score Date:		
Township:	02S	
Range:	06E	
Section: Quarter:	22 Not reported	
Quarter/Quarter:	Not reported	
Pollutants:	Not reported Not reported	
Foliulants.	Not reported	
INVENTORY:		
Name:	NORTH CAMPUS SHELL LLC	
Address:	1800 PLYMOUTH RD	
City,State,Zip:	ANN ARBOR, MI 48105	
Township:	Not reported	
District:	Jackson	
Data Source:	Risks Present but Not Immediate	
Location ID:	9764	
Lust Name:	Shell Oil	
Regulatory Progra		
Release Status:	Open	
Project Manager:		
Latitude:	42.29778	
Longitude:	-83.72183537	

25

wsw

1/2-1

0.610 mi.

3220 ft. Relative:

Lower

Actual:

765 ft.

Quarter:

Pollutants:

Quarter/Quarter:

# MAP FINDINGS

Database(s)

EDR ID Number EPA ID Number

# NORTH CAMPUS SHELL LLC (Continued)

FINANCIAL ASSURANCE 3: NORTH CAMPUS SHELL LLC Name: 1800 PLYMOUTH RD Address: City,State,Zip: ANN ARBOR, MI 48105-1873 Facility ID: 00010425 Exempt: No Expiration Date: 08/13/2021 Bond Rating Tests: Not reported Commerical Insurance: Not reported Guarantee: Not reported Letter of Credit: Not reported **Risk Retention Group:** Not reported Not reported Self Insurance: CHECKED State Funds: Surety Bond: Not reported Trust Funds: Not reported Year: 2020 WDS: Name: EQUILON ENTERPRISES LLC Address: 1800 PLYMOUTH RD City,State,Zip: ANN ARBOR, MI 48105 Site Id: MID980702534 WMD Id: 399199 Site Specific Name: SHELL SERVICE STATION Mailing Address: 12700 NORTHBOROUGH DR Mailing City/State/Zip: 77067 Mailing County: Not reported COUNTY OF WASHTENAW DRAIN COMMISSION 841 BROADWAY ST ANN ARBOR, MI 48105 **BROWNFIELDS:** Facility ID: Not reported Region: 1 Status: Not reported Properry Use: Not reported BEA: No 81000025 Ernie Id Number: PART 201: 81000025 Facility ID: Facility Status: Interim Response in progress Source: Petroleum & Coal Products SAM Score: 44 SAM Score Date: 07/14/2004 02S Township: Range: 06E Section: 20

SW

SE

As; CN; Pb; Ni; Zn; Phthalates

# U003102836

BROWNFIELDS S108417361 PART 201 N/A INVENTORY WDS

Database(s)

EDR ID Number EPA ID Number

	COUNTY OF WASHTENAW DRAIN COMMISSION (Continued)			S108417361	
	Address:841 BCity,State,Zip:ANN //Township:Not reDistrict:JacksData Source:RisksLocation ID:7539Lust Name:Not reRegulatory Progra201Release Status:Not reProject Manager:HameLatitude:42.28	Present but Not Immediate			
	WDS: Name: Address: City,State,Zip: Site Id: WMD Id: Site Specific Name: Mailing Address: Mailing City/State/Zip: Mailing County:	COUNTY OF WASHTENAW DRAIN COMMISSION 841 BROADWAY ST ANN ARBOR, MI 48105 MIG000043564 441690 WASHTENAW COUNTY DRAIN COMM 841 BROADWAY ST 48105 WASHTENAW			
G26 WSW 1/2-1 0.635 mi. 3352 ft.	CITY GAS WORKS BEAKES STREET ANN ARBOR, MI 48104 Site 1 of 2 in cluster G		EDR MGP	1008408080 N/A	
Relative: Lower Actual: 783 ft.	Manufactured Gas Plants: Alternate Name:ANN ARBOR GAS CO. No additional information available				
27 NNE 1/2-1 0.668 mi. 3526 ft.	HIDEAWAY LANE 2000 AND 2018 TRAVER RO ANN ARBOR, MI 48104	AD	INVENTORY PART 201 BEA	S110126793 N/A	
Relative: Lower Actual: 830 ft.	Address:2000City,State,Zip:ANN //Township:Not reDistrict:JacksData Source:RisksLocation ID:5850	Present but Not Immediate			

Database(s)

EDR ID Number EPA ID Number

# S110126793

# HIDEAWAY LANE (Continued)

Latitude:	42.303514
Longitude:	-83.7253611

# PART 201:

81000542
<b>Evaluation conducted</b>
Not reported
23
05/24/2005
02S
06E
16
Not reported
Not reported
Not reported

# BEA:

EA:	
Name:	HIDEAWAY LANE
Address:	2000 AND 2018 TRAVER ROAD
City,State,Zip:	ANN ARBOR, MI 48104
Secondary Address:	Not reported
BEA Number:	Not reported
District:	Not reported
Date Received:	11/09/2004
Submitter Name:	Not reported
Petition Determination:	Not reported
Petition Disclosure:	Not reported
Category:	Not reported
Determination 20107A:	Not reported
Reviewer:	Not reported
Division Assigned:	Not reported
Location ID:	81000542
Submittal Type:	Baseline Environmental Assessment
Submittal Number:	P200400590JK
Approval Status:	RRD Received
Workflow Status:	Submitted
Date Submitted:	2004-11-10 16:16:19
Date Completed:	Not reported
Township:	Not reported
Work Unit:	Jackson
Comments:	2/15/05 - Section 20107a due care plan submitted for
Organization:	Hideaway Lane LLC
Contact:	David Kwan
Contact Type:	Submitter Contact

# G28MICH CON - BEAKES STREETWSWBEAKES STREET & EAST SUMMIT STREET1/2-1ANN ARBOR, MI 48104

# 0.677 mi. 3575 ft. Site 2 of 2 in cluster G

# Relative: INVENTORY: Lower Name: MICH CON - BEAKES STREET Actual: Address: BEAKES STREET & EAST SUMMIT STREET 790 ft. City,State,Zip: ANN ARBOR, MI 48104 Township: Not reported District: Jackson

INVENTORY S103086285 PART 201 N/A BEA

review.

Database(s)

EDR ID Number EPA ID Number

#### **MICH CON - BEAKES STREET (Continued)** Data Source: **Risks Present but Not Immediate** Location ID: 7538 Lust Name: Not reported Regulatory Program01 Release Status: Not reported Project Manager: Hamel, Daniel 42.2872392 Latitude: -83.74356102 Longitude: PART 201: Facility ID: 81000024 Facility Status: Interim Response in progress Source: Not reported SAM Score: 41 SAM Score Date: 06/09/2004 Township: 02S Range: 06E Section: 20 Quarter: SE Quarter/Quarter: SE Pollutants: As; Benzene; Cd; Cr+6; Cu; CN; Ethylbenzene; Pb; Toluene; Hg BEA: MICH CON - BEAKES STREET Name: Address: **BEAKES STREET & EAST SUMMIT STREET** City,State,Zip: ANN ARBOR, MI 48104 Secondary Address: Not reported BEA Number: Not reported District: Not reported Date Received: 07/17/1998 Submitter Name: Not reported Petition Determination: Not reported Petition Disclosure: Not reported Not reported Category: Determination 20107A: Not reported Not reported Reviewer: **Division Assigned:** Not reported 81000024 Location ID: Submittal Type: BEA B199800142JK Submittal Number: Approval Status: **RRD** Received Workflow Status: Submitted Date Submitted: 2004-01-31 07:29:04 Date Completed: Not reported Township: Not reported Work Unit: Jackson Comments: Not reported Organization: Xcess, Ltd. Contact: Not reported Contact Type: Submitter Contact MICH CON - BEAKES STREET Name: Address: **BEAKES STREET & EAST SUMMIT STREET** City,State,Zip: ANN ARBOR, MI 48104 Secondary Address: Not reported **BEA Number:** Not reported

TC7055670.2s Page 97

Database(s)

EDR ID Number EPA ID Number

#### **MICH CON - BEAKES STREET (Continued)**

District: Date Received: Submitter Name: Petition Determination: Petition Disclosure: Category: Determination 20107A: Reviewer: **Division Assigned:** Location ID: Submittal Type: Submittal Number: Approval Status: Workflow Status: Date Submitted: Date Completed: Township: Work Unit: Comments: Organization: Contact: Contact Type: Name: Address: City,State,Zip: Secondary Address: **BEA Number:** District: Date Received: Submitter Name: Petition Determination: Petition Disclosure: Category: Determination 20107A: Reviewer: **Division Assigned:** Location ID: Submittal Type: Submittal Number: Approval Status: Workflow Status: Date Submitted: Date Completed: Township: Work Unit: Comments: Organization: Contact: Contact Type: Name: Address:

Address: City,State,Zip: Secondary Address: BEA Number: District: Not reported 10/25/2000 Not reported 81000024 BEA B200000264JK **RRD** Received Submitted 2004-01-31 07:29:04 Not reported Not reported Jackson Not reported Michael Kessler Not reported Submitter Contact MICH CON - BEAKES STREET **BEAKES STREET & EAST SUMMIT STREET** ANN ARBOR, MI 48104 Not reported Not reported Not reported 10/25/2000 Not reported 81000024 BEA B200000265JK **RRD** Received Submitted 2004-01-31 07:29:04 Not reported Not reported Jackson Not reported Mark Pfaff Not reported Submitter Contact MICH CON - BEAKES STREET

BEAKES STREET & EAST SUMMIT STREET ANN ARBOR, MI 48104 Not reported Not reported Not reported

# S103086285

Database(s)

EDR ID Number EPA ID Number

S103086285

#### **MICH CON - BEAKES STREET (Continued)**

Date Received: Submitter Name: Petition Determination: Petition Disclosure: Category: Determination 20107A: Reviewer: **Division Assigned:** Location ID: Submittal Type: Submittal Number: Approval Status: Workflow Status: Date Submitted: Date Completed: Township: Work Unit: Comments: Organization: Contact: Contact Type: Name: Address: City,State,Zip: Secondary Address: BEA Number: District: Date Received: Submitter Name: Petition Determination: Petition Disclosure: Category: Determination 20107A: Reviewer: **Division Assigned:** Location ID: Submittal Type: Submittal Number: **Approval Status:** Workflow Status: Date Submitted: Date Completed: Township: Work Unit: Comments: Organization: Contact: Contact Type: Name:

Address: City,State,Zip:

11/14/2013 Not reported 81000024 BEA B201301272JK **RRD** Received Submitted 2013-11-18 11:38:41 Not reported Not reported Jackson Category B1 No Associated ID #s identified. REVIEW CONCLUSION: BEA identifies a new concern, in whole or in part, and assessment of the available information indicates no imminent, ongoing or evident future significant risk exists. FURTHER ASSESSMENT, NOTIFICATION, AND/OR MITIGATION ACTION TO BE TAKEN: none No other information at this time. Bartlett Street Holdings, LLC Not reported Submitter Contact MICH CON BEAKES ST **BEAKES & SUMMIT STS** ANN ARBOR, MI 48104 Not reported Not reported Not reported 10/25/2000 Not reported Not reported Not reported Not reported Not reported

Not reported 81000024 Baseline Environmental Assessment B200000264JK RRD Received Submitted 2004-01-31 07:29:04 Not reported temptownship Jackson Not reported Michael Kessler Michael Kessler Submitter Contact

Not reported

MICH CON BEAKES ST BEAKES & SUMMIT STS ANN ARBOR, MI 48104

Not reported Not reported Database(s)

EDR ID Number EPA ID Number

#### **MICH CON - BEAKES STREET (Continued)**

Secondary Address: BEA Number: District: Date Received: Submitter Name: Petition Determination: Petition Disclosure: Category: Determination 20107A: Reviewer: **Division Assigned:** Location ID: Submittal Type: Submittal Number: Approval Status: Workflow Status: Date Submitted: Date Completed: Township: Work Unit: Comments: Organization: Contact: Contact Type: Name: Address: City,State,Zip: Secondary Address: BEA Number: District: Date Received: Submitter Name: Petition Determination: Petition Disclosure: Category: Determination 20107A: Reviewer: **Division Assigned:** Location ID: Submittal Type: Submittal Number: Approval Status: Workflow Status: Date Submitted: Date Completed: Township: Work Unit: Comments: Organization: Contact: Contact Type:

Name: Address: City,State,Zip: Secondary Address: Not reported 10/25/2000 Not reported 81000024 **Baseline Environmental Assessment** B200000265JK **RRD** Received Submitted 2004-01-31 07:29:04 Not reported temptownship Jackson Not reported Mark Pfaff Mark Pfaff Submitter Contact MICH CON BEAKES ST **BEAKES & SUMMIT STS** ANN ARBOR, MI 48104 Not reported Not reported Not reported 07/17/1998 Not reported 81000024 **Baseline Environmental Assessment** B199800142JK **RRD** Received Submitted 2004-01-31 07:29:04 Not reported temptownship Jackson Not reported Xcess, Ltd. Tom Stachler Submitter Contact

MICH CON BEAKES ST BEAKES & SUMMIT STS ANN ARBOR, MI 48104 Not reported

#### S103086285

Database(s)

EDR ID Number EPA ID Number

S103086285

#### MICH CON - BEAKES STREET (Continued)

BEA Number:	Not reported
District:	Not reported
Date Received:	11/14/2013
Submitter Name:	Not reported
Petition Determination:	Not reported
Petition Disclosure:	Not reported
Category:	Not reported
Determination 20107A:	Not reported
Reviewer:	Not reported
Division Assigned:	Not reported
Location ID:	81000024
Submittal Type:	Baseline Environmental Assessment
Submittal Number:	B201301272JK
Approval Status:	RRD Received
Workflow Status:	Submitted
Date Submitted:	2013-11-18 11:38:41
Date Completed:	Not reported
Township:	temptownship
Work Unit:	Jackson
Comments:	Category B1 No Associated ID #s identified. REVIEW CONCLUSION: BEA
	identifies a new concern, in whole or in part, and assessment of the
	available information indicates no imminent, ongoing or evident future
	significant risk exists. FURTHER ASSESSMENT, NOTIFICATION, AND/OR
	MITIGATION ACTION TO BE TAKEN: none No other information at this time.
Organization:	Bartlett Street Holdings, LLC
Contact:	Garnet Johnson
Contact Type:	Submitter Contact

# 29 UNIVERSITY OF MICH LF NO 1 SSE WASHINGTON HEIGHTS

# 1/2-1 ANN ARBOR, MI 48104

0.681 mi. 3595 ft.

Relative: Lower

Actual: 794 ft. Facility Status: Source:

PART 201:

Facility ID:

SAM Score:

Township:

Range:

Section: Quarter:

SAM Score Date:

Quarter/Quarter:

81000043 Interim Response in progress Not reported 30 06/15/2004 02S 06E 28 NE NE NE Benzene; Xylenes

# INVENTORY:

Pollutants:

Name: UNIVERSITY OF MICH LF NO 1 Address: WASHINGTON HEIGHTS City,State,Zip: ANN ARBOR, MI 48104 Township: temptownship District: Jackson Data Source: **Risks Present but Not Immediate** Location ID: 10889 Lust Name: Not reported Regulatory Progra201

PART 201 S103595057 INVENTORY N/A

Database(s)

EDR ID Number EPA ID Number

S103595057

# UNIVERSITY OF MICH LF NO 1 (Continued)

Release Status:	Not reported
Project Manager:	Hamel, Daniel
Latitude:	42.283163
Longitude:	-83.725882

30 ENE 1/2-1 0.702 mi. 3709 ft.	DIEHLS AUTO 1771 PLYMOUTH RD ANN ARBOR, MI 48105		LUST UST INVENTORY PART 201 BEA	U001777425 N/A
Relative: Higher	LUST:		WDS	
Actual:	Name:	DIEHLS AUTO		
898 ft.	Address:	1771 PLYMOUTH RD		
	City,State,Zip:	ANN ARBOR, MI 48105-		
	Facility ID:	00037692		
	Source:	STATE OF MICHIGAN		
	Owner Name:	DiehlsAuto		
	Owner Address:	Not reported		
	Owner City,St,Zip:	UNKNOWN, MI		
	Owner Contact:	Not reported		
	Owner Phone:	Not reported		
	Country:	USA		
	District: Site Name:	Jackson Diehl's Auto Parts		
	Latitude:	42.29815		
	Longitude:	-83.71975		
	Date of Collection:	01/11/2001		
	Method of Collection:	Address Matching-House Number		
	Accuracy:	100		
	Accuracy Value Unit:	FEET		
	Horizontal Data:	NAD83		
	Point Line Area:	POINT		
	Desc Category:	Plant Entrance (Freight)		
	Regulatory Program:	Not reported		
	Risk Condition:	Not reported		
	Project Manager:	Not reported		
	Senate District: House District:	Not reported		
	US Congressional District:	Not reported		
	05 Congressional District.	Not reported		
	Leak Number:	C-1055-93		
	Release Date:	09/09/1993		
	Substance Released:	Other,Unknown		
	Release Status: Release Closed Date:	Open Not reported		
	UST:			
	Name:	DIEHLS AUTO		
	Address:	1771 PLYMOUTH RD		
	City,State,Zip:	ANN ARBOR 48105-2279		
	Facility Type:	CLOSED		
	Facility ID:	00037692		
	Owner Name:	DIEHLS AUTO		
	Owner Address:	1771 PLYMOUTH RD		
	Owner City:	ANN ARBOR		
	Owner State:	MI		

Database(s)

EDR ID Number EPA ID Number

#### U001777425

#### **DIEHLS AUTO (Continued)**

Owner Zip: 48105-1869 Not reported **Owner Contact:** Owner Phone: 7346633303 Contact: GEO INABOR Contact Phone: (734) 663-3303 01/11/2001 Date of Collection: Accuracy: 100 Horizontal Datum: NAD83 FEET Accuracy Value Unit: Source: STATE OF MICHIGAN Point Line Area: POINT Desc Category: Plant Entrance (Freight) Method of Collection: Address Matching-House Number District: Region 2 - Jackson District Office Tank ID: 1 Capacity: 1000 Tank Status: Removed from Ground Substance: Gasoline Install Date: 01/01/1933 01/01/1993 Remove Date: Tank Number: Not reported Tank Details Compartments: Not reported Tank Release Detection: Not reported Pipe Release Detection: Not reported Not reported Piping Material: Piping Type: Not reported Tank Construction: Not reported Impressed Device: Not reported Latitude: 42.29815 Longitude: -83.71975 INVENTORY: Name: DIEHL'S AUTO PARTS Address: 1771 PLYMOUTH ROAD ANN ARBOR, MI 48105 City,State,Zip: Township: Not reported District: Jackson Data Source: **Risks Not Determined** 4043 Location ID: Lust Name: Not reported Regulatory Progra201 Release Status: Not reported Project Manager: Hamel, Daniel 42.297589 Latitude: Longitude: -83.728321 Name: DIEHLS AUTO

1771 PLYMOUTH RD Address: City,State,Zip: ANN ARBOR, MI 48105 Township: Ann Arbor District: Jackson Data Source: Not reported Location ID: 58689 Diehl's Auto Parts Lust Name: Regulatory Program13 Release Status: Open Project Manager: Govus, Ray

Database(s)

EDR ID Number EPA ID Number

# DIEHLS AUTO (Continued)

Latitude:	42.298155
Longitude:	-83.71975

#### PART 201: Facility ID

Facility ID:
Facility Status:
Source:
SAM Score:
SAM Score Date:
Township:
Range:
Section:
Quarter:
Quarter/Quarter:
Pollutants:

81000412 Inactive - no actions taken to address contamination Not reported 23 06/23/2004 02S 06E 21 NE SW Not reported

#### BEA:

SEA:	
Name:	DIEHL'S AUTO PARTS
Address:	1771 PLYMOUTH RD
City,State,Zip:	ANN ARBOR, MI 48105
Secondary Address:	Not reported
BEA Number:	Not reported
District:	Not reported
Date Received:	12/18/2014
Submitter Name:	Not reported
Petition Determination:	Not reported
Petition Disclosure:	Not reported
Category:	Not reported
Determination 20107A:	Not reported
Reviewer:	Not reported
Division Assigned:	Not reported
Location ID:	81000412
Submittal Type:	BEA
Submittal Number:	B201401385JK
Approval Status:	RRD Received
Workflow Status:	Submitted
Date Submitted:	2015-01-06 14:18:43
Date Completed:	Not reported
Township:	Not reported
Work Unit:	Jackson
Comments:	RECORD MANAGER Category A1 Associated Site ID # - 81000412 REVIEW
	CONCLUSION: BEA is entirely of previously identified concerns, and
	concerns have already been dealt with appropriately. FURTHER
	ASSESSMENT, NOTIFICATION, AND/OR MITIGATION ACTION TO BE TAKEN:
	Follow-up with owner concerning due care obligations. No other
	information at tis time.
Organization:	Murfin Associates, LLC
Contact:	Not reported
Contact Type:	Submitter Contact
Name:	DIEHL'S AUTO PARTS
Address:	1771 PLYMOUTH ROAD
City,State,Zip:	ANN ARBOR, MI 48105
Secondary Address:	Not reported
BEA Number:	Not reported
District:	Not reported

12/18/2014

Not reported

Not reported

Not reported

Not reported

Not reported Not reported

Not reported

B201401385JK

**RRD** Received

2015-01-06 14:18:43

information at tis time.

Murfin Associates, LLC Trevor I. Woollatt

Submitter Contact

**Baseline Environmental Assessment** 

RECORD MANAGER Category A1 Associated Site ID # - 81000412 REVIEW

ASSESSMENT, NOTIFICATION, AND/OR MITIGATION ACTION TO BE TAKEN:

CONCLUSION: BEA is entirely of previously identified concerns, and concerns have already been dealt with appropriately. FURTHER

Follow-up with owner concerning due care obligations. No other

81000412

Submitted

Not reported

Not reported

Jackson

Database(s)

EDR ID Number EPA ID Number

## U001777425

#### **DIEHLS AUTO (Continued)**

Date Received: Submitter Name: Petition Determination: Petition Disclosure: Category: Determination 20107A: Reviewer: Division Assigned: Location ID: Submittal Type: Submittal Number: Approval Status: Workflow Status: Date Submitted: Date Completed: Township: Work Unit: Comments:

Organization: Contact: Contact Type:

#### WDS:

31

Name: Address: City,State,Zip: Site Id: WMD Id: Site Specific Name: Mailing Address: Mailing City/State/Zip: Mailing County:

MCKINI EX FOUNDATION

DIEHL AUTO PARTS INC 1771 PLYMOUTH RD ANN ARBOR, MI 48105 MID985661222 408661 DIEHL AUTO PARTS INC 1771 PLYMOUTH RD 48105 WASHTENAW

West 1/2-1 0.754 mi. 3979 ft.	1100 N MAIN ST ANN ARBOR, MI 48104		
Relative:	INVENTORY:		
Lower	Name:	LANSKY SCRAPYARD	
Actual:	Address:	1100 NORTH MAIN STREET	
791 ft.	City,State,Zip:	ANN ARBOR, MI 48104	
	Township:	Not reported	
	District:	Jackson	
	Data Source:	Risks Present but Not Immediate	
	Location ID:	6798	
	Lust Name:	Not reported	
	Regulatory Progra201		
	Release Status:	Not reported	
	Project Manager: Hamel, Daniel		
	Latitude:	42.2932627	

INVENTORY S105144767 PART 201 N/A WDS

Database(s)

EDR ID Number EPA ID Number

Longitude: -83.74667164

PART 201: Facility ID: Facility Status: Source: SAM Score: SAM Score Date: Township: Range: Section: Quarter:

Quarter/Quarter:

Pollutants:

Name:

Address:

WMD Id:

City,State,Zip: Site Id:

Site Specific Name:

Mailing City/State/Zip:

Mailing Address:

Mailing County:

81000093 Interim Response in progress Not reported 24 06/18/2004 02S 06E 20 SE NW PCB's; Diesel fuel; Metals; PNAs

ANN ARBOR ART TRAIN

ANN ARBOR, MI 48104

ANN ARBOR ART TRAIN

1100 N MAIN ST

MIG000041541

1100 N MAIN ST

420748

# WDS:

Name: Address: City,State,Zip: Site Id: WMD Id: Site Specific Name: Mailing Address: Mailing City/State/Zip: Mailing County:

48104 WASHTENAW MCKINLEY FOUNDATION 1100 N MAIN ST ANN ARBOR, MI 48104 MIG000022118 452117 MCKINLEY FOUNDATION 1100 N MAIN ST 48104 WASHTENAW

# 32SHEFFIELD PHARMACEUTICALSWSW912 N MAIN ST1/2-1ANN ARBOR, MI 48104

0.763 mi. 4030 ft. Relative: INVE

Relative:	INVENTORY:	
Lower	Name:	ALLEN CREEK DRAIN
Actual:	Address:	912 N MAIN ST
778 ft.	City,State,Zip:	ANN ARBOR, MI 48104
	Township:	temptownship
	District:	Jackson
	Data Source:	Risks Present but Not Immediate
	Location ID:	1870
	Lust Name:	Not reported
	Regulatory Progra@01	
	Release Status: Not reported	
	Project Manager:	Hamel, Daniel
	Latitude:	42.289173
	Longitude:	-83.746566

INVENTORY S103086312 PART 201 N/A WDS

Database(s)

EDR ID Number EPA ID Number

# SHEFFIELD PHARMACEUTICALS (Continued)

S103086312

PART 201: Facility ID: Facility Status: Source: SAM Score:	81000094 Interim Response in progress Not reported 28
SAM Score Date: Township:	06/18/2004 02S
Range:	06E
Section:	20
Quarter:	SE
Quarter/Quarter:	SE
Pollutants:	Benzene; Ethylbenzene; Toluene; Xylenes

# WDS:

Name: Address: City,State,Zip: Site Id: WMD Id: Site Specific Name: Mailing Address: Mailing City/State/Zip: Mailing County: SHEFFIELD PHARMACEUTICALS 912 N MAIN ST ANN ARBOR, MI 48104 MIG000043698 426688 SHEFFIELD PHARMACEUTICALS 912 N MAIN ST 48104 WASHTENAW

33 WNW 1/2-1 0.765 mi. 4041 ft.	1254 N. MAIN/ LOTUS ENGINEERING 1254 NORTH MAIN STREET ANN ARBOR, MI 48197		INVENTORY PART 201 BEA	S110126797 N/A
Relative: Lower Actual: 795 ft.	INVENTORY: Name: Address: City,State,Zip: Township: District: Data Source: Location ID: Lust Name: Regulatory Progr. Release Status:			
	Project Manager: Latitude: Longitude: PART 201: Facility ID: Facility Status: Source:	Hamel, Daniel 42.2963441 -83.74614839 81000547 <b>Evaluation conducted</b> Not reported		
	SAM Score: SAM Score Date: Township: Range: Section: Quarter: Quarter/Quarter:	35 05/24/2005 02S 06E 20 Not reported Not reported		

MAP FINDINGS

EDR ID Number Database(s) EPA ID Number

#### 1254 N. MAIN/ LOTUS ENGINEERING (Continued)

Pollutants:

Not reported

BEA: Name: Address: City,State,Zip: Secondary Address: BEA Number: District: Date Received: Submitter Name: Petition Determination: Petition Disclosure: Category: Determination 20107A: Reviewer: **Division Assigned:** Location ID: Submittal Type: Submittal Number: Approval Status: Workflow Status: Date Submitted: Date Completed: Township: Work Unit: Comments: Organization: Contact: Contact Type: Name: Address: City,State,Zip: Secondary Address: BEA Number: District: Date Received: Submitter Name: Petition Determination: Petition Disclosure: Category: Determination 20107A: Reviewer: **Division Assigned:** Location ID: Submittal Type: Submittal Number: Approval Status: Workflow Status: Date Submitted: Date Completed: Township: Work Unit: Comments: Organization:

Contact:

1254 N. MAIN/ LOTUS ENGINEERING 1254 NORTH MAIN STREET ANN ARBOR, MI 48197 Not reported Not reported Not reported 07/09/2018 Not reported 81000547 **Baseline Environmental Assessment** B201801660JK **RRD** Received Submitted 2018-07-17 11:56:55 Not reported Ann Arbor City Jackson Not reported 1254 SD, LLC Brian Kuberski Submitter Contact 1254 N. MAIN/ LOTUS ENGINEERING 1254 NORTH MAIN STREET ANN ARBOR, MI 48197 Not reported Not reported Not reported 06/02/2000 Not reported 81000547 **Baseline Environmental Assessment** P200000238JK **RRD** Received Submitted 2004-01-31 07:29:04 Not reported Ann Arbor City Jackson RECORD MANAGER MARCO Acquisition Corporation Rena Pomaville

# S110126797

TC7055670.2s Page 108

Map ID Direction			MAP FINDINGS		
Distance					EDR ID Number
Elevation	Site			Database(s)	EPA ID Number
	1254 N. MAIN/ LOTUS	ENGINEERING (Cont	inued)		S110126797
	Contact Type:		Submitter Contact		
34		G & MFG CO		PART 201	S105768029
WSW 1/2-1	815 WILDT ST ANN ARBOR, MI 4810	)3		INVENTORY BEA	N/A
0.868 mi.				WDS	
4585 ft.					
Relative: Lower	PART 201: Facility ID:	81000560			
Actual:	Facility Status:		n conducted		
809 ft.	Source:	Not report	ed		
	SAM Score: SAM Score Date:	29 06/02/200	F		
	Township:	08/02/200 02S	5		
	Range:	06E			
	Section:	20			
	Quarter: Quarter/Quarter:	Not report Not report			
	Pollutants:	Not report			
	INVENTORY:				
	Name:	815 WILDT ST			
	Address:	815 WILDT ST.			
	City,State,Zip:	ANN ARBOR, MI 4810	3		
	Township: District:	Ann Arbor City Jackson			
	Data Source:	Risks Present but Not	Immediate		
	Location ID:	1550			
	Lust Name: Regulatory Progra	Not reported			
	Release Status:				
	Project Manager:				
	Latitude:	42.289827			
	Longitude:	-83.748176			
	BEA: Name:				
	Address:		815 WILDT ST 815 WILDT ST.		
	City,State,Zip:		ANN ARBOR, MI 48103		
	Secondary Addres	SS:	Not reported		
	BEA Number: District:		Not reported Not reported		
	Date Received:		06/07/2001		
	Submitter Name:		Not reported		
	Petition Determina		Not reported		
	Petition Disclosur Category:	e:	Not reported Not reported		
	Determination 20 <sup>2</sup>	107A:	Not reported		
	Reviewer:		Not reported		
	Division Assigned	:	Not reported		
	Location ID: Submittal Type:		81000560 Baseline Environmental Assessment		
	Submittal Number	r:	P200100295JK		
	Approval Status:		RRD Received		
	Workflow Status:		Submitted		
	Date Submitted:		2004-01-31 07:29:04		

### MAP FINDINGS

Database(s)

EDR ID Number EPA ID Number

#### ANN ARBOR BEARING & MFG CO (Continued)

Date Completed: Not reported Ann Arbor City Township: Work Unit: Jackson Comments: Not reported Organization: Wildt LLC **Dennis Vessels** Contact: Submitter Contact Contact Type: Name: Not reported Address: 815 WILDT ST ANN ARBOR CITY, MI 48103 City,State,Zip: Secondary Address: Ann Arbor, MI BEA Number: 295 District: Jackson Date Received: 06/07/2001 Submitter Name: Wildt LLC Petition Determination: Affirmed Petition Disclosure: 1 Category: Ν Determination 20107A: No Request Reviewer: lipinskl ERD **Division Assigned:** Location ID: Not reported Submittal Type: Not reported Submittal Number: Not reported Approval Status: Not reported Workflow Status: Not reported Date Submitted: Not reported Date Completed: Not reported Township: Not reported Work Unit: Not reported Comments: Not reported Organization: Not reported Contact: Not reported Not reported Contact Type: WDS: Name: ANN ARBOR BEARING & MFG CO 815 WILDT ST Address: ANN ARBOR, MI 48103 City,State,Zip: MIG000004678 Site Id: WMD Id: 458532 Site Specific Name: ANN ARBOR BEARING & MFG CO Mailing Address: 815 WILDT ST Mailing City/State/Zip: 48103 Mailing County: WASHTENAW

#### 35 SSW 1/2-1

1/2-1 0.985 mi. 5200 ft.

Relative:PART 201:HigherFacility ID:Actual:Facility Status:873 ft.Source:

**H & K CAMPUS PROPERTIES** 

ANN ARBOR, MI 48104

212 - 216 SOUTH STATE STREET

81000543 Evaluation conducted Not reported PART 201 S110126794 INVENTORY N/A

# S105768029

# MAP FINDINGS

Database(s)

EDR ID Number EPA ID Number

# S110126794

# H & K CAMPUS PROPERTIES (Continued)

SAM Score:	27
SAM Score Date:	05/25/2005
Township:	02S
Range:	06E
Section:	29
Quarter:	Not reported
Quarter/Quarter:	Not reported
Pollutants:	Not reported

# INVENTORY:

Name:	H & K CAMPUS PROPERTIES	
Address:	212 - 216 SOUTH STATE STREET	
City,State,Zip:	ANN ARBOR, MI 48104	
Township:	Not reported	
District:	Jackson	
Data Source:	Risks Present but Not Immediate	
Location ID:	5638	
Lust Name:	Not reported	
Regulatory Progra@01		
Release Status:	Not reported	
Project Manager:	Hamel, Daniel	
Latitude:	42.27973453	
Longitude:	-83.74139053	

Count: 4 records.

#### ORPHAN SUMMARY

City	EDR ID	Site Name	Site Address	Zip	Database(s)
ANN ARBOR ANN ARBOR ANN ARBOR ANN ARBOR CITY	1027019554 1003871804	MICHIGAN CONSOLIDATED COAL PLT #1	BROADWAY 841 BROADWAY STREET BROADWAY 915 MAIDEN LN & 1100/1102/1110	48105 48105 48105	RGA PART 201 FINDS SEMS-ARCHIVE BEA

To maintain currency of the following federal and state databases, EDR contacts the appropriate governmental agency on a monthly or quarterly basis, as required.

**Number of Days to Update:** Provides confirmation that EDR is reporting records that have been updated within 90 days from the date the government agency made the information available to the public.

### STANDARD ENVIRONMENTAL RECORDS

#### Lists of Federal NPL (Superfund) sites

NPL: National Priority List

National Priorities List (Superfund). The NPL is a subset of CERCLIS and identifies over 1,200 sites for priority cleanup under the Superfund Program. NPL sites may encompass relatively large areas. As such, EDR provides polygon coverage for over 1,000 NPL site boundaries produced by EPA's Environmental Photographic Interpretation Center (EPIC) and regional EPA offices.

Date of Government Version: 04/27/2022 Date Data Arrived at EDR: 05/05/2022 Date Made Active in Reports: 05/31/2022 Number of Days to Update: 26 Source: EPA Telephone: N/A Last EDR Contact: 07/01/2022 Next Scheduled EDR Contact: 10/10/2022 Data Release Frequency: Quarterly

NPL Site Boundaries

Sources:

EPA's Environmental Photographic Interpretation Center (EPIC) Telephone: 202-564-7333

EPA Region 1 Telephone 617-918-1143

EPA Region 3 Telephone 215-814-5418

EPA Region 4 Telephone 404-562-8033

EPA Region 5 Telephone 312-886-6686

EPA Region 10 Telephone 206-553-8665 EPA Region 6 Telephone: 214-655-6659

EPA Region 7 Telephone: 913-551-7247

EPA Region 8 Telephone: 303-312-6774

EPA Region 9 Telephone: 415-947-4246

#### Proposed NPL: Proposed National Priority List Sites

A site that has been proposed for listing on the National Priorities List through the issuance of a proposed rule in the Federal Register. EPA then accepts public comments on the site, responds to the comments, and places on the NPL those sites that continue to meet the requirements for listing.

Date of Government Version: 04/27/2022 Date Data Arrived at EDR: 05/05/2022 Date Made Active in Reports: 05/31/2022 Number of Days to Update: 26 Source: EPA Telephone: N/A Last EDR Contact: 07/01/2022 Next Scheduled EDR Contact: 10/10/2022 Data Release Frequency: Quarterly

NPL LIENS: Federal Superfund Liens

Federal Superfund Liens. Under the authority granted the USEPA by CERCLA of 1980, the USEPA has the authority to file liens against real property in order to recover remedial action expenditures or when the property owner received notification of potential liability. USEPA compiles a listing of filed notices of Superfund Liens.

Date of Government Version: 10/15/1991 Date Data Arrived at EDR: 02/02/1994 Date Made Active in Reports: 03/30/1994 Number of Days to Update: 56 Source: EPA Telephone: 202-564-4267 Last EDR Contact: 08/15/2011 Next Scheduled EDR Contact: 11/28/2011 Data Release Frequency: No Update Planned

# Lists of Federal Delisted NPL sites

Delisted NPL: National Priority List Deletions

The National Oil and Hazardous Substances Pollution Contingency Plan (NCP) establishes the criteria that the EPA uses to delete sites from the NPL. In accordance with 40 CFR 300.425.(e), sites may be deleted from the NPL where no further response is appropriate.

Date of Government Version: 04/27/2022 Date Data Arrived at EDR: 05/05/2022 Date Made Active in Reports: 05/31/2022 Number of Days to Update: 26 Source: EPA Telephone: N/A Last EDR Contact: 07/01/2022 Next Scheduled EDR Contact: 10/10/2022 Data Release Frequency: Quarterly

### Lists of Federal sites subject to CERCLA removals and CERCLA orders

FEDERAL FACILITY: Federal Facility Site Information listing

A listing of National Priority List (NPL) and Base Realignment and Closure (BRAC) sites found in the Comprehensive Environmental Response, Compensation and Liability Information System (CERCLIS) Database where EPA Federal Facilities Restoration and Reuse Office is involved in cleanup activities.

Date of Government Version: 05/25/2021 Date Data Arrived at EDR: 06/24/2021 Date Made Active in Reports: 09/20/2021 Number of Days to Update: 88

Source: Environmental Protection Agency Telephone: 703-603-8704 Last EDR Contact: 06/27/2022 Next Scheduled EDR Contact: 10/10/2022 Data Release Frequency: Varies

SEMS: Superfund Enterprise Management System

SEMS (Superfund Enterprise Management System) tracks hazardous waste sites, potentially hazardous waste sites, and remedial activities performed in support of EPA's Superfund Program across the United States. The list was formerly know as CERCLIS, renamed to SEMS by the EPA in 2015. The list contains data on potentially hazardous waste sites that have been reported to the USEPA by states, municipalities, private companies and private persons, pursuant to Section 103 of the Comprehensive Environmental Response, Compensation, and Liability Act (CERCLA). This dataset also contains sites which are either proposed to or on the National Priorities List (NPL) and the sites which are in the screening and assessment phase for possible inclusion on the NPL.

Date of Government Version: 04/27/2022 Date Data Arrived at EDR: 05/05/2022 Date Made Active in Reports: 05/31/2022 Number of Days to Update: 26 Source: EPA Telephone: 800-424-9346 Last EDR Contact: 07/01/2022 Next Scheduled EDR Contact: 10/24/2022 Data Release Frequency: Quarterly

Lists of Federal CERCLA sites with NFRAP

SEMS-ARCHIVE: Superfund Enterprise Management System Archive

SEMS-ARCHIVE (Superfund Enterprise Management System Archive) tracks sites that have no further interest under the Federal Superfund Program based on available information. The list was formerly known as the CERCLIS-NFRAP, renamed to SEMS ARCHIVE by the EPA in 2015. EPA may perform a minimal level of assessment work at a site while it is archived if site conditions change and/or new information becomes available. Archived sites have been removed and archived from the inventory of SEMS sites. Archived status indicates that, to the best of EPA's knowledge, assessment at a site has been completed and that EPA has determined no further steps will be taken to list the site on the National Priorities List (NPL), unless information indicates this decision was not appropriate or other considerations require a recommendation for listing at a later time. The decision does not necessarily mean that there is no hazard associated with a given site; it only means that. based upon available information, the location is not judged to be potential NPL site.

Date of Government Version: 04/27/2022 Date Data Arrived at EDR: 05/05/2022 Date Made Active in Reports: 05/31/2022 Number of Days to Update: 26 Source: EPA Telephone: 800-424-9346 Last EDR Contact: 07/01/2022 Next Scheduled EDR Contact: 10/24/2022 Data Release Frequency: Quarterly

#### Lists of Federal RCRA facilities undergoing Corrective Action

#### CORRACTS: Corrective Action Report

CORRACTS identifies hazardous waste handlers with RCRA corrective action activity.

Date of Government Version: 06/20/2022	Source: EPA
Date Data Arrived at EDR: 06/21/2022	Telephone: 800-424-9346
Date Made Active in Reports: 06/28/2022	Last EDR Contact: 06/21/2022
Number of Days to Update: 7	Next Scheduled EDR Contact: 10/03/2022
	Data Release Frequency: Quarterly

### Lists of Federal RCRA TSD facilities

RCRA-TSDF: RCRA - Treatment, Storage and Disposal

RCRAInfo is EPA's comprehensive information system, providing access to data supporting the Resource Conservation and Recovery Act (RCRA) of 1976 and the Hazardous and Solid Waste Amendments (HSWA) of 1984. The database includes selective information on sites which generate, transport, store, treat and/or dispose of hazardous waste as defined by the Resource Conservation and Recovery Act (RCRA). Transporters are individuals or entities that move hazardous waste from the generator offsite to a facility that can recycle, treat, store, or dispose of the waste. TSDFs treat, store, or dispose of the waste.

Date of Government Version: 06/20/2022 Date Data Arrived at EDR: 06/21/2022 Date Made Active in Reports: 06/28/2022 Number of Days to Update: 7 Source: Environmental Protection Agency Telephone: 312-886-6186 Last EDR Contact: 06/21/2022 Next Scheduled EDR Contact: 10/03/2022 Data Release Frequency: Quarterly

#### Lists of Federal RCRA generators

# RCRA-LQG: RCRA - Large Quantity Generators

RCRAInfo is EPA's comprehensive information system, providing access to data supporting the Resource Conservation and Recovery Act (RCRA) of 1976 and the Hazardous and Solid Waste Amendments (HSWA) of 1984. The database includes selective information on sites which generate, transport, store, treat and/or dispose of hazardous waste as defined by the Resource Conservation and Recovery Act (RCRA). Large quantity generators (LQGs) generate over 1,000 kilograms (kg) of hazardous waste, or over 1 kg of acutely hazardous waste per month.

Date of Government Version: 06/20/2022 Date Data Arrived at EDR: 06/21/2022 Date Made Active in Reports: 06/28/2022 Number of Days to Update: 7 Source: Environmental Protection Agency Telephone: 312-886-6186 Last EDR Contact: 06/21/2022 Next Scheduled EDR Contact: 10/03/2022 Data Release Frequency: Quarterly

#### RCRA-SQG: RCRA - Small Quantity Generators

RCRAInfo is EPA's comprehensive information system, providing access to data supporting the Resource Conservation and Recovery Act (RCRA) of 1976 and the Hazardous and Solid Waste Amendments (HSWA) of 1984. The database includes selective information on sites which generate, transport, store, treat and/or dispose of hazardous waste as defined by the Resource Conservation and Recovery Act (RCRA). Small quantity generators (SQGs) generate between 100 kg and 1,000 kg of hazardous waste per month.

Date of Government Version: 06/20/2022 Date Data Arrived at EDR: 06/21/2022 Date Made Active in Reports: 06/28/2022 Number of Days to Update: 7 Source: Environmental Protection Agency Telephone: 312-886-6186 Last EDR Contact: 06/21/2022 Next Scheduled EDR Contact: 10/03/2022 Data Release Frequency: Quarterly

RCRA-VSQG: RCRA - Very Small Quantity Generators (Formerly Conditionally Exempt Small Quantity Generators) RCRAInfo is EPA's comprehensive information system, providing access to data supporting the Resource Conservation and Recovery Act (RCRA) of 1976 and the Hazardous and Solid Waste Amendments (HSWA) of 1984. The database includes selective information on sites which generate, transport, store, treat and/or dispose of hazardous waste as defined by the Resource Conservation and Recovery Act (RCRA). Very small quantity generators (VSQGs) generate less than 100 kg of hazardous waste, or less than 1 kg of acutely hazardous waste per month.

Date of Government Version: 06/20/2022 Date Data Arrived at EDR: 06/21/2022 Date Made Active in Reports: 06/28/2022 Number of Days to Update: 7 Source: Environmental Protection Agency Telephone: 312-886-6186 Last EDR Contact: 06/21/2022 Next Scheduled EDR Contact: 10/03/2022 Data Release Frequency: Quarterly

#### Federal institutional controls / engineering controls registries

#### LUCIS: Land Use Control Information System

LUCIS contains records of land use control information pertaining to the former Navy Base Realignment and Closure properties.

Date of Government Version: 02/08/2022Source: Department of the NavyDate Data Arrived at EDR: 02/11/2022Telephone: 843-820-7326Date Made Active in Reports: 05/10/2022Last EDR Contact: 05/05/2022Number of Days to Update: 88Next Scheduled EDR Contact: 08/22/2022Data Release Frequency: Varies

# US ENG CONTROLS: Engineering Controls Sites List

A listing of sites with engineering controls in place. Engineering controls include various forms of caps, building foundations, liners, and treatment methods to create pathway elimination for regulated substances to enter environmental media or effect human health.

Date of Government Version: 02/21/2022	Source: Environmental Protection Agency
Date Data Arrived at EDR: 02/23/2022	Telephone: 703-603-0695
Date Made Active in Reports: 05/24/2022	Last EDR Contact: 05/24/2022
Number of Days to Update: 90	Next Scheduled EDR Contact: 09/05/2022
	Data Release Frequency: Varies

# US INST CONTROLS: Institutional Controls Sites List

A listing of sites with institutional controls in place. Institutional controls include administrative measures, such as groundwater use restrictions, construction restrictions, property use restrictions, and post remediation care requirements intended to prevent exposure to contaminants remaining on site. Deed restrictions are generally required as part of the institutional controls.

Date of Government Version: 02/21/2022 Date Data Arrived at EDR: 02/23/2022 Date Made Active in Reports: 05/24/2022 Number of Days to Update: 90 Source: Environmental Protection Agency Telephone: 703-603-0695 Last EDR Contact: 05/04/2022 Next Scheduled EDR Contact: 09/05/2022 Data Release Frequency: Varies

#### Federal ERNS list

ERNS: Emergency Response Notification System

Emergency Response Notification System. ERNS records and stores information on reported releases of oil and hazardous substances.

Date of Government Version: 06/14/2022 Date Data Arrived at EDR: 06/15/2022 Date Made Active in Reports: 06/21/2022 Number of Days to Update: 6 Source: National Response Center, United States Coast Guard Telephone: 202-267-2180 Last EDR Contact: 06/15/2022 Next Scheduled EDR Contact: 10/03/2022 Data Release Frequency: Quarterly

# Lists of state- and tribal hazardous waste facilities

SHWS: This state does not maintain a SHWS list. See the Federal CERCLIS list and Federal NPL list. This state does not maintain a SHWS list. See the Federal CERCLIS list and Federal NPL list.

Date of Government Version: N/ASource: Department of Environment, Great Lakes, and EnergyDate Data Arrived at EDR: 10/31/2013Telephone: 517-284-5103Date Made Active in Reports: 11/20/2013Last EDR Contact: 07/12/2022Number of Days to Update: 20Next Scheduled EDR Contact: 10/31/2022Data Release Frequency: No Update Planned

### Lists of state and tribal landfills and solid waste disposal facilities

### SWF/LF: Solid Waste Facilities Database

Solid Waste Facilities/Landfill Sites. SWF/LF type records typically contain an inventory of solid waste disposal facilities or landfills in a particular state. Depending on the state, these may be active or inactive facilities or open dumps that failed to meet RCRA Subtitle D Section 4004 criteria for solid waste landfills or disposal sites.

Date of Government Version: 03/21/2022 Date Data Arrived at EDR: 03/21/2022 Date Made Active in Reports: 06/16/2022 Number of Days to Update: 87 Source: Department of Environment, Great Lakes, and Energy Telephone: 517-335-4035 Last EDR Contact: 06/21/2022 Next Scheduled EDR Contact: 10/03/2022 Data Release Frequency: Semi-Annually

# Lists of state and tribal leaking storage tanks

#### LUST: Leaking Underground Storage Tank Sites

Leaking Underground Storage Tank Incident Reports. LUST records contain an inventory of reported leaking underground storage tank incidents. Not all states maintain these records, and the information stored varies by state.

Date of Government Version: 02/14/2022	Source: Department of Environment, Great Lakes, and Energy
Date Data Arrived at EDR: 02/15/2022	Telephone: 517-373-9837
Date Made Active in Reports: 05/12/2022	Last EDR Contact: 05/06/2022
Number of Days to Update: 86	Next Scheduled EDR Contact: 08/22/2022
	Data Release Frequency: Annually

INDIAN LUST R7: Leaking Underground Storage Tanks on Indian Land LUSTs on Indian land in Iowa, Kansas, and Nebraska

Date of Government Version: 10/12/2021	Source: EPA Region 7
Date Data Arrived at EDR: 11/15/2021	Telephone: 913-551-7003
Date Made Active in Reports: 02/08/2022	Last EDR Contact: 06/13/2022
Number of Days to Update: 85	Next Scheduled EDR Contact: 10/31/2022
	Data Release Frequency: Varies

INDIAN LUST R8: Leaking Underground Storage Tanks on Indian Land LUSTs on Indian land in Colorado, Montana, North Dakota, South Dakota, Utah and Wyoming.

Date of Government Version: 10/12/2021 Date Data Arrived at EDR: 11/15/2021	Source: EPA Region 8 Telephone: 303-312-6271	
Date Made Active in Reports: 02/08/2022 Number of Days to Update: 85	Last EDR Contact: 06/13/2022 Next Scheduled EDR Contact: 10/31/2022	
Number of Days to opuate. 65	Data Release Frequency: Varies	
INDIAN LUST R9: Leaking Underground Storage LUSTs on Indian land in Arizona, California,		
Date of Government Version: 10/12/2021	Source: Environmental Protection Agency	
Date Data Arrived at EDR: 11/15/2021 Date Made Active in Reports: 02/08/2022	Telephone: 415-972-3372 Last EDR Contact: 06/13/2022	
Number of Days to Update: 85	Next Scheduled EDR Contact: 10/31/2022 Data Release Frequency: Varies	
INDIAN LUST D10. Looking Underground Stores		
INDIAN LUST R10: Leaking Underground Storage LUSTs on Indian land in Alaska, Idaho, Oreg		
Date of Government Version: 10/12/2021 Date Data Arrived at EDR: 11/15/2021	Source: EPA Region 10 Telephone: 206-553-2857	
Date Made Active in Reports: 02/08/2022	Last EDR Contact: 06/13/2022	
Number of Days to Update: 85	Next Scheduled EDR Contact: 10/31/2022 Data Release Frequency: Varies	
INDIAN LUST R5: Leaking Underground Storage Leaking underground storage tanks located	Tanks on Indian Land on Indian Land in Michigan, Minnesota and Wisconsin.	
Date of Government Version: 10/12/2021 Date Data Arrived at EDR: 11/15/2021	Source: EPA, Region 5	
Date Made Active in Reports: 02/08/2022	Telephone: 312-886-7439 Last EDR Contact: 06/13/2022	
Number of Days to Update: 85	Next Scheduled EDR Contact: 10/31/2022 Data Release Frequency: Varies	
	Data Nelease i requeitoj. Valles	
INDIAN LUST R6: Leaking Underground Storage LUSTs on Indian land in New Mexico and Ol		
Date of Government Version: 10/12/2021	Source: EPA Region 6	
Date Data Arrived at EDR: 11/15/2021 Date Made Active in Reports: 02/08/2022	Telephone: 214-665-6597 Last EDR Contact: 06/13/2022	
Number of Days to Update: 85	Next Scheduled EDR Contact: 10/31/2022	
	Data Release Frequency: Varies	
INDIAN LUST R1: Leaking Underground Storage A listing of leaking underground storage tank		
Date of Government Version: 04/28/2021	Source: EPA Region 1	
Date Data Arrived at EDR: 06/11/2021 Date Made Active in Reports: 09/07/2021	Telephone: 617-918-1313 Last EDR Contact: 06/13/2022	
Number of Days to Update: 88	Next Scheduled EDR Contact: 10/31/2022	
	Data Release Frequency: Varies	
INDIAN LUST R4: Leaking Underground Storage Tanks on Indian Land LUSTs on Indian land in Florida, Mississippi and North Carolina.		
Date of Government Version: 05/28/2021	Source: EPA Region 4	
Date Data Arrived at EDR: 06/22/2021 Date Made Active in Reports: 09/20/2021	Telephone: 404-562-8677 Last EDR Contact: 06/13/2022	
Number of Days to Update: 90	Next Scheduled EDR Contact: 10/31/2022	
	Data Release Frequency: Varies	

Lists of state and tribal registered storage tanks

FEMA UST: Underground Storage Tank Listing A listing of all FEMA owned underground storage tanks.		
Date of Government Version: 10/14/2021 Date Data Arrived at EDR: 11/05/2021 Date Made Active in Reports: 02/01/2022 Number of Days to Update: 88	Source: FEMA Telephone: 202-646-5797 Last EDR Contact: 06/29/2022 Next Scheduled EDR Contact: 10/17/2022 Data Release Frequency: Varies	
	ST's are regulated under Subtitle I of the Resource Conservation and Recovery a state department responsible for administering the UST program. Available	
Date of Government Version: 10/01/2021 Date Data Arrived at EDR: 11/02/2021 Date Made Active in Reports: 01/25/2022 Number of Days to Update: 84	Source: Department of Licensing & Regulatory Affairs Telephone: 517-373-1820 Last EDR Contact: 05/11/2022 Next Scheduled EDR Contact: 08/22/2022 Data Release Frequency: Annually	
UST 2: Underground Storage Tank Listing A listing of underground storage tank site lo	cations that have unknown owner information.	
Date of Government Version: 01/28/2022 Date Data Arrived at EDR: 02/01/2022 Date Made Active in Reports: 04/25/2022 Number of Days to Update: 83	Source: Department of Licensing & Regulatory Affairs Telephone: 517-373-1820 Last EDR Contact: 07/07/2022 Next Scheduled EDR Contact: 10/24/2022 Data Release Frequency: Varies	
AST: Aboveground Tanks Registered Aboveground Storage Tanks.		
Date of Government Version: 03/22/2022 Date Data Arrived at EDR: 05/17/2022 Date Made Active in Reports: 05/31/2022 Number of Days to Update: 14	Source: Department of Licensing & Regulatory Affairs Telephone: 517-373-1820 Last EDR Contact: 05/06/2022 Next Scheduled EDR Contact: 08/22/2022 Data Release Frequency: No Update Planned	
INDIAN UST R7: Underground Storage Tanks on The Indian Underground Storage Tank (US land in EPA Region 7 (Iowa, Kansas, Misso	T) database provides information about underground storage tanks on Indian	
Date of Government Version: 10/12/2021 Date Data Arrived at EDR: 11/15/2021 Date Made Active in Reports: 02/08/2022 Number of Days to Update: 85	Source: EPA Region 7 Telephone: 913-551-7003 Last EDR Contact: 06/13/2022 Next Scheduled EDR Contact: 10/31/2022 Data Release Frequency: Varies	
	n Indian Land T) database provides information about underground storage tanks on Indian North Dakota, South Dakota, Utah, Wyoming and 27 Tribal Nations).	
Date of Government Version: 10/12/2021 Date Data Arrived at EDR: 11/15/2021 Date Made Active in Reports: 02/08/2022 Number of Days to Update: 85	Source: EPA Region 8 Telephone: 303-312-6137 Last EDR Contact: 06/13/2022 Next Scheduled EDR Contact: 10/31/2022 Data Release Frequency: Varies	

INDIAN UST R9: Underground Storage Tanks on Indian Land The Indian Underground Storage Tank (UST) database provides information about underground storage tanks on Indian land in EPA Region 9 (Arizona, California, Hawaii, Nevada, the Pacific Islands, and Tribal Nations).

Data Release Frequency: Varies

Date of Government Version: 10/12/2021 Date Data Arrived at EDR: 11/15/2021 Date Made Active in Reports: 02/08/2022 Number of Days to Update: 85	Source: EPA Region 9 Telephone: 415-972-3368 Last EDR Contact: 06/13/2022 Next Scheduled EDR Contact: 10/31/2022 Data Release Frequency: Varies
INDIAN UST R10: Underground Storage Tanks on The Indian Underground Storage Tank (UST) land in EPA Region 10 (Alaska, Idaho, Orego	database provides information about underground storage tanks on Indian
Date of Government Version: 10/12/2021 Date Data Arrived at EDR: 11/15/2021 Date Made Active in Reports: 02/08/2022 Number of Days to Update: 85	Source: EPA Region 10 Telephone: 206-553-2857 Last EDR Contact: 06/13/2022 Next Scheduled EDR Contact: 10/31/2022 Data Release Frequency: Varies
	ndian Land database provides information about underground storage tanks on Indian rgia, Kentucky, Mississippi, North Carolina, South Carolina, Tennessee
Date of Government Version: 05/28/2021 Date Data Arrived at EDR: 06/22/2021 Date Made Active in Reports: 09/20/2021 Number of Days to Update: 90	Source: EPA Region 4 Telephone: 404-562-9424 Last EDR Contact: 06/13/2022 Next Scheduled EDR Contact: 10/31/2022 Data Release Frequency: Varies
	ndian Land database provides information about underground storage tanks on Indian Dklahoma, New Mexico, Texas and 65 Tribes).
Date of Government Version: 10/12/2021 Date Data Arrived at EDR: 11/15/2021 Date Made Active in Reports: 02/08/2022 Number of Days to Update: 85	Source: EPA Region 6 Telephone: 214-665-7591 Last EDR Contact: 06/13/2022 Next Scheduled EDR Contact: 10/31/2022 Data Release Frequency: Varies
INDIAN UST R5: Underground Storage Tanks on I The Indian Underground Storage Tank (UST) Iand in EPA Region 5 (Michigan, Minnesota a	database provides information about underground storage tanks on Indian
Date of Government Version: 04/06/2021 Date Data Arrived at EDR: 06/11/2021 Date Made Active in Reports: 09/07/2021 Number of Days to Update: 88	Source: EPA Region 5 Telephone: 312-886-6136 Last EDR Contact: 06/13/2022 Next Scheduled EDR Contact: 10/31/2022 Data Release Frequency: Varies
	ndian Land database provides information about underground storage tanks on Indian assachusetts, New Hampshire, Rhode Island, Vermont and ten Tribal
Date of Government Version: 10/14/2021 Date Data Arrived at EDR: 11/15/2021 Date Made Active in Reports: 02/08/2022 Number of Days to Update: 85	Source: EPA, Region 1 Telephone: 617-918-1313 Last EDR Contact: 06/13/2022 Next Scheduled EDR Contact: 10/31/2022 Data Release Frequency: Varies
State and tribal institutional control / anginaarin	a control registries

State and tribal institutional control / engineering control registries

# AUL: Engineering and Institutional Controls

A listing of sites with institutional and/or engineering controls in place.

Date of Government Version: 02/24/2022	Source: Department of Environment, Great Lakes, and Energy
Date Data Arrived at EDR: 02/24/2022	Telephone: 517-373-4828
Date Made Active in Reports: 05/17/2022	Last EDR Contact: 05/20/2022
Number of Days to Update: 82	Next Scheduled EDR Contact: 09/05/2022
	Data Release Frequency: Quarterly

#### Lists of state and tribal voluntary cleanup sites

INDIAN VCP R1: Voluntary Cleanup Priority Listing

A listing of voluntary cleanup priority sites located on Indian Land located in Region 1.

Date of Government Version: 07/27/2015	Source: EPA, Region 1
Date Data Arrived at EDR: 09/29/2015	Telephone: 617-918-1102
Date Made Active in Reports: 02/18/2016	Last EDR Contact: 06/15/2022
Number of Days to Update: 142	Next Scheduled EDR Contact: 10/03/2022
	Data Release Frequency: Varies

INDIAN VCP R7: Voluntary Cleanup Priority Lisitng

A listing of voluntary cleanup priority sites located on Indian Land located in Region 7.

Date of Government Version: 03/20/2008 Date Data Arrived at EDR: 04/22/2008 Date Made Active in Reports: 05/19/2008 Number of Days to Update: 27 Source: EPA, Region 7 Telephone: 913-551-7365 Last EDR Contact: 07/08/2021 Next Scheduled EDR Contact: 07/20/2009 Data Release Frequency: Varies

### Lists of state and tribal brownfield sites

BROWNFIELDS: Brownfields and USTfield Site Database

All state funded Part 201 and 213 sites, as well as LUST sites that have been redeveloped by private entities using the BEA process. Be aware that this is not a list of all of the potential brownfield sites in Michigan.

Date of Government Version: 01/15/2016 Date Data Arrived at EDR: 02/02/2016 Date Made Active in Reports: 04/04/2016 Number of Days to Update: 62 Source: Department of Environment, Great Lakes, and Energy Telephone: 517-373-4805 Last EDR Contact: 04/18/2022 Next Scheduled EDR Contact: 08/01/2022 Data Release Frequency: Varies

#### BROWNFIELDS 2: Brownfields Building and Land Site Locations

A listing of brownfield building and land site locations. The listing is a collaborative effort of Michigan Economic Development Corporation, Michigan Economic Developers Association, Detrot Edison, Detroit Area Commercial Board of Realtors

Date of Government Version: 04/18/2022 Date Data Arrived at EDR: 04/22/2022 Date Made Active in Reports: 07/13/2022 Number of Days to Update: 82 Source: Economic Development Corporation Telephone: 888-522-0103 Last EDR Contact: 04/18/2022 Next Scheduled EDR Contact: 08/01/2022 Data Release Frequency: Varies

#### ADDITIONAL ENVIRONMENTAL RECORDS

#### Local Brownfield lists

US BROWNFIELDS: A Listing of Brownfields Sites

Brownfields are real property, the expansion, redevelopment, or reuse of which may be complicated by the presence or potential presence of a hazardous substance, pollutant, or contaminant. Cleaning up and reinvesting in these properties takes development pressures off of undeveloped, open land, and both improves and protects the environment. Assessment, Cleanup and Redevelopment Exchange System (ACRES) stores information reported by EPA Brownfields grant recipients on brownfields properties assessed or cleaned up with grant funding as well as information on Targeted Brownfields Assessments performed by EPA Regions. A listing of ACRES Brownfield sites is obtained from Cleanups in My Community. Cleanups in My Community provides information on Brownfields properties for which information is reported back to EPA, as well as areas served by Brownfields grant programs.

Date of Government Version: 02/23/2022 Date Data Arrived at EDR: 03/10/2022 Date Made Active in Reports: 03/10/2022 Number of Days to Update: 0 Source: Environmental Protection Agency Telephone: 202-566-2777 Last EDR Contact: 06/13/2022 Next Scheduled EDR Contact: 09/26/2022 Data Release Frequency: Semi-Annually

### Local Lists of Landfill / Solid Waste Disposal Sites

### SWRCY: Recycling Facilities

A listing of recycling center locations.

Date of Government Version: 03/18/2022Source: DepartDate Data Arrived at EDR: 03/21/2022Telephone: 517Date Made Active in Reports: 06/16/2022Last EDR ConteNumber of Days to Update: 87Next Scheduled

Source: Department of Environment, Great Lakes, and Energy Telephone: 517-241-5719 Last EDR Contact: 06/15/2022 Next Scheduled EDR Contact: 10/03/2022 Data Release Frequency: Varies

HIST LF: Inactive Solid Waste Facilities

The database contains historical information and is no longer updated.

Date of Government Version: 03/01/1997	Source: Department of Environment, Great Lakes, and Energy
Date Data Arrived at EDR: 02/28/2003	Telephone: 517-335-4034
Date Made Active in Reports: 03/06/2003	Last EDR Contact: 02/28/2003
Number of Days to Update: 6	Next Scheduled EDR Contact: N/A
	Data Release Frequency: No Update Planned

INDIAN ODI: Report on the Status of Open Dumps on Indian Lands Location of open dumps on Indian land.

Date of Government Version: 12/31/1998	Source: Environmental Protection Agency
Date Data Arrived at EDR: 12/03/2007	Telephone: 703-308-8245
Date Made Active in Reports: 01/24/2008	Last EDR Contact: 04/21/2022
Number of Days to Update: 52	Next Scheduled EDR Contact: 08/08/2022
	Data Release Frequency: Varies

DEBRIS REGION 9: Torres Martinez Reservation Illegal Dump Site Locations A listing of illegal dump sites location on the Torres Martinez Indian Reservation located in eastern Riverside County and northern Imperial County, California.

Date of Government Version: 01/12/2009 Date Data Arrived at EDR: 05/07/2009 Date Made Active in Reports: 09/21/2009 Number of Days to Update: 137	Source: EPA, Region 9 Telephone: 415-947-4219 Last EDR Contact: 07/12/2022 Next Scheduled EDR Contact: 10/31/2022 Data Release Frequency: No Update Planned
--	---

ODI: Open Dump Inventory

An open dump is defined as a disposal facility that does not comply with one or more of the Part 257 or Part 258 Subtitle D Criteria.

Date of Government Version: 06/30/1985	Source: Environmental Protection Agency
Date Data Arrived at EDR: 08/09/2004	Telephone: 800-424-9346
Date Made Active in Reports: 09/17/2004	Last EDR Contact: 06/09/2004
Number of Days to Update: 39	Next Scheduled EDR Contact: N/A
	Data Release Frequency: No Update Planned

# IHS OPEN DUMPS: Open Dumps on Indian Land

A listing of all open dumps located on Indian Land in the United States.

Date of Government Version: 04/01/2014	Source: Department of Health & Human Serivces, Indian Health Service
Date Data Arrived at EDR: 08/06/2014	Telephone: 301-443-1452
Date Made Active in Reports: 01/29/2015	Last EDR Contact: 04/28/2022
Number of Days to Update: 176	Next Scheduled EDR Contact: 08/08/2022 Data Release Frequency: Varies

### Local Lists of Hazardous waste / Contaminated Sites

US HIST CDL: National Clandestine Laboratory Register

A listing of clandestine drug lab locations that have been removed from the DEAs National Clandestine Laboratory Register.

Date of Government Version: 02/22/2022 Date Data Arrived at EDR: 02/23/2022 Date Made Active in Reports: 05/10/2022 Number of Days to Update: 76 Source: Drug Enforcement Administration Telephone: 202-307-1000 Last EDR Contact: 05/24/2022 Next Scheduled EDR Contact: 09/05/2022 Data Release Frequency: No Update Planned

# PART 201: Part 201 Site List

A Part 201 Listed site is a location that has been evaluated and scored by the DEQ using the Part 201 scoring model. The location is or includes a "facility" as defined by Part 201, where there has been a release of a hazardous substance(s) in excess of the Part 201 residential criteria, and/or where corrective actions have not been completed under Part 201 to meet the applicable cleanup criteria for unrestricted residential use. The Part 201 List does not include all of the sites of contamination that are subject to regulation under Part 201 because owners are not required to inform the DEQ about the sites and can pursue cleanup independently. Sites of environmental contamination that are not known to DEQ are not on the list, nor are sites with releases that resulted in low environmental impact.

Date of Government Version: 10/01/2013 Date Data Arrived at EDR: 10/03/2014 Date Made Active in Reports: 10/03/2014 Number of Days to Update: 0 Source: Department of Environment, Great Lakes, and Energy Telephone: 517-284-5103 Last EDR Contact: 07/22/2019 Next Scheduled EDR Contact: 11/04/2019 Data Release Frequency: No Update Planned

### INVENTORY: Inventory of Facilities

The Inventory of Facilities has three data sources: Facilities under Part 201, Environmental Remediation, of the Natural Resources and Environmental Protection Act, 1994 PA 451, as amended (NREPA) identified through state funded or private party response activities (Projects); Facilities under Part 213, Leaking Underground Storage Tanks of the NREPA; and Facilities identified through submittals of Baseline Environmental Assessments (BEA) submitted pursuant to Part 201 or Part 213 of the NREPA. The Part 201 Projects Inventory does not include all of the facilities that are subject to regulation under Part 201 because owners are not required to inform the Department of Environmental Quality (DEQ) about the facilities and can pursue cleanup independently. Facilities that are not known to DEQ are not on the Inventory, nor are locations with releases that resulted in low environmental impact. Part 213 facilities listed here may have more than one release; a list of releases for which corrective actions have been completed and list of releases for which corrective action has not been completed is located on the Leaking Underground Storage Tanks Site Search webpage. The DEQ may or may not have reviewed and concurred with the conclusion that the corrective actions described in a closure report meets criteria. A BEA is a document that new or prospective property owners/operations disclose to the DEQ identifying the property as a facility pursuant to Part 201 and Part 213. The Inventory of BEA Facilities overlaps in part with the Part 201 Projects facilities and Part 213 facilities. There may be more than one BEA for each facility.

Date of Government Version: 01/19/2022 Date Data Arrived at EDR: 01/19/2022 Date Made Active in Reports: 04/13/2022 Number of Days to Update: 84 Source: Department of Environment, Great Lakes, and Energy Telephone: 517-284-5136 Last EDR Contact: 04/20/2022 Next Scheduled EDR Contact: 08/01/2022 Data Release Frequency: Quarterly

CDL: Clandestine Drug Lab Listing A listing of clandestine drug lab locations.

> Date of Government Version: 04/25/2022 Date Data Arrived at EDR: 05/05/2022 Date Made Active in Reports: 05/24/2022 Number of Days to Update: 19

Source: Department of Community Health Telephone: 517-373-3740 Last EDR Contact: 07/13/2022 Next Scheduled EDR Contact: 10/31/2022 Data Release Frequency: No Update Planned

#### DEL PART 201: Delisted List of Contaminated Sites

A deleted site has been removed from the Part 201 List because information known to the DEQ at the time of the evaluation does not support inclusion on the Part 201 List. This designation is often applied to sites where changes in cleanup criteria resulted in a determination that the site no longer exceeds any applicable cleanup criterion. A delisted site has been removed from the Part 201 List because response actions have reduced the levels of contaminants to concentrations which meet or are below the criteria for unrestricted residential use.

Date of Government Version: 08/01/2013 Date Data Arrived at EDR: 08/01/2013 Date Made Active in Reports: 09/11/2013 Number of Days to Update: 41 Source: Department of Environment, Great Lakes, and Energy Telephone: 517-373-9541 Last EDR Contact: 07/22/2019 Next Scheduled EDR Contact: 11/04/2019 Data Release Frequency: Varies

#### US CDL: Clandestine Drug Labs

A listing of clandestine drug lab locations. The U.S. Department of Justice ("the Department") provides this web site as a public service. It contains addresses of some locations where law enforcement agencies reported they found chemicals or other items that indicated the presence of either clandestine drug laboratories or dumpsites. In most cases, the source of the entries is not the Department, and the Department has not verified the entry and does not guarantee its accuracy. Members of the public must verify the accuracy of all entries by, for example, contacting local law enforcement and local health departments.

Date of Government Version: 02/22/2022 Date Data Arrived at EDR: 02/23/2022 Date Made Active in Reports: 05/10/2022 Number of Days to Update: 76 Source: Drug Enforcement Administration Telephone: 202-307-1000 Last EDR Contact: 05/24/2022 Next Scheduled EDR Contact: 09/05/2022 Data Release Frequency: Quarterly

### PFAS: PFAS Contaminated Sites Listing

PFAS have been widely used in numerous industrial and residential applications since the 1950a??s. Their stability and unique chemical properties produce waterproof, stain resistant, and nonstick qualities in products. They are found in some firefighting foams and a wide range of consumer products such as carpet treatments, non-stick cookware, water-resistant fabrics, food packaging materials, and personal care products.

Date of Government Version: 02/03/2022 Date Data Arrived at EDR: 02/08/2022 Date Made Active in Reports: 05/05/2022 Number of Days to Update: 86 Source: Department of Environment, Great Lakes & Energy Telephone: 517-284-9278 Last EDR Contact: 05/12/2022 Next Scheduled EDR Contact: 08/22/2022 Data Release Frequency: Varies

#### Local Land Records

### LIENS: Lien List

An Environmental Lien is a charge, security, or encumbrance upon title to a property to secure the payment of a cost, damage, debt, obligation, or duty arising out of response actions, cleanup, or other remediation of hazardous substances or petroleum products upon a property, including (but not limited to) liens imposed pursuant to CERCLA 42 USC \* 9607(1) and similar state or local laws. In other words: a lien placed upon a property's title due to an environmental condition

Date of Government Version: 10/22/2021 Date Data Arrived at EDR: 01/12/2022 Date Made Active in Reports: 03/31/2022 Number of Days to Update: 78 Source: Department of Environment, Great Lakes, and Energy Telephone: 517-241-7603 Last EDR Contact: 07/11/2022 Next Scheduled EDR Contact: 10/24/2022 Data Release Frequency: Varies

#### LIENS 2: CERCLA Lien Information

A Federal CERCLA ('Superfund') lien can exist by operation of law at any site or property at which EPA has spent Superfund monies. These monies are spent to investigate and address releases and threatened releases of contamination. CERCLIS provides information as to the identity of these sites and properties.

Date of Government Version: 04/27/2022 Date Data Arrived at EDR: 05/05/2022 Date Made Active in Reports: 05/31/2022 Number of Days to Update: 26 Source: Environmental Protection Agency Telephone: 202-564-6023 Last EDR Contact: 07/01/2022 Next Scheduled EDR Contact: 10/10/2022 Data Release Frequency: Semi-Annually

### **Records of Emergency Release Reports**

HMIRS: Hazardous Materials Information Reporting System

Hazardous Materials Incident Report System. HMIRS contains hazardous material spill incidents reported to DOT.

Date of Government Version: 03/21/2022	Source: U.S. Department of Transportation
Date Data Arrived at EDR: 03/21/2022	Telephone: 202-366-4555
Date Made Active in Reports: 06/14/2022	Last EDR Contact: 06/21/2022
Number of Days to Update: 85	Next Scheduled EDR Contact: 10/03/2022
	Data Release Frequency: Quarterly

PEAS: Pollution Emergency Alerting System

Environmental pollution emergencies reported to the Department of Environmental Quality such as tanker accidents, pipeline breaks, and release of reportable quantities of hazardous substances.

Date of Government Version: 01/31/2022	Source: Department of Environment, Great Lakes, and Energy
Date Data Arrived at EDR: 02/04/2022	Telephone: 517-373-8427
Date Made Active in Reports: 05/03/2022	Last EDR Contact: 04/22/2022
Number of Days to Update: 88	Next Scheduled EDR Contact: 08/01/2022
	Data Release Frequency: Quarterly

### Other Ascertainable Records

RCRA NonGen / NLR: RCRA - Non Generators / No Longer Regulated

RCRAInfo is EPA's comprehensive information system, providing access to data supporting the Resource Conservation and Recovery Act (RCRA) of 1976 and the Hazardous and Solid Waste Amendments (HSWA) of 1984. The database includes selective information on sites which generate, transport, store, treat and/or dispose of hazardous waste as defined by the Resource Conservation and Recovery Act (RCRA). Non-Generators do not presently generate hazardous waste.

Date of Government Version: 06/20/2022 Date Data Arrived at EDR: 06/21/2022 Date Made Active in Reports: 06/28/2022 Number of Days to Update: 7 Source: Environmental Protection Agency Telephone: 312-886-6186 Last EDR Contact: 06/21/2022 Next Scheduled EDR Contact: 10/03/2022 Data Release Frequency: Quarterly

### FUDS: Formerly Used Defense Sites

The listing includes locations of Formerly Used Defense Sites properties where the US Army Corps of Engineers is actively working or will take necessary cleanup actions.

Date of Government Version: 12/01/2021	Source: U.S. Army Corps of Engineers
Date Data Arrived at EDR: 02/15/2022	Telephone: 202-528-4285
Date Made Active in Reports: 05/10/2022	Last EDR Contact: 05/17/2022
Number of Days to Update: 84	Next Scheduled EDR Contact: 08/29/2022
	Data Release Frequency: Varies

# DOD: Department of Defense Sites

This data set consists of federally owned or administered lands, administered by the Department of Defense, that have any area equal to or greater than 640 acres of the United States, Puerto Rico, and the U.S. Virgin Islands.

Date of Government Version: 06/07/2021 Date Data Arrived at EDR: 07/13/2021 Date Made Active in Reports: 03/09/2022 Number of Days to Update: 239 Source: USGS Telephone: 888-275-8747 Last EDR Contact: 07/13/2022 Next Scheduled EDR Contact: 10/24/2022 Data Release Frequency: Varies

#### FEDLAND: Federal and Indian Lands

Federally and Indian administrated lands of the United States. Lands included are administrated by: Army Corps of Engineers, Bureau of Reclamation, National Wild and Scenic River, National Wildlife Refuge, Public Domain Land, Wilderness, Wilderness Study Area, Wildlife Management Area, Bureau of Indian Affairs, Bureau of Land Management, Department of Justice, Forest Service, Fish and Wildlife Service, National Park Service.

Date of Government Version: 04/02/2018 Date Data Arrived at EDR: 04/11/2018	Source: U.S. Geological Survey Telephone: 888-275-8747
Date Made Active in Reports: 11/06/2019	Last EDR Contact: 07/08/2022
Number of Days to Update: 574	Next Scheduled EDR Contact: 10/17/2022
	Data Release Frequency: N/A
,	diation of Drycleaners Listing eaners was established in 1998, with support from the U.S nnovation. It is comprised of representatives of states with

The State Coalition for Remediation of Drycleaners was established in 1998, with support from the U.S. EPA Office of Superfund Remediation and Technology Innovation. It is comprised of representatives of states with established drycleaner remediation programs. Currently the member states are Alabama, Connecticut, Florida, Illinois, Kansas, Minnesota, Missouri, North Carolina, Oregon, South Carolina, Tennessee, Texas, and Wisconsin.

Date of Government Version: 01/01/2017 Date Data Arrived at EDR: 02/03/2017 Date Made Active in Reports: 04/07/2017 Number of Days to Update: 63 Source: Environmental Protection Agency Telephone: 615-532-8599 Last EDR Contact: 05/06/2022 Next Scheduled EDR Contact: 08/22/2022 Data Release Frequency: Varies

### US FIN ASSUR: Financial Assurance Information

All owners and operators of facilities that treat, store, or dispose of hazardous waste are required to provide proof that they will have sufficient funds to pay for the clean up, closure, and post-closure care of their facilities.

Date of Government Version: 03/21/2022 Date Data Arrived at EDR: 03/21/2022 Date Made Active in Reports: 06/14/2022 Number of Days to Update: 85 Source: Environmental Protection Agency Telephone: 202-566-1917 Last EDR Contact: 06/21/2022 Next Scheduled EDR Contact: 10/03/2022 Data Release Frequency: Quarterly

### EPA WATCH LIST: EPA WATCH LIST

EPA maintains a "Watch List" to facilitate dialogue between EPA, state and local environmental agencies on enforcement matters relating to facilities with alleged violations identified as either significant or high priority. Being on the Watch List does not mean that the facility has actually violated the law only that an investigation by EPA or a state or local environmental agency has led those organizations to allege that an unproven violation has in fact occurred. Being on the Watch List does not represent a higher level of concern regarding the alleged violations that were detected, but instead indicates cases requiring additional dialogue between EPA, state and local agencies - primarily because of the length of time the alleged violation has gone unaddressed or unresolved.

Date of Government Version: 08/30/2013 Date Data Arrived at EDR: 03/21/2014 Date Made Active in Reports: 06/17/2014 Number of Days to Update: 88 Source: Environmental Protection Agency Telephone: 617-520-3000 Last EDR Contact: 04/28/2022 Next Scheduled EDR Contact: 08/15/2022 Data Release Frequency: Quarterly

# 2020 COR ACTION: 2020 Corrective Action Program List

The EPA has set ambitious goals for the RCRA Corrective Action program by creating the 2020 Corrective Action Universe. This RCRA cleanup baseline includes facilities expected to need corrective action. The 2020 universe contains a wide variety of sites. Some properties are heavily contaminated while others were contaminated but have since been cleaned up. Still others have not been fully investigated yet, and may require little or no remediation. Inclusion in the 2020 Universe does not necessarily imply failure on the part of a facility to meet its RCRA obligations.

Date of Government Version: 09/30/2017 Date Data Arrived at EDR: 05/08/2018 Date Made Active in Reports: 07/20/2018 Number of Days to Update: 73 Source: Environmental Protection Agency Telephone: 703-308-4044 Last EDR Contact: 05/06/2022 Next Scheduled EDR Contact: 08/15/2022 Data Release Frequency: Varies

#### TSCA: Toxic Substances Control Act

Toxic Substances Control Act. TSCA identifies manufacturers and importers of chemical substances included on the TSCA Chemical Substance Inventory list. It includes data on the production volume of these substances by plant site.

Date of Government Version: 12/31/2016 Date Data Arrived at EDR: 06/17/2020 Date Made Active in Reports: 09/10/2020 Number of Days to Update: 85 Source: EPA Telephone: 202-260-5521 Last EDR Contact: 06/14/2022 Next Scheduled EDR Contact: 09/26/2022 Data Release Frequency: Every 4 Years

### TRIS: Toxic Chemical Release Inventory System

Toxic Release Inventory System. TRIS identifies facilities which release toxic chemicals to the air, water and land in reportable quantities under SARA Title III Section 313.

Date of Government Version: 12/31/2018 Date Data Arrived at EDR: 08/14/2020 Date Made Active in Reports: 11/04/2020 Number of Days to Update: 82 Source: EPA Telephone: 202-566-0250 Last EDR Contact: 05/20/2022 Next Scheduled EDR Contact: 08/29/2022 Data Release Frequency: Annually

### SSTS: Section 7 Tracking Systems

Section 7 of the Federal Insecticide, Fungicide and Rodenticide Act, as amended (92 Stat. 829) requires all registered pesticide-producing establishments to submit a report to the Environmental Protection Agency by March 1st each year. Each establishment must report the types and amounts of pesticides, active ingredients and devices being produced, and those having been produced and sold or distributed in the past year.

Date of Government Version: 01/19/2022 Date Data Arrived at EDR: 01/19/2022 Date Made Active in Reports: 04/11/2022 Number of Days to Update: 82 Source: EPA Telephone: 202-564-4203 Last EDR Contact: 04/20/2022 Next Scheduled EDR Contact: 08/01/2022 Data Release Frequency: Annually

ROD: Records Of Decision

Record of Decision. ROD documents mandate a permanent remedy at an NPL (Superfund) site containing technical and health information to aid in the cleanup.

Date of Government Version: 04/27/2022 Date Data Arrived at EDR: 05/05/2022 Date Made Active in Reports: 05/31/2022 Number of Days to Update: 26 Source: EPA Telephone: 703-416-0223 Last EDR Contact: 07/01/2022 Next Scheduled EDR Contact: 09/12/2022 Data Release Frequency: Annually

RMP: Risk Management Plans

When Congress passed the Clean Air Act Amendments of 1990, it required EPA to publish regulations and guidance for chemical accident prevention at facilities using extremely hazardous substances. The Risk Management Program Rule (RMP Rule) was written to implement Section 112(r) of these amendments. The rule, which built upon existing industry codes and standards, requires companies of all sizes that use certain flammable and toxic substances to develop a Risk Management Program, which includes a(n): Hazard assessment that details the potential effects of an accidental release, an accident history of the last five years, and an evaluation of worst-case and alternative accidental releases; Prevention program that includes safety precautions and maintenance, monitoring, and employee training measures; and Emergency response program that spells out emergency health care, employee training measures and procedures for informing the public and response agencies (e.g the fire department) should an accident occur.

Date of Government Version: 04/27/2022 Date Data Arrived at EDR: 05/04/2022 Date Made Active in Reports: 05/10/2022 Number of Days to Update: 6 Source: Environmental Protection Agency Telephone: 202-564-8600 Last EDR Contact: 07/14/2022 Next Scheduled EDR Contact: 10/31/2022 Data Release Frequency: Varies

### RAATS: RCRA Administrative Action Tracking System

RCRA Administration Action Tracking System. RAATS contains records based on enforcement actions issued under RCRA pertaining to major violators and includes administrative and civil actions brought by the EPA. For administration actions after September 30, 1995, data entry in the RAATS database was discontinued. EPA will retain a copy of the database for historical records. It was necessary to terminate RAATS because a decrease in agency resources made it impossible to continue to update the information contained in the database.

Date of Government Version: 04/17/1995 Date Data Arrived at EDR: 07/03/1995 Date Made Active in Reports: 08/07/1995 Number of Days to Update: 35 Source: EPA Telephone: 202-564-4104 Last EDR Contact: 06/02/2008 Next Scheduled EDR Contact: 09/01/2008 Data Release Frequency: No Update Planned

### PRP: Potentially Responsible Parties

A listing of verified Potentially Responsible Parties

Date of Government Version: 01/25/2022	Source: EPA
Date Data Arrived at EDR: 02/03/2022	Telephone: 202-564-6023
Date Made Active in Reports: 02/25/2022	Last EDR Contact: 07/01/2022
Number of Days to Update: 22	Next Scheduled EDR Contact: 08/15/2022
	Data Release Frequency: Quarterly

### PADS: PCB Activity Database System

PCB Activity Database. PADS Identifies generators, transporters, commercial storers and/or brokers and disposers of PCB's who are required to notify the EPA of such activities.

Date of Government Version: 01/20/2022	Source: EPA
Date Data Arrived at EDR: 01/20/2022	Telephone: 202-566-0500
Date Made Active in Reports: 03/25/2022	Last EDR Contact: 07/08/2022
Number of Days to Update: 64	Next Scheduled EDR Contact: 10/17/2022
	Data Release Frequency: Annually

#### ICIS: Integrated Compliance Information System

The Integrated Compliance Information System (ICIS) supports the information needs of the national enforcement and compliance program as well as the unique needs of the National Pollutant Discharge Elimination System (NPDES) program.

Date of Government Version: 11/18/2016 Date Data Arrived at EDR: 11/23/2016 Date Made Active in Reports: 02/10/2017 Number of Days to Update: 79 Source: Environmental Protection Agency Telephone: 202-564-2501 Last EDR Contact: 06/28/2022 Next Scheduled EDR Contact: 10/17/2022 Data Release Frequency: Quarterly

FTTS: FIFRA/ TSCA Tracking System - FIFRA (Federal Insecticide, Fungicide, & Rodenticide Act)/TSCA (Toxic Substances Control Act) FTTS tracks administrative cases and pesticide enforcement actions and compliance activities related to FIFRA, TSCA and EPCRA (Emergency Planning and Community Right-to-Know Act). To maintain currency, EDR contacts the Agency on a quarterly basis.

Date of Government Version: 04/09/2009	Source: EPA/Office of Prevention, Pesticides and Toxic Substances
Date Data Arrived at EDR: 04/16/2009	Telephone: 202-566-1667
Date Made Active in Reports: 05/11/2009	Last EDR Contact: 08/18/2017
Number of Days to Update: 25	Next Scheduled EDR Contact: 12/04/2017
	Data Release Frequency: No Update Planned

FTTS INSP: FIFRA/ TSCA Tracking System - FIFRA (Federal Insecticide, Fungicide, & Rodenticide Act)/TSCA (Toxic Substances Control Act) A listing of FIFRA/TSCA Tracking System (FTTS) inspections and enforcements.

Date of Government Version: 04/09/2009	Source: EPA
Date Data Arrived at EDR: 04/16/2009	Telephone: 202-566-1667
Date Made Active in Reports: 05/11/2009	Last EDR Contact: 08/18/2017
Number of Days to Update: 25	Next Scheduled EDR Contact: 12/04/2017
	Data Release Frequency: No Update Planned

MLTS: Material Licensing Tracking System

MLTS is maintained by the Nuclear Regulatory Commission and contains a list of approximately 8,100 sites which possess or use radioactive materials and which are subject to NRC licensing requirements. To maintain currency, EDR contacts the Agency on a quarterly basis.

Date of Government Version: 03/11/2022	Source: Nuclear Regulatory Commission
Date Data Arrived at EDR: 03/15/2022	Telephone: 301-415-7169
Date Made Active in Reports: 06/14/2022	Last EDR Contact: 07/13/2022
Number of Days to Update: 91	Next Scheduled EDR Contact: 10/31/2022
	Data Release Frequency: Quarterly

COAL ASH DOE: Steam-Electric Plant Operation Data

A listing of power plants that store ash in surface ponds.

Date of Government Version: 12/31/2020	Source: Department of Energy
Date Data Arrived at EDR: 11/30/2021	Telephone: 202-586-8719
Date Made Active in Reports: 02/22/2022	Last EDR Contact: 06/02/2022
Number of Days to Update: 84	Next Scheduled EDR Contact: 09/12/2022
	Data Release Frequency: Varies

COAL ASH EPA: Coal Combustion Residues Surface Impoundments List

A listing of coal combustion residues surface impoundments with high hazard potential ratings.

Date of Government Version: 01/12/2017
Date Data Arrived at EDR: 03/05/2019
Date Made Active in Reports: 11/11/2019
Number of Days to Update: 251

Source: Environmental Protection Agency Telephone: N/A Last EDR Contact: 05/25/2022 Next Scheduled EDR Contact: 09/12/2022 Data Release Frequency: Varies

PCB TRANSFORMER: PCB Transformer Registration Database

The database of PCB transformer registrations that includes all PCB registration submittals.

Date of Government Version: 09/13/2019	Source: Environmental Protection Agency
Date Data Arrived at EDR: 11/06/2019	Telephone: 202-566-0517
Date Made Active in Reports: 02/10/2020	Last EDR Contact: 05/06/2022
Number of Days to Update: 96	Next Scheduled EDR Contact: 08/15/2022
	Data Release Frequency: Varies

RADINFO: Radiation Information Database

The Radiation Information Database (RADINFO) contains information about facilities that are regulated by U.S. Environmental Protection Agency (EPA) regulations for radiation and radioactivity.

Date of Government Version: 07/01/2019 Date Data Arrived at EDR: 07/01/2019 Date Made Active in Reports: 09/23/2019 Number of Days to Update: 84 Source: Environmental Protection Agency Telephone: 202-343-9775 Last EDR Contact: 06/23/2022 Next Scheduled EDR Contact: 10/10/2022 Data Release Frequency: Quarterly

### HIST FTTS: FIFRA/TSCA Tracking System Administrative Case Listing

A complete administrative case listing from the FIFRA/TSCA Tracking System (FTTS) for all ten EPA regions. The information was obtained from the National Compliance Database (NCDB). NCDB supports the implementation of FIFRA (Federal Insecticide, Fungicide, and Rodenticide Act) and TSCA (Toxic Substances Control Act). Some EPA regions are now closing out records. Because of that, and the fact that some EPA regions are not providing EPA Headquarters with updated records, it was decided to create a HIST FTTS database. It included records that may not be included in the newer FTTS database updates. This database is no longer updated.

Date of Government Version: 10/19/2006 Date Data Arrived at EDR: 03/01/2007 Date Made Active in Reports: 04/10/2007 Number of Days to Update: 40 Source: Environmental Protection Agency Telephone: 202-564-2501 Last EDR Contact: 12/17/2007 Next Scheduled EDR Contact: 03/17/2008 Data Release Frequency: No Update Planned

HIST FTTS INSP: FIFRA/TSCA Tracking System Inspection & Enforcement Case Listing

A complete inspection and enforcement case listing from the FIFRA/TSCA Tracking System (FTTS) for all ten EPA regions. The information was obtained from the National Compliance Database (NCDB). NCDB supports the implementation of FIFRA (Federal Insecticide, Fungicide, and Rodenticide Act) and TSCA (Toxic Substances Control Act). Some EPA regions are now closing out records. Because of that, and the fact that some EPA regions are not providing EPA Headquarters with updated records, it was decided to create a HIST FTTS database. It included records that may not be included in the newer FTTS database updates. This database is no longer updated.

Date of Government Version: 10/19/2006 Date Data Arrived at EDR: 03/01/2007 Date Made Active in Reports: 04/10/2007 Number of Days to Update: 40 Source: Environmental Protection Agency Telephone: 202-564-2501 Last EDR Contact: 12/17/2008 Next Scheduled EDR Contact: 03/17/2008 Data Release Frequency: No Update Planned

DOT OPS: Incident and Accident Data

Department of Transporation, Office of Pipeline Safety Incident and Accident data.

Date of Government Version: 01/02/2020	Source: Department of Transporation, Office of Pipeline Safety
Date Data Arrived at EDR: 01/28/2020	Telephone: 202-366-4595
Date Made Active in Reports: 04/17/2020	Last EDR Contact: 04/26/2022
Number of Days to Update: 80	Next Scheduled EDR Contact: 08/08/2022
	Data Release Frequency: Quarterly

#### CONSENT: Superfund (CERCLA) Consent Decrees

Major legal settlements that establish responsibility and standards for cleanup at NPL (Superfund) sites. Released periodically by United States District Courts after settlement by parties to litigation matters.

Date of Government Version: 03/31/2022 Date Data Arrived at EDR: 04/14/2022 Date Made Active in Reports: 07/12/2022 Number of Days to Update: 89 Source: Department of Justice, Consent Decree Library Telephone: Varies Last EDR Contact: 06/29/2022 Next Scheduled EDR Contact: 10/17/2022 Data Release Frequency: Varies

### BRS: Biennial Reporting System

The Biennial Reporting System is a national system administered by the EPA that collects data on the generation and management of hazardous waste. BRS captures detailed data from two groups: Large Quantity Generators (LQG) and Treatment, Storage, and Disposal Facilities.

Date of Government Version: 12/31/2019 Date Data Arrived at EDR: 03/02/2022 Date Made Active in Reports: 03/25/2022 Number of Days to Update: 23 Source: EPA/NTIS Telephone: 800-424-9346 Last EDR Contact: 06/21/2022 Next Scheduled EDR Contact: 10/03/2022 Data Release Frequency: Biennially

#### **INDIAN RESERV: Indian Reservations**

This map layer portrays Indian administered lands of the United States that have any area equal to or greater than 640 acres.

Date of Government Version: 12/31/2014	Source: USGS
Date Data Arrived at EDR: 07/14/2015	Telephone: 202-208-3710
Date Made Active in Reports: 01/10/2017	Last EDR Contact: 07/08/2022
Number of Days to Update: 546	Next Scheduled EDR Contact: 10/17/2022
	Data Release Frequency: Semi-Annually

#### FUSRAP: Formerly Utilized Sites Remedial Action Program

DOE established the Formerly Utilized Sites Remedial Action Program (FUSRAP) in 1974 to remediate sites where radioactive contamination remained from Manhattan Project and early U.S. Atomic Energy Commission (AEC) operations.

Date of Government Version: 07/26/2021 Date Data Arrived at EDR: 07/27/2021 Date Made Active in Reports: 10/22/2021 Number of Days to Update: 87 Source: Department of Energy Telephone: 202-586-3559 Last EDR Contact: 04/28/2022 Next Scheduled EDR Contact: 08/15/2022 Data Release Frequency: Varies

# UMTRA: Uranium Mill Tailings Sites

Uranium ore was mined by private companies for federal government use in national defense programs. When the mills shut down, large piles of the sand-like material (mill tailings) remain after uranium has been extracted from the ore. Levels of human exposure to radioactive materials from the piles are low; however, in some cases tailings were used as construction materials before the potential health hazards of the tailings were recognized.

Date of Government Version: 08/30/2019 Date Data Arrived at EDR: 11/15/2019 Date Made Active in Reports: 01/28/2020 Number of Days to Update: 74 Source: Department of Energy Telephone: 505-845-0011 Last EDR Contact: 05/16/2022 Next Scheduled EDR Contact: 08/29/2022 Data Release Frequency: Varies

# LEAD SMELTER 1: Lead Smelter Sites

A listing of former lead smelter site locations.

Date of Government Version: 04/27/2022 Date Data Arrived at EDR: 05/05/2022 Date Made Active in Reports: 05/31/2022 Number of Days to Update: 26

Source: Environmental Protection Agency Telephone: 703-603-8787 Last EDR Contact: 09/01/2022 Next Scheduled EDR Contact: 10/10/2022 Data Release Frequency: Varies

#### LEAD SMELTER 2: Lead Smelter Sites

A list of several hundred sites in the U.S. where secondary lead smelting was done from 1931and 1964. These sites may pose a threat to public health through ingestion or inhalation of contaminated soil or dust

Date of Government Version: 04/05/2001 Date Data Arrived at EDR: 10/27/2010 Date Made Active in Reports: 12/02/2010 Number of Days to Update: 36 Source: American Journal of Public Health Telephone: 703-305-6451 Last EDR Contact: 12/02/2009 Next Scheduled EDR Contact: N/A Data Release Frequency: No Update Planned

### US AIRS (AFS): Aerometric Information Retrieval System Facility Subsystem (AFS)

The database is a sub-system of Aerometric Information Retrieval System (AIRS). AFS contains compliance data on air pollution point sources regulated by the U.S. EPA and/or state and local air regulatory agencies. This information comes from source reports by various stationary sources of air pollution, such as electric power plants, steel mills, factories, and universities, and provides information about the air pollutants they produce. Action, air program, air program pollutant, and general level plant data. It is used to track emissions and compliance data from industrial plants.

Date of Government Version: 10/12/2016 Date Data Arrived at EDR: 10/26/2016 Date Made Active in Reports: 02/03/2017 Number of Days to Update: 100	Source: EPA Telephone: 202-564-2496 Last EDR Contact: 09/26/2017 Next Scheduled EDR Contact: 01/08/2018 Data Release Frequency: Annually
US AIRS MINOR: Air Facility System Data A listing of minor source facilities.	
Date of Government Version: 10/12/2016 Date Data Arrived at EDR: 10/26/2016 Date Made Active in Reports: 02/03/2017 Number of Days to Update: 100	Source: EPA Telephone: 202-564-2496 Last EDR Contact: 09/26/2017 Next Scheduled EDR Contact: 01/08/2018 Data Release Frequency: Annually
MINES VIOLATIONS: MSHA Violation Assessmen Mines violation and assessment information.	t Data Department of Labor, Mine Safety & Health Administration.
Date of Government Version: 03/21/2022 Date Data Arrived at EDR: 03/22/2022 Date Made Active in Reports: 03/25/2022 Number of Days to Update: 3	Source: DOL, Mine Safety & Health Admi Telephone: 202-693-9424 Last EDR Contact: 05/26/2022 Next Scheduled EDR Contact: 09/12/2022 Data Release Frequency: Quarterly
US MINES: Mines Master Index File Contains all mine identification numbers issue violation information.	ed for mines active or opened since 1971. The data also includes
Date of Government Version: 02/01/2022 Date Data Arrived at EDR: 02/23/2022 Date Made Active in Reports: 05/24/2022 Number of Days to Update: 90	Source: Department of Labor, Mine Safety and Health Administration Telephone: 303-231-5959 Last EDR Contact: 05/25/2022 Next Scheduled EDR Contact: 09/05/2022 Data Release Frequency: Semi-Annually
	I mines are facilities that extract ferrous metals, such as iron ous metal mines are facilities that extract nonferrous metals, such
Date of Government Version: 05/06/2020 Date Data Arrived at EDR: 05/27/2020 Date Made Active in Reports: 08/13/2020 Number of Days to Update: 78	Source: USGS Telephone: 703-648-7709 Last EDR Contact: 05/27/2022 Next Scheduled EDR Contact: 09/05/2022 Data Release Frequency: Varies
US MINES 3: Active Mines & Mineral Plants Datab Active Mines and Mineral Processing Plant op of the USGS.	ase Listing perations for commodities monitored by the Minerals Information Team
Date of Government Version: 04/14/2011 Date Data Arrived at EDR: 06/08/2011 Date Made Active in Reports: 09/13/2011 Number of Days to Update: 97	Source: USGS Telephone: 703-648-7709 Last EDR Contact: 05/27/2022 Next Scheduled EDR Contact: 09/05/2022 Data Release Frequency: Varies
ABANDONED MINES: Abandoned Mines An inventory of land and water impacted by past mining (primarily coal mining) is maintained by OSMRE to provide information needed to implement the Surface Mining Control and Reclamation Act of 1977 (SMCRA). The inventory contains information on the location, type, and extent of AML impacts, as well as, information on the cost associated with the reclamation of those problems. The inventory is based upon field surveys by State, Tribal, and OSMRE program officials. It is dynamic to the extent that it is modified as new problems are identified and existing problems are reclaimed.	

Date of Government Version: 03/10/2022 Date Data Arrived at EDR: 03/10/2022 Date Made Active in Reports: 06/14/2022 Number of Days to Update: 96 Source: Department of Interior Telephone: 202-208-2609 Last EDR Contact: 06/14/2022 Next Scheduled EDR Contact: 09/19/2022 Data Release Frequency: Quarterly

### FINDS: Facility Index System/Facility Registry System

Facility Index System. FINDS contains both facility information and 'pointers' to other sources that contain more detail. EDR includes the following FINDS databases in this report: PCS (Permit Compliance System), AIRS (Aerometric Information Retrieval System), DOCKET (Enforcement Docket used to manage and track information on civil judicial enforcement cases for all environmental statutes), FURS (Federal Underground Injection Control), C-DOCKET (Criminal Docket System used to track criminal enforcement actions for all environmental statutes), FFIS (Federal Facilities Information System), STATE (State Environmental Laws and Statutes), and PADS (PCB Activity Data System).

Date of Government Version: 05/13/2022	Source: EPA
Date Data Arrived at EDR: 05/18/2022	Telephone: (312) 353-2000
Date Made Active in Reports: 05/31/2022	Last EDR Contact: 05/18/2022
Number of Days to Update: 13	Next Scheduled EDR Contact: 09/12/2022
	Data Release Frequency: Quarterly

UXO: Unexploded Ordnance Sites

A listing of unexploded ordnance site locations

Date of Government Version: 12/31/2020
Date Data Arrived at EDR: 01/11/2022
Date Made Active in Reports: 02/14/2022
Number of Days to Update: 34

Source: Department of Defense Telephone: 703-704-1564 Last EDR Contact: 07/07/2022 Next Scheduled EDR Contact: 10/24/2022 Data Release Frequency: Varies

ECHO: Enforcement & Compliance History Information

ECHO provides integrated compliance and enforcement information for about 800,000 regulated facilities nationwide.

Date of Government Version: 04/02/2022	Source: Environmental Protection Agency
Date Data Arrived at EDR: 04/05/2022	Telephone: 202-564-2280
Date Made Active in Reports: 06/28/2022	Last EDR Contact: 07/01/2022
Number of Days to Update: 84	Next Scheduled EDR Contact: 10/17/2022
	Data Release Frequency: Quarterly

#### DOCKET HWC: Hazardous Waste Compliance Docket Listing

A complete list of the Federal Agency Hazardous Waste Compliance Docket Facilities.

Date of Government Version: 05/06/2021	Source: Environmental Protection Agency
Date Data Arrived at EDR: 05/21/2021	Telephone: 202-564-0527
Date Made Active in Reports: 08/11/2021	Last EDR Contact: 05/19/2022
Number of Days to Update: 82	Next Scheduled EDR Contact: 09/05/2022
	Data Release Frequency: Varies

# FUELS PROGRAM: EPA Fuels Program Registered Listing

This listing includes facilities that are registered under the Part 80 (Code of Federal Regulations) EPA Fuels Programs. All companies now are required to submit new and updated registrations.

Date of Government Version: 02/17/2022 Date Data Arrived at EDR: 02/17/2022 Date Made Active in Reports: 05/10/2022 Number of Days to Update: 82 Source: EPA Telephone: 800-385-6164 Last EDR Contact: 05/17/2022 Next Scheduled EDR Contact: 08/29/2022 Data Release Frequency: Quarterly

AIRS: Permit and Emissions Inventory Data Permit and emissions inventory data.

Date of Government Version: 03/15/2022 Date Data Arrived at EDR: 03/16/2022 Date Made Active in Reports: 03/21/2022 Number of Days to Update: 5	Source: Department of Environment, Great Lakes, and Energy Telephone: 517-373-7074 Last EDR Contact: 06/09/2022 Next Scheduled EDR Contact: 09/26/2022 Data Release Frequency: Annually	
ASBESTOS: Asbestos Notification Listing Asbestos		
Date of Government Version: 05/31/2022 Date Data Arrived at EDR: 06/08/2022 Date Made Active in Reports: 07/06/2022 Number of Days to Update: 28	Source: Department of Licensing & Regulatory Affairs Telephone: 517-284-7699 Last EDR Contact: 07/06/2022 Next Scheduled EDR Contact: 10/17/2022 Data Release Frequency: Quarterly	
as a facility pursuant to Part 201 and Part 213.	se property owners/operations disclose to the DEQ identifying the property . The Inventory of BEA Facilities overlaps in part with the Part here may be more than one BEA for each facility.	
Date of Government Version: 04/04/2022 Date Data Arrived at EDR: 04/05/2022 Date Made Active in Reports: 04/18/2022 Number of Days to Update: 13	Source: Department of Environment, Great Lakes, and Energy Telephone: 517-373-9541 Last EDR Contact: 05/06/2022 Next Scheduled EDR Contact: 08/15/2022 Data Release Frequency: No Update Planned	
COAL ASH: Coal Ash Disposal Sites Coal fired power plants in Southeast Michigan that have coal ash handling on site.		
Date of Government Version: 04/01/2021 Date Data Arrived at EDR: 04/06/2021 Date Made Active in Reports: 06/24/2021 Number of Days to Update: 79	Source: Department of Environment, Great Lakes, and Energy Telephone: 586-753-3754 Last EDR Contact: 06/27/2022 Next Scheduled EDR Contact: 10/10/2022 Data Release Frequency: Varies	
DRYCLEANERS: Drycleaning Establishments A listing of drycleaning facilities in Michigan.		
Date of Government Version: 11/09/2021 Date Data Arrived at EDR: 01/12/2022 Date Made Active in Reports: 03/31/2022 Number of Days to Update: 78	Source: Department of Environment, Great Lakes, and Energy Telephone: 517-335-4586 Last EDR Contact: 07/14/2022 Next Scheduled EDR Contact: 10/24/2022 Data Release Frequency: Quarterly	
Financial Assurance 1: Financial Assurance Informa Financial assurance information.	ation Listing	
Date of Government Version: 03/18/2022 Date Data Arrived at EDR: 03/30/2022 Date Made Active in Reports: 04/13/2022 Number of Days to Update: 14	Source: Department of Environment, Great Lakes, and Energy Telephone: 517-335-6610 Last EDR Contact: 06/22/2022 Next Scheduled EDR Contact: 10/10/2022 Data Release Frequency: Semi-Annually	
Financial Assurance 2: Financial Assurance Information Listing A listing of financial assurance information for solid waste facilities. Financial assurance is intended to ensure that resources are available to pay for the cost of closure, post-closure care, and corrective measures if the owner or operator of a regulated facility is unable or unwilling to pay.		
Date of Government Version: 06/17/2022 Date Data Arrived at EDR: 06/22/2022 Date Made Active in Reports: 06/28/2022 Number of Days to Update: 6	Source: Department of Environment, Great Lakes, and Energy Telephone: 517-335-4034 Last EDR Contact: 06/15/2022 Next Scheduled EDR Contact: 10/03/2022 Data Release Frequency: Varies	

Data Release Frequency: Varies

FINANCIAL ASSURANCE 3: Financial Assurance Financial assurance information for undergrou	•
Date of Government Version: 12/20/2021 Date Data Arrived at EDR: 01/04/2022 Date Made Active in Reports: 03/21/2022 Number of Days to Update: 76	Source: Department of Licensing & Regulatory Affairs Telephone: 517-335-7279 Last EDR Contact: 06/22/2022 Next Scheduled EDR Contact: 10/10/2022 Data Release Frequency: Varies
LEAD CERT: Lead Safe Housing Registry A listing of Michigan properties included in the	e Lead Safe Housing Registry.
Date of Government Version: 03/25/2020 Date Data Arrived at EDR: 03/25/2020 Date Made Active in Reports: 06/15/2020 Number of Days to Update: 82	Source: Department of Community Health Telephone: 517-335-9699 Last EDR Contact: 05/25/2022 Next Scheduled EDR Contact: 09/12/2022 Data Release Frequency: Quarterly
NPDES: List of Active NPDES Permits General information regarding NPDES (Nation Water permits.	nal Pollutant Discharge Elimination System) permits and NPDES Storm
Date of Government Version: 11/18/2021 Date Data Arrived at EDR: 12/21/2021 Date Made Active in Reports: 03/14/2022 Number of Days to Update: 83	Source: Department of Environment, Great Lakes, and Energy Telephone: 517-241-1300 Last EDR Contact: 07/01/2022 Next Scheduled EDR Contact: 10/10/2022 Data Release Frequency: Varies
	ns. The UIC Program is responsible for regulating the construction, wells that place fluids underground for storage or disposal.
Date of Government Version: 04/19/2022 Date Data Arrived at EDR: 04/27/2022 Date Made Active in Reports: 05/23/2022 Number of Days to Update: 26	Source: Department of Environment, Great Lakes, and Energy Telephone: 517-241-1515 Last EDR Contact: 07/13/2022 Next Scheduled EDR Contact: 10/31/2022 Data Release Frequency: Quarterly
WDS: Waste Data System The Waste Data System (WDS) tracks activiti Waste, and Liquid Industrial Waste programs	ies at facilities regulated by the Solid Waste, Scrap Tire, Hazardous
Date of Government Version: 11/23/2021 Date Data Arrived at EDR: 11/29/2021 Date Made Active in Reports: 02/14/2022 Number of Days to Update: 77	Source: Department of Environment, Great Lakes, and Energy Telephone: 517-284-6562 Last EDR Contact: 05/16/2022 Next Scheduled EDR Contact: 08/29/2022 Data Release Frequency: Varies
PCS ENF: Enforcement data No description is available for this data	
Date of Government Version: 12/31/2014 Date Data Arrived at EDR: 02/05/2015 Date Made Active in Reports: 03/06/2015 Number of Days to Update: 29	Source: EPA Telephone: 202-564-2497 Last EDR Contact: 06/28/2022 Next Scheduled EDR Contact: 10/17/2022 Data Release Frequency: Varies
PCS: Permit Compliance System	

PCS: Permit Compliance System

PCS is a computerized management information system that contains data on National Pollutant Discharge Elimination System (NPDES) permit holding facilities. PCS tracks the permit, compliance, and enforcement status of NPDES facilities.

Date of Government Version: 07/14/2011 Date Data Arrived at EDR: 08/05/2011 Date Made Active in Reports: 09/29/2011 Number of Days to Update: 55	Source: EPA, Office of Water Telephone: 202-564-2496 Last EDR Contact: 06/28/2022 Next Scheduled EDR Contact: 10/17/2022 Data Release Frequency: Semi-Annually
PCS INACTIVE: Listing of Inactive PCS Permits An inactive permit is a facility that has shut do	wn or is no longer discharging.
Date of Government Version: 11/05/2014 Date Data Arrived at EDR: 01/06/2015 Date Made Active in Reports: 05/06/2015 Number of Days to Update: 120	Source: EPA Telephone: 202-564-2496 Last EDR Contact: 06/28/2022 Next Scheduled EDR Contact: 10/17/2022 Data Release Frequency: Semi-Annually
MINES MRDS: Mineral Resources Data System Mineral Resources Data System	
Date of Government Version: 04/06/2018 Date Data Arrived at EDR: 10/21/2019 Date Made Active in Reports: 10/24/2019 Number of Days to Update: 3	Source: USGS Telephone: 703-648-6533 Last EDR Contact: 05/27/2022 Next Scheduled EDR Contact: 09/05/2022 Data Release Frequency: Varies
EDR HIGH RISK HISTORICAL RECORDS	

#### EDR HIGH RISK HISTORICAL RECORDS

#### **EDR Exclusive Records**

### EDR MGP: EDR Proprietary Manufactured Gas Plants

The EDR Proprietary Manufactured Gas Plant Database includes records of coal gas plants (manufactured gas plants) compiled by EDR's researchers. Manufactured gas sites were used in the United States from the 1800's to 1950's to produce a gas that could be distributed and used as fuel. These plants used whale oil, rosin, coal, or a mixture of coal, oil, and water that also produced a significant amount of waste. Many of the byproducts of the gas production, such as coal tar (oily waste containing volatile and non-volatile chemicals), sludges, oils and other compounds are potentially hazardous to human health and the environment. The byproduct from this process was frequently disposed of directly at the plant site and can remain or spread slowly, serving as a continuous source of soil and groundwater contamination.

Date of Government Version: N/A Date Data Arrived at EDR: N/A Date Made Active in Reports: N/A Number of Days to Update: N/A Source: EDR, Inc. Telephone: N/A Last EDR Contact: N/A Next Scheduled EDR Contact: N/A Data Release Frequency: No Update Planned

### EDR Hist Auto: EDR Exclusive Historical Auto Stations

EDR has searched selected national collections of business directories and has collected listings of potential gas station/filling station/service station sites that were available to EDR researchers. EDR's review was limited to those categories of sources that might, in EDR's opinion, include gas station/filling station/service station establishments. The categories reviewed included, but were not limited to gas, gas station, gasoline station, filling station, auto, automobile repair, auto service station, service station, etc. This database falls within a category of information EDR classifies as "High Risk Historical Records", or HRHR. EDR's HRHR effort presents unique and sometimes proprietary data about past sites and operations that typically create environmental concerns, but may not show up in current government records searches.

Date of Government Version: N/A Date Data Arrived at EDR: N/A Date Made Active in Reports: N/A Number of Days to Update: N/A Source: EDR, Inc. Telephone: N/A Last EDR Contact: N/A Next Scheduled EDR Contact: N/A Data Release Frequency: Varies

#### EDR Hist Cleaner: EDR Exclusive Historical Cleaners

EDR has searched selected national collections of business directories and has collected listings of potential dry cleaner sites that were available to EDR researchers. EDR's review was limited to those categories of sources that might, in EDR's opinion, include dry cleaning establishments. The categories reviewed included, but were not limited to dry cleaners, cleaners, laundry, laundromat, cleaning/laundry, wash & dry etc. This database falls within a category of information EDR classifies as "High Risk Historical Records", or HRHR. EDR's HRHR effort presents unique and sometimes proprietary data about past sites and operations that typically create environmental concerns, but may not show up in current government records searches.

Date of Government Version: N/A Date Data Arrived at EDR: N/A Date Made Active in Reports: N/A Number of Days to Update: N/A Source: EDR, Inc. Telephone: N/A Last EDR Contact: N/A Next Scheduled EDR Contact: N/A Data Release Frequency: Varies

# EDR RECOVERED GOVERNMENT ARCHIVES

#### **Exclusive Recovered Govt. Archives**

RGA PART 201: Recovered Government Archive State Hazardous Waste Facilities List The EDR Recovered Government Archive State Hazardous Waste database provides a list of SHWS incidents derived from historical databases and includes many records that no longer appear in current government lists. Compiled from Records formerly available from the Department of Environmental Quality in Michigan.

Date of Government Version: N/A	Source: Department of Environment, Great Lakes, and Energy
Date Data Arrived at EDR: 07/01/2013	Telephone: N/A
Date Made Active in Reports: 12/24/2013	Last EDR Contact: 06/01/2012
Number of Days to Update: 176	Next Scheduled EDR Contact: N/A
	Data Release Frequency: Varies

### RGA LF: Recovered Government Archive Solid Waste Facilities List

The EDR Recovered Government Archive Landfill database provides a list of landfills derived from historical databases and includes many records that no longer appear in current government lists. Compiled from Records formerly available from the Department of Environmental Quality in Michigan.

Date of Government Version: N/A	Source: Department of Environment, Great Lakes, and Energy
Date Data Arrived at EDR: 07/01/2013	Telephone: N/A
Date Made Active in Reports: 01/13/2014	Last EDR Contact: 06/01/2012
Number of Days to Update: 196	Next Scheduled EDR Contact: N/A
	Data Release Frequency: Varies

RGA LUST: Recovered Government Archive Leaking Underground Storage Tank The EDR Recovered Government Archive Leaking Underground Storage Tank database provides a list of LUST incidents derived from historical databases and includes many records that no longer appear in current government lists. Compiled from Records formerly available from the Department of Environmental Quality in Michigan.

Date of Government Version: N/A Date Data Arrived at EDR: 07/01/2013 Date Made Active in Reports: 12/24/2013 Number of Days to Update: 176 Source: Department of Environment, Great Lakes, and Energy Telephone: N/A Last EDR Contact: 06/01/2012 Next Scheduled EDR Contact: N/A Data Release Frequency: Varies

### OTHER DATABASE(S)

Depending on the geographic area covered by this report, the data provided in these specialty databases may or may not be complete. For example, the existence of wetlands information data in a specific report does not mean that all wetlands in the area covered by the report are included. Moreover, the absence of any reported wetlands information does not necessarily mean that wetlands do not exist in the area covered by the report.

Facility and manifest data. Manifest is a docut transporters to a tsd facility.	ument that lists and tracks hazardous waste from the generator through
Date of Government Version: 12/03/2021 Date Data Arrived at EDR: 02/11/2022 Date Made Active in Reports: 05/06/2022 Number of Days to Update: 84	Source: Department of Energy & Environmental Protection Telephone: 860-424-3375 Last EDR Contact: 05/09/2022 Next Scheduled EDR Contact: 08/22/2022 Data Release Frequency: No Update Planned
NJ MANIFEST: Manifest Information Hazardous waste manifest information.	
Date of Government Version: 12/31/2018 Date Data Arrived at EDR: 04/10/2019 Date Made Active in Reports: 05/16/2019 Number of Days to Update: 36	Source: Department of Environmental Protection Telephone: N/A Last EDR Contact: 06/28/2022 Next Scheduled EDR Contact: 10/17/2022 Data Release Frequency: Annually
NY MANIFEST: Facility and Manifest Data Manifest is a document that lists and tracks h facility.	nazardous waste from the generator through transporters to a TSD
Date of Government Version: 01/01/2019 Date Data Arrived at EDR: 10/29/2021 Date Made Active in Reports: 01/19/2022 Number of Days to Update: 82	Source: Department of Environmental Conservation Telephone: 518-402-8651 Last EDR Contact: 04/28/2022 Next Scheduled EDR Contact: 08/08/2022 Data Release Frequency: Quarterly
PA MANIFEST: Manifest Information Hazardous waste manifest information.	
Date of Government Version: 06/30/2018 Date Data Arrived at EDR: 07/19/2019 Date Made Active in Reports: 09/10/2019 Number of Days to Update: 53	Source: Department of Environmental Protection Telephone: 717-783-8990 Last EDR Contact: 07/06/2022 Next Scheduled EDR Contact: 10/24/2022 Data Release Frequency: Annually
RI MANIFEST: Manifest information Hazardous waste manifest information	
Date of Government Version: 12/31/2020 Date Data Arrived at EDR: 11/30/2021 Date Made Active in Reports: 02/18/2022 Number of Days to Update: 80	Source: Department of Environmental Management Telephone: 401-222-2797 Last EDR Contact: 05/16/2022 Next Scheduled EDR Contact: 08/29/2022 Data Release Frequency: Annually
WI MANIFEST: Manifest Information Hazardous waste manifest information.	
Date of Government Version: 05/31/2018 Date Data Arrived at EDR: 06/19/2019 Date Made Active in Reports: 09/03/2019 Number of Days to Update: 76	Source: Department of Natural Resources Telephone: N/A Last EDR Contact: 06/03/2022 Next Scheduled EDR Contact: 09/19/2022 Data Release Frequency: Annually
	, Petrochemicals, Gas Liquids (LPG/NGL), and Specialty

Petroleum Bundle (Crude Oil, Refined Products, Petrochemicals, Gas Liquids (LPG/NGL), and Specialty Gases (Miscellaneous)) N = Natural Gas Bundle (Natural Gas, Gas Liquids (LPG/NGL), and Specialty Gases (Miscellaneous)). This map includes information copyrighted by Endeavor Business Media. This information is provided on a best effort basis and Endeavor Business Media does not guarantee its accuracy nor warrant its fitness for any particular purpose. Such information has been reprinted with the permission of Endeavor Business Media.

Electric Power Transmission Line Data

Source: Endeavor Business Media

This map includes information copyrighted by Endeavor Business Media. This information is provided on a best effort basis and Endeavor Business Media does not guarantee its accuracy nor warrant its fitness for any particular purpose. Such information has been reprinted with the permission of Endeavor Business Media.

Sensitive Receptors: There are individuals deemed sensitive receptors due to their fragile immune systems and special sensitivity to environmental discharges. These sensitive receptors typically include the elderly, the sick, and children. While the location of all sensitive receptors cannot be determined, EDR indicates those buildings and facilities - schools, daycares, hospitals, medical centers, and nursing homes - where individuals who are sensitive receptors are likely to be located.

AHA Hospitals:

Source: American Hospital Association, Inc.

Telephone: 312-280-5991

The database includes a listing of hospitals based on the American Hospital Association's annual survey of hospitals.

Medical Centers: Provider of Services Listing

Source: Centers for Medicare & Medicaid Services

Telephone: 410-786-3000

A listing of hospitals with Medicare provider number, produced by Centers of Medicare & Medicaid Services,

a federal agency within the U.S. Department of Health and Human Services.

Nursing Homes

Source: National Institutes of Health

Telephone: 301-594-6248

Information on Medicare and Medicaid certified nursing homes in the United States.

Public Schools

Source: National Center for Education Statistics

Telephone: 202-502-7300

The National Center for Education Statistics' primary database on elementary

and secondary public education in the United States. It is a comprehensive, annual, national statistical database of all public elementary and secondary schools and school districts, which contains data that are

comparable across all states.

Private Schools

Source: National Center for Education Statistics Telephone: 202-502-7300

The National Center for Education Statistics' primary database on private school locations in the United States.

Daycare Centers: Day Care Centers, Group & Family Homes

Source: Bureau of REgulatory Services Telephone: 517-373-8300

Flood Zone Data: This data was obtained from the Federal Emergency Management Agency (FEMA). It depicts 100-year and 500-year flood zones as defined by FEMA. It includes the National Flood Hazard Layer (NFHL) which incorporates Flood Insurance Rate Map (FIRM) data and Q3 data from FEMA in areas not covered by NFHL.

Source: FEMA Telephone: 877-336-2627 Date of Government Version: 2003, 2015

NWI: National Wetlands Inventory. This data, available in select counties across the country, was obtained by EDR in 2002, 2005 and 2010 from the U.S. Fish and Wildlife Service.

State Wetlands Data: Wetlands Inventory Source: Department of Natural Resources Telephone: 517-241-2254

Current USGS 7.5 Minute Topographic Map Source: U.S. Geological Survey

# STREET AND ADDRESS INFORMATION

 $\hat{A}$  2015 TomTom North America, Inc. All rights reserved. This material is proprietary and the subject of copyright protection and other intellectual property rights owned by or licensed to Tele Atlas North America, Inc. The use of this material is subject to the terms of a license agreement. You will be held liable for any unauthorized copying or disclosure of this material.

# **GEOCHECK ®- PHYSICAL SETTING SOURCE ADDENDUM**

# TARGET PROPERTY ADDRESS

**BROADWAY TERRACE** 1504-1506 BROADWAY ANN ARBOR, MI 48105

# TARGET PROPERTY COORDINATES

Latitude (North):	42.292515 - 42 17' 33.05"
Longitude (West):	83.731641 - 83^ 43' 53.91"
Universal Tranverse Mercator:	Zone 17
UTM X (Meters):	274796.6
UTM Y (Meters):	4685654.5
Elevation:	833 ft. above sea level

# USGS TOPOGRAPHIC MAP

Target Property Map:	14468119 ANN ARBOR EAST, MI
Version Date:	2019
West Map:	14468121 ANN ARBOR WEST, MI
Version Date:	2019

EDR's GeoCheck Physical Setting Source Addendum is provided to assist the environmental professional in forming an opinion about the impact of potential contaminant migration.

Assessment of the impact of contaminant migration generally has two principle investigative components:

- Groundwater flow direction, and
   Groundwater flow velocity.

Groundwater flow direction may be impacted by surface topography, hydrology, hydrogeology, characteristics of the soil, and nearby wells. Groundwater flow velocity is generally impacted by the nature of the geologic strata.

# **GEOCHECK<sup>®</sup> - PHYSICAL SETTING SOURCE SUMMARY**

# **GROUNDWATER FLOW DIRECTION INFORMATION**

Groundwater flow direction for a particular site is best determined by a qualified environmental professional using site-specific well data. If such data is not reasonably ascertainable, it may be necessary to rely on other sources of information, such as surface topographic information, hydrologic information, hydrogeologic data collected on nearby properties, and regional groundwater flow information (from deep aquifers).

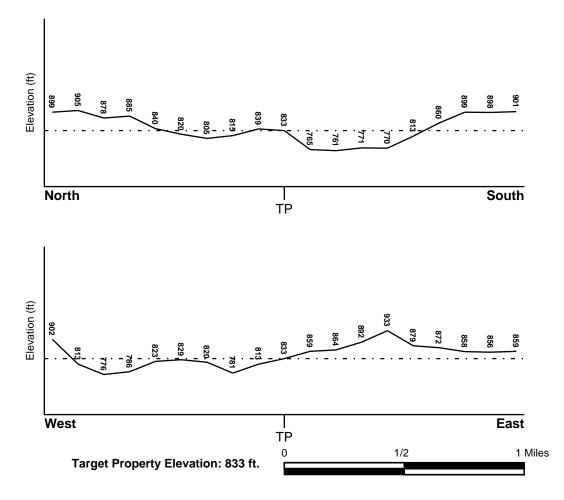
# **TOPOGRAPHIC INFORMATION**

Surface topography may be indicative of the direction of surficial groundwater flow. This information can be used to assist the environmental professional in forming an opinion about the impact of nearby contaminated properties or, should contamination exist on the target property, what downgradient sites might be impacted.

### TARGET PROPERTY TOPOGRAPHY

General Topographic Gradient: General SW

# SURROUNDING TOPOGRAPHY: ELEVATION PROFILES



Source: Topography has been determined from the USGS 7.5' Digital Elevation Model and should be evaluated on a relative (not an absolute) basis. Relative elevation information between sites of close proximity should be field verified.

# **GEOCHECK<sup>®</sup> - PHYSICAL SETTING SOURCE SUMMARY**

# HYDROLOGIC INFORMATION

Surface water can act as a hydrologic barrier to groundwater flow. Such hydrologic information can be used to assist the environmental professional in forming an opinion about the impact of nearby contaminated properties or, should contamination exist on the target property, what downgradient sites might be impacted.

Refer to the Physical Setting Source Map following this summary for hydrologic information (major waterways and bodies of water).

# FEMA FLOOD ZONE

Flood Plain Panel at Target Property	FEMA Source Type
26161C0261E	FEMA FIRM Flood data
Additional Panels in search area:	FEMA Source Type
26161C0262E 26161C0242E 26161C0263E	FEMA FIRM Flood data FEMA FIRM Flood data FEMA FIRM Flood data
NATIONAL WETLAND INVENTORY	
NWI Quad at Target Property	NWI Electronic Data Coverage
ANN ARBOR EAST	YES - refer to the Overview Map and Detail Map

### HYDROGEOLOGIC INFORMATION

Hydrogeologic information obtained by installation of wells on a specific site can often be an indicator of groundwater flow direction in the immediate area. Such hydrogeologic information can be used to assist the environmental professional in forming an opinion about the impact of nearby contaminated properties or, should contamination exist on the target property, what downgradient sites might be impacted.

Site-Specific Hydrogeological Data*:		
Search Radius:	1.25 miles	
Status:	Not found	

# **AQUIFLOW®**

Search Radius: 1.000 Mile.

EDR has developed the AQUIFLOW Information System to provide data on the general direction of groundwater flow at specific points. EDR has reviewed reports submitted by environmental professionals to regulatory authorities at select sites and has extracted the date of the report, groundwater flow direction as determined hydrogeologically, and the depth to water table.

	LOCATION	GENERAL DIRECTION
MAP ID	FROM TP	GROUNDWATER FLOW
3	1/2 - 1 Mile SW	ENE
4	1/2 - 1 Mile WSW	Not Reported
5	1/2 - 1 Mile ENE	Not Reported
6	1/2 - 1 Mile WNW	Not Reported
9	1/2 - 1 Mile ESE	S
1G	1/2 - 1 Mile WNW	Not Reported

	LOCATION	GENERAL DIRECTION
MAP ID	FROM TP	GROUNDWATER FLOW
2G	1/2 - 1 Mile ENE	Not Reported
3G	1/2 - 1 Mile WSW	Not Reported
4G	1/2 - 1 Mile SW	ENE
5G	1/2 - 1 Mile ESE	S

For additional site information, refer to Physical Setting Source Map Findings.

#### **GROUNDWATER FLOW VELOCITY INFORMATION**

Groundwater flow velocity information for a particular site is best determined by a qualified environmental professional using site specific geologic and soil strata data. If such data are not reasonably ascertainable, it may be necessary to rely on other sources of information, including geologic age identification, rock stratigraphic unit and soil characteristics data collected on nearby properties and regional soil information. In general, contaminant plumes move more quickly through sandy-gravelly types of soils than silty-clayey types of soils.

#### **GEOLOGIC INFORMATION IN GENERAL AREA OF TARGET PROPERTY**

Geologic information can be used by the environmental professional in forming an opinion about the relative speed at which contaminant migration may be occurring.

#### **ROCK STRATIGRAPHIC UNIT**

#### **GEOLOGIC AGE IDENTIFICATION**

Era:	Paleozoic	Category:	Stratified Sequence
System:	Mississippian		
Series:	Osagean and Kinderhookian Series		
Code:	M1 (decoded above as Era, System & S	Series)	

Geologic Age and Rock Stratigraphic Unit Source: P.G. Schruben, R.E. Arndt and W.J. Bawiec, Geology of the Conterminous U.S. at 1:2,500,000 Scale - a digital representation of the 1974 P.B. King and H.M. Beikman Map, USGS Digital Data Series DDS - 11 (1994).

#### DOMINANT SOIL COMPOSITION IN GENERAL AREA OF TARGET PROPERTY

The U.S. Department of Agriculture's (USDA) Soil Conservation Service (SCS) leads the National Cooperative Soil Survey (NCSS) and is responsible for collecting, storing, maintaining and distributing soil survey information for privately owned lands in the United States. A soil map in a soil survey is a representation of soil patterns in a landscape. Soil maps for STATSGO are compiled by generalizing more detailed (SSURGO) soil survey maps. The following information is based on Soil Conservation Service STATSGO data.

Soil Component Name:	HOUGHTON			
Soil Surface Texture:	muck			
Hydrologic Group:	Class A/D - Drained/undrained hydrology class of soils that can be drained and are classified.			
Soil Drainage Class:	Very poorly. Soils are wet to the surface most of the time. Depth to water table is less than 1 foot, or is ponded.			
Hydric Status: Soil meets the requirements for a hydric soil.				
Corrosion Potential - Uncoated Steel: HIGH				

Depth to Bedrock Min:	> 60 inches
-----------------------	-------------

Depth to Bedrock Max:	> 60 inches
-----------------------	-------------

	Soil Layer Information						
Boundary Classification							
Layer	Upper	Lower	Soil Texture Class	AASHTO Group		Permeability Rate (in/hr)	Soil Reaction (pH)
1	0 inches	9 inches	muck	A-8	Highly organic soils, Peat.	Max: 6.00 Min: 0.20	Max: 7.80 Min: 4.50
2	9 inches	66 inches	muck	A-8	Highly organic soils, Peat.	Max: 6.00 Min: 0.20	Max: 7.80 Min: 4.50

#### OTHER SOIL TYPES IN AREA

Based on Soil Conservation Service STATSGO data, the following additional subordinant soil types may appear within the general area of target property.

Soil Surface Textures:	loamy sand sandy loam loam gravelly - sandy loam
Surficial Soil Types:	loamy sand sandy loam loam gravelly - sandy loam
Shallow Soil Types:	sand sandy loam silty clay loam cobbly - sandy loam clay loam gravelly - sandy clay loam
Deeper Soil Types:	fine sand gravelly - sand sand and gravel stratified loam

#### LOCAL / REGIONAL WATER AGENCY RECORDS

EDR Local/Regional Water Agency records provide water well information to assist the environmental professional in assessing sources that may impact ground water flow direction, and in forming an opinion about the impact of contaminant migration on nearby drinking water wells.

#### WELL SEARCH DISTANCE INFORMATION

DATABASE	SEARCH DISTANCE (miles)
Federal USGS	1.000
Federal FRDS PWS	Nearest PWS within 1 mile
State Database	1.000

#### FEDERAL USGS WELL INFORMATION

		LOCATION
MAP ID	WELL ID	FROM TP
12	USGS40000481748	1/2 - 1 Mile NE

#### FEDERAL FRDS PUBLIC WATER SUPPLY SYSTEM INFORMATION

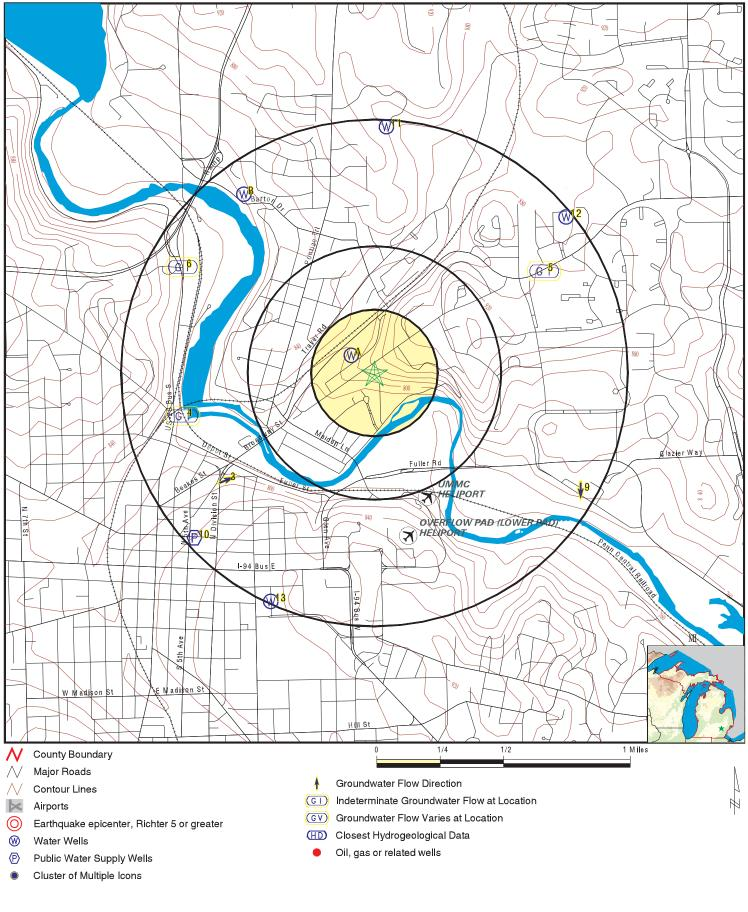
MAP ID	WELL ID	LOCATION FROM TP
10	MI0003940	1/2 - 1 Mile SW

Note: PWS System location is not always the same as well location.

#### STATE DATABASE WELL INFORMATION

MAP ID	WELL ID	LOCATION FROM TP
A1	MI5000000381489	0 - 1/8 Mile NW
A2	MI500000367939	0 - 1/8 Mile NW
B7	MI500000367860	1/2 - 1 Mile NW
B8	MI500000367861	1/2 - 1 Mile NW
11	MI500000377082	1/2 - 1 Mile North
13	MI500000379898	1/2 - 1 Mile SSW

### **PHYSICAL SETTING SOURCE MAP - 7055670.2s**



SITE NAME:	Broadway Terrace	CLIENT:	Environmental Consulting Solutions, LLC
ADDRESS:	1504-1506 Broadway	CONTACT:	
	Ann Arbor MI 48105	INQUIRY #:	7055670.2s
LAT/LONG:	42.292515 / 83.731641	DATE:	July 18, 2022 1:01 pm
		Consul	

Map ID Direction Distance Elevation		
A1 NW 0 - 1/8 Mile Lower		
Well ID:	81000020983	Permit #:
Owner:	Arbor Spring Water Company	
Well Depth (ft):	63 Not Departed	Well Type:
Other Type Info: Other Status Info:	Not Reported	Well Status:
Well #:	Not Reported 002	Water Supply Serial #: Driller ID:
Drill Method:	ROTARY	Other Method Info:
Construction Date:	20141205	Casing Type:
Other Casing Info:	Not Reported	Casing Diameter (in):
Casing Depth (ft):	48	Screen Start Depth (ft):
Screen End Depth (ft):	63	Static Water Level (ft):
Flowing:	N	Test Drawdown Depth:
Test Hours:	2	Test Water Flow Rate:
Test Method:	AIR	Well Grouted:
Pump Capacity (gpm):	60	Elevation (ft):
Specific Capacity:	0	Rock Top (ft):
A2 NW 0 - 1/8 Mile Lower		

#### **MI WELLS** MI500000367939 81000004964 Well ID: Permit #: Not Reported ARBOR SPRINGS WATER CO. Well Depth (ft): Owner: 120 Well Type: Other Other Type Info: Public Well Type Unknown Well Status: Not Reported Other Status Info: Not Reported Water Supply Serial #: Not Reported 0 Well #: Driller ID: 81-1586 Drill Method: Cable Tool Other Method Info: Not Reported Construction Date: 00000000 Casing Type: Unknown Other Casing Info: Not Reported Casing Diameter (in): 6 Casing Depth (ft): 120 Screen Start Depth (ft): 0 Screen End Depth (ft): 0 Static Water Level (ft): 999.99 Flowing: Ν Test Drawdown Depth: 0 Test Hours: 0 Test Water Flow Rate: 0 Test Method: UNK Well Grouted: Υ Pump Capacity (gpm): 0 Elevation (ft): 790 Specific Capacity: 0

3 SW 1/2 - 1 Mile Lower	Site ID: Groundwater Flow: Shallowest Water Table Depth: Deepest Water Table Depth: Average Water Table Depth: Date:	•	AQU
----------------------------------	---	---	-----

0

Rock Top (ft):

AQUIFLOW 39428

Database

**MI WELLS** 

2014 00486

Type II Public Active

2030481 81-2014 Not Reported

PVC Plastic

5.68

48

17

63

60

Y

0

0

EDR ID Number

MI500000381489

TC7055670.2s Page A-9

Distance Elevation					Database	EDR ID Numbe
4 WSW 1/2 - 1 Mile Lower	Site ID: Groundwater F Shallowest Wa Deepest Water Average Water Date:	ter Table Depth: Table Depth:	Not Reported Not Reported Not Reported Not Reported 3.5 12/17/1991		AQUIFLOW	45843
5 ENE 1/2 - 1 Mile Higher	Site ID: Groundwater F Shallowest Wa Deepest Water Average Water Date:	ter Table Depth: Table Depth:	810287 Not Reported Not Reported Not Reported 1 04/14/1997		AQUIFLOW	45903
6 WNW 1/2 - 1 Mile Lower	Site ID: Groundwater F Shallowest Wa Deepest Water Average Water Date:	ter Table Depth: Table Depth:	810269 Not Reported 2.65 9.78 Not Reported 06/26/1995		AQUIFLOW	45834
B7 NW 1/2 - 1 Mile Lower					MI WELLS	MI500000367860
Well ID: Owner: Well Type: Well Status: Water Supp Driller ID: Other Metho Casing Type Casing Dian Screen Star Static Water Test Drawdo Test Water I Well Groute Elevation (ft Rock Top (ft	ly Serial #: od Info: e: neter (in): t Depth (ft): r Level (ft): own Depth: Flow Rate: d: ):	810000048 UNGER, H Household Not Report 0 81-0524 Not Report PVC Plastic 5 54 23 24 12 Y 797 0	ELMUT ed ed	Permit #: Well Depth (ft): Other Type Info: Other Status Info: Well #: Drill Method: Construction Date: Other Casing Info: Casing Depth (ft): Screen End Depth (ft): Flowing: Test Hours: Test Method: Pump Capacity (gpm): Specific Capacity:	60 Not F Not F ROT. 1986	0731 Reported
B8 NW 1/2 - 1 Mile Lower					MI WELLS	MI500000367861
Well ID: Owner: Well Type: Well Status:		810000048 UNGER, H Household Not Report	ELMUT	Permit #: Well Depth (ft): Other Type Info: Other Status Info:	115 Not F	Reported Reported Reported

Well Status: Water Supply Serial #: Driller ID:

Not Reported 0 81-0524

Other Status Info: Well #: Drill Method:

Not Reported Not Reported ROTARY

Other Method Info: Casing Type: Casing Diameter (in): Screen Start Depth (ft Static Water Level (ft Test Drawdown Depth Test Water Flow Rate Well Grouted: Elevation (ft): Rock Top (ft):	): 999.99 n: 0		Construction Date: Other Casing Info: Casing Depth (ft): Screen End Depth (ft): Flowing: Test Hours: Test Method: Pump Capacity (gpm): Specific Capacity:	19860 Not R 0 0 N 0 UNK 0 0	0731 eported
1/2 - 1 Mile Lower Shallow Deepes	water Flow: /est Water Table Depth: st Water Table Depth: e Water Table Depth:	Not Reported S 8.59 13.86 Not Reported 12/29/1992		AQUIFLOW	45911
10 SW 1/2 - 1 Mile				FRDS PWS	MI0003940
Higher Epa region: Pwsid: Cityserved: Zipserved: Status: Pwssvcconn: Pwstype: Contact: Contactphone: Contactphone: Contactaddress2: Contactstate: Pwsactivitycode:	05 MI0003940 Not Reporte Not Reporte S36 CWS CLARK, SP. Not Reporte Not Reporte MI A	ed AULDING ed	State: Pwsname: Stateserved: Fipscounty: Retpopsrvd: Psource longname: Owner: Contactorgname: Contactoddress1: Contactcity: Contactzip:	MI 26161 1608 Grour Local CLAR 827 N	ndwater _Govt :K, SPAULDING lorth Zeeb Road ARBOR
Pwsid: Facname: Facactivitycode: Trtprocess: Pwsid: Facname:	A filtration, pre MI0003940	OVAL PLANT essure sand OVAL PLANT	Facid: Factype: Trtobjective: Factypecode: Facid: Factype:	iron re TP 8249	ment_plant emoval ment_plant
Facactivitycode: Trtprocess: Pwsid: Facname: Facactivitycode:	А	OVAL PLANT	Trtobjective: Factypecode: Facid: Factype: Trtobjective:	mang	ection ment_plant anese removal
Trtprocess: PWS ID: Address: Care of: City: Zip: Source code:		"HURON RIVER DRIVE NE SANITARY AUTHORI" R	Factypecode: PWS name: TY State: Owner: Population:	МІ	I ALPINE SANITARY AUTHORITY
PWS ID:	MI0003940	-	PWS type:		eported

PWS name: PWS city: PWS zip: Source: Process:	Not Reported Not Reported Not Reported Ground water INHIBITOR, POLYPHOSPHATE	PWS address: PWS state: County: Treatment Objective: Population:	Not Reported Not Reported WASHTENAW CORROSION CONTROL 1233
County: Treatment Objective: Population:	WASHTENAW DISINFECTION 1233	Source: Process:	Ground water HYPOCHLORINATION, POST
PWS ID: Date system activated: Retail population: System address:	MI0003940 Not Reported 00001071 LOCH ALPINE SANITARY AUTHOR		Active Not Reported LOCH ALPINE SANITARY AUTHORITY
System address: System city: System zip:	4530 WEST HURON RIVER DRIVE ANN ARBOR 48103	System state:	MI
Population served:	1,001 - 2,500 Persons	Treatment:	Treated
Latitude:	421659	Longitude:	0834444

11 North 1/2 - 1 Mile Higher

•			
Well ID:	81000015324	Permit #:	04-00566
Owner:	MEADOW MANAGEMENT, INC	Well Depth (ft):	93
Well Type:	Irrigation	Other Type Info:	Not Report
Well Status:	Active	Other Status Info:	Not Report
Water Supply Serial #:	0	Well #:	Not Report
Driller ID:	81-1872	Drill Method:	ROTARY
Other Method Info:	Not Reported	Construction Date:	20040824
Casing Type:	PVC Plastic	Other Casing Info:	Not Report
Casing Diameter (in):	5	Casing Depth (ft):	83
Screen Start Depth (ft):	83	Screen End Depth (ft):	93
Static Water Level (ft):	54	Flowing:	Ν
Test Drawdown Depth:	65	Test Hours:	2
Test Water Flow Rate:	10	Test Method:	AIR
Well Grouted:	Y	Pump Capacity (gpm):	0
Elevation (ft):	0	Specific Capacity:	0
Rock Top (ft):	0		

eported eported eported ١RY 0824 eported

MI500000377082

**MI WELLS** 

### 12 NE 1/2 - 1 Mile

# Higher

Organization ID: Monitor Location: Description: Drainage Area: Contrib Drainage Area: Aquifer: Formation Type: Construction Date: Well Depth Units: Well Hole Depth Units:

USGS-MI Organization Name: 02S06E22BBAA01 Type: HUC: Not Reported Not Reported Drainage Area Units: Not Reported Contrib Drainage Area Sand and gravel aquifers (glaciated regions) **Pleistocene Series** Aquifer Type: Not Reported Well Depth: Well Hole Depth: ft Not Reported

#### FED USGS USGS40000481748

	USGS Michigan Water Science Center Well
	04090005
	Not Reported
Unts:	Not Reported
	Not Reported 224

Not Reported

Map ID Direction Distance						
Elevation					Database	EDR ID Number
13 SSW 1/2 - 1 Mile Higher					MI WELLS	MI5000000379898
Well ID: Owner: Well Status: Water Supp Driller ID: Other Metho Casing Type Casing Dian Screen Star Static Water Test Drawdo Test Water Well Groute Elevation (ft Rock Top (ft	ly Serial #: od Info: e: neter (in): t Depth (ft): r Level (ft): own Depth: Flow Rate: d: ):	310000190 THE BELL Irrigation Active 0 31-2014 Not Report PVC Plastic 3 162 56 172 200 Y	TOWER HOTEL	Permit #: Well Depth (ft): Other Type Info: Other Status Info: Well #: Drill Method: Construction Date: Other Casing Info: Casing Depth (ft): Screen End Depth (ft): Flowing: Test Hours: Test Method: Pump Capacity (gpm): Specific Capacity:	172 Not R Not R Not R ROT/ 2010	
1G WNW 1/2 - 1 Mile Lower	Site ID: Groundwater Flow: Shallowest Water Ta Deepest Water Table Average Water Table Date:	e Depth:	810269 Not Reported 2.65 9.78 Not Reported 06/26/1995		AQUIFLOW	45834
2G ENE 1/2 - 1 Mile Lower	Site ID: Groundwater Flow: Shallowest Water Ta Deepest Water Table Average Water Table Date:	e Depth:	810287 Not Reported Not Reported Not Reported 1 04/14/1997		AQUIFLOW	45903
3G WSW 1/2 - 1 Mile Lower	Site ID: Groundwater Flow: Shallowest Water Ta Deepest Water Table Average Water Table Date:	e Depth:	Not Reported Not Reported Not Reported Not Reported 3.5 12/17/1991		AQUIFLOW	45843
4G SW 1/2 - 1 Mile Lower	Site ID: Groundwater Flow: Shallowest Water Ta Deepest Water Table Average Water Table Date:	e Depth:	810292 ENE Not Reported Not Reported 7 01/10/1992		AQUIFLOW	39428

Map ID Direction Distance Elevation			Database	EDR ID Number
5G ESE 1/2 - 1 Mile Lower	Site ID: Groundwater Flow: Shallowest Water Table Depth: Deepest Water Table Depth: Average Water Table Depth: Date:	Not Reported S 8.59 13.86 Not Reported 12/29/1992	AQUIFLOW	45911

#### AREA RADON INFORMATION

State Database: MI Radon

Radon Test Results

Zipcode	Test Date	LT Sign	Result
40405	2/5/2007		
48105	3/5/2007 4/10/2006	<	1.0 0.3
48105			0.3
48105	1/2/1998	<	0.3
48105 48105	10/11/2005 2/6/2006	< <	0.3
48105	2/13/2006	<	0.3
48105	8/28/1995	<	0.3
48105	3/16/1998	<	0.3
48105	2/13/2006	<	0.3
48105	1/5/2006	<	0.3
48105	2/13/2006	<	0.3
48105	2/21/2008		0.5
48105	11/29/2002	<	0.3
48105	3/4/2003	<	0.3
48105	11/11/2004	<	0.3
48105	3/6/1995		0.5
48105	2/10/2007	<	0.3
48105	2/28/2009		0.5
48105	2/28/2003	<	0.3
48105	2/9/2002	<	0.3
48105	3/6/1995		0.4
48105	9/21/1998	<	0.3
48105	9/21/1998	<	0.3
48105	4/8/2002	<	0.3
48105	5/25/1996	<	0.3
48105	5/25/1996	<	0.3
48105	5/25/1996	<	0.3
48105	5/25/1996	<	0.3
48105	5/25/1996	<	0.3
48105	5/25/1996	<	0.3
48105	5/25/1996	<	0.3
48105	3/20/2006	<	0.3
48105	4/2/2008	<	0.3
48105	4/19/1997	<	0.3
48105	3/24/1999		0.8
48105	3/26/1998		0.8
48105	5/25/1996		0.8
48105	3/29/1997		0.8
48105	11/9/2001		0.5
48105	2/15/2003		0.7
48105	3/21/1997		0.8
48105	6/18/2004		0.7
48105	4/5/1997		0.9
48105	11/7/2003		0.8
48105	6/30/2003		0.8
48105	2/7/2004		0.8
48105			

48105 $8/30/2002$ $0.$ $48105$ $7/30/2004$ $0.$ $48105$ $2/27/2006$ $0.$ $48105$ $2/27/2006$ $0.$ $48105$ $2/13/2006$ $0.$ $48105$ $1/5/2006$ $0.$ $48105$ $4/4/2006$ $0.$ $48105$ $4/15/2006$ $0.$ $48105$ $2/13/2006$ $0.$ $48105$ $2/13/2006$ $0.$ $48105$ $3/5/2007$ $0.$ $48105$ $3/5/2007$ $0.$ $48105$ $3/5/2007$ $0.$ $48105$ $3/3/2009$ $0.$ $48105$ $3/3/2009$ $0.$ $48105$ $3/3/2007$ $0.$ $48105$ $3/13/2007$ $0.$ $48105$ $2/17/2099$ $0.$ $48105$ $9/21/1998$ $0.$ $48105$ $9/21/1998$ $0.$ $48105$ $1/31/2009$ $0.$ $48105$ $1/21/6/1997$ $0.$ $48105$ $1/21/998$ $0.$	
48105 $7/30/2004$ $0.$ $48105$ $2/27/2006$ $0.$ $48105$ $2/27/2006$ $0.$ $48105$ $2/13/2006$ $0.$ $48105$ $1/5/2006$ $0.$ $48105$ $4/4/2006$ $0.$ $48105$ $4/15/2006$ $0.$ $48105$ $4/15/2006$ $0.$ $48105$ $2/13/2006$ $0.$ $48105$ $2/13/2006$ $0.$ $48105$ $2/13/2006$ $0.$ $48105$ $3/5/2007$ $0.$ $48105$ $3/6/1995$ $0.$ $48105$ $3/6/1995$ $0.$ $48105$ $3/3/2009$ $0.$ $48105$ $3/13/2007$ $0.$ $48105$ $3/13/2007$ $0.$ $48105$ $2/17/2009$ $0.$ $48105$ $2/17/2009$ $0.$ $48105$ $9/21/1998$ $0.$ $48105$ $9/21/1998$ $0.$ $48105$ $1/31/2009$ $0.$ $48105$ $1/216/1997$ $0.$ $48105$ $9/21/1998$ $0.$ $48105$ $4/18/1997$ $0.$ $48105$ $5/28/1996$ $0.$ $48105$ $5/28/1996$ $0.$ $48105$ $5/28/1996$ $0.$ $48105$ $1/148/997$ $0.$ $48105$ $5/28/1996$ $0.$ $48105$ $5/28/1996$ $0.$ $48105$ $5/29/1996$ $0.$ $48105$ $5/29/1996$ $0.$ $48105$ $2/13/2006$ $1.$ $48105$ $2/13/2006$ $1.$ $481$	0.9
48105 $2/27/2006$ $0.$ $48105$ $2/13/2006$ $0.$ $48105$ $1/5/2006$ $0.$ $48105$ $4/4/2006$ $0.$ $48105$ $4/4/2006$ $0.$ $48105$ $4/15/2006$ $0.$ $48105$ $2/13/2006$ $0.$ $48105$ $2/13/2006$ $0.$ $48105$ $2/13/2006$ $0.$ $48105$ $2/13/2006$ $0.$ $48105$ $2/13/2006$ $0.$ $48105$ $3/6/1995$ $0.$ $48105$ $3/3/2009$ $0.$ $48105$ $3/3/2009$ $0.$ $48105$ $3/3/2009$ $0.$ $48105$ $2/17/2009$ $0.$ $48105$ $3/13/2007$ $0.$ $48105$ $3/13/2007$ $0.$ $48105$ $3/13/2007$ $0.$ $48105$ $3/13/2007$ $0.$ $48105$ $3/13/2007$ $0.$ $48105$ $3/13/2007$ $0.$ $48105$ $3/13/2007$ $0.$ $48105$ $3/13/2007$ $0.$ $48105$ $3/13/2007$ $0.$ $48105$ $3/13/2007$ $0.$ $48105$ $3/21/1998$ $0.$ $48105$ $3/21/1998$ $0.$ $48105$ $3/21/1998$ $0.$ $48105$ $3/21/1998$ $0.$ $48105$ $3/21/1998$ $0.$ $48105$ $3/21/1998$ $0.$ $48105$ $3/2006$ $1.$ $48105$ $3/32007$ $1.$ $48105$ $3/29/2007$ $1.$ $48105$ <td>0.9</td>	0.9
48105 $2/27/2006$ $0.$ $48105$ $2/13/2006$ $0.$ $48105$ $1/5/2006$ $0.$ $48105$ $4/15/2006$ $0.$ $48105$ $4/15/2006$ $0.$ $48105$ $2/13/2006$ $0.$ $48105$ $2/13/2006$ $0.$ $48105$ $2/13/2006$ $0.$ $48105$ $3/5/2007$ $0.$ $48105$ $3/5/2007$ $0.$ $48105$ $3/6/1995$ $0.$ $48105$ $3/6/1995$ $0.$ $48105$ $3/6/1995$ $0.$ $48105$ $3/3/2009$ $0.$ $48105$ $3/13/2007$ $0.$ $48105$ $3/13/2007$ $0.$ $48105$ $3/2/17/2009$ $0.$ $48105$ $7/24/1999$ $0.$ $48105$ $7/24/1997$ $0.$ $48105$ $9/21/1998$ $0.$ $48105$ $1/31/2009$ $0.$ $48105$ $1/2/16/1997$ $0.$ $48105$ $4/18/1997$ $0.$ $48105$ $5/28/1996$ $0.$ $48105$ $9/21/1998$ $0.$ $48105$ $5/14/1997$ $0.$ $48105$ $5/29/1996$ $0.$ $48105$ $5/14/1997$ $0.$ $48105$ $5/29/1996$ $0.$ $48105$ $5/29/1996$ $0.$ $48105$ $4/18/1997$ $0.$ $48105$ $2/13/2006$ $1.$ $48105$ $2/13/2006$ $1.$ $48105$ $2/13/2006$ $1.$ $48105$ $2/13/2006$ $1.$ $4$	0.6
48105 $2/13/2006$ $0.$ $48105$ $1/5/2006$ $0.$ $48105$ $4/4/2006$ $0.$ $48105$ $4/15/2006$ $0.$ $48105$ $2/13/2006$ $0.$ $48105$ $2/13/2006$ $0.$ $48105$ $2/13/2006$ $0.$ $48105$ $2/13/2006$ $0.$ $48105$ $2/13/2006$ $0.$ $48105$ $3/6/1995$ $0.$ $48105$ $3/6/1995$ $0.$ $48105$ $3/3/2009$ $0.$ $48105$ $3/13/2007$ $0.$ $48105$ $3/13/2007$ $0.$ $48105$ $2/17/2009$ $0.$ $48105$ $7/24/1999$ $0.$ $48105$ $7/24/1999$ $0.$ $48105$ $9/21/1998$ $0.$ $48105$ $9/21/1998$ $0.$ $48105$ $1/31/2009$ $0.$ $48105$ $1/21/6/1997$ $0.$ $48105$ $9/21/1998$ $0.$ $48105$ $9/21/1998$ $0.$ $48105$ $9/21/1998$ $0.$ $48105$ $9/21/1998$ $0.$ $48105$ $9/21/1998$ $0.$ $48105$ $9/21/1998$ $0.$ $48105$ $9/21/1998$ $0.$ $48105$ $2/13/2006$ $1.$ $48105$ $2/13/2006$ $1.$ $48105$ $2/13/2006$ $1.$ $48105$ $2/13/2006$ $1.$ $48105$ $2/13/2006$ $1.$ $48105$ $2/13/2006$ $1.$ $48105$ $2/13/2006$ $1.$ $4$	0.7
48105 $1/5/2006$ $0.$ $48105$ $4/4/2006$ $0.$ $48105$ $4/15/2006$ $0.$ $48105$ $2/13/2006$ $0.$ $48105$ $3/5/2007$ $0.$ $48105$ $3/5/2007$ $0.$ $48105$ $3/5/2007$ $0.$ $48105$ $3/6/1995$ $0.$ $48105$ $3/6/1995$ $0.$ $48105$ $3/6/1995$ $0.$ $48105$ $3/2007$ $0.$ $48105$ $3/13/2007$ $0.$ $48105$ $3/13/2007$ $0.$ $48105$ $2/17/2009$ $0.$ $48105$ $7/12/1997$ $0.$ $48105$ $9/21/1998$ $0.$ $48105$ $9/21/1998$ $0.$ $48105$ $1/31/2009$ $0.$ $48105$ $9/21/1998$ $0.$ $48105$ $9/21/1998$ $0.$ $48105$ $9/21/1998$ $0.$ $48105$ $9/21/1998$ $0.$ $48105$ $9/21/1998$ $0.$ $48105$ $9/21/1998$ $0.$ $48105$ $9/21/1998$ $0.$ $48105$ $2/18/1997$ $0.$ $48105$ $2/18/1997$ $0.$ $48105$ $2/18/1999$ $1.$ $48105$ $2/13/2006$ $1.$ $48105$ $2/13/2006$ $1.$ $48105$ $2/13/2006$ $1.$ $48105$ $2/13/2006$ $1.$ $48105$ $2/13/2006$ $1.$ $48105$ $2/13/2006$ $1.$ $48105$ $2/13/2006$ $1.$ $48105$ <td>0.7</td>	0.7
48105 $4/4/2006$ $0.$ $48105$ $4/15/2006$ $0.$ $48105$ $2/13/2006$ $0.$ $48105$ $3/5/2007$ $0.$ $48105$ $2/13/2006$ $0.$ $48105$ $2/13/2006$ $0.$ $48105$ $2/13/2006$ $0.$ $48105$ $3/6/1995$ $0.$ $48105$ $3/6/1995$ $0.$ $48105$ $3/3/2009$ $0.$ $48105$ $3/3/2009$ $0.$ $48105$ $3/3/2007$ $0.$ $48105$ $3/13/2007$ $0.$ $48105$ $2/17/2009$ $0.$ $48105$ $7/24/1999$ $0.$ $48105$ $9/21/1998$ $0.$ $48105$ $9/21/1998$ $0.$ $48105$ $9/21/1998$ $0.$ $48105$ $1/31/2009$ $0.$ $48105$ $1/21/6/1997$ $0.$ $48105$ $9/21/1998$ $0.$ $48105$ $9/21/1998$ $0.$ $48105$ $5/29/1996$ $0.$ $48105$ $5/29/1996$ $0.$ $48105$ $5/14/1977$ $0.$ $48105$ $5/14/1997$ $0.$ $48105$ $5/14/1997$ $0.$ $48105$ $2/18/1999$ $1.$ $48105$ $2/18/1999$ $1.$ $48105$ $2/18/2006$ $1.$ $48105$ $1/12/2007$ $1.$ $48105$ $1/12/2007$ $1.$ $48105$ $2/13/2006$ $1.$ $48105$ $2/13/2006$ $1.$ $48105$ $2/13/2006$ $1.$ $481$	0.6
48105 $4/15/2006$ $0.$ $48105$ $7/10/2004$ $0.$ $48105$ $2/13/2006$ $0.$ $48105$ $2/13/2006$ $0.$ $48105$ $2/13/2006$ $0.$ $48105$ $2/13/2006$ $0.$ $48105$ $3/6/1995$ $0.$ $48105$ $3/6/1995$ $0.$ $48105$ $3/2/1999$ $0.$ $48105$ $3/3/2009$ $0.$ $48105$ $3/3/2007$ $0.$ $48105$ $2/17/2009$ $0.$ $48105$ $2/17/2009$ $0.$ $48105$ $7/24/1999$ $0.$ $48105$ $9/21/1998$ $0.$ $48105$ $9/21/1998$ $0.$ $48105$ $5/28/1996$ $0.$ $48105$ $1/31/2009$ $0.$ $48105$ $5/28/1996$ $0.$ $48105$ $5/28/1996$ $0.$ $48105$ $5/29/1996$ $0.$ $48105$ $5/29/1996$ $0.$ $48105$ $5/14/1997$ $0.$ $48105$ $5/14/1997$ $0.$ $48105$ $5/14/1997$ $0.$ $48105$ $5/14/1997$ $0.$ $48105$ $5/14/1997$ $0.$ $48105$ $2/18/1998$ $1.$ $48105$ $2/13/2006$ $1.$ $48105$ $1/16/2005$ $1.$ $48105$ $1/14/2007$ $1.$ $48105$ $1/14/2007$ $1.$ $48105$ $2/13/2006$ $1.$ $48105$ $2/13/2006$ $1.$	
48105 $7/10/2004$ $0.$ $48105$ $2/13/2006$ $0.$ $48105$ $3/5/2007$ $0.$ $48105$ $2/13/2006$ $0.$ $48105$ $7/13/2000$ $0.$ $48105$ $3/6/1995$ $0.$ $48105$ $3/6/1995$ $0.$ $48105$ $3/2/2009$ $0.$ $48105$ $3/3/2009$ $0.$ $48105$ $3/13/2007$ $0.$ $48105$ $2/17/2009$ $0.$ $48105$ $2/17/2009$ $0.$ $48105$ $7/24/1999$ $0.$ $48105$ $9/21/1998$ $0.$ $48105$ $9/21/1998$ $0.$ $48105$ $9/21/1998$ $0.$ $48105$ $5/28/1996$ $0.$ $48105$ $5/28/1996$ $0.$ $48105$ $5/28/1996$ $0.$ $48105$ $5/29/1996$ $0.$ $48105$ $5/29/1996$ $0.$ $48105$ $5/29/1996$ $0.$ $48105$ $5/29/1996$ $0.$ $48105$ $5/29/1996$ $0.$ $48105$ $5/29/1996$ $0.$ $48105$ $5/14/1997$ $0.$ $48105$ $5/5/1995$ $1.$ $48105$ $2/13/2006$ $1.$ $48105$ $2/13/2006$ $1.$ $48105$ $1/16/2005$ $1.$ $48105$ $2/13/2006$ $1.$ $48105$ $2/13/2006$ $1.$	0.8
48105 $2/13/2006$ $0.$ $48105$ $3/5/2007$ $0.$ $48105$ $2/13/2006$ $0.$ $48105$ $7/13/2000$ $0.$ $48105$ $3/6/1995$ $0.$ $48105$ $3/6/1995$ $0.$ $48105$ $3/2/1999$ $0.$ $48105$ $3/3/2009$ $0.$ $48105$ $3/13/2007$ $0.$ $48105$ $2/17/2009$ $0.$ $48105$ $2/17/20199$ $0.$ $48105$ $5/25/1996$ $0.$ $48105$ $9/21/1998$ $0.$ $48105$ $9/21/1998$ $0.$ $48105$ $9/21/1998$ $0.$ $48105$ $5/28/1996$ $0.$ $48105$ $1/31/2009$ $0.$ $48105$ $5/28/1996$ $0.$ $48105$ $5/28/1996$ $0.$ $48105$ $5/29/1996$ $0.$ $48105$ $5/29/1996$ $0.$ $48105$ $5/29/1996$ $0.$ $48105$ $5/29/1996$ $0.$ $48105$ $5/29/1996$ $0.$ $48105$ $5/29/1996$ $0.$ $48105$ $5/14/1997$ $0.$ $48105$ $5/14/1997$ $0.$ $48105$ $2/18/1999$ $1.$ $48105$ $2/18/1998$ $1.$ $48105$ $2/18/1998$ $1.$ $48105$ $1/12/2007$ $1.$ $48105$ $1/12/2007$ $1.$ $48105$ $1/12/2007$ $1.$ $48105$ $2/13/2006$ $1.$	0.8
48105 $3/5/2007$ $0.$ $48105$ $2/13/2006$ $0.$ $48105$ $7/13/2000$ $0.$ $48105$ $3/6/1995$ $0.$ $48105$ $3/3/2009$ $0.$ $48105$ $3/3/2009$ $0.$ $48105$ $3/3/2009$ $0.$ $48105$ $3/13/2007$ $0.$ $48105$ $2/17/2009$ $0.$ $48105$ $2/17/2019$ $0.$ $48105$ $7/24/1999$ $0.$ $48105$ $5/25/1996$ $0.$ $48105$ $9/21/1998$ $0.$ $48105$ $9/21/1998$ $0.$ $48105$ $5/28/1996$ $0.$ $48105$ $1/21/6/1997$ $0.$ $48105$ $4/18/1997$ $0.$ $48105$ $5/29/1996$ $0.$ $48105$ $5/29/1996$ $0.$ $48105$ $5/29/1996$ $0.$ $48105$ $5/29/1996$ $0.$ $48105$ $5/29/1996$ $0.$ $48105$ $5/29/1996$ $0.$ $48105$ $5/29/1996$ $0.$ $48105$ $5/29/1996$ $0.$ $48105$ $2/13/1996$ $1.$ $48105$ $2/13/1995$ $1.$ $48105$ $2/13/2006$ $1.$ $48105$ $2/13/2006$ $1.$ $48105$ $2/13/2006$ $1.$ $48105$ $2/13/2006$ $1.$ $48105$ $2/13/2006$ $1.$ $48105$ $2/13/2006$ $1.$	0.8
48105 $2/13/2006$ $0.$ $48105$ $7/13/2000$ $0.$ $48105$ $3/6/1995$ $0.$ $48105$ $8/2/1999$ $0.$ $48105$ $3/3/2009$ $0.$ $48105$ $3/13/2007$ $0.$ $48105$ $2/17/2009$ $0.$ $48105$ $2/17/2009$ $0.$ $48105$ $7/24/1999$ $0.$ $48105$ $5/25/1996$ $0.$ $48105$ $9/21/1998$ $0.$ $48105$ $9/21/1997$ $0.$ $48105$ $9/21/1996$ $0.$ $48105$ $5/28/1996$ $0.$ $48105$ $1/31/2009$ $0.$ $48105$ $1/2/16/1997$ $0.$ $48105$ $9/21/1998$ $0.$ $48105$ $5/29/1996$ $0.$ $48105$ $5/29/1996$ $0.$ $48105$ $5/29/1996$ $0.$ $48105$ $5/14/1997$ $0.$ $48105$ $5/14/1997$ $0.$ $48105$ $2/18/1999$ $1.$ $48105$ $2/18/1999$ $1.$ $48105$ $2/18/1999$ $1.$ $48105$ $1/8/1996$ $1.$ $48105$ $1/12/2007$ $1.$ $48105$ $2/13/2006$ $1.$ $48105$ $2/13/2006$ $1.$ $48105$ $2/13/2006$ $1.$ $48105$ $2/13/2006$ $1.$ $48105$ $2/13/2006$ $1.$	0.8
48105 $7/13/2000$ $0.$ $48105$ $3/6/1995$ $0.$ $48105$ $8/2/1999$ $0.$ $48105$ $3/3/2009$ $0.$ $48105$ $3/13/2007$ $0.$ $48105$ $2/17/2009$ $0.$ $48105$ $2/17/2009$ $0.$ $48105$ $7/24/1999$ $0.$ $48105$ $5/25/1996$ $0.$ $48105$ $9/21/1998$ $0.$ $48105$ $9/21/1998$ $0.$ $48105$ $9/21/1998$ $0.$ $48105$ $5/28/1996$ $0.$ $48105$ $1/31/2009$ $0.$ $48105$ $1/216/1997$ $0.$ $48105$ $4/18/1997$ $0.$ $48105$ $5/29/1996$ $0.$ $48105$ $5/29/1996$ $0.$ $48105$ $5/14/1997$ $0.$ $48105$ $5/5/1995$ $1.$ $48105$ $2/18/1999$ $1.$ $48105$ $2/18/1999$ $1.$ $48105$ $2/13/2006$ $1.$ $48105$ $2/9/2007$ $1.$ $48105$ $1/16/2005$ $1.$ $48105$ $2/13/2006$ $1.$	0.9
48105 $3/6/1995$ $0.$ $48105$ $8/2/1999$ $0.$ $48105$ $3/3/2009$ $0.$ $48105$ $3/13/2007$ $0.$ $48105$ $2/17/2009$ $0.$ $48105$ $2/17/2009$ $0.$ $48105$ $7/24/1999$ $0.$ $48105$ $5/25/1996$ $0.$ $48105$ $9/21/1998$ $0.$ $48105$ $9/21/1998$ $0.$ $48105$ $9/21/1998$ $0.$ $48105$ $5/28/1996$ $0.$ $48105$ $1/31/2009$ $0.$ $48105$ $1/216/1997$ $0.$ $48105$ $4/18/1997$ $0.$ $48105$ $5/29/1996$ $0.$ $48105$ $5/29/1996$ $0.$ $48105$ $5/29/1996$ $0.$ $48105$ $5/29/1995$ $1.$ $48105$ $2/18/1999$ $1.$ $48105$ $2/18/1999$ $1.$ $48105$ $1/8/1996$ $1.$ $48105$ $2/13/2006$ $1.$ $48105$ $2/9/2007$ $1.$ $48105$ $1/16/2005$ $1.$ $48105$ $2/13/2006$ $1.$	0.7
48105 $8/2/1999$ $0.$ $48105$ $3/3/2009$ $0.$ $48105$ $3/13/2007$ $0.$ $48105$ $2/17/2009$ $0.$ $48105$ $2/17/2009$ $0.$ $48105$ $7/24/1999$ $0.$ $48105$ $5/25/1996$ $0.$ $48105$ $9/21/1998$ $0.$ $48105$ $9/21/1998$ $0.$ $48105$ $9/21/1998$ $0.$ $48105$ $9/21/1998$ $0.$ $48105$ $1/31/2009$ $0.$ $48105$ $1/216/1997$ $0.$ $48105$ $1/2/16/1997$ $0.$ $48105$ $9/21/1998$ $0.$ $48105$ $5/29/1996$ $0.$ $48105$ $5/29/1996$ $0.$ $48105$ $5/29/1996$ $0.$ $48105$ $5/29/1996$ $0.$ $48105$ $5/29/1996$ $0.$ $48105$ $5/29/1996$ $0.$ $48105$ $5/21/1998$ $1.$ $48105$ $2/18/1999$ $1.$ $48105$ $2/18/1999$ $1.$ $48105$ $2/13/2006$ $1.$ $48105$ $2/9/2007$ $1.$ $48105$ $2/9/2007$ $1.$ $48105$ $2/13/2006$ $1.$ $48105$ $2/13/2006$ $1.$	0.7
48105 $3/3/2009$ $0.$ $48105$ $3/13/2007$ $0.$ $48105$ $2/17/2009$ $0.$ $48105$ $7/24/1999$ $0.$ $48105$ $5/25/1996$ $0.$ $48105$ $9/21/1998$ $0.$ $48105$ $9/21/1997$ $0.$ $48105$ $9/21/1997$ $0.$ $48105$ $9/21/1998$ $0.$ $48105$ $9/21/1998$ $0.$ $48105$ $5/28/1996$ $0.$ $48105$ $1/31/2009$ $0.$ $48105$ $1/216/1997$ $0.$ $48105$ $4/18/1997$ $0.$ $48105$ $5/29/1996$ $0.$ $48105$ $5/29/1996$ $0.$ $48105$ $5/29/1996$ $0.$ $48105$ $5/29/1996$ $0.$ $48105$ $5/14/1997$ $0.$ $48105$ $2/18/1999$ $1.$ $48105$ $2/18/1999$ $1.$ $48105$ $2/13/2006$ $1.$ $48105$ $2/9/2007$ $1.$ $48105$ $2/9/2007$ $1.$ $48105$ $2/13/2006$ $1.$ $48105$ $2/13/2006$ $1.$	0.7
48105 $2/17/2009$ $0.$ $48105$ $7/24/1999$ $0.$ $48105$ $5/25/1996$ $0.$ $48105$ $9/21/1998$ $0.$ $48105$ $9/21/1997$ $0.$ $48105$ $9/21/1997$ $0.$ $48105$ $9/21/1998$ $0.$ $48105$ $5/28/1996$ $0.$ $48105$ $1/31/2009$ $0.$ $48105$ $1/216/1997$ $0.$ $48105$ $4/18/1997$ $0.$ $48105$ $6/1/1996$ $0.$ $48105$ $5/29/1996$ $0.$ $48105$ $9/21/1998$ $0.$ $48105$ $5/14/1997$ $0.$ $48105$ $5/14/1997$ $0.$ $48105$ $2/18/1999$ $1.$ $48105$ $2/18/1999$ $1.$ $48105$ $2/13/2006$ $1.$ $48105$ $1/12/2007$ $1.$ $48105$ $1/12/2007$ $1.$ $48105$ $2/9/2007$ $1.$ $48105$ $2/13/2006$ $1.$ $48105$ $2/13/2006$ $1.$	0.7
48105 $7/24/1999$ $0.$ $48105$ $5/25/1996$ $0.$ $48105$ $9/21/1998$ $0.$ $48105$ $7/12/1997$ $0.$ $48105$ $9/21/1998$ $0.$ $48105$ $9/21/1998$ $0.$ $48105$ $5/28/1996$ $0.$ $48105$ $1/31/2009$ $0.$ $48105$ $12/16/1997$ $0.$ $48105$ $4/18/1997$ $0.$ $48105$ $6/1/1996$ $0.$ $48105$ $5/29/1996$ $0.$ $48105$ $9/21/1998$ $0.$ $48105$ $5/14/1997$ $0.$ $48105$ $5/14/1997$ $0.$ $48105$ $2/18/1999$ $1.$ $48105$ $2/18/1999$ $1.$ $48105$ $2/13/2006$ $1.$ $48105$ $1/12/2007$ $1.$ $48105$ $2/9/2007$ $1.$ $48105$ $2/13/2006$ $1.$ $48105$ $2/13/2006$ $1.$ $48105$ $2/13/2006$ $1.$	0.9
48105 $5/25/1996$ $0.$ $48105$ $9/21/1998$ $0.$ $48105$ $7/12/1997$ $0.$ $48105$ $9/21/1998$ $0.$ $48105$ $9/21/1998$ $0.$ $48105$ $5/28/1996$ $0.$ $48105$ $1/31/2009$ $0.$ $48105$ $1/216/1997$ $0.$ $48105$ $4/18/1997$ $0.$ $48105$ $6/1/1996$ $0.$ $48105$ $5/29/1996$ $0.$ $48105$ $9/21/1998$ $0.$ $48105$ $9/21/1998$ $0.$ $48105$ $5/14/1997$ $0.$ $48105$ $2/18/1999$ $1.$ $48105$ $2/18/1999$ $1.$ $48105$ $2/13/2006$ $1.$ $48105$ $2/9/2007$ $1.$ $48105$ $1/12/2005$ $1.$ $48105$ $2/13/2006$ $1.$ $48105$ $2/13/2006$ $1.$	0.6
48105 $9/21/1998$ $0.$ $48105$ $7/12/1997$ $0.$ $48105$ $9/21/1998$ $0.$ $48105$ $5/28/1996$ $0.$ $48105$ $1/31/2009$ $0.$ $48105$ $1/216/1997$ $0.$ $48105$ $4/18/1997$ $0.$ $48105$ $6/1/1996$ $0.$ $48105$ $5/29/1996$ $0.$ $48105$ $9/21/1998$ $0.$ $48105$ $9/21/1998$ $0.$ $48105$ $5/14/1997$ $0.$ $48105$ $5/14/1997$ $0.$ $48105$ $2/18/1998$ $1.$ $48105$ $2/18/1999$ $1.$ $48105$ $1/8/1996$ $1.$ $48105$ $2/13/2006$ $1.$ $48105$ $1/16/2005$ $1.$ $48105$ $2/13/2006$ $1.$	0.9
48105 $7/12/1997$ $0.$ $48105$ $9/21/1998$ $0.$ $48105$ $5/28/1996$ $0.$ $48105$ $1/31/2009$ $0.$ $48105$ $12/16/1997$ $0.$ $48105$ $4/18/1997$ $0.$ $48105$ $6/1/1996$ $0.$ $48105$ $5/29/1996$ $0.$ $48105$ $9/21/1998$ $0.$ $48105$ $9/21/1998$ $0.$ $48105$ $5/14/1997$ $0.$ $48105$ $5/14/1997$ $0.$ $48105$ $5/5/1995$ $1.$ $48105$ $2/18/1999$ $1.$ $48105$ $2/13/2006$ $1.$ $48105$ $2/9/2007$ $1.$ $48105$ $11/16/2005$ $1.$ $48105$ $2/13/2006$ $1.$	0.6
48105 $9/21/1998$ $0.$ $48105$ $5/28/1996$ $0.$ $48105$ $1/31/2009$ $0.$ $48105$ $12/16/1997$ $0.$ $48105$ $4/18/1997$ $0.$ $48105$ $6/1/1996$ $0.$ $48105$ $5/29/1996$ $0.$ $48105$ $9/21/1998$ $0.$ $48105$ $9/21/1998$ $0.$ $48105$ $9/21/1998$ $0.$ $48105$ $5/14/1997$ $0.$ $48105$ $5/14/1997$ $0.$ $48105$ $2/18/1998$ $1.$ $48105$ $2/18/1999$ $1.$ $48105$ $2/13/2006$ $1.$ $48105$ $1/12/2007$ $1.$ $48105$ $1/16/2005$ $1.$ $48105$ $2/13/2006$ $1.$	0.5
48105 $5/28/1996$ $0.$ $48105$ $1/31/2009$ $0.$ $48105$ $12/16/1997$ $0.$ $48105$ $4/18/1997$ $0.$ $48105$ $6/1/1996$ $0.$ $48105$ $5/29/1996$ $0.$ $48105$ $9/21/1998$ $0.$ $48105$ $9/21/1998$ $0.$ $48105$ $5/14/1997$ $0.$ $48105$ $5/14/1997$ $0.$ $48105$ $2/18/1998$ $1.$ $48105$ $2/18/1999$ $1.$ $48105$ $2/18/1996$ $1.$ $48105$ $1/12/2006$ $1.$ $48105$ $2/9/2007$ $1.$ $48105$ $2/9/2007$ $1.$ $48105$ $2/13/2006$ $1.$ $48105$ $2/13/2006$ $1.$	0.5
48105 $1/31/2009$ $0.$ $48105$ $12/16/1997$ $0.$ $48105$ $4/18/1997$ $0.$ $48105$ $6/1/1996$ $0.$ $48105$ $5/29/1996$ $0.$ $48105$ $9/21/1998$ $0.$ $48105$ $9/21/1998$ $0.$ $48105$ $9/21/1998$ $0.$ $48105$ $5/14/1997$ $0.$ $48105$ $5/14/1997$ $0.$ $48105$ $2/18/1998$ $1.$ $48105$ $2/18/1999$ $1.$ $48105$ $2/13/2006$ $1.$ $48105$ $1/12/2007$ $1.$ $48105$ $2/9/2007$ $1.$ $48105$ $11/16/2005$ $1.$ $48105$ $2/13/2006$ $1.$	0.6
$\begin{array}{cccccccccccccccccccccccccccccccccccc$	0.6
48105       4/18/1997       0.         48105       6/1/1996       0.         48105       5/29/1996       0.         48105       9/21/1998       0.         48105       9/21/1998       0.         48105       9/21/1997       0.         48105       5/14/1997       0.         48105       5/14/1997       0.         48105       2/18/1998       1.         48105       2/18/1999       1.         48105       5/5/1995       1.         48105       1/8/1996       1.         48105       2/13/2006       1.         48105       2/9/2007       1.         48105       1/12/2007       1.         48105       2/9/2007       1.         48105       2/9/2007       1.         48105       2/13/2006       1.	0.9
48105       6/1/1996       0.         48105       5/29/1996       0.         48105       9/21/1998       0.         48105       9/21/1997       0.         48105       4/19/1997       0.         48105       5/14/1997       0.         48105       8/15/1998       1.         48105       2/18/1999       1.         48105       5/5/1995       1.         48105       1/8/1996       1.         48105       2/13/2006       1.         48105       1/12/2007       1.         48105       2/9/2007       1.         48105       2/13/2006       1.         48105       2/13/2006       1.	0.5
48105       5/29/1996       0.         48105       9/21/1998       0.         48105       4/19/1997       0.         48105       5/14/1997       0.         48105       5/14/1997       0.         48105       2/18/1998       1.         48105       2/18/1999       1.         48105       5/5/1995       1.         48105       1/8/1996       1.         48105       2/13/2006       1.         48105       1/12/2007       1.         48105       2/9/2007       1.         48105       2/13/2006       1.	0.5
48105       9/21/1998       0.         48105       4/19/1997       0.         48105       5/14/1997       0.         48105       5/14/1997       0.         48105       8/15/1998       1.         48105       2/18/1999       1.         48105       5/5/1995       1.         48105       1/8/1996       1.         48105       2/13/2006       1.         48105       1/12/2007       1.         48105       2/9/2007       1.         48105       11/16/2005       1.         48105       2/13/2006       1.	0.7
48105       4/19/1997       0.         48105       5/14/1997       0.         48105       8/15/1998       1.         48105       2/18/1999       1.         48105       5/5/1995       1.         48105       5/5/1995       1.         48105       1/8/1996       1.         48105       2/13/2006       1.         48105       1/12/2007       1.         48105       2/9/2007       1.         48105       11/16/2005       1.         48105       2/13/2006       1.	0.5
481055/14/19970.481058/15/19981.481052/18/19991.481055/5/19951.481051/8/19961.481052/13/20061.481051/12/20071.481052/9/20071.4810511/16/20051.481052/13/20061.	0.7
481058/15/19981.481052/18/19991.481055/5/19951.481051/8/19961.481052/13/20061.481051/12/20071.481052/9/20071.4810511/16/20051.481052/13/20061.	0.7
481052/18/19991.481055/5/19951.481051/8/19961.481052/13/20061.481051/12/20071.481052/9/20071.4810511/16/20051.481052/13/20061.	0.7 1.6
481055/5/19951.481051/8/19961.481052/13/20061.481051/12/20071.481052/9/20071.4810511/16/20051.481052/13/20061.	1.5
481051/8/19961.481052/13/20061.481051/12/20071.481052/9/20071.4810511/16/20051.481052/13/20061.	1.5
48105       2/13/2006       1.         48105       1/12/2007       1.         48105       2/9/2007       1.         48105       11/16/2005       1.         48105       2/13/2006       1.	1.5
481051/12/20071.481052/9/20071.4810511/16/20051.481052/13/20061.	1.6
48105       2/9/2007       1.         48105       11/16/2005       1.         48105       2/13/2006       1.	1.6
4810511/16/20051.481052/13/20061.	1.6
	1.6
48105 5/27/2008 1.	1.6
	1.6
48105 2/6/1995 1.	1.6
48105 2/21/2006 1.	1.5
48105 2/7/2008 1.	1.5
48105 1/24/2008 1.	1.5
	1.5
48105 4/22/1999 1.	1.5
	1.5
	1.5
	1.4
	1.4
	1.4
	1.4
48105	1.4

	2/9/2006	1.4
48105	12/18/2006	1.4
48105	3/20/2006	1.4
48105	2/13/2006	1.3
48105	6/5/2006	1.3
48105	11/22/2006	1.3
48105	1/23/2008	1.3
48105	2/9/1996	1.3
48105	11/5/2001	1.3
48105	7/30/2004	1.3
48105	9/13/2004	1.3
48105	12/23/1995	1.2
48105	4/18/1997	1.2
48105	3/30/1998	1.2
48105	2/7/2003	1.2
48105	1/21/2009	1.3
48105	1/7/2008	1.2
48105	2/13/2006	1.2
48105	2/3/2007	1.2
48105	3/30/2006	1.2
48105	2/10/2006	1.2
48105	2/8/1999	1.1
48105	3/2/1999	1.1
48105	1/16/2009	1.2
48105 48105	8/24/2009 2/28/2009	1.2 1.2
48105	5/25/1996	1.2
48105	6/11/1994	1.1
48105	8/2/1999	1.1
48105	8/2/1999	1.1
48105	10/11/2004	1.1
48105	2/2/2006	1.1
48105	2/4/2006	1.1
48105	11/7/2003	1.0
48105	10/31/2002	1.0
48105	1/29/2005	1.0
48105	2/26/2009	1.1
48105	9/21/1998	1.0
48105	12/22/1995	1.0
48105	9/28/2000	1.0
48105	3/20/2006	1.0
48105	10/8/2007	1.0
48105	4/3/2008	1.0
48105	5/13/1997	18.8
48105	4/25/1997	18.5
48105	6/26/2009	18.5
48105	3/21/1997	2.0
48105	9/21/1998	2.0
48105	2/14/2005	4.3
48105	10/31/2005	4.3
48105	10/30/2009	4.2
48105	2/8/1999	4.0
48105	8/9/2001	4.0
48105	1/10/2007	4.4
48105	2/10/2006	4.4
48105	5/1/1999	4.3
48105		

	2/7/2000	4.3
48105	10/29/1996	4.1
48105	1/31/2002	4.1
48105	12/6/2001	4.1
48105	2/10/2006	4.0
48105	1/27/2009	4.0
48105	3/27/2000	4.6
48105 48105	2/6/2006 4/15/1997	4.4 4.2
48105	12/3/2004	4.2
48105	6/12/2006	4.1
48105	1/31/2009	4.6
48105	7/14/1997	4.5
48105	2/19/1996	4.5
48105	2/22/2000	4.4
48105	10/28/2005	4.2
48105	3/20/2007	4.1
48105	3/21/2005	4.5
48105	2/28/2003	4.3
48105	4/10/2006	4.2
48105	9/15/2009	4.1
48105	1/27/2009	4.1
48105	3/7/2006	1.9
48105	9/21/1998	1.9
48105	9/21/1998	1.9
48105	9/21/1998	1.9
48105	2/28/2002	1.9
48105	7/31/2002	1.9
48105	7/28/2003	1.9
48105	3/5/1998	1.8
48105	3/18/1999	1.8
48105	2/8/1999	1.8
48105	2/22/1999	1.8
48105	9/27/2003	1.8
48105	2/17/2006	1.9
48105	2/3/2007 1/23/2006	1.9 1.9
48105 48105	2/13/2007	1.9
48105	5/12/2007	1.9
48105	11/20/1999	1.8
48105	3/9/2009	1.8
48105	4/3/2009	1.8
48105	5/17/1999	1.7
48105	9/21/1998	1.7
48105	4/10/1998	1.7
48105	12/23/2002	1.7
48105	4/24/2006	1.7
48105	6/5/2006	1.7
48105	9/26/1997	1.6
48105	1/19/1999	1.6
48105	4/7/2003	1.6
48105	1/21/2003	1.6
48105	5/3/1995	1.7
48105	4/14/2000	1.7
48105	3/8/1999	1.6
48105	2/16/2000	7.7
48105		

40405	11/13/2009	7.7
48105	1/27/2009	7.7
48105	12/1/1997	7.6
48105 48105	3/10/2006 2/26/2007	7.6 6.6
48105	5/11/2009	6.6
48105	4/6/2001	7.6
48105	2/5/2009	7.6
48105	2/27/1999	7.5
48105	11/9/2005	7.5
48105	5/17/1999	7.2
48105	8/25/2008	6.8
48105	4/13/1998	6.7
48105	9/8/1995	6.4
48105	7/18/1997	6.4
48105	9/30/1996	6.4
48105	3/4/2002	6.4
48105	9/15/2006	6.4
48105	9/20/2008	6.4
48105	7/20/2001	6.4
48105	4/3/2009	6.4
48105	1/30/2009	6.3
48105	3/20/1999	6.2
48105	1/11/1997	6.2
48105	9/12/1997	6.2
48105	2/15/2003	6.2
48105 48105	3/12/2001 10/26/2009	6.2 6.2
48105	11/27/2006	6.1
48105	1/31/2009	6.1
48105	4/12/2003	6.0
48105	7/1/1999	5.6
48105	5/23/2001	5.6
48105	6/2/2009	5.6
48105	4/10/2006	5.2
48105	2/24/2007	5.2
48105	11/21/2005	4.6
48105	7/20/2005	4.6
48105	4/24/2006	6.0
48105	1/11/2010	6.0
48105	2/2/2009	6.0
48105	6/18/1997	5.5
48105	6/21/1999	5.2
48105	3/14/2009	5.2
48105	7/14/2000	4.9
48105 48105	2/6/2009 12/5/2009	4.9 4.9
48105	6/11/1998	4.9
48105	2/28/2005	4.8
48105	11/16/2009	5.5
48105	1/15/2007	5.1
48105	4/18/2009	4.8
48105	7/3/2009	5.9
48105	9/14/2009	5.9
48105	1/17/2009	5.9
48105	3/12/1999	5.4
48105		

	11/9/2002	5.4
48105	9/29/2007	5.1
48105	11/24/2001	4.7
48105	2/23/2003	5.8
48105	11/7/2005	5.4
48105	2/4/2008	5.4
48105	4/30/1997	4.8
48105 48105	5/17/2002 8/14/2003	4.8 4.8
48105	8/6/2003	4.8
48105	6/27/2008	5.8
48105	6/18/2009	5.8
48105	5/11/2009	5.8
48105	7/31/2009	5.4
48105	1/26/2006	5.0
48105	4/20/1999	4.7
48105	11/5/2001	4.6
48105	10/26/1998	4.6
48105	10/6/1997	4.6
48105	4/30/2003	4.6
48105	4/8/2002	5.7
48105	7/22/2002	5.3
48105	2/26/2007	4.7
48105	5/23/2000	4.7
48105	2/17/2009	5.7
48105	3/14/2008	5.3
48105	12/5/2009	5.3
48105	1/24/2009	5.3
48105	1/26/2006	4.8
48105	2/13/2006	4.8
48105	5/9/1995	4.8
48105	11/1/2004	5.6
48105	2/3/2003	5.2
48105	10/11/2002	7.9
48105	4/3/2009	7.5
48105	11/3/2009	7.5
48105	4/30/2003	7.4
48105	2/7/2005	7.4
48105	6/14/2006	7.1
48105	6/26/1999	7.1
48105	4/28/2003	7.0
48105 48105	10/31/2002 11/29/2004	6.7 7.8
48105	5/20/1999	7.6
48105	5/20/1999 5/11/1996	
48105	2/9/1999	7.3 7.3
48105	4/27/1998	6.9
48105	10/2/2008	177.2
48105	2/8/1999	106.2
48105	5/14/1996	90.5
48105	5/14/1996	85.9
48105	4/19/2007	24.8
48105	2/7/2003	24.1
48105	2/22/1997	17.9
48105	8/4/2007	17.6
48105	10/17/2003	2.0
48105		

	4/12/1997	56.5
48105	4/25/1996	53.6
48105	4/11/1997	51.4
48105	4/18/1997	48.4
48105	6/24/1998	45.7
48105	11/12/2001	43.8
48105	3/2/2000	43.1
48105	5/14/1996	41.3
48105	4/18/1997	22.9
48105	5/16/2009	22.8
48105 48105	8/30/2002 7/17/2006	22.6 17.5
48105	9/11/1995	17.5
48105	2/17/2003	16.7
48105	2/8/1999	16.5
48105	1/21/2003	16.5
48105	10/17/2005	16.3
48105	12/16/2005	16.0
48105	2/13/1996	15.7
48105	6/29/2004	13.9
48105	2/21/2000	15.5
48105	2/22/2000	15.1
48105	4/2/2005	14.9
48105	11/23/2005	14.9
48105	6/19/2006	14.6
48105	2/22/1997	14.5
48105	2/12/1999	14.4
48105	2/8/1999	14.2
48105	2/23/2009	14.2
48105	4/4/2009	14.2
48105	2/22/1997	14.1
48105	7/14/2006	13.1
48105	3/19/2003	12.9
48105	3/10/2006	12.8
48105	1/22/2009	12.8
48105	7/14/1997	12.6
48105	12/5/2009	12.6
48105	3/31/2007	9.0
48105	5/12/2000	9.0
48105 48105	2/27/2004	8.9
48105	9/4/1999 4/28/1997	8.9 12.3
48105	3/31/2000	12.3
48105	9/9/1996	10.2
48105	5/27/1997	10.1
48105	2/6/2006	8.0
48105	2/20/2006	11.9
48105	9/27/2008	10.9
48105	5/15/1998	10.8
48105	3/13/2009	10.8
48105	10/28/2004	9.9
48105	11/2/1995	8.8
48105	5/12/2000	8.8
48105	6/5/2009	8.8
48105	2/16/2004	11.8
48105	3/24/2008	11.8
48105		

	2/7/2003	11.6
48105	1/22/2009	10.6
48105	4/9/2004	8.4
48105	2/9/2008	11.5
48105	2/16/2000	11.5
48105	8/27/1999	10.5
48105	2/6/2006	9.7
48105	10/6/2006	9.6
48105	3/4/2006	8.4
48105	2/21/2003	8.3
48105	2/6/2009	11.4
48105	9/21/1995	11.3
48105	5/12/1997	11.3
48105	9/21/2000	11.3
48105	4/9/2004	11.2
48105	10/21/2004	11.2
48105	5/22/2009	11.2
48105	10/3/1995	10.3
48105	10/3/2003	10.3
48105	2/7/2006	10.3
48105	7/24/2004	10.2
48105	2/24/2009	9.6
48105	3/4/2006	9.5
48105	2/18/2009	8.7
48105	2/15/2005	2.1
48105	10/23/2004	2.0
48105	9/6/2005	2.0
48105	5/12/2000	9.4
48105	9/20/2008	8.2
48105	11/13/2009	8.2
48105	4/14/2006	8.1
48105	3/28/2007	8.1
48105 48105	12/16/2006 2/9/2006	2.0 2.0
48105	7/1/1999	2.0 9.2
48105	2/16/2000	9.2 9.2
48105	4/18/1997	9.1
48105	8/25/2008	8.3
48105	1/23/2006	2.1
48105	12/20/2008	2.1
48105	4/22/2006	2.0
48105	8/2/2004	9.0
48105	2/6/2004	8.6
48105	6/23/2000	2.1
48105	5/14/1996	38.0
48105	3/23/2000	37.7
48105	5/20/1996	36.0
48105	2/22/1997	35.8
48105	1/11/2002	35.4
48105	4/18/1997	34.6
48105	5/17/2003	33.8
48105	4/6/2009	33.7
48105	9/19/1995	33.3
48105	12/3/2001	33.3
48105	11/6/1995	21.7
48105	9/21/2001	21.7
48105		

10105	4/19/2000	21.3
48105	1/28/2002	20.8
48105	8/25/2001	20.7
48105	3/19/2003	20.4
48105	1/17/2000	29.9
48105	9/25/1995 3/7/1996	29.3
48105 48105	12/30/1999	20.3 19.3
48105	1/15/2010	2.1
48105	2/26/2009	2.1
48105	12/28/2002	28.3
48105	1/11/2002	20.5
48105	4/15/1997	27.3
48105	4/18/1997	19.0
48105	2/26/2009	0.9
48105	9/21/1998	0.8
48105	2/6/2006	2.9
48105	10/2/1997	2.7
48105	7/25/1997	2.7
48105	2/6/2006	2.5
48105	9/7/1995	2.5
48105	8/8/2002	2.5
48105	8/19/2004	2.5
48105	2/6/2004	2.5
48105	1/29/2009	2.5
48105	1/31/2009	2.5
48105	11/14/2002	2.4
48105	7/28/2003	2.4
48105	3/20/2006	2.4
48105	2/13/2006	2.4
48105	2/15/2006	2.4
48105	2/27/2006	2.4
48105	1/30/2006	2.4
48105	11/7/2005	2.4
48105	2/1/2008	2.4
48105	1/13/2001	2.4
48105	1/31/2006	2.2
48105	2/13/2006	2.2
48105	2/16/2007	2.2
48105	2/1/2006	2.2
48105	2/21/2006	2.2
48105	2/15/2006	2.2
48105	4/7/2006	2.2
48105	2/2/2009	2.4
48105 48105	1/17/1998	2.3
	3/27/2007 6/18/1999	2.2 2.2
48105		
48105 48105	9/21/1998 9/21/1998	2.3 2.3
48105	5/2/1995	2.3
48105	12/28/1995	2.2
48105	3/6/2009	2.2
48105	3/6/2003	2.2
48105	12/16/2004	2.2
48105	2/17/1998	2.2
48105	1/25/1997	2.1
48105	.,,	<u> </u>

	9/21/1998		2.1
48105	5/29/2006		2.3
48105	3/1/2005		2.2
48105	2/11/2003		2.1
48105	1/17/2002		2.1
48105	4/10/2006		3.0
48105	11/4/2006		3.0
48105	1/23/2007		3.0
48105	2/13/2006		3.0
48105	1/27/2009		2.9
48105	7/21/2003		2.7
48105	2/11/2003		2.7
48105	5/2/2005		2.6
48105	1/17/2004		2.6
48105	4/2/2009		3.0
48105	2/18/2003		2.8
48105	2/21/2003		2.8
48105	4/30/2005		2.8
48105	12/9/2003		2.7
48105	1/30/2006		2.6
48105	2/13/2006		2.6
48105	11/2/2007		2.6
48105	7/6/1998		2.9
48105	4/25/2006		2.8
48105	1/28/2006		2.7
48105	2/10/2006		2.7
48105	7/6/2007		2.6
48105	11/6/2001		2.9
48105	3/6/2003		2.9
48105	5/22/1999		2.6
48105	1/30/2007		2.9
48105	2/9/2007		2.9
48105	3/19/2008		2.8
48105	6/26/2007		2.8
48105	2/2/2009		2.7
48105	1/30/2009		2.7
48105	2/9/2007		3.8
48105	12/2/2006		3.8
48105	3/28/2009	<	0.3
48105	2/24/2009	<	0.3
48105	2/24/2009	<	0.3
48105	2/27/2009	<	0.3
48105	2/1/2007		3.6
48105	4/9/2007		3.6
48105	6/13/2008		3.6
48105	12/6/1999		3.6
48105	9/25/2009		3.6
48105	10/22/1996		3.5
48105	4/2/1998		3.5
48105	3/16/1996		3.5
48105	5/27/2002		3.5
48105	6/13/1994	<	0.3
48105	6/13/1994	<	0.3
48105	2/17/2009		3.5
48105	2/2/2009		3.5
48105	2/13/2006		3.5
48105			

10105	1/22/2007		3.5
48105	1/23/2006		3.5
48105	8/14/2008 4/11/1997		3.5
48105	4/11/1997 5/24/2002		3.4
48105	5/24/2002 8/3/1999		3.4 0.3
48105 48105	1/5/2009	<	0.3 3.4
48105	8/1/2009		3.4 3.4
48105	10/29/2002		3.2
48105	2/7/2003		3.2
48105	10/15/2001		3.2
48105	9/4/2007		3.1
48105	4/21/2000	<	0.3
48105	2/16/2006		3.2
48105	5/21/2009		3.1
48105	1/13/1997		3.3
48105	3/26/1997		3.3
48105	12/3/1998		3.3
48105	11/29/2000		3.1
48105	2/2/2009		3.1
48105	4/21/2009		3.1
48105	1/31/2006		3.2
48105	2/12/2007		3.2
48105	3/31/2007		3.2
48105	1/23/2007		3.3
48105	3/28/2006		3.3
48105	2/2/2007		3.3
48105	2/22/2006		3.3
48105	1/17/2009		3.2
48105	2/6/2009		3.2
48105	2/26/2009		3.2
48105	5/23/2008 12/4/2008		3.3 3.3
48105 48105	4/9/2007		3.3 3.3
48105	7/11/2009	<	0.3
48105	7/11/2009	<	0.3
48105	8/9/2001		3.9
48105	1/29/2003		3.9
48105	10/27/2001		3.9
48105	12/30/1998		3.7
48105	5/6/1995		3.7
48105	11/6/1995		3.7
48105	11/1/1996		3.7
48105	12/2/1996		3.7
48105	4/7/2003		3.1
48105	2/7/2003		3.7
48105	12/7/2002		3.7
48105	3/19/2003		3.7
48105	3/14/2003		3.7
48105	11/16/2001		3.7
48105	2/11/2005		3.7
48105	11/22/2004		3.0
48105	6/11/2009	<	0.3
48105	1/28/2006		3.7
48105	4/3/2006		3.7
48105	7/11/2009		3.3
48105			

#### AREA RADON INFORMATION

	12/1/2000	3.7
48105	9/4/1998	3.8
48105	5/23/1998	3.8
48105	11/17/1995	3.6
48105	6/11/2003	3.8
48105	2/14/1997	3.6
48105	6/3/1996	3.6
48105	11/19/2001	3.6
48105	5/20/2002	3.6
48105	10/26/2001	3.6

Federal EPA Radon Zone for WASHTENAW County: 1

Note: Zone 1 indoor average level > 4 pCi/L. : Zone 2 indoor average level >= 2 pCi/L and <= 4 pCi/L. : Zone 3 indoor average level < 2 pCi/L.

Federal Area Radon Information for Zip Code: 48105

Number of sites tested: 10

Area	Average Activity	% <4 pCi/L	% 4-20 pCi/L	% >20 pCi/L
Living Area - 1st Floor	1.250 pCi/L	100%	0%	0%
Living Area - 2nd Floor	Not Reported	Not Reported	Not Reported	Not Reported
Basement	3.690 pCi/L	70%	30%	0%

#### **TOPOGRAPHIC INFORMATION**

USGS 7.5' Digital Elevation Model (DEM)

Source: United States Geologic Survey

EDR acquired the USGS 7.5' Digital Elevation Model in 2002 and updated it in 2006. The 7.5 minute DEM corresponds to the USGS 1:24,000- and 1:25,000-scale topographic quadrangle maps. The DEM provides elevation data with consistent elevation units and projection.

Current USGS 7.5 Minute Topographic Map Source: U.S. Geological Survey

#### HYDROLOGIC INFORMATION

Flood Zone Data: This data was obtained from the Federal Emergency Management Agency (FEMA). It depicts 100-year and 500-year flood zones as defined by FEMA. It includes the National Flood Hazard Layer (NFHL) which incorporates Flood Insurance Rate Map (FIRM) data and Q3 data from FEMA in areas not covered by NFHL.

Source: FEMA Telephone: 877-336-2627 Date of Government Version: 2003, 2015

NWI: National Wetlands Inventory. This data, available in select counties across the country, was obtained by EDR in 2002, 2005 and 2010 from the U.S. Fish and Wildlife Service.

State Wetlands Data: Wetlands Inventory

Source: Department of Natural Resources Telephone: 517-241-2254

#### HYDROGEOLOGIC INFORMATION

AQUIFLOW<sup>R</sup> Information System

Source: EDR proprietary database of groundwater flow information

EDR has developed the AQUIFLOW Information System (AIS) to provide data on the general direction of groundwater flow at specific points. EDR has reviewed reports submitted to regulatory authorities at select sites and has extracted the date of the report, hydrogeologically determined groundwater flow direction and depth to water table information.

#### **GEOLOGIC INFORMATION**

#### Geologic Age and Rock Stratigraphic Unit

Source: P.G. Schruben, R.E. Arndt and W.J. Bawiec, Geology of the Conterminous U.S. at 1:2,500,000 Scale - A digital representation of the 1974 P.B. King and H.M. Beikman Map, USGS Digital Data Series DDS - 11 (1994).

#### STATSGO: State Soil Geographic Database

Source: Department of Agriculture, Natural Resources Conservation Service (NRCS) The U.S. Department of Agriculture's (USDA) Natural Resources Conservation Service (NRCS) leads the national Conservation Soil Survey (NCSS) and is responsible for collecting, storing, maintaining and distributing soil survey information for privately owned lands in the United States. A soil map in a soil survey is a representation of soil patterns in a landscape. Soil maps for STATSGO are compiled by generalizing more detailed (SSURGO) soil survey maps.

SSURGO: Soil Survey Geographic Database

Source: Department of Agriculture, Natural Resources Conservation Service (NRCS) Telephone: 800-672-5559

SSURGO is the most detailed level of mapping done by the Natural Resources Conservation Service, mapping scales generally range from 1:12,000 to 1:63,360. Field mapping methods using national standards are used to construct the soil maps in the Soil Survey Geographic (SSURGO) database. SSURGO digitizing duplicates the original soil survey maps. This level of mapping is designed for use by landowners, townships and county natural resource planning and management.

### PHYSICAL SETTING SOURCE RECORDS SEARCHED

#### LOCAL / REGIONAL WATER AGENCY RECORDS

#### FEDERAL WATER WELLS

PWS: Public Water Systems

Source: EPA/Office of Drinking Water

Telephone: 202-564-3750

Public Water System data from the Federal Reporting Data System. A PWS is any water system which provides water to at least 25 people for at least 60 days annually. PWSs provide water from wells, rivers and other sources.

PWS ENF: Public Water Systems Violation and Enforcement Data

Source: EPA/Office of Drinking Water

Telephone: 202-564-3750

Violation and Enforcement data for Public Water Systems from the Safe Drinking Water Information System (SDWIS) after August 1995. Prior to August 1995, the data came from the Federal Reporting Data System (FRDS).

USGS Water Wells: USGS National Water Inventory System (NWIS) This database contains descriptive information on sites where the USGS collects or has collected data on surface water and/or groundwater. The groundwater data includes information on wells, springs, and other sources of groundwater.

#### STATE RECORDS

Water Well Data

Source: Department of Environmental Quality

Telephone: 517-335-9218

The data in this file was obtained from Wellogic, the Michigan Department of Environmental Quality Statewide Groundwater Database (SGWD). Wellogic contains approximately 425,000 water well records found within the State of Michigan, and although it represents the best available data, it cannot be considered a complete database of all the wells or well records in existence. Locations of verified municipal and private water well sites compiled from Michigan Department of Public Health, Water Well and Pump Records. Available in the following MI counties: Calhoun, Eaton, Genesee, Ingham, Jackson, Kalamazoo, Kent, Midland, Muskegon, Oakland, Ottawaw, Saginaw, St. Clair, Washtenaw.

#### OTHER STATE DATABASE INFORMATION

Michigan Oil and Gas Wells Source: Department of Environmental Quality Telephone: 517-241-1528 Locations of oil and gas wells are compiled from permit records on file at the Geological Survey Division (GSD), Michigan Department of Natural Resources.

#### RADON

State Database: MI Radon Source: Department of Environmental Quality Telephone: 517-335-9551 Radon Test Results

Michigan Radon Test Results

Source: Department of Environmental Quality Telephone: 517-335-8037 These results are from test kits distributed by the local health departments and used by Michigan residents. There is no way of knowing whether the devices were used properly, whether there are duplicates (or repeat verification) test (i.e., more than one sample per home), etc.

Area Radon Information

Source: USGS

Telephone: 703-356-4020

The National Radon Database has been developed by the U.S. Environmental Protection Agency

(USEPA) and is a compilation of the EPA/State Residential Radon Survey and the National Residential Radon Survey. The study covers the years 1986 - 1992. Where necessary data has been supplemented by information collected at private sources such as universities and research institutions.

### PHYSICAL SETTING SOURCE RECORDS SEARCHED

EPA Radon Zones Source: EPA Telephone: 703-356-4020 Sections 307 & 309 of IRAA directed EPA to list and identify areas of U.S. with the potential for elevated indoor radon levels.

#### OTHER

Airport Landing Facilities: Private and public use landing facilities Source: Federal Aviation Administration, 800-457-6656

Epicenters: World earthquake epicenters, Richter 5 or greater Source: Department of Commerce, National Oceanic and Atmospheric Administration

Earthquake Fault Lines: The fault lines displayed on EDR's Topographic map are digitized quaternary faultlines, prepared in 1975 by the United State Geological Survey

#### STREET AND ADDRESS INFORMATION

© 2015 TomTom North America, Inc. All rights reserved. This material is proprietary and the subject of copyright protection and other intellectual property rights owned by or licensed to Tele Atlas North America, Inc. The use of this material is subject to the terms of a license agreement. You will be held liable for any unauthorized copying or disclosure of this material.

# **SECTION 10.6**

MSHDA User Disclosure Statement Owner/Operator Questionnaire Title Documentation and Legal Description Municipal Documentation

#### SECTION VIII: 2022 - USER'S ENVIRONMENTAL QUESTIONNAIRE AND DISCLOSURE STATEMENT

The Authority requires the completion of its "User's Environmental Questionnaire and Disclosure Statement" to fulfill Section 6, User's Responsibilities of the ASTM Standard E 1527-13. The checklist is to be completed and signed by the <u>sponsor (developer)</u>, and returned to the Environmental Professional conducting the Phase I. This questionnaire is to be reviewed by the Environmental Professional and incorporated into their Phase I report (the completed User's Questionnaire is to be included in Appendix 10.6 of the Phase I report). Failure to properly complete this process will result in delays.

In preparing this document, the "User" (Sponsor) must make a good faith effort to answer the questions in the checklist. The User or a preparer designated by the User presents that to the best of his/her knowledge, the above statements and facts are true and correct and that to the best of the preparer's knowledge, no material facts have been omitted or misstated. Time and care should be taken to check whatever records are in the User's possession. If any of the following questions are answered in the affirmative or if answers are unknown, are qualified, or cannot be obtained, the burden is on the Environmental Professional to determine whether further inquiry is appropriate. The User should document the reason for any affirmative answer to provide the Environmental Professional with all appropriate information. Moreover, the Environmental Professional must determine if further inquiry in any area where the property owner provides incomplete information is warranted, providing written explanation for their recommendation(s).

In order to qualify for one of the Landowner Liability Protections (LLPs) offered by the Small Business Relief and Brownfield's Revitalization Act of 2001 (the "Brownfield's Amendments"), the User must provide the following information (if available) to the Environmental Professional. Failure to provide this information could result in a determination that "all appropriate inquiry" is not complete.

User's (Sponsor's) Name: Jennifer Hall		
User's (Sponsor's) Telephone No.: 734 474-9695		
Subject Property: Broadway Terrace		
Property Address: 1504 - 1506 Broadway		
City: Ann Arbor	State: MI	

#### 1.0 Environmental Cleanup Liens:

Are you aware of any environmental cleanup liens against the property that are filed, recorded, or unrecorded under federal, tribal, state, or local law?

 $\Box$  YES  $\blacksquare$  NO If YES, please describe:

### 2.0 Activity and Land Use Limitations:

Are you aware of any activity and land use limitations, such as engineering controls, land use restrictions or institutional controls that are in place at the site and/or have been filed, recorded or unrecorded in a registry under federal, tribal, state or local law?

 $\boxtimes$  YES  $\square$  NO If YES, please describe:

### City of Ann Arbor Historic District

### 3.0 Specialized Knowledge or Experience of the User:

(a) As the user of this ESA do you have any knowledge or experience related to the property or nearby properties that could be material to any environmental conditions of this property?

 $\Box$  YES  $\blacksquare$  NO If YES, please describe:

(b) Are you involved in the same line of business as the current or former occupants of the property or an adjoining property so that you would have specialized knowledge of the chemicals and processes used by this type of business?

 $\Box$  YES  $\blacksquare$  NO If YES, please describe:

#### 4.0 **<u>Relationship of Purchase Price to Fair Market Value:</u>**

(a) Does the purchase price being paid for this property reasonably reflect the fair market value of the property?

 $\Box$  YES  $\blacksquare$  NO If YES, please describe:

(b) If you conclude that there is a difference, have you considered whether the lower price is because contamination is known or believed to be present at the property?

 $\Box$  YES  $\blacksquare$  NO If YES, please describe:

transfer of ownership for \$1 from City of Ann Arbor to Ann Arbor Housing Commission

#### 5.0 Commonly Known or Reasonably Ascertainable Information:

Are you aware of commonly known or reasonably ascertainable information about the property that would help the environmental professional to identify conditions indicative of releases or threatened releases? For example, as user,

(a) Do you know the past uses of the property? Please list:

#### Residential

(b) Do you know the specific chemicals that are present or once were present at the property?

 $\Box$  YES **I** NO If YES, please describe:

(c) Do you know of spills or other chemical releases that have taken place at the property?

 $\Box$  YES  $\blacksquare$  NO If YES, please describe:

(d) Do you know of any environmental cleanups that have taken place at the property?

 $\Box$  YES  $\blacksquare$  NO If YES, please describe:

#### 6.0 **Presence or Likely Presence of Contamination:**

As the user of this ESA and based on your knowledge and experience related to the property, are there any obvious indicators that point to the presence or likely presence of contamination at the property?

 $\Box$  YES  $\mathbf{X}$  NO If YES, please describe:

User's Signature:	huf Har	

User's Printed Name: Jennifer Hall



### **OWNER/OCCUPANT QUESTIONNAIRE Phase I Environmental Site Assessment**

environmental consulting solutions

Site Name	Broadway Terrace	Project #	
Contact Name	Jennifer Hall	Date	7/15/2022
Company	Ann Arbor Housing Commission	Phone	734 794-6721
Relationship to Site	acquiring from City of Ann Arbor	Email	jhall@a2gov.org

AAHC has managed the property since 1968

### Instructions

This questionnaire outlines personal knowledge of the owner and/or occupant(s) (interviewee) of the subject property. The questionnaire is to be answered to the best of the interviewee's knowledge, and is considered a true and accurate account of that personal knowledge. The questionnaire refers to current and historical information regarding the property, and may be included within the Phase I ESA report.

Answer all guestions and fill in all blanks or circle the answers as indicated. Any additional information that may not be covered in this questionnaire may be included on additional pages and attached.

Questions should be asked of the following persons:

- □ current owner of the property;
- □ any non-residential occupant of the property;
- any other occupant likely to be using, treating, generating, storing or disposing of hazardous substances or petroleum products on or from the subject property.

### **GENERAL INFORMATION**

Please complete the following tables with historical owners and occupants (from current to past).

**Ownership History:** 

Owner	Year(s) of Ownership
Gordon and Betty Schott & DV & Mary Lighthammer	unknown, property built in 1956
City of Ann Arbor	1968 - present

**Occupant History:** 

Name	Type of Business	Year(s) of Occupancy
various tenants	residential rental	since 1956 to present

	Question	Owner	Occupant	Comments
1	Is the <i>property</i> currently used for an	Yes No Unknown	Yes No Unknown	Connicito
	industrial use?	no	no	
2	Is any <i>adjoining property</i> currently used	Yes No Unknown	Yes No Unknown	
_	for an industrial use?	no	no	
3	Was the <i>property</i> previously used for an	Yes No Unknown	Yes No Unknown	
5	industrial use in the past?	unknown	unkown	
4	Was any <i>adjoining property</i> previously	Yes No Unknown	Yes No Unknown	
т.	used for an industrial use in the past?	unknown	unknown	
5	Is the <i>property</i> currently used or	Yes No Unknown	Yes No Unknown	
5	formerly used as a gasoline station,	unknown		
	motor repair facility, commercial		unknown	
	printing facility, dry cleaners, photo			
	developing laboratory, junkyard or			
	landfill, or as a waste treatment,			
	storage, disposal, processing, or			
	recycling facility?			
6	Is any <i>adjoining property</i> currently used	Yes No Unknown	Yes No Unknown	
Ũ	or formerly used as a gasoline station,	unknown	unknown	
	motor repair facility, commercial		dintiowit	
	printing facility, dry cleaners, photo			
	developing laboratory, junkyard or			
	landfill, or as a waste treatment,			
	storage, disposal, processing, or			
	recycling facility?			
7	Are there currently, or have there been	Yes No Unknown	Yes No Unknown	
	previously, any damaged or discarded	unkown		
	automobile or industrial batteries, or		unknown	
	pesticides, paints, or other chemicals in			
	individual containers of greater than 5			
	gal (19 L) in volume or 50 gal (190 L) in			
	the aggregate, stored on or used at the			
	<i>property</i> or at the facility?			
8	Are there currently, or have there been	Yes No Unknown	Yes No Unknown	
	previously, any industrial drums	unknown	unknown	
	(typically 55 gal [208 L]) or sacks of			
	chemicals located on the property or at			
	the facility?			
9	Has <i>fill dirt</i> been brought onto the	Yes No Unknown	Yes No Unknown	
	property that originated from a	unknown	unknown	
	contaminated site or that is of an			
	unknown origin?			
10	Is there currently, or have there been	Yes No Unknown	Yes No Unknown	
	previously, any stained soil on the		unknown	
	property?	unkown		
11	Are there currently, or have there been	Yes No Unknown	Yes No Unknown	
	previously, any registered or	unkown	unknown	
	unregistered storage tanks (above or			
	underground) located on the <i>property</i> ?			
12	Are there currently, or have there been	Yes No Unknown	Yes No Unknown	
	previously, any vent pipes, fill pipes, or	unkown	unknown	
	access ways indicating a fill pipe			
	protruding from the ground on the			
	property adjacent to any structure			
	located on the <i>property</i> ?			

	Question	Owner	Occupant	Comments
13	Are there currently, or have there been	Yes No Unknown	Yes No Unknown	
	previously, any flooring, drains, or walls	unkown	unknown	
	located within the facility that are		GIRTOWIT	
	stained by substances other than water			
	or are emitting foul odors?			
14	If the <i>property</i> is served by a private well	Yes No Unknown	Yes No Unknown	
	or non-public water system, have	n/a	n/a	
	contaminants been identified in the well			
	or system that exceed guidelines			
	applicable to the water system or has			
	the well been designated contaminated			
	by any government environmental/			
	health agency?			
15	Do you have any knowledge of	Yes No Unknown	Yes No Unknown	
	<i>environmental liens</i> or governmental	no	no	
	notification relating to the past or			
	recurrent violations of environmental			
	laws with respect to the <i>property</i> or any			
	facility located on the <i>property</i> ?			
16	Has you been informed of the past or	Yes No Unknown	Yes No Unknown	
	current existence of <i>hazardous</i>	no	no	
	substances or petroleum products or			
	environmental violations with respect to			
	the <i>property</i> or any facility located on			
17	the <i>property</i> ? Do you have any knowledge of any	Yes No Unknown	Yes No Unknown	
17	environmental site assessment of the	no	no	
	<i>property</i> or facility that indicated the	110	110	
	presence of <i>hazardous substances</i> or			
	<i>petroleum products</i> on, or			
	contamination of, the <i>property</i> or			
	recommended further assessment of			
	the <i>property</i> ?			
18	Do you know of any past, threatened, or	Yes No Unknown	Yes No Unknown	
	pending lawsuits or administrative	no	no	
	proceedings concerning a release or			
	threatened release of any hazardous			
	substance or petroleum products			
	involving the <i>property</i> by any owner or			
	occupant of the <i>property</i> ?			
19	Does the <i>property</i> discharge	Yes No Unknown	Yes No Unknown	
	wastewater on or adjacent to the	no	no	
	property other than stormwater into a			
	sanitary sewer system?	Vee Ne 11 1	V N- III	
20	Have any <i>hazardous substances</i> or	Yes No Unknown <b>Unknown</b>	Yes No Unknown	
	petroleum products, unidentified waste		unknown	
	materials, tires, automotive or industrial			
	batteries or any other waste materials			
	been dumped above grade, buried			
21	and/or burned on the <i>property</i> ? Is there a transformer, capacitor, or any	Yes No Unknown	Yes No Unknown	
21	hydraulic equipment for which there are	no		
	any records indicating the presence of		no	
	PCB's on the <i>property</i> ?			

#### **UTILITIES**

Potable water supply source:	<u>x</u> Municipal	On-Site Well	Other
Sanitary sewer service:	<u>x</u> Municipal	On-Site Septic	Other
Storm sewer service: <u>x</u>	_Municipal Separate St	orm Sewers <u>x</u> On-Site St	orm Water Retention
	_Municipal Combined	sanitary/storm sewer system	nOther
Heat Source: 1504-1506	gas <u>x</u> Natural Gas	<u>X</u> Electric	Heating Oil
Name of Natural Gas Utility:	DTE	1508 Elec	
Name of Electric Utility:	DTE		
Name of Oil Supplier:	n/a		

#### **NON SCOPE CONSIDERATIONS**

#### Asbestos

Has Site had an asbestos survey?	X	_Yes _	No	If yes,	please	provide	а сору.
----------------------------------	---	--------	----	---------	--------	---------	---------

### Radon:

Has a radon gas survey been conducted at the Site? X Yes No If yes, please provide a copy.

#### Wetlands:

Has a wetland survey been conducted at the Site? \_\_\_\_Yes X\_\_\_No *If yes, please provide a copy.* 

#### **ENVIRONMENTAL CONCERNS**

#### Has the Site has any of the following?

(Please check a box "H" for historically, "C" for currently, "U" for unknown, or "NA" for not applicable)

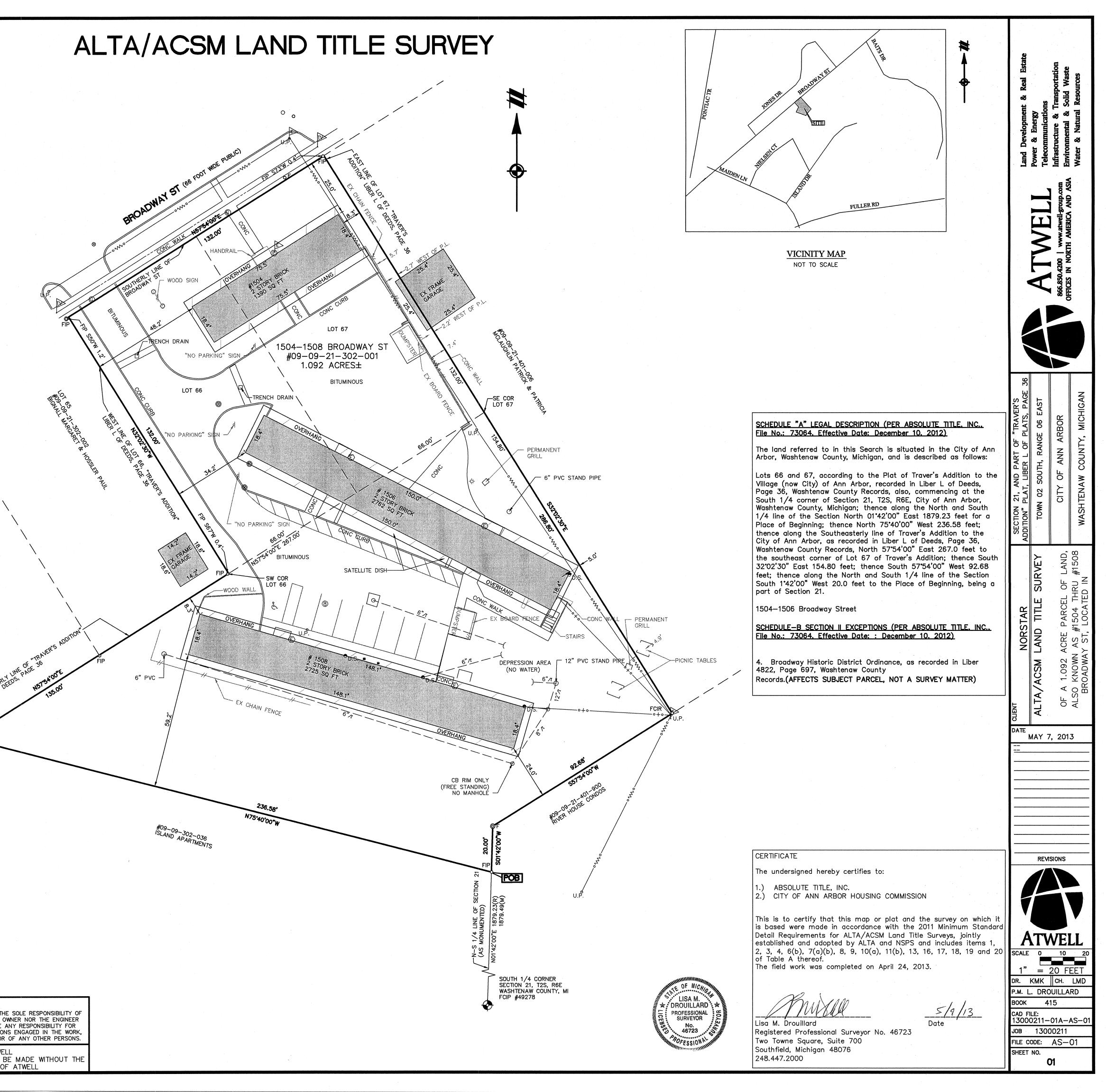
	Н	С	U	NA	Date(s)
Inspections/Assessments			х		
Citations/Violations			х		
Spills/Releases			х		
Third Party Complaints			x		

If yes to any of the above, please provide detailed information and previously generated reports.

		IND		
) O E 	EXIST. CULVERT/END SECT EXIST. MANHOLE EXIST. CATCH BASIN/INLET EXIST. ELECTRIC TRANSFOR EXIST. CURB AND GUTTER EXISTING FENCE EXISTING WALL EXISTING OVERHEAD LINE EXISTING OVERHEAD TELEP EXISTING OVERHEAD TELEP EXISTING ELECTRICAL MARK FOUND CONC MONUMENT FOUND CONC MONUMENT FOUND IRON ROD FOUND CAPPED IRON PIP SET CAPPED IRON ROD	KMER SMER SMER S S S S S S S S S S S S S	EXISTING GAS VALVE EXISTING WATER VALVE EXISTING HYDRANT EXISTING SIGN EXISTING PARKING COUNT EXISTING CABLE MARKER EXISTING CABLE MARKER EXISTING VITILITY POLE EXISTING UTILITY POLE EXISTING MAILBOX PROPERTY LINE	
<b>P.OB</b> . ●D.S. (( (E) ☆	POINT OF BEGINNING EXISTING DOWNSPOUT EXISTING GUY ANCHOR EXISTING ELECTRIC METER EXISTING LIGHTPOLE			
	N01°42'00"E ALONG THE N e No.: 73064, Effective Do			
IAPPED USING FIELD OBS	SEWER, SANITARY SEWER SERVATIONS AND RECORDED E TO THE COMPLETENESS,	) DOCUMENTS PROVIDE	D BY THE CLIENT, NO	
. FLOOD ZONE DESIGNA UBJECT PARCEL IS LOCA .2% ANNUAL CHANCE FL	TED IN FLOOD PLAIN ZONE	ER 26161C, PANEL 02	0 TO BE OUTSIDE OF THE 61E OF THE FEDERAL FLOOD	
. ZONING-SUBJECT PAP	RCEL IS ZONED R-4B (MUL	TI-FAMILY DWELLING D	DISTRICT)	Duntry of D
MINIMUM USABLE OPEN S IN PERCENTAGE OF LOT 55%		NIT (SQ FT) 35, PARK	MAXIMUM HEIGHT FT. OR 45 FOR BUILDINGS WITH (ING AT OR BELOW AT LEAST	ALAIR & DIAMAE
		3	5% OF THE BUILDING	
REQUIRED SETBACK (FT.) MINIMUM FRONT(A)(B)	) MAXIMUM MINIMUM FRONT SIDE	MINIMUM REAR	HORIZONTAL DISTANCE BETWEEN BLDGS AT LEAST	
15	40 12	30	20	
MINIMUM GROSS LOT DIM AREA (SQ. FT.)		MAXIMUM DWELLIN	<b>C</b>	
	WIDTH (FT.)	UNITS PER ACRE		50UTHE
	120	10		
14,000 . THERE WAS NO OBSE	120 RVED EVIDENCE OF CURRENT THE DATE OF THE FIELD		RK, BUILDING CONSTRUCTION	
14,000 . THERE WAS NO OBSE R BUILDING ADDITIONS A . THERE WAS NO OBSER	RVED EVIDENCE OF CURREN AT THE DATE OF THE FIELD VED EVIDENCE OF SITE US	WORK.	RK, BUILDING CONSTRUCTION DUMP, SUMP OR SANITARY	
14,000 . THERE WAS NO OBSE R BUILDING ADDITIONS A . THERE WAS NO OBSER ANDFILL AT THE DATE O . THERE WAS NO OBSER	RVED EVIDENCE OF CURREN AT THE DATE OF THE FIELD VED EVIDENCE OF SITE US OF THE FIELD WORK.	WORK.		
14,000 . THERE WAS NO OBSE R BUILDING ADDITIONS A . THERE WAS NO OBSER ANDFILL AT THE DATE O . THERE WAS NO OBSER T THE DATE OF THE FIE . THERE WAS NO OBSER	RVED EVIDENCE OF CURREN AT THE DATE OF THE FIELD VED EVIDENCE OF SITE US F THE FIELD WORK. VED EVIDENCE OF RECENT LD WORK.	WORK. E AS A SOLID WASTE STREET OR SIDEWALK ANY OFFSITE EASEME	DUMP, SUMP OR SANITARY CONSTRUCTION OR REPAIRS	
14,000 . THERE WAS NO OBSE R BUILDING ADDITIONS A . THERE WAS NO OBSER ANDFILL AT THE DATE O . THERE WAS NO OBSER T THE DATE OF THE FIE . THERE WAS NO OBSER ITLE COMMITMENT BENEF	RVED EVIDENCE OF CURREN AT THE DATE OF THE FIELD VED EVIDENCE OF SITE US F THE FIELD WORK. VED EVIDENCE OF RECENT LD WORK. VED IMPROVEMENTS WITHIN ITING THE SURVEYED PROF	WORK. E AS A SOLID WASTE STREET OR SIDEWALK ANY OFFSITE EASEME ERTY AT THE DATE OF SUBJECT PROPERTY A	DUMP, SUMP OR SANITARY CONSTRUCTION OR REPAIRS	
14,000 THERE WAS NO OBSE BUILDING ADDITIONS A THERE WAS NO OBSER ANDFILL AT THE DATE O THERE WAS NO OBSER T THE DATE OF THE FIE THERE WAS NO OBSER ITLE COMMITMENT BENEF NO APPARENT WETLAN ND WILDLIFE SERVICE NA	RVED EVIDENCE OF CURREN AT THE DATE OF THE FIELD VED EVIDENCE OF SITE US OF THE FIELD WORK. VED EVIDENCE OF RECENT LD WORK. VED IMPROVEMENTS WITHIN ITING THE SURVEYED PROF DS ARE LOCATED ON THE	WORK. E AS A SOLID WASTE STREET OR SIDEWALK ANY OFFSITE EASEME ERTY AT THE DATE OF SUBJECT PROPERTY A	DUMP, SUMP OR SANITARY CONSTRUCTION OR REPAIRS INTS IDENTIFIED IN PROVIDED THE FIELD WORK.	
14,000 THERE WAS NO OBSE BUILDING ADDITIONS A THERE WAS NO OBSER ANDFILL AT THE DATE O THERE WAS NO OBSER THE DATE OF THE FIE THERE WAS NO OBSER THERE WAS NO OBSER THERE WAS NO OBSER	RVED EVIDENCE OF CURREN AT THE DATE OF THE FIELD VED EVIDENCE OF SITE US OF THE FIELD WORK. VED EVIDENCE OF RECENT LD WORK. VED IMPROVEMENTS WITHIN ITING THE SURVEYED PROF DS ARE LOCATED ON THE ATIONAL WETLANDS INVENTO	WORK. E AS A SOLID WASTE STREET OR SIDEWALK ANY OFFSITE EASEME ERTY AT THE DATE OF SUBJECT PROPERTY A	DUMP, SUMP OR SANITARY CONSTRUCTION OR REPAIRS INTS IDENTIFIED IN PROVIDED THE FIELD WORK.	
14,000 THERE WAS NO OBSE BUILDING ADDITIONS A THERE WAS NO OBSER ANDFILL AT THE DATE O THERE WAS NO OBSER THE DATE OF THE FIE THE DATE OF THE FIE THERE WAS NO OBSER THERE WAS NO OBSER THE COMMITMENT BENEF	RVED EVIDENCE OF CURREN AT THE DATE OF THE FIELD VED EVIDENCE OF SITE US OF THE FIELD WORK. VED EVIDENCE OF RECENT LD WORK. VED IMPROVEMENTS WITHIN ITING THE SURVEYED PROF DS ARE LOCATED ON THE ATIONAL WETLANDS INVENTO	WORK. E AS A SOLID WASTE STREET OR SIDEWALK ANY OFFSITE EASEME ERTY AT THE DATE OF SUBJECT PROPERTY A	DUMP, SUMP OR SANITARY CONSTRUCTION OR REPAIRS INTS IDENTIFIED IN PROVIDED THE FIELD WORK.	

COPYRIGHT © 2013 ATWELL NO REPRODUCTION SHALL BE MADE WITHOUT THE PRIOR WRITTEN CONSENT OF ATWELL

Call before you alg. RESPONSIBLE FOR ANY AND ALL DAMAGES WHICH MIGHT BE OCCASIONED BY THE CONTRACTOR'S FAILURE TO EXACTLY LOCATE AND PRESERVE ANY AND ALL UNDERGROUND UTILITIES.



**ABSOLUTE TITLE, INC.** 

2875 W. Liberty Rd. Ann Arbor, MI 48103 ph. (734) 662-1050/fax (734) 662-3608

# **INVOICE**

Date: February 27, 2013

To: Ann Arbor Housing Commission

Attn: Jennifer Hall

Re: City of Ann Arbor 1504-1506 Broadway Street

Title Search

\$150.00

File No.: 73064

-----

# **INVOICE**

Date: February 27, 2013

File No.: 73064

To: Ann Arbor Housing Commission

Attn: Jennifer Hall

Re: City of Ann Arbor 1504-1506 Broadway Street

Title Search

\$150.00

# TITLE SEARCH ISSUED BY ABSOLUTE TITLE, INC.

File No.: 73064

#### **SCHEDULE A**

- 1. Effective Date: December 10, 2012 at 5:00 P.M.
- 2. Policy or Policies to be issued: 2006 ALTA Owner's Policy

Amount NONE

Proposed Insured: NONE

3. The estate or interest in the land described or referred to in the Search and covered herein is FEE SIMPLE and is at the effective date hereof vested in:

#### City of Ann Arbor, a Michigan Municipal Corporation

4. The land referred to in this Search is situated in the City of Ann Arbor, Washtenaw County, Michigan, and is described as follows:

Lots 66 and 67, according to the Plat of Traver's Addition to the Village (now City) of Ann Arbor, recorded in Liber L of Deeds, Page 36, Washtenaw County Records, also, commencing at the South <sup>1</sup>/<sub>4</sub> corner of Section 21, T2S, R6E, City of Ann Arbor, Washtenaw County, Michigan; thence along the North and South <sup>1</sup>/<sub>4</sub> line of the Section North 1°42' East 1879.23 feet for a Place of Beginning; thence North 75°40'00" West 236.58 feet; thence along the Southeasterly line of Traver's Addition to the City of Ann Arbor, as recorded in Liber L of Deeds, Page 36, Washtenaw County Records, North 57°54' East 267.0 feet to the southeast corner of Lot 67 of Traver's Addition; thence South 32°02'30" East 154.80 feet; thence South 57°54' West 92.68 feet; thence along the North and South <sup>1</sup>/<sub>4</sub> line of the Section South 1°42' West 20.0 feet to the Place of Beginning, being a part of Section 21.

1504-1506 Broadway Street

Due to the limited nature of the search, liability for inaccuracies or errors in the search is limited to refund of the search fee actually paid.

Absolute Title, Inc.

By: CSR

Authorized Signatory Phone 662-1050 Fax 662-3608

Absolute Title, Inc. File No.: **73064** 

٠

#### **SCHEDULE B - SECTION 1**

#### REQUIREMENTS

The following are the requirements to be complied with:

- 1. Record deed from City of Ann Arbor, a Michigan Municipal Corporation to party to be insured.
- 2. Submit resolution of the City Council of City of Ann Arbor, a Michigan Municipal Corporation, authorizing the execution of the deed.
- 3. 2012 winter taxes exempt.
  2012 summer taxes exempt.
  All previous years taxes paid.
  Special Assessments: None
  Tax I.D. No. 09-09-21-302-001
  Requirements: None.

Absolute Title, Inc. File No.: **73064** 

#### **SCHEDULE B - SECTION II**

#### **EXCEPTIONS**

Schedule B of the policy or policies to be issued will contain exceptions to the following matters unless the same are disposed of to the satisfaction of the Company.

- 1. Standard exceptions set forth on the inside back cover.
- 2. Defects, liens, encumbrances, adverse claims or other matters, if any, created, first appearing in the public records or attaching subsequent to the effective date hereof but prior to the date the proposed Insured acquires for value of record the estate or interest or mortgage thereon covered by this Commitment.
- 3. Liens for any tax and/or assessment which become due and payable on or after the effective date of this Commitment.
- 4. Broadway Historic District Ordinance, as recorded in Liber 4822, Page 697, Washtenaw County Records.

WANYLAND, HILLER MCCOPMICK & BARNETT ALLORNEYS AT LAN BUS CITY CAN AN BUILDING N ANDOR MICHIGAN MAN 203 PARE LIVER 1269 INCE 638 AFFTDAVIT TO CLEAR TITLE OF LAND STATE OF MICHIGAN) COUNTY OF WASHTENAW) SS. Now comes J. J. Hiller who after being duly sworn says: 1. That he is an attorney in general practice in the City of Ann Arbor; 2. That he is personally acquainted with Dwaine V. Lighthammer, and that he knows that the Dwaine V. Lighthammer and D. V. Lighthammer referred to in the chain of title in the below described property are one and the same person; :; 3. That this Affidavit is given to clear title to the ED 1 1 EQC 10 following described property: Lots 66 and 67, according to the Plat of Traver! Addition to the Village (new City) of Ann Arbor, Washtenaw and State of Michigan as County of Recorded in Liber L of Deeds, Page 36, Washtenaw Recorded in Liber L of Deeds, Page 30, Washtenaw County Pecords. Also, commencing at the South 1/4 corner of Section 21, Town 2 South, Range 5 East, City of Ann Arbor, Washtenaw County, Michigan; thence along the North and South 1/4 line of said Section, North 1º 42' East 1879.23 feet for a Place of Beginning; thence North 75° 40' 00" Wast, 236.56 fact; thence along the Southeasterly line of Traver' Addition to the City of Ann Arbor. as Recorded in O Φ RECEIVED J. FOR RECORD N fact; thence along the Southeasterly line of iraver Addition to the City of Ann Arbor, as Recorded in Liber L, Page 36, Washtenaw County Records, North 57° 54' Last 267.0 feet to the Southeast corner of Lot 67 of said Traver's Addition; thence South 32° 02' 30" East 154.80 feet; thence South 37° 54' West 92.66 feet; thence along the North and Soth' 1/4 line of said Section South 1° 42' West 20.0 feet to the Place of Bactioning being a part of said Section Dec 5 2 06 PX "58 6) w PATRICIA REWKIRK HARDY C REGISTER OF DEEDS WASHTENAW COUNTT.NICH. N 4 the Place of Beginning, being a part of said Section 21. 4. Futher Deponent Sayeth Not: П **TRAVERIS** 5. HYLLER Subscribed and sworn to before me a Notary Public for Washtenaw County, Michigan, this Studay of December, 1958. Notary Public Linda E. Wolf, Notary Public Vashtenaw County, Michigan My Commission Expires: May 21, 1971. 641 rested すっテ Hiller 400 GTY CEPTER BUD HON ADBOR, MI 8, 77 108 1 WT12 

1247-277 4 WARRANTY DEED STATUTORY PORM BER 2 2 . 1 ENOW ALL MEN BY THESE PRESENTE: The Gordon W. Schott and Betty E.Schott, his wife, and D. V. Lightharmer and Mary J. Lighthammer, his wife, 335 E. Huron, Ann Arbor, Michigan, -----. the City of Ann Arbor, a Michigan Municipal Corporation BOR el pentatice addees is 100 H. Fifth Ave., Ann Arbor, Kichigan the following smoothed promises diversed is the City of Ann Arbor Commy of Washtenaw and Store of Michagan new;: Lots 66 and 67 according to the plat of Traver's Addition to the Village (now City) of Ann Arbor, County of Washtenaw and Store of Michigan as recorded in Liber L of Deeds, page 36, Washtenaw County Records Also, commencing at the south ‡ corner Section 21, Town 2 South, Range 6 North and South ‡ line of said section, North 10 42' East 1879.23 feet for a Place of Beginning; thence north 75° 40' 00" west, 236.56 feet; thence along the southeasterly line of Traver's Addition to the City South Arbor as recorded in Liber L, page 36, Washtenaw County Records North 57° 54' East, 267.0 feet to the southeast corner of Lot 67 of said Traver's Addition; thence south 32° 02' 30" east 154.80 feet; ž **BINCE** Ô 5-1968 er the son of Two Hundred Forty-Eight Thousand Pive Hundred, G Ō CONTINUOUBLY Ó I D-S r vs'ushie considerations abject to essements and restrictions of record. TRANSFERG thence south 57°541 west 92.68 feet; thence along the north and south 2 line of said section south 1° 42' west 20.0 feet to the OPERATED place of beginning, being a part of said Section 21. 1968 day of June 4th Dated this ₹ 214 منك م مله مز ک COMPANY Unanna v theffmen 7047 don Schot Virginia v. Huliman RECEIVED AND TITLE FOR RECORD Betty chot Jun 5 | 54 PH '68 Humm WITHIC'S HERKIRK MARDY REGISTER OF DEEDS WASHTERAW COUNTY, MICH D. :hammer Joanne Tucker URTON ABBTRACT Lightermer STATE OF MICHIGAN Ż County or Washtensw th 36 12 4 June Gordon W. Schott, Betty E. Schott, D. V.Lighthanmer and Mary J. Lighthammer to be the o d the same as their (mage) Notary Public Joanne Tucker County, Michiga Washtenaw 1969. October 21, My Commission expires City Treasurer's Cartificate County Treesard's Contineets MICHECAN STELLER LA -----4 \$00 ŵ 10012 ~ Dept of 23/12 3.35 Te di. D Destroid by: D. V. Lighthanner Bestness address: 335 E. Huron Ann Arbor, Michigan munded reports to U. 1. Rev. Sta a \*See note ve P.A. 1963, No.150, on ve LEER 1247 FAGE 277

L: 4822 P: 697 5989404 MIS 12/21/2010 10:55 AM Total Pages: 13 Lawrence Kestenbaum, Washtenaw Co



#### BROADWAY HISTORIC DISTRICT ORDINANCE, CITY OF ANN ARBOR

#### **ORDINANCE NO. ORD-08-14**

First Reading : April 7, 2008 Public Hearing : April 21, 2008

1

Approved: April 21, 2008 Published: April 27, 2008 Effective: May 7, 2008

AN ORDINANCE TO AMEND THE CODE OF THE CITY OF ANN ARBOR BY ADDING A NEW SECTION WHICH SHALL BE DESIGNATED AS SECTION 8:425.14 OF CHAPTER 103 (HISTORIC PRESERVATION) OF TITLE VIII OF SAID CODE TO ESTABLISH THE BROADWAY HISTORIC DISTRICT.

The City of Ann Arbor ordains:

<u>Section 1</u>. That Chapter 103 of Title VIII of the Code of the City of Ann Arbor be amended by adding Section 8:425.14 to create the Broadway Historic District to read as follows:

#### 8:425.14. Broadway Historic District.

The boundaries of the Broadway Historic District are as shown on the map on file in the office of the city clerk which is incorporated into and made a part of this chapter, and is comprised of the following described area:

Commencing at the Northwesterly boundary corner of Lot 63, Assessor's Plat No. 48, as recorded in Liber 16 of Plats, Page 55-57, City of Ann Arbor, County of Washtenaw, State of Michigan, commonly known as 703 Moore Street; thence Northeasterly along the northern boundary of said Lot 63; continue Southeasterly to the NW corner of Lot 34, Assessor's Plat No. 48, commonly known as 1127 Traver Street; continue Northeasterly along the Northwesterly boundary line of Lots 35, 36, 37 and 38 of Assessor's Plat No. 48, more commonly and respectively known as 1131, 1137, 1141-43 and 1147 Traver Street; continue Easterly along the northern boundary of said Lot 38; continue Northeasterly to the SW boundary corner of Lot 39 of Assessor's Plat No. 48, commonly known as 1205 Traver Street; continue Westerly along the southern boundary of said Lot 39; continue Northeasterly along the Northwesterly boundary line of Lots 39, 40, 41, 42, and 43 of Assessor's Plat No. 48, more commonly and

Time Submitted for Recording Date <u>2</u>-21 20<u>U</u> Time<u>10</u>.4 9 Lawrence Kestenbaum AM Washtenaw County Clerk/Register Time Submitted for Recording Date 12-1 1 20/0 Time 1:59 AH Lawrence Kestenbaum Washtenaw County Clerk/Register 5989404 L: 4822 P: 697 MIS 12/21/2010 10:56 AM Page 2 of 13

respectively known as 1211, 1219, 1223, and 1229 Traver Street; continue Southeasterly along the northern boundary of said Lot 43 to the SW boundary corner of Lot 44 of Assessor's Plat No. 48, described and commonly known as 1321 Traver Street: continue Northeasterly along the west boundary line of Lot 44 and west boundary line of that part of Lot 45 of Assessor's Plat No. 48, now described and commonly known as 1341 Traver Street; continue Southeasterly along the N-S boundary line of said Lot 45; continue Southwesterly along the eastern boundary line of said Lot 45: continue Southeasterly sixty six feet, more or less, across Traver Street to the northeast boundary corner of Lot 26 of Assessor's Plat No. 48 now described and commonly known as 1326 Traver Street; continue Southeasterly along the north boundary line of said Lot 26 to a point southeasterly, crossing a 50 foot wide RailRoad ROW, to the northeast boundary line of Plymouth Parkway Park more fully described as Lot 33 Assessor's Plat No. 48 excepting beginning at SE corner Lot 32 then North 14 Degrees 30 Minutes East 66 feet then North 75 Degrees 30 Minutes West 33 feet then North 14 Degrees 30 Minutes East 86.15 feet then South 75 Degrees 30 Minutes East 29.78 feet then South 10 Degrees 27 then South 34 Degrees 35 Minutes West 62.90 feet then North 89 Degrees 01 Minutes 39 Seconds West 37.26 feet to the Point of Beginning; to a point which crosses a 90 foot wide Plymouth Road ROW; continue Northeasterly along said boundary line: continue Southeasterly along the east boundary line of Plymouth Parkway Park; continue Southeasterly along the northern boundary line of Plymouth Parkway Park to the NE boundary corner of said park and commencing southwesterly to the northeasterly corner of said Lot 9 now combined with Lot 8 of Traver Addition now described and commonly known as 1317 Jones Drive: continue Southeasterly along the northeastern boundary line of said part of Lot 9; continue Southeasterly across Jones Drive (45 foot wide ROW) to the NW corner Lot 41 Traver Addition continuing northeasterly along Lot 40 and the southwest part of Lot 39 Traver Addition, now described and commonly known as 1327 Broadway Street; continue northeasterly along the northwestern boundary of the NW part of Lot 39, and Lots 38, 37, 36, 35, 34, 33, 34, 31, 30, and 29 of Traver Addition, more commonly and respectively described as 1327, 1407, 1411, 1417-19, 1423, 1427, 1435, 1441, and 1447 Broadway Street; continue Southeasterly along the northeastern boundary of that part of Lot 29 and 30 Traver Addition now described and commonly known as 1447 Broadway Street, to the NW corner of that part of Lot 28 and 27 Traver Addition now described and commonly known as 1501 Broadway Street: continue Northeasterly along the northwestern boundary line of said part of Lot 27; continue Northwesterly along the southern boundary of that part of Lot 27 and Lot 26 now described and commonly known as 1509 Broadway Street; continue Northeasterly along the northwestern boundary of said part of Lot 27 and Lot 26; continue Southeasterly along the northeastern boundary of said part of Lot 26; continue Northeasterly along the northwestern boundary line of said part of Lot 26 Traver's First Addition now described and commonly known as 1517 Broadway Street; continue Northeasterly along the northwestern boundary line of the parcels now commonly known as 1525, 1529, and 1533 Broadway Street more fully described as: Commencing at the intersection of the North & South 1/4 line and Northwest line of Broadway Street, then Northeast 94.3 feet along Broadway Street for the Point of Beginning, then Deflect 90 Degrees 53 Minutes Left 110 feet then Deflect 90 Degrees 53 Minutes Right 75 feet then deflect 89 Degrees

07 Minutes Right 110 feet then Southwest 75 feet along Broadway Street to the Point of Beginning Part of Section 21 T2S R6E: 1541 Broadway Street more fully described as: Commencing at the intersection of the North & South 1/4 line with the Northwest line of Broadway Street then Deflect 123 Degrees 45 Minutes Left 169.3 feet for Point of Beginning, then Deflect 90 Degrees 53 Minutes Left 110 feet then Deflect 90 Degrees 53 Minutes Right 68.85 feet then deflect 82 Degrees 07 Minutes 30 Seconds Right 110.8 feet then Southwest along the Northwest line of Broadway Street 81.4 feet to the Point of Beginning Part of Section 21 T2S R6E; 1549 Broadway Street more fully described as: Commencing at the intersection of the East and West 1/4 line and the Northwestern Line of Broadway Street then Southwest 425.96 feet along Broadway Street for the Point of Beginning, then Northeast 45.5 feet along Broadway Street then Northwest 130.9 feet at a right angle then Southwest 62.56 feet parallel to Broadway Street then Southeast 132 feet to the Point of Beginning, Part of Section 21 T2S R6E; and 1553 Broadway Street more fully described as: Commencing at the intersection of the Northwest line of Broadway Street and the East & West 1/4 line then Southwest 326.96 feet on the Northwest line for the Point of Beginning then Southwest 53.5 feet along Broadway Street then Northwest 130.9 feet at a right angle and then Northeast 36.44 feet parallel to Broadway Street then Southeast 132 feet to the Point of Beginning, Part of Section 21 T2S R6E ; continue Northwesterly along the southwestern boundary line of the parcel now commonly known as 1601 Broadway Street more fully described as: Commencing at the intersection of the East & West ¼ line and Northwest line of Broadway Street then Southwest along Broadway 75 feet for Point of Beginning then deflect 90 Degrees Right 132 feet then deflect 90 Degrees Left 142.66 feet then West 158.14 feet in East & West 1/2 line then Deflect 51 Degrees 09 Minutes 30 Seconds Left 218.82 feet then deflect 82 Degrees 34 Minutes 30 Seconds Left 251.4 feet to the Point of Beginning, Part of Section 21 T2S R6E; continue Northeasterly along the northeast boundary line of said parcel; continue Northeasterly along the northwestern boundary line of the parcel now commonly known as 1611 Broadway Street and more fully described as: Beginning at the Intersection of the East & West 1/4 line & Northwest line of Broadway Street then Southwest 75 feet along Broadway then Northwest 132 feet at right angle then Northeast 75 feet parallel to Broadway then Southeast 132 feet to Point of Beginning, part of Section 21 T2S R6E; continue Southeasterly along the northeastern boundary line of said parcel to the north line of Broadway Street (60 foot wide ROW); continue along the northwesterly line of Broadway Street, crossing Laird Street (60 foot wide ROW) to the southeast corner of the parcel now commonly known as 1643 Broadway Street and more fully described as: Commencing at the intersection of the East & West ¼ line of Section 21 and Northwest line of Broadway Street then Northeast 226 feet along Broadway for Point of Beginning then Northeast 80 feet along Broadway then Northwest 165 feet at right angles then Southwest 80 feet parallel to Broadway then Southeast 165 feet to the Point of Beginning part of Section 21 T2S R6E; continue Northwesterly along the southwestern boundary line of said parcel; continue Northeasterly along the northeastern boundary line of said parcel and the parcels now commonly known as 1647 Broadway Street and more fully described as: Part of the Northeast 1/4 Section 21 T2S R6E, Beginning at the Southeast corner of Lot 1 Fair Acres then South 33 Degrees 34 Minutes East 167 feet then North 56 Degrees East 85.21 feet then Northwest Deflect 89 Degrees 15 Minutes

Left 167 feet then South 55 Degrees 47 Minutes 30 Seconds West 87.37 feet to the Point of Beginning: 1651 Broadway Street and more fully described as: Part of the Northeast 1/4 Section 21 T2S R6E, Beginning at the Southeast corner of Lot 4 Fair Acres then South 33 Degrees 34 Minutes East 167 feet then South 56 Degrees West 74 feet then Northwest 167 feet to a point in the Southeast line of Fair Acres South 55 Degrees 47 Minutes 30 Seconds West 74 feet from the Point of Beginning, then North 55 Degrees 47 Minutes 30 Seconds East 74 feet to the Point of Beginning; 1653 Broadway Street and more fully described as: Commencing at the intersection of the East Line Southwest 1/4 of northeast 1/4 and Northwest line of Broadway Street then Southwest 363.13 feet along Broadway for the Point of Beginning then Northwest 132 feet at a right angle then Southwest 86 feet parallel to Broadway Street then Southeast 132 feet then Northeast 86 feet along Broadway Street to the Point of Beginning, part of Section 21 T2S R6E: 1667 Broadway Street and more fully described as: Commencing at the intersection of the East Line of Southwest 1/4 of Northeast 1/4 and Northwest line of Broadway Street then Southwest 293.13 feet in Northwest line for the Point of Beginning then Southwest 70 feet along Broadway Street then Northwest 132 feet at a right angle then Northeast 70 feet parallel to Broadway Street then Southeast 132 feet to the Point of Beginning, part of Section 21 T2S R6E; 1673 Broadway Street and more fully described as: Commencing at the intersection of the centerline of Broadway Street and the North and South half quarter line then Southwest in the centerline of Broadway Street 104.4 feet then Northwest at a right angle 33 feet for the Point of Beginning then Southwest along Broadway Street 166.59 feet then deflect 90 Degrees 44 Minutes 30 Seconds right 132.13 feet then deflect 89 Degrees 54 Minutes right 0.68 feet then deflect 56 Degrees 56 Minutes left 15.52 feet then deflect 56 Degrees 17 Minutes 30 Seconds Right 155.38 feet then deflect 90 Degrees Right 145 feet to the Point of Beginning, part of Section 21 T2S R6E; and 1675-77 Broadway Street and more fully described as: Commencing at the intersection of the centerline of Broadway with North & South Half 1/4 line then Southwest in centerline of Broadway 19.4 feet then Northwest at a right angle 33 feet for the Point of Beginning then Southwest along Broadway 85 feet then Northwest at a right angle 145 feet then Northeast at a right angle 85 feet then Southeast at a right angle 145 to the Point of Beginning, part of Section 21 T2S, R6E, to the NE corner of said parcel; continue Southeasterly along the northeastern boundary line of said parcel to the SE corner of said parcel; continue Southwesterly along the northwesterly line of Broadway Street to the SW corner of said parcel; continue Southerly across Broadway Street (66 foot wide ROW) to the NE corner of the parcel now commonly known as 1674 Broadway Street and more fully described as: Part NE 1/4 & SE 1/4 Section 21, T2S, R6E, all that part of following described land which lies on the northwesterly side of line drawn perpendicular to southwesterly side of following property & distant 200 feet from centerline of Broadway measured along southwesterly side thereof & reserving a strip of land 30 feet wide along the Northeasterly side of the following described land, commencing at the East guarter post of Section 21, then South 0 Degrees 07 Minutes 30 Seconds East 412.46 feet, then South 87 Degrees 31 Minutes 30 Seconds West 862.52 feet, then South 88 Degrees 06 Minutes West 316.73 feet, Then North 0 Degrees 03 Minutes 30 Seconds East 181.50 feet for the Point of Beginning, then South 87 Degrees 23 Minutes West 80.86 feet, then North 28 Degrees 19 Minutes 30 Seconds West 593.25 feet to the centerline of Broadway Street, then

North 56 Degrees East 154.17 feet, then South 21 Degrees 15 Minutes 30 Seconds East 648.65 feet to the Point of Beginning, also excluding land in Ann Arbor Township; continue Southeasterly along said boundary line to the SE corner of said parcel; continue Southwesterly along the southeastern boundary line of said parcel to the SW corner of said parcel; continue along the southeastern boundary line of the parcel now commonly known as 1660 Broadway Street and more fully described as: Commencing at the South Line of Broadway Street and the West Line of the East 1/2 of the Northeast 1/4 then South 56 Degrees West 237.12 feet for the Point of Beginning then South 28 Degrees 19 Minutes 30 Seconds East 206.95 feet then South 55 Degrees 58 Minutes 30 Seconds West 99.46 feet then North 23 Degrees 50 Minutes West 209 feet then North 56 Degrees East 83.04 feet to the Point of Beginning part of the Northeast 1/4 Section 21 T2S R6E; continue Southwesterly along the southwestern boundary line to the SW corner of said parcel; continue Northwesterly to the NW corner of said parcel; continue Southwesterly along the south ROW line of Broadway Street to the NE corner of the parcel known as 1640 Broadway Street and more fully described as: Part of the Northeast 1/4 Section 21, T2S, R6E, commencing at the intersection of the Southeasterly line of Broadway Street and the West line of the East 1/2 of the Northeast 1/4 Section 21, then South 56 Degrees West 370.96 feet for the Point of Beginning, then continuing South 56 Degrees West 80.16 feet, then South 30 Degrees 54 Minutes East 160.23 feet, then North 56 Degrees East 60.16 feet, then North 23 Degrees 50 Minutes West 162.55 feet to the Point of Beginning; continue Southwesterly to the SE corner of said parcel; continue Southwesterly along the rear boundary line of said parcel; continue Southwesterly along the south boundary line of the parcels known as 1638 Broadway Street and more fully described as: Commencing at the intersection of the Southeast line of Broadway Street with the Northeast line of Cedar Bend Drive then North 56 Degrees East 507.5 feet for the Point of Beginning then South 34 Degrees East 160 feet then North 56 Degrees East 74.07 feet then North 30 Degrees 54 Minutes West 160.23 feet Then South 56 Degrees West 82.74 feet to the Point of Beginning, part of Section 21 T2S R6E; and 1636 Broadway Street and more fully described as: Commencing at the intersection of the centerline of Broadway Street with the North and South half ¼ line of the Northeast ¼ then South 56 Degrees West 556.1 feet then South 34 Degrees East 33 feet for the Point of Beginning then South 56 Degrees West 65 feet then South 34 Degrees East 160 feet then North 56 Degrees East 65 feet then North 34 Degrees West 160 feet to the Point of Beginning, part of Section 21 T2S R6E to the SW corner of said parcel; continue Northerly to the SE corner of the parcel known as 1628 Broadway Street and more fully described as: Commencing at the NE corner of Lot 67 of Traver's Addition; then North 56 Degrees 30 Minutes 00 Seconds East 890.40 feet for a Point of Beginning, then continue North 56 Degrees 30 Minutes 00 Seconds East 200 feet, then South 33 Degrees 30 Minutes 00 Seconds East 104.46 feet, then South 56 Degrees 30 Minutes 00 Seconds West 200 feet, then North 33 Degrees 30 Minutes 00 Seconds West 104.46 feet to the Point of Beginning, being part of the East half of Section 21, T2S, R6E, containing .48 Acres + or -, subject to any recorded easements; continue Southwesterly along the south boundary line of said parcel to said SW corner; continue Southerly to a point where the SW corner of the parcel known as 1628 Broadway Street intersects with the southeastern property line of the parcel known as 1612 Broadway Street and more fully described as: Commencing at the intersection of

5989404 L: 4822 P: 697 MIS 12/21/2010 10:56 AM Page 6 of 13

the Southeasterly line of Broadway Street and the Northeasterly line of Cedar Bend Drive, then Northeasterly 163.75 feet along the Southeasterly line of Broadway Street for the Point of Beginning, then deflect 90 Degrees 11 Minutes to the right 160 feet, then Northeasterly 79.28 feet parallel to Broadway, then Northwesterly 160 feet, then Southwesterly 78.75 feet along Broadway Street to the Point of Beginning, part of Section 21, T 2 S, R 6 E; continue Southerly along the eastern boundary line of said parcel; continue Southeasterly along the rear property lines of the parcels known as 1530 Cedar Bend Drive and more fully described as: Commencing at the intersection of the Southeast line of Broadway Street and the Northeast line of Cedar Bend Drive then Southwest 160 feet along Cedar Bend Drive for the Point of Beginning then deflect 90 Degrees 22 Minutes 30 Seconds felt 243.56 feet then deflect 90 Degrees right 80 feet then Southwest 244.08 feet to Cedar Bend Drive then Northwest 80 feet to the Point of Beginning, part of Section 21 T2S R6E; 1520 Cedar Bend Drive and more fully described as: Commencing at the intersection of the Southeast line of Broadway Street and the Northeast line of Cedar Bend Drive then Southeast 240 feet along Cedar Bend Drive for the Point of Beginning the deflect 90 Degrees 22 Minutes 30 Seconds left 244.08 feet then deflect 90 degrees right 80 feet then Southwest 244.6 feet then Northwest 80 feet along Cedar Bend Drive to the Point of Beginning, part of Section 21 T2S R6E: 1510 Cedar Bend Drive and more fully described as: Commencing at the intersection of the Southeast line of Broadway Street and the Northeast line of Cedar Bend Drive then Southeast 320 feet along Cedar Bend Drive for the Point of Beginning then deflect 90 Degrees 22 Minutes 30 Second left 244.6 feet then deflect 90 Degrees right 80 feet then Southwest 245.12 feet then Northwest 80 feet along Cedar Bend Drive to the Point of Beginning, part of Section 21 T2S R6E; and 1500 Cedar Bend Drive and more fully described as: Part of the Southeast 1/4 Section 21, T2S, R6E, Described as commencing at the intersection of the South line of Broadway Street and the East line of Cedar Bend Drive then Southeast 400 feet for the Point of Beginning, then deflect 90 Degrees 22 Minutes 30 Seconds left 245.12 feet, then deflect 90 Degrees right 138.5 feet, then deflect 127 Degrees 44 Minutes right 50.1 feet, then deflect 89 Degrees 58 Minutes left 83.3 feet in an arc of a circular curve right radius 70.69 feet, center angle 50 Degrees 21 Minutes 30 Seconds to a point, then West along the tangent of a curve above 70.88 feet, then deflect 39 Degrees 57 Minutes right 115.71 feet to the Point of Beginning; and where the SE corner of 1500 Cedar Bend Drive meets the northern boundary line of Cedar Bend Drive continue Southwesterly along the north ROW line of Cedar Bend Drive also known as 1500 Cedar Bend Drive; continue Northwesterly along the east ROW line of Cedar Bend Drive to include the parcels known as 1500, 1510, 1520, 1530, 1540 Cedar Bend Drive and with 1540 Cedar Bend Drive more fully described as: Beginning at a point in the Northeast line of Cedar Bend Drive 80 feet Southeast of Broadway Street then Northeast parallel with Broadway Street 164.01 feet then Southeast parallel with Cedar Bend Drive 80 feet Southwest 164.28 feet to Cedar Bend Drive then Northwest 80 feet to the Point of Beginning, part of Section 21 T2S R6E; and 1550 Cedar Bend Drive and more fully described as: Beginning at the intersection of the South line of Broadway Street and the East line of Cedar Bend Drive then Southeast 80 feet along Cedar Bend Drive then Northeast 164.01 feet parallel to Broadway Street then Northwest 80 feet then Southwest 163.75 feet along the South line of Broadway Street to the Point of

Beginning, part of Section 21 T2S R6E; to the NW corner of 1550 Cedar Bend Drive: continue Southwesterly along the south ROW line of Broadway Street to the NE corner of the parcel known as 1548 Broadway Street and more fully described as: Commencing at the intersection of the Southeast line of Broadway Street and the Center line of Cedar Bend Drive then Southwest 90 feet along Broadway Street for the Point of Beginning then Southeast 160 feet parallel to Cedar Bend Drive then Southwest 112 feet parallel to Broadway then Northwest 160 feet then Northeast 112 feet along Broadway Street to the Point of Beginning, part of Section 21 T2S R6E: continue Southeasterly along the eastern boundary line of said parcel to the SE corner of said parcel: continue Southwesterly along the rear boundary line of said parcel to the SW corner of said parcel where it intersects with the northeastern boundary line of 1540 Broadway Street and more fully described as: Commencing at the intersection of the North and South 1/4 line and the Center line of Broadway Street then Northeast 107.83 feet along the center line for the Point of Beginning then continuing Northeast 192.63 feet then deflect 90 Degrees 22 Minutes 30 Seconds right 233 feet then deflect 89 Degrees 37 Minutes 30 Seconds right 190.15 feet then deflect 89 Degrees 46 Minutes right 233 feet to the Point of Beginning excluding the Northwest 33 feet part of the West 1/2 Southeast 1/4 Section 21 T2S R6E; continue Southeasterly along the eastern boundary line of said parcel; continue Southeasterly along the northeastern boundary line of the parcel known as 1544 Broadway Street (vacant) and more fully described as: Commencing at the intersection of the North and South 1/4 line and the center line of Broadway Street then Northeast 300.46 feet along the center line then deflect 90 Degrees 22 Minutes 30 Seconds right 233 feet for the Point of Beginning then deflect 89 Degrees 37 Minutes 30 Seconds right 190.15 feet then deflect 90 Degrees 14 Minutes left 236 feet the Northeast 187.71 feet parallel to Broadway Street then Northwest 236 feet to the Point of Beginning, part of the West 1/2 Southeast 1/4 Section 21 T2S R6E; to the SE corner of said parcel; continue Southwesterly along the southeastern boundary line of said parcel to the SW corner of said parcel; continue Northwesterly along said parcel to a point where said parcel intersects with the SE corner which is also the southern property line of the parcel known as 1510-20 Broadway Street and more fully described as: Beginning at the NE corner of Lot 67 Traver Addition then Northeast 228 feet in South line of Broadway Street then Southeast 295 feet then Southwest 228.26 feet then Northwest 286.8 feet, part of Section 21 T2S R6E; continue Southwesterly along the rear boundary line of said parcel: continue Southwesterly along the rear boundary lines of the parcels known as 1504 to 1508 Broadway Street and more fully described as: Lots 66 and 67 Traver Addition also Commencing at the South 1/4 corner Section 21 then along the North and South 1/4 line North 1 Degree 42 Minutes East 1879.23 feet for the Point of Beginning then North 75 Degrees 40 Minutes West 236.58 feet then North 57 Degrees 54 Minutes East 267 feet then South 32 Degrees 02 Minutes 30 Seconds East 154.8 feet then South 57 Degrees 54 Minutes West 92.68 feet then South 1 Degree 42 Minutes West 20 feet to the Point of Beginning, part of Section 21 T2S R6E; to a point on the diagonal of said parcel; continue Northwesterly to the SW corner of Lot 64 Traver Addition and more commonly known as 1440 Broadway Street to include said parcel and Lot 65 Traver Addition and more commonly known as 1448 Broadway Street; continue Southwesterly along the rear boundary line of the parcel known as 1430-32 Broadway Street more fully

described as: The Northeasterly 16 1/2 feet of Lot 62 and all of Lot 63. Travers Addition; continue Southwesterly along the rear boundary line of the parcel known as 1426 Broadway Street and more fully described as: Southwest 49.5 feet Lot 62 Traver Addition; to the SW corner of said parcel at a point where it intersects with the NE boundary line of the parcel known as 1418 Broadway Street and more fully described as: Northeast 1/2 of Lot 59 and all of Lot 60 & South 56 feet of Lot 61 Traver Addition, also Beginning at the center of the Southeast line of Lot 59 Traver Addition then Northeast along the line of said Addition 165 feet to the Southeast line of Lot 61 then Southeast at right angle 28.28 feet then Southwest to a point in the line of the centerline of Lot 59 extended and 58.74 feet Southeast of the starting point then Northwest 58.74 feet to the Point of Beginning, Part of Section 21 T2S R6E; to include the parcel known as 1422-24 Broadway Street and more fully described as: Lot 61 excluding the South 56 feet. Traver Addition: continue Southerly along the southeastern boundary line of the parcel known as 1418 Broadway Street to the SE corner of said parcel; continue Southwesterly along the rear boundary lines of the parcels known as 1418 Broadway Street; 1410 Broadway Street and more fully described as: Northeast 11 feet Lot 58 & Southwest 1/2 Lot 59 Traver Addition also, Beginning at the intersection of the mid line of Lot 59 with the South boundary line of Lot 59 then South 36 Degrees East 58.74 feet then South 41 Degrees 30 Minutes West to a point that intersects an extension line 11 feet Southwest of and parallel to the Southwest line of Lot 59 then Northwest on Southwest line to South line Traver Addition then Northeast along the South boundary line of Traver Addition to the Point of Beginning, part of Section 21 T2S R6E; 1404 Broadway Street and more fully described as: Northeast 2 feet 3 inches of Northwest 92 feet of Lot 57 and the Southwest 55 feet of Lot 58 Traver Addition also, beginning at the SE corner of Lot 57 then South 36 Degrees East 75.74 feet Then North 44 Degrees East 41.65 feet then North 41 Degrees 30 Minutes East to a point on a line parallel to and 11 feet West of the East line of Lot 58 then North 36 Degrees West on this line to the South line of Lot 58 then Southwest to the Point of Beginning, part of Section T2S R6E: 1400 Broadway Street and more fully described as: Northeast 1/2 of Lot 57 excluding the Northeast 2 feet 3 inches of the Northwest 92 feet Traver Addition also. Beginning at the SE corner of Lot 57, then South 36 Degrees East 75.74 feet then South 44 Degrees West 33.59 feet then North 36 Degrees West 82.5 feet then Northeast on the South line of Lot 57 33 feet to the Point of Beginning, part of Section 21 T2S R6E; 1328 Broadway Street and more fully described as: Part of Lots 56 & 57, commencing at the Southeast line of Broadway at the corner common to Lots 55 and 56 then North 54 Degrees 07 Minutes East 92 feet for the Point of Beginning then North 54 Degrees 07 Minutes East 40 feet then South 35 Degrees 53 Minutes East 229 feet then South 54 Degrees 07 Minutes West 40 feet then North 35 Degrees 53 Minutes West 229 feet to the Point of Beginning, Traver Addition and part of Section 21 T2S R6E; 1324 Broadway Street and more fully described as: Southwest 92 feet Lot 56 Traver Addition also land adjacent on the Southeast being 92 feet wide by 97 feet deep, part of Section 21 T2S R6E; 1314 Broadway Street and more fully described as: the Northerly 50 feet of Lot 55 of Traver's Addition and Northerly 50 feet of Assessor's Plat No. 32, City of Ann Arbor: 1312 Broadway Street and more fully described as: Lot 54 excluding the Southwest 12 feet and Lot 55 excluding the Northeast 50 feet being 93.13 feet on Broadway, Traver Addition; 1308 Broadway Street and more fully described as: The

Southerly 12 feet of Lot 54 of Traver's Addition and the Southerly 115 feet of Lot 37 Assessor's Plat No. 32, City of Ann Arbor; 1300 Broadway Street and more fully described as: Part of Lot 36 Assessor's Plat No. 32, City of Ann Arbor, described as, Beginning at the Northerly most corner of Lot 36, then South 32 Degrees 05 Minutes 00 Seconds East 131.85 feet, the South 57 Degrees 53 Minutes 00 Seconds West 84.99 feet; then North 32 Degrees 07 Minutes 00 Seconds West 132 feet; then along the Southerly line of Broadway Street, North 58 Degrees 18 Minutes 00 Seconds East 11.62 feet and continuing North 57 Degrees 56 Minutes 00 Seconds East 73.45 feet to the Point of Beginning being part of the SW 1/4 OF Section 21, T2S, R6E. Split on 06/07/2007 from 09-09-21-302-016; 1216 Broadway Street and more fully described as: Part of Lot 34 Beginning at the NW corner then North 58 Degrees 18 Minutes East 72 feet then deflect 90 Degrees right 150 feet then deflect 90 degrees left 45.9 feet then South 51 Degrees 36 Minutes East 34.3 feet then South 2 Degrees East 83 feet more or less then North 79 Degrees 26 Minutes West 136.58 feet then Northwest 162.9 feet to the Point of Beginning, Assessor's Plat No. 32; 1210 Broadway Street and more fully described as: Lot 33 Assessor's Plat No. 32; and 1206 Broadway Street and more fully described as: Part of Lot 30, all of Lot 31 and part of Lot 32, Beginning at the North corner of Lot 30 then North 58 Degrees 18 Minutes East 102.3 feet then South 31 Degrees East 115.5 feet then South 58 Degrees 18 Minutes West to the West line of Lot 30 then South 37 Degrees 31 Minutes West 25.4 feet then North 73 Degrees 06 Minutes West 50.81 feet then North 65 Degrees 44 Minutes West 29.31 feet then North 52 Degrees 08 Minutes 30 Seconds West 51.77 feet then North 22 Degrees 42 Minutes 30 Seconds West 13.78 feet then North 58 Degrees 18 Minutes East 2.35 feet to the Point of Beginning, Assessor's Plat No. 32;, to include the parcels known as 1222 Broadway Street and more fully described as: Part of Lot 34 Beginning at the NE corner of said Lot, then South 58 Degrees 18 Minutes West 71.5 feet the deflect 90 Degrees left 150 feet then deflect 90 Degrees left 45.9 feet then North 51 Degrees 36 Minutes West 5 feet then North 37 Degrees 59 Minutes West 34.72 feet then North 57 Degrees 55 Minutes East 22 feet then North 27 Degrees 05 Minutes West 110.28 feet to the Point of Beginning, Assessor's Plat No. 32; and 1230 Broadway Street and more fully described as: Lot 35 Assessor's Plat No. 32; continue along the western boundary line of the parcel known as 1206 Broadway Street to the NW corner of said parcel; continue Northeasterly along the south ROW line of Broadway Street to include the parcels known as 1206, 1210, 1216, 1222, and 1230 Broadway Street to a point on the south ROW line of Broadway; continue Northwesterly across Broadway Street (66 foot wide ROW) and along the Southwesterly line of Jones Drive to the SE corner of the parcel known as 802 Jones Drive and more fully described as: Northwest 4 rods of Lots 48, 49, AND 50 Traver Addition; continue along the south boundary line of said parcel in a Southwesterly direction to the SW corner of said parcel; continue northwest to the Northwesterly corner of said parcel where said parcel meets the southern boundary line of Plymouth Parkway Park; continue Westerly then Southerly then Westerly then Northerly then Westerly following the boundary lines of Plymouth Parkway Park to the southeasterly side of Plymouth Road (90 foot wide ROW) continue due westerly approximately 160 feet across and over Plymouth Road and Traver Street to the SE corner of the parcel known as 723 Moore Street and more fully described as: Lot 66 Assessor's Plat No. 48 ; continue Southwesterly along the southern boundary line of the parcel known as 723 Moore Street to the SW corner of said parcel which is also the east ROW line of Moore Street; continue Northwesterly along the east ROW line of Moore Street to include the parcels known as 723 Moore Street, 719 Moore Street and more fully described as: Lot 65 Assessor's Plat No. 48; 707 Moore Street and more fully described as: Lot 64 Assessor's Plat No. 48; and 703 Moore Street and more fully described as: Lot 63 Assessor's Plat No. 48; all a part of Assessor's Plat No. 48, to the NW corner of the parcel known as 703 Moore Street, to the Point of Beginning.

Section 2. That this ordinance shall become effective 10 days after publication.

#### CERTIFICATION

I hereby certify that the Council of the City of Ann Arbor, Michigan, adopted the foregoing ordinance at its regular session of April 21, 2008, that the map attached as Exhibit A is a copy of the map of the Broadway Historic District on file in the office of the City Clerk as required by the ordinance, and that the Supplemental Information attached as Exhibit B is correct to the best of my knowledge.

20/10

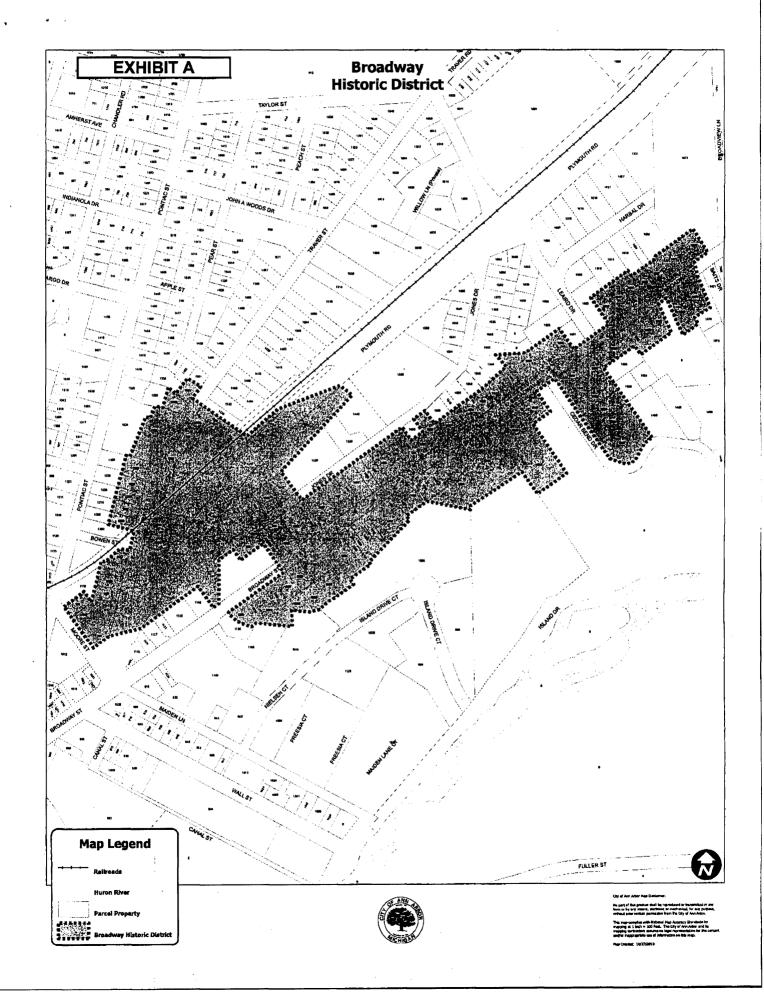
ueline Beaudry, City Clerk

Thereby certify that the foregoing ordinance received legal publication in the Ann Arbor News on April 27, 2008.

ueline Beaudry, City Clerk

Prepared by and when recorded return to: Christopher M. Frost (P70380) Office of the City Attorney City of Ann Arbor 100 North Fifth Avenue P.O. Box 8647 Ann Arbor, MI 48107-8647

<u>Attachments:</u> EXHIBIT A: Map of Broadway Historic District EXHIBIT B: Supplemental Information 5989404 L: 4822 P: 697 MIS 12/21/2010 10:56 AM Page 11 of 13



## EXHIBIT B

#### Supplemental Information to Broadway Historic District Ordinance

The Broadway Historic District includes but is not necessarily limited to the following parcels of land by address and parcel number, according to the Records of the City of Ann Arbor Assessor, as they existed at the time this ordinance was recorded:

#### Addresses:

1206 Broadway	1504-08 Broadway	1540 Cedar Bend
1210 Broadway	1509 Broadway	1550 Cedar Bend
1216 Broadway	1510 Broadway	802 Jones
1222 Broadway	1517 Broadway	803 Jones
1230 Broadway	1525 Broadway	807 Jones
1268 Broadway	1529 Broadway	1301 Jones
1288 Broadway	1533 Broadway	1307 Jones
1300 Broadway	1540 Broadway	1309 Jones
1305 Broadway	1541 Broadway	1317 Jones
1308 Broadway	1544 Broadway	1318 Jones
1309 Broadway	1548 Broadway	
1312 Broadway	1549 Broadway	703 Moore
1314 Broadway	1553 Broadway	707 Moore
1317 Broadway	1601 Broadway	719 Moore
1324 Broadway	1611 Broadway	723 Moore
1327 Broadway	1612 Broadway	
1328 Broadway	1628 Broadway	1127 Traver
1400 Broadway	1636 Broadway	1131 Traver
1404 Broadway	1638 Broadway	1137 Traver
1407 Broadway	1640 Broadway	1141-43 Traver
1410 Broadway	1643 Broadway	1147 Traver
1411 Broadway	1647 Broadway	1202 Traver
1417-19 Broadway	1651 Broadway	1205 Traver
1418 Broadway	1653 Broadway	1206 Traver
1422-24 Broadway	1660 Broadway	1211 Traver
1423 Broadway	1667 Broadway	1219 Traver
1426 Broadway	1673 Broadway	1223 Traver
1427 Broadway	1674 Broadway	1229 Traver
1430-32 Broadway	1675 Broadway	1230 Traver
1435 Broadway	1677 Broadway	1308 Traver
1440 Broadway		1320 Traver
1441 Broadway	1500 Cedar Bend	1321 Traver
1447 Broadway	1510 Cedar Bend	1323 Traver
1448 Broadway	1520 Cedar Bend	1326 Traver
1501 Broadway	1530 Cedar Bend	1341 Traver

### 5989404 L: 4822 P: 697 MIS 12/21/2010 10:56 AM Page 13 of 13

#### Parcel Number

09-09-21-103-002	09-09-21-302-006	09-09-21-313-019
09-09-21-102-010	09-09-21-302-007	09-09-21-313-020
09-09-21-103-001	09-09-21-302-008	09-09-21-401-003
09-09-21-103-002	09-09-21-302-009	09-09-21-401-004
09-09-21-103-004	09-09-21-302-010	09-09-21-401-005
09-09-21-103-008	09-09-21-302-011	09-09-21-401-006
09-09-21-103-010	09-09-21-302-012	09-09-21-402-001
09-09-21-104-015	09-09-21-302-014	09-09-21-402-002
09-09-21-104-016	09-09-21-302-017	09-09-21-402-003
09-09-21-104-017	09-09-21-302-018	09-09-21-402-004
09-09-21-104-018	09-09-21-302-019	09-09-21-402-005
09-09-21-104-019	09-09-21-302-020	09-09-21-402-006
09-09-21-104-020	09-09-21-302-021	09-09-21-403-003
09-09-21-104-037	09-09-21-302-043	09-09-21-403-004
09-09-21-300-001	09-09-21-302-044	09-09-21-403-005
09-09-21-300-002	09-09-21-302-050	09-09-21-403-006
09-09-21-300-003	09-09-21-302-051	09-09-21-403-007
09-09-21-300-004	09-09-21-302-115	09-09-21-403-008
09-09-21-300-006	09-09-21-302-116	09-09-21-403-031
09-09-21-300-007	09-09-21-302-117	09-09-21-403-034
09-09-21-300-008	09-09-21-311-013	
09-09-21-300-009	09-09-21-311-014	
09-09-21-300-010	09-09-21-311-015	
09-09-21-300-011	09-09-21-311-018	
09-09-21-300-012	09-09-21-311-024	
09-09-21-300-013	09-09-21-311-025	
09-09-21-300-014	09-09-21-311-026	
09-09-21-300-016	09-09-21-311-027	
09-09-21-300-018	09-09-21-312-003	
09-09-21-300-022	09-09-21-312-004	
09-09-21-300-023	09-09-21-312-005	
09-09-21-300-025	09-09-21-312-006	
09-09-21-300-026	09-09-21-312-008	
09-09-21-301-005	09-09-21-312-009	
09-09-21-301-006	09-09-21-312-010	
09-09-21-301-007	09-09-21-312-011	
09-09-21-301-008	09-09-21-312-012	1.
09-09-21-301-020	09-09-21-313-001	
09-09-21-302-001	09-09-21-313-006	
09-09-21-302-001	09-09-21-313-007	
09-09-21-302-002	09-09-21-313-008	
09-09-21-302-005	09-09-21-313-009	



# **CITY OF ANN ARBOR, MICHIGAN**

301 E. Huron Street, P.O. Box 8647, Ann Arbor, Michigan 48107-8647 Phone (734)794-6140 Fax (734)994-8296 www.a2gov.org

**City Clerk** 

August 03, 2022

Julie Pratt 523 W. Sunnybrook Drive Royal Oak, Michigan 48073 Via Email: jpratt@environmentalconsultingsolutions.com

Subject: Freedom of Information Act Request received July 28, 2022 1542 Pratt

Dear Julie Pratt:

I am responding to your attached request under the Michigan Freedom of Information Act received on July 28, 2022. Your request is granted in part and denied in part. Your request is denied to the extent that some records do not exist. If all or a portion of the requested public records are publicly available on a City internet site, the City is required to inform you and, where practicable, include a specific internet address. For this request, the following public records can be found at the following City internet address(es):

<u>http://etrakit.a2gov.org/etrakit3/Search/permit.aspx</u> - Building permits <u>http://etrakit.a2gov.org/etrakit3/Search/parcel.aspx</u> - Building plans <u>https://www.a2gov.org/departments/planning/zoning/Pages/Zoning-</u> Planning/site plans

If public records you requested are available on a City internet site, but you still would like the City to send you a printed or electronic copy of the records, the labor and material costs for duplication or publication of those records will be added to the fee for the request in accordance with the City's FOIA Procedures and Guidelines. The fringe benefit multiplier for these costs is permitted to exceed 50% of the hourly wage, reflecting actual costs.

If you receive written notice that all or a portion of your request has been denied, then under Sec. 10 of the Freedom of Information Act (FOIA) and Sec. 16 of the City's FOIA Procedures and Guidelines you may, at your option, either 1) submit to the City Administrator, within 180 days of the date of this response, a written appeal that specifically states the word "appeal" and identifies the reason(s) for reversal of the denial; or 2) commence a civil action in the Washtenaw County Circuit Court to compel the City's disclosure of the record. If, after judicial review, the circuit court determines that the City has not complied with the Act and orders disclosure of all or a portion of a public record, you may be awarded reasonable attorney's fees and damages as specified under the FOIA.

The City's FOIA Procedures and Guidelines and Written Public Summary are available online at <u>www.a2gov.org/FOIA</u>.

If you have any questions concerning this response, please contact the Ann Arbor City Clerk's Office at 734-794-6140.

Sincerely,

Jacquel Beauchy

Jacqueline Beaudry

# FOIA Request - 1542 - Pratt

Current and historic assessing records (i.e. record cards), current and historic building dpt records (i.e. plans, permits), and current and historic fire dpt records pertaining to hazardous materials use or environmental concerns (i.e. fuel tanks, spills, dumping) for the following property: Broadway Terrace apartments, 1504-1506 Broadway.

Parcel Number: 09-09-21-302-001 Jurisdiction: CITY OF ANN ARBOR County: Washtenaw

Printed on 08/03/2022

Grantor	Grantee			ale ice	Sale Date	Inst. Type	Terms of Sale	Libe & Pa	-	rified	Prcnt. Trans.	
Property Address		Class: 2	202 Commercia	al Va	c Zoning: H	R4B Buil	ding Permit(s)	Da	ate Number	Sta	atus	
1504 BROADWAY ST			ANN ARBOR PU		_		IANICAL	01/08	3/2021 MECH21	-0049 Cld	sed	
		P.R.E.	0% Hist	.Dis	t: X	COMM	1 ADD/ALT	09/06	5/2019 BLDG19	-1511 Clo	sed	
Owner's Name/Address		Map #:				MECH	HANICAL		)/2019 MECH19		sed	
CITY OF ANN ARBOR			201	23 Fe	+ TCV Tent	ative PLUM	-		9/2019 PLUM19		sed	
ATTN: JENNIFER HALL EXECUT	IVE DIREC	Impro					tes for Land Tabl					
* PO BOX 8647 Ann Arbor MI 48107		-		1110	Lanu va	IUE ESCINA			Apar cillencs/ N	Callipus		
Tax Description		Dirt	vements		Descrip Acerage		ntage Depth Fro	70 Acres 217,		233,046		
LOTS 66 AND 67 TRAVER ADDI 1/4 COR SEC 21 TH ALG N & DEG 42 MIN E 1879.23 FT FO DEG 40 MIN W 236.58 FT TH E 267 FT TH S 32 DEG 02 MI 154.8 FT TH S 57 DEG 54 MI S 1 DEG 42 MIN W 20 FT TO T2S R6E Comments/Influences 1-5-93 GT, PERMIT-EXEMPT,	S 1/4 LINE N 1 R POB TH N 75 N 57 DEG 54 MIN N 30 SEC E N W 92.68 FT TH POB PRT SEC 21	Paved Storm Sidew Water Sewer Elect Gas Curb Stree Stand Under Topog Site Level Rolli Low High Lands Swamp Woode Pond	A Road A Road A Sewer valk c cric et Lights dard Utilitie rground Utils raphy of		replace Work De PLUMBIN Work De FURNACE Work De heater Work De heater Work De heater Work De heater Work De heater Work De heater	ment of fu scription G REPAIRS scription S, (8) A/C scription IOR ONLY - scription scription scription scription scription , divertor,	for Permit MECH21 rnace for Permit BLDG19 for Permit BLDG19 'S, (8) WATER HEA for Permit PLUM19 & dwv to fixture for Permit MECH18 for Permit MECH18 for Permit PLUM18 for Permit MECH18 for Permit PLUM17 sink & faucet in for Permit MECH17	-0049, Issued -1511, Issued -1407, Issued TERS -0487, Issued -3154, Issued -2713, Issued -1798, Issued -0813, Issued -2455, Issued kitch	01/08/2021: 0 09/06/2019: 0 05/30/2019: 1 03/19/2019: 1 10/17/2018: 1 09/10/2018: 1 08/30/2018: 1 03/16/2018: 1 12/20/2017: 1	emergency DPEN DRYWALL JNITS C1-C8: Replace sewe Replace water REPLACE WATER replace water replace water INTERIOR ONLY	FOR (8) er line c. R C. Y-Toilet	
A loss of the second se		Flood	d Plain		Year	Lanc Value		Assessed Value	Board of Review		Taxable Value	
		Who	When W	Vhat	2023	EXEMPI	EXEMPT	EXEMPT			EXEMPT	
	the second second				2022	EXEMPI	EXEMPT	EXEMPT			EXEMPT	
The Equalizer. Copyright Licensed To: City of Ann A		·			2021	C	0	0			0	
		1			2020				1	1		

\*\*\* Information herein deemed reliable but not guaranteed\*\*\*

ASSESSME	NT RECORD			CITY	Y OF	ANN	I ARB	OR		a starting			EX	EMPT		
CODE 09-21-302-01					OWNER	RSHIP		3.5		DATE	I.R.S. or Sales Price		BUILDING P	ERMITS	DATE	AMOL
STREET ADDRESS 1506 Broa	adway	Deenoma	. F	2 nul	1 + 8	~ lun	200	Non al		-			098. Ran	( 150C)	11/2010	16.5
	ACANT EXEMPT	Scerman Schott, Witz of an	yord	on lu	+ Beth	11-5-4	P. all	in ment	Musain	42 mit. 000	204,000	200	098 - Ran 010 B - Pyen	0 (1504)	11/2 11	
DESCRIPTION		lit. 5 lu	and l	ar box	- Ch	Hall	19	street are	New	1 4- B -	248,500			0		1
TOWN CC C CT TRANSF		38				1.1										
LOTS 66 & 67, TRAVER A											Des se		1-26.55			
ALSO PAR OF LAND, COM SEC 21, TH ALG N&S <sup>1</sup> / <sub>2</sub> LI	AT SZ COK OF															
N 1°42' E 1879.23 FT E	FOR PL OF BEG				-											
TH N 75°40' W 236.58 H															C LONG	
LINE OF TRAVER ADDITIC											1200					
FT TO SE COR OF LOT 67												-				
TH S 32°02'30" E 154.8	30 FT, TH S 57°54	1												1.		
W 92.68 FT, TH ALG N&S																
S 1°42' W 20 FT TO POE T2S, R6E	3, PRT OF SEC 21															
120, 101							COMPUTAT		1			POGR/	APHY		PROVEMEN ter	TS
		Frontage	De	epth	Depth I Factor	Factor	Equiv.Fronta or Area	Rate		Total	Hi	gh		Sai	nitary Sewe	r
											Lo	olling			rm Sewer ctric	
											- Rc	ocky		Go	s	
the second s											Sv W	vampy ooded		Bit	rb & Guttei um. Surfaci	ing
												andscap	ed	Co	ncrete Pavi	ng
and the second sec															t Street Iewalk	
									-		-					
									-							
													CORRELATION	OF APPR	DACHES	
													Cost	Incom	e	Marl
											Land					
			+								Improveme	nts				
									1		~					
	AS	SESSMENT	SUN	MARY	(											
Year Reason for Assmt. Change Lan	nd Building Total	Brd. of Review or Tax Comm.	Year	Reason Fo	or Assmt. Cho	inge	Land	Buildings	Total	Brd. of Review or Tax Comm.		1				
145	93,938		79				Circles, 7		EX			1.0	1			
	EXEM/	27	80						EX							
1970	Exemp	7	51						EX							
/971	EXEMP.	T	1						En		Totals					
1972	EXEMP		83	Red	and the second se				Ex.		Total La					
1913 Rev	FXEMP	201	84	854	/			1	Ex		Total Im					
	EXEMP		35	Rev					Ex		Total Lo	and & In	nprovements	1		
	Exemp	т	86					1	Ex							
the second se	Exempt	F	87						Ex							
77 77 78	EX		•						and the second sec		and the second se		And in the second second second second	And the second sec	and the second	

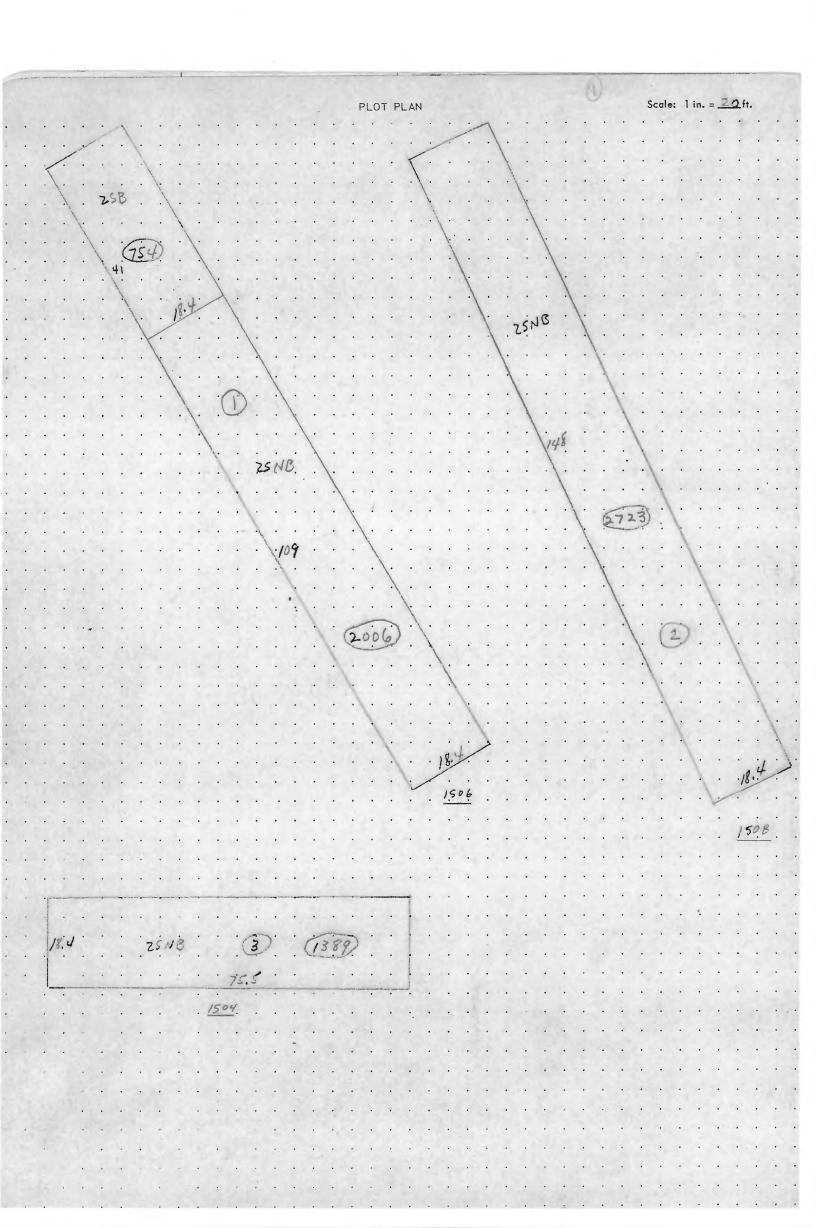
.

-)	ASSESSMENT RECORD CITY OF ANN ARBOR											CON	MERCIA	L & IND	USTRIA	L			
CODE	09-21-3	200-	0)				OWN	ERSHIP					DATE	I.R.S. or Sales Pric	e	BUILDING F	PERMITS	DATE	AMOUNT
	T ADDRESS / G / USE // IPTION -39- ICERM G/O A	VACAN AN, PAU	any in	LYN CO.	303- M Schatt, 3 Coto, 5 C	ATL brdon 1	Br + Ta	PUST int to	Bet D Construction Lighthan	133 5 133 5 1788er	m ph 5 E. H. Dwa	not ind	4 6-4-62 6-4-62	20*,00 220.07 245,55 27.3,3=	6 3 9 9 1				
ALS SEC SEC BEG	S 66 AND 67, O PAR OF LAND 21, TH ALONG N 1°42' E 18 , TH N 75°40' MG SELY LINE	TRAVER , COM / N&S} I 79.23 I W 235	ADDITIO AT S} CO LINE OF FT FOR P .58 FT,	N, R OF SAID L OF TH															
	57°54' E 267 F						LAND	VALUE	COMPUTA	TIONS				1	TOPOGR	APHY	IN	PROVEMEN	ITS
	TRAVER ADDIT				Frontage	Dep	th Depth		ce Equiv.From		Rate		Total	1	evel			ater	
	• E 154.80 FT				A) 132	28	Factor	Factor	3788						ligh Low			orm Sewer	<u>r</u>
92.	63 FT, TH ALO	NG NES	LINE O	F	03/132	14			9240	100 B			5	1	Rolling			ectric	
					241132			-	4712		~ ~ ~		att and		Rocky Swampy			as urb & Gutte	r
	D SEC S 1°42'			B,					TITE	747					Wooded		Bi	tum. Surfaci	ng
PAR	AT OF SECTION	21, T2	S, R6E		1			-					1.00		Landscap	ed		oncrete Pavi irt Street	ng
				ALL I		-		-	10 10-	0 0	1500	70	0,000					dewalk	
								2	0-1BR	0 2	1900	10	1,000						
									-			1000			-				
									-	-		-				CORRELATIO	ON OF APPR	OACHES	
				1.50				_	-	-	-					Cost	Inco	me	Market
1000														Land			235		
								-	-					Improver	nents				
								_	-										
												1		-					
			.50,00	ASS	ESSMENT	SUM	MARY												
	Reason for Assmt. Change	Land	Building	Total	Brd. of Review or Tax Comm.	Year	Reason For Assmt.	Change	Land	Build	ings	Total	Brd. of Review or Tax Comm.						
64				46.000															
71.5				44000															
64 146 147				46,000															
67				46,000										Totals					
68				92000	7									Total			· · · · · · · · · · · · · · · · · · ·		70 000
															Improvem				61 380
														Total	Land & I	mprovements		3:	31 130
											-								

If CONSULT: APEA         X         If Constrained           1         2	STREET ADD	BROADWAY TERRACE A	1+5		0				-9		
A         A         B         X         B         C <thc< th=""> <thc< th=""> <thc< th=""> <thc< th=""></thc<></thc<></thc<></thc<>		2 2 4 1 2 2 2 2 2 2 2 2 2 2 2 2 2 2 2 2				19					
	1 27	60 X 9 X = 20	28	10			d				
N         X         T           NOTALS         SOLETY         SOLETY <thsolety< th="">         SOLETY         SOLE</thsolety<>	2 2.7		80	0		-			-	A V	
X         X											7
CONTRUCTOR         DEFAULT         No         No         No         No         UNIT         No         UNIT         No         UNIT         CONTRUCTOR           CONTROL         Z/LOG		× × =							1		1. the second se
CONTINUE         DEALE         No.	TOTALS				ISTING	AND	CALCULATIO	15			· · · · · · · · · · · · · · · · · · ·
Decention         27.065 yrg         Color	CONSTRUCTION			1		TT			No		
Residention         CALAF.         Common second sec			-					20.5869	4	COST	
Rev Energy         Description         Description <thdescription< th=""> <thdescription< th=""></thdescription<></thdescription<>	Foundation		-					6274	2	.41	2510
on Serbit         Advertised         Advertis	Frame	4B Wals.	-		-			_			
one field         Image: Structure									-	-	
Above Grant     Active     Acti	on Earth	· · · · · · · · · · · · · · · · · · ·						27669	2	.47	1295
Description         Description <thdescription< th=""> <thdescription< th=""></thdescription<></thdescription<>		ind joigs & sheating						3514	2	.88	3090
Ceiling         plaster         2992         2132         2305           Intrio Cone.         part 145         part 240         part 240 <td>Floor Cover</td> <td></td> <td>-</td> <td></td> <td></td> <td></td> <td></td> <td>2205</td> <td>2</td> <td>.30</td> <td>lolog</td>	Floor Cover		-					2205	2	.30	lolog
Interior Cont.         PC         PC <thpc< th="">         PC         PC</thpc<>			-					2992	NN	1.75	2305
Interior Cont.       PO       PAG	Ceiling	plaster onlath std.						6274	2	.28	1755
Interfor Cone.         PO          PO         PO			-								
Pumbing     2     Pumbing     2     Pumbing     2	Interior Const.		16	?				8520	2	2,60	14350
Henting, Cooling &       Coolin			-								
Hetting, Cooling &       Doe of the All State       D	Plumbing	3 EM - 18	-					5620	7	110	1.050
Ventilating         9776.8.4a0         0 <th0< th=""> <th0< th="">         0         <th0< th=""></th0<></th0<></th0<>											cev m
Ventilating         9776.8.4a0         0 <th0< th=""> <th0< th="">         0         <th0< th=""></th0<></th0<></th0<>	Heating Cooling &										
Exterior Walls       Automation       Automatio		97705.200				-		14°53	2	.58	3640
Exterior Wells       Exter	Electrical	FLEXIBLE IN									1
Above Ground       Above Ground <td< td=""><td></td><td></td><td></td><td></td><td></td><td></td><td>-</td><td></td><td>_</td><td>the second s</td><td>4085</td></td<>							-		_	the second s	4085
Nore origin       Image: State origin		BR WEN, COMM. 33618	9	= x/3	an x	in the		15726	2	2 ,10	100.00
Store Front       Image: Store Front Front       Image: Store Front	Above Ground							10104	4	6.47	10700
Store Front       Image: Store Front Front       Image: Store Front	W-11-0					-					
Image: Sector of the sector	Wall Ornamentation	CERAMIC TILE						832	21	2.40	1995
Image: Sector of the sector	Store Front	10				_					
Roof Structure       Image: Control of the control of th											
Roof Structure       Image: Control of the control of th									-		
Koof Structure       Image: Constructure			All	K. 192	6	-		275.34	z 2	2,13	5845
Roof Trusts       A <td< td=""><td>Roof Structure</td><td>and joists &amp; berk</td><td></td><td></td><td></td><td>_</td><td></td><td>2760</td><td>2</td><td>.85</td><td>2345</td></td<>	Roof Structure	and joists & berk				_		2760	2	.85	2345
Roof Trusts       Image: Control of the second	Roof Cover	A.S.						27204	7	2 3	1.00
Image: Second	Roof Trusts	1-6								22	6.05
Misc.     GARMASE MAN     GARMASE MA	Flevatore	80				_			_		
Appond         FAIL         Appond	Lieverors					_					
FAN - BATH         Solution		GARBAGE DISP						. 8	6	5.	.520
Totals		FAN -BATH						8	6	5:	440
	Totals										68565

`,

			-	-									<u></u>		1
					FINAL (	COST A	PPROA	CH	CALCUL	ATIONS				V	20
BLDG. D	DEPREC	IATION		Floor	Sq. Ft	. Area	Unit	Cost	Sub	Total Cost	T				
PHYSICAL Yr. Built			1956				x		=						1 <sup>414</sup>
Yr. Remodel	led		1120				X		=						
Effective Ag							× ×		=		-				
Remaining L FUNCTIONAL	ife		%				×		=		-				
Multi - Story	,		/0				×	=	<del>.</del>						×.
Int. Layout							x	=	=			Itemized Cos		Total Base Cost	
FCONOUIC											]+[		=	Con I have the most	
ECONOMIC Location			%	M. & S. I	A Aultipliers:	Fee %			Curre X Cost M	nt Iult	X Mu	al  t =	Final Mult.	× 170	
				Bldg	. Replaceme					and the state of the second		EMENT COST		110,980	
TOTAL DEPRECIA	ATION			Per Squa				_			DEPR	ECIATION - %	GOOD	× 75	%
% Good			%	Per Cubi	c Foot				BLD	G. DEPRECIA	TED R	EPLACEMEN	r cost	83,240	
					YARD I	MPROV	EMENT	'S AI	ND MISC.						
Туре	Year Built		De	tails		Ur	nit	No.	Unit Cost	Itemized	Cost	Total Mult.	%Good		
Paving												<u> </u>			
Curb & Gutter								_		. <u></u>					
Sidewalk								-							
Sidewalk															
Fencing				·				-		1					
			<u> </u>	,		1		1							
Yard Lighting															
Swim Pool										Card		#2		76,140	h. + .
								_		Card		0		41680	1
*															
					· · · · · · · · · · · · · · · · · · ·										
														······································	
······································															
		- <u>+</u>				ļ									
						,									
					·····										
ACTUAL	CONSTR	RUCTION	COST OF	SALES	ΠΔΤΑ		1		TOTAL	DEPRECIATI	ON PE	PLACEMENT	COST	2.2.	
Type		Cost	Year	Index	Trended	Cost			, OTAL			EAR MULTIF		× 130	
Bldg.												ASE YEAR V		261,380	170
			_				[			·					
Yard Improvements							Remar	ks:	ANN	ARBOR	TRUC	46.	3-4	231	
Architects Fees					1										
							#1	8	UN ; 7 5	ALL I	BEARD	om			
Remodeling							2,	8	UNITS						
	_						3.	9	units						
Total														6	* 3 
and															
Measured by	12			Date											Tel.
isted by	H			Date						· · · · · · · · · · · · · · · · · · ·					
Checked by				Date											
												÷			



10000					
SHEET	3 OF 3	5	CODE:	9.2	10-302-01
STREE	T ADDRESS				
OCCUP	ANCY A of	5	40	11+	s 3em
BLDG.	PLOT PLAN NO.			В	LDG. CLASS 41-2
STORIE	S <u>2</u> 0	.S. H	T. 13'	w	I.S. HT. 18
FLOOR	SQ. FT. AREA	X	HEIGHT	X %	CUBICAL CONTENT
1	1389	X	9'	X	= 12501
2	1389	X	91	X	= 12501
		X		x	=
		×		x	=
		X		X	=
		X		X	=
		X		X	=
TOTALS	2778	SC	Q. FT.		25002 CU. FT.



TOTALS			ROACH		TING	AND	CALC	ULATIONS				
CONSTRUCTION COMPONENTS		No.		No.		No.		No.	UNIT	No.	UNIT COST	ITEMIZED COST
Excavation	13897×5'					-			1.9454	2	.08	555
Foundation	CORE			-					2778 \$	3	.41	1140
Frame	yes wis											
				_								
Floor Structure on Earth	OBAC.								1389	2	.47	2.50
Floor Structure Above Earth	ud joists t sheating								1387	2	.8.8	220
Floor Cover	1.7.			_					11044	2	.30	330
	CARPET								1229	2	1.75	1125
Ceiling	plaster on lath std.								27.78	2	.28	775
Interior Const.	FR 3 RM 9770×2.69					_			2.278	2	2.160	12.2.5
Plumbing	3.RM - 18								2.278	2	1.10	3055
Heating, Cooling & Ventilating	FORCER NOT AIR GAS								2.778	7	.58	12010
Electrical	FLEYIBLE AN								27794	2	174	2.055
Exterior Walls Above Ground	BR VER. COMM. 1878	41	813	-	1/ X	100	90		24414	2	2.49	6080
Wall Ornamentation	OGRAMIC TILE								4164	N	2,40	1000
Store Front	<i>Р</i> О											
Bsmt, Walls	MORC: 187.8 YEX 5'KA	201	6	-					9.39		2.13	2000
Roof Structure	und joists + DECK			_			-		2778	2	,85	2.360
Roof Cover	A.S.			-					27784	2	,22	0105
Roof Trusts												
Elevators	~0											
Misc.	GARBAGE PISP HOOD FAIL FAIL BATH								4		65.	2/20 220 10.9

Totals

32/090

FINAL COST APPROACH CALCULATIONS

6

		1	FINAL CUST AF	PRUACH	CALCULA		~		
BLDG. DEPRECIATI	ON	Floor	Sq. Ft. Area	Unit Cos	Sub 7	Total Cost			
PHYSICAL	%			X	=				
Yr. Built					=				
Yr. Remodeled							·····		
Effective Age					=				
Remaining Life					=				
FUNCTIONAL	%			X					
Multi - Story	T			X	=				
Int. Layout	+			x		~	Itemized Cos	t	Total Base Cost
	+				1				32690
ECONOMIC	%		Architect	's	Curren	1 1	ocal	Eincl	26610
Location	1	M. & S. Mult	ipliers: Fee %		Curren X Cost Mu	lt X N	luit =	Final Mult.	× 170
Elecanon	+		eplacement Cost	- New			CEMENT COST	- NEW	55,570
TOTAL DEDDECLATION	1 %	Per Square F					RECIATION - 9		
TOTAL DEPRECIATION					D1 D0			ĩ	
% Good	%	Per Cubic F	- 100		BLDG	DEPRECIATED	REPLACEMEN	I CUSI	41680
			YARD IMPROV	EMENTS A	ND MISC.				
- Year		+1	11-	14 M.	Unit	Itemized Cost	Total Mult.	%Good	
Type Year Built	Det	ails	Un	it No.	Unit Co <u>st</u>	Henrized Cost			
Paving									
Curb & Gutter									
Sidewalk									1
Sidewalk									
									and the second
Fencing									
	1								
Yard Lighting									
Swim Pool									
			Sec.						
								11	*
						•			
									······································
l,									
ACTUAL CONSTRUCT	FION COST OF	R SALES DA	TA		TOTAL	DEPRECIATION			1=6401
Туре Со	st Year	Index	Trended Cost			BAS	E YEAR MULTI	PLIER	x
Bldg.							BASE YEAR	ALUE	
									******
Yard Improvements									
				Remarks:					
Architects Fees									
Remodeling									
				-		· · · · · · · · · · · · · · · · · · ·			
								·····	
Total									
Land		L							
Measured by		Date							
Listed by		Date							· · · · · · · · · · · · · · · · · · ·
Checked by		Date							
						lis dan sad stan its isp <u>a</u> r ita i san ti a			
······································				Lucia and a second					the second se

SHEET OF STREET ADDRESS OCCUPANCY BLDG, PLOT PLAN STORIES FLOOR SQ. FT. AREA TOTALS CONSTRUCTION CONSTRUCTION	NO. BLDG. CLASS O.S. HT. I.S. HT. A $\times$ HEIGHT $\times$ % CUBICAL $\times$ $\times$ = $\times$ $\times$ COST $\wedge$		NTENT									C	
BLDG, PLOT PLAN STORIES Z FLOOR SQ. FT. AREA 2 2723 2 2723 TOTALS CONSTRUCTION	NO.     BLDG. CLASS       O.S. HT.     I.S. HT.       A     X       X     X       X     X       X     X       X     X       X     X       X     X       X     X       X     X       X     X       X     X       X     X       X     X       X     X       X     X       X     X       X     X       X     X       SQ. FT.     COST		<b>VTENT</b>										
STORIES Z	O.S. HT.     I.S. HT.       A     X       HEIGHT     X %       CUBICAL       X     X       X     X       X     X       X     X       X     X       X     X       X     X       X     X       X     X       X     X       X     X       SQ. FT.     COST /		<b>VTENT</b>		and and and and								
TOTALS	$\begin{array}{cccccccccccccccccccccccccccccccccccc$	50	3										
TOTALS	$\begin{array}{cccccccccccccccccccccccccccccccccccc$	50	3										
TOTALS	x     x     =       x     x     =       x     x     =       x     x     =       x     x     =       x     x     =       x     x     =       SQ. FT.	C											
	x     x     =       x     x     =       x     x     =       x     x     =       x     x     =       SQ. FT.		CU. FT.										
	x     x     =       x     x     =       x     x     =       sq. Ft.     49014       COST     20014							-					
	x x = 		U. FT.	-		`							
	SQ. FT. <u>49014</u> COST /		U. FT.										
		APPF											
	DETAILS		ROACH	LIS	TING A	ND	CALCU	LAT	IONS		1		
COMPONENTS		No.	1	No.	1	No.		No.		UNIT	No.	UNIT COST	ITEMIZED COST
	7234 × 5									132150	2	.08	1030
Foundation Cr	AC :							-		54464	3	.41	2235
Frame 41	3 11/51												
1						-		-					
Floor Structure CC	SILC.					-				27237	2	47	.1280
on Earth						-		-		27237		00	2395
Floor Structure de Above Earth	al joists & sheuting					_		-		-1.63'		100	
	.T.				-		-			2.2084	2	.30	20200
n.	RPET TILE					-				3204	2	1.75	2245
	aster on lath std		_			_				5446*	2	.7.8	1525
Centrig	ASTRE OF IGHC STO										-		1254
Interior Const.	E 3EM 9770x2.69									54464	2	2:100	14150
						-					-		
Plumbing 3	2m - TB									5946	2	1.10	5990
r romorng								·		2776	6	1.10	
						-		-					
Heating, Cooling &	PECED HOT AIR GAS							-		54464	2	.58	3120
Ventilating	97704.200					-							
Electrical	EXIBLE AV					-				5446	2	.74	05.04
	AL AL					-		-		2110	-		
						-	-	-					
Exterior Walls Above Ground	2 UGN COMM 332.		11= 2	13	AV >	1	50%			432/04	2	2.49	0770
						-					-		
Wall Ornamentation	ERAMIC TILE					-				8324	2	2.40	1995
	SKAMIC 1118	_		-		+		-			-	6.90	1770
						-							
Store Front MC						-							
											-		
Bent. Walls	NC. 332.8 4= ×5'		2			-		-		1101054		2.13	3545
		-	- ~ ~	1		-							
Roof Structure	JOISTS + DECK			-		-		-		2923	2	.85	2315
Roof Cover	<u>.</u>					+		-		27234	2	22	700
Roof Trusts	9					-							
		_				-		-					
Elevators	2												
						-							
24	OR + FAN					-				8	-	65.	520
E.	AN- PATE	_				-				1		2.5.	200
Fotals .								-					59715

					FINAL CO	DST AF	PROACH	CALCUL	ATIONS		U		
DIDO		1.71001		Floor	Sq. Ft.		Unit Cos		Total Cost	1			
	DEPRECI	ATION	%	Floor	59. 11.		1	1	Total Cost				
PHYSICAL Yr. Built			/0					==					
Yr. Remode	lad						<u>~</u>	=					
Effective A							×	=					
Remaining							×	=					
FUNCTIONAL			%				×	=					
Multi - Stor	у	-					×	=					
Int. Layout							x	=	-		temized Cost		Total Base Cost
								]		+		=	59715
ECONOMIC			%			chitect	s	Curren X Cost M	nț	X Mult	l =	Final Mult.	× 170
Location				M. & S. ML		an and a state of the state of	N	X LOST M	and the second		MENT COST		10/520
					Replacemen	I Cost	· New				CIATION - %		
TOTAL DEPREC	IATION		%	Per Square		-							
% Good			%	Per Cubic	Foot	-	[	BLDO	G. DEPRECIAT	TED RE	PLACEMEN	I COST	76,140
					YARD IN	PROVI	EMENTS A	ND MISC.					
Туре	Year Built		De	tails		Un	it No.	Unit Cost	I Itemized (	Cost	Total Mult.	%Good	
	Built							LOST					
Paving													
	_												
Curb & Gutter	_												
Sidewalk	_												
								-					
Fencing													
									-	-	-		
Yard Lighting													
-													
Swim Pool													
								1					
·····									-			1	*
								+					
									1				
	_												
	_												
						<u> </u>							
												1	
		4											
											C-5177		
ACTUAL	CONIST	PUCTION	COST C	R SALES	ΛΤΑ	L	1	TOTAL	L DEPRECIAT	ION RE	PLACEMEN'	T COST	Cardel
Туре		Cost	Year	Index	Trended	Cost					YEAR MULTI		
Bldg.		<u></u>	ieur	index	Trended	C03.					BASE YEAR		
Diag.			+	+							ASE TEAK	TALOL	l
Yard Improvements							1			<del></del>			
i did improvement.	, 						Remarks	:			-		
Architects Fees							1						
·	-						-						
Remodeling													
·····													
							-						
				1			-						
Total							-						
Land													
Measured by				Date									
				Date									
Listed by	214												
Checked by				Date					•				

-1				1 1 1		
DRESS 1304-6	8	SCADWA	2	Date: <u>121</u> Emergency, Conta <u>727</u> Sts:	1-0	A NousiNG
operty Name:				Emergency, Conta	icts	A A HOUSING
nant Name: NOODA	UAU	1, TORRACO		727 1	<u>MIC</u>	LER
sponsible Party: X	X	HOUSING Con	Mi			
ato Sprinkler:	.A	Standpipe & Hose	Cabine	ts: Fire	Pump	• · · · · · · · · · · · · · · · · · · ·
ocation Of Fire Depart	ment	Connection: Connection: Connection: Man				
ire Alarm: 🖌 Aut	omati	c Man	ual	Alarm Co	•	
ocation Of Annunciator	Pane	1: DETERS	11	U CIDITS	<u> </u>	: 3 <i>C</i> Tenant Space:
ixed Property Use:	Ees	1DONTIAL		Type Uf Bldg. C	ONST	I C C
umber Of Stories Occup	ied B	y Tenant:		IOTAL FLOOP APO	ea Ur	renant space:
Viola	ation	Viol	ation		ation	. Violation
XITWAYS	141	ELECTRICAL	+	SPRINK & STANDPIPE	4	SPRINK CONTROL
Proper Number		CONTROL PANEL	4	RISERS & VALVES		Open
Obstructed 1506	0	Access		Condition		Accessible
Arrangement		Properly Marked		Accessible		Condition
Door Swing	ŀ	CIRCUITS	+	DRAINS		F.D. CONNECTION
Locks		Proper Sizes		Marked	11	Accessible
Panic Hardware		Identified		Accessible		Swivels Working
TAIRWAYS	14	Unused Opening		SPARE HEADS		Cap & Plugs
Proper Number		OUTLETS	11	Available		Threads
Width		Proper Location	-	Wrench	++	
Arrangement		Proper Number	- Andrews	FIRE PUNP		COMPRESSED GAS
Door Swing		Covers		Enclosed in Room		Chained
Hold Open Device		EXTENSION CORDS		Condition		Storage
Locks		Condition		SPRINKLER COVERAGE		Other FLANMABLE LIQUID
Ponic Hardware		Use Energ, Lights		HOSE STATIONS OTHER	++	Storage
AISLES	11			UINCR	-++	Dispensing
Proper Width	上	Adequate BATTERY UNITS		FIRE ALARM SYSTEM		Sources Of Ignition
Arrangement INTERIOR		Tested	-	CONTROL PANEL		No Smoking Signs
Condition LUANT	10	and the second		Accessible		Class 8 Extin.
CONSTITUTION NUMMY	12	Working	- K-	Identified	11	OTHER
FIRE WALLS		Properly Located		PULL STATIONS		
Condition	+	EXPLOSION PROOF		Accessible		PORT FIRE EXTING.
Fire Doors		Condition		Working		Condition
Operation	-	Seal Offs		DETECTORS	-11-	Location
Hold Open Device		ELEVATOR SHAFTS		Location		Туре
STORAGE	Ŧ	Emergency Key!	T.	Working		Access
Condition	1	Stop	1	OTHER		Other
Height	0	Equipment Room				GAS NETER
Housekeeping		HOOD & DUCT SUPP.		SUPERVISION		Condition
Ne Smoking Signs		Condition	24.	Sprinkler System	$\Pi$	Protection
CEILING		Serviced		Fire Alarm System	П	ADDRESS
Condition 8B	0	Coverage		Sprinkler Valve	T	Adequate
PERSON INTERVIEWED:X	1.	7.1				

IN CORRIDOR -2-6-->

You are hereby requested to remedy the above noted violations of the Fire Prevention Code within days A re-inspection will be made.

INSPECTOR:

APPROVAL DATE, PERNIT ISSUED:

Symbols: **O-Violation**  +-No Violation

/-Does Not Pertain

der

1

. A.

Revised 1/13/84 I-7

# **SECTION 10.7**

Non-Scope Items: ACM Inspection Report LBP Inspection Report Radon Testing FEMA FIRMette Wetlands Map NPMS map

# Limited Asbestos-Containing Materials Inspection 1504-1508 Broadway Street Ann Arbor, Michigan

# November 11, 2013

**Prepared For:** 

Ann Arbor Housing Commission 404 North Ashley Ann Arbor, Michigan, 48103

**Prepared By:** 

ASTI Environmental 10448 Citation Drive, Suite 100 Brighton, Michigan 48116 1-800-395-ASTI

### ASTI Project 8563

Report Prepared by:

Kevin Ushery (/ Asbestos Inspector No. A34315

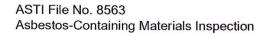
Report Reviewed by:

Robert C. Anderson P.G. Director - Site Redevelopment Services



# TABLE OF CONTENTS

<u>Sec</u>	tion	Page		
Executive Summary				
1.0	INTRODUCTION	1		
2.0 3.0	LIMITATIONS AND EXCEPTIONS PROPERTY DESCRIPTION	2 3		
4.0	ASBESTOS-CONTAINING MATERIALS INSPECTION	4		
	4.1 Previous Asbestos-Containing Materials Inspections	4		
	4.2 Asbestos Inspection Methodology	4		
	4.3 Sample Collection	4		
	4.4 Laboratory Analytical Results	5		
5.0	CONCLUSIONS AND RECOMMENDATIONS	6		
App	endices			
A B C D	Site Location Map Resume and Accreditation of Kevin Ushery Results of Sample Analysis and Chain-of-Custody Document Asbestos Sample Table			





#### **Executive Summary**

ASTI Environmental (ASTI) was retained by Ann Arbor Housing Commission to conduct a limited asbestos-containing materials inspection of apartment units at 1506-1508 Broadway Street, Ann Arbor, Washtenaw County, Michigan (Property). The information and opinions rendered in this report are for reliance by Ann Arbor Housing Commission. ASTI will not distribute or publish this report without the consent of Ann Arbor Housing Commission, except as required by law or court order. The services provided by ASTI in completing this assessment have been provided in a manner consistent with the normal standards of the profession. No other warranties, expressed or implied, are made.

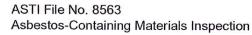
ASTI's scope of work included sampling of suspect homogeneous ACMs in general conformance with the National Emission Standards for Hazardous Air Pollutants (NESHAP) 40 CFR Part 61 Subpart M and ASTME2356-10 Standard Practice for Comprehensive Building Asbestos Surveys. No destructive or intrusive sampling was conducted.

Based on the ACM inspection conducted by ASTI on October 15th and 16th, 2013, no ACMs were identified on the Property.



#### **1.0** INTRODUCTION

ASTI Environmental (ASTI) was retained by Ann Arbor Housing Commission to conduct an asbestos-containing materials inspection of the apartment units at 1506-1508 Broadway Street, Ann Arbor, Michigan (Property). The inspection was performed for the benefit of Ann Arbor Housing Commission and ASTI acknowledges that only said party may rely on the contents and conclusions presented in this report.





#### 2.0 LIMITATIONS AND EXCEPTIONS

ASTI's scope of services did not include destructive or intrusive testing of interstitial spaces, such as wall cavities, between buildings floors/sealed ceiling spaces, confined spaces, and fire doors. ASTI's scope of work included inspection of all units at the Property. Any suspect materials not sampled should be presumed to be asbestos-containing materials (ACMs). Suspect materials not identified within this report may be encountered in inaccessible cavities, chases, floor cavities, etc. during renovation activities. These materials must be presumed ACM until they can be sampled and analyzed for asbestos content.

ASTI Material/Description No. Stucco			2220			
	cription	Functional Space	Sample Location	Friability	Asbestos Result	Quantity
		1504-APT 1	Kitchen ceiling	ш	DAD	
5B Stucco		1504-APT 1	Living room ceiling	u.	NAD	NO
5C Stucco		1504-APT 1	Hall celling	u	NAD	
6A Vinyl Flooring/ 2'x2' tan	2'x2' tan	1506-APT 4	Kitchen floor	ЧN	NAD	
6B Vinyl Flooring/ 2'x2' tan	2'x2' tan	1506-APT 4	Kitchen floor	NF	NAD	-600 SF per
6C Vinyl Flooring/ 2'x2' tan	2'x2' tan	1506-APT 4	Kitchen floor	ЧF	NAD	5
7A Stucco		1506-5-8	Basement wall	u.	DAN	
7B Stucco	_	1506-5-8	Basement wall	u.	DAD	NO
7C Stucco		1506-5-8	Basement wall	u.	NAD	
8A Stucco		1508-APT 8	Living room ceiling	ш.	NAD	
8B Stucco		1508-APT 8	Living room ceiling	u.	DAD	ŐZ
8C Stucco		1508-APT 8	Living room ceiling	ц	DAD	
9A Vinyl Flooring/ 12"x12" mixed beige	2" mixed beige	1508-APT 1	Bathroom floor	ЧЧ	DAD	
9B Vinyl Flooring/ 12"x12" mixed beige	2" mixed beige	1508-APT 1	Bathroom floor	цN	DAD	~30 SF per Unit
9C Vinyl Flooring/ 12"x12" mixed beige	2" mixed beige	1508-APT 1	Bathroom floor	ЧN	DAD	
10A Cream Covebase/Glue	ase/Glue	1506-APT 4	Kitchen wall base	μN	NAD	
10B Cream Covebase/Glue	ase/Glue	1508-APT 1	Kitchen wall base	ЦZ	NAD	NQ
10C Cream Covebase	ebase	1508-APT 1	Kitchen wall base	ЧЧ	NAD	
11A Floor tile 12"x12" white Mastic	12" white	1504	Hall floor	NF	DAD	
11B Floor tile 12"x12" white Mastic	12" white	1506	Hall floor	ЧN	NAD	~200 SF per Unit
11C Floor tile 12"x12" white Mastic	12" white	1508	Hall floor	ЧN	NAD	
12A Floor tile 12"x12" pink Glue	12" pink	1504	Hall floor	NF	NAD	
12B Floor tile 12"x12" pink Glue	12" pink	1506	Hall floor	NF	NAD	~200 SF per Unit
12C Floor tile 12"x12" pink Glue	12" pink	1508	Hall floor	ЧN	NAD	

# Attachment D- Asbestos Sample Results 1504-1508 Broadway Ann Arbor, Michigan ASTI Proiect NO 8563

F = Friable NF = Non Friable NAD = No Asbestos Detected

lf = Lineal Feet ft2 = Square Feet

		ASTI Project No. 8563	. 8563			
ASTI Sample No.	Material/Description	Functional Space	Sample Location	Friability	Asbestos Result	Quantity
1A	Vinyl Flooring/ 12"x12" cream	1504-APT 2	Kitchen floor	ЧN	NAD	
18	Vinyl Flooring/ 12"x12" cream	1504-APT 4	Kitchen floor	ЧN	NAD	
10	Vinyl Flooring/ 12"x12" cream	1506-APT 2	Kitchen floor	ΝF	NAD	
10	Vinyl Flooring/ 12"x12" cream	1506-APT 5	Kitchen floor	NF	NAD	~30 SF per Unit
1 T	Vinyl Flooring/ 12"x12" cream	1504-APT 7	Kitchen floor	ЧN	NAD	
1F	Viny! Flooring/ 12"x12" cream	1508-APT 5	Kitchen floor	ЧĿ	NAD	
1G	Vinyl Flooring/ 12"x12" cream	1508-APT 2	Kitchen floor	ЧF	NAD	
2A	Drywall/Piaster Mortar	1504-APT 2	Wall	ΝF	NAD	
28	Drywall/Piaster Mortar	1504-APT 4	Wall	NF	NAD	
2C	Drywall/Plaster Mortar	1506-APT 2	Wall	NF	NAD	
2D	Drywall/Plaster Mortar	1506-APT 5	Wall	ЧN	NAD	Ø
2E	Drywall/Plaster Mortar	1508-APT 7	Wall	ЧZ	NAD	
2F	Drywall/Piaster Mortar	1508-APT 5	Wall	ЧZ	NAD	
2G	Drywall/Plaster Mortar	1508-APT 2	Wail	ЧЧ	NAD	
3A -	Floor tile 12"x12" Brown Mastic	1504-APT 2	Closet floor	ЧN	NAD	
38	Floor tile 12"x12" Brown Mastic	1504-APT 4	Closet floor	ЧN	NAD	
30	Floor tile 12"x12" Brown Mastic	1506-APT 2	Closet floor	ЧZ	NAD	
3D	Floor tile 12"x12" Brown Mastic	1506-APT 5	Closet floor	NF	NAD	~8 SF per Unit
3E	Floor tile 12"x12" Brown Mastic	1508-APT 7	Closet floor	ЧZ	NAD	
3F	Floor tile 12"x12" Brown Mastic	1508-APT 6	Closet floor	ЧZ	NAD	
3G	Floor tile 12"x12" Brown Mastic	1508-APT 2	Closet floor	ЧĿ	NAD	
4A	Brown Covebase	1504-APT 4	Kitchen walls	NF	NAD	
48	Brown Covebase	1506-APT 2	Kitchen walls	NF	NAD	-301 E ner
4C	Brown Covebase	1508-APT 7	Kitchen walls	NF	NAD	Curt
4D	Brown Covebase	1508-APT 5	Kitchen walls	NF	NAD	
4E	Brown Covebase/Glue	1508-APT 2	Kitchen walls	NF	NAD	

Attachment D- Asbestos Sample Results 1504-1508 Broadway Ann Arbor, Michigan ASTI Proioct NO 8563

> F = Friable NF = Non Friable NAD = No Asbestos Detected

Bold = Positive for asbestos NQ = Not Quantified NA = Not Analyzed

> lf = Lineal Feet ft2 = Square Feet

Lead-Based Paint Inspection Broadway Terrace Apartments 1504 – 1508 Broadway Street Ann Arbor, Michigan

Inspection Date: March 21 – March 22, 2016 Report Date: March 31, 2016

#### **Building Owner:**

Ann Arbor Housing Commission 727 Miller Road Ann Arbor, Michigan 48103 734.794.6720

Prepared For: Ann Arbor Housing Commission 727 Miller Road Ann Arbor, Michigan 48103 734.794.6720

#### Report Prepared By:

ASTI Environmental 10448 Citation Drive Suite 100 Brighton, Michigan 48116 800.395. ASTI

#### ASTI Project No.: 9587

Report Prepared by:

Lucas A. Wright Lead Inspector/Risk Assessor No. P-06369

Report Reviewed by:

Robert C. Anderson PG Director – Site Redevelopment Services



#### TABLE OF CONTENTS

<u>Sectio</u>	<u>n</u>	Page
	age of Contents tive Summary	i ii iii
<b>1.0</b> 1.1 1.2 1.3	<b>Purpose and Scope of Work</b> Project Limitations Names and Labels of Buildings, Rooms and Walls Regulatory Information	<b>1</b> 1 2
2.0	Property Description	2
<b>3.0</b> 3.1 3.2	Survey Methodology Unit Selection Process Lead Inspection	<b>2</b> 2 2
<b>4.0</b> 4.1	Results Lead-Based Paint Inspection Results	<b>3</b> 3
5.0	Conclusions and Recommendations	3
6.0	Disclosure	4
7.0	Re-evaluation Schedule	4
8.0	Poison Prevention	4
9.0	Definitions	5

#### FIGURES

- 1 Site Location Map
- 2 Site Features Map

#### TABLES

- 1 All Positive XRF Readings
- 2 Summary of Lead Hazards

#### APPENDICES

- A Resume and Credential of Lucas Wright
- B Site Photographs
- C All XRF Readings
- D Building Condition Form
- E HUD Standard Reevaluation Schedules



#### **Executive Summary**

ASTI Environmental (ASTI) conducted a Lead-Based Paint (LBP) Inspection of Broadway Terrace Apartments located at 1504 – 1508 Broadway Street, in Ann Arbor, Michigan (the "Property"), between March 21 – March 22, 2016 on behalf of the Ann Arbor Housing Commission. As guidance, ASTI's work used the U.S. Department of Housing and Urban Development (HUD) *Guidelines for the Evaluation and Control of Lead-Based Paint Hazards in Housing*, (2012) and the Michigan Lead Hazard Control Rules. This LBP Inspection Report was prepared for the benefit of the Ann Arbor Housing Commission and the United States Department of Housing and Urban Development (HUD); and ASTI acknowledges that said parties may rely on the contents, conclusions, and recommendations presented in this report.

The services provided by ASTI in completing this assessment have been provided in a manner consistent with the normal standards of the profession. No other warranties, expressed or implied, are made.

#### Lead Inspection

ASTI collected 1,836 measurements of painted surfaces. Of these measurements, 92 were positive for LBP. Visual inspections of the 92 areas of LBP revealed that four of those areas were deteriorated and therefore considered paint-lead hazards. LBP was identified on the following components:

- Banisters
- Baseboards
- Closet
- Closet Doors
- Door Casings
- Door Jambs
- Porch Roof
- Roof Eaves
- Railings
- Window Sills
- Window Frames
- Windows Casings

In addition to the above, ten other components were found to contain LBP in various locations on the property. A total of 5% of components tested contained LBP. Refer to Table 1 for specific locations of the LBP components identified.

#### Conclusions and Recommendations

Based on the results of the lead inspection, the Property currently contains lead-based paint. Four of the areas identified with LBP were deteriorated, thus remediation action is proposed for the deteriorated paint. In addition the preparation of an Operation and Maintenance Plan, along with its implementation, as well as compliance with the appropriate



HUD's re-evaluation schedule is required. Refer to Table 3 Hazard Mitigation Options for appropriate mitigation options for identified LBP hazards.



ASTI Project No.: 9587

#### 1.0 PURPOSE AND SCOPE OF WORK

This report has been prepared to present the results of a Lead-Based Paint (LBP) Inspection of the Broadway Terrace Apartments located at 1504 – 1508 Broadway Street, in Ann Arbor, Michigan (the "Property"). Refer to the attached Figure 1 (Site Location Map) for the approximate site location. As guidance, ASTI's work used the United States Department of Housing and Urban Development (HUD) and the United State Environmental Protection Agency (EPA) statutes, regulations, and guidelines, as well as Michigan Lead Hazard Control Rules. This LBP Inspection was prepared for the benefit of the Ann Arbor Housing Commission and the HUD, and ASTI acknowledges that said parties may rely on the contents, conclusions and recommendations presented in this report.

The LBP Inspection activities were initiated on March 21, 2016 and completed on March 22, 2016. The LBP Inspection activities were conducted by Lucas Wright, Michigan Lead Risk Assessor No. P-06369. Mr. Wright's certifications are provided in Appendix A.

The purpose of the assessment was to identify the presence of any existing LBP that might exist within the units and/or common areas of the various buildings as required for a federally funded renovation of a multi-family property. A LBP Inspection is a surface-by-surface investigation to determine the presence of LBP.

#### 1.1 Project Limitations

Through the completion of an LBP Inspection, problems or limitations can be encountered including areas or surfaces which cannot be tested, locked doors, inclement weather, etc. Accordingly, there may be materials that could not be tested. These materials must be assumed to be LBP and treated as such. However, all items and materials were believed to be accessible and therefore, no materials need to be assumed to be LBP.

#### 1.2 Names and Labels of Buildings, Rooms and Walls

Locations of components in rooms or on exterior facades are described as:

Side *A* is the side facing the street or the side with the principal entrance. Side *B* is the side to the left when viewed from the street or principal entrance.

Side C is the rear when viewed from the street.



Side D is the right side when viewed from the street.

#### 1.3 Regulatory Information

The scope of work (LBP Inspection) completed was conducted in general accordance with federal regulations (24 CFR Part 35 and 40 CFR Part 745) and Michigan Lead Hazard Control Rules, as well as protocols in *Guidelines for the Evaluation and Control of Lead-Based Paint Hazards in Housing* (2012). Results of the LBP Inspection are compared to relevant standards promulgated by HUD, EPA and the State of Michigan.

#### 2.0 PROPERTY DESCRIPTION

The Property includes three multi-family apartment buildings, constructed prior to 1978. The apartment buildings are generally constructed with a slab on-grade foundation system, exterior brick walls, vinyl siding, wood framing and asphalt shingle roofs. The interior of the buildings contained carpet, paint, base cove, resilient floor tiles, vinyl flooring, ceramic tiles, laminate, wood trim, aluminum clad windows, drywall, concrete and plaster walls. A Site Features Map is provided as Figure 2. Refer to Appendix B for photographs of the Property.

#### 3.0 SURVEY METHODOLOGY

#### 3.1 Unit Selection Process

Based on the age of construction, ASTI evaluated all 20 apartment units on the Property. In addition, the basement area, laundry room, stairwells, and building exteriors were evaluated as part of the inspection.

#### 3.2 Lead Inspection

During the evaluation, ASTI collected 1,836 measurements of painted surfaces using a Thermo Scientific Niton XLp X-Ray Fluorescence (XRF) instrument. Identification of LBP was completed using a Niton x-ray fluorescence analyzer (XRF), Model No. XLp300A (Serial No. 24585), equipped with a 40 mCi 109Cd radioisotope source. The source was placed in service in 2015 and is calibrated at the start of each inspection, during the inspection, and at the conclusion of the each inspection. Refer to Appendix D for a summary of all of the XRF measurements collected and Table 1 for all positive XRF readings. Refer to Appendix E for a copy of the building condition forms completed by ASTI personnel during the LBP inspection.



#### 4.0 RESULTS

#### 4.1 Lead-Based Paint Inspection Results

During the evaluation, ASTI collected 1,836 measurements of painted surfaces. Review of the data revealed 92 positive measurements for LBP (lead measured at or greater than 1.0 mg/cm<sup>2</sup>) were identified. The remaining 1,744 measurements were calibration checks, nulls or negative measurements.

Visual inspection of the painted surfaces containing LBP revealed the presence of four areas of deteriorated paint. Refer to Table 1 for a summary of the positive LBP identified. LBP was identified on the following components:

- Banisters
- Baseboards
- Closet
- Closet Doors
- Door Casings
- Door Jambs
- Porch Roof
- Roof Eaves
- Railings
- Window Sills
- Window Frames
- Windows Casings

Refer to Table 1 for specific locations of the LBP components identified above.

#### 5.0 CONCLUSIONS AND RECOMMENDATIONS

Based on the results of the LBP Inspection, the Property contains LBP. ASTI recommends the following activities be implemented to address the presence of the LBP.

- Based on the results of the lead inspection, the Property currently contains four LBP hazards.
- In addition, the preparation of an Operation and Maintenance Plan, along with its implementation, and compliance with the appropriate HUD's re-evaluation schedule required.



Table 2 - Summary of Lead Hazards Including Abatement and Interim Control Options

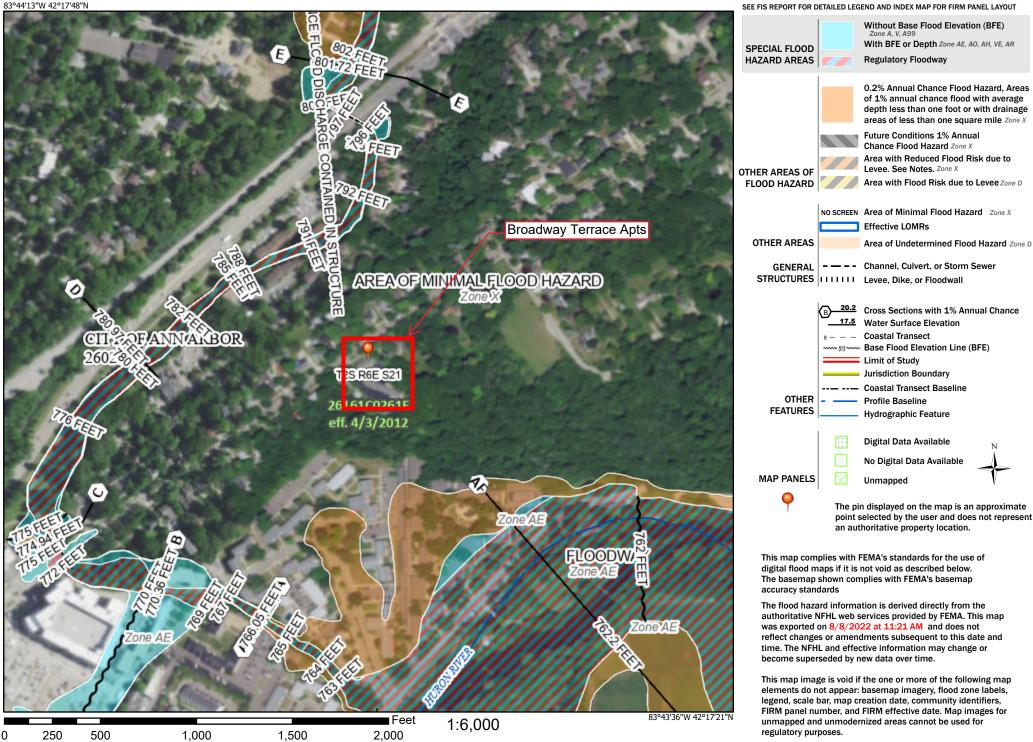
Client:	Ann Arbor Housing Commission	Commission	
Inspection Location:	1504 - 1506 Broadv	1504 - 1506 Broadway Street, Ann Arbor	
Survey Date:	March 21 - 22, 2016		Project No.: 9587
Inspector:	Luke A. Wright		Certification No. P-06369
The items listed below represent lead	based paint hazards	The items listed below represent lead-based paint hazards found at the aforementioned address. For each identified hazard, there are corresponding	azard, there are corresponding
options for performing abatement (lor	ig term) fixes and/or	options for performing abatement (long term) fixes and/or interim controls (shorter term) fixes. The client and or their general contractor need to select	general contractor need to select
the appropriate solution to address each of the hazards identified.	ich of the hazards id	entified.	
Identified Hazard	Priority <sup>1</sup>	Abatement Options	Interim Control Measures
Hazards within Structure			
Deteriorated paint was identified on the door jamb of the hall door of Unit 7 side C.	High	1) Removal and replacement of complete door systems 2) Individual component removal and on- or off-site LBP removal via wet scraping or chemical stripping. Following completion of abatement activities and cleaning, collect dust samples to demonstrate compliance with EPA and HUD standards	<ol> <li>Paint stabilization including preparation of surface, paint application and follow-up cleaning. Following completion of abatement activities and cleaning, collect dust samples to demonstrate compliance with EPA and HUD standards</li> </ol>
Deteriorated paint was identified on the door casing of the basement utility room Side D.	Нigh	<ol> <li>Removal and replacement of complete door systems 2) Individual component removal and on- or off-site LBP removal via wet scraping or chemical stripping. Following completion of abatement activities and cleaning, collect dust samples to demonstrate compliance with EPA and HUD standards</li> </ol>	<ol> <li>Paint stabilization including preparation of surface, paint application and follow-up cleaning. Following completion of abatement activities and cleaning, collect dust samples to demonstrate compliance with EPA and HUD standards</li> </ol>
Deteriorated paint was identified on the porch roof, Side C.	High	<ol> <li>Removal and replacement of trim 2) Component removal and on- or off-site LBP removal via wet scrapping or chemical stripping. Following completion of abatement activities and cleaning, collect dust samples to demonstrate compliance with EPA and HUD standards</li> </ol>	<ol> <li>Paint stabilization including preparation of surface, paint application and follow-up cleaning. Following completion of abatement activities and cleaning, collect dust samples to demonstrate compliance with EPA and HUD standards</li> </ol>
Deteriorated paint was identified on a roof eave, Side B.	High	<ol> <li>Removal and replacement of trim 2) Component removal and on- or off-site LBP removal via wet scrapping or chemical stripping. Following completion of abatement activities and cleaning, collect dust samples to demonstrate compliance with EPA and HUD standards</li> </ol>	<ol> <li>Paint stabilization including preparation of surface, paint application and follow-up cleaning. Following completion of abatement activities and cleaning, collect dust samples to demonstrate compliance with EPA and HUD standards</li> </ol>

1) Priority Rankings) High - Requires Immediate Attention; Moderate – Requires Scheduled Attention; and Low – Attention at Owners Discretion

# National Flood Hazard Layer FIRMette



#### Legend



Basemap: USGS National Map: Orthoimagery: Data refreshed October, 2020

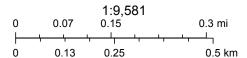
Wetlands Map Viewer



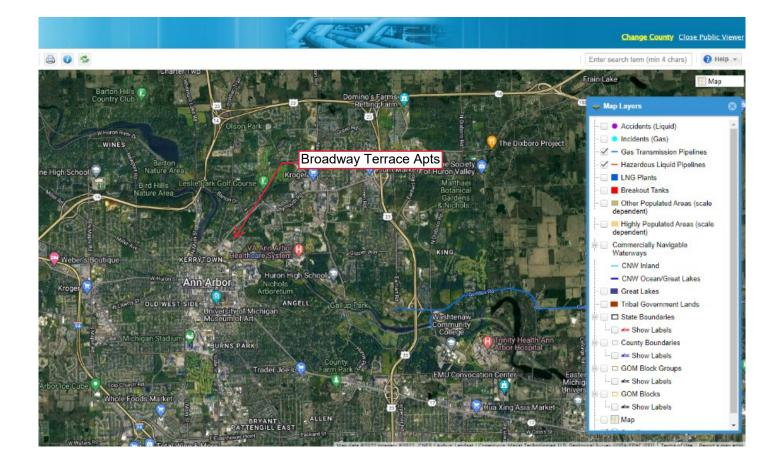
#### August 8, 2022

Part 303 Final Wetlands Inventory

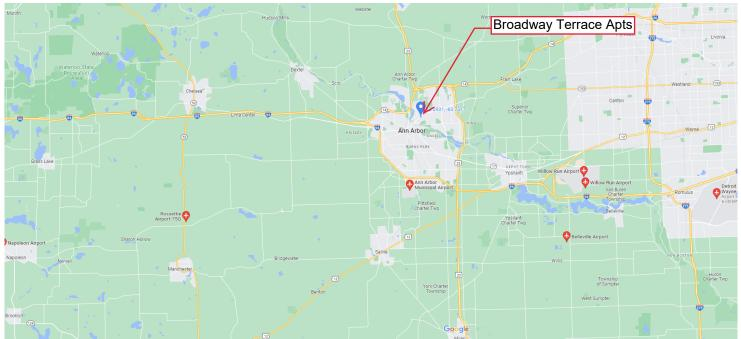
- Wetlands as identified on NWI and MIRIS maps
  - Soil areas which include wetland soils
- Wetlands as identified on NWI and MIRIS maps and soil areas which include wetland soils



Sources: Esri, HERE, Garmin, USGS, Intermap, INCREMENT P, NRCan, Esri Japan, METI, Esri China (Hong Kong), Esri Korea, Esri (Thailand), NGCC, (c) OpenStreetMap contributors, and the GIS User Community, Source: Esri, Maxar, Earthstar Geographics, and the GIS User Community



airports



Rating Hours II All fil	ters
Ann Arbor Municipal Airport           4.2         (50)           Airport · 801 Airport Dr           (734) 994-2841	Image: Website     Image: Open content of the second
Detroit Metropolitan Wayne County Airport 4.3 (10.909) International airport · 11050 W G Rogell Dr #602 Airport with a vibrant, musical tunnel (734) 247-7678	Image: Website         Image: Operation of the second
Belleville Airport 5.0 (1) Airport	Directions
Willow Run Airport           4.4         (138)           Airport · 801 Willow Run Airport         (734) 485-6666	Image: Website         Image: Open constraints
New Hudson Airport - Y47           4.9         (8)           Airport - 57751 Pontiac Trail           (248) 437-2333	Image: Website         Image: Open content of the second seco
Napoleon Airport 4.3 (7) Airport · 7859-7899 Napoleon Rd	Directions
Bishop International Airport 4.5 (1,038) International airport · 3425 Bristol Rd (810) 235-6560	Image: Website         Image: Open content           Website         Directions
Coleman A. Young International Airport 4.6 (29) International airport · 11499 Conner St (313) 628-2146	S S Website Directions
Willow Run Airport No reviews Domestic airport · Denton Rd	Directions
Ray Community Airport (57D)           4.8         (15)           Airport · 59819 Indian Trail         (586) 749-9558	S S Directions

Map data @2022 Google 2 mi L\_\_\_\_\_

**SECTION 10.8** 

**Environmental Professional Profiles** 



#### PROFESSIONAL BACKGROUND

Mr. Foerg is a Certified Professional Geologist with over 30 years in the environmental industry. Responsibilities focus on client service, project management and technical problem solving. Clients encompassed major oil companies, national retailers, automotive, developers, housing commissions, municipalities, attorneys, public school districts, charter schools and private companies.

#### **EDUCATION**

B.S., Geology, Wayne State University, 1984

#### CERTIFICATIONS

Certified Professional Geologist (CPG), American Institute of Professional Geologists (AIPG), #9977 Certified Professional Geologist (CPG), State of Kentucky, #1958 Registered Professional Geologist (RPG), State of Indiana, #1428 Certified Underground Storage Tank Professional (CP), State of Michigan, #613 Certified Lead Inspector/Risk Assessor, State of Michigan, MDCH, #P-04659 Accredited Asbestos Inspector, State of Michigan, LARA, #A40959

#### **PROFESSIONAL EDUCATION COURSES**

Sampling Strategies and Statistics Training for Part 201 Cleanup Criteria, Michigan Department of Environmental Quality (MDEQ)
Risk Based Corrective Action, Foster Wheeler
40-Hour HAZWOPER Initial Health and Safety Training
8-Hour HAZWOPER Supervisor Health and Safety Training
8-Hour HAZWOPER Health and Safety Refresher
Management & Unions Serving Together (MUST) Safety Training Certified

#### **PROFESSIONAL EXPERIENCE**

#### LANDFILL EXPERIENCE

**City of Auburn Hills, Landfill Monitoring Oversight** — Project Manager for the City of Auburn Hills during ongoing monitoring of the Oakland Heights Landfill for nearly 15 years. Duties include management of oversight monitoring, communication with the landfill monitoring contractor, the landfill consultant, and the City of Auburn Hills. Responsible for review and preparation of summary reports summarizing of quarterly and annual sampling events and presenting the information to the City of Auburn Hills Council during regular public city council meetings.

**Wayne Co. Environmental Health Dept., Solid Waste Division** — Primary responsibilities involved enforcement of solid waste and hazardous waste regulations. Performed periodic inspections of landfills and other solid waste facilities to enforce compliance with construction, operation and monitoring regulations. Responded to citizen complaints and reports of illegal dumping. Other responsibilities included participating in landfill license application review, and State of Michigan landfill groundwater monitoring program.

**Former Southfield Downs/Landfill Brownfield Redevelopment** — Performed due diligence and remediation services for the Brownfield redevelopment of a 50 acre mobile home park (Southfield Downs) that had been constructed over a former unregulated landfill. The redevelopment was performed by a leading national residential home builder. Due diligence and site characterization activities were complicated by access issues associated with the operating mobile home park. This project also involved a comprehensive hazardous material survey, the removal and closure of two underground storage tanks and the abandonment of three water supply wells. Remediation activities included asbestos abatement, hazardous material removal (miscellaneous paints, cleaners, fuel containers, refrigerant containing devices etc.), removal of over 50 fuel oil ASTs and sampling/characterization/disposal of eight electrical transformers. In addition, over 45,000 tons of waste materials were removed from 17 separate disposal cells and over 500,000 gallons of water entrained within the waste was removed. The redevelopment involved the construction of residential condominiums and for-sale homes.

#### **DUE DILIGENCE**

**Environmental Due Diligence, National Automotive Dealership Program**— Lead technical resource and client contact for Big 3 automotive manufacturer national dealership program. Managed National Dealership Program which involved expeditious evaluation (Phase I and II ESAs and environmental compliance surveys) of environmental due diligence issues at dealerships throughout the US. Also acted as project manager for numerous commercial and industrial investigation/remediation projects throughout the country.

**Preliminary Site Investigations, Ohio Department of Transportation** – Provided pre-construction investigation services for ODOT on I-75 interchange improvement project in northeastern Ohio. The investigations involved evaluation of potential environmental concerns that could affect proposed construction activities and subsurface evaluation of soils along proposed interchange improvement areas for the purpose of determining soil and groundwater handling procedures during construction. Activities included assessment of properties suspected of environmental impact along the corridor, selection of target areas for subsurface investigation and locating soil borings, collection of soil and groundwater samples in target areas and a comprehensive report of the results, including recommendations of soil and groundwater handling.

**Property Transactions, Environmental Due Diligence** — Provided due diligence and property consulting for national housing developer. Projects ranged in size from 40 to 150 acres and included both brownfield and greenfield sites. Services included environmental assessments, remediation, geotechnical studies, groundwater monitoring, UST removals/closures, construction testing, predemolition hazardous material surveys and abatement, demolition oversight and various engineering tasks.

**Multi-Site Property Transactions, Environmental Due Diligence** — Provided expedited due diligence and property consulting for an entity seeking to purchase a portfolio of high end sea food restaurants located in the eastern US from Michigan to Florida. The due diligence had to be completed within a six week timeframe. Activities included Phase Is at each of the sites and Phase IIs at approximately half of the sites. Significant challenges included a short (six weeks) due diligence period and access issues associated with assessing luxury establishments.

**Site Acquisition, Environmental Due Diligence** — Provided Phase I and Phase II ESAs on multiple brownfield sites for urban school district in southeast Michigan. District is located in an area that has been developed since the late 1800's and several of the properties were formerly utilized for industrial purposes. Duties included Phase I ESAs, soil and groundwater sampling, Baseline Environmental Assessments/Due Care Plans, remediation and UST removal/closures.

**NEPA** – Mr. Foerg's experience includes gathering data and preparing National Environmental Protection Act (NEPA) statutory compliance reports for compliance with HUD funded projects (24 CFR Part 58).

#### LUST/UST

**Multisite Project Management, Michigan** — Certified UST professional, senior technical review and program manager for more than 350 retail petroleum facilities owned and operated by three major oil companies. Responsibilities included client communication, technical report review and signoff as Certified UST professional. Project work included UST removals, initial abatement measures, site assessments, site investigations, corrective actions, and remediation.

**Risk Based Site Closures, Michigan** — Involved with the implementation of RBCA for commercial, industrial, municipal and educational clients to include risk assessment, exposure pathway determination, reporting, and closure. Supervised closures of more than 60 sites under RBCA. Attended MDEQ and ASTM training courses on RBCA.

#### **REMEDIATION/BROWNFIELDS**

**UAW-GM Center for Human Resources, Detroit, Michigan** - Designed and implemented remedial investigation of former industrial property on the banks of the Detroit River and negotiated MDEQ approved limited closure. Implemented and managed full time environmental health and safety monitoring program during the redevelopment of property into the UAW-GM Center for Human Resources. Program length exceeded two years and involved full time staff member monitoring of environmental conditions, rapid response to discovery of environmental issues, and a fugitive dustmonitoring network.

**Roosevelt Refinery, Mount Pleasant, Michigan** - Co-authored an Interim Remedial Action Plan for the former Roosevelt (Total) refinery located in Mt. Pleasant, Michigan. The site had been ranked as the second highest scoring Act 307 (Pre Act 451) site in Michigan. The IRAP involved a combination of deed restrictions, bioremediation, soil vapor extraction, excavation, engineered exposure barriers, sediment dredging and sheet pile barriers. **Former Herman Gardens Public Housing Development, Detroit, Michigan** - Designed and implemented HUD Environmental Assessment and Construction Readiness Assessment for the former Herman Gardens Public Housing Development in Detroit, Michigan. The project site encompasses 139 acres and was demolished in the 1990s. The redevelopment of the site is considered the largest and most significant public housing project in the City. Project included focused geophysical, geotechnical and environmental characterization, Brownfield Support, MDEQ negotiations, remedial cost estimates and MSHDA financing support.

#### ASBESTOS/LEAD BASED PAINT

**Detroit Housing Commission - Professional Services Contract for Industrial Hygiene and Environmental Services** - Services consisted primarily of expedited Agency-Wide Asbestos Surveys and Lead Based Paint Inspections/Risk Assessments on numerous multi-family (typically high rise buildings) developments and hundreds of scattered single family homes throughout Detroit. Subsequent to the abatement of identified regulated asbestos containing materials and/or lead based paint hazards, clearance testing was performed.

**Confidential Redevelopment of 125 Unit Apartment Building in Detroit, Michigan** – The building, located in the New Center area was originally constructed in the early 1900's and had been vacant for approximately 10 years. Due Diligence activities included Phase I and Phase II ESAs in accordance with MSHDA and HUD requirements. Asbestos and lead based paint activities included a comprehensive pre-renovation asbestos survey in accordance with NESHAP and a lead based paint inspection based on HUD's random statistical protocol. The work was complicated by the poor condition of the building's interior components and because it was determined that the building had actually been constructed in 2 separate phases.

**Miscellaneous Residential, Commercial, Industrial and Educational Projects in Michigan and Ohio**- Managed numerous asbestos and lead based paint projects for various clients in Michigan and Ohio. Projects were often associated with other due diligence activities and included one or more of the following services: asbestos surveys in accordance with NESHAP and or AHERA protocols; preparation of Operation and Maintenance or AHERA Management plans; lead based paint inspections and risk assessments in accordance with Michigan, Ohio, HUD and/or MSHDA protocols; development of abatement specifications; contractor procurement; abatement oversight/air sampling; and, clearance sampling.

#### **PROFESSIONAL AFFILIATIONS**

American Institute of Professional Geologists – Former Officer MDEQ UST Stakeholders Workgroup – AIPG Representative MDEQ Landfill Redevelopment Guidance Peer Review Committee MDEQ Groundwater Evaluation Guidance Peer Review Committee



Julie Anna Pratt Senior Project Professional

environmental consulting solutions 523 W. Sunnybrook Drive, Royal Oak, Michigan 48073

#### PROFESSIONAL BACKGROUND

Ms. Pratt is a Certified Industrial Storm Water operator and also has over 25 years of professional experience in the environmental consulting industry. As a Senior Project Professional, Ms. Pratt is responsible for coordinating and managing environmental contamination and compliance projects for industrial, commercial, residential, and municipal clients. **EDUCATION** 

B.S., 1993, Biochemistry – Michigan State University, East Lansing, Michigan

#### **PROFESSIONAL EDUCATION COURSES**

ASTM Certification in RBCA Applied at Petroleum Release Sites 40-Hour HAZWOPER Initial Health and Safety Training 8-Hour HAZWOPER Health and Safety Refresher

#### **PROFESSIONAL EXPERIENCE**

Ms. Pratt has particular expertise in Phase I and Phase II Environmental Site Assessments, environmental site investigations, due diligence, Baseline Environmental Assessments, and Risk-Based Corrective Action (RBCA) analyses. Ms. Pratt also has experience in a variety of regulatory compliance areas, including pollution prevention, storm water plans, landfill compliance, and liquid industrial waste.

#### **DUE DILIGENCE**

Landowners, potential purchasers and financial institutions have relied on Ms. Pratt's guidance to ensure timely and trouble-free property transactions. Provided key assistance in property transactions, saving time, money, and unnecessary actions by demonstrating a thorough knowledge and understanding of due diligence requirements and applicable regulations.

**Phase I Environmental Site Assessments**— Ms. Pratt has performed or managed more than 250 Phase I Environmental Site Assessments (ESA) for sites ranging from vacant lots and agricultural property to major industrial and commercial facilities. Phase I ESA's were conducted in accordance with the All Appropriate Inquiry (AII) standard compliant with 40 CFR 312 and ASTM Standards as well as MSHDA, SBA and financial institution requirements.

**Phase II Environmental Site Assessments**—On projects with recognized environmental conditions (RECs), Phase II ESA's were completed expeditiously, consisting of a scope of work that would be considered reasonable and sufficient to identify the presence, nature and extent of a release as it impacts the Property.

**Baseline Environmental Assessments** – Ms Pratt has been involved with the completion of numerous Baseline Environmental Assessments (BEA's) at qualifying sites to provide liability protection from pre-existing contamination.

**Due Care Compliance** —Ms. Pratt's expertise includes Due Care considerations as outlined in Part 201 of PA 451, as amended, including Section 7a Due Care Compliance Analysis and Due Care Plan development. She has worked with property owners/developers and financial lending institutions to ensure immediate and long term due care obligations are met.

**NEPA** – Ms. Pratt's experience includes gathering data and preparing National Environmental Protection Act (NEPA) statutory compliance reports for compliance with HUD funded projects (24 CFR Part 58).

#### LUST/UST/REMEDIATION/BROWNFIELDS

Provided project assistance, regulatory reporting and remedial management of subsurface contamination in accordance with Part 213 and/or Part 201 guidelines. Managed or assisted on more than 250 sites of subsurface contamination involving the release of regulated and non-regulated petroleum products and solvents. Involved site characterization, soil and groundwater sample collection and analysis for vertical and horizontal delineation, RBCA analyses, feasibility analyses, corrective action plans, and periodic reporting to the Michigan Department of Environmental Quality (MDEQ). Has conducted aggressive free product recovery, groundwater pump-and-treat, remedial excavation and bioremediation at several sites. Also performed detailed subsurface potential receptor/migration pathway/exposure pathway evaluations in accordance with the MDEQ RBCA process.

Conducted second-opinion reviews on behalf of attorneys and insurance companies for numerous Part 201 and Part 213 facilities.

#### LANDFILL EXPERIENCE

Provided general environmental landfill compliance services, including a review of landfill operations, permits and agreements, meeting with key Landfill personnel, and performing site reconnaissance to evaluate environmental compliance, operations and daily activities. Included oversight of hydrogeologic monitoring, leachate control/management, methane management, storm water/surface water management and community nuisance elements.

#### **COMPLIANCE/PERMITTING**

Conducted evaluations of several bulk oil facilities to determine compliance with state and federal regulations associated with oil pollution prevention and spillage of oil and polluting materials. The pollution prevention activities included identification of non-compliance with state and federal regulations associated with oil pollution prevention and spillage of oil and polluting materials. Compliance was accomplished by developing and implementing alternative containment and diversionary structures to prevent the threat of a spill or release outside of the containment areas.

Assisted large-scale construction company with innovative waste hauling permitting and compliance. Generation of liquid industrial waste permits, applications, laboratory analysis, and disposal associated with concrete slurry during road construction. Also assisted with Storm Water Pollution Prevention Plan for portable concrete batch plant during airport runway construction.

**SECTION 10.9** 

**MSHDA Reliance Letter** 



#### LETTER OF RELIANCE

August 9, 2022

#### PRIVILEGED AND CONFIDENTIAL

Mr. Dan Lince, Environmental Manager Rental Development Division Michigan State Housing Development Authority 735 East Michigan Avenue Lansing, Michigan 48912

Re: MSHDA Phase I Environmental Site Assessment Broadway Terrace Apartments 1504-1508 Broadway, Ann Arbor, MI Environmental Consulting Solutions, LLC Project A108-0016 Dated: August 9, 2022

Dear Mr. Lince:

Please find enclosed the MSDHA Phase I Environmental Site Assessment Report for the subject property dated August 9, 2022 to the Michigan State Housing Development Authority.

It is our understanding that the information contained in the MSHDA Phase I Environmental Site Assessment will be used by the Authority in considering proposed financing of residential development of the subject property and, furthermore, that the Authority may rely upon the Phase I Environmental Site Assessment as if it were issued to the Authority.

I **represent** that the attached is a true, correct and complete copy of the MDHA Phase I Environmental Site Assessment for the above captioned property and that the report represents my professional opinion of the site as of this date and that I meet the definition of an Environmental Professional as defined in Section 312.10 of 40 CFR 312. I also **represent** that the Phase I Environmental Site Assessment including the evaluation, recommendations, and conclusions as of this date has been performed in conformance with the scope and limitations of the ASTM Practice E 1527-13, ASTM Practice E 2600-15 and MSHDA'S Environmental Review Requirements for 2022.

Sincerely, Environmental Consulting Solutions, LLC

rew J. Foera, CPG President

### **SECTION 10.10**

## Professional Liability Insurance Certificates Signed Proposal

4					пп				DATE	(MM/DD/YYYY)
1	CORD CERI		IC.	ATE OF LIA	BIL		JUKA		10	)/28/2021
C B	THIS CERTIFICATE IS ISSUED AS A MATTER OF INFORMATION ONLY AND CONFERS NO RIGHTS UPON THE CERTIFICATE HOLDER. THIS CERTIFICATE DOES NOT AFFIRMATIVELY OR NEGATIVELY AMEND, EXTEND OR ALTER THE COVERAGE AFFORDED BY THE POLICIES BELOW. THIS CERTIFICATE OF INSURANCE DOES NOT CONSTITUTE A CONTRACT BETWEEN THE ISSUING INSURER(S), AUTHORIZED REPRESENTATIVE OR PRODUCER, AND THE CERTIFICATE HOLDER. IMPORTANT: If the certificate holder is an ADDITIONAL INSURED, the policy(ies) must be endorsed. If SUBROGATION IS WAIVED, subject to									LDER. THIS E POLICIES
ll ti		s an certa	ADD ain p	ITIONAL INSURED, the policies may require an en	oolicy(i dorsen	es) must be nent. A stat	endorsed. ement on thi	If SUBROGATION IS W s certificate does not c	AIVED	, subject to ights to the
_	DUCER	cinc	114(3).		CONTAC	Michael	Obrzut			
Ma	rtin Insurance Agency Inc. 7 Main Street -Rear				NAME: PHONE (A/C, No E-MAIL ADDRES	, Ext): 248.65	1.7272	FAX (A/C, No)		
	chester, Michigan 48307				ADDRES			DING COVERAGE		NAIC #
					INCLIDE	RA: Auto Ov		IDING COVERAGE		NAIC #
INSI	JRED				INSUDE	B. Liberty I	Mutual Compa	any		
	Environmental Consulting Sol	ution	s. LL	с			ester Insuran			
	523 West Sunnybrook		Telef		INSURE					
Royal Oak, MI 48073										
					INSURE					
COVERAGES CERT			ATE	NUMBER:	INSURE	RF:		REVISION NUMBER:		
THIS IS TO CERTIFY THAT THE POLICIES O			_	Contraction in a statement of the statem	E BEEN	ISSUED TO			HE POI	ICY PERIOD
II C	INDICATED. NOTWITHSTANDING ANY REQUIREMENT, TERM OR CONDITION OF ANY CONTRACT OR OTHER DOCUMENT WITH RESPECT TO WHICH CERTIFICATE MAY BE ISSUED OR MAY PERTAIN, THE INSURANCE AFFORDED BY THE POLICIES DESCRIBED HEREIN IS SUBJECT TO ALL THE TE EXCLUSIONS AND CONDITIONS OF SUCH POLICIES. LIMITS SHOWN MAY HAVE BEEN REDUCED BY PAID CLAIMS.						WHICH THIS			
			SUBR WVD	POLICY NUMBER		POLICY EFF (MM/DD/YYYY)	POLICY EXP (MM/DD/YYYY)	LIMI	TS	
	GENERAL LIABILITY	INGIN				1	(	EACH OCCURRENCE	s	2,000,000
							DAMAGE TO RENTED PREMISES (Ea occurrence)	s	50,000	
			X 43-218			09/14/2021	09/14/2022	MED EXP (Any one person)	s	10,000
A	General Liability	х		43-218154-01				PERSONAL & ADV INJURY	s	1,000,000
				43-218154-01		00/11/2021	09/14/2022	GENERAL AGGREGATE	s	4,000,000
	GEN'L AGGREGATE LIMIT APPLIES PER:						PRODUCTS - COMP/OP AGG	s	4,000,000	
									\$	
-								COMBINED SINGLE LIMIT	s	2,000,000
	ANY AUTO							(Ea accident) BODILY INJURY (Per person)	S	
A	ALL OWNED SCHEDULED	X		43-218154-01		09/14/2021	09/14/2022	BODILY INJURY (Per accident		
2	AUTOS AUTOS NON-OWNED AUTOS	~		40-210104-01		00/14/2021	03/14/2022	PROPERTY DAMAGE	S	
	HIRED AUTOS X NON-OWNED AUTOS			-				(Per accident)	s	
		-1							-	1,000,000
		v		50-877972-00		00/14/2022	09/14/2022	EACH OCCURRENCE	\$	1,000,000
A	EXCESS LIAB CLAIMS-MADE	Х		50-6/19/2-00	F. 8	09/14/2022	09/14/2022	AGGREGATE	\$	
-	DED RETENTION \$							WC STATU- OTH	\$	
	AND EMPLOYERS' LIABILITY Y/N							TORY LIMITS ER	-	500,000
В		N/A		WC0634S546902-014		04/23/2021	04/23/2022	E.L. EACH ACCIDENT	\$	500,000
	(Mandatory in NH) If yes, describe under						E.L. DISEASE - EA EMPLOYE			
	DÉSCRIPTION OF OPERATIONS below		-					E.L. DISEASE - POLICY LIMIT	\$	500,000
с	Environmental Consultants Professional & Pollution Libability			G71182186001		09/30/2021	09/30/2022	\$5,000,000 Each Oc \$5,000,000 Aggrega		ce
	DESCRIPTION OF OPERATIONS / LOCATIONS / VEHICLES (Attach ACORD 101, Additional Remarks Schedule, if more space is required)									
CE	RTIFICATE HOLDER				CANC	ELLATION				

Michigan State Housing Development Authority 735 E Michigan Ave.	SHOULD ANY OF THE ABOVE DESCRIBED POLICIES BE CANCELLED BEFORE THE EXPIRATION DATE THEREOF, NOTICE WILL BE DELIVERED IN ACCORDANCE WITH THE POLICY PROVISIONS.
Lansing, MI 48912	AUTHORIZED REPRESENTATIVE

ACORD 25 (2010/05)

© 1988-2010 ACORD CORPORATION. All rights reserved.

The ACORD name and logo are registered marks of ACORD



July 11, 2022

Jennifer Hall Executive Director Ann Arbor Housing Commission 2000 S. Industrial, Ann Arbor MI 48104

#### Re: Proposal for Phase I Environmental Site Assessment 1504 – 1506 Broadway Ann Arbor, MI 48105 ECS Proposal 1831p

Dear Ms. Hall,

Environmental Consulting Solutions, LLC (ECS) is pleased to provide this proposal to conduct a Phase I Environmental Site Assessment (ESA) of the referenced property.

ECS will complete a Phase I ESA for the subject property and provide a written report summarizing the work performed, results, and conclusions. The Phase I ESA will be performed in general accordance with the All Appropriate Inquiry (AAI) rules and ASTM E 1527-13 Standard for Phase I ESAs.

It is our understanding that MSHDA funding may be involved with the Project. Therefore, the scope of work will also include the non-scope services typically done as part of a MSHDA Phase I (i.e., lead, asbestos, noise, wetlands, etc.) as summarized in the January 2022 MSHDA-Rental Development Division Environmental Review Requirements. Please note, the proposed scope of services does not include lead based paint or asbestos sampling.

ECS will complete the proposed services within 30 days from the date the contract is awarded. Adherence to this deadline is also contingent upon timely receipt of the requested information and access to the property. The proposed cost for the Phase I ESA is

ECS will provide the report and attachments in electronic format. Should paper copies be required, additional fees may apply. All work will be performed and reviewed by personnel that meet the EPA definition of Environmental Professional.

Please note that a title search is not included in the proposed scope of work. If required (i.e., when other historical references do not provide ECS with sufficient knowledge of past site occupancies and uses to render a supportable determination regarding the environmental condition of the site), a 50-year title search can be provided on a cost plus 10 percent basis.

To prepare a complete and thorough report, we request that you provide the following:

- A knowledgeable site contact;
- A legal description and/or site plan of the property; and,
- Access to the property.

ECS's General Conditions are attached and made part of this proposal. Payment terms are net 30 days. Client agrees to pay a finance charge of one and one-half percent (1-1/2%) per month on past due accounts.

If this proposal meets with your approval, please sign in the space provided below and return a copy to us.

Thank you for the opportunity to provide this proposal. If you have any questions, please contact me at 248-763-3639.

Sincerely, ENVIRONMENTAL CONSULTING SOLUTIONS, LLC

whe J. Forg

Andrew J. Foerg, CPG President

Enclosure

Signed	huf Har	
Signed	huf Har	

Date 7/11/2022