PHASE I ENVIRONMENTAL SITE ASSESSMENT

PUBLIC PARKING LOT **353 S MAIN STREET** ANN ARBOR, WASHTENAW COUNTY, MICHIGAN



ECS PROJECT A108-0015 December 10, 2021

Prepared for:

JENNIFER HALL **EXECUTIVE DIRECTOR** ANN ARBOR HOUSING COMMISSION 2000 S. INDUSTRIAL, ANN ARBOR MI 48104

Submitted by: e

environmental consulting solutions

523 W. SUNNYBROOK DRIVE ROYAL OAK, MICHIGAN 48073 (248) 763-3639 www.environmentalconsultingsolutions.com environmental consulting solutions 523 W. Sunnybrook Drive, Royal Oak, Michigan 48073

December 10, 2021

Jennifer Hall Executive Director Ann Arbor Housing Commission 2000 S. Industrial, Ann Arbor MI 48104

Re: Phase I Environmental Site Assessment Public Parking Lot 353 S Main Street Ann Arbor, Washtenaw county, Michigan Environmental Consulting Solutions, LLC Project A108-0015

Dear Ms. Hall:

Environmental Consulting Solutions, LLC (ECS) has completed the Phase I Environmental Site Assessment (ESA) of the above referenced property in the City of Ann Arbor, Washtenaw County, Michigan.

The project includes one parcel of land currently operated as a public parking lot at the corner of S Main Street and E William Street. The results of the Phase I ESA are presented in the attached Report.

Please note that as of the date of this report, completed questionnaires have not been received. Prior to completion of the MSHDA cover sheet and reliance letter for submittal to MSHDA, the User questionnaire will need to be completed and returned for incorporation into the report.

We are pleased to provide this service and hope that we can be of service in the future. Should you have any questions or require further information, please do not hesitate to call Mr. Foerg at (248) 763-3639.

Sincerely, Environmental Consulting Solutions, LLC

lule J. Forg

Andrew J. Foerg, CPG President

TABLE OF CONTENTS

MSHDA PHASE I SUMMARY COVER SHEET

SECTION 1.0: EXECUTIVE SUMMARY	1
Section 1.1: Phase I ESA Summary and Conclusions	1
Section 1.2: Identified Data Gaps	2
Section 1.3: Liens or Activity and Use Limitations	3
SECTION 2.0: INTRODUCTION	
Section 2.1: Purpose	4
Section 2.2: Detailed Scope of Services	4
Section 2.3: Significant Assumptions	4
Section 2.4: Limitations and Exceptions	
Section 2.5: Special Terms and Conditions	5
Section 2.6: User Reliance	
SECTION 3.0: SITE DESCRIPTION	5
Section 3.1: Location and Legal Description	5
Section 3.2: Site and Vicinity Characteristics	6
Section 3.3: Current Use of the Property	6
Section 3.4: Descriptions of Structures, Roads and Other Improvements on the	he
Property	
Section 3.5: Current Uses of Adjoining Properties	6
SECTION 4.0: USER PROVIDED INFORMATION	
Section 4.1: Title Records	
Section 4.2: Environmental Liens or Activity and Use Limitations	7
Section 4.3: Specialized Knowledge of the User	7
Section 4.4: Commonly Known or Reasonably Ascertainable Information	
Section 4.5: Valuation Reduction for Environmental Issues	
Section 4.6: Reason for Performing this Phase I ESA	7
Section 4.7: Other	
SECTION 5.0: RECORDS REVIEW	
Section 5.1: Standard Environmental Record Sources	
Section 5.1.1: Site and Occupant Listings	
Section 5.1.2: Adjoining and Nearby Sites	
Section 5.1.3: Orphan Sites	
Section 5.2: Additional Environmental Records Sources	-
Section 5.2.1: Municipal Records	9
Section 5.2.2: Zoning Department Records	
Section 5.2.3: Previous Site Investigations	
Section 5.3: Physical Setting Source(s)	
Section 5.4: Historical Use Information on the Property	11
Section 5.4.1: Aerial Photographs for the Site	
Section 5.4.2: Historical Sanborn Maps for the Site	
Section 5.4.3: Local Street Directories for the Site	
Section 5.5: Historical Use Information on the Adjoining Properties	12

Section 5.5.1: Aerial Photographs for the Adjoining Properties	12
Section 5.5.2: Historical Sanborn Maps for the Adjoining Properties	
Section 5.5.3: Local Street Directories for the Adjoining Properties	13
SECTION 6.0: SITE RECONNAISSANCE	14
Section 6.1: Methodology and Limiting Conditions	14
Section 6.2: General Site Setting	
Section 6.3: Exterior Observations	14
Section 6.4: Interior Observations	15
SECTION 7.0: INTERVIEWS	
Section 7.1: Interview with Owner	
Section 7.2: Interview with "Key Site Manager"	
Section 7.3: Interview with Occupants	15
Section7.4: Interview with Local Government Officials	
Section 7.4.1: Local Fire Department	
Section 7.4.2: Local Health Department	15
Section 7.5: Interview with Others	
SECTION 8.0: EVALUATION AND REPORT PREPARATION	
Section 8.1: Findings	
Section 8.2: Opinion	
Section 8.3: Additional Investigation	17
Section 8.4: Data Gaps	17
Section 8.5: Conclusions	
Section 8.6: Additional Services	
Section 8.7: Deviations	
Section 8.8: References	
Section 8.9: Signature of Environmental Professional(s)	
Section 8.10: Qualification(s) of Environmental Professional(s)	
SECTION 9.0: NON-SCOPE CONSIDERATIONS	
Section 9.1: Friable and Non-friable Asbestos Containing Materials (ACMs)	19
Section 9.2: Lead-Based Paint	19
Section 9.3: Radon	19
Section 9.4: Special Flood Hazard Area	20
Section 9.5: Wetlands	
Section 9.6: Electromagnetic Fields	
Section 9.7: High Pressure Buried Gas Lines	
Section 9.8: Noise Analysis	
Section 9.9: Assessment of Potential Vapor Encroachment Conditions (VECs)	
Section 9.10: USTs and ASTs	22
Section 9.11: Development Site Plan Requirements	
SECTION 10.0: APPENDICES	23
Section 10.1: Site Location Map	23
Section 10.2: Site Plan	
Section 10.3: Site Photographs	23

Section 10.4: Historical Research Documentation	23
Section 10.5: Regulatory Records Documentation	23
Section 10.6: Interview Documentation	23
Section 10.7: Special Contractual Conditions between User and EP	23
Section 10.8: Qualifications of the Environmental Professionals	23
Section 10.9: MSHDA Phase I Letter of Reliance	23
Section 10.10: Environmental Professional Insurance Certificates	23

APPENDICES

- Section 10.1: Figure 1: Site Location Map
- Section 10.2: Figure 2: Aerial Site Map
- Proposed Site Plans Section 10.3: Site Photographs
- Section 10.4: Aerial Photographs
 - Historical Sanborn Maps City Directory Report
- Section 10.5: Environmental Database Report
- Section 10.6: User Disclosure Statement Correspondence with Regulatory Agencies Title Documentation and Legal Description
- Section 10.7: Non-Scope Items
- Section 10.8: Environmental Professional(s) Profiles
- Section 10.9: MSHDA Phase I Letter of Reliance
- Section 10.10: Professional Liability Insurance Certificates Signed Proposal

SECTION 1.0: EXECUTIVE SUMMARY

Section 1.1: Phase I ESA Summary and Conclusions

Environmental Consulting Solutions, LLC (ECS) has completed a Phase I Environmental Site Assessment (ESA) of the municipal public parking lot located at 353 S Main Street in Ann Arbor, Washtenaw County, Michigan (hereafter referred to as the "Site"). This Phase I ESA was conducted in general accordance with:

- The United States Environmental Protection Agency (USEPA) Standards and Practices for All Appropriate Inquiries {(AAI), 40 CFR Part 312};
- Guidelines established by the American Society for Testing and Materials (ASTM) in the *Standard Practice for Environmental Site Assessments: Phase I Environmental Site Assessment Process / Designation E 1527-13* (ASTM Standard Practice E 1527-13);
- ASTM Standard Practice for Vapor Encroachment Screening on Property involved in Real Estate Transactions / Designation E 2600-15 (ASTM Standard Practice E 2600-15); and,
- MSHDA's 2021 Environmental Review Requirements.

The Report was prepared for the exclusive use by the Ann Arbor Housing Commission, City of Ann Arbor, and the Michigan State Housing Development Authority, each of whom may rely on the Report's contents.

A summary of the parcel as provided by the Client and the City of Ann Arbor online information is as follows:

Parcel Number	Address	Details	Owner
09-09-29-406-001	353 S Main Street	~0.188 Acre parking lot	City of Ann Arbor

Reasonably ascertainable records for the Site extended back to approximately 1888. Data failure occurred prior to that date. Standard historical sources were unable to document the first developed use of the Site. Local municipal files were limited and/or not reasonably ascertainable. No other data gaps were identified during the completion of this Phase I ESA. Based on the results of ECS's assessment and additional information gathered, these limiting conditions are not considered to be significant by ASTM standards and ECS was able to draw a conclusion in regard to the prior use of the Site from the sources reviewed.

In the professional opinion of ECS, an appropriate level of inquiry has been made into the previous ownership and uses of the property consistent with good commercial and customary practice in an effort to minimize liability.

This assessment has revealed evidence of RECs in connection with the Site.

- Historic resources (i.e. Sanborn Maps, city directories) have identified several former commercial/industrial uses at the adjoining properties. Improper use, storage and handling of petroleum products and other chemicals associated with historic adjoining property use have the potential to negatively impact the Site.
 - A former dry cleaner was located about 98 feet north of the site (1908 Sanborn

map).

- A former tire repair was located about 62 feet north of the Site (1916 Sanborn map).
- A former parking garage, chem laboratory and physicist research lab were located approximately 40 feet north of the site (1925-1948 Sanborn maps).
- A former repair shop was identified immediately east of the Site in the adjoining parking garage to the east (1916 Sanborn map).
- A buried gas tank was identified approximately 45 from the Site, south of the former garage east of the site (1916-1925 Sanborn maps).
- A gas station with buried tanks was identified to the west of the Site, west of S Main Street (1948 Sanborn Map).
- A gas station with buried tanks is located to the southwest of the Site. Historic releases were addressed in 2002 in accordance with EGLE (then MDEQ) guidance. However, the gas station has since been active with several regulated USTs. There is the potential for a release or spill of petroleum products to negatively impact the site.

The following items were also identified that do not meet the definition of an REC, but may warrant further discussion.

- Residential dwellings were formerly located on the Site. Information pertaining to former basements was not available. Fill material of unknown origin may have been used for backfill material if basements were present.
- The Site was developed for residential use sometime prior to 1888. Historic heat source is unknown. Heating oil may have been used for heat source.

Conclusions

ECS has performed an Environmental Site Assessment in conformance with the scope and limitations of ASTM Practice E-1527-13, ASTM Practice E 2600-15 and the Michigan State Housing Development Authority (MSHDA) Environmental Review Guidelines for 2021 of the municipal public parking lot at 353 S Main Street in Ann Arbor, Washtenaw County, Michigan. Any exceptions to or deletions from this practice are described in the Limitations section of this report.

Evidence or indication of RECs has been revealed associated with the Site.

Section 1.2: Identified Data Gaps

ECS did not identify significant data gaps during the completion of this Phase I ESA, with the exception of the following:

• Requests were made to the City of Ann Arbor Assessing, Building and Fire Departments to review available historical records for the subject parcels. Only limited information was available.

- Reasonably ascertainable records for the Site extended back to approximately 1888. Data failure occurred prior to that date. Standard historical sources were unable to document the first developed use of the Site.
- The User Questionnaire and Owner/Operator Questionnaire were not received as of the date of this report.

No other data gaps were identified during the completion of this Phase I ESA. Based on the results of ECS's assessment and additional information gathered, these limiting conditions are not considered to be significant by ASTM standards and ECS was able to draw a conclusion in regard to the prior use of the Site from the sources reviewed.

Section 1.3: Liens or Activity and Use Limitations

The Client did not report any environmental cleanup liens against the Site that are filed or recorded under federal, tribal, state, or local law. The Client did provide ECS with a copy of an ALTA Commitment for Title Insurance dated October 28, 2021 issued by Absolute Title Inc. Schedule B, Part II, Exceptions, did not identify any activity and use limitations (AULs), such as engineering controls, land use restrictions or institutional controls, that are in place at the Site and/or have been filed or recorded in a registry under federal, tribal, state, or local law.

ECS obtained a copy of the current EGLE <u>*Remediation and Redevelopment Division Perfected*</u> <u>*Lien List*</u>. There was no information regarding environmental liens encumbering the Site.

Evaluation of the EGLE Environmental Mapper on line database did not identify AULs associated with the Site.

The summary presented above is general in nature and should not be considered apart from the entire text of the report, which contains the qualifications, considerations and Site details mentioned herein. Details of findings and conclusions are elaborated upon in this report.

SECTION 2.0: INTRODUCTION

Environmental Consulting Solutions, LLC (ECS) has completed a Phase I Environmental Site Assessment (ESA) of the municipal public parking lot property located at 353 S Main Street in Ann Arbor, Washtenaw County, Michigan (hereafter referred to as the "Site"). This Phase I ESA was conducted in general accordance with:

- The United States Environmental Protection Agency (USEPA) Standards and Practices for All Appropriate Inquiries {(AAI), 40 CFR Part 312};
- Guidelines established by the American Society for Testing and Materials (ASTM) in the *Standard Practice for Environmental Site Assessments: Phase I Environmental Site Assessment Process / Designation E 1527-13* (ASTM Standard Practice E 1527-13);
- ASTM Standard Practice for Vapor Encroachment Screening on Property involved in Real Estate Transactions / Designation E 2600-15 (ASTM Standard Practice E 2600-15); and,
- MSHDA's 2021 Environmental Review Requirements.

Section 2.1: Purpose

ECS was retained to conduct this Phase I ESA of the Site to assist the Client in a prospective property transaction. The ESA was designed to be consistent with the All Appropriate Inquiries regulations of USEPA and ASTM Standard E1527-13 and to provide the Client an objective, professional opinion of environmental risks, if any, associated with the property through the identification of RECs, to the extent feasible pursuant to the process prescribed in the Standard.

As defined in the ASTM Designation E 1527-13, the term Recognized Environmental Condition means, "..." the presence or likely presence of any hazardous substances or petroleum products in, on, or at a property: (1) due to any release to the environment; (2) under conditions indicative of a release to the environment; or (3) under conditions that pose a material threat of a future release to the environment."

Section 2.2: Detailed Scope of Services

ECS's scope-of-services is based on its proposal dated October 28, 2021 and authorized October 29, 2021 and the terms and conditions of that agreement. This Phase I ESA included the following:

- A visual survey of the property to identify areas of potential environmental concern. Color photographs taken to document the Site conditions at the time of the reconnaissance are included in this Report.
- A visual observation of neighboring properties or facilities to assess whether surface conditions on these properties may have adverse environmental impact on the Site.
- Historical land use review of the Site back to 1940 or the first developed use, whichever occurred earlier.
- Collection and review of existing published information relating to general geology, hydrogeology, and topographical information for the Site.
- A regulatory agency file search to identify federal and state listed sites of known or potential environmental concerns located within the minimum search distances from the Site as specified in ASTM E1527-13 and EPA's All Appropriate Inquiry codified in federal regulation *40 CFR, Part 312.*
- Interviews with the Site owner, the owner's representative(s), representatives of the state, county, and local regulatory agencies, or other persons with knowledge of the site.
- Vapor Encroachment Screen (VES).
- Evaluation of compiled information and preparation of a report.

Section 2.3: Significant Assumptions

ECS assumes the information reviewed in this assessment (including government records and environmental databases, prior ESAs, and historical sources) are reliable and accurate. We also assume all interviewees have responded truthfully and to the extent of their knowledge.

Section 2.4: Limitations and Exceptions

The information gathered for this Phase I ESA is limited to information that is publicly available, obtainable within reasonable time and cost constraints, and is practically reviewable. It is also limited to conspicuous visual indicators encountered during the Site reconnaissance. The ESA interpretations are made within the context of these limitations.

There were no deletions from the ASTM Standard, with the exception of the following:

 The User Questionnaire and Owner/Operator Questionnaire were not received as of the date of this report.

The findings of this report are valid as of December 10, 2021 subject to the Phase I ESA Limitations listed above.

Section 2.5: Special Terms and Conditions

To the best of ECS's knowledge, no special terms or conditions apply to the preparation of this Phase I ESA.

Section 2.6: User Reliance

The Report was prepared for the exclusive use of the Ann Arbor Housing Commission, City of Ann Arbor, and the Michigan State Housing Development Authority, each of whom may rely on the Report's contents.

ECS acknowledges that these parties may rely on the contents and conclusions presented in this report. Unless stated otherwise in writing, ECS makes no other warranty, representation, or extension of reliance upon the findings of this report to any other entity or third party.

SECTION 3.0: SITE DESCRIPTION

Section 3.1: Location and Legal Description

The Site consists of one parcel of land developed for public parking located at the northeast corner of S Main Street and E William Street. The Site is located in Section 29, Township 2 South, Range 6 East, Ann Arbor, Washtenaw County, Michigan.

A summary of the parcel as provided by the Client and the City of Ann Arbor online information is as follows:

Parcel Number	Address	Details	Owner
09-09-29-406-001	353 S Main Street	~0.188 Acre parking lot	City of Ann Arbor

The legal description of the Site is presented in Section 10.6. The table below presents the legal description as obtained from the Client provided ALTA Title Commitment:

```
Legal Description
LOT 8 EXC BEG PT E L LOT 8 2.84 FT S OF NE COR TH N 2.84 FT TH W ON N L SD LOT TO NW COR TH S
ON W L 3.65 FT TH NE TO POB B3S R4E ORIGINAL PLAT OF ANNARBOR
```

Section 3.2: Site and Vicinity Characteristics

The Site is located in downtown Ann Arbor at the northeast corner of S Main Street and E William Street. Adjoining properties include commercial and mixed-use properties.

Refer to ECS Figure 2, Aerial Site Map included in Section 10.2, which depicts the general layout of the Site.

Section 3.3: Current Use of the Property

The site parcel is developed as a public parking lot, owned and operated by the City of Ann Arbor.

Section 3.4: Descriptions of Structures, Roads and Other Improvements on the Property

There are no structures on the Site. The parcel is developed for public parking. The Site consists of asphalt paved parking and landscaping.

Section 3.5: Current Uses of Adjoining Properties

Adjoining properties were viewed from the Site and/or public roadways.

	Adjoining Properties
North	Palio Ristorante
South	E Williams Street, followed by construction of a multi-story mixed use building
East	Multi-story parking structure (4 th and William St. Deck)
West	Multi-story commercial building
Southwest	Main Street and Williams Street intersection, followed by a gas station

No obvious visual evidence of any potential environmental concerns were noted on any of the adjoining properties as observed from the property boundaries. No exterior storage or obvious UST vent pipes were noted on the adjoining properties, with the exception of the gas station to the southwest. Stockpiled soils were observed in William Street associated with ongoing construction of adjoining roadways and the adjoining building to the south.

SECTION 4.0: USER PROVIDED INFORMATION

ECS provided the User with a copy of MSHDA's User's Environmental Questionnaire and Disclosure Statement. As of the date of this report, completed questionnaires have not been received.

Section 4.1: Title Records

A chain of title or title abstract was not provided.

The User did provide ECS with a copy of an ALTA Commitment for Title Insurance dated October 28, 2021 issued by Absolute Title, Inc. Current property owner was identified as the City of Ann Arbor.

Section 4.2: Environmental Liens or Activity and Use Limitations

The Client did not report any environmental cleanup liens against the Site that are filed or recorded under federal, tribal, state, or local law. Schedule B, Part II, Exceptions, of the Title Commitment did not identify any activity and use limitations (AULs), such as engineering controls, land use restrictions or institutional controls, that are in place at the Site and/or have been filed or recorded in a registry under federal, tribal, state, or local law.

ECS obtained a copy of the current EGLE <u>*Remediation and Redevelopment Division Perfected*</u> <u>*Lien List*</u>. There was no information regarding environmental liens encumbering the Site.

Evaluation of the EGLE Environmental Mapper on line database did not identify any AUL on the Site.

Section 4.3: Specialized Knowledge of the User

The User did not report any other specialized knowledge or experience that is material to identifying recognized environmental conditions in connection with the Site.

Section 4.4: Commonly Known or Reasonably Ascertainable Information

The User did not report knowledge of any commonly known or reasonably ascertainable information within the local community that is material to RECs in connection with the Site.

Section 4.5: Valuation Reduction for Environmental Issues

The User did not report knowledge of, or reason to anticipate, a reduction in the value of the Site for environmental issues.

Section 4.6: Reason for Performing this Phase I ESA

According to client, this Phase I ESA was conducted to fulfill due diligence requirements associated with a prospective property redevelopment as well as MSHDA requirements associated with potential MSHDA funding.

Section 4.7: Other

No other information was provided by the User.

SECTION 5.0: RECORDS REVIEW

Section 5.1: Standard Environmental Record Sources

ECS retained Environmental Data Resources Inc. (EDR) to provide current environmental database information compiled by a variety of federal and state regulatory agencies. A copy of the database report is included in Section 10.5. The purpose of obtaining this data was to evaluate potential environmental risks associated with the Site, adjoining sites, and other sites that are within varying distances of up to one mile from the Site.

Section 5.1.1: Site and Occupant Listings

The EDR Report does not identify the Site in any of the database listings.

Section 5.1.2: Adjoining and Nearby Sites

The review of the referenced databases considered the potential or likelihood of contamination from adjoining and nearby sites. Only those sites that are judged to present a potential environmental risk to the Site and/or warrant additional clarification are further evaluated.

With respect to the Standard Environmental Records reviewed and the additional environmental records reviewed, there were a total of 182 federal, state or tribal listings identified within their respective search distances. A breakdown of properties identified within various search distances from the Site is as follows:

EDR Radius Map Report Number of listings identified within search distances from the Site		Site		
<1/8 mile	1/8 to ¼ mile	¼ to ½ mile	½ to 1 mile	> 1 mile
27	67	79	9	0

ECS further reviewed the EDR database lightbox online tool for sites identified within 300 feet from the Site. The following properties were identified:

Site Name	Site Name Address Database		Distance
Sir Speedy	350 S Main St	RCRA-VSQG, FINDS, ECHO	~80 ft
Grapp & Reeds Service,	402 Main St	BEA, EDR Hist Auto, RCRA-VSQG, UST,	~120 ft
Emre Fuel., Main Street		FINDS, ECHO, WDS, LUST Financial	
Convenience		Assurance	
Prickly Pear Restaurant	328 s Main St	RCRA-NonGen, FINDS, ECHO	~163 ft
DTE Electric Co., South	425 S Main St	RCRA-VSQG, FINDS, ECHO, EDR Historic	~250 ft
Main Property LLC		Auto	
(No Site Name)	314 S 4 th Avenue	Inventory	~296ft

Two of the above listed properties would be considered a potential REC to the Site based on type of type of listing and distance:

• The gas station to the southwest of the Site has active USTs in addition to documented soil and/or groundwater contamination based on the BEA and LUST database listings.

• The site located at 314 S 4th Avenue has documented soil and/or groundwater contamination based on the Inventory database listing.

ECS eliminated the remaining properties listed in the EDR database from further consideration based the separation distance and down or cross gradient locations. Therefore, the remaining properties are unlikely to significantly impact the Site.

Section 5.1.3: Orphan Sites

Three Orphan Sites were listed in the EDR Radius Report database. ECS was able to further evaluate the location of the orphan sites. Based on the distance from the Site, these sites do not appear to present a concern to the Site.

Section 5.2: Additional Environmental Records Sources

Section 5.2.1: Municipal Records

ECS submitted a Freedom of Information Act (FOIA) request to the City of Ann Arbor to receive and/or review the historical and current Assessing, Building and Fire Department records for the Site parcel. ECS also reviewed the current on-line municipal documentation. On November 23, 2021, a response was received from the City of Ann Arbor City Clerk. A current assessing record card was provided, however, historic assessing records and current/historic building and fire department records were denied indicating records were not available.

A review of the available municipal documentation indicated the parcel is vacant land, owned by the City of Ann Arbor.

Copies of available municipal records are provided in Section 10.6.

Section 5.2.2: Zoning Department Records

ECS reviewed the Ann Arbor Assessing online information providing general property details. The Site parcel zoning is identified as D1: Downtown Core. This district is intended to contain the downtown's greatest concentration of development and serves as a focus for intensive pedestrian use. This district is appropriate for high-density mixed residential, office, and commercial Development.

Section 5.2.3: Previous Site Investigations

ECS was not provided with any previous site investigations.

Based on the EDR Radius Map report, the Site was not listed, hence a FOIA request to EGLE for records for the Site was not warranted.

ECS submitted a FOIA request for records for the two nearby properties referenced in the EDR Radius Map Report: 402 S Main Street (LUST/BEA) and 314 S 4th Avenue (BEA). The remaining sites listed in the database report are administrative in nature and would not have records pertaining to previous site investigations or were at a distance that didn't warrant further review.

The records review revealed the following:

314 S 4th Avenue

A BEA report dated June 2014 was generated for the 314 S 4th Avenue property located to the northeast of the Site, north of the adjoining multi-story parking structure. The Phase I ESA completed identified the following RECs:

- Historic use of this nearby property as an auto service/gas station;
- Historic use of a portion of the site as a cleaning/pressing location;
- The site is located in a typical urban area. Urban fill material was documented at a nearby contaminated property (331 S. 4th Avenue/350 S. 5th Avenue).

The Phase II ESA completed to address the RECs included four soil borings and two soil gas samples. The results concluded Arsenic and Lead concentrations exceeded the Part 201 Generic Residential Cleanup Criteria. Evaluation of the soil boring logs indicated the presence of fill material (including coal, ash, cinder, glass and brick) at each of the four soil borings extending to depths of 1 to 6 feet beneath the surface.

Based on the distance from the site and type of contamination encountered, the nearby property does not constitute an REC to the Site.

402 S Main Street

A BEA report dated August 2002 was generated for the 402 S Main Street property located to the southwest of the site at the southwest corner of the S Main/E Williams intersection. The Phase I ESA completed identified the following RECs:

- Historic use of the 402 S Main Street property included an auto repair/filling station since circa the 1930's.
- A gasoline station is present on the north adjoining property in the 1947 Sanborn map.

The basis for "facility" classification was based on soil and groundwater results of previous assessments conducted circa 1990's to address the regulated leaking USTs. Petroleum compounds including BTEX, MTBE, Benoz(a)pyrene, Dibenzo(a,h)anthracene and lead were detected at concentrations greater than their Part 201 Generic Cleanup Criteria.

Subsequent to the BEA, a LUST Closure was submitted for the site in 2002. An Audit of Corrective Actions was completed by EGLE (former MDEQ) concurring that site closure was demonstrated. An acceptable amount of samples were collected from appropriate locations.

Based on the documentation reviewed, the historic LUST release on the adjoining gas station/auto repair has been assessed to EGLE (then MDEQ) standards. However, it is important to note that the site assessment activities were completed almost 20 years ago. Operations of the gas station from 2002 through 2021 have potential to present a REC to the Site.

Section 5.3: Physical Setting Source(s)

The United States Geological Survey Division (U.S.G.S.) 7.5-Minute Topographic Map of the Ann Arbor East, Michigan Quadrangle for the Site was reviewed in accordance with the ASTM standards (ECS Figure 1). Based on the topographic map, the Site is located at an elevation of approximately 840 feet above mean sea level. In general, the regional area appears to slope to the west-southwest.

ECS evaluated the EGLE GeoWebFace online resource) for geological information regarding the Site (http://ww2.deq.state.mi.us/GeoWebFace/). According to the EGLE GeoWebFace database, in this area of Washtenaw County, bedrock geology is composed of Coldwater Shale. Quaternary geology consists of end moraines of medium-textured till.

ECS also evaluated dominant soil composition in the area of the Site as reported in the EDR Radius Report. The soils were identified as "Boyer" soils; sandy loam, well drained soils with moderately coarse textures.

Section 5.4: Historical Use Information on the Property

Section 5.4.1: Aerial Photographs for the Site

Aerial photographs of the Site and surrounding area, provided by EDR from 1937-2016, were reviewed. A summary of the aerial photographs is provided below.

Year	Aerial Photograph Description	
1937-1949	The Site is developed with multiple structures.	
1955-2016	The Site is a parking lot.	

Except as discussed, the scale and resolution of the aerial photographs limited observation of special Site features, such as relief, areas of staining, soil disturbances or areas of outdoor storage.

The Site was developed sometime prior to 1937. Type of historic use is unable to be confirmed. A copy of the aerial photographs is presented in Section 10.4.

Section 5.4.2: Historical Sanborn Maps for the Site

Sanborn Fire Insurance Maps of the Site were provided by EDR from 1888 to 1972. The Sanborn maps indicated the following:

Year	Sanborn Map Description
1888-1892	The Site is developed with a residential dwelling and an outbuilding.
1899-1948	The Site remains developed with a residential dwelling and an outbuilding. The
	configuration of the dwelling is slightly different.
1972	The Site is depicted as a parking lot. No buildings or structures are present.

The Sanborn maps depict residential use of the site from as early as 1888. A copy of the Sanborn Maps is presented in Section 10.4.

Section 5.4.3: Local Street Directories for the Site

ECS retained EDR to conduct a search of local street directories for the Site addresses. Historic city directories from 1932 through 2017 were evaluated. Historic city directory sources included the EDR Digital Archive, Bresser's Cross-Index Directory Company and Polk's City Directory. The Site address of 353 S Main Street was evaluated, in addition to historic addresses that would correspond to the Site parcel (based on Sanborn Maps).

Year	City Directory Listings
1932	Residential (347 S Main)
1937	Not Listed
1942-1947	Multi-tenant Residential (353 S Main)
1951-1964	Municipal parking lot (353 S Main)
1967-2017	Not Listed

The listings in the City Directory resources were consistent with historic Sanborn maps. A copy of the City Directory abstract is presented in Section 10.4.

Section 5.5: Historical Use Information on the Adjoining Properties

Section 5.5.1: Aerial Photographs for the Adjoining Properties

Aerial photographs of the Site and adjoining properties, provided by EDR from 1937-2016, were reviewed. The aerial photographs indicated that the surrounding area was heavily developed sometime prior to 1937.

Year	Aerial Photograph Description
1937-1940	The adjoining properties are developed. Type of uses are difficult to discern, but appear to
	be primarily non-residential.
1949-1955	The adjoining property to the west of S Main and southwest of the intersection appears to
	be a gas station.
1962	No significant changes. The adjoining building to the east is demolished and replaced with
	parking.
1969-1983	The adjoining parking lot now appears to be a parking structure. The configuration of the
	property to the west has changed.
1987	The adjoining property to the south of Williams Street is now a parking lot.
1992-1993	The adjoining property to the west of S Main Street is a parking lot. The gas station at the
	southwest corner of the intersection is still apparent.
1998	The parking lot to the west of S Main is now a commercial structure.
2006-2016	No significant changes.

Based on the scale of the photographs, details regarding historic site use are limited. The adjoining property to the west of S Main Street appears to be a historic gas station. The adjoining property to the southwest of the intersection has been a gas station for numerous years.

A copy of the aerial photographs is presented in Section 10.4.

Section 5.5.2: Historical Sanborn Maps for the Adjoining Properties

Sanborn Fire Insurance Maps of the Site and adjoining properties were provided by EDR from 1888 to 1972. The Sanborn maps indicated the following regarding adjoining properties:

Year	Sanborn Map Description
1888-1899	North: dwelling and out building
	South: no coverage
	East: dwelling
	West: Dwellings
1908	North: YMCA and outbuilding (341 S Main), a dry cleaners noted at 335 S Main
	South: Dwellings
	East: Hotel and boarding house
1010	West: Dwellings
1916	North: Shoe repair, dwelling (343 S Main) then a bakery, grocer and tire repair (337 S Main)
	South: Detroit Edison Co. (offices) and a dwelling
	East: Parking Garage with a repair shop and a 550 gallon buried gas tank
1925	West: Dwellings
1925	North: Dwelling and commercial fronting S Main. A garage and chem laboratory is situated in the rear of 333-339 S Main.
	South: Detroit Edison Co., dwelling
	East: Parking garage. Repair shop is no longer referenced but the gas tank remains.
	West: Dwellings
1931	North: Dwelling and commercial fronting S Main. The garage and chem lab still remain.
	South: Detroit Edison Co., dwelling
	East: Parking garage. The gas tank is no longer depicted.
	West: Dwellings
	Southwest: The gas station with buried tanks is located southwest of the intersection.
1948	North: Dwelling and commercial fronting S Main. The former garage/chem lab in the rear
	is now referenced as a physicists research lab.
	South: Detroit Edison is now connected with an office/electric appliance repair building.
	East: Private garage
	West: A gas station with buried tanks is present
	Southwest: The gas station and buried tanks remain.
1972	North: Bake shop. Stores along S Main have expanded to the east (research lab is gone)
	South: Detroit Edison and office/electric appliance repair
	East: An open deck parking garage is constructed, extending to the north.
	West: Auto parking and a commercial structure
	Southwest: Commercial structure

Based on a review of the historic Sanborn maps, historic uses of adjoining properties present an REC to the Site. A copy of the Sanborn Maps is presented in Section 10.4.

Section 5.5.3: Local Street Directories for the Adjoining Properties

ECS retained EDR to conduct a search of local street directories for the adjoining properties. Historic city directories from 1932 through 2017 were evaluated. Historic city directory sources included the EDR Digital Archive, Bresser's Cross-Index Directory Company and Polk's City Directory Adjoining addresses along S Main and E William Streets were evaluated. The findings were consistent with the Sanborn maps. Adjoining properties of concern included the following:

- North: private garage (1937), laboratory (1942-1951)
- South: Detroit Edison Co. (1932-1981)
- West: Filling/gas station (1937-1942)
- Southwest: Filling/gas station (1932-2017)

A copy of the City Directory listings is presented in Section 10.4.

SECTION 6.0: SITE RECONNAISSANCE

Section 6.1: Methodology and Limiting Conditions

The Site reconnaissance was completed in a meander and search pattern and consisted of visual and/or physical observations of the Site and improvements, adjoining properties as viewed from the Site boundaries, and the surrounding area based on visual observations made from adjacent public thoroughfares.

Julie Pratt of ECS conducted the site reconnaissance on November 17, 2021. At the time of the site reconnaissance, weather conditions were cloudy with some rain and a temperature of approximately 38 degrees Fahrenheit. Photographs taken during the reconnaissance of the Site are presented in Section 10.3.

No significant portions of the Site were inaccessible or excluded from this survey with the following exceptions:

• Onsite vehicle parking limited site observations.

Based on the results of ECS's assessment and additional information gathered, this limiting condition is not considered to be significant.

Section 6.2: General Site Setting

The Site is located in downtown Ann Arbor and surrounded by commercial properties. The parcel is situated at the northeast corner of S Main and E Williams Street.

Section 6.3: Exterior Observations

The Site is a municipal parking lot. The Site consists of asphalt paving and landscaping.

ECS did not observe evidence of illicit dumping and debris across the site, such as tires, household trash and/or building debris.

No ponds, or lagoons were identified on the Site during the site reconnaissance.

ECS did not observe any obvious evidence of PCB containing equipment or transformers on the Site.

ECS did not observe any evidence of USTs (i.e. fill ports, vent pipes, etc.), ASTs, or chemical storage containers during the site reconnaissance. No stained soil or obvious evidence of leaks or spills was observed.

Photographs are included in Appendix 10.3.

Section 6.4: Interior Observations

There are no buildings or structures on the Site.

SECTION 7.0: INTERVIEWS

Section 7.1: Interview with Owner

ECS provided a questionnaire to the Client for completion by an owner/operator representative. As of the date of this report, a completed questionnaire has not been received.

Section 7.2: Interview with "Key Site Manager"

The Site Manager is also the Property Owner.

Section 7.3: Interview with Occupants

The Site is vacant; there are no occupants.

Section7.4: Interview with Local Government Officials

Interviews with local government officials were summarized in previous sections and in the paragraphs below and on the following page.

Section 7.4.1: Local Fire Department

ECS submitted a FOIA request to the City of Ann Arbor regarding records available for the Site. Fire Department information was denied indicating no information was available.

Section 7.4.2: Local Health Department

ECS submitted a FOIA request to the Washtenaw County Health Department. As of the date of this report, a response has not been received.

Section 7.5: Interview with Others

No other interviews were conducted.

SECTION 8.0: EVALUATION AND REPORT PREPARATION

Section 8.1: Findings

In the professional opinion of ECS, an appropriate level of inquiry has been made into the previous ownership and uses of the property consistent with good commercial and customary practice in an effort to minimize liability.

This assessment has revealed evidence of RECs in connection with the Site.

- Historic resources (i.e. Sanborn Maps, city directories) have identified several former commercial/industrial uses at the adjoining properties. Improper use, storage and handling of petroleum products and other chemicals associated with historic adjoining property use have the potential to negatively impact the Site.
 - A former dry cleaner was located about 98 feet north of the site (1908 Sanborn map).
 - A former tire repair was located about 62 feet north of the Site (1916 Sanborn map).
 - A former parking garage, chem laboratory and physicist research lab were located approximately 40 feet north of the site (1925-1948 Sanborn maps).
 - A former repair shop was identified immediately east of the Site in the adjoining parking garage to the east (1916 Sanborn map).
 - A buried gas tank was identified approximately 45 from the Site, south of the former garage east of the site (1916-1925 Sanborn maps).
 - A gas station with buried tanks was identified to the west of the Site, west of S Main Street (1948 Sanborn Map).
 - A gas station with buried tanks is located to the southwest of the Site. Historic releases were addressed in 2002 in accordance with EGLE (then MDEQ) guidance. However, the gas station has been active with several regulated USTs. There is the potential for a release or spill of petroleum products to negatively impact the site.

The following items were also identified that do not meet the definition of an REC, but may warrant further discussion.

- Residential dwellings were formerly located on the Site. Information pertaining to former basements was not available. Fill material of unknown origin may have been used for backfill material if basements were present.
- The Site was developed for residential use sometime prior to 1888. Historic heat source is unknown. Heating oil may have been used for heat source.

Section 8.2: Opinion

ECS has performed an Environmental Site Assessment in conformance with the scope and limitations of ASTM Practice E-1527-13, ASTM Practice E 2600-15 and the Michigan State Housing Development Authority (MSHDA) Environmental Review Guidelines for 2021 of the municipal parking lot located at 353 S Main Street in Ann Arbor, Washtenaw County, Michigan. Any exceptions to or deletions from this practice are described in the Limitations section of this report.

Evidence or indication of RECs have been revealed associated with historical operations at and adjoining the Site.

Section 8.3: Additional Investigation

Due to the nature of historic site uses and historic uses of adjoining properties, Phase II ESA activities are recommended in order to assess soil and groundwater beneath the site.

Section 8.4: Data Gaps

ECS did not identify or encounter any instances of significant data gaps during the course of this ESA. The absence of complete documentation from the municipal Assessing, Building and Fire Departments and completed questionnaires from the Client are limiting conditions, but ECS was able to draw a conclusion in regard to the prior use of the Site from the sources reviewed.

No significant portions of the Site were inaccessible or excluded from this survey with the following exceptions:

• Reasonably ascertainable records for the Site extended back to approximately 1888. Data failure occurred prior to that date. Standard historical sources were unable to document the first developed use of the Site.

Based on the results of ECS's assessment and additional information gathered, this limiting condition is not considered to be significant.

Section 8.5: Conclusions

ECS has performed an Environmental Site Assessment in conformance with the scope and limitations of ASTM Practice E-1527-13, ASTM Practice E 2600-15 and the Michigan State Housing Development Authority (MSHDA) Environmental Review Guidelines for 2021 of the public parking lot at 353 S Main Street in Ann Arbor, Washtenaw County, Michigan.

Any exceptions to or deletions from this practice are described in the Limitations section of this report.

Evidence or indication of RECs have been revealed associated with the historical uses at the adjoining and nearby properties. Further investigation is warranted to address the RECs.

Section 8.6: Additional Services

No additional services were included in the scope of work for this Phase I ESA.

Section 8.7: Deviations

ECS did not deviate from ASTM Standard Practice E 1527-13 or MSHDA's 2021 Environmental Review Requirements when performing this Phase I ESA.

Section 8.8: References

The information contained in this report reflects that obtained from the following sources:

- Reconnaissance/walk-through of the Site conducted on November 17, 2021;
- Interviews (through written and verbal correspondence) with Ms. Jennifer Hall, representing the User/Client.
- Review of aerial photography obtained from Environmental Data Resources, Inc. (EDR)
- Review of Sanborn Fire Insurance Maps obtained from EDR
- Review of City Directory Listings obtained from EDR
- Review of reasonably ascertainable records from the City of Ann Arbor
- Review of United States Geological Survey Division (U.S.G.S.) Topographic Maps obtained from Environmental Data Resources, Inc. (EDR)
- Review of the EGLE online resources
- Review of federal and state regulatory records as part of the ASTM Standard Environmental Record Sources, provided by EDR.
- Review of Vapor Encroachment as part of the services provided by EDR
- EGLE provided Freedom of Information Act (FOIA) documentation.

Section 8.9: Signature of Environmental Professional(s)

We declare that, to the best of our professional knowledge and belief, we meet the definition of *Environmental professional* as defined in §312.10 of 40 CFR 312 and we have the specific qualifications based on education, training, and experience to assess a property of the nature, history, and setting of the Site.

We have completed the all appropriate inquires in conformance with the standards and practices set forth in 40 CFR Part 312.

Andrew J. Foerg, CPG President

Kulie to

Julie Pratt Senior Project Professional

Section 8.10: Qualification(s) of Environmental Professional(s)

The qualifications of the environmental professionals are outlined on the profiles presented in Section 10.8.

SECTION 9.0: NON-SCOPE CONSIDERATIONS

Section 9.1: Friable and Non-friable Asbestos Containing Materials (ACMs)

The Site consists of vacant land with no buildings or structures. Evaluation for friable and non-friable ACMs is not applicable.

Section 9.2: Lead-Based Paint

The Site consists of vacant land with no buildings or structures. Evaluation for lead-based paint is not applicable.

Section 9.3: Radon

The Site is located Washtenaw County. The EGLE Radon Map by County identifies Washtenaw County as having 38% of homes tested equal to or above 4pCi/L guidance. Refer to Section 10.7 for the EGLE Radon Map by County.

New construction projects and any proposed mitigation plans must be consistent with the radon resistant code requirements as detailed in Appendix F of the International Residential Code or Appendix N of the International Building Code as appropriate.

Post construction radon testing must follow the protocols set by the American Association of Radon Scientists and Technologists, Protocol for Conducting Radon and Radon Decay Product Measurements in Multifamily Buildings (ANSI-AARST MAMF-2017, Section III, or similar section in the most recent addition) (available at http://aarst.org/bookstore.shtml). Exception: With reference to Section III.3.1 of ANSI-AARST MAMF-2017, the minimum number of areas to be tested shall be at least twenty-five percent (25%) of randomly selected ground level units/rooms in each building or separate foundation type. All of the other requirements at Section III of ANSI-AARST MAMF-2017, including upper floor testing, shall be followed. Note that if less than one-hundred percent (100%) of ground level units/rooms are tested and radon is found in one or more unit/room at or above threshold requirements, then all ground level units/rooms must be mitigated.

Section 9.4: Special Flood Hazard Area

The Site is not located within a Special Flood Hazara Area. A copy of the existing FEMA Flood hazard map, including Community Panel Number is included in Section 10.7.

Section 9.5: Wetlands

No wetlands are located on the Site. A copy of the wetlands information is included in Section 10.7.

Section 9.6: Electromagnetic Fields

There are no buildings or structures on the subject property; no cell phone towers, antennae or arrays were observed on the subject property.

Power transmission lines in close proximity to the subject property were not identified by ECS during site reconnaissance. Site photographs are included in Appendix A.

ECS further evaluated online GIS mapping and did not identify power transmission lines in close proximity to the subject property.

Section 9.7: High Pressure Buried Gas Lines

High pressure buried gas lines were not identified by ECS during site reconnaissance. ECS further evaluated the National Pipeline Mapping System (NPMS) and did not identify high pressure buried gas lines within 1,000 feet of the subject property. A copy of the NPMS information is included as Attachment 1.7.

Section 9.8: Noise Analysis

A noise analysis is required for sites located within: 1) 1,000 feet of a limited access highway or "busy roadway" (see definition), or 2) 3,000 feet of a railroad line, or 3) 15 miles of a civil or military airport. The noise analysis was completed following the procedures contained in the "HUD Noise Guidebook".

Busy roadways are a source at the Site. SEMCOG online resources for Average Daily Trips (ADT) were evaluated; several busy roadways (roads with reported road counts) were identified within 1,000 feet of the Site. Please note that based on the Site being located in a downtown heavily developed area, road noise sources for the busy roadways visually observed during site reconnaissance were determined by line-of-sight exposure. Analysis of additional road noise sources may be required based on the actual site plans (i.e. number of stories may require more extensive noise analysis). In addition, detailed site plans with measurements and set backs were not available.

ECS searched for civil and/or military airports within 15 miles of the Site. ESC also evaluated the Michigan list of NPIAS Airports (National Plan of Integrated Airport Systems) for further information. No military airports were located within 15 miles of the project. Several airports were identified within 15 miles from the Site.

Airport	Distance	Contour Available	Noise Source
Ann Arbor Municipal	3.5 Miles	Yes	No
Willow Run	10.75 Miles	Yes	No
Cackleberry Airport	12 Miles	No	No
Belleville	12 Miles	No	No
Downwind Acres	12.5 Miles	No	No

Based on the distance and noise contours available, airport noise is not a source at the Site. Noise contours were not available for the smaller airports, however, based on the size and configuration of the airports and comparison to available contour maps, airport noise should not be a concern at the Site.

Railroad noise is a source at the Site; one railroad was identified within 3,000 feet. One rail line was identified approximately 610 feet west of the Site. Federal Railroad Administration railroad operations data was obtained including FRA rail crossing inventory.

ECS used the online HUD DNL Calculator to generate an expected day/night noise level (DNL). The DNL level was calculated at a point near the southeast corner of the Site, initially evaluating only road source noise from the adjoining S Main and Williams Streets. The DNL level was calculated to be 76 db, greater than the "unacceptable" HUD Noise Guideline of 75dB.

Please note that the noise calculations are based on estimates and measurements obtained using the Client provided conceptual site plans depicting proposed building locations and Google Maps.

As the project is currently in development stage, it will be important to utilize noise mitigation in the building construction materials, evaluate site reconfiguration, and/or construct man-made barriers to reduce noise. Additional noise assessment is necessary once final site plans have been determined in order to evaluate multiple onsite noise source locations.

Copies of the HUD DNL calculator and supporting documents are included as Attachment 1.8.

Section 9.9: Assessment of Potential Vapor Encroachment Conditions (VECs)

ECS completed a Tier I and non-invasive Tier II Vapor Encroachment Screen (VES) of the target property. The Tier I and non-invasive Tier II VES was conducted in general accordance with the guidelines established by the American Society for Testing and Materials (ASTM) in the *Standard Practice for Assessment of Vapor Intrusion into Structures on Property Involved in Real Estate Transactions Designation E 2600-10* (ASTM Standard Practice E 2600-10).

The purpose of the VES was to determine if potential Vapor Encroachment Concerns (pVECs) or Vapor Encroachment Concerns (VECs) exist in association with the target property. ASTM's Standard Practice E 2600-10 defines the term VEC as the presence or likely presence of any contaminant of concern (COC) in the indoor air environment of existing or planned structures on a property caused by the release of vapor from contaminated soil or groundwater either on the property or within close proximity to the property, at a concentration that presents or may present an unacceptable health risk to occupants. A VEC can be further defined as any COC within 100 feet for soil impacts or ground water impacts of an existing/planned structure or to the target property boundary if there are no planned structures.

The scope of this Tier I VES included a review of the geologic, hydrologic, hydrogeologic, topographic maps, aerial photography, city directories, Sanborn Fire Insurance Maps, a review of previous site investigations, regulatory databases and other pertinent data obtained during the preparation of the Phase I.

The Tier II component of this VES included the use of professional judgment for additional nearby properties outside of the scope of a typical Phase I records review. No subsurface investigation of the property was undertaken as part of this Tier I and non-invasive Tier II VES.

ECS performed an initial search of all ASTM E 2600-10 standard government record databases and EDR proprietary historical records related to former dry cleaners, gas stations and manufactured gas plants within the 1/3-mile maximum distance defined in ASTM E 2600-10 for COC-contaminated sites. The initial screen for pVECs within the default Area of Concern (AOC) did identify pVECs. ECS further evaluated the pVECS with COC's within 100 feet of the proposed structures.

Based on the historic documentation available for review, there is the potential for volatile encroachment due to historic uses identified at the adjoining/nearby properties. Additional assessment is warranted to evaluate the potential for vapor intrusion associated with adjoining and nearby historic uses.

Section 9.10: USTs and ASTs

There are no known USTs or ASTs identified on the Site.

ECS evaluated the Environmental Database Reports specific to ASTs located in the vicinity of hazardous industrial operations handling fuel or chemicals of an explosive or flammable nature. A search distance of 1 mile was applied; the following table summarizes the properties that were identified within 1 mile of the Site.

Site Name	Distance from the Site	Site Status
City of Ann Arbor (DPW)	~3585 ft.	Tanks Removed from Premises
City of Ann Arbor (Main)	~3585 ft.	Tanks Removed from Premises
Biomedical Science Research Bldg	~4120 ft	2 - 10,000 gallon Diesel ASTs
City of Ann Arbor (Montgomery)	~4290 ft.	2 - 2,000 gallon Diesel ASTs

ECS utilized the HUD electronic Acceptable Separation Distance (ASD) assessment tool to confirm the acceptable separation distance (ASD) from the Site. The Site was not located within the ASD radius of the AST sites. A copy of the ASD results is included in Section 10.7.

Section 9.11: Development Site Plan Requirements

A copy of Proposed Site Plans is included in Section 10.7.

SECTION 10.0: APPENDICES

Section 10.1: Site Location Map

The Site Location Map is presented as Figure 1 in Section 10.1.

Section 10.2: Site Plan

An Aerial Site Map is presented as Figure 2 Proposed Site Plans as generated by Smithgroup.

Section 10.3: Site Photographs

The Site Photographs are presented in Section 10.3.

Section 10.4: Historical Research Documentation

The following historical research documentation is presented in Section 10.4: Aerial Photographs Historical Sanborn Maps City Directory Report

Section 10.5: Regulatory Records Documentation

The Environmental Database Report is presented in Section 10.5.

Section 10.6: Interview Documentation

The following documentation is presented in Section 10.6: The User Disclosure Statement Correspondences with Regulatory Agencies Title Documentation and legal description

Section 10.7: Special Contractual Conditions between User and EP

The following non-scope documentation was completed and is presented in Section 10.7.

Radon Map by County FEMA FIRMette/ALTA Survey Wetlands Map NPMS map Noise Analysis ASTs / USTs

Section 10.8: Qualifications of the Environmental Professionals

The profile of the EP involved in this Phase I ESA is presented in Section 10.8.

Section 10.9: MSHDA Phase I Letter of Reliance

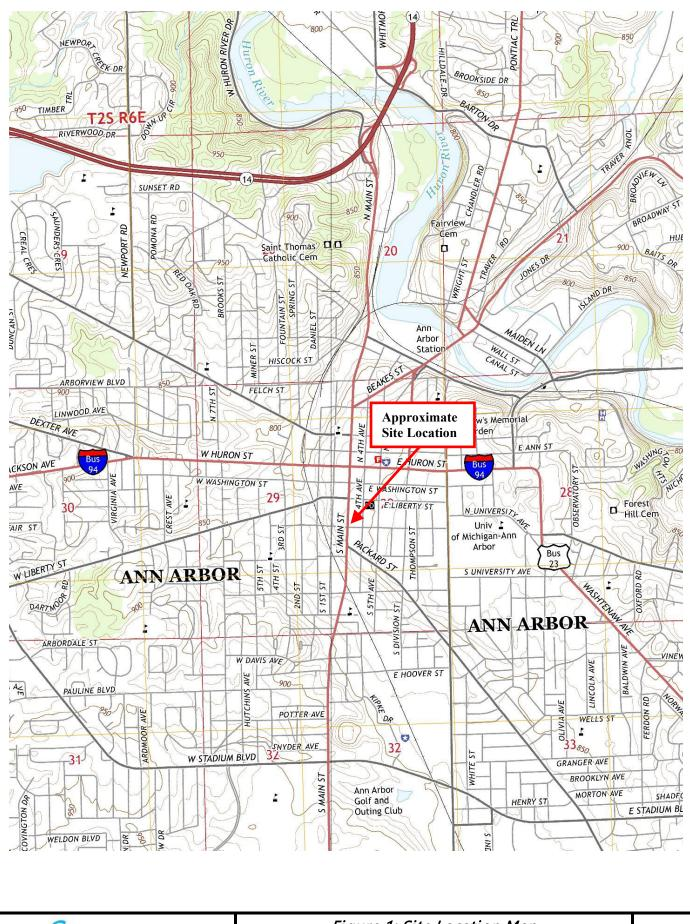
The MSHDA Phase I Letter of Reliance is presented at the beginning of this Report and in Section 10.9.

Section 10.10: Environmental Professional Insurance Certificates

The Professional Liability Insurance Certificate and signed proposal are presented in Section 10.10.

SECTION 10.1

Figure 1: Site Location Map



environmental consulting solutions

Figure 1: Site Location Map

353 S Main Street Ann Arbor, Michigan ECS Project A108-0015 Source: Ann Arbor East 2014 USGS Map



SECTION 10.2

Figure 2: Aerial Site Map Proposed Site Plans (client provided)





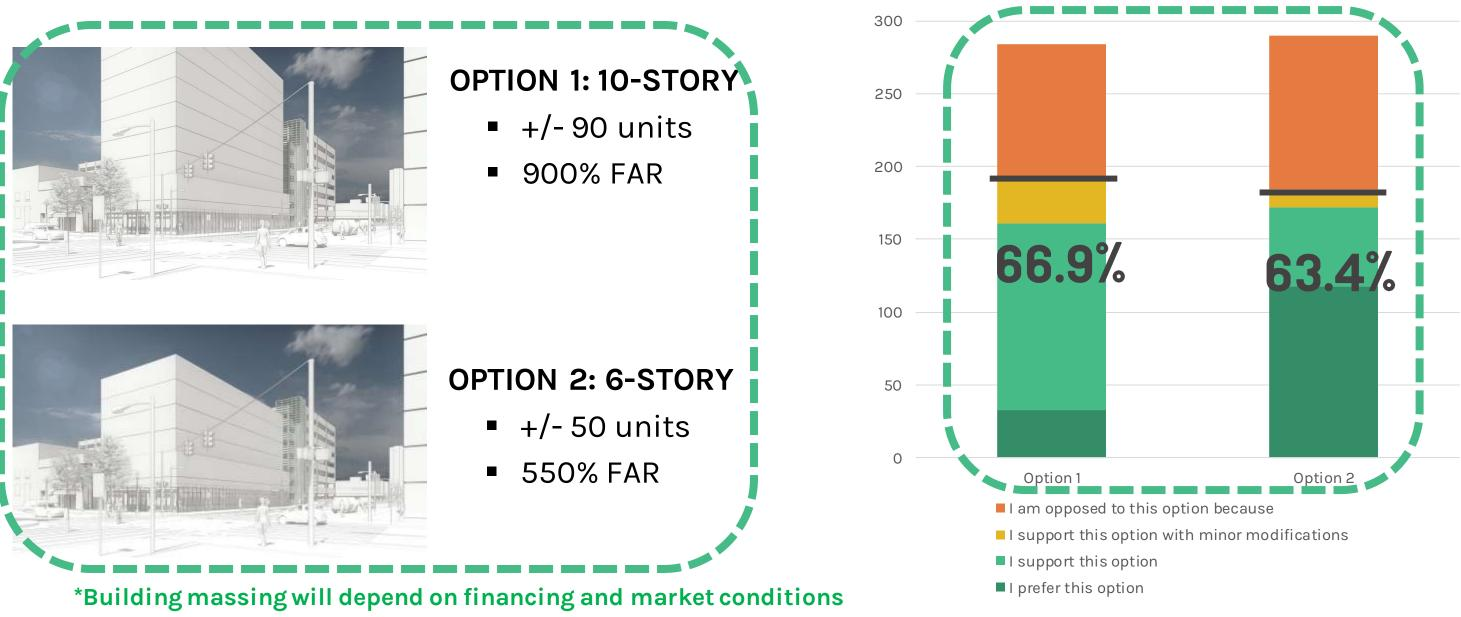
Figure 2: Aerial Site Map 353 S Main Street Ann Arbor, Michigan ECS Project A108-0015 Source: Washtenaw.Org





353 S MAIN

MASSING OPTIONS



350





SECTION 10.3


Site Photographs



Photograph 1: Near the southwest corner of the Site looking east along E William Street.



Photograph 2: Looking northeast across the parking lot.



Photograph 3: Near the southwest corner of the Site looking north (S Main Street ROW).

environmental consulting solutions	353 S Main Street Ann Arbor, Michigan	Project: A108-0015 Photos taken: 11-17-21 Taken by: J. Pratt	Site Photographs (Page 1 of 3)
------------------------------------	--	--	-----------------------------------



Photograph 4: Near the southeast corner of the Site looking west.




Photograph 5: View looking northwest across the parking lot.



Photograph 6: Near the southeast corner of the Site looking north (adjoining easement).

environmental consulting solutions	353 S Main Street Ann Arbor, Michigan	Project: A108-0015 Photos taken: 11-17-21 Taken by: J. Pratt	Site Photographs (Page 2 of 3)
------------------------------------	--	--	-----------------------------------



Photograph 7: Commercial construction to the south of E Williams Street.

environmental consulting solutions	353 S Main Street Ann Arbor, Michigan	Project: A108-0015 Photos taken: 11-17-21 Taken by: J. Pratt	Site Photographs (Page 3 of 3)

SECTION 10.4

Aerial Photographs Historical Sanborn Maps City Directory Report

353 S Main

353 S Main Ann Arbor, MI 48104

Inquiry Number: 6744442.18 November 10, 2021

The EDR Aerial Photo Decade Package



6 Armstrong Road, 4th floor Shelton, CT 06484 Toll Free: 800.352.0050 www.edrnet.com

EDR Aerial Photo Decade Package

Site Name:

Client Name:

11/10/21

353 S Main 353 S Main Ann Arbor, MI 48104 EDR Inquiry # 6744442.18 Environmental Consulting Solutions, LLC 523 W. Sunnybrook Drive Royal Oak, MI 48073 Contact: Julie Pratt



Environmental Data Resources, Inc. (EDR) Aerial Photo Decade Package is a screening tool designed to assist environmental professionals in evaluating potential liability on a target property resulting from past activities. EDR's professional researchers provide digitally reproduced historical aerial photographs, and when available, provide one photo per decade.

Search	Results:			
<u>Year</u>	<u>Scale</u>	Details	Source	
2016	1"=500'	Flight Year: 2016	USDA/NAIP	
2012	1"=500'	Flight Year: 2012	USDA/NAIP	
2009	1"=500'	Flight Year: 2009	USDA/NAIP	
2006	1"=500'	Flight Year: 2006	USDA/NAIP	
2000	1"=500'	Acquisition Date: January 01, 2000	USGS/DOQQ	
1998	1"=500'	Acquisition Date: January 01, 1998	USGS/DOQQ	
1993	1"=500'	Flight Date: April 23, 1993	USDA	
1992	1"=500'	Acquisition Date: January 01, 1992	USGS/DOQQ	
1987	1"=500'	Flight Date: June 05, 1987	USDA	
1983	1"=500'	Flight Date: May 10, 1983	USDA	
1978	1"=500'	Flight Date: June 28, 1978	USDA	
1973	1"=500'	Flight Date: December 01, 1973	USGS	
1969	1"=500'	Flight Date: March 19, 1969	USDA	
1962	1"=500'	Flight Date: April 18, 1962	DTE	
1955	1"=500'	Flight Date: September 06, 1955	USDA	
1949	1"=500'	Flight Date: April 29, 1949	DTE	
1940	1"=500'	Flight Date: October 09, 1940	USDA	
1937	1"=500'	Flight Date: July 05, 1937	USDA	

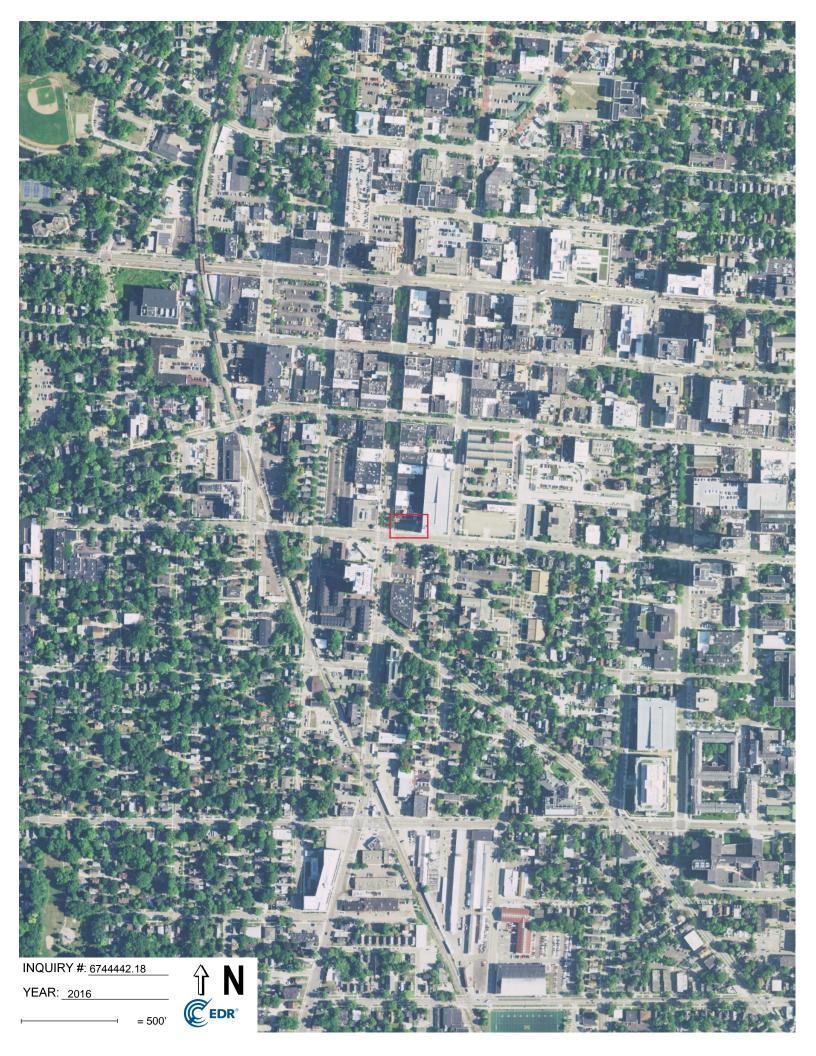
When delivered electronically by EDR, the aerial photo images included with this report are for ONE TIME USE ONLY. Further reproduction of these aerial photo images is prohibited without permission from EDR. For more information contact your EDR Account Executive.

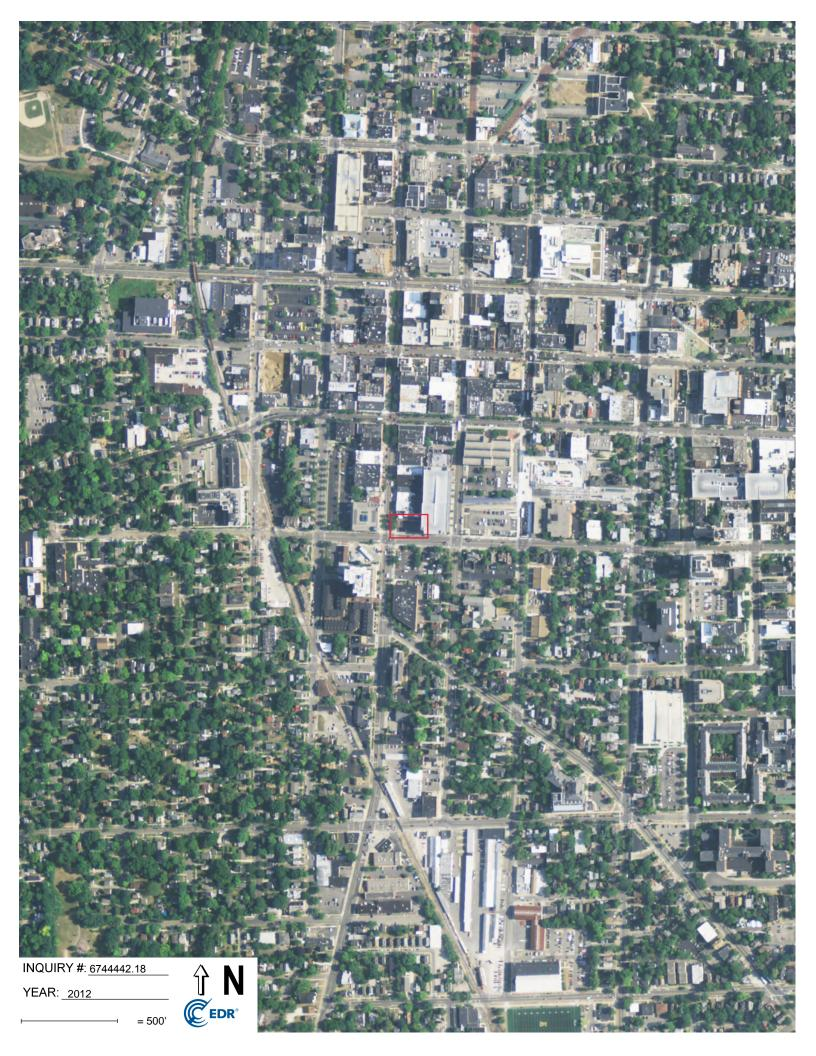
Disclaimer - Copyright and Trademark Notice

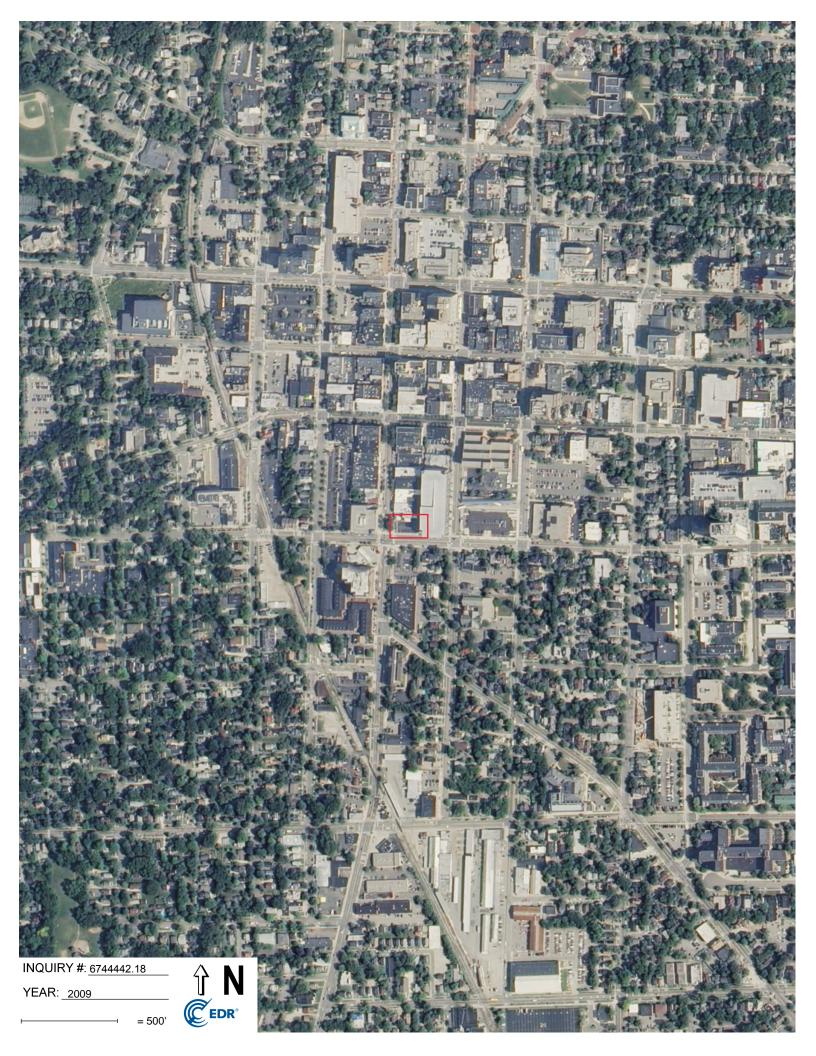
This Report contains certain information obtained from a variety of public and other sources reasonably available to Environmental Data Resources, Inc. It cannot be concluded from this Report that coverage information for the target and surrounding properties does not exist from other sources. NO WARRANTY EXPRESSED OR IMPLIED, IS MADE WHATSOEVER IN CONNECTION WITH THIS REPORT. ENVIRONMENTAL DATA RESOURCES, INC. SPECIFICALLY DISCLAIMS THE MAKING OF ANY SUCH WARRANTIES, INCLUDING WITHOUT LIMITATION, MERCHANTABILITY OR FITNESS FOR A PARTICULAR USE OR PURPOSE. ALL RISK IS ASSUMED BY THE USER. IN NO EVENT SHALL ENVIRONMENTAL DATA RESOURCES, INC. BE LIABLE TO ANYONE, WHETHER ARISING OUT OF ERRORS OR OMISSIONS, NEGLIGENCE, ACCIDENT OR ANY OTHER CAUSE, FOR ANY LOSS OF DAMAGE, INCLUDING, WITHOUT LIMITATION, SPECIAL, INCIDENTAL, CONSEQUENTIAL, OR EXEMPLARY DAMAGES. ANY LIABILITY ON THE PART OF ENVIRONMENTAL DATA RESOURCES, INC. IS STRICTLY LIMITED TO A REFUND OF THE AMOUNT PAID FOR THIS REPORT. Purchaser accepts this Report "AS IS". Any analyses, estimates, ratings, environmental risk levels or risk codes provided in this Report are provided for illustrative purposes only, and are not intended to provide, nor should they be interpreted as providing on prediction or forecast of, any environmental risk for any property. Only a Phase I Environmental Site Assessment performed by an environmental professional can provide information regarding the environmental risk for any property. Additionally, the information provided in this Report is not to be construed as legal advice.

Copyright 2021 by Environmental Data Resources, Inc. All rights reserved. Reproduction in any media or format, in whole or in part, of any report or map of Environmental Data Resources, Inc., or its affiliates, is prohibited without prior written permission.

EDR and its logos (including Sanborn and Sanborn Map) are trademarks of Environmental Data Resources, Inc. or its affiliates. All other trademarks used herein are the property of their respective owners.




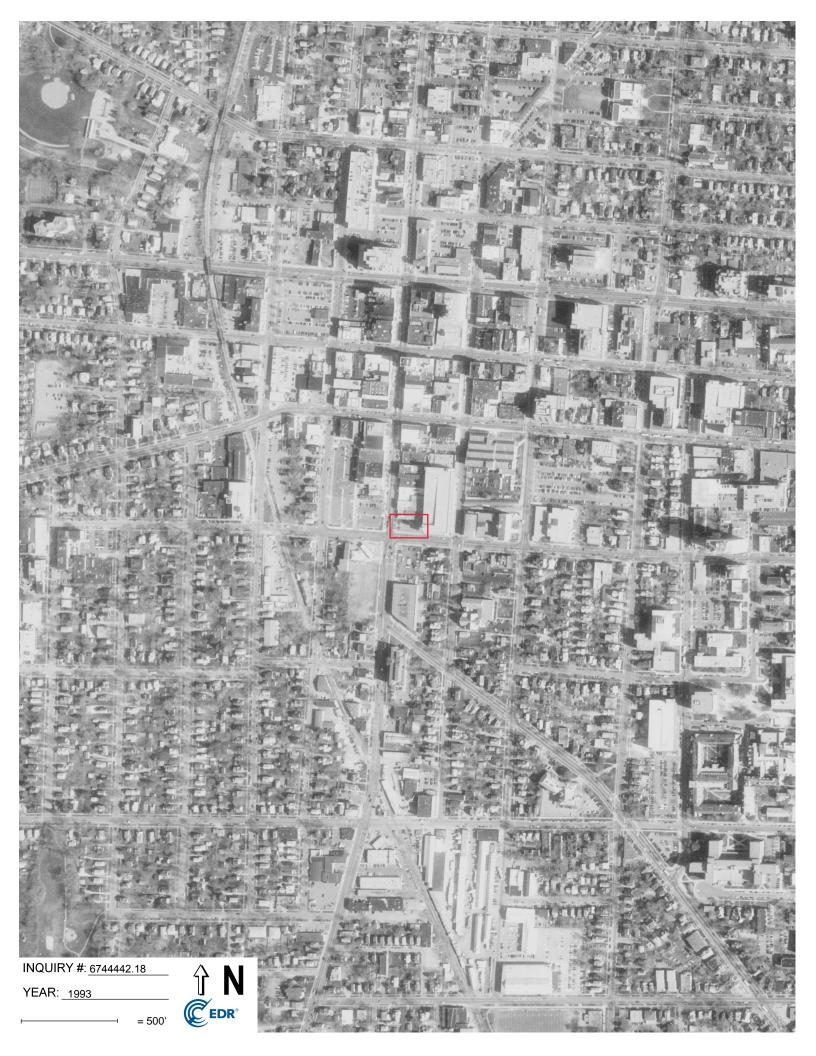


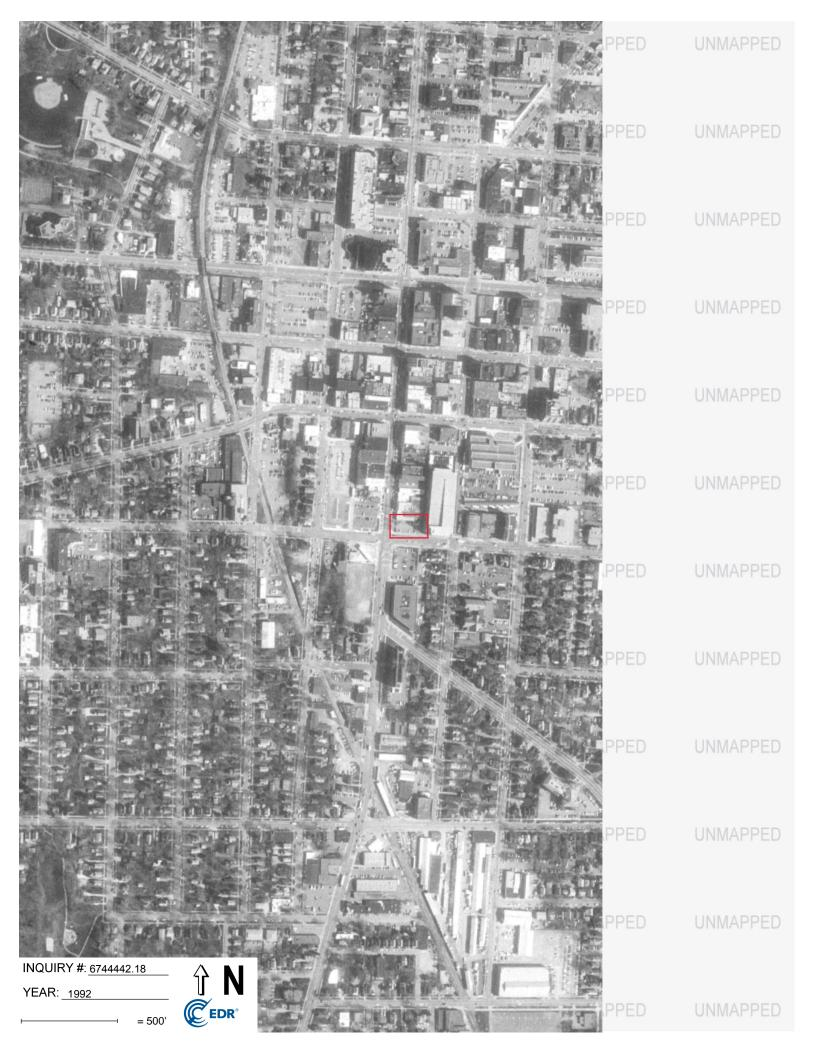

















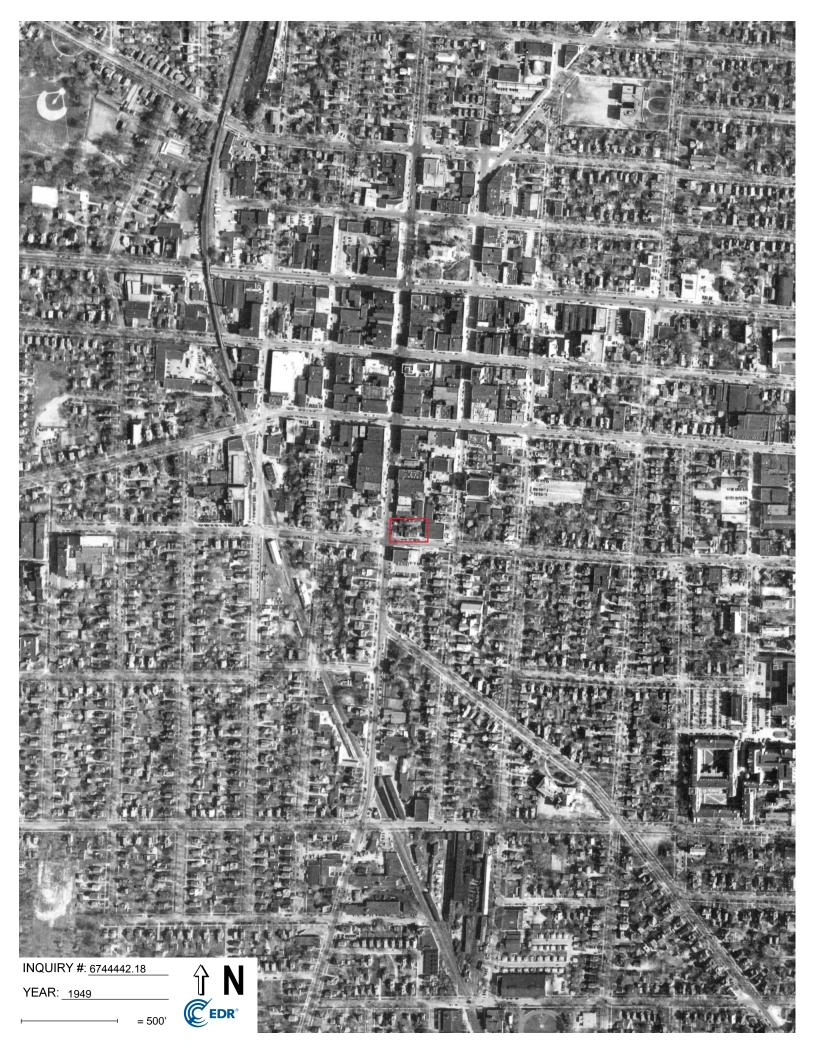












INQUIRY #: 6744442.18

YEAR: 1940

= 500'

EDR°



353 S Main 353 S Main Ann Arbor, MI 48104

Inquiry Number: 6744442.12 November 10, 2021

Certified Sanborn® Map Report



6 Armstrong Road, 4th floor Shelton, CT 06484 Toll Free: 800.352.0050 www.edrnet.com

Certified Sanborn® Map Report 11/10/2		
Site Name:	Client Name:	
353 S Main 353 S Main Ann Arbor, MI 48104 EDR Inquiry # 6744442.12	Environmental Consulting Solutions, LLC 523 W. Sunnybrook Drive Royal Oak, MI 48073 Contact: Julie Pratt	EDR®

The Sanborn Library has been searched by EDR and maps covering the target property location as provided by Environmental Consulting Solutions, LLC were identified for the years listed below. The Sanborn Library is the largest, most complete collection of fire insurance maps. The collection includes maps from Sanborn, Bromley, Perris & Browne, Hopkins, Barlow, and others. Only Environmental Data Resources Inc. (EDR) is authorized to grant rights for commercial reproduction of maps by the Sanborn Library LLC, the copyright holder for the collection. Results can be authenticated by visiting www.edrnet.com/sanborn.

The Sanborn Library is continually enhanced with newly identified map archives. This report accesses all maps in the collection as of the day this report was generated.

Certified Sanborn Results:		
Certification #	415E-42C2-8196	
PO #	NA	
Project	A108-0015	
Maps Provided	l:	SEAL OF AUDITURIA
1972	1888	Sanborn® Library search results
1948		Certification #: 415E-42C2-8196
1931		The Sanborn Library includes more than 1.2 million
1925		fire insurance maps from Sanborn, Bromley, Perris & Browne, Hopkins, Barlow and others which track
1916		historical property usage in approximately 12,000 American cities and towns. Collections searched:
1908		_
1899		Library of Congress
1892		University Publications of America
		EDR Private Collection
		The Sanborn Library LLC Since 1866™

Limited Permission To Make Copies

Environmental Consulting Solutions, LLC (the client) is permitted to make up to FIVE photocopies of this Sanborn Map transmittal and each fire insurance map accompanying this report solely for the limited use of its customer. No one other than the client is authorized to make copies. Upon request made directly to an EDR Account Executive, the client may be permitted to make a limited number of additional photocopies. This permission is conditioned upon compliance by the client, its customer and their agents with EDR's copyright policy; a copy of which is available upon request.

Disclaimer - Copyright and Trademark Notice

This Report contains certain information obtained from a variety of public and other sources reasonably available to Environmental Data Resources, Inc. It cannot be concluded from this Report that coverage information for the target and surrounding properties does not exist from other sources. NO WARRANTY EXPRESSED OR IMPLIED, IS MADE WHATSOEVER IN CONNECTION WITH THIS REPORT. ENVIRONMENTAL DATA RESOURCES, INC. SPECIFICALLY DISCLAIMS THE MAKING OF ANY SUCH WARRANTIES, INCLUDING WITHOUT LIMITATION, MERCHANTABILITY OR FITNESS FOR A PARTICULAR USE OR PURPOSE. ALL RISK IS ASSUMED BY THE USER. IN NO EVENT SHALL ENVIRONMENTAL DATA RESOURCES, INC. BE LIABLE TO ANYONE, WHETHER ARISING OUT OF ERRORS OR OMISSIONS, NEGLIGENCE, ACCIDENT OR ANY OTHER CAUSE, FOR ANY LOSS OF DAMAGE, INCLUDING, WITHOUT LIMITATION, SPECIAL, INCIDENTAL, CONSEQUENTIAL, OR EXEMPLARY DAMAGES. ANY LIABILITY ON THE PART OF ENVIRONMENTAL DATA RESOURCES, INC. IS STRICTLY LIMITED TO A REFUND OF THE AMOUNT PAID FOR THIS REPORT. Purchaser accepts this Report "AS IS". Any analyses, estimates, ratings, environmental risk levels or risk codes provided in this Report are provided for illustrative purposes only, and are not intended to provide, nor should they be interpreted as providing any facts regarding, or prediction or forecast of, any environmental risk for any property. Only a Phase I Environmental Site Assessment performed by an environmental professional can provide information regarding the environmental risk for any property. Additionally, the information provide in this Report is not to be construed as legal advice.

Copyright 2021 by Environmental Data Resources, Inc. All rights reserved. Reproduction in any media or format, in whole or in part, of any report or map of Environmental Data Resources, Inc., or its affiliates, is prohibited without prior written permission.

EDR and its logos (including Sanborn and Sanborn Map) are trademarks of Environmental Data Resources, Inc. or its affiliates. All other trademarks used herein are the property of their respective owners.

Sanborn Sheet Key

This Certified Sanborn Map Report is based upon the following Sanborn Fire Insurance map sheets.



1972 Source Sheets



Volume 1, Sheet 3 1972

1948 Source Sheets



Volume 1, Sheet 4

1972

Volume 1, Sheet 4 1948



Volume 1, Sheet 25 1972



Volume 1, Sheet 26 1972



Volume 1, Sheet 26 1948



1931 Source Sheets



Volume 1, Sheet 3 1931



Volume 1, Sheet 4 1931

A Constant of the second secon

Volume 1, Sheet 25

1948

Volume 1, Sheet 26 1931



Volume 1, Sheet 25 1931



1925 Source Sheets

Volume 1, Sheet 5 1925



Volume 1, Sheet 23 1925



Volume 1, Sheet 24 1925

Sanborn Sheet Key

This Certified Sanborn Map Report is based upon the following Sanborn Fire Insurance map sheets.

0



1916 Source Sheets



Volume 1, Sheet 11 1916

1908 Source Sheets



Volume 1, Sheet 15

1916

Volume 1, Sheet 8 1908



Volume 1, Sheet 16 1916



Volume 1, Sheet 13 1908



Volume 1, Sheet 14 1908

1908

1899 Source Sheets



Volume 1, Sheet 4 1899

Ť.	ener:	-7		1	.0
			6	No. of Lot of Lo	
1		1	010		10
4			10 abo		
5 4 4 5		100 100 100		023.	
4 K. 4 B. 4 B.			# * #	000	9
- E			0 80	ංසුය. ක්ට සිදු	

Volume 1, Sheet 6 1899

1892 Source Sheets



Volume 1, Sheet 2 1892

B* *** 000
0.00 da 5

Volume 1, Sheet 3 1892

Sanborn Sheet Key

This Certified Sanborn Map Report is based upon the following Sanborn Fire Insurance map sheets.



1888 Source Sheets



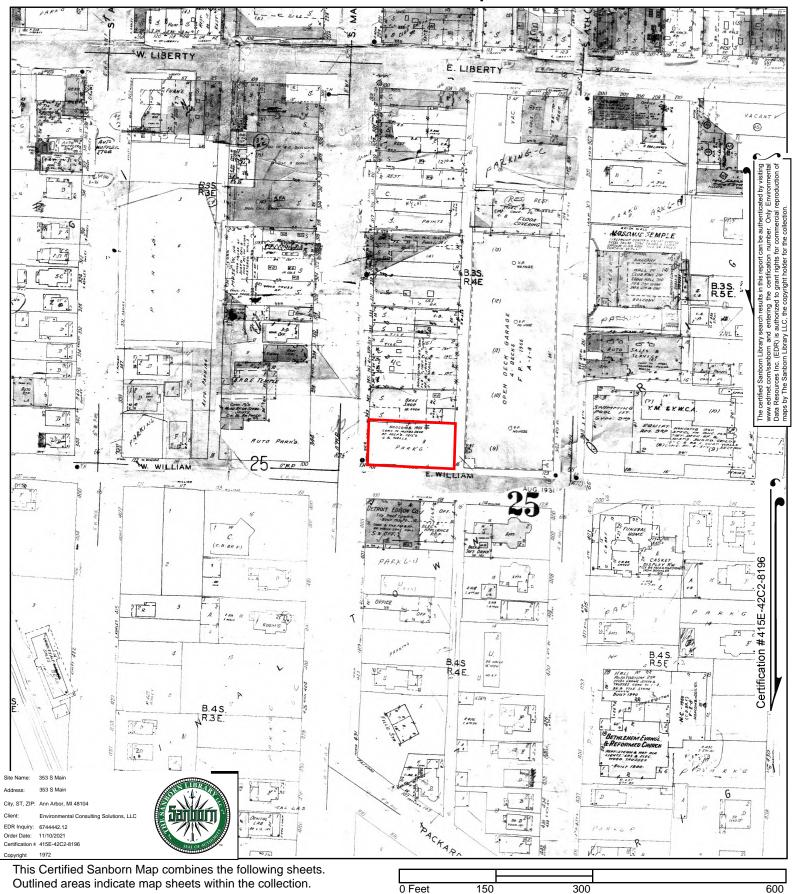
1888



Volume 1, Sheet 5 1888



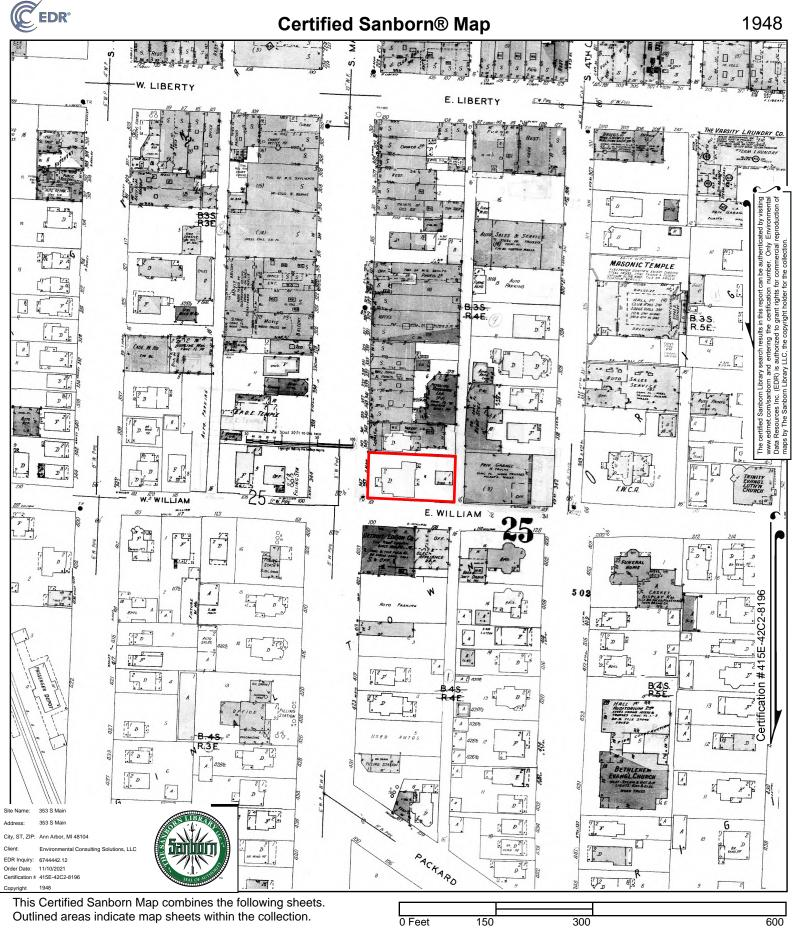
Certified Sanborn® Map







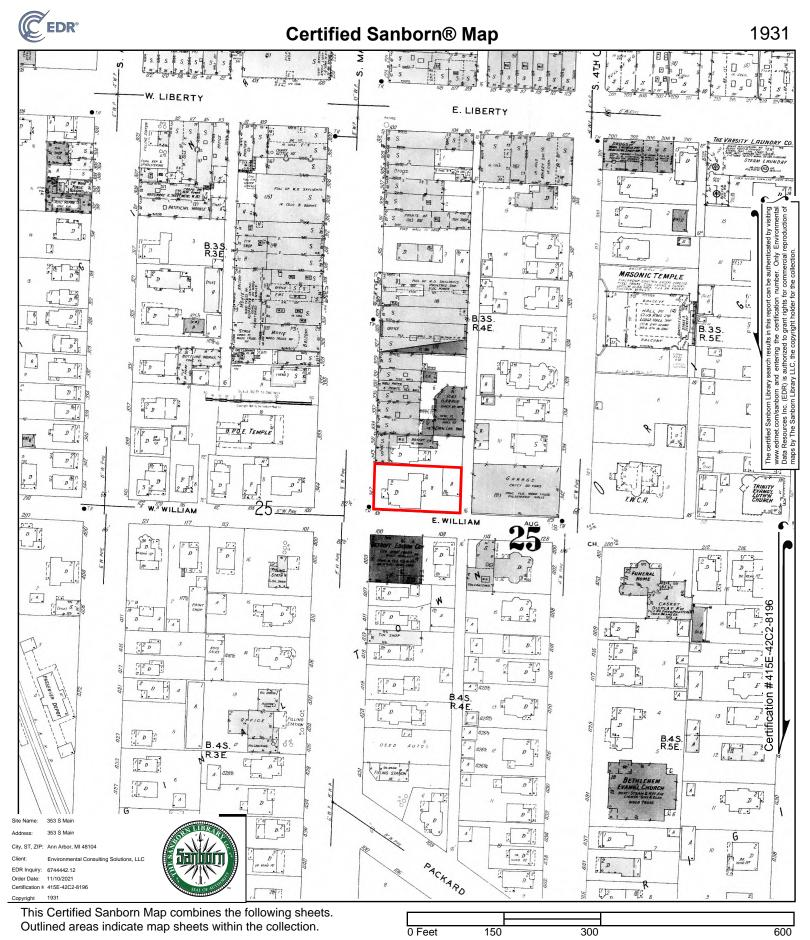
1972







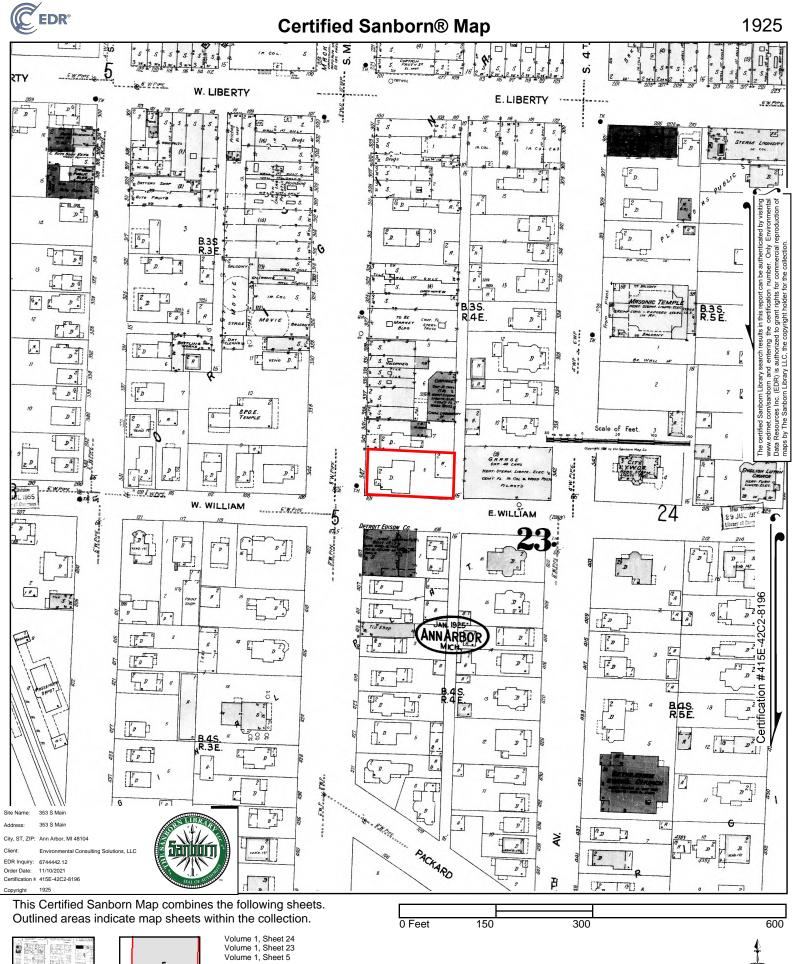








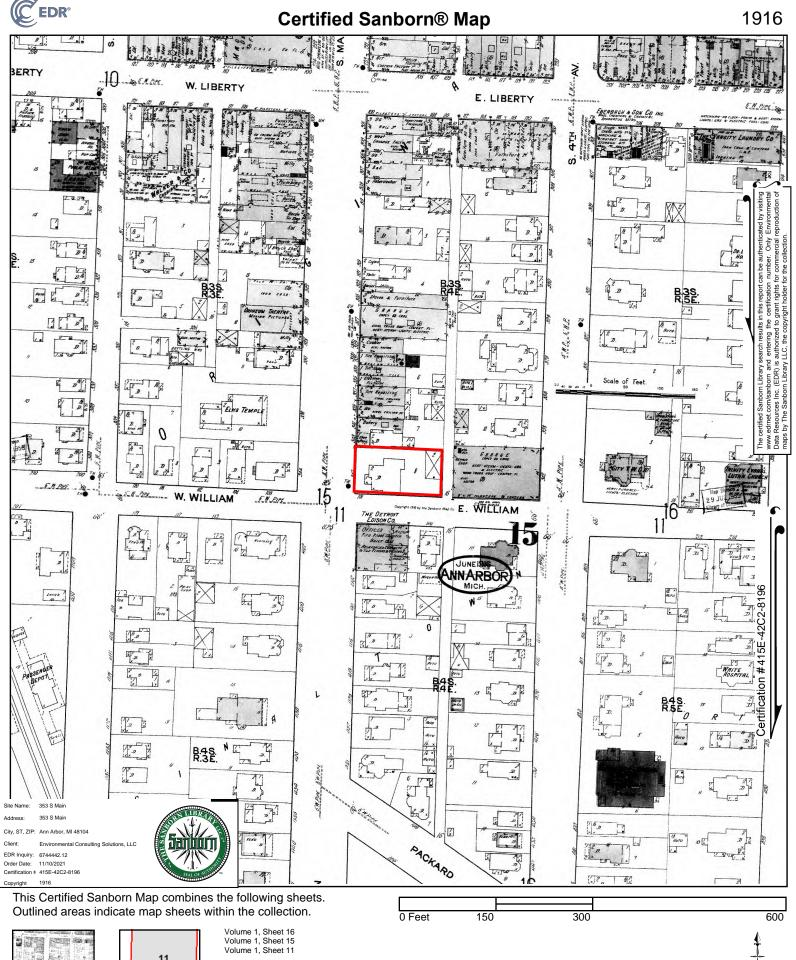








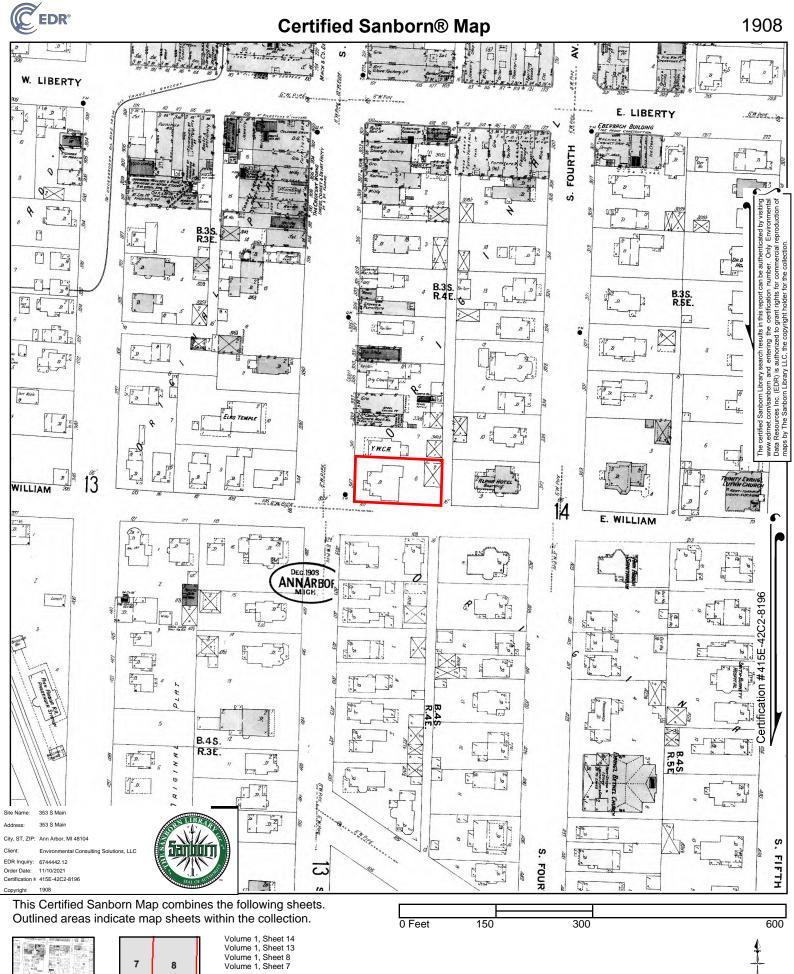






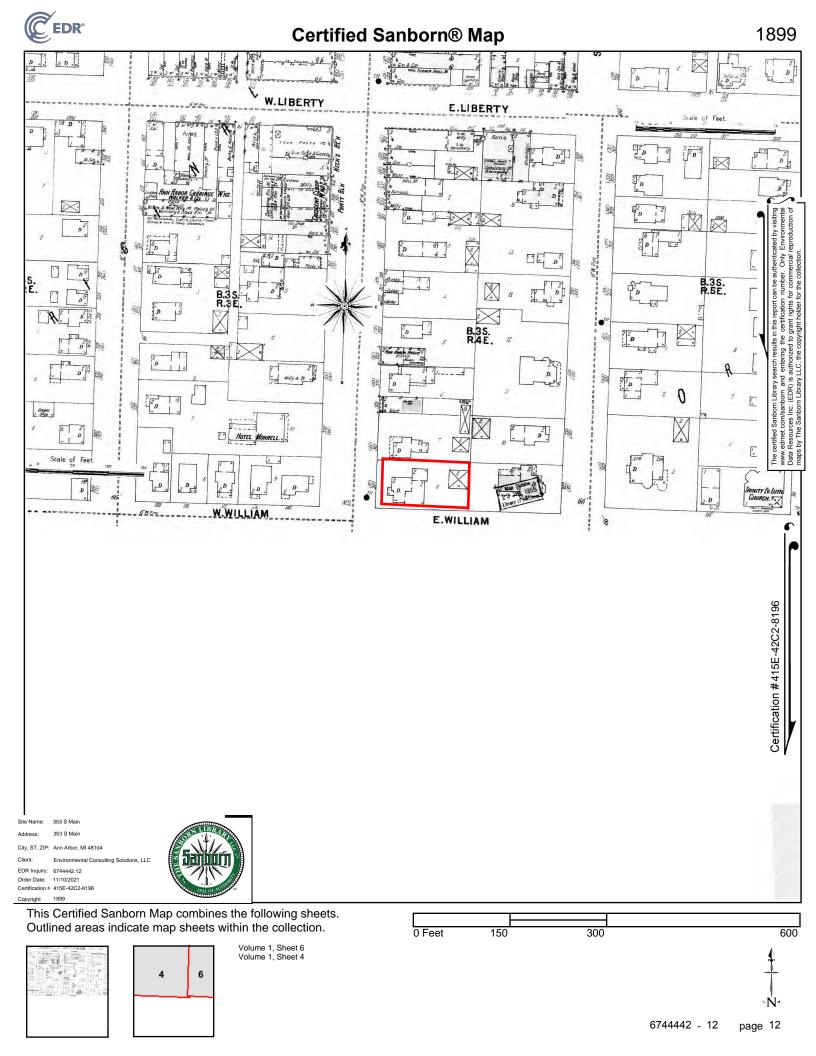


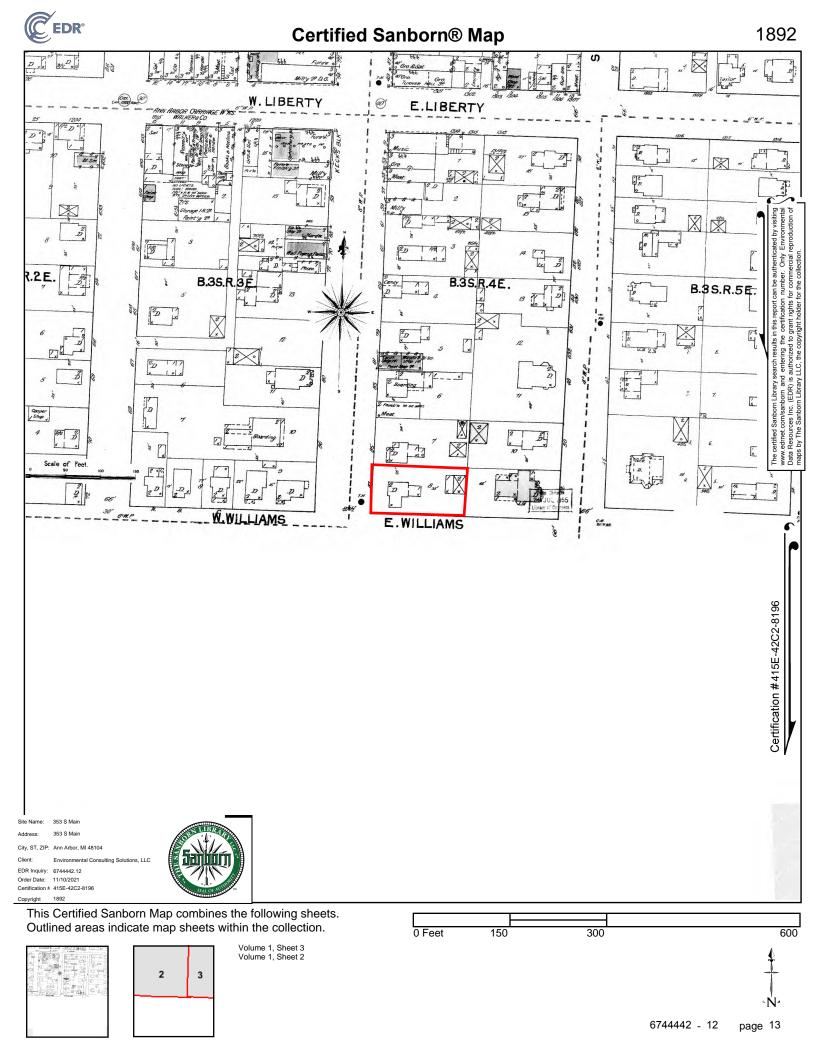


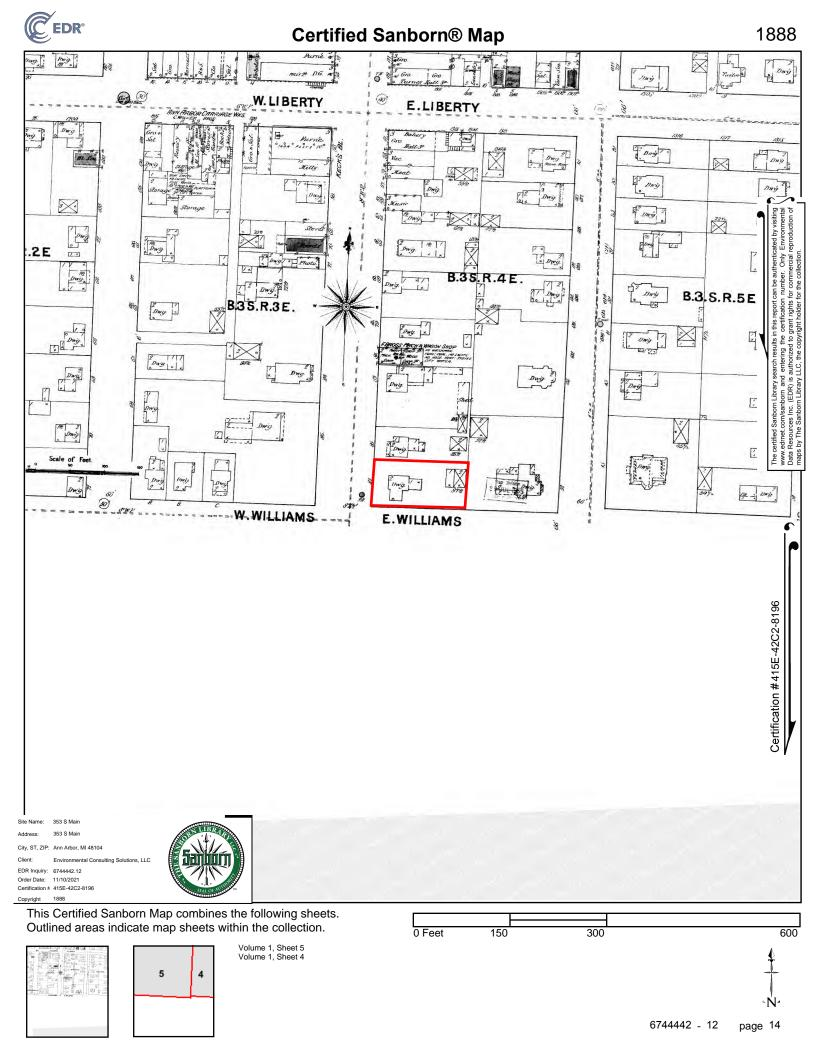


7 8 13 14









353 S Main 353 S Main Ann Arbor, MI 48104

Inquiry Number: 6744442.14 November 23, 2021

The EDR-City Directory Image Report



6 Armstrong Road Shelton, CT 06484 800.352.0050 www.edrnet.com

TABLE OF CONTENTS

SECTION

Executive Summary

Findings

City Directory Images

Thank you for your business. Please contact EDR at 1-800-352-0050 with any questions or comments.

Disclaimer - Copyright and Trademark Notice

This Report contains certain information obtained from a variety of public and other sources reasonably available to Environmental Data Resources, Inc. It cannot be concluded from this Report that coverage information for the target and surrounding properties does not exist from other sources. NO WARRANTY EXPRESSED OR IMPLIED, IS MADE WHATSOEVER IN CONNECTION WITH THIS REPORT. ENVIRONMENTAL DATA RESOURCES, INC. SPECIFICALLY DISCLAIMS THE MAKING OF ANY SUCH WARRANTIES, INCLUDING WITHOUT LIMITATION, MERCHANTABILITY OR FITNESS FOR A PARTICULAR USE OR PURPOSE ALL RISK IS ASSUMED BY THE USER. IN NO EVENT SHALL ENVIRONMENTAL DATA RESOURCES, INC. BE LIABLE TO ANYONE, WHETHER ARISING OUT OF ERRORS OR OMISSIONS, NEGLIGENCE, ACCIDENT OR ANY OTHER CAUSE, FOR ANY LOSS OR DAMAGE, INCLUDING, WITHOUT LIMITATION, SPECIAL, INCIDENTAL, CONSEQUENTIAL, OR EXEMPLARY DAMAGES. ANY LIABILITY ON THE PART OF ENVIRONMENTAL DATA RESOURCES, INC. IS STRICTLY LIMITED TO A REFUND OF THE AMOUNT PAID FOR THIS REPORT. Purchaser accepts this Report "AS IS". Any analyses, estimates, ratings, environmental risk levels or risk codes provided in this Report are provided for illustrative purposes only, and are not intended to provide, nor should they be interpreted as providing any facts regarding, or prediction orforecast of, any environmental risk for any property. Only a Phase I Environmental Site Assessment performed by an environmental professional can provide information regarding the environmental risk for any property. Additionally, the information provided in this Report is not to be construed as legal advice.

Copyright 2020 by Environmental Data Resources, Inc. All rights reserved. Reproduction in any media or format, in whole or in part, of any report or map of Environmental Data Resources, Inc. or its affiliates is prohibited without prior written permission.

EDR and its logos (including Sanborn and Sanborn Map) are trademarks of Environmental Data Resources, Inc. or its affiliates. All other trademarks used herein are the property of their respective owners.

EXECUTIVE SUMMARY

DESCRIPTION

Environmental Data Resources, Inc.'s (EDR) City Directory Report is a screening tool designed to assist environmental professionals in evaluating potential liability on a target property resulting from past activities. EDR's City Directory Report includes a search of available city directory data at 5 year intervals.

RECORD SOURCES

EDR's Digital Archive combines historical directory listings from sources such as Cole Information and Dun & Brad street. These standard sources of property information complement and enhance each other to provide a more comprehensive report.

EDRis licensed to reproduce certain City Directory works by the copyright holders of those works. The purchaser of this EDR City Directory Report may include it in report(s) delivered to a customer. Reproduction of City Directories without permission of the publisher or licensed vendor may be a violation of copyright.



RESEARCH SUMMARY

The following research sources were consulted in the preparation of this report. A check mark indicates where information was identified in the source and provided in this report.

<u>Year</u>	<u>Target Street</u>	<u>Cross Street</u>	<u>Source</u>
2017	\checkmark	\checkmark	EDR Digital Archive
2014	\checkmark	\checkmark	EDR Digital Archive
2010	\checkmark	\checkmark	EDR Digital Archive
2005	\checkmark	\checkmark	EDR Digital Archive
2000	\checkmark	\checkmark	EDR Digital Archive
1995	\checkmark	\checkmark	EDR Digital Archive
1992	\checkmark	\checkmark	EDR Digital Archive
1986	\checkmark	\checkmark	Bresser's Cross-Index Directory Company
1981	\checkmark	\checkmark	Bresser's Cross-Index Directory Company
1976	\checkmark	\checkmark	Bresser's Cross-Index Directory Company
1971	\checkmark	\checkmark	Bresser's Cross-Index Directory Company
1967	\checkmark	\checkmark	Bresser's Cross-Index Directory Company
1964	\checkmark	\checkmark	Polk's City Directory
1960	\checkmark	\checkmark	Polk's City Directory
1955	\checkmark	\checkmark	Polk's City Directory
1951	\checkmark	\checkmark	Polk's City Directory
1947	\checkmark	\checkmark	Polk's City Directory
1942	\checkmark	\checkmark	Polk's City Directory
1937	\checkmark	$\mathbf{\overline{\mathbf{N}}}$	Polk's City Directory

		EXEC	
<u>Year</u>	<u>Target Street</u>	<u>Cross Street</u>	<u>Source</u>
1932	☑	☑	Polk's City Directory

FINDINGS

TARGET PROPERTY STREET

353 S Main Ann Arbor, MI 48104

<u>Year</u>	<u>CD Image</u>	<u>Source</u>
<u>S MAIN ST</u>		
2017	pg A6	EDR Digital Archive
2014	pg A14	EDR Digital Archive
2010	pg A23	EDR Digital Archive
2005	pg A29	EDR Digital Archive
2000	pg A35	EDR Digital Archive
1995	pg A41	EDR Digital Archive
1992	pg A46	EDR Digital Archive
1986	pg A50	Bresser's Cross-Index Directory Company
1981	pg A52	Bresser's Cross-Index Directory Company
1976	pg A55	Bresser's Cross-Index Directory Company
1976	pg A56	Bresser's Cross-Index Directory Company
1971	pg A58	Bresser's Cross-Index Directory Company
1967	pg A60	Bresser's Cross-Index Directory Company
1964	pg A62	Polk's City Directory
1964	pg A63	Polk's City Directory
1960	pg A65	Polk's City Directory
1960	pg A66	Polk's City Directory
1955	pg A68	Polk's City Directory
1955	pg A69	Polk's City Directory
1951	pg A71	Polk's City Directory
1951	pg A72	Polk's City Directory
1947	pg A74	Polk's City Directory
1947	pg A75	Polk's City Directory
1947	pg A76	Polk's City Directory
1942	pg A78	Polk's City Directory
1942	pg A79	Polk's City Directory
1937	pg A82	Polk's City Directory

FINDINGS

<u>Year</u>	<u>CD Image</u>	<u>Source</u>
1937	pg A83	Polk's City Directory
1937	pg A84	Polk's City Directory
1932	pg A87	Polk's City Directory
1932	pg A88	Polk's City Directory

FINDINGS

CROSS STREETS

<u>Year</u>

<u>CD Image</u>

<u>E WILI</u>	<u>LIAM ST</u>	
2017	pg.A2	EDR Digital Archive
2014	pg. A10	EDR Digital Archive
2010	pg.A19	EDR Digital Archive
2005	pg. A28	EDR Digital Archive
2000	pg.A34	EDR Digital Archive
1995	pg.A40	EDR Digital Archive
1992	pg. A45	EDR Digital Archive
1986	pg. A49	Bresser's Cross-Index Directory Company
1981	pg. A51	Bresser's Cross-Index Directory Company
1976	pg.A53	Bresser's Cross-Index Directory Company
1976	pg.A54	Bresser's Cross-Index Directory Company
1971	pg. A57	Bresser's Cross-Index Directory Company
1967	pg.A59	Bresser's Cross-Index Directory Company
1964	pg. A61	Polk's City Directory
1960	pg.A64	Polk's City Directory
1955	pg.A67	Polk's City Directory
1951	pg. A70	Polk's City Directory
1947	pg. A73	Polk's City Directory
1942	pg. A77	Polk's City Directory
1937	pg.A80	Polk's City Directory
1937	pg. A81	Polk's City Directory
1932	pg.A85	Polk's City Directory
1932	pg.A86	Polk's City Directory

Source

City Directory Images

-

Cross Street ✓ Source EDR Digital Archive

E WILLIAM ST 2017

114	THE BEER DEPOT
212	POWER, COURTNEY
	REGNER, ARIEL G
222	HOWELLS, TREVOR
308	XU, HAIQING
318	CASEY, KEVIN M
	GARLAND, WES
	TEKRIWAL, SIDDHARTH
332	BEELER, RACHEL
002	BLEVINS, TOM E
	BOWER, THOMAS
	HAMAKER, ZACHARY
	KINGERY, SETH J
	KRAMER, JOHN
	KRAWFORD, THOMAS E
	KUMAR, LAKHVINDER
	NEMEROFF, JAMES M
	NICOLAI, MORRIS
	RUBIN, JENNIFER
	SAMIMI, LILY
	STARKS, STEPHANI
	TAYLOR, MARY
	ULTEE, ELIZABETH
	WARD, ANDREW
	WEIR, TRACEY
337	INTERCOOPERATIVE COUNCIL
414	SEOUL KORNER
500	NEOPAPALIS ANN ARBOR
512	ORIGINAL COTTAGE INN
514	FAR FROM STANDARD TUTORINGANN ARBOR
516	ASIAN LEGEND INC
510	KABOB PALACE
E10	ACCU COPY
518	
524 555	CAMPUS BARBER & BEAUTY SALON
555	
	AHAN, NAJEEB
	AL-DUJAILI, SAJA
	ALAN S EISER PHD
	ANDERSEN, DAVID
	ANISKIEWICZ, ALENA G
	ARUMUGAN, APPU J
	ASHAI, INAYAR A
	BACON, ANDERSON
	BAEK, SEUNG I
	BAIG, SHAAN
	BARNA, ROSS A
	BARRETT, DAVID E
	BINASIO, ELIZABETH A
	BINGEI, SUWINI

-

Source EDR Digital Archive

E WILLIAM ST

555	BLACK, RYAN BROWNER, PELE J BRUZEL, ALAN R BURCH, ANGUS C CAMPBELL CUSTOM CAROL G BARBOUR PH D CARSON, PAUL L CHANDLER LYNN PHD CHARLES, ANGELOS C CHO, SOOHYUN CHOI, JONGHEE CIARDIELLO, AMY CYBERDYNE CORPORATION DABOUL, NIZAR DELAVARI, NADER DIWAN, SULEMAN DONIA, ROBERT DR RONALD M BENSON MD PC DUSHYANT TRIVEDI MD DWARAKANATH G RAO MD EISER, ALAN S ELISABETH WEINSTEIN MD FARES, ALGHANEM FONTAINE, JEAN M FOOTE, DARCI C GLENN GROUSTRA MD GOEL, KARISHMA M GREEN, ROGER J GROUSTRA, GLENN R HAMMOND, MARK A HAMMOUD, MAZEN M HAO, CHEN HERTZ, DANIEL L HOWARD B LERNER PHD INNES, MICHAEL JANE WARREN PHD JOHN, J A JOSHI, HEMANT G JUNG, KIM KAREN KAREN BAKER MSW KELLER, JANICE KELLING, SARAH E KOLINS, JERRY KONSTANTINOVA, ANASTASIA KRASNOW, JEFFREY N LEE, BYOUNG S LENA EHRLICH PSYD
	LIEBER, SARAH LIN, YANG

-

Source EDR Digital Archive

E WILLIAM ST

555	LIN, YI LIU, M LOU, FAN M MILLER BARRY MD MA, XINRAN MACONNEL, WILLIAM A MALAS, OMAR MARIA BEYE PHD MARIE A THOMPSON MD MARPLE, GARY R MCDONALD, JAMES MILLER, BARRY M MILLER, BARRY M MONTAGUE, MARK A MOORE, JAY C NELSON, NATALIE R NUCATOLA, MICHAEL J OGNJANOVSKI, NICOLETTE N OMOTO, YASUHIRO PATEL, BHARATKUMAR PATRICIA PEGERON PHD PEARLMAN, RALPH D RAMANATHAN, RAMESH SCHRAMM, CAROL A SHAKYA, ANISHA SHAO, CHIEN C SINGER MICHAEL PHD PC SINGH, TEJ SKOFRONICK, GREG SUNWOO, JUNE Y TAY, LOUISE TOU, LONG TOWER PLAZA CONDOMINIUMS WANG, LEYI Y WON, JIYOUN WU, KOJEN XU, GONGJUN
601	ZAGHMOOT, RAZAN FITZGERALD, ANDREW
603	GO GREEN A2
605 607	NEW YORK PIZZA DEPOT MENNAS JOINT
007	TOPPERS PIZZA
608	FIRST CONGREGATIONAL CHURCH
611	DELTA KAPPA EPSILON
613	42 DEGREES IN THE SPOT LIGHT
	TIAN CHU INC
615	42 DEGREES

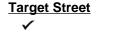
Cross Street ✓ Source EDR Digital Archive

E WILLIAM ST

2017 (Cont'd)

- 619 PITA KABOB GRILL
- 621 JONNY KEST CTR FOR YOGA

-




-

Source EDR Digital Archive

S MAIN ST 2017

200	BDS MONGOLIAN GRILL
	MONGOLIAN BARBEQUE
201	AMHERST FINANCIAL PARTNER
	BANK OF AMERICA
	BANK OF AMERICA FINANCIAL CENTER
	CHARLES J LADD ATTORNEY
	CHELSEA RHONE LLC
	JAFFE RAITT HEUER & WEISS
	PURE VISIBILITY INC
	RENAISSANCE VENTURE CAPITAL FUND
	SCIO SYSTEMS INC
	VENTURE INVESTORS INC
204	CAFE FELIX
206	A 2 GO GREEN CORP
	ALL MEDIA NETWORK
	CLEAR ESTIMATES INC
	DESZERKIN, JABRITTANY
	METROCOM INTERNATIONAL
	PRICELOCAL
	SCHULTZ JOHN PHOTOGRAPHY
	UP ME SOCIAL
207	THE RAVENS CLUB
208	SCHLANDERER & SONS
209	VELLUM
210	THE PEACEABLE KINGDOM
211	FOUR DIRECTIONS
212	VERIZON WIRELESS
	WIRELESS ZONE
213	213 SMS LLC
	FALLING WATER BOOKS & COLLECTABLES
	FJALL RAVEN RETAIL U S A
214	BAKER STRATEGY GROUP
	DANIEL R SHEMKE PC ATTY
	EARLS LAUREN MS PLC
	EARLS, LAUREN
	ESPRESSO CAFFE CORP
	ESPRESSO ROYALE
	FV LLC
	KEITH HAFNERS KARATE
	LAW OFFICES OF JEFFREY J ELLISON PC
	MARGOLIS LARRY H LAW OFFICES
	RUB ANN ARBOR LLC
	SHEMKE DANIEL R PC
	SHEMKE, DANIEL R
	STRATEGIC WEALTH MANAGEMENT LLC
	WALLI MSW BELLAIRS BCD
215	ALLSTATE ANN ARBOR S MAIN
210	CH I CONSTRUCTION ENGINEERING
	MAKE IN BELIEVE ART STUDIO LLC

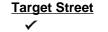


-

(Cont'd)

S MAIN ST 2017

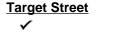
215	ORANGE BLOSSOM INC
	URBAN JEWELERS
216	ROCK PAPER SCISSORS STATIONARY
217	FOOTPRINTS
219	VAULT OF MIDNIGHT COMIX
220	PAINT & POUR
	TBCNA
221	ANNEKES DOWNTOWN HAIR & CO
223	CHERRY REPUBLIC
224	GRAPHIC ART WHOLESALERS
226	LENA
300	LIFELOCK
	STARBUCKS
	STARBUCKS COFFEE
303	PATEL, NAKUL
	PRYOR DESIGN
	SOO, CINDY K
	TEN THOUSAND VILLAGES OF HURON
305	DAVINCIS SALON & GALLERY
	RITTERS FROZEN CUSTARD
306	AARON, BURTON J
	LILY GRACE LLC
	PATEL, RAKESH
	PETERSEN CHRIS W JEWELRY DESIGN
	STUART, BRYAN A
	SUWANEE SPRINGS
	WSG GALLERY
307	SHALIMAR RESTAURANT
311	JOLLY PUMPKIN
312	800 NORTH BAR
	RUSH STREET RESTAURANT
314	MELANGE BISTRO WINE BAR
	RUSH STREET MI
315	M DEN INC
316	312 SMS LLC
317	KINGS CHOSEN FURNITURE CRAFTSMEN
318	CONOR ONEILLS IRISH PUB & RESTAURA
320	FALCON INNOVATIONS
	FUJI ARTS INC
	NETWORKS MOVE
	OPTIMIZATION GROUP
	QUACK
	QUACK MEDIA
321	ANN ARBOR PSYCHOLOGICAL SERVICES
	CONSULTING BARCLAY
	DE YOUNG ROBERT
	KELLYTINKER ARCHITECTS
	LEWIS OKUN PHD
	MOUNTAINSIDE PUBLISHING CO INC
	OKUN LEWIS PHD



-

S MAIN ST 2017 (Cont'd)

321	STEPHEN L PURCELL PHD
•	WARPAINT SALON
322	THE CHOP HOUSE
323	AYLA & CO
326	GRATZI
327	MOOSEJAW
328	PRICKLY PEAR SOUTHWEST CAFE
520	SECOND HEAVEN SALON & MASSAGE THER
330	CHOCOLATE HOUSE OF ANN ARBOR
330	IT THE BOUTIQUE
224	MIRS ORIENTAL RUGS
331	KOUZINA
332	
000	
333	
005	RUSSELL DEPNEST
335	PANGBORN DESIGN
~~-	SELO SHEVEL GALLERY
337	
341	REAL SEAFOOD COMPANY
343	ALFREDA ATTORNEY MENLOVE AT LAW
	AND GAYLE LLP TRUMMER
	BOURLAND ATTORNEY KENT AT LAW
	BOURLAND ATTY KENT
	BUCKFIRE & BUCKFIRE PC
	CURTIS COMMERCIAL LLC
	CYPRESS COUNSELING CENTER
	DEBRA S KEEHN PLLC
	ELIZABETHS WIERBA PHD PLLC
	FRESH TIGHT DESIGNS
	ISOURCEWORLDWIDE
	KEYSTONE MEDIA
	KURT VANDER VOORT PLLC
	LOCALMOTION
	MC DONALD MARKETING LLC
	PROPOLIS ETC LLC
	RELIABLE HOME CARE
	STEPHEN JOHNSON SERVICES
	THE PEACE MOVEMENT INC
347	PALIO
350	ANDREA KOTCHDUDA RAYMOND JAMES
	BRIAN DOVER RAYMOND JAMES
	BUTZEL LONG
	DICKINSON WRIGHT
	FIRSTMERIT BANK
	HOHMAN ADR
	JASON NYMARK RAYMOND JAMES
	LYNNE WRIGHT RAYMOND JAMES
	MARK K SMITH RAYMOND JAMES
	PETER KELLEY LAW



-

(Cont'd)

S MAIN ST 2017

350	RONEY & CO
	SUSAN FRANKE RAYMOND JAMES
402	BP
414	ANNIS, TED C
	CAPPO, BERGLANDS I
	CARTER, ANDY
	DIGITAL DOC
	DTE ENERGY
	EVANS, ROBERT C
	MARNEE THAI RESTAURANT
	MERILLAT, RICHARD
	MORRIS, MATTHEW J
425	DTE ENERGY
426	SALARI, SOGOAL A
432	BARR, MICKEY
434	KNEISEL, MARK R
436	GANESH, SANTHI K
440	
444	STEVENSON KEPPELMAN ASSOCIATES
450	FITZGERALD COMMUNICATIONS LLC
	INKES SKIN CARE & COSMETICS
	J S FINANCIAL GROUP
500	BLASKE & BLASKE PLC
	JOHN F TURCK ATTY
504	TOM THOMPSON FLOWERS
510	MCGRAIL, JOHN
512	LAKYS SALON
	SINGER, THOMAS
521	WHITNEYS COLLISION CENTER

Source EDR Digital Archive

E WILLIAM ST 2014

- 114 BEER DEPOT THE
- 115 REPUBLIC PARKING SYSTEM
- 212 POWER, COURTNEY
- 308 ZUKOFF, NATHAN S
- 310 STRATIKIS, FRANK D
- 314 FELD, DEBORAH P
- 318 CASEY, KEVIN M GARLAND, WES GUO, XIAODONG
- 332 AMIN, SHAREEN K BLEVINS, TOM E BUDDLE, JESSICA FLOYD, JOHNNY A FOLKER, STACY HOLLINGSHEAD, CAMERON HOPKINS, LINN S KUMAR, LAKHVINDER MURPHY, MARY E OPPER, MICHAEL PERRY, LORA E SAMIMI, LILY SANDERS, STEPHEN S
 - SEILER, MATT
 - STARKS, STEPHANI
- 333 UNIVERSITY OF MICHIGAN CREDIT UNION337 INTER COOPERATIVE COUNCIL
- 411 SONG, MIA J
- 414 SEOUL KORNER
- 500 NEOPAPALIS ANN ARBOR
- 512 ORIGINAL COTTAGE INN
- 514 FAR FROM STANDARD TUTORING ANN ARBOR
- 516 ASIAN LEGEND INC KABOB PALACE
- 518 ACCU COPY
- 524 CAMPUS BARBER & BEAUTY SALON
- 555 AHAN, NAJEEB AHN, JUHN Y AKA, CINDY W ALAM, OSMAN ALAN, BRUZEL
 - ALGHUNEM, FARES
 - ALJADAH, MAURICE
 - ALLARD, LAWRENCE F
 - AMANN, DAVID
 - ANISKIEWICZ, ALENA G
 - AOUTHMANY, MOUSTAFA M
 - APPERSON JEAN PHD
 - BAEK, SEUNG I
 - BAIG, SIRAJ
 - BAISA, BRIAN H

-

Source EDR Digital Archive

E WILLIAM ST

665	
555	BAKER KAREN MSW
	BARBOUR CAROL G PHD
	BARNA, ROSS A
	BARRETT, DAVID E
	BEHBAHANI-NEJAD, NILOFAR
	BENSON RONALD M MD PC
	BENSON, RONALD M
	BEYE MARIA PHD
	BEYE, MARIA T
	BINASIO, ELIZABETH A
	BROWNER, PELE J
	CHANDLER LYNN PHD
	CHARLES CAREY PHD
	CHARLES, ANGELOS C
	CHEN, MICHAEL W
	CHOI, JENNIFER Y CUTLER SUSAN E PHD
	CUTLER, SUSAN
	CYBERDYNE CORPORATION
	DABOUL, NIZAR
	DELAVARI, NADER
	DESHAIES, J R
	DIAB, BILLAL
	DIWAN, SULEMAN
	DIXON, JOHN G
	EHRLICH LENA PSYD PSYCHOGST
	EHRLICH, JOSHUA
	EISER ALAN S PHD
	EISER, ALAN S
	FITZPATRICK, KENNETH R
	FLEISCHMANN, YOSEF
	FLOWERS, ARTARVIA
	FOOTE, DARCI C
	FORTUNE, JAMES A
	GILMAN, SID M
	GOEL, KARISHMA M
	GOODISON, LORNA
	GREEN, ROGER J
	GROUSTRA GLENN MD PSYCHTRST
	HAMMOND, MARK
	HANSEN, KELLY M
	HANSON, PAUL T
	HAO, CHEN
	HAVENS, JAMES R
	HILL, ALEXANDER L
	HONG, EMILY

-

Source EDR Digital Archive

E WILLIAM ST

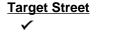
55	55	HUNG, ALLEN
	-	INNES, MICHAEL
		IQBAL, ATIF E
		JEUNGSOO, HAN
		JOHN, J A
		JOSHI, HEMANT G
		KAZANIS, KONSTANTINOS
		KHALIL, ZEINAB
		KHUU, ANTHONY
		KOLINS, JERRY
		KONG, STEPHEN S
		KWOK, JONATHAN W
		LAM, THOMAS
		LAMSON, MICHAEL
		LEE, BYOUNG S
		LERNER HOWARD D PHD
		LERNER, HOWARD D
		LI, CHEN
		LIEBERMAN, RIMONA
		MADOFF, SHEENA D
		MARKOV, PETER
		MCDONALD, KYLE A
		MCDONALD, RUTH E
		METWALLY, NABIL
		MIAN, YASIR S
		MONTAGUE, MARK A
		NARAYAN, INDIRA V
		NGUYEN, BIANCA K
		NICOL, ALYSSA M
		OGNJANOVSKI, NICOLETTE N
		OMOTO, YASUHIRO
		PEGERO, PATRICIA
		PEGERON PATRICIA PHD
		PURAKAL, JOYCE
		RAO DWARAKANATH G MD
		RAO, DWARAKANAT G
		RATHI, BENJAMIN B
		RAZA, SALEEM
		ROGOFF, BRIAN B
		ROOT MARK W MD
		ROTHSCHILD, WALTER G
		SAITO, MARI
		SCHIMBERG, NATHANIEL P
		SCHRAMM, CAROL A
		SCHRIER, THOMAS
		SCHUETZLE, ROBERT W
		SFEIR-YOUNIS, LUIS F
		SHAKYA, ANISHA

-

Cross Street ✓ Source EDR Digital Archive

E WILLIAM ST

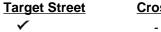
555	SHAO, CHIEN C SHEIKH, MAHMOUD SIISMETS, ARVO SINGER MICHAEL PHD PC SINGER, DANIEL A SIVAKUMAR, RAJ V STONE, DAVID J SUNWOO, JUNE Y TAY, LOUISE THOMPSON MARIE A MD THOMPSON, HOWARD J TKACHEVA, OLESYA TOWER PLAZA CONDOMINIUMS TRIVEDI DUSHYANT MD TRIVEDI, RAJIV D URAL, LUTFI N
	USMAN, MOHAMMAD WALSH DENIS E MD
	WALSH MARGARET C PHD
	WALSH, DENIS
	WALSH, MARGARET
	WANG, DANNY
	WARREN JANE PHD
	WARREN, JANE C
	WEINSTEIN ELISABETH MD
	WEINSTEIN, ELISABETH K
	WILLETS, SCOTT S
	WINFIELD, DANIEL C
	WONG, WILSON K
	WU, KOJEN
	YOO, JAEYOON
603	PENCHANSKY WHISLER ARCHITECTS
605	NEW YORK PIZZA DEPOT
607	TOPPERS PIZZA
608	FIRST CONGREGATIONAL CHURCH
609	FIREHOUSE SUBS
	GORDISH, CARLOS F
611	DELTA KAPPA EPSILON
613	42 DEGREES
o / -	
615	OCCUPANT UNKNOWN,
619	
621	JONNY KEST CTR FOR YOGA



-

S MAIN ST 2014


200	BDS MONGOLIAN GRILL
	MONGOLIAN BARBEQUE
201	AMHERST FINANCIAL PARTNER
	BANK OF AMERICA
	CHELSEA RHONE LLC
	JAFFE RAIT HEUER & WEISS PC
	JAFFE RAITT HEUER & WEISS
	LADD CHARLES J ATTY
	MAGILL, RUMSEY
	PHIMATION
	PURE VISIBILITY INC
	SCIO SYSTEMS INC
	VENTURE INVESTORS
204	
206	A 2 GO GREEN CORP
	CLEAR ESTIMATES INC
	SHULTZ JOHN PHOTOGRAPHY
	TKP PROPERTY MANAGEMENT LLC
	UP ME SOCIAL
	WESTPHAL, KIRK
207	THE RAVENS CLUB
208	SCHLANDERER & SONS JWLRS
209	VELLUM
210	PEACEABLE KINGDOM THE
211	
212	B LJ WIRELESS 212 S MAIN
213	FALLING WATER BOOKS & COLLECTABLES
214	ACADEMY THE
	BAKER STRATEGY GROUP
	BELLAIRS WALLI MSW BCD
	DAWID & GATTI PLLC
	EARLS LAUREN MS
	ESPRESSO CAFFE CORP
	ESPRESSO ROYALE
	ESPRESSO ROYALE CAFFE II
	KEITH HAFNERS KARATE
	LAW OFFICES OF JEFFREY J ELLISON PC
	MARGOLIS LARRY H LAW OFFICES
	RUB ANN ARBOR LLC
	SHEMKE DANIEL R PC ATTY
	SHEMKE, DANIEL R
	WILLIAM FARAH PLLC
215	ALLSTATE ANN ARBOR S MAIN
	CH I CONSTRUCTION ENGINEERING
	IGADEA LLC
	ORANGE BLOSSOM INC
	URBAN JEWELERS
216	ROCK PAPER SCISSORS STATIONARY
217	BIRKENSTOCK



Source EDR Digital Archive

S MAIN ST 2014 (Cont'd)

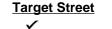
017	FOOTPRINTS
217	HIMALAYAN BAZAAR THE
218	COMMUNITY SYSTEMS FOUNDATION
219	MICHIGAN ASSOCIATION OF PLANNING OFF
220	
220	CONSERVATION DESIGN FORUM ELMOS MAIN STREET T SHIRTS & GIFTS
	PAINT & POUR
	TBCNA
224	
221 223	ANNEKES DOWNTOWN HAIR & CO CHERRY REPUBLIC
223	GRAPHIC ART WHOLESALERS
224	CAFE HAVANA
220	LENA
300	STARBUCKS COFFEE
302	BLACK PEARL
303	CONNER, DAVID O
505	DODS, JORDAN C
	GOREN, ROBERT
	MURRAY, THOMAS
	PATEL, BHAMINBEN
	PRYOR DESIGN
	RHODE, PAUL W
	TEN THOUSAND VILLAGES OF HURON
304	SEYFRIED DIAMOND JEWELERS
	SEYFRIED JEWELERS
305	DAVINCIS SALON & GALLERY
	RITTERS FROZEN CUSTARD
306	AARON, BURTON J
	BURT AARON
	BUSY HANDS
	CRISCIO, KENNETH S
	INGENEX
	LEDOG
	LILY GRACE LLC
	PETERSEN CHRIS W JEWELRY DESIGN
	SUWANEE SPRINGS
	WARD, JEREMY H
	WSG GALLERY
307	SHALIMAR RESTAURANT
309	MELTING POT ANN ARBOR THE
311	JOLLY PUMPKIN
312	RUSH STREET RESTAURANT
314	MELANGE BISTRO WINE BAR
	RUSH STREET MI
316	312 SMS LLC
	OCCUPANT UNKNOWN,
047	
317	KINGS CHOSEN FURNITURE CRAFTSMEN
319	CAROL ROEDA STUDIO



-

S MAIN ST 2014 (Cont'd)

320	FALCON INNOVATIONS
020	FUJI ARTS INC
	NETWORKS MOVE
	OPTIMIZATION GROUP
	QUACK
	QUACK MEDIA
004	
321	ANN ARBOR PSYCHOLOGICAL SERVICES
	ARCHIOPOLIS LLC
	AVALANCHE COMPOSITION
	CONSULTING BARCLAY
	DE YOUNG ROBERT
	DIANE AGRESTA
	JOURNAL OF ACADEMIC LIBRARIANSHIP
	MOUNTAINSIDE PUBLISHING CO INC
	OKUN LEWIS PHD
	PURCELL STEPHEN L PHD
	WARPAINT SALON
322	THE CHOP HOUSE
323	AYLA & CO
326	GRATZI
327	MOOSEJAW
328	PRICKLY PEAR SOUTHWEST CAFE
	SALON 328
	SECOND HEAVEN SALON & MASSAGE THER
330	CHOCOLATE HOUSE OF ANN ARBOR
331	MIRS ORIENTAL RUGS
333	CURTIS COMMERCIAL
000	L A BELLE MAISON
	RUSSELL DEPRIEST
335	CLAY GALLERY THE
000	SELO SHEVEL GALLERY
337	ALEX GULKO CUSTOM JEWELRY
341	REAL SEAFOOD COMPANY
343	BOURLAND KENT ATTY
343	
	CYPRESS COUNSELING CENTER
	FRESH TIGHT DESIGNS
	KEEHN DEBRA S PLLC
	KEYSTONE MEDIA
	LOCALMOTION
	MARK K RABIDOUX PLC
	MILGROM RANDY H OFC
	PEACE MOVEMENT INC THE
	PERLOW STEEL CORP
	POWELL, GERLSCH
	PROPOLIS ETC LLC
	RELIABLE HOME CARE
	VANDER VOORT KURT PLLC
347	PALIO
350	BRIMACOMBE ROBERT M



(Cont'd)

2014

S MAIN ST

350 CONLIN MCKENNEY PHILBRICK PC **CROWLEY MICHAEL C DIXON MARJORIE M** DUENAS ERIK ELLIOTT BRUCE N FIRSTMERIT BANK FRANKENA KARL R **GLOVICK JOY M GUENTHER DAVID B GUENTHER J MICHAEL** HUGET J MICHAEL ATTY JULIAR NEIL J LUCZAK THOMAS D LUCZAK, THOMAS MCCLURE DOUGLAS G MCCLURE, DOUGLAS MCKENNEY CHRIS L MELAMPY BRADLEY J MELAMPY, BRADLEY NIEHOFF LEONARD M ATTY PETERSON RICHARD P II PETOSKEY ELIZABETH M PHILBRICK ALLEN J PHILLIPS JOSEPH W PHILLIPS ROBIN S ATTY **RAYMOND JAMES RETTIG MATTHEW C** RONEY & CO SCHREIER JORDAN S ATTY SCHRIEMER JAMES A SUGERMAN ANDREW D SWEET WILLIAM M **TROYKA W DANIEL** VALENTI DENNIS R 383 WINTERMEYER, LORI 402 SOUTH MAIN BP 414 CAPPO, MICHAEL J DTE ENERGY MARNEE THAI RESTAURANT MORRIS, MATTHEW J 425 DTE ENERGY 426 OCCUPANT UNKNOWN, 430 GULASH, EMERY C 432 BARR, MICKEY 434 KNEISEL, MARK R 436 GANESH, SANTHI K 440 DARVAS ROBERT ASSOCIATES PC ENGR 444 STEVENSON KEPPELMAN ASSOCIATES STEVENSON ROBERT B WELBER NANCY



-

S MAIN ST 2014 (Cont'd)

- 450 FITZGERALD COMMUNICATIONS LLC INKES SKIN CARE & COSMETICS J S FINANCIAL GROUP MAGGIO LINE THE
- 500 BLASKE & BLASKE PLC
- 504 TOM THOMPSON FLOWERS
- 510 REID, LAUREN
- 512 LAKYS SALON
- 521 WHITNEYS COLLISION CENTER

Source **EDR Digital Archive**

E WILLIAM ST 2010

114 BEER DEPOT	
----------------	--

- 115 **REPUBLIC PARKING**
- 212 DAVIS, MEG
- KELLOGG, RYAN M 222 308 OCCUPANT UNKNOWN,
- 310 ADWERE-BOAMAH, ROBERT Y
- BOAMAH, ROBERT Y POVATONG, PIRASRI STRATIKIS, FRANK D
- 318 CASEY, KEVIN M
- 325 HANNER, RYAN
- 332 BLAKE, BENJIE E
- BLEVINS, TOM E HOPKINS, LINN S
- KUMAR, LAKHVINDER SANDERS, STEPHEN S
- SPRINGER, TREY STARBIRD, ANDREA STARKS, STEPHANI
- TAKAUCHI, KAN WALKER, KATHRYN M
- WELLIVER, TIMOTHY
- ZITO, RICHARD J
- 333 CREDIT UNION UNIVERSITY
- 337 INTERCOOP COUNCIL
- STUDENT BUYERS ASSN 410 HINTON ANN P
- PIPER ROBERT K
- 411 OCCUPANT UNKNOWN,
- 412 OCCUPANT UNKNOWN,
- 414 SEOUL KORNER CAFE
- 512 COTTAGE INN PIZZA 514 **KRAUS DEBORAH PHD**
- **RUBIN MEILLER ANITA** WEEGEE UPSTAIRS
- 516 ASIAN LEGEND INC DAVIDS BOOKS
- 518 ACCUCOPY
- ABG COMMUNICATION 522
- 524 **CAMPUS BARBER & BEAUTY SALON**
- 555 ABDULHAMID, IBRAHIM F AKA, CINDY W ALBRIGHT, JEREMY ALLARD, LAWRENCE F ANDOOPARAMPIL, GEORGE O APPERSON JEAN PHD APPERSON, JEAN ASLIBEKYAN, STELLA **BAKER KAREN** BAKER, KAREN M

-

E WILLIAM ST

555	BALAREZO, GRANT H BARBOUR CAROL G PHD BENSON RONALD MD BENSON, RONALD M BEYE MARIA PHD BEYE, MARIA T BROWNER, PELE J BURCH, ANGUS C CALHOUN, KOBEN CAMEROSULAK ADRIANNE CAMPBELL CUSTOM CAMPBELL, CHRISTOPHER M CHANDLER LYNN J PHD CHARLES CAREY A PHD CHARLES, CAREY A CHEN, SHIRLEY CHETHIK MORTON CHETHIK, MORTON B CUTLER SUSAN E PHD CUTLER, SUSAN CYBERDYNE CORP DE, JITAKSHI DIWAN, SULEMAN EHRLICH LENA PHD EISER ALAN S PHD EISER, ALAN S ELLIS, CALI FEDERSPIEL, JOHN W FESSLER, JEFFREY A FLEISCHMANN, YOSEF FLOWERS, ARTARVIA FOGLE, STEPHEN A FORTUNE, JAMES A GEORGANDELLIS, LUCAS J GILMAN, SID M GORDON, SAM M GREEN, ROGER J GROUSTRA GLENN MD GUY, ROY L HAVENS, JAMES R HESS, LEE H HOGEN, YOSHIHIK IBRAHIM, ABDEL S IKRAM, HANNAN INNES, MICHAEL JABLONOWSKI, KATHRYN A JARDINA, MICHAEL O JEN, ROBERT T
	JOKSCH, HANS C JOSHI, HEMANT G

Source EDR Digital Archive

2010

(Cont'd)

E WILLIAM ST

555 KASSAB, ABDUL S KHAN, ABDUL KHAN, ATIA KIM, MIWON KING, WAYNE KOLINS, JERRY KONG, STEPHEN KORSYN, KEVIN E **KRAVIS, COLLIN H** KWO, WILLIAM T LAM, THOMAS LEGETTE, CASIE LERNER HOWARD D PHD LERNER, HOWARD D LOCKAMN, STUART MARKOV, PETER MAY WOLFGANG W MD MAZHARI, NAHID METWALLY, NABIL MIKOLAJCZAK, ANDREW J MONTAGUE, MARK A MUNOZ, DIANA MUSGRAVE, KATHRYN A OGNJANOVSKI, NICOLETTE N OGNJANOVSKI, ROBERT G OLES, ROBERT A PARK, TAEWON PATEL, MADHU PEGERON PATRICIA PHD PEGERON, PATRICIA PERBAL, BERNARD PETERSEN, MICHAEL R RABBANI, MOHAMMAD RABDAIG, MIRZA RAO DWARAKANATH MD RAO, DWARAKANAT G ROBBEN, CHRISTOPHER J RODRIGUEZ, V T ROOT MARK W MD ROTHSCHILD, WALTER G SAKR, LINA SALZAR, O SCHRAMM, CAROL A SETH, RENA SHAH, DAVANG SINGER MICHAEL PHD SINGER, MICHAEL P SOHN, HEE STONE, AL

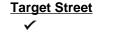
SULAK, KEVIN J

674442.14 Page: A21

-

E WILLIAM ST

555	SY, DAPHNE A THOMPSON MARIE A MD THOMPSON, HOWARD J TOWER PLAZA CONDOMINIUM TRIVEDI DUSHYANT MD TRIVEDI, DUSHYANT M UNIVERSITY REALTY ASSOC LLC UPAPATTHANGKOON, IVEVEI USMAN, ASAD A WALSH DENIS E MD WALSH MARGARET C PHD WARREN, RICHARD K WEINSTEIN ELISABETH MD WEINSTEIN, ELISABETH MD WEINSTEIN, ELISABETH K WELLMAN, VINCENT A WILLETS, SCOTT S WINFIELD ROBERT A MD WINFIELD, ROBERT A WONG, NATALIE ZIMMERMAN ROBERT MD
603	PENCHANSKY WHISLER ARCHITECTS
605	
607	COLLEGE SHOE REPAIR SHOP
608	
	WHITE MARKET INC
615	42 DEGREES
	OCCUPANT UNKNOWN,
619	PITA KABOB GRILL
623	HEART OF A WARRIOR




-

Source EDR Digital Archive

S MAIN ST 2010

142	TAYLOR INSURANCE
200	BDS MONGOLIAN GRILL
200	MONGOLIAN BARBEQUE
201	AMHERST FINANCIAL PARTNER
201	ARDESTA
	BANK OF AMERICA
	HENDRICKS RICHARD
	MAGILL & RUMSEY
	MAGILL, RUMSEY
	PURE VISIBILITY INC
	SCIO SYSTEMS INC
	VAUGHAN CHRISTOPHER
204	CAFE FELIX
206	BORNSTEIN JANE YORK
	DAVID FRITZ HAIR & SKIN CARE
	JOHN SHULTZ PHOTOGRAPHY
	METROCOM INTL
	PIRANHA PRODUCTIONS
	PROLOG LLC
	WESTPHAL ASSOCIATES LLC
	WESTPHAL, KIRK
207	FULL MOON RSTRNT & SALOON INC
	MONKEY BAR
208	SCHLANDERER & SONS
210	PEACEABLE KINGDOM
211	FARRELL, DAVID N
	FOUR DIRECTIONS
212	SHAHIN CLOTHING & CUSTOM TLRNG
213	FALLING WATER BOOKS
214	ACADEMY
	BELLAIRS WALLI
	BELLAIRS, WALLI
	COMPREHENSIVE REAL EST CONSLNT
	DANIEL R SHEMKE PC
	E IP INC
	EARLS LAUREN
	EARLS, LAUREN
	ELLISON JEFFREY J
	ESPRESSO CAFFE CORP
	IMPRESSIONS BOOK & JOURNAL SVC
	JEFFREY J LAW OFFICE
	LYNN DORIO PLC
	RADOVAN STIPANOVIC LAW OFFICE
	SHIH, KENDRA
	STIPANOVIC LAW OFFICES PC
	STRATEGIC WEALTH MANAGEMENT
	WASHINGTON STACEY M

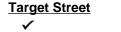


✓

(Cont'd)

S MAIN ST 2010

215	IGADEA LLC
0.4.0	URBAN JEWELERS SA & MK
216	SIXTEEN HANDS
217	FOOTPRINTS
218	
219	
	COMMUNITY SYSTEMS FOUNDATION
000	
220	CONSERVATION DESIGN FORUM
	ELMOS MAIN STREET TSHIRTS
004	
221	ANNEKES DOWNTOWN HAIR & CO
000	
223	OCCASIONALLYGIFT BASKETS
224 226	GRAPHIC ART WHOLESALERS PARTHENON RESTAURANT
	STARBUCKS
300 301	SELO SHEVEL GALLERY
302	BLACK PEARL
302	PRYOR DESIGN
303	TEN THOUSAND VILLAGES OF HURON
304	SEYFRIED DIAMOND JEWELERS
305	DA VINCIS SALON & GALLERY
306	AARON, BURTON J
000	BUSY HANDS
	CHRIS W PETERSEN JEWELRY DSGN
	DORT, DALLAS C
	LE DOG
	ROBERTSON, JAMES L
	STEINBERG, JOSHUA
	SUWANEE SPRINGS LEATHER
	WASHINGTON STREET GALLERY
307	SHALIMAR RESTAURANT
309	MELTING POT RESTAURANT
312	800 NORTH BAR
	RUSH STREET RESTAURANT
314	MELANGE BISTRO WINE BAR
315	MDEN
	SANGINC INC
316	ARK
	OCCUPANT UNKNOWN,
317	KINGDOM OF CHARISMA I INC
	KINGS CHOSEN
318	CONOR ONEILL IRISH PUB
319	CAROL ROEDA STUDIO
320	ENP & ASSOC
	JUMP DESIGNS INC



-

S MAIN ST 2010

320	NETWORKS MOVE
	OPTIMIZATION GROUP
	QUACK MEDIA
	STEVENS TALBOT
	TALBOT STUDIOS
321	AGRESTA DIANE M
	ANN ARBOR PSYCHOLOGICAL SVC
	AVALANCHE COMPOSITION
	BARCLAY CONSULTING
	COHL DEBORAH J
	DEHMEL INC
	ESW
	FIEGELS
	KELLYTINKER ARCHITECTS
	LARSON LISA R
	MEYER PAULA M
	MEYER, PAULA M
	MOUNTAINSIDE PUBLISHING CO INC
	OKUN LEWIS PHD
	PSYCHOLOGICAL & SEXUAL HEALTH
	TEK GROUP INTL INC
	TITAN GLOBAL MGMT INC
	WORTLEY EILER MC WILLIAM OKUN
322	CHOP HOUSE
323	AYLA & CO
326	GRATZI
327	
328	PRICKLY PEAR SOUTHWEST CAFE
	SALON 328
000	SECOND HEAVEN SALON & MASSAGE
330	
000	DANIELS, VERONICA D
332	
333	
335	
337	ALEX GULKO CUSTOM JEWELRY REAL SEAFOOD CO
341 343	CURTIS COMMERCIAL LLC
343	CURTIS PROPERTY MANAGEMENT
	IOWARE
	KEYSTONE MEDIA
	KURT VANDER VOORT PLLC
	MILGROM RANDY H
	POWELL & GERISCH
	RABIDOUX & ASSOC
	UNIVERSITY FINANCIAL ASSOC
347	PALIO
350	BLATTNER, JOHN
	BOONIN, ROBERT
	BUTZEL & LONG PC

Cross Street

Source EDR Digital Archive

S MAIN ST

-

350	BUTZEL LAW BUTZEL LONG CONLIN MC KENNEY & PHILBRICK FOSTER, ROBERT GUENTHER J MICHAEL GZYBOWSKI, MICHAEL HATCH, THOMAS HERTZ, DAWN HEUSEL, MARK HOFFMAN, JUDSON HUGET, J KUEHN GEORGE E MANCZAK, RICHARD MAV DEVELOPMENT CO MC KESSON CORP NIEHOFF, LEONARD
	PHILLIPS ROBIN S PHILLIPS, ROBIN
	RAYMOND JAMES
	ROSEBUD SOLUTIONS
	SCHREIER, JORDAN
	STEWART, JAMES E
	TAYLOR CHRISTOPHER TAYLOR, CHRISTOPHER
	WINNINGHAM DONALD A
402	SOUTH MAIN AMOCO
414	CAPPO, ERIC
	CAPPO, MICHAEL
	CARTER, ANDY
	DTE COAL SVC INC
	DTE ENERGY SVC
	DTE ENERGY VENTURES INC MARNEE THAI RESTAURANT
	MEADE, SEAN
423	ROGERS, D L
425	DTE BIOMASS ENERGY
	US ARMY DEPT
428	HAWLEY, MAUREEN L
430	GULASH, EMERY C
434	HAUDAN, BRADLEY J ZANGARA, JENNIFER L
436	DIXON, JESSICA
-50	SWITZER, JASON L
440	ROBERT DARVAS ASSOC
444	STEVENSON KEPPELMAN ASSOC
450	FITZ GERALD COMMUNICATIONS
	INKES SKIN CARE & COSMETICS
	MAGGIO LINE



-

S MAIN ST 2010 (Cont'd)

- 450 ONE STOP BETTER DRIVING SCHOOL
- 500 BLASKE & BLASKE
- **BLASKE & BLASKE PLC**
- CHARLES M GROH PC
- 504 TOM THOMPSON FLOWERS
- 510 OCCUPANT UNKNOWN,
- 512 LAKYS SALON
- 521 WHITNEYS COLLISION CTR

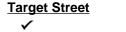
Source EDR Digital Archive

E WILLIAM ST 2005

- 114 ANN ARBOR BEER DEPOT INC
- 115 REPUBLIC PARKING
- 212 ERMAN, ALYSE S ROTHMAN, AARON N TURNER, GEOFF VERMEULEN, MAUREEN

_

- 220 GENERAL DEVELOPMENT CO
- 222 WRIGHT, TIMOTHY A
- 308 SLADE, THOMAS A
- 310 BHATRAKARN, TIDASIRI D MCINTOSH, DE M POVATONG, PIRASRI RUNAC, IVAN A STRATIKIS, FRANK D WOU, LULU YOU, LULU



-

Source EDR Digital Archive

200	MEMBEHEM INC
	MUNGULIAN BARBEQUE
	WESTWIND
201	AMHERST PARTNERS LLC
	ANN ARBOR AREA COMMUNITY FOUND
	ARCAP RISK MANAGEMENT SRVC LLC
	BEACON
	BOOKS SILVER ROSE LLC
	BYRNE RODNEY W CPA
	CATTRAN CYNTHIA L CPA
	CHELSEA RHONE LLC
	DAVID A NACHT PC ATTORNEY
	GARDNER & ASSOCIATES PC
	JAFFE RAITT HEUER WEISS PC
	KENJI AND KATZEN ATTORNEY AT LAW
	MAGILL ROBERT F JR
	MANCHESTER CANDY & CO
	PALLADIUM ASSOCIATES
	RUMSYE RALPH S
	SCHIEVE MARY
	SCIO SYSTEMS INC
	UNIGRAPHICS SOLUTIONS
	VILLAGE HAIR FORUM
	WRIGHT GRIFFIN DAVIS AND CO
204	CAFE FELIX
	LANDRUM PARTICIA
206	ANN ARBOR PAPER
	ASAP LLC
	FRITZ DAVID HAIR & SKIN CARE
	JOHN SHULTZ PHOTOGRAPHY
	METROCOM INTERNATIONAL
	PRO LOG LLC
207	FULL MOON RESTAURANT & SALOON
	ONE EYED MOOSE TAVERN INC
208	SCHLANDERER & SONS
209	THE UPS STORE
210	PEACEABLE KINGDOM
211	LUCKENBACH, CARL F
	VOILA
212	SHAHIN CLOTHING & CUSTOM TAILORING
213	FALLING WATER BOOKS & COLLECTABLES
214	ESPRESSO CAFFE CORP
	ESPRESSO ROYALE CAFFE
	IMPRESSIONS BOOK AND JOURNAL SERVICE
	INFORMATION STRATEGIES LLC
	KEITH HAFNERS KARATE
	SHEMKE DANIEL R PC
	STRATEGIC WEALTH MANAGEMENT LLC
215	CHILDRENS PHOTOGRAPHY
	FROG PRINCE STUDIOS



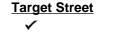
S MAIN ST

-

(Cont'd)

2005

215	LOCK AGENCY INC
	LOCKRIDGE, GREG
	URBAN JEWELERS
216	16 HANDS LTD
216	
217	FOOTPRINTS
218	BARCLAY GALLERY
	BARCLAYGALLERIES
219	AFTER WORDS INC
	COMMUNITY SYSTEMS FOUNDATION
220	CHESS EXPRESS
	ELMOS ON MAIN
	MAIN STREET T SHIRTS & GIFTS
	POLLACK DESIGN
	STUDIO 1 SCHOOL OF DANCE
	THEOFIL, T A
221	ANNEKES DOWNTOWN HAIR & CO
	ELIZABETH COLBURN COSMETICS
	ELIZABETH COLBURN INC
223	OCCASIONALLY GIFT BASKETS & BALLOONS
224	GRAPHIC ART WHOLESALERS
226	PARTHENON RESTAURANT
301	MIDDLE EARTH
501	SELO SHEVEL GALLERY
302	SUBWAY SANDWICHES & SALADS
302	THREE SUM INC
000	
303	TEN THOUSAND VILLAGS OF HURON
306	ADVANCED LEGAL APPLICATIONS IN
	BLUE RIDER CAPITAL
	BLUE RIDER CAPITAL LLC
	CHASSIN, MATTHEW J
	EM BRAY LLC
	HARMON, ELIZABETH
	JULES FURNITURE INC
	KASS, JEREMIE P
	KNEISEL, MARK R
	LE DOG
	LOWY, DAVID M
	LUJAN, CAMILLE
	PETERSEN CHRIS W JEWELRY DESIGN
	RENAISSANCE JEWELRY INC
	SEYCHELLE
	SIGNITURE MULTIMEDIA
	VONFABRICE, BRIANNE
309	IMPROVE INFERNO
	SAPPHIRES
311	BLUE WOLVERINE SPORTS BAR
	CLEVELANDS GOILL & GRILL
	CRUSH BAR
312	800 NORTH BAR
512	ANN ARBOR MUSIC & ENTERTAINMENT INC
	ANN ARDUR WUSIU & ENTERTAINWENT INU



S MAIN ST

-

(Cont'd)

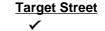
2005

3	812	ANN ARBOR MUSIC & ENTRTNMNT
		RUSH STREET RESTAURANT
3	815	M DEN INC
		SUNGLASS HUT
3	816	OCCUPANT UNKNOWN,
		THE ARK
3	317	AURUM JEWELRY DESIGN WEST
		FORMA
	818	GAELIC CONCEPTS LLC
3	320	FIEGELS INC
3	321	
		KELLY TINKER ARCHITECTS LARSON R LISA MSW ACSW
		LAWRENCE, JILL
		MEYER PAULA M MSW CSW
		MEYER, PAULA M
		MOUNTAINSIDE PUBLISHING CO INC
		PSYCHOLOGICAL & SEXUAL HEALTH SERVIC
		PURCELL STEPHEN L PHD
		TEK GROUP INTERNATIONAL INC
		WORTLEY EILER MCWILLIAM & OKUN
3	322	CHOP HOUSE THE
3	323	NS II INC
3	826	GRATZI
3	327	WILKINSON LUGGAGE SHOP
3	828	PRICKLY PEAR SOUTHWEST CAFE
3	329	FOUR DIRECTIONS
3	330	CHOCOLATE CAFE
		REEVES, TRAVIS
	331	MIRS ORIENTAL RUGS INC
	332	MIDDLE KINGDOM
3	333	G FORCE TECHNOLOGIES
_		HOI POLLOI BOUTIQUE
	335	SELO SHEVEL GALLERY
	337	GENERATIONS FOR CHILDREN
3	841	REAL SEAFOOD CO OF ANN ARBOR
~	10	REAL SEAFOOD CO THE DEAN KAHREMANIS & ASSOCIATES LLC
3	343	GREAT NORTHERN LAND CO
		IOFLEX INC
		LOCALMOTION
		POWELL & GERISCH
3	847	PALIO
-	350	BRIMACOMBE ROBERT M
		CONLIN MCKENNEY AND PHILBRICK PC
		CROCODILE LTD
		J A M SANDWICHES INC
		JP PRINT & COPY INC

Target Street	Cross Street
\checkmark	-

(Cont'd)

350	KEYSTONE REPRESENTATIVE INC
	KEYSTONE REPRESENTATIVES INC
	LOVE FROM MICHIGAN
	MIDMAR FOREST ASSOCIATES
	MIDMAR FOREST ASSOCS
	NEWPORT CREEK NORTH HOMEOWNERS ASSN
	NU SIGMA NU PROPERTY CORP
	PETERSON WILLIAMS & BIZER
	PETOSKEY ELIZABETH M
	PHILBRICK ALLEN J
	PLANTE AND MORAN CPA PLLC
	PWB INC
	RAYMOND JAMES AND ASSOCIATES
	RENAISSANCE
	SURFACE DIMENSIONS OF MICHIGAN INC
355	SELO SHEVEL GALLERY
363	DIEHR, DEBRA J
402	EMRE FUEL INC
	GO BLUE DELI & SUBS INC
	GOLD BLUE DELI & SUBS
414	ASHLEY MEWS LLC
	DTE ENERGY
	DTE ENERGY TRADING INC
	DTE RED MOUNTAIN LLC
	PCI ENTERPRISES
	REALTY LLC
	W G GRINDERS
423	ROGERS, D L
425	ANN ARBOR AREA CHAMBER OF COMMERCE
	COMMUNITY TELEVISION NETWORK
	DTE BIOMASS ENERGY INC
	DTE RAIL SERVICES INC
	EDISON BOAT CLUB
	FAYETTEVILLE GAS CO LLC
430	GULASH, EMERY C
432	OCCUPANT UNKNOWN,
434	BOTTRELL, EDWARD G
436	SWITZER, JASON L
444	LAW OFFICES OF ROBERT B STEVENSONPC
	LOCH ALPINE PRESERVATION SCTY INC
	LOCJ ALPINE PRESERVATION SOCIETY INC
	STEVENSON KEPPELMAN ASSOCIATES
450	FITZGERALD COMMUNICATIONS
100	INKES SKIN CARE & COSMETICS
	MAGGIO LINE THE
	PEMMITT, DONNA
502	502 S MAIN LLC
	MICHIGAN GLASS CO
504	TOM THOMPSON FLOWERS



Source EDR Digital Archive

(Cont'd)

S MAIN ST 2005

-

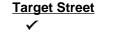
- 510 ROSS, GREGORY J
- 512 JOHNS, KENNETH
 - JOHNSTON, BLAIR A
- LAKYS SALON
- 523 AA BREWING CO LLC
- 529 LEOPOLD BROTHERS OF ANN ARBOR

-

Cross Street ✓ Source EDR Digital Archive

E WILLIAM ST 2000


212	COLLINS, S
	HORNEYE, SIMONE K
	MILLER, ALISA M
	PINSKY, S
	PORT, S T
	THURMON, HADLEY
	VANHAREN, RYAN
	YACHNIN, J
220	HIETT, C
	HIGHTOWER, ROBERT N
222	GREAT LAKES GRAPHICS & PREMIUMS
	REEVES, ANNE
308	ENGLANDER, MATTHEW K
310	DUQUAINE, DAMON
	PETERSON, TOBIAS
	STRATIKIS, FRANK
314	MAHROUS, MICHEL
	MITCHELL, ANNE
	WHITE, STACEY



-

Source EDR Digital Archive

200	B DS MONGOLIAN BARBEQUE
	MONGOLIAN BARBEQUE
201	ANN ARBOR AREA COMMUNITY FOUNDATION
	AVALON INVESTMENTS INCORPORATED
	BEACON INVESTMENT COMPANY
	BRAUN KENDRICK FINKBEINER PLC
	BUSINESS & PROFESSIONAL INVESTMENT INCORPORATED
	BUSINESS & PROFESSIONAL INVESTMENTS INCORPORATED
	BYRNE RODNEY W CPA
	CATTRAN CYNTHIA L CPA
	DICKINSON WRIGHT MOON VAN DUSEN AND FREEMAND ATTORNEYS
	GARDNER RONALD D ATTORNEY
	LEVINE BARRY M
	LUDWIG & MEYER CPA PC
	MAGILL & RUMSEY
	MCCLELLAND NINA
	PALLADIUM ASSOCIATE
	RUMSEY RALPH S
	SCIO SYSTEMS INCORPORATED
	TARTAN GOLF TOURS
	TRANSOM TECHNOLOGIES INCORPORATED
	VAUGHN CHRISTOPHER C CPA
	WRIGHT GRIFFIN DAVIS AND COMPANY CPAS
206	A & S COLEMAN ENTERPRISE
	BONNER MARLOW MANUFACTURER REP
	FRITZ DAVID HAIR & SKIN CAR
	SCHULTZ JOHN
	SHULTZ JOHN PHOTOGRAPHY
207	STONE SOUP PRODUCTIONS
207 208	GULVEZAN, ANDREI SCHLANDERER & SONS
211 212	ANN ARBOR CLOTHING REG BIG TALL FOR MEN SHAHIN CLOTHING & CUSTOM TAILORING
212	FALLING WATER BOOKS & COLLECTABLES
215	MEDINA, ALVARO A
	YUSUFS FINE HAND CUSTOM TAILORING
214	ACADEMY THE
214	BELLAIRS WALLI MSW BCD
	DALY ROBERT JOHN
	ESPRESSO CAFFE CORPORATION
	ESPRESSO ROYALE CAFFE II
	GROH CHARLES M ATTORNEY
	IMPRESSIONS BOOK AND JOURNAL SERVICES INCORPORATED
	KEITH HAFNERS KARATE
	MCCOOL KATHRYN R
	OLSEN STEPHEN R ATTORNEY
	SHANER V CARL
	SHEMKE DANIEL R PC ATTORNEY



S MAIN ST

-

2000 (Cont'd)

214	SUGERMAN ANDREW D
	TOWER PAUL E
215	KASLIK MICHAEL S CPA
	OCCUPANT UNKNOWN,
	URBAN JEWELERS S A & M K
216	SIXTEEN HANDS
217	BIRKENSTOCK FOOTPRINTS
	FOOTPRINTS
218	BARCLAY GALLERY
219	AFTER WORDS
000	
220	CHESS EXPRESS
	MAIN STREET NEWS
	POLLACK DESIGN ASSOCIATES ENVRNMNTL CONSULTANT STUDIO 1 SCHOOL OF DANCE
	THEOFIL T A
	THEOFIL T A THEOFIL, T A
221	ANNEKES DOWNTOWN HAIR & COMPANY
221	COLBURN ELIZABETH COSMETICS
	DOWNTOWN HAIR N COMPANY
	KRICHBAUM, SONAM L
	RENO, M
223	OCCASIONALLY GIFT BASKETS & BALLOONS
224	
226	PARTHENON RESTAURANT
300	AMERS
301	OCCUPANT UNKNOWN,
	SELO SHEVEL GALLERY AT LIBERTY
302	SUBWAY SANDWICHES & SALADS
304	SEYFRIED DIAMOND JEWELERS
305	FANTASY ATTIC COSTUMES
306	ATYS
	JULES FURNITURE INCORPORATED
	MAIL BOXES ETC
	PETERSEN CHRIS W JEWELRY DESIGN
	TIMBUCKTU STATION
	VISCOUNT AMERICAN KEYBOARD PRODUCTS
307	BASNET, B
	SHALIMAR RESTAURANT
309	CROW BAR
313	
315	AU COURANT OPTICIANS
316	
217	ARK THE PROGRAM HOTLINE COLLECTED WORKS
317 318	COLLECTED WORKS CONOR ONEILLS TRADITIONAL IRISH PUB
318	GALLERY VON GLAHN
319	A TC BOOKS INTERNATIONAL INCORPORATED
520	ATC BUSINESS SYSTEMS INCORPORATED
	COOCH R A COMPANY APRSR

Target Street	Cross Street
-	

-


✓

S MAIN ST

2000 (Cont'd)

320	FIEGELS MENS AND BOYS WEAR PALLADIUM COMMUNICATIONS SHEPHERD CAROL ATTORNEY TALBOT STUDIOS
321	VANDER VOORT KURT PLLC AGRESTA DIANE M PYSD AGRESTA, DIANE M AVALANCHE COMPOSITION DELTA GENERAL CONTRACTORS HASS ASSOCIATES INCORPORATED JOURNAL OF ACADEMIC LIBRARIANSHIP KELLY TINKER ARCHITECTS KRUG ALAIN D CPA MODEL BUILDERS THE MOUNTAINSIDE PUBLISHING COMPANY INCORPORATED
322	WORTLEY EILER MCWILLIAM & OKUN CHOP HOUSE THE
	LADOLCE VITA
323	AYLA & COMPANY
326	GRATZI
327	WILKINSON LUGGAGE SHOP
328	DEBUT HAIR STUDIO
	PRICKLY PEAR SOUTHWEST CAFE
	SALON VERTIGO
329	FOUR DIRECTIONS
331	MIRS ORIENTAL RUGS INCORPORATED
332	MIDDLE KINGDOM
333	WILDERNESS OUTFITTERS
335	SELO SHEVEL GALLERY
337	GENERATIONS FOR CHILDREN
341	REAL SEAFOOD COMPANY
343	A AALC ANN ARBOR AREA LAW CENTER PC
	CURTIS JAMES G PROPERTY MANAGEMENT
	CURTIS JOHN D
	GERISCH JONATHAN P ATTORNEY IOWARE
	JOURNAL OF SOCIAL ISSUES KAHREMANIS DEAN AND ASSOCIATES AIA ARCHT
	POWELL SCOTT R ATTORNEY
	SOCIETY FOR THE PSYCHL STUD OF SCL ISSUES
	UNIVERSITY FINANCIAL ASSOCIATES LLC
347	PALIO
350	350 S MAIN STREET
	BLATTNER JOHN C ATTORNEY
	BOURQUE THOMAS B ATTORNEY
	BOWEN PHILLIP J ATTORNEY
	BRIMACOMBE ROBERT M ATTORNEY
	BUTZEL LONG ATTORNEYS
	CONLIN MCKENNEY & PHILBRICK PC

	Target Street	Cross Street		<u>Source</u>	
	\checkmark	-	E	DR Digital Archive	
		S MAIN ST	2000	(Cont'd)	
350	CONSTRUCTION INN	OVATION FORUM			
	DIXON MARJORIE M	ATTORNEY			
	ELLIOTT BRUCE N AT	TORNEY			
	EQTBL LIFE INS SOCI	ETY OF THE UNITE	D STATES		
	EQUITABLE LIFE INSU	JRANCE SOCIETY (OF THE UNITE	ED STATES	
	FOSTER ROBERT B A				
	FRANKENA KARL R A	-			
	HERMANN WILLIAM N				
	HUGET J MICHAEL AT				
	JULIAR NEIL J ATTOR				
	LOVE FROM MICHIGA				
	MCKENNEY CHRIS L				
	NIEHOFF LEONARD N PETERSON WILLIAMS				
	PETERSON WILLIAMS		JRATED		
	PHILLIPS JOSEPH W				
	PHILLIPS ROBIN S AT				
	PLANTE & MORAN LL				
	POLLICK MARISSA W				
	RENAISSANCE				
	SCHREIER JORDAN S	S ATTORNEY			
	SCHRIEMER JAMES A	ATTORNEY			
	SHAPIRO BRUCE H C	PA			
	SIR SPEEDY PRINTIN	G CENTER			
	SIRVAITIS LEON CFP				
	STEWART JAMES E A				
	SWEET WILLIAM M A				
400	ZAUEL PAMELA M AT	-			
402	AMOCO SOUTH MAIN				
105					
425	AMERICAN TITLE CO ANN ARBOR CHAMBE				
	ANN ARBOR CITY OF				
	ANN ARBOR CITY OF			/ORK	
	COAL TRANSSPORTA				
	COMMUNITY TELEVIS				
	CTN				
	D TE ENERGY SERVI	CES			
	SCORE				
	UNITED STATES GOV	ERNMENT COMME	RCE DEPART	MENT OF	
440	DARVAS ROBERT AS	SOCIATES			
	DARVAS ROBERT AS	SOCIATES PC ENG	R		
444	STEVENSON KEPPEL				
450	ANN ARBOR STREET		ORATED		
	FITZGERALD COMMU				
	INKES SKIN CARE & C	COSMETICS			
	MAGGIO LINE THE				
	MIRAGE ON MAIN STI				
	PEMMITT DONNA AT	MIRAGE ON MAIN S	TREEL		



-

Source EDR Digital Archive

(Cont'd)

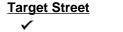
- 502 MICHIGAN GLASS COMPANY
- 504 TOM THOMPSON FLOWERS
- 510 RZEZNIK, LESLIE
- 512 LAKYS SALON
- 521 STERLING AUTO BODY

-

Cross Street ✓ Source EDR Digital Archive

E WILLIAM ST 1995

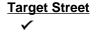
212 ARCURE, J BANKOWSKI, G DIMOCK, TIMOTHY KACIROTI, NIKO LEDUC, AMY LEFEVRE, E MISHRA, SONALI MORGAN, THOMAS PHAGWAN, TAKAR ROGERS, GARY 220 HIGHTOWER, ROBERT N 222 REEVES, ANNE 308 **BERGMAN, BRANDY** 310 BROWN, JAMES D HEISER, HELEN E PETERSON, TOBY STONE, TOBY



-

Source EDR Digital Archive

200	DAVID FRITZ HAIR & SKIN CARE
200	KIDDIE-LAND
	MICHAEL J SOMMERFIELD
	OCCUPANT UNKNOWNN
201	A ANDERSEN&CO CPA
201	ARTHUR ANDERSON
	BEACON INVESTMENT CO
	CORPORATE FINANCIAL ADVISORS
	EDER ASSOCIATES CONSULTING ENG
	FIRST NATIONAL BUILDING
	MI NTNL BNK
	OCCUPANT UNKNOWNN
	WRIGHT GRIFFIN DAVIS & CO
206	A & S ENTERPRISE CLEANING SVC
200	BORBOLLA CNSTRCTN
	CAR NEWS
	HOOGESTEGER, RICHARD
	IMAGE SPACE INC
	JOHN SHULTZ PHOTOGRAPHY
	NOTAR, BARBARA
	R HOOGESTEGER ATY
207	GULVEZAN, ANDREI C
	ONE EYED MOOSE
208	SCHLANDERER & SONS
209	BRASHIER, C
210	ATHAN, RICHARD
	PEACEABLE KINGDOM
	VALERIE, MARY
211	ANN ARBOR CLOTHING
	FAGIN, JACK
212	LOFTON, VALDA T
	SHAHIN CLOTHING & CUSTOM TLRNG
213	DR CHITO D ZERRUDO
	FALLING WATER BOOKS & CLLCTBLS
	KELLER, M
	PHOTO SERVICES
	YUSUFS FINE HAND TAILORING
	ZERRUDO, CHITO D
214	ANDREW D SUGERMAN
	DALY, ROBERT J
	ESPRESSO CAFFE CORP
	ESPRESSO ROYALE CAFFE II
	KEITH HAFNERS KARATE
	OLSEN, ROBERT S
	R STEPHEN OLSEN
	ROBERT J DALY
	SHANER & OLSEN
	SHANER, V C
	SUGERMAN, ANDREW D
215	KASLIK, MICHAEL S



S MAIN ST

-

(Cont'd)

1995

215	URBAN JEWELERS SA & MK
216	SIXTEEN HANDS
	YOURIST, KAY
217	
218	
219	
	AFTER WORDS
	ENLIGHTEN
000	SUSAN MARBLE
220	AGENDA PUBLICATIONS ARMS & AMMO
	ELMOS SUPERSHIRTS
	POLLACK DESIGN ASSOC
	STUDIO 1 SCHOOL OF DANCE
	THEOFIL, T A
221	ANNEKES DOWNTOWN HAIR & CO
	GETTY, JEANIA
223	
224	GRAPHIC ART WHOLESALERS
226	PARTHENON RESTAURANT
300	DOM BAKERIES
301	SELCO SHEVEL GALLERY LIBERTY
302	SUBWAY SANDWICHES & SALADS
303	LUCKY DRUGS INC
304	ANN ARBOR SKI CLUB
	SEYFRIED JEWELERS
305	FANTASY ATTIC COSTUMES
306	KLINES DEPARTMENT STORE
307	
311	FULL MOON RESTAURANT & SALOON
315	WONG, HOON H M DEN
315	COLLECTED WORKS
317	FIEGELS MENS & BOYS WEAR
510	LENT INTERNATIONAL
319	GALLERY VON GLAHN
320	PACKARD BUSINESS SYSTEMS INC
	PALLADIUM COMMUNICATIONS
	R A COOCH CO
	TALBOT STUDIOS
321	A P W HEWETT RLTR
	AGRESTA, DIANE M
	ALAIN D KRUG CPA
	ASSOCIATES IN SPEECH
	CENTER FOR NEW DIRECTION
	HEWETT, A P

Target Street	<u>Cros</u>
\checkmark	-

ross Street

1995

Source EDR Digital Archive

S MAIN ST

(Cont'd)

321	KELLY TINKER ARCHITECTS
•=•	KIRKPATRICK INSURANCE
	KRUG, ALAIN D
	MOUNTAINSIDE PUBLISHING CO
	POWERS & ASSOC
	REED, STEVEN A
	UNIVERSAL INFORMATION SVC
	WHINHAM, ELLIS R
	WORTLEY WENTZ EILER QUINN
322	ARCADIAN TOO ANTIQUES
322	OCCUPANT UNKNOWNN
	TERRA BELLA INC
222	AYLA & CO
323	
326	
327	
328	DEBUT HAIR STUDIO
	PRICKLY PEAR SOUTHWEST CAFE
329	FOUR DIRECTION
330	
331	MIRS ORIENTAL RUGS INC
332	
	ZARCONE, ROBERT
333	WILDERNESS OUTFITTERS
335	SELO SHEVEL GALLERY LIBERTY
337	GENERATIONS CHILDRENS STORE
341	REAL SEAFOOD CO
343	CURTIS COMMERCIAL
	CURTIS, JOHN D
	DAY, LORRIE
	DEMILDE, TONI N
	GERISCH, J P
	GLENN DAVIS ASSOC RECRUITERS
	HOWARD, DAVID
	JAMES G CURTIS PROPERTY MNGMNT
	JON WILSON BUILDERS INC
	JOURNAL OF SOCIAL ISSUES
	POWELL & GERISCH
	POWELL, SCOTT R
347	PALIO
402	SOUTH MAIN AMOCO
425	UTILITY SUPPORT SVC INC
440	ROBERT DARVAS ASSOC
444	NANCY H WELBER
	NANCY J SPEZIA
	NANCY KEPPELMAN
	STEVENSON KEPPELMAN ASSOC
450	AMER MIDWEST IMAG
	FITZGERALD & ASSOC



(Cont'd)

S MAIN ST 1995

-

450	INKES SKIN CARE
	MAGGIO LINE
	PERFECT TEN & TAN NAIL SALON
502	MICHIGAN GLASS CO
504	SEW STRAIGHT
	TOM THOMPSON FLOWERS
510	WEGRZYN, ROBERT
512	FAIRMAN, SARAH
	HOLUB, DAVID P
	LAKYS SALON
518	A & L FLEET SUPPLY
521	IDEAL AUTO BODY SHOP INC
21512	GEORGE MILROY ASSOC INC
	MICHAEL S KASLIK CPA
31512	YES YOGURT

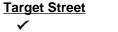
Source EDR Digital Archive

E WILLIAM ST 1992

- 212 DECKER, C
- SANDVOSS, K
- 220 HIGHTOWER, ROBERT N

-

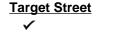
- 222 NEEDLEPOINTE TREE
- 310 HEISER, HELEN E
- PETERSON, MATT
- 314 KILANO, M
- 318 CASEY, KEVIN M SMITH, MICHAEL STEINAWAY, S
- 319 J LEABU SALES&SRVC



-

Source EDR Digital Archive

200	DAVID FRITZ	
	FRITZ, DAVID	
	KIDDIE-LAND	
201	A ANDERSEN&CO CPA	
	C C VAUGHAN	
	CORP FINANCL ADVSR	
	DAVID D KRESKE	
	FIRST NATL BG	
	G D WRIGHT&CO CPAS	
	JAMES L CONLIN	
	MI NTNL BNK	
	N KEPPELMAN ATY	
	R B STEVESON ATY	
	STEVENSON ASSOCIAT	
206	DR BETH K CLARK	
	DR C R CLARK	
	J SHULTZ PHTGRPHY	
	NINA K RUSH ACSW	
0.07	RUSH, NINA K	
207		
208	SCHLANDERER&SONS	
210	PEACEABLE KINGDOM	
	VALERIE, MARY	
211	ANN ARBOR CLTHG	
212	SHAHIN CSTM TAILRG	
213	DR CHITO D ZERRUDO	
	FALLG WTR BKS&CLLC	
	KELLER, M	
	PHOTO SERVICES INC	
	YUSUFS TAILORING	
214	DALY, ROBERT J	
	EXPRESSO CAFFE	
	EXPRESSO ROYALE	
	K HAFNERS KARATE	
	ROBERT JOHN DALY	
	SHANER&OLSEN ATY	
	THE ACADEMY	
215	M S KASLIK CPA	
	URBAN JWLRS SA&MK	
216	SIXTEEN HANDS	
217	MAST SHOE STORES	
218	BARCLAY GALLERY	
219	A&R CONSULTANTS	
	AFTER WORDS	
220	ANN ARBOR FIREARMS	
	ELMOS SUPERSHIRTS	
	POLLACK DESIGN ASC	
	STUDIO 1 DANCE	



Source EDR Digital Archive

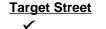
S MAIN ST

-

(Cont'd)

1992

 220 T A THEOFIL 221 ANNEKES HAIR&CO DOWNTOWN HAIR N CO E COLBURN COSMTCS E COLBURN CSMTCS 223 BETHS BOUTIQUE 224 GRAPHIC ART WHLSLR 226 PARTHENON FOOD PRD PARTHN GYROS RSTRN 300 DOM BAKERIES 301 SELO SHEVEL GLLRY 302 KROTH MENS WEAR 303 LUCKY DRUGS INC 304 SEYFRIED JEWELERS 305 FANTASY ATTIC CSTM 306 KLINES DEPT STORE 307 MANIKAS SIRLOIN 311 CITY GRILL 313 STEIN&GOETZ ATHLTC 315 I CNT BLV ITS YGRT 317 COLLECTED WORKS 318 FIEGELS MENS&BOYS 319 GALLERY VON GLAHN 320 CAROL SHEPHERD PACKARD BUS STMS R A COOCH CO ROBERT A COOCH TALBOT STUDIOS TAURUS SECRTY CNSL 321 A P W HEWETT RLTR AGRESTA, DIANE M ALAIN KRUG CPA ANN ARB PLANNING ASSOCS IN SPEECH AVALANCHE COMPSTN DR D M AGRESTA E R WHINHAM ATY JRNL ACDMC LBRNSP KIRKPATRCK INS MOUNTNSIDE PUBLISH STEVE URICH PRNTG TINKER KELLY ARCHT 322 PRISMS II 323 AYLA & CO 326 GRATZI 327 WILKINSON LUGGAGE 		
DOWNTOWN HAIR N CO E COLBURN COSMTCS E COLBURN CSMTCS 223 BETHS BOUTIQUE 224 GRAPHIC ART WHLSLR 226 PARTHENON FOOD PRD PARTHN GYROS RSTRN 300 DOM BAKERIES 301 SELO SHEVEL GLLRY 302 KROTH MENS WEAR 303 LUCKY DRUGS INC 304 SEYFRIED JEWELERS 305 FANTASY ATTIC CSTM 306 KLINES DEPT STORE 307 MANIKAS SIRLOIN 311 CITY GRILL 313 STEIN&GOETZ ATHLTC 315 I CNT BLV ITS YGRT 317 COLLECTED WORKS 318 FIEGELS MENS&BOYS 319 GALLERY VON GLAHN 320 CAROL SHEPHERD PACKARD BUS STMS R A COOCH CO ROBERT A COOCH TALBOT STUDIOS TAURUS SECRTY CNSL 321 A P W HEWETT RLTR AGRESTA, DIANE M ALAIN KRUG CPA ANN ARB PLANNING ASSOCS IN SPEECH AVALANCHE COMPSTN DR D M AGRESTA E R WHINHAM ATY JRNL ACDMC LBRNSP KIRKPATRCK INS MOUNTNSIDE PUBLISH STEVE URICH PRNTG TINKER KELLY ARCHT 322 PRISMS II 323 AYLA & CO 326 GRATZI	220	T A THEOFIL
E COLBURN COSMTCS E COLBURN CSMTCS 223 BETHS BOUTIQUE 224 GRAPHIC ART WHLSLR 226 PARTHENON FOOD PRD PARTHN GYROS RSTRN 300 DOM BAKERIES 301 SELO SHEVEL GLLRY 302 KROTH MENS WEAR 303 LUCKY DRUGS INC 304 SEYFRIED JEWELERS 305 FANTASY ATTIC CSTM 306 KLINES DEPT STORE 307 MANIKAS SIRLOIN 311 CITY GRILL 313 STEIN&GOETZ ATHLTC 315 I CNT BLV ITS YGRT 317 COLLECTED WORKS 318 FIEGELS MENS&BOYS 319 GALLERY VON GLAHN 320 CAROL SHEPHERD PACKARD BUS STMS R A COOCH CO ROBERT A COOCH TALBOT STUDIOS TAURUS SECRTY CNSL 321 A P W HEWETT RLTR AGRESTA, DIANE M ALAIN KRUG CPA ANN ARB PLANNING ASSOCS IN SPEECH AVALANCHE COMPSTN DR D M AGRESTA E R WHINHAM ATY JRNL ACDMC LBRNSP KIRKPATRCK INS MOUNTNSIDE PUBLISH STEVE URICH PRNTG TINKER KELLY ARCHT 322 PRISMS II 323 AYLA & CO 326 GRATZI	221	
E COLBURN CSMTCS 223 BETHS BOUTIQUE 224 GRAPHIC ART WHLSLR 226 PARTHENON FOOD PRD PARTHN GYROS RSTRN 300 DOM BAKERIES 301 SELO SHEVEL GLLRY 302 KROTH MENS WEAR 303 LUCKY DRUGS INC 304 SEYFRIED JEWELERS 305 FANTASY ATTIC CSTM 306 KLINES DEPT STORE 307 MANIKAS SIRLOIN 311 CITY GRILL 313 STEIN&GOETZ ATHLTC 315 I CNT BLV ITS YGRT 317 COLLECTED WORKS 318 FIEGELS MENS&BOYS 319 GALLERY VON GLAHN 320 CAROL SHEPHERD PACKARD BUS STMS R A COOCH CO ROBERT A COOCH TALBOT STUDIOS TAURUS SECRTY CNSL 321 A P W HEWETT RLTR AGRESTA, DIANE M ALAIN KRUG CPA ANN ARB PLANNING ASSOCS IN SPEECH AVALANCHE COMPSTN DR D M AGRESTA E R WHINHAM ATY JRNL ACDMC LBRNSP KIRKPATRCK INS MOUNTNSIDE PUBLISH STEVE URICH PRNTG TINKER KELLY ARCHT 322 PRISMS II 323 AYLA & CO 326 GRATZI		
 223 BETHS BOUTIQUE 224 GRAPHIC ART WHLSLR 226 PARTHENON FOOD PRD PARTHN GYROS RSTRN 300 DOM BAKERIES 301 SELO SHEVEL GLLRY 302 KROTH MENS WEAR 303 LUCKY DRUGS INC 304 SEYFRIED JEWELERS 305 FANTASY ATTIC CSTM 306 KLINES DEPT STORE 307 MANIKAS SIRLOIN 311 CITY GRILL 313 STEIN&GOETZ ATHLTC 315 I CNT BLV ITS YGRT 317 COLLECTED WORKS 318 FIEGELS MENS&BOYS 319 GALLERY VON GLAHN 320 CAROL SHEPHERD PACKARD BUS STMS R A COOCH CO ROBERT A COOCH TALBOT STUDIOS TAURUS SECRTY CNSL 321 A P W HEWETT RLTR AGRESTA, DIANE M ALAIN KRUG CPA ANN ARB PLANNING ASSOCS IN SPEECH AVALANCHE COMPSTN DR D M AGRESTA E R WHINHAM ATY JRNL ACDMC LBRNSP KIRKPATRCK INS MOUNTNSIDE PUBLISH STEVE URICH PRNTG TINKER KELLY ARCHT 322 PRISMS II 323 AYLA & CO 326 GRATZI 		
 224 GRAPHIC ART WHLSLR 226 PARTHENON FOOD PRD PARTHN GYROS RSTRN 300 DOM BAKERIES 301 SELO SHEVEL GLLRY 302 KROTH MENS WEAR 303 LUCKY DRUGS INC 304 SEYFRIED JEWELERS 305 FANTASY ATTIC CSTM 306 KLINES DEPT STORE 307 MANIKAS SIRLOIN 311 CITY GRILL 313 STEIN&GOETZ ATHLTC 315 I CNT BLV ITS YGRT 317 COLLECTED WORKS 318 FIEGELS MENS&BOYS 319 GALLERY VON GLAHN 320 CAROL SHEPHERD PACKARD BUS STMS R A COOCH CO ROBERT A COOCH TALBOT STUDIOS 321 A P W HEWETT RLTR AGRESTA, DIANE M ALAIN KRUG CPA ANN ARB PLANNING ASSOCS IN SPEECH AVALANCHE COMPSTN DR D M AGRESTA E R WHINHAM ATY JRNL ACDMC LBRNSP KIRKPATRCK INS MOUNTNSIDE PUBLISH STEVE URICH PRNTG TINKER KELLY ARCHT 322 PRISMS II 323 AYLA & CO 326 GRATZI 		E COLBURN CSMTCS
 226 PARTHENON FOOD PRD PARTHN GYROS RSTRN 300 DOM BAKERIES 301 SELO SHEVEL GLLRY 302 KROTH MENS WEAR 303 LUCKY DRUGS INC 304 SEYFRIED JEWELERS 305 FANTASY ATTIC CSTM 306 KLINES DEPT STORE 307 MANIKAS SIRLOIN 311 CITY GRILL 313 STEIN&GOETZ ATHLTC 315 I CNT BLV ITS YGRT 317 COLLECTED WORKS 318 FIEGELS MENS&BOYS 319 GALLERY VON GLAHN 320 CAROL SHEPHERD PACKARD BUS STMS R A COOCH CO ROBERT A COOCH TALBOT STUDIOS 321 A P W HEWETT RLTR AGRESTA, DIANE M ALAIN KRUG CPA ANN ARB PLANNING ASSOCS IN SPEECH AVALANCHE COMPSTN DR D M AGRESTA E R WHINHAM ATY JRNL ACDMC LBRNSP KIRKPATRCK INS MOUNTNSIDE PUBLISH STEVE URICH PRNTG TINKER KELLY ARCHT 322 PRISMS II 323 AYLA & CO 326 GRATZI 	223	BETHS BOUTIQUE
PARTHN GYROS RSTRN300DOM BAKERIES301SELO SHEVEL GLLRY302KROTH MENS WEAR303LUCKY DRUGS INC304SEYFRIED JEWELERS305FANTASY ATTIC CSTM306KLINES DEPT STORE307MANIKAS SIRLOIN311CITY GRILL313STEIN&GOETZ ATHLTC315I CNT BLV ITS YGRT317COLLECTED WORKS318FIEGELS MENS&BOYS319GALLERY VON GLAHN320CAROL SHEPHERDPACKARD BUS STMSR A COOCH COROBERT A COOCHTALBOT STUDIOSTAURUS SECRTY CNSL321A P W HEWETT RLTRAGRESTA, DIANE MALAIN KRUG CPAANN ARB PLANNINGASSOCS IN SPEECHAVALANCHE COMPSTNDR D M AGRESTAE R WHINHAM ATYJRNL ACDMC LBRNSPKIRKPATRCK INSMOUNTNSIDE PUBLISHSTEVE URICH PRNTGTINKER KELLY ARCHT322PRISMS II323AYLA & CO326GRATZI	224	GRAPHIC ART WHLSLR
 300 DOM BAKERIES 301 SELO SHEVEL GLLRY 302 KROTH MENS WEAR 303 LUCKY DRUGS INC 304 SEYFRIED JEWELERS 305 FANTASY ATTIC CSTM 306 KLINES DEPT STORE 307 MANIKAS SIRLOIN 311 CITY GRILL 313 STEIN&GOETZ ATHLTC 315 I CNT BLV ITS YGRT 317 COLLECTED WORKS 318 FIEGELS MENS&BOYS 319 GALLERY VON GLAHN 320 CAROL SHEPHERD PACKARD BUS STMS R A COOCH CO ROBERT A COOCH TALBOT STUDIOS TAURUS SECRTY CNSL 321 A P W HEWETT RLTR AGRESTA, DIANE M ALAIN KRUG CPA ANN ARB PLANNING ASSOCS IN SPEECH AVALANCHE COMPSTN DR D M AGRESTA E R WHINHAM ATY JRNL ACDMC LBRNSP KIRKPATRCK INS MOUNTNSIDE PUBLISH STEVE URICH PRNTG TINKER KELLY ARCHT 322 PRISMS II 323 AYLA & CO 326 GRATZI 	226	PARTHENON FOOD PRD
 301 SELO SHEVEL GLLRY 302 KROTH MENS WEAR 303 LUCKY DRUGS INC 304 SEYFRIED JEWELERS 305 FANTASY ATTIC CSTM 306 KLINES DEPT STORE 307 MANIKAS SIRLOIN 311 CITY GRILL 313 STEIN&GOETZ ATHLTC 315 I CNT BLV ITS YGRT 317 COLLECTED WORKS 318 FIEGELS MENS&BOYS 319 GALLERY VON GLAHN 320 CAROL SHEPHERD PACKARD BUS STMS R A COOCH CO ROBERT A COOCH TALBOT STUDIOS TAURUS SECRTY CNSL 321 A P W HEWETT RLTR AGRESTA, DIANE M ALAIN KRUG CPA ANN ARB PLANNING ASSOCS IN SPEECH AVALANCHE COMPSTN DR D M AGRESTA E R WHINHAM ATY JRNL ACDMC LBRNSP KIRKPATRCK INS MOUNTNSIDE PUBLISH STEVE URICH PRNTG TINKER KELLY ARCHT 322 PRISMS II 323 AYLA & CO 326 GRATZI 		PARTHN GYROS RSTRN
 302 KROTH MENS WEAR 303 LUCKY DRUGS INC 304 SEYFRIED JEWELERS 305 FANTASY ATTIC CSTM 306 KLINES DEPT STORE 307 MANIKAS SIRLOIN 311 CITY GRILL 313 STEIN&GOETZ ATHLTC 315 I CNT BLV ITS YGRT 317 COLLECTED WORKS 318 FIEGELS MENS&BOYS 319 GALLERY VON GLAHN 320 CAROL SHEPHERD PACKARD BUS STMS R A COOCH CO ROBERT A COOCH TALBOT STUDIOS TAURUS SECRTY CNSL 321 A P W HEWETT RLTR AGRESTA, DIANE M ALAIN KRUG CPA ANN ARB PLANNING ASSOCS IN SPEECH AVALANCHE COMPSTN DR D M AGRESTA E R WHINHAM ATY JRNL ACDMC LBRNSP KIRKPATRCK INS MOUNTNSIDE PUBLISH STEVE URICH PRNTG TINKER KELLY ARCHT 322 PRISMS II 323 AYLA & CO 326 GRATZI 	300	DOM BAKERIES
 303 LUCKY DRUGS INC 304 SEYFRIED JEWELERS 305 FANTASY ATTIC CSTM 306 KLINES DEPT STORE 307 MANIKAS SIRLOIN 311 CITY GRILL 313 STEIN&GOETZ ATHLTC 315 I CNT BLV ITS YGRT 317 COLLECTED WORKS 318 FIEGELS MENS&BOYS 319 GALLERY VON GLAHN 320 CAROL SHEPHERD PACKARD BUS STMS R A COOCH CO ROBERT A COOCH TALBOT STUDIOS TAURUS SECRTY CNSL 321 A P W HEWETT RLTR AGRESTA, DIANE M ALAIN KRUG CPA ANN ARB PLANNING ASSOCS IN SPEECH AVALANCHE COMPSTN DR D M AGRESTA E R WHINHAM ATY JRNL ACDMC LBRNSP KIRKPATRCK INS MOUNTNSIDE PUBLISH STEVE URICH PRNTG TINKER KELLY ARCHT 322 PRISMS II 323 AYLA & CO 326 GRATZI 	301	SELO SHEVEL GLLRY
 304 SEYFRIED JEWELERS 305 FANTASY ATTIC CSTM 306 KLINES DEPT STORE 307 MANIKAS SIRLOIN 311 CITY GRILL 313 STEIN&GOETZ ATHLTC 315 I CNT BLV ITS YGRT 317 COLLECTED WORKS 318 FIEGELS MENS&BOYS 319 GALLERY VON GLAHN 320 CAROL SHEPHERD PACKARD BUS STMS R A COOCH CO ROBERT A COOCH TALBOT STUDIOS TAURUS SECRTY CNSL 321 A P W HEWETT RLTR AGRESTA, DIANE M ALAIN KRUG CPA ANN ARB PLANNING ASSOCS IN SPEECH AVALANCHE COMPSTN DR D M AGRESTA E R WHINHAM ATY JRNL ACDMC LBRNSP KIRKPATRCK INS MOUNTNSIDE PUBLISH STEVE URICH PRNTG TINKER KELLY ARCHT 322 PRISMS II 323 AYLA & CO 326 GRATZI 	302	KROTH MENS WEAR
 305 FANTASY ATTIC CSTM 306 KLINES DEPT STORE 307 MANIKAS SIRLOIN 311 CITY GRILL 313 STEIN&GOETZ ATHLTC 315 I CNT BLV ITS YGRT 317 COLLECTED WORKS 318 FIEGELS MENS&BOYS 319 GALLERY VON GLAHN 320 CAROL SHEPHERD PACKARD BUS STMS R A COOCH CO ROBERT A COOCH TALRUS SECRTY CNSL 321 A P W HEWETT RLTR AGRESTA, DIANE M ALAIN KRUG CPA ANN ARB PLANNING ASSOCS IN SPEECH AVALANCHE COMPSTN DR D M AGRESTA E R WHINHAM ATY JRNL ACDMC LBRNSP KIRKPATRCK INS MOUNTNSIDE PUBLISH STEVE URICH PRNTG TINKER KELLY ARCHT 322 PRISMS II 323 AYLA & CO 326 GRATZI 	303	LUCKY DRUGS INC
 306 KLINES DEPT STORE 307 MANIKAS SIRLOIN 311 CITY GRILL 313 STEIN&GOETZ ATHLTC 315 I CNT BLV ITS YGRT 317 COLLECTED WORKS 318 FIEGELS MENS&BOYS 319 GALLERY VON GLAHN 320 CAROL SHEPHERD PACKARD BUS STMS R A COOCH CO ROBERT A COOCH TALBOT STUDIOS TAURUS SECRTY CNSL 321 A P W HEWETT RLTR AGRESTA, DIANE M ALAIN KRUG CPA ANN ARB PLANNING ASSOCS IN SPEECH AVALANCHE COMPSTN DR D M AGRESTA E R WHINHAM ATY JRNL ACDMC LBRNSP KIRKPATRCK INS MOUNTNSIDE PUBLISH STEVE URICH PRNTG TINKER KELLY ARCHT 322 PRISMS II 323 AYLA & CO 326 GRATZI 	304	SEYFRIED JEWELERS
 307 MANIKAS SIRLOIN 311 CITY GRILL 313 STEIN&GOETZ ATHLTC 315 I CNT BLV ITS YGRT 317 COLLECTED WORKS 318 FIEGELS MENS&BOYS 319 GALLERY VON GLAHN 320 CAROL SHEPHERD PACKARD BUS STMS R A COOCH CO ROBERT A COOCH TALBOT STUDIOS TAURUS SECRTY CNSL 321 A P W HEWETT RLTR AGRESTA, DIANE M ALAIN KRUG CPA ANN ARB PLANNING ASSOCS IN SPEECH AVALANCHE COMPSTN DR D M AGRESTA E R WHINHAM ATY JRNL ACDMC LBRNSP KIRKPATRCK INS MOUNTNSIDE PUBLISH STEVE URICH PRNTG TINKER KELLY ARCHT 322 PRISMS II 323 AYLA & CO 326 GRATZI 	305	FANTASY ATTIC CSTM
 311 CITY GRILL 313 STEIN&GOETZ ATHLTC 315 I CNT BLV ITS YGRT 317 COLLECTED WORKS 318 FIEGELS MENS&BOYS 319 GALLERY VON GLAHN 320 CAROL SHEPHERD PACKARD BUS STMS R A COOCH CO ROBERT A COOCH TALBOT STUDIOS TAURUS SECRTY CNSL 321 A P W HEWETT RLTR AGRESTA, DIANE M ALAIN KRUG CPA ANN ARB PLANNING ASSOCS IN SPEECH AVALANCHE COMPSTN DR D M AGRESTA E R WHINHAM ATY JRNL ACDMC LBRNSP KIRKPATRCK INS MOUNTNSIDE PUBLISH STEVE URICH PRNTG TINKER KELLY ARCHT 322 PRISMS II 323 AYLA & CO 326 GRATZI 	306	KLINES DEPT STORE
 313 STEIN&GOETZ ATHLTC 315 I CNT BLV ITS YGRT 317 COLLECTED WORKS 318 FIEGELS MENS&BOYS 319 GALLERY VON GLAHN 320 CAROL SHEPHERD PACKARD BUS STMS R A COOCH CO ROBERT A COOCH TALBOT STUDIOS TAURUS SECRTY CNSL 321 A P W HEWETT RLTR AGRESTA, DIANE M ALAIN KRUG CPA ANN ARB PLANNING ASSOCS IN SPEECH AVALANCHE COMPSTN DR D M AGRESTA E R WHINHAM ATY JRNL ACDMC LBRNSP KIRKPATRCK INS MOUNTNSIDE PUBLISH STEVE URICH PRNTG TINKER KELLY ARCHT 322 PRISMS II 323 AYLA & CO 326 GRATZI 	307	MANIKAS SIRLOIN
 315 I CNT BLV ITS YGRT 317 COLLECTED WORKS 318 FIEGELS MENS&BOYS 319 GALLERY VON GLAHN 320 CAROL SHEPHERD PACKARD BUS STMS R A COOCH CO ROBERT A COOCH TALBOT STUDIOS TAURUS SECRTY CNSL 321 A P W HEWETT RLTR AGRESTA, DIANE M ALAIN KRUG CPA ANN ARB PLANNING ASSOCS IN SPEECH AVALANCHE COMPSTN DR D M AGRESTA E R WHINHAM ATY JRNL ACDMC LBRNSP KIRKPATRCK INS MOUNTNSIDE PUBLISH STEVE URICH PRNTG TINKER KELLY ARCHT 322 PRISMS II 323 AYLA & CO 326 GRATZI 	311	CITY GRILL
 317 COLLECTED WORKS 318 FIEGELS MENS&BOYS 319 GALLERY VON GLAHN 320 CAROL SHEPHERD PACKARD BUS STMS R A COOCH CO ROBERT A COOCH TALBOT STUDIOS TAURUS SECRTY CNSL 321 A P W HEWETT RLTR AGRESTA, DIANE M ALAIN KRUG CPA ANN ARB PLANNING ASSOCS IN SPEECH AVALANCHE COMPSTN DR D M AGRESTA E R WHINHAM ATY JRNL ACDMC LBRNSP KIRKPATRCK INS MOUNTNSIDE PUBLISH STEVE URICH PRNTG TINKER KELLY ARCHT 322 PRISMS II 323 AYLA & CO 326 GRATZI 	313	STEIN&GOETZ ATHLTC
 318 FIEGELS MENS&BOYS 319 GALLERY VON GLAHN 320 CAROL SHEPHERD PACKARD BUS STMS R A COOCH CO ROBERT A COOCH TALBOT STUDIOS TAURUS SECRTY CNSL 321 A P W HEWETT RLTR AGRESTA, DIANE M ALAIN KRUG CPA ANN ARB PLANNING ASSOCS IN SPEECH AVALANCHE COMPSTN DR D M AGRESTA E R WHINHAM ATY JRNL ACDMC LBRNSP KIRKPATRCK INS MOUNTNSIDE PUBLISH STEVE URICH PRNTG TINKER KELLY ARCHT 322 PRISMS II 323 AYLA & CO 326 GRATZI 	315	I CNT BLV ITS YGRT
 319 GALLERY VON GLAHN 320 CAROL SHEPHERD PACKARD BUS STMS R A COOCH CO ROBERT A COOCH TALBOT STUDIOS TAURUS SECRTY CNSL 321 A P W HEWETT RLTR AGRESTA, DIANE M ALAIN KRUG CPA ANN ARB PLANNING ASSOCS IN SPEECH AVALANCHE COMPSTN DR D M AGRESTA E R WHINHAM ATY JRNL ACDMC LBRNSP KIRKPATRCK INS MOUNTNSIDE PUBLISH STEVE URICH PRNTG TINKER KELLY ARCHT 322 PRISMS II 323 AYLA & CO 326 GRATZI 	317	COLLECTED WORKS
 320 CAROL SHEPHERD PACKARD BUS STMS R A COOCH CO ROBERT A COOCH TALBOT STUDIOS TAURUS SECRTY CNSL 321 A P W HEWETT RLTR AGRESTA, DIANE M ALAIN KRUG CPA ANN ARB PLANNING ASSOCS IN SPEECH AVALANCHE COMPSTN DR D M AGRESTA E R WHINHAM ATY JRNL ACDMC LBRNSP KIRKPATRCK INS MOUNTNSIDE PUBLISH STEVE URICH PRNTG TINKER KELLY ARCHT 322 PRISMS II 323 AYLA & CO 326 GRATZI 	318	FIEGELS MENS&BOYS
PACKARD BUS STMS R A COOCH CO ROBERT A COOCH TALBOT STUDIOS TAURUS SECRTY CNSL 321 A P W HEWETT RLTR AGRESTA, DIANE M ALAIN KRUG CPA ANN ARB PLANNING ASSOCS IN SPEECH AVALANCHE COMPSTN DR D M AGRESTA E R WHINHAM ATY JRNL ACDMC LBRNSP KIRKPATRCK INS MOUNTNSIDE PUBLISH STEVE URICH PRNTG TINKER KELLY ARCHT 322 PRISMS II 323 AYLA & CO 326 GRATZI	319	GALLERY VON GLAHN
R A COOCH CO ROBERT A COOCH TALBOT STUDIOS TAURUS SECRTY CNSL 321 A P W HEWETT RLTR AGRESTA, DIANE M ALAIN KRUG CPA ANN ARB PLANNING ASSOCS IN SPEECH AVALANCHE COMPSTN DR D M AGRESTA E R WHINHAM ATY JRNL ACDMC LBRNSP KIRKPATRCK INS MOUNTNSIDE PUBLISH STEVE URICH PRNTG TINKER KELLY ARCHT 322 PRISMS II 323 AYLA & CO 326 GRATZI	320	CAROL SHEPHERD
ROBERT A COOCH TALBOT STUDIOS TAURUS SECRTY CNSL 321 A P W HEWETT RLTR AGRESTA, DIANE M ALAIN KRUG CPA ANN ARB PLANNING ASSOCS IN SPEECH AVALANCHE COMPSTN DR D M AGRESTA E R WHINHAM ATY JRNL ACDMC LBRNSP KIRKPATRCK INS MOUNTNSIDE PUBLISH STEVE URICH PRNTG TINKER KELLY ARCHT 322 PRISMS II 323 AYLA & CO 326 GRATZI		PACKARD BUS STMS
TALBOT STUDIOS321A P W HEWETT RLTRAGRESTA, DIANE MALAIN KRUG CPAANN ARB PLANNINGASSOCS IN SPEECHAVALANCHE COMPSTNDR D M AGRESTAE R WHINHAM ATYJRNL ACDMC LBRNSPKIRKPATRCK INSMOUNTNSIDE PUBLISHSTEVE URICH PRNTGTINKER KELLY ARCHT322PRISMS II323AYLA & CO326GRATZI		R A COOCH CO
TAURUS SECRTY CNSL321A P W HEWETT RLTR AGRESTA, DIANE M ALAIN KRUG CPA ANN ARB PLANNING ASSOCS IN SPEECH AVALANCHE COMPSTN DR D M AGRESTA E R WHINHAM ATY JRNL ACDMC LBRNSP KIRKPATRCK INS MOUNTNSIDE PUBLISH STEVE URICH PRNTG TINKER KELLY ARCHT322PRISMS II323AYLA & CO326GRATZI		ROBERT A COOCH
 321 A P W HEWETT RLTR AGRESTA, DIANE M ALAIN KRUG CPA ANN ARB PLANNING ASSOCS IN SPEECH AVALANCHE COMPSTN DR D M AGRESTA E R WHINHAM ATY JRNL ACDMC LBRNSP KIRKPATRCK INS MOUNTNSIDE PUBLISH STEVE URICH PRNTG TINKER KELLY ARCHT 322 PRISMS II 323 AYLA & CO 326 GRATZI 		TALBOT STUDIOS
AGRESTA, DIANE M ALAIN KRUG CPA ANN ARB PLANNING ASSOCS IN SPEECH AVALANCHE COMPSTN DR D M AGRESTA E R WHINHAM ATY JRNL ACDMC LBRNSP KIRKPATRCK INS MOUNTNSIDE PUBLISH STEVE URICH PRNTG TINKER KELLY ARCHT 322 PRISMS II 323 AYLA & CO 326 GRATZI		TAURUS SECRTY CNSL
ALAIN KRUG CPA ANN ARB PLANNING ASSOCS IN SPEECH AVALANCHE COMPSTN DR D M AGRESTA E R WHINHAM ATY JRNL ACDMC LBRNSP KIRKPATRCK INS MOUNTNSIDE PUBLISH STEVE URICH PRNTG TINKER KELLY ARCHT 322 PRISMS II 323 AYLA & CO 326 GRATZI	321	A P W HEWETT RLTR
ANN ARB PLANNING ASSOCS IN SPEECH AVALANCHE COMPSTN DR D M AGRESTA E R WHINHAM ATY JRNL ACDMC LBRNSP KIRKPATRCK INS MOUNTNSIDE PUBLISH STEVE URICH PRNTG TINKER KELLY ARCHT 322 PRISMS II 323 AYLA & CO 326 GRATZI		AGRESTA, DIANE M
ASSOCS IN SPEECH AVALANCHE COMPSTN DR D M AGRESTA E R WHINHAM ATY JRNL ACDMC LBRNSP KIRKPATRCK INS MOUNTNSIDE PUBLISH STEVE URICH PRNTG TINKER KELLY ARCHT 322 PRISMS II 323 AYLA & CO 326 GRATZI		ALAIN KRUG CPA
AVALANCHE COMPSTN DR D M AGRESTA E R WHINHAM ATY JRNL ACDMC LBRNSP KIRKPATRCK INS MOUNTNSIDE PUBLISH STEVE URICH PRNTG TINKER KELLY ARCHT 322 PRISMS II 323 AYLA & CO 326 GRATZI		ANN ARB PLANNING
DR D M AGRESTA E R WHINHAM ATY JRNL ACDMC LBRNSP KIRKPATRCK INS MOUNTNSIDE PUBLISH STEVE URICH PRNTG TINKER KELLY ARCHT 322 PRISMS II 323 AYLA & CO 326 GRATZI		ASSOCS IN SPEECH
E R WHINHAM ATY JRNL ACDMC LBRNSP KIRKPATRCK INS MOUNTNSIDE PUBLISH STEVE URICH PRNTG TINKER KELLY ARCHT 322 PRISMS II 323 AYLA & CO 326 GRATZI		AVALANCHE COMPSTN
JRNL ACDMC LBRNSP KIRKPATRCK INS MOUNTNSIDE PUBLISH STEVE URICH PRNTG TINKER KELLY ARCHT 322 PRISMS II 323 AYLA & CO 326 GRATZI		DR D M AGRESTA
KIRKPATRCK INS MOUNTNSIDE PUBLISH STEVE URICH PRNTG TINKER KELLY ARCHT 322 PRISMS II 323 AYLA & CO 326 GRATZI		E R WHINHAM ATY
MOUNTNSIDE PUBLISH STEVE URICH PRNTG TINKER KELLY ARCHT 322 PRISMS II 323 AYLA & CO 326 GRATZI		JRNL ACDMC LBRNSP
STEVE URICH PRNTG TINKER KELLY ARCHT 322 PRISMS II 323 AYLA & CO 326 GRATZI		KIRKPATRCK INS
TINKER KELLY ARCHT 322 PRISMS II 323 AYLA & CO 326 GRATZI		MOUNTNSIDE PUBLISH
322 PRISMS II323 AYLA & CO326 GRATZI		STEVE URICH PRNTG
323 AYLA & CO 326 GRATZI		TINKER KELLY ARCHT
326 GRATZI	322	PRISMS II
	323	AYLA & CO
327 WILKINSON LUGGAGE	326	GRATZI
	327	WILKINSON LUGGAGE
328 DEBUT HAIR STDO	328	DEBUT HAIR STDO
MR LEONARDS BTY		MR LEONARDS BTY
332 MIDDLE KINGDOM	332	
333 WILDERNESS OUTFTRS	333	WILDERNESS OUTFTRS



Source EDR Digital Archive

S MAIN ST

(Cont'd)

1992

- 337 GENERATIONS
- 338 ANN ARBOR CIV THR
- 341 REAL SEAFOOD CO343 GEORGE J CURTIS
- J G CURTIS PRPRTY
 - JOURNL SOCL ISSUES
 - MAINSTREE VENTURES
 - SOCIETY FOR PSYCH
 - WILSON CHURCH CNST
- 347 PALIO
- 349 ATHENS SHOE REPAIR
- 402 SOUTH MAIN AMOCO
- 425 DET FREE PRESS DETROIT EDISON CO DETROIT NEWS NEED SERVICE NTWK FOR EQL ECNC
- 440 R DARVAS ASSOCS
- 444 WM J JOHNSON&ASSOC450 FITZGERALD&ASSCS
- PERFECT TEN&TAN PORTRAIT AMERICA STUDIO 450 THE MAGGIO LINE
- 502 MI GLASS CO
- 504 IDEAL AUTO BDY SHP SEW STRAIGHT
- 512 LAKYS SALON LASSILA, TODD STEVENS, TOD
- 518 A&L FLEET SUPPLY
- 529 A&L PARTS INC
- 21512 G MILROY ASSOCS

-

Source Bresser's Cross-Index Directory

E WILLIAM ST	1986
26 RESIDENCE	
WILLIAM E	48104
E• 100- 598 T 0• 101- 599 T E• 600- 698 T 0• 601- 699 T 114*BEER DEPOT 212 MICHELE ALBERT FREDK KASSAB JR PATRICK KLAEREN BLAIR SANDERSON SANDRA SPENDAL	116639090 -9951464 117611641 116627078
220 C A HIETT ROBERT N HIGHTO 222*NEEDLEPOINTE TR	EE 7619222 16633017 16631460 7612586 1 6629146 16621372 5 7618195 17817461 5 6638727 16625458 16620057
315 318 MARK K 8REWER THOMAS LAVEIST MICHAEL J PRUSI L THOMAS 319 SCOTT C DEAN	NP -9946070 119946170 K 116654240 5 6629872 117696094
	V 6633604 -6655651 ¤7613089 HNS 6633033 NP
327 328*AHIMSA HOUSE	H9950780 RE H9950780 C H9950780 6656676 -9950780 CNT -9950780 NP 6622199
G 8ROMAN CHARLES GRIFFIT R Y ZEEIFLER 232 ERANCIS Y ALBIN	3 6622199 H 2 6622199 3 6622199 9951683

✓

-

Source

Bresser's Cross-Index Directory

	S	MAIN	IST	1986
	223	*8ETHS (*GRAPHIC	BOUTIOUE	п9969068
2 B	224	S*GYROS I	RESTAURANT	R 7695110 9941012 RT 9941012
4	300	*G PARTI	HENON RESTR KERIES SHOPS MENS WEAR	7817542
3	302	*DOM BAN *HUTZEL *KROTH N *LUCKY (*LUCKY (COSTUMES	8623147 6639420 6852680
500			DRUGS INC	8658693
0 5	304	*SEYFRI	BOR SKI ED JEWELERS	7613419 5686474
5	306	*SEYFRI *KLINES	DEPT STORE	6687311 9944545 6627449
478868066666000	307	*MANIKAS *DIETZEI *PAGODA	S SIRLOIN LS SHOES CHNS RSTRM	6 6686774 6687311 9944545 6637449 6620234 NT 6624240 6632866 6632866 6632866 5 7615240 5 9951151 9951095 1095
ŏ	311 315 317	*STEIN&	GOETZ SPT (GD 6625001 6632866
4	318	*AL NALI B*FIEGELS	LI MUSIC LI MUSIC S MENS&BOYS	6632866 5 7615240 5 9951151
4477570070939	319	*RICCAR	A LAMBERS	5 9951151 9951095
5	320	A CU		6626577 SR 6627832 6626577
ģ				5 9951151 9951095 6626577 5R 6627832 6626577 6653881 -7692645 -7692645
7 D	321	*TALBOT	H RAAFLAUB STUDIOS BOR ACTUARI CHE COMPSTI H BENZ ATY DIMENSIONS VE MTR SPRI Y P JAHN A F ACOM LIB	9951095 626577 6626577 6626577 6626577 6653881 -7692645 6687701 166622373 N 66223925 -6621293 67612458 67612458
9		*AVALAN	CHE COMPSTI H BENZ ATY	6623925 -6621293
		*CAREER *CREATIV *GREGOR	DIMENSIONS	5 7612458 TS 6626125
5 0		*JRNL O	F ACDM LIB TRICK INS	AN 6623925
6 0 8		*JRNL OI *KIRKPA *LYNNE *MOTOR	RUPPERT RACNG ADVR	#6629292 S 6626196
8 2 0 4 8 1		*MOUNTN *R S OL	RACNG ADVRI SIDE PUBLIS SEN ATY ERT ASSOCTS ANER ATY O SMILLIE	6623925 6621293
4 B		*L RUPP	ERT ASSOCTS	5 ¤6629292 6621293
3		"E R WH	INHAM ALT	19965530
s	322	*WHITKE *R P WH 2*PRISMS 3*AYLA II 5*BRANDY 7*WILKIN 3*CHEZ C *DEBUT MARIE	ITKER ATY	$\begin{array}{c} -7.892043\\ 6.6827701\\ 116 \\ 6.622373\\ -66223925\\ -6621293\\ 6.7612458\\ 158 \\ 6.626125\\ 17693300\\ 166229292\\ 158 \\ 6.626196\\ 6.623925\\ 6.623925\\ 6.623925\\ 6.623925\\ 6.621293\\ 6.621292\\ 6.6212923\\ 6.621292\\ 6.621292\\ 6.621292\\ 6.621292\\ 6.621292\\ 6.621$
4	323	S*AYLA II	NĈ S RESTR	6653699 ¤6635555
3 3	327	*WILKIN: 3*CHEZ C	SON LUGGAGI	E 7692000 NT 6688300
00000	0.00	*DEBUT I MARIE	HAIR STDO	-761020 6653699 H6635555 7692000 NT 6688300 6624202 2 6659398 H9948050 H9948050
د	325	*SELO-SI	KHOLL S THE RENT HEVEL GLLR' SPOONFULL KINGDOM NESS OUTFTH AUTHRZD DI CO DEALERS SEWING CTI	
	332	*MIDDLE	KINGDOM NESS OUTFTH	6686638
1 0	335	*SINGER *SINGER	AUTHRZD DI CO DEALERS SEWING CTI	LR 7613094 5 7613094
5 4		*VIKING *VIKG S *GENERA *ANN AR *ANN AR	SEWING CTI	7613094 7613094
10	331	S*ANN AR	BOR CIV THE	6627282 6629405
0	34	*REAL S	EAFOOD CO	7695960
005221		*GEORGE *INTER-	JOHN CURT VARSITY FLI SOCL ISSU	IS 7616163 LW 6659700
2		*GEORGE *GEORGE *JOURNU *JOURNU *LE MAR	SOCL ISSU	ES 6629130 9964012
4		*MIDWES	I VENIONES	¤6686062 3 9944314 9964012
1 7 4		*SOCIET	Y FOR PSYCI TSON MGT C	4 6629130
07	347	*S F WA *OUALIT *ATHENS	Y BAKERY SHOE REPA	6632361 IR 6639559
0	40.	*HERTZ	REEDS SERV RENT A CAR	6689432 7611176 R 9952181
07 06 06 7 1	410	D*ESTELL 5*8 CHAP *DELOOF	SHOE REFA REEDS SERV RENT A CAR E SCHNEIDEI EKIS RL ES BASSOCIATES DELOOF RL	R 9952181 T 9954400 S 9954400
1		#80NNTE	DELOOF RL' WTY RL EST	TR 9954400 9954400
6		*S F DO *WALTER *DOUG S	MAGID TADTMILLER	9954400 9954400
6 6	42:	5*DETROI	T EDISON CO	0 7618716
666		*DETROI *EDISON *EDISON		T 7618716
6	428		N	P
6	440	JOSEPH	KELLY RVAS	口6639065 1 6688047
1		*RO8ERT *K L HU	DARVAS AS	CS 7618713
5	444	4*WM J J	OHNSON ASS	CT 9950553 9941333 DC 6687416
000	450	*TOTAL D*CHAIR *DANIEL	TYPE&GRAPH RENTALS&SL JILEK INS	С 9946166 ES ¤7612674 7612666 ¤9940024
8		*MAVIS& *PROMOT	MOORE IONAL PERS	д9940024 PC 9940007
8 5	50	*STATE 2*MICHIG	AN GLASS CO	7612666
8085264	510 512	D KAREN 2*LAKYS	FEIN	15681568 6688812
4 6	52	DAVE R	OSENBERG	6688812 4 6657879 HP 6635756

-

Target Street Cross Street \checkmark

Source Bresser's Cross-Index Directory

F WILLIAM ST 1981

			1981	
	3S RESI	OENCE		
W 🧐	ILLIAM	Ε		48104
	101- 600- 8EER OE RONALO KUMAR O MICHAEL JEFF GF THOMAS JOHN SH	599 T 698 T 699 T POT 8000000 AS8EJOY EASTMA EEN8ERG LONDON IELTON	2 \$6 1 \$0 0 15 160 115 160 160 160 160 160	••C 4 ••C 3 ••C 3 ••C 3 ••C 3 ••C 3 ••C 3 ••C 3 ••C 3 ••C 3 ••C 5 ••C 3 ••C 3 ••C 5 ••C 5
222	RO8ERT	PHER WA	TSON8 6 NP OWER3 7 REE 7	595764
308 310	808 RIC K YIH M O OEM HELEN 8	E AS HEISER	-99 116 -99	969552 531437 941362 612586
314	E E PEI SUZANNE TERRI I T ANTON GEORGEI S M CAN	TERSON E RAMLJA TODARO NUCCI	10ADY0 9	529146 558602 592672 550730 945478 553241
31S 318	S L KDO L R WH	8LESSIN	ER -6	
	K A OAU JAMES (CLAIRE *J LEA80 KATHY U	ZIESKE INNES J CARPEI AMOREAU	п9 5 —6 1 19 1 1 1 1 1 1 1 1 1 1 1 1 1 1 1 1 1	952190 624297 952139 633033 952139
323	+J LEAS +J LEAS +UHITE EOWARD TAMAR EROEM HAIR CL M M RAC	J SLSCSE SEWING N H BAKEF (AUFMAN JRAL _INIC UN	RV 60 ACHNS 60 0 60 0 90 NISEX 60 7 60	633033 533604 633033 950756 653818 945250 650395 621097
327	*AHIMSA OAVIO SHERRI MINOY OAN GO RAFI G	HOUSE CODWNES FRANK GOLOBERC TTESMAN URALNIC	NP 16 5 16 5 16 5 16 5 16 6 16	622199 622199 622199 622199 622199 622199 622199
3 32	ANDREW MIKE WI FRANCI		NESS -6 ER =6 [N 6 9	622199 622199 951683

-

<u>Source</u>

Bresser's Cross-Index Directory

S MAIN ST 1981

JIVIAI	101	1901
ANN ARBOR	981-1982	ANN ARBOR BRESSER'S CR
IOL MANN ARBOR BKETRST	48104 9957777	
*ANN ARBDR BKETRST *ANN AR8DR BKETRST	9957833	338*ELKS CLUB ND 325 6621813 *ELKS CLUB ND 325 6639350 341*REAL SEAF000 CD 7695960 343 LED H ANGELOS -7699010
*ANN ARBOR BKETRST *ANN ARBOR BKETRST	9957707	*AVALANCHE COMPDSIT 6623925 *GEDRGE J CURTIS 7616163 JAMES G CURTIS 9 7616170
*AAR BANKETRUST CD *ANN ARBDR BKETRST *ANN ARBOR BKETRST	9957791 9957739 9957730	341 * REAL SEAFOOD CD 7695960 343 LED H ANGELOS 446DRGC JCURTIS 7616163 JAMES CURTIS 7616170 • DESIGN RESOURCES -6620832 * INTER-VARSITY FLLW 6629700 * JOURNAL ACAD LIGRN 6623925 * JOURNAL SCL LISUES 6624314 * MTNSD FUBLSHNG CD 6623925 • DOR NATH ANN INC -7699010
*AAR BANKETRUST CD *ANN ARBDR BKETRST	9957711 9957770 9957750 9957730	*JOURNAL ACAD LIBRN 6623925 *JDURNL SDCL ISSUES 6629130
*ANN ARBOR BKETRST *ANN ARBOR BKETRST	9957750	<pre>#MIDWEST ASSN HSNG 9944314 #MTNSD PUBLSHNG CD 6623925 #DNE NDRTH MAIN INC -7699010</pre>
*ANN ARBOR BKGTRST *ANN ARBOR BKGTRST *ANN ARBOR BNKGTRST	9957784 9957785 9957788	*DNÉ NDRTH MAIN INC -7699010 *MAIN LIBRARY 9942333 *REALM TUTORING SRV 6653579 *REMCON ASSDC5 INC #6686626
#ANN ARBOR BKETRST	9957785 9957788 9957911 9957930	
AANN ARBOR BKETRST	9957745 9955144 6630541	*SDCIETY FDR PSYCH 6629130 347@QUALITY BAKERY 6632361 349@ATHENS SHDE REPAIR 6639559
*WAGAR A GLAS 108*A G EDWARDS&SDNS *MICHAEL GLASS	6630541 6630541 7697500	401*DETRDIT EDISON CO -7618716 *DETRDIT EDISON CO 7695880
111+L W CAMPBELL ATTY *R F CLEVENGER ATTY	7697500 6631001 7697500	*DETRDIT EDISON CD 7695880 *EDISON CD DETROIT 7618716 *EDISON CD DETROIT 7695880
100% GEOWARDS&SDNS *NICHAELGLASS 111% W CAMPBELLATTY *J M FORSYTHEASS *ONEYTHEASSOCS *ONEYTHEASSOCS *AOME CONSTAN NORTG *NAKA HOPPENATTY *NICH SAVINGSLDAN *NELHDA MORRIS ATY *EL VANOENBERG ATY 12*MAYER-SCHAIRER CO	7697500	A02*GRAPPEREEDS SERV 6689432
*HOME CONSTRN MORTG *MARK A HOPPER ATTY	6622511	*HERTZ RENT A CAR 7611176 410*ESTELLE SCHNEIDER 9952181 *SCHNEIDER GEVELDPM 9952169
*MICH SAVINGSELDAN *MELINDA MORRIS ATY	9945900 7697500	<pre>#E SCHNEIDER ASSDCS 9952181 #SCHNEIDER GRDUP 9952169 #SCHNEIDER-PUCCI #9952181</pre>
	6623137	416#RUTH BOLT RLTR 9954400
112*MAYER-SCHAIRER CD 116*BALL OFFC SUPY INC *BALL DFFC SUPY INC 117*DR H W BENNETT	7697500 7697500 6623137 6631161 6637333 6655306 6658110 6634171 ¤6634171	*J CHACDNAS RL EST #9954400 *B CHAPEKIS RL EST #9954400
*DR STEVEN BENNETT 122*GDDDYEARS STDRE	6658110 6634171	
ISSEE BUILDING DRTY	10034171	*S F DOWTY RL EST 9954400
200 + KIDDIE-LAND 201 + FIRST NATIONAL BG	9941111	*J HEEREMA RL EST 9954400 *SALLY KELLEY -9954400
*SEE BUILDING DRTY 204*KRESGE BLDG *SEE BUILDING DRTY		*B A KOEPP RL E5T 9954400 *KATE LEACH 9954400 *WALTER MAGID 9954400
116+8ALL OFFC SUPY INC +8ALL OFFC SUPY INC 11740R H W BENNETT 240R SUPERYS STRETT 1240R SUPERYS STRETT 1240R SUPERYS STRETT 1254NATL BANKETRUST BG *SEE BUILDING DRTY 2004KIDIG-LAND 2014FIRST NATIDNAL BG *SEE BUILDING DRTY 204KRESGE BLIDG *SEE BUILDING DRTY 204AKRESGE BLIDG *SEE BUILDING DRTY 204AKRESGE BLIDG *SEE BUILDING DRTY 204AKRESGE BLIDG *SEE BUILDING DRTY 204AKRESGE BLIDG *SEE BUILDING DRTY 205ALG *SEE BUILDING DRTY *SEE BUI	7690800 7693175	
*FAMILY THERAPY ASN *MI CITIZENS LDBBY	#6635955 6636824 7690800	*MARY MARTDNE 9954400 *CAREY DNEILL RS ES 19954400 *FITZ DNEILL RL EST 19954400 *A DAYNE RL EST 19954400
RAYMOND L SHELIDE (*STUDID 222 ELIZABETH A WAITES7	6629028	*A PAYNE RL EST 9954400 *CARDL PEET RLTR 9954400 *HILDE PETERS RLEST 9954400 *D STADTMILLER 09954400
	6620306	*D STADTMILLER #9954400 *C T WAGNER RLTR 9954400
*D FLETCHER PHOTOGR	6633109 -9957233 ¤9957233	423 428 434 NP 436 DAVID NOEL 440 A A DARVAS -6688047
210 JAMES H HAZLETT #WILLDUGHBY-WANTY	P7615415	*ROBERT DARVSCASSCS 7618713 *DESIGN CONCPT ASSD 9941333 *S P JANICK ARCHT 9941333 444*APPLIEO ENVMTL RSH 9944506
207 NP 208%SCHLANDERERSSONS 209%A ARBR PLANDEDRGSNS 40 FLANDEDRGSNS 40 FLETCHER PHILGAPH 210 JAMES H HAZLETT *VILDUGHBY-WANTY 211%NN ARBDR CLTHG 213%FIRST DDWN APRTG 471787 DDWN APRTG 471777 DDWN APRTG 4717777 DDWN APRTG 47177777777777777777777777777777777777	6625187 6657698	440 A A DARVAS *RGBERT DARVSEASSCS -6060044 *DESIGN CONCPT ASSD 9941333 *S P JANICK ARCHT 9941333 444*APPLIED ENVNTL RSH 9944506 *PRDHDTNL PERSPCTVE 9940007 *DTAL TYPEGGRAPHC 9946166
*FIRST ODWN APRIG	¤6653888 6653888 9948400	*TDTAL TYPE&GRAPHC 9946166 450*CRESCENT IMPDRTS -6653492
STIMSECHRISTINES	9948400 6636228	*1DIAL TIFECRAFIC 9406109 *KETNER AM RL ESTAT #6634994 *KETNER AM RL ESTAT #6687994 502#MICHIGAN GLASS CO 6630703 512 JOHN CRDWLEY 0999440600 RDBERT MONTRI 999440600
215*A CRAWFORD STUDIO *EDWARDS JEWELERS *BARSKYEAS5DCS INC *8ARSKYEMDRRIS AGCY	7690005 6653787 ¤9960001	RDBERT MONTRY 19944060 *YANKEE TRDR ANTOS 6625588
SCOMMUNITEC INC.	¤9960001	521*IDEAL AUTD 80Y SHP 663S756 524*A&L FLEET 5UPPLY 6654411
MIDWEST PBLC INT SH B MDRRISECO 217*MAST SHOE STORES	19962696 19962696 19969292	
218+DEEDDOS DEPT STORE	6626326 ¤6653641	560 L LITZER #6655142
219*AFTER WDROS 220*ACD TAE KWDN OD #THE ACADEMY *PDLLACK DESIGN ASC *STUDIO I DANCE	¤6653641 ¤9962808 ¤9940333 9940333	GREG MEENAN #6655142 563*JAPANESE AUTO PROF 9964606
*THE ACADEMY *PDLLACK DESIGN ASC	9940333 6639522 9951747	600*WDLVERINE LIQUDR 6688505 606*IV0RY PHOTO 6688413
T A THEOFIL 6	9940333 6639522 9951747 9951747 ¤6636273 6632144 7695110	*ANN ARBOR TIRE CD 6653788
2214HAIR N CD 2234KAY-JAY SHDP CLTHG 2244GRAPHIC ART WHLSLR 2264GYROS RESTAURANT 4G PARTHENDN RESTRT	6632144 7695110 ¤9941012	624 #ALDER FLECTRNC CAL 66324401
*G PARTHENDN RESTRI 300*DDM BAKERIES	9941012	*ARBDR ADLER CARPTS 6632440 *ARBDR ADLER INTERS 6632440
*G PARTHENDN RESTRT 300*DDM BAKERIES 301*HUTZEL SHOPS 303*LUCKY COSTUMES *LUCKY DRUGS INC *	6623147	627 NP 629*D&E COLLISION 6655841
LUCKY DRUGS INC	6658693 6686474	631 NP 633*THE MAIN AUTD WASH 6626999 634 NP
*SEYFRIED JEWELERS 306*KLINES DEPT STORE	6687311 9944545	637*RAUPP CAMPFITTERS 7695574 VEDARDSCBILLIARDS 6637505
307*MANIKA5 SIRLDIN 309*DIETZEL5 SHDES	6637449 6620234 6624240	701 RDBERT SUTTON #7691833 703*APRILL AGENCY INC 6624507
315*5TEINEGOETZ SPT GO 317*AL NALLI MUSIC	6625001 6632866 6632866	*R C JDHNSTDN INS 6624507 *PUGSLEY-BUTLER INS 6634632
<pre>* DCAT Droos INAP * SEVFRIED JewELERS 306*KLINES DEPT STORE 306*KLINES DEPT STORE 307*NANIKAS SIRLDIN 309*01ETZELS SHOETS 311*9*ELNCIT MUSIC 318*FIEGELS #KNSK8075 318*FIEGELS MENSK8075 319*SHAKER SHOP 320*R A COOCH CO APRSR *R06ET A COOCH *R A COOCH CO APRSR *R06ET A COOCH CO APRSR *R06ET A COOCH APPSR *R06ET APPSR *R06ET A COOCH APPSR *R06ET APPSR *R06ET A COOCH APPSR *R06ET A COOCH APPSR *R06ET APPSR *R06ET APPSR *R06ET APPSR *R06ET APPSR *R06ET APPSR *R06ET APPSR *R06ET APPSR *R06ET APPSR *R06ET APPSR *R06E</pre>	6632866 7615240 -9949015	703*APRILL AGENCY INC 6624507 *R C JOHNSTON INS 662507 *R C JOHNSTON INS 662507 704*USEY-BUTLER INC 7612488 705 FEDDEL K SINCLAIR 6686473 710 SCHT FOSTER NDW CLNG 6686473 712 JACOB R RICHTER 6632994 717 SCOTT FOSTER B622748 PAULINE MITCHELL 6655046
319*SHAKER 5HDP 320*R A COOCH CD	-9949015 6626577 6627832	710 WENDELL & SINCLAIR GOODATS *SINCLAIR WNDW CLNG 6686473 712 JACDB R RICHTER 6632994 717 SCOTT FOSTER 6622748
*ROBERT & CODCH *R P GRIFFIN INVSTM	6626577	717 SCOTT FOSTER P6622748 PAULINE MITCHELL 6655046
*R P GRIFFIN INV51M *E V DLENCKI ARCHT *TALBDT STUDIDS *OSCAR VINCENZ TLR 321*ANN ARBOR ACTUARIE *B H BENZ ATTY *B H DENZ ATTY	6653881 6687701	717 SCOTT FOSTER 106227-00 PAULINE MITCHELL 6655046 720 R CALL -6635443 723 SUREYYA M CILIV 06624849 MARK CLEMENT 17693101 KEYIN KLIMEK 16655362
321*ANN ARBOR ACTUARIE	6639280 6622373 6621293 6687422	KEVIN KLIMEK =6655362 EDWARD LEDN =6655362
*BY OWNER SERVICES	6627547	723 SUBRE CLEMENT I π7693101 KEVIN KLIMEK π6655362 EOWARO LEON π6655362 ROBERT LINDSTROM π7693101 JAMES MATTIMORE -9955165 SEIGHA DVIRU -6037020 BRIANO MENDEL 0965931 FRIANO MENDEL 0965931
*CONTEMPORRY GRAPHC *CREATIVE MTR SPRT5 *KIRKPATRICK INS	¤6659868 6626125 7693300	SEIGHA DVURU -6637028 BRIAN D RENAUD 0 9962304 GREGORY WENDEL 0 9965991
*CONIEMPORTS GRAFTS *KIRKPATRICK INS *AOELE P LAPORTE V CARL SHANER O *J D WESTERMAN	6621293 6621293	EOWARD W WILSON 09940594 MICHAEL WIXDM 09965991
	6627547 6621293	GREGORY WENDEL 0 9965931 EOWARD W WILSDN 19940559 MICHAEL WIXDM 0 9965931 726 WENDY SCHEVERS 16634232 728 DIANE ANDERSON -6656384 HEREI AWWAD 16651331
**************************************	7693300 6621293 6621293 6627547 6621293 6622046 -6653699 6621606 6621696 86688815	R E BLOOMFIELD #6623941
326 IANS PATISSERIE IANS PATISSERIE BK	6621606 6621696	MDHAMEO DAGHEL 0 6638630
327 WILKINSON LUGGAGE	7692000	ALI GARGOUM 16625755 CARDL GUTKNECHT 8 6630923 CHARLES T LAWRENCE 17694A39 R E LEFLER 16624398
+OR MARILYN KOLTON +DASIS CORP	¤7690335 7690335	R E LEFLER 16624398 JDHN G MILLER 16630579 JDHN G MITCHELL 9 6624032
*M SIEGEL CNSLNT *STRUCTURED SOFTWRE	-6634861 6657377	JDHN G MITCHELL 9 6624032 HOSSEIN MODARRES 0 6623005 P E DCONNOR B 6631622
*THE WAREHOUSE *WICKER WAGON	000000000000000000000000000000000	NDNYE UME 19969143
 MOASIS CORP M SIEGEL CNSLNT STRUCTURED SOFTWRE 329 WTHE WARE HOUSE WICKER WAGON 3300 WTHE PLUMED SERPENT 3324 CENTRAL CAFE 3334 WILDERNESS OUTFTRS 3354 VILNG SEVING CTR 3376 VIENG STROK CTR 3384 NA MRBDR CLV THR 		
1 1 1 WILL DEPNESS OUTETRS	-7618515 7613094	TISTINIERNE MEDICH ONP ASTIOSIE
3354VIKING SEWING CTR 337*GENERATIONS 338*ANN ARBDR CIV THR *ANN ARBDR CIV THR	-6626615 ¤6627282	B00 M PETERSEN 0 6624263 HENRY WEIR 6634009 B01 C M CDLLINS 0 6653101 KEN GEDRGE 0 9946476

6744442.14 Page: A52

-

<u>Cross Street</u> ✓ Source Bresser's Cross-Index Directory

	E WILLIAM ST 1976			
3	36 RESIDENCE			
r	WILLIAM E	4	810	4
3	•E• 100- 598 T 5 •O• 101- 599 T 1		• C •	
5	•E• 600- 698 T 2 •D• 601- 699 T 1	\$E.		3
- -	114*BEER DEPOT 212 WILLARD DAVIS		719	1
57	CARY HARRELL	¤995 ¤662	360	4
5	LOUIS S MOORE	1994 1995	660	5
ŀ		¤995	363	3
5)	MICHAEL P WRIGHT	1994	928	7
33	220 ROBERT N HIGHTOWER3 222*NEEDLEPNT TREE			
3		-662		Sec. 13
	MAY NOT BE KEY PUNCHED, ENTERED INTO	A COMI	PUTER	I, OF

	Target Stre	<u>et</u>	Cross Stre	<u>eet</u>		<u>Sou</u> Bresse		Cross-I	ndex [Direc	ctory	
			LIAM S	БТ		976						
KO2211ND	EA DIRE		•		1 7	10	-	<u> </u>	•	-		
310	KATHL	EEN	80	TL	ER			¤ 9	94	0	93	39
	CLAIR			100 C	_		_	1 9				200 M 200
	HELEN				R		7	7				
			IEL RSOI					П9 N	02			
	BIENV				NZ		2	7				
	N SWE			-	-			¤6				
314	KAREN							9				
	CSR						5	6 19				
315	MARY	WAL	ENG	A		NP		ЦА	94	U	U d	50
	ROB B	EAR	MAN			1.4.1		п9	94	0	65	52
	PAULA							п9				
			LIF		_			7			1200	
	OAV IO			AK	OW	SKY						
	РКВ ЈLEA	ENN	Really the collinear	שכ	т		D	9 N	90			
*				in Starts	. The constant				03			
	JLEA		SLS						03		-	
	WHITE				MC	HNS			03		6.000	
-	BUO E							-7	- 10 Tol 17 St.			
	JOHN AMER			2263		ECT		-9	828 828	0.775		
	SAMIL											
12	0/11/10					NP		, i				
327						NP						
	ARTHU			~					02			
1	RGB								65			
1	G A J SUN L								65 65			
	R PER							0.00	02		12 30	
	THAYE								ō2			54. Alban - B
1	THAYE		S. S.	22.0		1000			02			
332	FRANC	IS	X AI	- 8	IN			19	95	1	68	331

<u>Farget Street</u> ✓

-

Source Bresser's Cross-Index Directory

	S WAIN SI	1970	
MA I N	S		48104
••• 40 ••• 55	ARBOR TRUS	1 5 6 14 1301 5T BG DRTY	\$0C 3 \$EC 4 \$EC 4 \$AB 4 \$BC 5
101*ANN *ANN *ANN *ANN *ANN *ANN *ANN *ANN	ARBOR BKE ARBOR BKE	IRUST IRUST IRUST IRUST IRUST IRUST IRUST IRUST IRUST IRUST	9957900 9957777 9957711 9957739 9957739 9957730 9957730 9957700 9957800 9957788 9957911 9957900 9957745
* ANN 111*0AV *L R *L W *CEN *R F *FOR *F C *MIC *MEL *0 E	ID T BELL A AY BISHOP A CAMPBELL A TRAL TITLE CLEVENGER SYTHE&ASSC FORSYTHE A H SAVINGS&L INDA MORRIS SHELTON A	TTY TTY SERV ATTY ATTY ATTY ATTY OAN 5 ATY TY	9957700 9957800 7697500 7697500 7697500 7697500 7697500 7697500 9945900 7697500 7697500
MAR 112*MAY 114*SIN 116*BAL *BAL 117*DR *DR *VIS	VANDENBERG VIN B ZEEB ER-SCHAIREF GER COMPANY L OFFC SUPY H W BENNET H W BENNET TA OPTICAL	TINC INC LABS	7697500 9943957 N023137 N025569 6631161 6637333 N055306 N058110 6632743
125*NAT *5EE 126*8 E 200*K ID 201*F IR *SEE 204*KRE	OYEARS STOP L BANK& TRUS BUILDING (MUEHLIG IN OIE LAND ST NATIONAL BUILOING (SGE BLOG BUILOING (BG DRTY BG DRTY	6634171 6653641 9941111
206*0R *8EH *0AT *C E	R L BARCLAY AVIORAL SER A-SERV SECH ASSOC LINDA B SHE	VS =	9949175 19955150 7692518 7615330 19949175

Target Street Cross Street ✓

Source Bresser's Cross-Index Directory

S MAIN ST 1976

-

	S MAIN ST	1976	
	RTIS REST		N023767
	T N MELLO Hlanderer		7 6623827 NO20306
	ARBR PIAN		
	LOUGHBY		N025102
	N ARBOR C		6625187
	CKY ORUGS		6658693
2AR	T WORLOS	INST	9948400
	INFLINT5		9946226
1 A second se	M5&CHRIST		6636228
	AWFORD ST		7690005
	WARDS JEW		6653787
	TOLOGICAL R WALLAC		6621408 N026861
	ST SHOE 5		6626326
219*AM	ER HANDIC	RETS CO	7612566
	E ACADEMY		¤9940333
*E8	5 TAE KWA	N 00	¤9940333
*KOF	REAN KARA	TE	¤9940333
	E KWAN DO		¤9940333
		NCE	п9951747
	A THEOFIL		¤9951747
	STA-PRNT Y-JAY 5HO		7696636 6632144
	SS HOME F		9941254
	PARTHENON		9941012
	NKIN DONU		7617532
	TZEL SHOP		N023147
	ADELESONS		NO21811
3032		NP	
	YFRIED JE		N086474
	YFRIED JE		
1 100 100 100 100 100 100 100 100 100 1	RCHASE CA INES DEPT	MERA SH	7618596
	NIKAS SIR		6637449
	ETZELS SH		N020234
	GODA CHNS		6624240
	EINEGOETZ	SPT GO	6625001
		510	¤6632B66
	NALLI PR		¤7695454
	NALLI MU		6632866
	NALLI MU Novations		6634757
_	LI AL MU		7699180
	EGELS MEN		7615240
	A COOCH C		6626577
*R /		O APRSR	6627832
	ARLES J L		9952424
	V OLENCKI		6653881
	BOT STUD		N087701
	VINCENZ T		6639280
SZIAACA	A PRODUCT	LON2	7690800

-

Bresser's Cross-Index Directory

E WILLIAM ST	1971
--------------	------

			971
	IAM E	E	
	LIAM E		48108
114* 212 308 310 314	BEER DEPOT MARIE E BE JUAN A NAV KATHRYN HO EUNKYUNG P A K LARSEN JADELEA CH HELEN E HE A R PETERS GLENN RUIH OMER BENLI RUHL CINAR	ISER 7 ON N LEY -7	087191 021742 612805 655167 611414 632045 697818 612586 029146 615355 628531
	OAVID A LI	TTLE ¤7	628S31 694734
319*	BEVELYN EX JAMES ESKR ANN MUSSEL RICHARD H J LEABU SL J LEABU SL	A 17 MAN 17 COLLINS 16 S&SERV N S&SERV N	033033
1 1 1 1 1	WHITE SEWI J LEABU SA JOHN R CAU NICK E GRE CYNTHIA EV RICHARO H	NG MCHNS N LES&SVCEIIN SLANO II7 EN II6 ANS II6	033033 033033 691335 650820 653265
	SARBARA TH		622278
327 328 329 331 332 332 332	ARTHUR YOS BRADLEY UN SUN LIFE A THAYER INS W DERRENBE VIVIAN M O M L SNELL ALFONSA TH CYRUS J WE HELEN L CA JOHN E CHA IRENE M LA LDUISE BUC MURIEL 8US STELLA M C D E THOMAS MRS H L KI MARTHA M M A C MOTT ELEANDT BL KIUMAR BERNARD H SHIRLEY SM MRS SAM SC A L GDULET EONA N MDR W L REGANA WILLIAM E LILLIE GIL	WALLIS 0 IRTLE 0 NP NP NP NP DRWRITER 6 SSURCO 6 SSURCO 6 AGCY NA AY -7 OMPSON 0 BBERY 16 NOLER 17 HANAN 6 CDK 8 CDK 8 NOLER 17 HANAN 6 CDK 8 NOLER 7 HANAN 6 CDK 8 NARSH 6 SPLATT -7 SIEMDNSO 7 TITH 8 GAN 9 GL 5 BERRLE 6 OR N NCH 8 ON 6 SE N NCH 8 OR 8 OR 8 OR 8	622278 622278 628410 657287 657287 024567 024567 626942 617545 652136 658780 633957 616911 625883 629110 625883 620110 625883 625397 631367 631367 632397 631734 652309 633389 633389 619469 695956
508* S10	CDLLEEN DE CDLLEEN MC OALE J HEL 8EATRICE B MARTIN WD8 BIFF5 GRIL U DF MICH RICHARD AY RDGER MANE CDTTAGE IN	GEE 17 LANO 7 ALHDFF 9 6 ST 7 L 16 EMPLYEES 7 ERS 8 7 LA 8 7	696555 696555 623743 612441 634183 610500 613749 613749

-

Bresser's Cross-Index Directory

MAIN		197
111*PAUL L *R F CL *ASSOCI *FORSY1 *F C FC *J M FC *P W FC	ANN AKB IEBERMAN AT IEBERMAN AT IEVENGER ATY REVENCER ATY REVENCE ATTY REVTHE	JK -7697500 7697599 7697500 7697500 7697500 7697500 7697500
*HOUSE *C M S *SUREN 112*MAYER- 114*SINGEF 116*8414	SUREN INC TAOLER ATTY HOUSE -SCHAIRER CO R COMPANY DEEC SUPY IN	7691320 -7692961 #7691320 NO23137 NO25569
*BALL (117*OR H) *OR H) 122*GOOOYE 125*NATL E *SEE BI	DEFC SUPY IN BENNETT BENNETT EARS STORE BANKETRST 80 ULLOING ORTY	IC 6637333 NDSS300 NDS8110 6634171
126*8 E MU 200*HFC LU *HOUSEF 201*FIRST *5EE BU 204*KRESGE	JEHLIG INC DAN HOLD FIN COF NATL BLOG JILOING ORTY E BLOG	6653641 NO39344 P NO39344
*5EE BU 206*AUOID *E EDW *INVES *A W LU *0 L MU	JILDING DRTY ELCTRNCS LA ARO HODO ATT IR OVRSFD SE DYO INVSTMT DRAN INVSTMN	B¤7694284 Y 6656149 R 6657850 6657850 IT 662480
*CONSOL *R E 00 *INVES 207*CURTIS ART N 208*5CHLAN	LDTD CDLLCTR CONNOR ATTY IR DVRSFD SE 5 BEEF BUFFE MELLDS NDERER JWLRS	S ND26S63 6656314 R 662480 T ND2376 662382 ND20300
209*ANN AF 210*WANTY 211*ANN AF 212*NEUMOU 213*LUCKY \$TIMECH	REPIANDEDRG SHDES Redr Clthg De Hosry Shc Orugs Ins Hristines Tl	ND2S102 662S187 6633837 6658697 R 6636228
214*F W WU 215*EOWARU ADR R W 217*MA5T S 219*KESSEL 220*FLDREM	OOLWDRTH&CO DS JEWELERS WALLACE TEEG 5HDE STORES LS FASHN SHO NCE BRDL SHO	ND20938 6653787 ND26861 6626326 P 6621308
221*INSTA- 223*KAY-J/ 224*FACTS8 226*CUNNIN 300*DUNKIN 301*HUTZEL	-PRNT ANN AF AY SHOP CLTH Sfun Ngham Drug S N Donuts L Shdps Aprl	B 7696630 G 6632144 6630310 T 6625984 7617532 ND23147
302*5TADEL 303*BRASCH %CAL 56 %BYCDR %URBAN 303%ARTH (LESONS CLTHO H IMPORTS IN EYFRIEO INC CD C ELLIDTT CD	ND2181 IC#6634158 #6635709 6659391 7611613 665007
304*SEYFR1 305*PURCH 306*KLINE 307*MANIK 309*DIE TZE	LED JEWELERS ASE CAMERA S S DEPT STORE S SIRLOIN LS SHOE STR A CHNS RSTRN ATE INS CCC DNNDLLY INS LI MUSIC GOETZ SPT G LI MUSIC	ND86474 H 7618596 6625573 6637449 E ND20234
311*PAGUD 312*ALLST/ *5EARS *G A CC 313*AL NAL 315*5TEINS	A CHNS RSTRN ATE INS CD RDEBUCK&CO DNNDLLY INS LI MUSIC GDETZ SPT G	H N08647 H 7618590 6627449 E N020233 E N020233 G622424 N033392 662500 N033392 662500 G62500 G622866 H6634753 -7690800
*AL NAL *AL NAL *AL A PF *KASAB/ 318*FIEGEL 320*DSCAR	LI MUSIC RODUCTIONS A RECDRDS S MENSEBOYS VINCENZ	¤663475 -7690800 ¤7690800 6639280 6639280
*J A R/ *ALBAN *ANN AF *TALBO 321*R VAUC	SMUSSEN APR DEOLENCKI RBOR JAYCEES STUDIOS GHAN CONSLR	R NO2783 665388 6687428 NO87703 #7614054
*C W C/ *ENVRMI *ANN AF JAMES *WM K 1	LI MUSIC EDETZ SPT C LLI MUSIC RODUCTIONS A RECORDS S MENSBOUS S MENSBOUS S MENSBOUS S MENSBOUS S MENSBOUS S MINICEL S MUSIC S MAN CONSLR S TUDIOS MAN CONSLR S TUDIOS MAN CONSLR S TUDIOS MAN CONSLR S TUDIOS MAN CONSLR S MAN CONSLR S TO S TO S TO MUSIC CONSLR S MAN S JONE S TABLES MAN S JONE S TABLES MAN S MUSIC S TABLES MAN S MUSIC S TABLES MUSIC S TABLES MUSIC S TABLES MUSIC S TABLES MUSIC S TABLES MUSIC S TABLES MUSIC S MUSIC S MUSI	E 6633064 F 6620833 ID 6657903 8 6657903 6633064
*J C S(*L PET *JAMES *ST DRM- *CAMED 322*APOLL	CHINDLER IV TYS ASSDC AR R BEEK ATTY -ZIGA BLORS BEAUTY SHOP MUSIC CENT	NO36315 C 6620930 NOS7281 66S0468 6687018
*APOLLO 323*GRINNE 326*FA8ER 327*WILKIN 328*RENTAL *R E GU	D MUSIC CENT ELL BRD5 PNC 5 FABRICS NSDN LUGGAGE 0 OIRECTORY DLL INS	R 7619430 ND2S667 NDS8677 7692000 ¤7611521 7697133
*LIN N *CHEZ (*R J C/ 329*MARSH 330 JOHN 1 GEORGE	IL LF INS CO CREPE RESTRN AMELET TLR OFFICE SUPP I KAIN E B WILLIAMS	RH7691400 R7691400 N028667 N028667 N028667 R7692100 R7692100 R7692100 R769210 R76920 R769200 R769200 R769200 R769200 R668208 R16682
NORMAN *ANN AF JULIAN 333*KIOOIE *SHIPM 334*GDBELS	MELET TLR DFFICE SUPP T KAINL IAMS N SILVER NB HRG AD CT NNE MALCA =-LAND S SNAPPY SER JM OPTICIANS KEYBOARO HS A MSC SCHL LUB ND 325 LUB ND 325	¤6686283 R¤6628130 ¤7699588 6639363 D 6639363 V NO89545
335*STADIU 337*KINGS *YAMAH/ 338*ELK5 (*ELK5 (JM OPTICIANS KEYBOARO HS A MSC SCHL LUB ND 325 LUB ND 325	7615242 E 6632741 6632741 NO21813 6639350
343*PERMAN *TEMP \$GRET E *JOHN V *C E SE 347*QUALI1 349*ATHENS	NENT STAFF STAFF CO BK WSTRN WRL M MCCREA CPA ECH ASSOC IN TY BAKERY S SHOE REPAI	ш7697810 0¤6650664 ш7690890 С-7615330 N032361
401 *0E TR01 *0E TR01 402 * GRAPPE	IT EDISON CO IT EDISON CO REEOS SERV	48104 μ7695880 μ7618716 6689432 -7611176
410 ELSA L 416 MRS LE 423 MARTY *AOVANC *ROLLAN MICHAE	IT EDISON CO REEDISON CO REEDISON CO REEDISON CO REENT A CAR MIS NIXON HALLER WIS NIXON L ATWELL L O MCGUIRE TEIN NP	NU86224 9 6686914 6653606 6653606 6653606 0 7613341
S O S1 428 431*BILLS	SINCLAIR SE	8 6658051 R N089226

-

Source Bresser's Cross-Index Directory

E WILLIAM ST 1967

WILLIAM E	48108
114*BEER DEPOT	N087191
212 MARIE E BENZIN	N021742
310 HELEN E HEISER	7612586
ANN OLIVER	7616192
A R PETERSON	N029146
TOBIAS PETERSON	N029146
LOURDES CRUZ	6622245
SARA SMITH	6624265
314 W L WILLIAMS	6655698
SUZANNE HARRIS	7617856
JANET K BOLES	7617856
315 JOHN HERKHOF 318 DAVID ZAUEL JOHN HANSELMAN	7615312 6633713 6654968 7613885
WILLIAM H BUELL	6658117
319*J LEABU SLS&SERV	N033604
DOUGLAS ROSS	6657836
DAVID ZIMMERMAN	6657836
*J LEABU SLS&SERV	N033033
*WHITE SEWING MCHNS '2CHARLES E SCHEID '2ROBERT S MULLALY 323 NELLIE LOY 327 HILDA M HEUSEL N E KIENLEN ELIZABETH SUMNER LYLE THAYER LEWIS HARRINGTON	N033033 7618296 6628554 6652671 N035869 6634569 7616231 N088074 N088074 N031387
MARTHA M MARSH	N032065
328*YOST LEAGUE HOUSE	7610759
ARTHUR YOST	N028410
329*BRADLEY UNDRWRITER	6657287
*SUN LIFE ASSUR CO	6657287
*FANSTEEL METALRGCL	N026255
331*THAYER INS AGCY	N024567
LYLE THAYER STUART THAYER	N024567 N024567 6650189 6650768
MRS SAM SCHULTZ A C MOTT ELEANOR BARNETT HAZEL M RICH MARY ROLLMAN E L WINTERHOLTER EUGENIA SCHMITZ Z C POIRIER JAMES B STOKOE V C CARNES JOHN C LARSEN KARL R FRANKENA MARJORY H DRAKE RUTH G SCHNIËRLE DR E E WHALE VIRGINA VONSCHON JOEL B THOMAS LOUISE BUCHANAN ELVA J SPARLING JOSEPHINE B DAVIS JAMES T LAWLISS MRS H L KINYÔN MONA EAST BETTY BALSINGER STELLA M COOK RUTH A GRAY B MARGARET JOHNSON ELSIE PARADISE K I MILLER MARGARET PARMELEE WILLIAM E HINES MYRA O WALLACE 333 ALI KIUMARSI EMMA HERTER 337 GAYLORD BEBOUT JR 340 KEITH W JEWELL HARVEY L HERRST 4 &*R E DAILEY CO 410 E G WILLEMIN 411 AVERY FITCHETT JOSEPH MORRIS MARJORY L GREEN 412 MARTIN WOBST DIETER ROTH 414*GORDONS TEXACO 508*CRDT UNION EMPLOYES *HOLLIS W PETER *FOUNDATION RES BEH	6631367 6629110 N029511 N030282 N031108 6625397 N025453 6625814 N026432 N0264778 6620880 N021015 N021567 6622069 N024695 N087973 N035671 N027971 66321528 6635137 7610201 6632653 7610201 6632653 7610201 6632653 7610201 6632653 7610201 6632653 7610201 6632653 7610201 6632653 7610201 6632653 7610201 6632653 7610201 7610500 7610500 7610790

Target Street Cross Street ✓

S MAIN ST

-

Source

1967

Bresser's Cross-Index Directory

	01	1907
212*NEUMOCI 2132TIMaCCY 2132TIMaCCY 2132TIMaCCY 2132TIMaCCY 2132*TIMACY 213*EDWARL 213*KESSEL 217*KESSEL 219*BRAKLA 219*BRAKLA 219*BRAKLA 221*KASY-JU 220*FACTSS 220*ACTSS 220*ACTSS 220*ACTSS 200*AMANIKA 221*KASY-JU 200*ACTSS 200*ACTS	RISINES THE DRUGS INS DRUGS INS DRUGS INS DRUGS INS DRUGS INS DRUGS INS DRUGS INS DRUGS INS DRUGS INS CALLERS INTERPO SERVICE SFANN SHOP IS CLARK FUR CLARK FUR CLARK FUR SIDE SFAND RUGS I SFAND RUGS I FUN FUN SIDES SFAND RUGS INS CLARK FUR SHOP IS SHOP SHOP SHOP SHOP SHOP SHOP STORE SIDE SIDE SIDE SIDE SIDE SIDE SIDE SID	6633109 6633633 66566228 6653787 N026102 663328 6656228 6652787 N026861 N030215 N030215 N0321308 6622197 7614240 N0321444 66225984 N0321444 6625984 7612440 N032141 6625984 7612440 6625984 70023147 N023147 N023147 N023147 N023147 N023147 N023147 N023147 N023147 N023244 6650077 N086474 6625501 6637449 N02228 6637449 N02228 6637449 N0282281 663281 663281 663281 6632880 N036315 663281 6632881 6633861 6632881 N0877832 6657428 6657428 663281 N0877832 6637449 N0288673 86637489 N028281 663281 663281 N0877832 6637489 N028281 663281 663281 N0877832 6637489 N028281 663281 N0877832 6637489 N028673 N027832 6657802 6657802 6657802 6657802 6657802 6657830 6657902 6658823 N056100 N05620356 C633064
401*0ETR0 402*64RAP *REEDS 410 ELSA 416 MRS L 423 ROBT 428 NTZ0 HARK ANGEL 434 JOHN LELAN MICHA 436 C A V 440*SHARP MARGA 444*HURON *JABBO (DETT	IT EDISON CO PAREEDS SERV &GRAPP SERV HALLER HALLER WIS NIXON M HIRSCHFELD CE INTERIORS M WALLMAN M WALLMAN TZINIS STORE O TZORTZINIS S PRIVETTE S TNCLATE SED	6639559 48104 N024451 6689432 6689432 6689432 6689432 6635319 7617912 7612692 7612692 761625 6656965 7618039 7618039 7618039 7618039 7618039 7618039 7618039 7618039 7618039 7618039 7618039 7618039 76288581 6639373 6639373 6639373 6639373 6639373 6639373 6639373 6639373 6639373 6639375 N031417 6654455

Cross Street

Source Polk's City Directory

E WILLIAM ST 1964

8 WILLIAM E-From 400 S Main east 114 Beer Depot The NO8-7191 S 4th intersects 212 Benzin Marie E @ NO2-1742 214 Cibulka Karel J 662-8741 S 5th av intersects 308 Smith Wm D @ NO2-6664 310 Peterson Arno R

NO2-9146 Finwick Carol S NO5-1508 315 Herkhoff Johann watch repr NO3-3713 318 Pavlov Amalia K Hamilton pl begins 319 Leabu J Sls & Serv sewing machs 663-3033 319¹/₂ Moler Wm 323 Klaphaak & Son uphol NO8-7897 Stokes Wm H NO2-1986 327 Apartments 1 Thayer Lyle
NO8-8074 2 Kienlen Nicholas E NO3-4569 3 Encino Albert R 662-2123 4 Marsh Martha M NO3-2065 5 Heusel Hildegarde NO3-5869 6 Harrington Lewis L Street continued 328 Yost Arth E @ NO2-8410 331 Thayer Agcy Inc ins NO2-4567 332 Washtenaw Apartments



Source Polk's City Directory

S MAIN ST 1964

1102-1119 217 Kessel's Fashion Shop clo NO2-1308 219 Schiller's Millinery NO2-3562 220 Arnold & Co jwlrs 665-3731 221-23 Kay-Kay Shop clo NO3-2144 224 Vanity Fair Shops clo 668-9687 226 Cunningham Drug Stores Inc NO2-5984 271 Gillespie Kevin O restr 668-6742 Liberty intersects 300 Behnke Furn Co NO8-6513 301 Hutzel's Inc clo NO2-3147 302 Stadel & Sons clo NO2-1811 303 Florence Bridal Shop NO2-5878 303¹/₂ Vacant 304 Seyfried Jewelers NO8-6478 305 Card & Camera Shop 662-6650 305¹/₂ Crawford Wilt Studio NO5-7381 306-10 Kline's Dept Store NO2-5573 307 Manikas Sir'Loin Hse restr NO3-7449 309 Dietzel's Shoe Store NO2-0234

Cross Street

<u>Source</u>

1964

Polk's City Directory

S MAIN ST

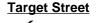
MAIN S-Contd 311 Western Auto Assoc Store hdw NO3-6994 312 Sears Roebuck And Co dept store NO2-5501 313 Wurlitzer Co 663-2866-633-4757 315 Stein & Goetz Sporting Gds 662-5001 317 Glidden Co paint 663-2281 318 Nagler's Fur Shop NO2-2619 320 Wuerth Building Talbot Studios photog NO8-7701 O'Neal Constn NO5-8307 Nu Way Barber Shop Vincenz Oscar Tailor Edward's Discount Jewelers Inc 665-0264 Rentschler Edwin D photog NO3-5541 Cooch R A Co Realtors NO2-7832 Walters Howard Realtor 665-4494 321 Whitaker Building hemt Vacant Rooms: 201-02 Coolman Parking Co parking lot mtce serv 665-6100 Coolman Industries Auto Parking 665-6100 203-05 Crowley Studio photogs NO2-2220 206-08 Schindler John C bkpg serv NO3-6315 210-11 Beek Jas R lwyr NO5-7281 212 Cares Chas W landscape archt NO3-3064 213 Vacant 214 Storm Ziga Bldrs Inc 665-0468 216 Vacant 217 Kulpinski John & Assocs ins 663-2344 218 Baumgardner Henry C Agcy real estate NO8-8056 219 Coolman Industries (addn space) Street continued 322-24 Fiegel's Men's & Boys Wear NO2-0228 323-25 Grinnell Bros mus instruments NO2-5667 326 Faber's Fabrics dry goods 665-8673 327 Wilkinson Luggage Shop NO3-4013 328 White Spot restr NO8-9439 329-31 Vacant 330 Security Mut Life Ins Co of N Y NÕ5-8838 Menefee Chas lwyr Duncanson Dan real estate 663-5546 Moilanen Robt 663-5381 Marchese Anthony G 332-34 Loy's Snappy Serv restr NO8-9545 333 Shipman's Kiddieland Inc toys NO3-9363 335 City Barber Shop 662-1785 337 Discount Records Inc 665-4469 338 Elks Temple NO3-0220 Elks Club NO2-1813 Ann Arbor Lodge No 325 (BPOE) NO2-1813 Williams intersects 341 Rubaiyat Continental Dining restr ŇO3-2401 343 Conductron Corp research 665-9741 347 Quality Bakery NO3-2361 349 Quality Shoe Repair

353 Municipal Parking Lot (side ent) 401-13 Detroit Edison Co (br) NO2-4451 402 Grapp & Reed's Serv Sta NO8-9432 410 Haller Elsa L @ NO8-6224 416 Nixon Myrtie L Mrs @ 668-6914 423 Advance Interiors NO8-7963 Lorenc Vlasta NO3-5319 424 Mich European Car Corp autos NO3-4213 428 Apartments 1 Stone Hark 665-4610 2 Parker Jesse F NO5-2216 **3 Kotrosos Panagiotis I** 4 Georgenes Frank 5 Kugeares Sam G NO5-7238 Street continued 431 Faber Serv Sta gas NO8-9226 Packard begins 434 Apartments Tin Heang Wheeler Philip R 663-5063 2 3 Misay Bunna 665-0483 4 Li Leng-Long 436 Varney Clifford A 668-6078 Maeshire Asatoshi 665-7875 440 Sharp R M Dental Laby Inc NO5-8635 444 Sensor Dynamics Inc research 662-5603 Metcalf Robt C archt NO3-1417 **Rodgers** Cottian W Jefferson begins 450 Jabbour Bldg Co NO3-9373 Forsyth & Heck lwyrs NO5-0627 Crystal Optics Research Inc NO5-8029 502 No return 506 Naylor Mtr Sls Inc used cars NO2-1815 510 Allure Beauty Salon NO5-0714 512 Ann Arbor Reproduction Serv prntrs NO3-3186 518 A&L Battery & Elec Serv Inc (addn space) 521 Ideal Auto Body Shop NO3-5756 524 A&L Paint & Equip Co 665-8801 AARR crosses 529 A&L Battery & Elec Serv Inc auto parts 665-4411 533 Miller's Dairy Farm Store ice cream NO8-9336 544 Andrews Herbert F NO2-8304 545 Cole's Shop fl covering NO8-6128 548 Koken Beauty Shop NO2-0104 Koken Paul @ NO2-0104 552 Sanders Chris 560 Smashey Leona Mrs NO5-0455 563 Natl Petroleum (br) gas sta 668-9734 564 Whizzer Mtr Sls scooters NO8-7187 Kiddie Korner toys NO8-7187 600 Pritchard Drugs NO3-4345 601 Sherm's Texaco Serv NO2-3664 602 Van's Mkt gro NO2-3622 604 Vacant 606 Ivory Photo photogs NO8-8413 615-17 Under constn 618 Lear Siegler Inc (br) scientific instrument mfrs 665-8844 624 Fox Tent & Awning Co 665-9126 Fox Sporting Goods Store

NO5-9126

Target	Street

E WILLIAM ST 1960 S Forest av intersects 8 WILLIAM E-From 400 S Main east to S State 114 Beer Depot The ANO8-7191 S 4th av intersects 212 Benzin Marie E
ANO2-1742 Benzin Hanna J © drsmkr △NO2-1742 214 Vacant 215 Under Constn S 5th av intersects 308 Smith Wm D \odot Δ NO2-6664 314 Tanner Max E © △NO2-9832 315 Vacant 318 Apartments 1 Wesley Barbara $\triangle NO2-8187$ 2 Gatin Lionel ANO5-8543 3 Paron Perry P 4NO5-5030 4 Hall Lucille $\Delta NO3-7354$ Hamilton pl begins Smith Mus Co organs & pianos 319 4NO5-8658 Titterton Mary $\Delta NO2-5970$ 323 Kaphaak & Son uphol $\Delta NO8-7897$ Stokes Henry W $\triangle NO2-1986$ 1 11 Λ



501 Miller Ira 1 phys △NO8-7197

503 A A Employers Personnel Serv

504 Haack Robt Diamond Importers

509-10 Credille Hugh D chiropodist

502 Miller lra I (add ofc)

ANO5-6107

∆NO3-0653

4NO8-6666

△NO8-6609

ANO8-8280

ANO8-6769

∆NO2-8641

△NO2-6213

∆NO3-4127

∆NO5-8531

519 Vacant

505-06 Dixon C Merle dentist

507 Green's Hearing Center

511 Wile Udo J dermatologist

512 Airey John (ofc) ANO2-9724

513 First Natl Bldg Co real est

514 Freeman John H Co hdw

516-17 Richardson Geo A phys

602 Wilson White Co real est

trists △NO3-6606

606 Campbell Ross W lwyr

518 Ann Arbor Yellow & Checker

Cab Co (ofc) ANO3-4244

604-05 Rosenzweig Norman psychia-

701-02 Universal-Rundle Corp (dist

703 Andrews & Co real est ANO2-3148

ANO3-4632 705-06 Machande Donald W pharmaceu-

Mich Medical Serv (Blue Shield

Earhart Foundation $\triangle NO2-5581$

sls ofc) ANO3-9329

tical sls ∆NO2-6385

801 Mich Hosp Serv (Blue Cross

802 Sanford Security Serv detective

901-02 Relm Inc (additional spane) 904 Relm Foundation ANO2-5581

1101-08 Hooper & Blashfield lwyrs

women's clo ANO5-7432

Curtis Geo G ANQ2-8750

211 Dixie Shops Inc clo ∆NO2-3288 212 Linda Lee Shops Inc women's

0

0

C

ANO2-4426

ANO2-1478

△NO2-0306

ANO3-4914

∆NO3-6228 214-16-18 Woolworth F W Co

△NO2-0938 215 Thom McAnn Shoe Store

So

205 Hoff-Roe Lingerie Shop

207 Curtis Restr ANO2-3767 $207\frac{1}{2}$ Ann Arbor Beauty Shop

208 Schlanderer & Sons jwlrs

209 Haarer & Goetz men's clo

210 Wanty Shoes ANO2-5102

clo ∆NO3-7827

213 Cahow Drug Co ANO2-0012 $213\frac{1}{2}$ Tim & Christine's Tailor Shop

704 Pugsley-Butler Ins Agcy

lns) ∆NO2-6528

Ins) $\triangle NO2-6528$

agcy △NO3-0515 805 Veteran's Cabs ANO2-4477

MAIN S-Contd

First Natl Bldg-Contd

Cross Street

S MAIN ST

Source Polk's City Directory 1960 215a Jimenez Buenaventura phys ∆NO3-0215 Teed R Wallace phys **∆NO2-6861** Ann Arbor Clinical Laby ۵NO2-1179 217 Kessel's Fashion Shop women's clo ANO2-1308 219 Schiller's Millinery ∆NO2-3562 220 Arnold & Co jwlrs ANO8-7114 Arnold Emil H optom ANO8-7114 221-23 Kay-Jay Shop women's clo 4NO3-2144 224 Vanity Fair women's clo ANO3-2939 226 Cunningham Drug Stores Inc 4NO8-9549 Liberty intersects se cor Rutzel Building (For occupants see 106 E Liberty) 300 Behnke Furn Co dlrs ∆NO8-6513 301 Hutzel C J Shops women's clo **△NO2-3147** 302 Stadel & Son's men's clo ANO2-1811 303 Card & Camera Shop ANO2-6650 303¹/₂ Wolverine Sports Sup ANO3-8107 Champions on Film sports equip ∆NO3-8107 Seyfried Jewelers ANO8-6474 304 305 Pillsburg Betty Pharm drugs ret **∆NO2-0997** 305¹/₂ Suarez Anton ANO3-2995 306-10 Kline's Dept Store ANO2-5573 307 Mayflower Restr ANO8-8255 309 Ganzhorn Edwin C phys **△NO8-6201** Dietzels Shoe Store ANO2-0234 311 Muehlig & Lanphear hdw 4NO2-3277 312 Sears Roebuck and Co dept store ANO2-5501 318 Nagler's Fur Shop ANO2-2619 320 Wuerth Building Knauf Jeweler ANO2-0376 Talbot Studios photog ∆NO8-7701 Rentschler Edwin D photog **∆NO3-5541** Cooch R A Co real est △NO2-7832 320 Libs Edw J Ins Agey ANO3-8248 321 Whitaker Building bsmt Micrometrical Mfg Co (stge & display)

- 201-02 Coolman Parking Co parking equip ∆NO5-6100
- 203-05 Crowley Studio photogs ∆NO2-2220
- 206 Cullers Jack M CPA ANO3-6315
- 208 Schindler John C acct **∆NO3-6315**
- 210 Beek Jas R lwyr ∆NO5-7281

- 214-15 Micrometrical Mfg Co (acct ofc)

dept) ∆NO2-5626

- Rooms:

 - 212 Galbraith-Solar Photogs Inc
 - (laby) ∆NO3-5064

11

- 213 Vacant
- Micrometrical Mfg Co (purchasing

Cross Street

-

Source

Polk's City Directory

S MAIN ST 1960

_			
	MAIN	S-Contd	I
	Whitak	er Bldg-Contd	
	216	Vacant	ł
	217	Vacant	
	218	Vacant	
	219	Micrometrical Mfg Co (drftsmn	
		dept)	
	322-	-24 Fiegel's Men's & Boys Wear	
8	202	ANO2-0228 25 Grinnell Bros Music House	
	323-	mus instruments ANO2-5667	
	326	Vacant	
		Wilkinson Luggage Shop	
		∆NO3-4013	
	328	White Spot restr $\triangle NO8-9439$	
	328	Whitehead Merle E	
	329-	31 Shipman's Inc dept store	
		ANO3-9363	
	330	Apartments	
	1st fl	Ann Arbor Real Est Co ANO2-4503	
		Drake Wavy Fowler T Robt ∆NO2-3829	
	4	Marchese Anthony	
		34 Loy's Snappy Serv restr	
	002-	△NO8-5934	i.
	333		
	000	braith-Solar Photogs Inc) laby	1
		ANO5-5064	
	335	Art's Barber Shop ANO8-6262	
	337	Pittsburgh Plate Glass Co	
		ANO3-4117	
	338	Elks Temple ANO2-1813	
		Ann Arbor Lodge No 325 (BPOE) ANO2-1813	
		Elks Club ΔNO2-1813	
	339-	41 Faber's Fabric dry gds	
	000	ΔNO2-1132	
	343	Wngner Building	
	345	Micrometrical Mfg Co (ofc)	
		ANO2-5626	
	347	Quality Bakery ANO3-2361 Quality Shoe Repr	
	349		
	000	Nulleiput i uning inter	
	401	Detroit Edison Co The (br)	
		ANO2-4451	
	402	Lloyd's Super Serv gas sta	
		∆NO8-92 12	
	410	Haller Elsa L © ∆NO8-6624	
	416		
	423	ANO8-6914 Advance Interiors int dec	
	420	Anos-7963	
	424		
		△NO5-5861	
		Mich European Car Corp (used	
		cars) ANO5-5801	
		Burd Geo W ANO2-0316	
	428		
	1		
	2	No Return Howard Floyd	
	34		
	5	Providence of the providence o	
	6		
	431		
		∆NO8-9226	
		Packard begins	
	434	Leslie Jessie M Mrs ©	
		ΔNO2-6685	
1			
	•		-

Targ	jet	Str	eet

.

Source Polk's City Directory

E WILLIAM ST 1955

tersects 8 WILLIAM E-From 400 S Main east to S State 114 Beer Depot The S 4th av intersects 212 Benzin Marie E 💿 Benzin Hanna J drs mkr 2144Crow Ralph 2154 Brandt Walter M Rev (office) Trinity Evangelical Luth Ch (ofe and Sunday Sch L.r.s) Bakker Bastiaan S 5th av intersects 3084Smith Wm D 3 3104 Peterson Arno R 💿 3144 Tanner Max E 💿 3154 Powers Grace © 318 Apartments 14Sherman Beatrice M Mrs 24 Johnson Margt Mary 34Schensted Craige E 44 Hauk Jas G Hamilton pl begins 319AWilliam St Gro No Return 3234Klaphaak & Son uphol 323¹/₂ No Return 327 Apartments 14Bald F Clever 24Kienlen Nicholas E 3-4 Vacant 5 Hensel No Return 6 Warner Robt M Street continued 3284 Yost Arth E 3 AGirl's League House dormitory 331 A Thayer Ins Agey 332 Washtenaw Apts The

Anartments



Cross Street

Source

Polk's City Directory

S MAIN ST 1955

MAIN S--Contd First Natl Bldg-Contd 513 Drury W Edw Adv 516-17AR ichardson Geo A phys 5184 Ann Arbor Field Office Region 4 113th CIC detachment 5194 Andrews Louis C jr lwyr 601-02-034 Hard & Cofilm process machy AHard Alf B Co adv 604-054Christman-Stoll Agcy ins AChristman L A (ofc) Ann Arbor Rifle Club Amendt Geo E Co grains 6064 Parnall Christopher hosp consultant 701-02&Fairchild **Business** Serv bkpg serv 703∆White Wilson Co real est 704∆ Pugsley-Butler Ins Agcy 705-064Shepard John P 801-02∆ Mich Hosp Serv A Mich Medical Serv 901-024Earhart Foundation 904-054Kennedy and Dobson lwyrs 1001-04 Hooper & Blashfield lwyrs 1005-084 Andrews & Co real est Street continued 205 Evelyn's Inc women's clo 2074 Curtis Restr 207¹/₂∆Ann Arbor Beauty Shop ∆Curtis Geo J 208****Schlander & Sons jwlrs 209∆Haarer & Goetz men's clo 210 A Wanty Shoes 211 Dixie Shops Inc clo 212∆Linda Lee Shop women's clo ACahow Drug Co 213¹/₂ Philp Hector E tailor 214-16-18∆Woolworth F W Co 215 McAn Thom Shoe Store 215a Jimenez Buenaventura phys A Teed R Wallace phys AAnn Arbor Clinical Laby 217∆Kessel's Fashion Shop women's clo ∆Gainey Mildred Mrs mlnr

219 Schiller's Millinery 2204 Arnold & Co jwlrs ∆Arnold Emil H optom 221-234Kay-Jay Shop women's clo 2244Vanity Fair women's wearing apparel 2264 Cunningham Drug Stores Inc Liberty intersects se cor Hutzel Bldg (For occupants see 106 E Liberty) 3004Behnke Furn Co dlrs 301 A Hutzel C J Shops The women's clo302**4Stadel &** Son's men's clo 3034Card & Camera Shop photo supplies 304 Seyfried Jewelers 3054 Main Drug & Prescription Pharm 305¹₂∆Mich Med Hosp Sup 306-104Kline's Dept Store 307 Mayflower Cafe restr 3094Ganzhorn Edwin C phys ∆County Coroner ∆Staeb & Hussmen's clo 311 Muehlig & Lanphear hdw 312 Sears Roebuck & Co dept store 3154 Muehlig Bertha E© 3184Nagler's Furs 320 Wuerth Arcade Bldg ∆Wuerth Theatre bsmt Sunday Wm D barber Rooms: 1 Vacant 2-3-4∆Knauf Edmund A jwlr 20AWuerth and Orpheum Theatre (ofc) 21-22 Vacant 23-30 Vacant 26-294Libs Ins Agey 31 Smith S Allen tailor 32 Vacant 33-34-35∆Talbot Studios photog Street continued 321 Whitaker Bldg Rooms: 201 Vacant 202 Vacant 203-04-054 Crowley Studio photogs

206-19 Micrometrical Mfg Co 208 No Return 209 Vacant 213 No Return 219 Vacant 301-03 Micrometrical Mfg Co (drftsmn dept) Street continued 322-244Fiegel's men's clo 323-254Grinnell Bros Mus House 3264Orpheum Theatre 327 Wilkinson Luggage Shop leather gds 328 AWhite Spot restr 328¹/₂∆Izzo Herbert 329-31 AShipman's Inc. dept store 330 Apartments lst fl∆Ann Arbor Real Estate Co 24Burnham Clifford 3 Vacant 4∆Bennett Jas W Street continued 333 Panayotides John shoe repr 333¹ Panayotides John 334 \Ted's Snappy Serv restr 335∆Shipman Toy Shop 337 Pittsburgh Plate Glass Co 3384Elks Temple Ann Arbor Lodge No 325 (BPOE) Elks Club 339AChristian Science Reading Room 341 AF abers drs fabrics 343 Wagner Bldg Rooms: 200-211 Micrometrical Mfg Co tool mkr Street continued 345∆ Micrometrical Mfg Co (ofc) 347AQuality Bakery 349 Kokinakes Christ J shoe repr 353 Municipal Parking Lot 401-03&Detroit Edison Co The 402& Lloyd's Super Serv gas sta 410∆Haller Elsa L © 413 Detroit Edison Co (engineering) 416ANixon Myrtie L Mrs 💿 423∆Staebler Magdalena Mrs 💿 424∆Burd Mary Mrs ∆SprentaII's Bill Serv Sta gas sta

Target	Street

Cross Street

Source Polk's City Directory

S MAIN ST 1955

MAIN S-Contd 428 Curtis Stephen O ∆Stevens Fred Shunk Aug A 431∆Faber Serv Sta Packard begins 434 Leslie Jessie M Mrs O 436 Vacant No Return ∆Mayer Paul E 440∆Sharp R M Dental Laboratories 446 Vacant W Jefferson begins 502∆Ann Arbor Tire Co dlrs 504 Naylor Mtr Sls Co lnc (used car lot) 510 Vacant 5124 Ann Arbor Reproduction Serv prntrs ∆Sprague Frank A [©] 517-21&Ideal Auto Body Shop auto repr 518 Avery Cora Mrs Lewis Rachel A Mrs O 5214 AAA Neon Signs 5244Gill Lumber Co 529AA & L Battery & Elec Serv Inc 533 Miller's Dairy Farm Store Inc AARR crosses 544AEngelhardt John 🔿

-



<u>Source</u>

Polk's City Directory

E WILLIAM ST

19 114∆Beer Depot The retail 907 Ciarramitaro Alex ⊕ 5 4th av Intersects 907 Ciarramitaro Alex ⊕ 212∆Bacain Marie E ⊕ 907 Ciarramitaro Alex ⊕ 212∆Bacain Marie E ⊕ 907 Ciarramitaro Alex ⊕ 212∆Bacain Marie E ⊕ 907 Ciarramitaro Alex ⊕ 212∆Berzin Marie E ⊕ 908 Cats Agnes T Mrs ⊕ 213∆Granville ⊕ 208 Acta Agnes T Mrs ⊕ 213∆Granville ⊕ 214 ADavis Orville ⊕ 213∆Granville ⊕ 214 Adavis Orville ⊕ 314∆Taner Max E ⊕ 214 Adavis Orville ⊕ 314∆ Peterson Tobias R ⊕ 214 Adavis Meter M Rev 006 214 Adavis Orville ⊕ 314∆ Peterson Tobias R ⊕ 214 Adavis Meter M Rev 010APeterson Tobias R ⊕ 214 Adavis Orville ⊕ 314∆ Paterson Tobias R ⊕ 214 Adavis Meter M Rev 010APeterson Tobias R ⊕ 214 Adavis Mitter M Rev 010APeterson Tobias R ⊕ 214 Davis Meter M Rev 010APeterson Tobias R ⊕ 214 Davis Meter M Rev 010APeterson Tobias R ⊕ 300A Grace Frank ⊕ 314 Taner Max E ⊕ 302ADavenport Glen C ⊕ 314 Araner Max E ⊕ 304 Arealing N A ⊕ 227 Apatiments 304 Arendin N A ⊕	E WILLIAM		
WILDT-From 200 W Summit orth to Sunset rd begins Sunset rd begins 114.10 Sunset rd. Sunset rd begins 907 Clarramitaro Alex © Sunset rd begins 122.0 Benzin Marie E © Benzin Marie E © Detrier av north to Arbor View Jivd WILDWOOD AV-From 1600 Detrier av north to Arbor View Jivd 212.5 Abrand Marie E © Benzin Marie E © Detrier av north to Arbor View Jivd 2004 Abins Leo © 21442 Davis Orville ® 21442 Gaudy Walter A 2015 Abranville Robt @ 21442 Abrevis Orville ® 21442 Gaudy Walter A 2135 Apraward @ 2219 Abarta Constn 2230 Adwyskens John H © Sects 5 Sth av intersects 3042 Abrevis Christiane M 224 Abrevis Christiane M 224 Abrevis Constn 2304 Maryskens John H © Sects 3014 Saxton David W @ 3024 Davenport Glen C @ 3034 Amrit Roy A @ 3044 Keppler Wm F @ floar Surfacing cont Surfacing con Surfacing cont Surfacing cont Surfacing con		FILONE 2-02.35	
P07 Ciarramitaro Alex ⊕ 2124 Benzim Marie E ⊕ 907 Ciarramitaro Alex ⊕ 1242 Benzim Marie E ⊕ 907 Ciarramitaro Alex ⊕ 1252 Brandt Walter M Rev (office) 2086 Kaiz Agnes T Mrs ⊕ 2136 Canville Robi ⊕ 214 ADavis Orville ⊕ 2142 Carrent Robi ⊕ 214 ADavis Orville ⊕ 2142 Carrent Robi ⊕ 214 Adavis Orville ⊕ 3104 Peterson Tobias R ⊕ 214 Adavis Orville ⊕ 3104 Peterson Tobias R ⊕ 214 Adavis Orville ⊕ 3104 Peterson Tobias R ⊕ 214 Adavis Orville ⊕ 3104 Peterson Tobias R ⊕ 214 Adavis Orville New ⊕ 214 Adavis Orville ⊕ 314 Aranner Max E ⊕ 214 Adavis Orville ⊕ 314 Aranner Max E ⊕ 214 Adavis Mer ⊕ 314 Aranner Max E ⊕ 214 Adavis Mer ⊕ 314 Aranner Max E ⊕ 214 Adavis Mer ⊕ 314 Aranner Max E ⊕ 214 Adavis Mer ⊕ 314 Aranner Max E ⊕ 3004 Grace Frank ⊕ 314 Aranner Max E ⊕ 3010 Adviser Mer ⊕ 319 Amaren Max E ⊕ 3010 Adviser Mer ⊕ 319 Amaren Max E ⊕ 3010 Adviser Mer ⊕ 314 Aranner Max E ⊕ 3004 Keepler Wr F ⊕ 104 Acorbee Meriam		114&Beer Depot The retail	7/
907 Ciarramitaro Alex © Benzin Hana J drsmkr 208 214 A Deck Arth E 214 A Deck Arth E 214 A Deck Arth E 215 A Granville Robi © 216 A Davis Orville © 218 A Davis Orville ∞ 215 A Granville Robi © 214 A Davis Orville ∞ 215 A Granville Robi © 214 A Davis Orville ∞ 304 Sarth K Wm D © 214 A Davis Orville ∞ 304 Sarth K Wm D © 214 A Davis Orville ∞ 314 A Tanner Max E © 214 A Davis Orville ∞ 314 A Tanner Max E © 214 A Davis Orville ∞ 314 A Tanner Max E © 214 A Davis Orville ∞ 314 A Tanner Max E © 214 A Davis Orville ∞ 314 A Tanner Max E © 214 A Davis Orville ∞ 314 A Tanner Max E © 214 A Davis Orville ∞ 314 A Tanner Max E © 214 A Davis Orville ∞ 314 A Tanner Max E © 304 A Sartin Roy A ∞ 304 A Keppler Wm F © floor 304 A Keppler Wm F © floor 6 Vogan Roy E 401 Orbeck Martin J ∞ 314 A Tannes A grattments 10 Orbeck Martin J ∞ 314 A Tanse A grattments 10 Orbeck Martin J ∞ 314 A Tanse A grattments 10 A Corbeck Martin J ∞ 314 A Tanera A grattments	WILDT-From 200 W Summit	S 4th av intersects	12
Sunset rd begins 214 215	907 Ciarramitaro Alex @		
297 2142barandt Walter M Rev (office) 2082Katz Agnes T Mrs ⊕ 2082Katz Agnes T Mrs ⊕ 2082Katz Agnes T Mrs ⊕ 2142Davis Orville ⊕ 2142Davis Orville ⊕ 2142Davis Orville ⊕ 2142daranville Robt ⊕ 2142daranville Robt ⊕ 2142Davis Orville ⊕ 2142Davis Orville ⊕ 2142Carret S State 3082Smith Win D ⊕ 3102Peterson Tobias R ⊕ 3102Astrin Erster S082Smith Win D ⊕ 3102Peterson Tobias R ⊕ 3102Astrin Robt ⊕ 3123Maystens John H ⊕ 229 Under Constn 2302Abavenport Glen C ⊕ 3032Amartin Roy A ⊕ 3042Kepler Win F ⊕ floor surfacing contr 3054Armstrong Win J ⊕ Harbrooke ar ends 4044Cox Burtus E ⊕ 4044Cox Burtus E ⊕ 4054Swartout Geo C ⊕ 409 McBride Theo A Arbor Yiew Bid Intersects City Ilmits 227 272 27 27 WILLARD-From 700 East University av east to S Forest av 11072ABibbins Lawrence W ⊕ Arbompson Dani C 21212-142Frey Emerson A ⊕ Arbompson Dani C 212122-142Frey Emerson A ⊕ Arbompson Dani C 212122-142Frey Emerson A ⊕ Arbompson Dani C 21212Acastar Kath S Mrs 121232aschviteman Robt A ⊕ S Spater Robt 212122aschviteman Robt A ⊕ 3224Arbit Freida 3042Warent Preida 3042Warent		214 ABeck Arth F	
WILDWOOD AV From 1600 Dexter av north to Arbor View bid (office) 208&Katz Agnes T Mrs © 208&Katz Agnes T Mrs © 208&Katz Agnes T Mrs © 304Asta Agnes T Mrs © 208&Katz Agnes T Mrs © 304Asta Geo J © 214 Davis Orville © 310A Peterson Tobias R © 2124 Kime Howard © 310A Peterson Tobias R © 2124 Kime Howard © 314 Δ Tanner Max E @ 2225 Af Frederick Emma D 316 Apartments 2224 Mayseens John H © 304 Afranger Ervin C 2304 Martin Roy A @ 304 Afranger Ervin C 304 Afraepier Wm F © floor surfacing contr 314 Abranned H 304 Afraepier Wm F © floor surfacing contr 314 Abray Insered S 404 Afroor View bid intersects City limits 324 Abray Insered S 107 Asiboins Lawrence W © 92 Aratias Else O Mrs 103 Agner Insered S 934 Arating E Mrs 1109 A Magil Fannie E Mrs 1034 Afrae M Fay 1204 Arinker Geo C Arbor View bid intersects 1109 Ablibins Lawrence W @ Mrs 1204 Alersher Martin J © 104As Corlamen Mary E 1044 Afrae Merse 104Asolamen Mary E 1044 Afrae Merse 104 Afrae Merse 104 Afrae Marke <		215 Brandt Walter M Bey	
Dexter av north to Arbor View bid 2086 Kaiz Agnes T Mrs © 2096 Achiline Leo ® 2096 Achiline Leo ® 2096 Achiline Adverte ® 2096 Achiline Adverte % 2096 Achiline Adverte % 2096 Achiline Adverte % 2096 Achiline Adverte % 2097 Achiline Adverte % 2098			
View bid Dustre av norm to Arbor 2008 Rollins Leo © Abakers Bastiana L 2014 Link Lourch (ofc) Baskers Bastiana L 2020 Rollins Leo © 304 Afanner Max E @ 214 ADavis Group Watter A © 314 Afanner Max E @ 2124 Kime Howard Ø 314 Afanner Max E @ 2124 Kime Howard Ø 314 Afanner Max E @ 2124 Kime Howard Ø 314 Afanner Max E @ 2220 Mayer Arth G © 314 Afanner Max E @ 2214 Kime Howard Ø 314 Afanner Max E @ 2214 Kime Howard Ø 314 Afanner Max E @ 2220 Mayer Arth G © 314 Afanner Max E @ 2304 Mayskens John H Ø 3004 Grace Frank Ø 3014 Saxton David W Ø 3123 Yacant 3024 Davenport Gien C Ø 314 Afanner Max E Ø 3024 Acepier Wm F Ø floor Satufaare Insola E 3044 Keepier Wm F Ø floor Satufaare Insola E 3044 Keepier Wm F Ø floor Satufaare Insola E 3044 Keepier Wm F Ø floor Satufaare Insola E 4014 Corbeck Martin J Ø Abdreer Bastiana L 4014 Corbeck Martin J Ø Abartimenes Layer 107 ABibbins Lawrence W Ø 1004 Berrives I 1107 ABibbins Lawrence W Ø		Trinity Evangelical	11
208∂Kaiz Agnes T Mrs @ 218∆Goudy Walter A @ 218∆Goudy Walter A @ 218∆Grawille Robt @ 221ASime Howard @ 222AMayer Arth G @ 221ASime Howard @ 222AMayer Arth G @ 2210 Under Constn 300∆Grace Frank @ 300∆Grace Frank @ 303∆Amitn Roy A @ 304∆Kayopler Wm F @ filoor 304∆Kayopler Wm J @ 304∆Kayopler Wm J @ 304∆Akkeppler Wm F @ filoor 304∆Akkeppler bre		Luth Church (ofc)	H
2090 A Pollins Leo ● 3084 Smith Wm D ● 214 A Davis Orville ● 3084 Smith Wm D ● 214 A Davis Orville ● 3104 Peterson Tobias R ● 218 A Goudy Waiter A ● 314 A Taner Max E ● 219 A Lafkas Geo J ● 314 A Taner Max E ● 219 A Lafkas Geo J ● 314 A Taner Max E ● 219 A Lafkas Geo J ● 314 A Taner Max E ● 219 A Lafkas Geo J ● 314 A Taner Max E ● 219 A Lafkas Geo J ● 314 A Taner Max E ● 219 A Lafkas Geo J ● 314 A Taner Max E ● 219 A Lafkas Geo J ● 314 A Taner Max E ● 222 Mayer Arth G ● 224 Winder Constn 230 A Mayskens John H ● Secor Wildwood Park 229 Under Constn 3004 Gravenston 3004 Gravenston Streets Sonce 3004 Saxton David W ● 314 A Taner Max M P 302 A Davenport Glen C ● 314 A Taner Max M B 4014 Ocheck Martin J ● 314 A Taner Max M P 4014 Ocheck Martin J ● 314 A Taner Max M P 402 A Carbar View blvd Street Continued 314 A Taner Max M P Street Continued 314 A Taner Max M P Street Continued 314 A Taner Max M P Street Continu			
214∆Davis Orville ● 310∆Deterson Tobias R ● 11 215∆Canville Abt ● 310∆Deterson Tobias R ● 11 219∆Lafkas Geo J ● 311∆Devers Grace ● 311∆Devers Grace ● 221∆Kime Howard ● 222∆Mayer Arth G ● 311∆Devers Grace ● 311∆Devers Grace ● 222∆Mayer Arth G ● 222∆Mayer Arth G ● 311∆Devers Grace ● 311∆Devers Grace ● 222∆Mayer Arth G ● 222∆Anyer Arth G ● 311∆Devers Grace ● 311∆Devers Grace ● 227∆Fyfe John B ● 223∆Acaton David W ● 319∆William St Gro ∆Kokinakes John C 323 Vacant 300∆Grace Frank ● 310∆Devenbard 223 Vacant 323 Vacant 302∆Davenport Glen C ● 324∆Leslie Wm R 323∆Aratin Roy A ● 32∆Avaentin Se ⊕ 300∆Grace Frank ● 310∆Devenbard 223 Vacant 323 Vacant 302∆Bartin Roy A ● 32∆Avaentin J ● 42∆Kowalski Christine M 300∆Grace Frank ● 313∆Thayer Ins Agey 301∆Saxnotu Geo C ● 404∆Cox Burtus E ● 32∆Arates Fisse O Mrs 404∆Cox Burtus E ● 32∆Arates Fisse O Mrs 32∆Arates Fisse O Mrs 100ABrinker Geo C 103∆Green Meriam 104∆Roin Mary E 1104Aleni Masel Manselman Geo ● <t< th=""><th></th><th></th><th></th></t<>			
215&GCranville Robt © 218&GCoudy Walter A © 219∆Lafkas Geo J @ 222A Syder Arth G @ 230∆Muyskens John H @ 220 Uafer Constn 230∆Auyskens John H @ secor Wildwood Park Limwood av inter-sects 300∆Grace Frank @ 301∆Arsmet Mary A @ 304∆Akeppler Wm F @ floor 304∆Akeppler Wm F @ floor 405∆Swartout Geo C @ 404∆Cox Burtus E @ 405∆Swartout Geo C @ Arborbo View Wid Intersects City limits 1107ABibbins Lawrence W @ <		3104 Potomoon Tabias D. O	11
218ΔColldy Walter A @ 219LAKas Geo J @ 212LAKime Howard @ 212AKime Howard @ 218ALadikas Geo J @ 218ALadikas Geo J @ 219Ladikime Howard @ 219Ladikime Howard @ 219Ladikime Howard @ 219Ladikime Howard @ 219Like Howard @ 219Ladikime Howard @ 219Like Howard @ 2102Laward Howard @ 2102Akine Abelike Howard @ 2102Akine Abelike Howard @ 21102Akinker Geo C Arbuits L		314A Tapper Max F @	
2121ALime Howard ● 222AMayer Arth G ● 2226Argetedrick Emma D 1 Friedricks Wm M 2266/Frederick Emma D 2006/Frederick Emma D 2270/AFyfe John B ● 2014/Growers John H ● 229 Under Constn 304/Wayskens John H ● 229 Under Constn 304/Wayskens John H ● 229 Under Constn 304/Wayskens John H ● 229 Under Constn 303/Martin Roy A ● 301/ASaxton David W ● 303/Aartin Roy A ● 303/Aartin Roy A ● 304/Acpler Wn F ● floor 304/Acpler Wn F ● floor 31/A Thayer Ins Agey 301/AOrbeck Martin J ● 328/Yost Arth E ● 405/ASwartout Geo C ● 404/COx Burtus E ● 404/COx Burtus E ● 90/Acath 409 McBride Theo A Arbor Ylew blvd Intersects 227 City limits 96/Acath 202 3/Aartinnet E Mrs 1107/ABibbins Lawrence W ● 104/Acollman Mary E 1092/Asiber Abert C Arbor Ylew blvd 1092/Asiber Abert C Arbor Ylew blvd 1092/Asiber Abert C 3/AFulton Douglas 4 Pitts Lionel C Mrs 21203/Acisson Lucy A Mrs 106/AStrling Bernic		315 Powers Grace @	
2121AKime Howard ⊕ 222Abyer Arth G ⊕ 2226 A Frederick Emma D Mrs ⊕ 2270 Fyfe John B ⊕ 2270 Loger Constn 2302 Muyskens John H ⊕ secor Wildwood Park Linwood av Inter-sects 300AGrace Frank ⊕ 300AGrace Frank ⊕ 3002ADavenport Glen C ⊕ 3032ADavenport Glen C ⊕ 3032ADavenport Glen C ⊕ 3044Keppler Wm F ⊕ floor 3050Armstrong Wm J ⊕ Harbrooke av ends 0404Cox Burtus E ⊕ 409 McBride Theo A Arbor View blvd Intersects City limits 227 WILLARD—From 700 East University av east to S Forest av 113 Apartments 113 Apartments 113 Apartments 113 Apartments 1202AEries Martin J ⊕ 1203Alarbayer Arth Ke ⊕ 1304 Abbins Lawrence W ⊕ 1034 Belink John W 1022Arash Grace 1034 Belink John W 10324 Straits Elsie O Mrs 104260 Bennett Elsie 1034 Belink		318 Apartments	
226AFrederick Emma D Mrs © 227AFyfe John B © 227AFyfe John B © 229 Under Constn 304 Mayskens John H © 230AMuyskens John H © 319AWilliam St Gro 300AGrace Frank © 3104Saxton David W © 3002ADavenport Glen C © 324 Joanson Harold A 302ADavenport Glen C © 3-44Leslie Wm R 303AMartin Roy A © 3-44Leslie Wm R 3044Keppler Wm F © Hoor 3-44Leslie Wm R 305AArmstrong Wm J © 3-44Leslie Wm R Harbrooke av ends 4044Cox Burtus E © 4014 Orbeck Martin J © 328/Yost Arth E © 4044Cox Burtus E © 331AThayer Ins Agcy 331AThayer Ins Agcy 332AThayer Ins Agcy 404ACox Burtus E © 334Arbor View blvd Intersects 940 Paratise Elsie O Mrs City limits 940 Acorat H Mrs 1107AEbibns Lawrence W © 104ARollman Mary E 1107AEbions Caser 104Acorat Partments 113 Apartments 1056Asrirling Bernice C 104Asplank Alther Kos 1056Asrirling Bernice C 1054Seyrentall Florence M 1056Asrirling Bernice C 104Acorat Partments 1066Astirling Bernice C <tr< th=""><th></th><th>1 Friedricks Wm M</th><th></th></tr<>		1 Friedricks Wm M	
Mrs ● 2272AFyfe John B ● 229 Under Constn 2304Muyskens John H ● secor Wildwood Park Linwood av Inter- sects44Kowalski Christine M Hamilton pl begins 3194William St Gro AKokinakes John C 323 Vacant 323 Vacant 323 Vacant 323 Vacant 327 Apartments 1323 Vacant 327 Apartments 1323 Vacant 327 Apartments 1324 Vacant 327 Apartments 1326 Martin Roy A ● 3034 Martin Roy A ● 3044 Keppler Wm F ● floor Surfacing contr 3054 Armstrong Wm J ● Harbrooke av ends 4014 Corbeck Martin J ● 4465 Aswartout Geo C ● 409 McBride Theo A Arbor View blvd Intersects City limits404 Corbeck Martin J ● 3312 Awashenaw Apts The Apartments: 96 Vacant 974 Thomas Kath H Mrs 984 Paradise Elsie O Mrs 1004 Bennett Elsie 1044 Rolimam Mary E 1054 Sprentall Florence M 1054 Sprentall Florence C 1054 Sprental Floren	222∆ Mayer Arth G ⊚	2 Weisman Martin P	
227AFyfe John B ⊚ 229 Under Constn 230AMuyskens John H ⊕ sects 300AGrace Frank ⊕ 300AGrace Frank ⊕ 300AGrace Frank ⊕ 302ADavenport Glen C ⊕ 3044AKeppler Wm F ⊕ floor surfacing contr 305AArmstrong Wm J ⊕ 4044Cox Burtus E ⊕ 4044Cox Burtus E ⊕ 4044Cox Burtus E ⊕ 405 Gauss David W 4044Cox Burtus E ⊕ 4044Cox Burtus E ⊕ 405 Gauss David W 1062ABrit Chinsents 107AFnomas Kath H Mrs 96 Vacant 97AThomas Kath H Mrs 98DeFur Esther M 96 Vacant 97AThomas Kath H Mrs 98DeFur Esther M 104Bos Theodora F Mrs 104ARollman Mary E 105ASTH Contintersects 107AFnaker Geo C AFutor Nithersects 107AFnaker Geo C AFutor Nithersects 104ARos Theodora F Mrs 1205AARiker Geo C AFutor Suffaction A ⊕ 34 Pitts Lionel C Church Intersects 12174ABriker Ge		3∆Heininger Erwin C	
229 Under Constn 319∆William St Groe 230∆Muyskens John H ⊚ 319∆William St Groe 230∆Muyskens John H ⊚ 301∆Saxton David W ⊚ 300∆Grace Frank © 323 Yacant 300∆Grace Frank © 324 Yacath 300∆Grace Frank © 331∆Thomon Harold A 300∆Frace Frank © 324 Yacath 300∆Frace Frank © 331∆Thomon Harold A 300∆Frace Frank © 331∆Thayer Ins Agcy 301∆Saxton David W © 331∆Thayer Ins Agcy 301∆Saxton David We of Mos 90∆Paradise Elsie O Mrs 304∆Keplath Mrs 90∆Paradise Elsie O Mrs 100∆Bennett Elsie 101∆Brink John W 100∆Erent Martin J © 104Acollman Mary E 100∆Erent Martin J © 105∆Firetal Florence M 1107∆Bibbins Lawrence W ⊚ 105∆Spretal Florence R		4∆Kowalski Christine M	
230ΔMuyskens John H ⊕ Secor Wildwood Park Secor Wildwood Park 323 Vacant 1110x00d av Intersects 323 Vacant 300ΔGrace Frank ⊕ 323 Vacant 300ΔGrace Frank ⊕ 324 Vacant 300ΔGrace Frank ⊕ 324 Actestie Wm R 300ΔGrace Frank ⊕ 324 Actestie Wm R 300ΔGrace Frank ⊕ 324 Actestie Wm R 300ΔGrace Frank ⊕ 331 Athaselian Grout 300ΔGrace Frank ⊕ 331 Athaselian Apts 300ΔGrace Frank ⊕ 331 Athaselian Apts 300ΔGrace Frank ⊕ 331 Athaselian Apts 301ΔGrace Frank ⊕ 331 Athaselian Apts 301ΔGrace Frank ⊕ 331 Athaselian Apts 404 Actors Burding Control 328 Yost Arth E ⊕ 404 Actors Burding Control 332 Athaselian J ⊕ 104 Athos View blvd 332 Athaselian J ⊕ 104 Athos Photock Martin J ⊕ 328 Yost Arth E ⊕ 104 Athos Yiew blvd 930 Paradise Elsie O Mrs 104 Athos Yiew blvd 104 Athos John W 104 Athos Thorodora F Mrs 104 Atholian Mary E 104 Athos Thorodora F Mrs 1064 Stirling Bernice C 104 Athos Thorodora F Mrs 1064 Stirling Bernice C <th></th> <th>Hamilton pl begins</th> <th></th>		Hamilton pl begins	
secor Wildwood Park Linwood av Inter- sects 3002Grace Frank © 3012Saxton David W © 3022Davenport Glen C © 3022Davenport Glen C © 3032Martin Roy A @ 3042Keppler Wm F © floor surfacing contr 3052Armstrong Wm J © Harbrooke av ends 4014Orbeck Martin J © 4044Cos Burtus E © 4052Swartout Geo C © 409 McBride Theo A 409 McBride Theo A 400 McBride Theo A 4			
Linwood av inter- sects 300AGrace Frank © 301ASaxton David W © 302ADavenport Glen C © 303AMartin Roy A @ 304AKeppler Wm F © floor surfacing contr 305AArmstrong Wm J © Harbrooke av ends 404ACox Burtus E @ 404ACox Burtus E @ 404ACox Burtus E @ 405ASwartout Geo C @ 409 McBride Theo A Arbor View blvd intersects City limits 222 WILLARD-From 700 East University av east to S Forest av 1107ABibbins Lawrence W © 1107ABibbins Lawrence W © 1212AAinker Geo C ARaymond John M Giebier Albert C ALemmens Lloyd J 1212AZarstens Mary A Mrs ASiger Robt 12112AGerise Nathan Aflughes Larry Rickard Thos C ARonis Benj 1218AButsch Robt S 1223ASchviteman Robt A © S Forest av Inter- sects TLLIAM E-From 400 S Main east to S State TLLIAM E-From 400 S Main east to S State		323 Vacant	
3002Grace Frank ⊕ 3002Grace Frank ⊕ 3002ADavenport Glen C ⊕ Starmstrong Wm J ⊕ 305AAFmstrong Wm J ⊕ 305AAFmstrong Wm J ⊕ 305AAFmstrong Wm J ⊕ 302Supartents 409 McBride Theo A Arbor View blvd Intersects City limits 222 WILLARD—From 700 East University av east to S Forest av 1107ABibbins Lawrence W ⊕ 1107AEniber for Loong as 4 Pitts Lionel C Church intersects 12074Rinker Geo C ALammond John M Giebler Albert C Alsaymond John M Giebler Albert C Alsaymond John M		3235 Vacant	
3002Grace Frank ©14 Johnson Harold A3014Saxton David W ©24 Alesile Wm R3024Davenport Glen C ©3-44 Lesile Wm R3034Xeppler Wm F ©5 Gauss David W3044Keppler Wm F ©100 r3044Keppler Wm F ©128& Yost Arth E ©3040Keppler Wm J ©328& Yost Arth E ©3040Keppler Wm J ©328& Yost Arth E ©4044Cox Burtus E ©328& Yost Arth E ©4044Cox Burtus E ©331A Thayer Ins Agey4044Cox Burtus E ©332AWashtenaw Apts The4044Cox Burtus E ©96 Vacant409 McBride Theo A97 AThomas Kath H MrsArbor View blvd98 DeFur Esther Mintersects96 AcraetCity limits98 DeFur Esther M2299 Aradise Elsie O Mrs1004 Magill Fannie E Mrs106 Astirling Bernice C1107 ABibbins Lawrence W ©1054 Sprentall Florence M1107 ABibbins Lawrence W ©106 Astirling Bernice C1107 ARinker Geo CMrs24 Pitts Lionel CMrsChurch intersects1084 Potter R J1207 ARinker Geo C204 Mirsky Wm2121 ACarstens Mary A Mrs2014 Rugert Rose M2121 Acarstens Mary A Mrs2014 Rugert Rose M2121 Acarstens Mary A Mrs2024 Boyle Bernice E2121 Acarstens Mary A Mrs2034 Grismore Roger204 Murphy Emma C207APaine Louise T Mrs2121 Acarstens Mary A Mrs2024 Coughrin Therion O2121 Acarstens Mary A Mrs3044 Wallace Myrna O3014 Jungquist Hazel M302 Sitter Carl E3023 Schvitem		327 Apartments	
3012Saxton David W © 302ADavenport Glen C © 304Amartin Roy A © 303AMartin Roy A © 304Amartin Roy A © 3-4ALeslie Wm R 304AMartin Roy A © 5 Gauss David W 304Amartin Sorta 6 Avogan Roy E Street continued 328AYost Arth E © 404ACox Burtus E © 31AThayer Ins Agcy 409 McBride Theo A 9404ACox Burtus E © 409 McBride Theo A 96 Vacant 409 McBride Theo A 974 Thomas Kath H Mrs 984DeFur Esther M 994Paradise Elsie O Mrs 1004ARollman Mary E 1004Bennett Elsie 1017ABibbins Lawrence W © 1054Sprentall Florence M 1107ABibbins Lawrence K © 1066Astirling Bernice C 1107ABibbins Lawrence K © 1064Atollman Mary E 1209AMagill Fannie E Mrs 1064Atollman Mary E 1207ARinker Geo C Aramond John M Giebler Albert C Alemselman Geo © Athighes Larry 204Acuest Thos C Alelesit Ris Benj		14Johnson Harold A	
303∆Martin Roy A ⊚ 304∆Martin Roy A ⊗ 304∆Martin Roy A ⊗ 5 Gauss David W 304∆Martin J ⊗ 6∆Vogan Roy E 305∆Armstrong Wm J ⊗ 31∆Thayer Ins Agcy 31∆Thayer Ins Agcy 31∆Thayer Ins Agcy 404∆Cox Burtus E ⊗ 31∆Thayer Ins Agcy 404∆Cox Burtus E ⊗ 96 Vacant 409 McBride Theo A 97∆Thomas Kath H Mrs Arbor View blvd 98∆DeFur Esther M intersects 96 Vacant Clty limits 100∆Bennett Elsie 101∆Brink John W 102∆Rash Grace 101∆Brink John W 103∆Green Meriam 1017∆Bibbins Lawrence W © 103∆Green Meriam 1113 Apartments 106∆Stirling Bernice C 1113 Apartments 106∆Stirling Bernice C 1207∆Rinker Geo C ∆Fulton Douglas 4 Pitts Lionel C Mrs Church Intersects 103∆Green Meriam 1207∆Rinker Geo C ∠Akaymond John M Giebler Albert C ∠02ABoyle Bernice E 204 Mirsky Wm 203∆Grismore Roger 1204Ainselman Reo % 203∆Grismore Roger 1204Ainehart Constance O 204 Mirsky Wm 2013∠		2∆Kienlen Nicholas E	
304∆Keppler Wm F ⊕ floor surfacing contr 5∆ Vogan Roy E 304∆Keppler Wm F ⊕ floor surfacing contr 5Xreet continued 304∆Keppler Wm F ⊕ floor surfacing contr 5Xreet continued 304∆Keppler Wm F ⊕ floor surfacing contr 32&Yost Arth E ⊕ 404∆Cox Burtus E ⊕ 31∆Thayer Ins Agcy 404∆Cox Burtus E ⊕ 31∆Thayer Ins Agcy 409 McBride Theo A Arbor Ylew blvd intersects 32∆Washtenaw Apts The Arbor Ylew blvd intersects 96 Vacant City limits 96 Vacant 227 90∆DeFur Esther M WILLARD-From 700 East 90∆Paradise Elsie O Mrs 100∆Bennett Elsie 100∆ABrink John W 102∆Rash Grace 103∆Green Meriam 1107∆Bibbins Lawrence W ⊕ 106∆Stirling Bernice C 1107∆Bibbins Lawrence W ⊕ 106∆Stirling Bernice C 1103∠Magill Fannie E Mrs 106∆Stirling Bernice C 1103∠Apartments 106∆Colk Hear R J 1207∆Rinker Geo C ∆Lemmens Lloyd J 1208∆Hanselman Geo @ 204∠Hear R J ∆Lemmens Lloyd J 205∆Schatz Esther E 1212-14∆Frey Emerson A @ 204∆Rinehart Constance O 2114∆Ien R Kay S 302∆Ware Tina D Mrs <th>3024Davenport Glen C ⊚</th> <td></td> <td></td>	3024Davenport Glen C ⊚		
surfacing contr 365∆Armstrong Wm J © Harbrooke av ends 401∆Orbeck Martin J © 404∆Cox Burtus E © 405∆Swartout Geo C © 409 McBride Theo A Arbor View blvd intersects City limits 22 WILLARD-From 700 East University av east to S Forest av 1107∆Bibbins Lawrence W © 1109∆Magill Fannie E Mrs 1107∆Bibbins Lawrence W © 1109∆Magill Fannie E Mrs 1107∆Bibbins Lawrence W © 1109∆Magill Fannie E Mrs 1207∆Rinker Geo C ∆Lurch intersects 1207∆Rinker Geo C ∆Lammens Lloyd J 1207∆Rinker Geo C ∆Lemmens Lloyd J 1207∆Rinker Geo C ∆Lemmens Lloyd J 1207∆Rinker Geo C ∆Lemmens Lloyd J 1207∆Rinker Geo C ∆Lemmens Lloyd J 1208∆Hanselman Geo © ∆Thompson Danl C 1212-14∆Frey Emerson A © 2134∠Jackson Lucy A Mrs 22134∠Jackson Lucy A Mrs 2334Washtenaw Apts The Anayrond John M Giebler Albert C ∆Lemmens Lloyd J 1212-14∆Frey Emerson A © 21212-14∆Frey Emerson A © 21212-14∆Frey Emerson A © 21213∠Jackson Lucy A Mrs 21213∠Jackson Lucy A Mrs 2123△Jack Mathan AHughes Larry Rickard Thos C △Thompson Virginia M 308∆Meredith Joanne K 309∆Hynes Joseph A jr	304 Keppler Wm E @ fleer	5 Gauss David W	
365∆Armstrong Wm J ⊕ 328∆Yost Arth E ⊕ Harbrooke av ends 331∆Thayer Ins Agcy 404∆Cox Burtus E ⊕ 332∆Washtenaw Apts The 404∆Cox Burtus E ⊕ 332∆Washtenaw Apts The 404∆Cox Burtus E ⊕ 332∆Washtenaw Apts The 409 McBride Theo A 96 Vacant Arbor View blvd intersects City limits 96 Vacant 227 96 Vacant 228 WILLARD—From 700 East 90∆Paradise Elsie O Mrs 100∆Bennett Elsie 101∆Brink John W 102∆Rash Grace 103∆Green Meriam 109∆Magill Fannie E Mrs 106∆Stirling Bernice C 1107∆Bibins Lawrence W ⊕ 106∆Stirling Bernice C 1103∆Bibons Lawrence W ⊕ 106∆Stirling Bernice C 1103∆Bibons Lawrence W ⊕ 106∆Stirling Bernice C 1207∆Rinker Geo C Arbonryson Danl C 207∆Rinker Geo C 202∆Boyle Bernice E ∆Lemmens Lloyd J 202∆Gook Estelle M 1212.14∆Frey Emerson A ⊕ 205∆Schatz Esther E F 1211∆Carstens Mary A Mrs 205∆Schatz Esther E F 1211∆Garstens Kath S Mrs 302∆Ware Tina D Mrs 302∆Barler Hore 1212.4∆Ard Thos C Arboins Benj 304∆Ware Ti		64 Vogan Roy E	
Harbrooke av ends401∆Orbeck Martin J ©404∆Cox Burtus E ©405∆Swartout Geo C ©409 McBride Theo AArbor View blvd intersects City limits2222WILLARD—From 700 East University av east to S Forest av22WILLARD—From 700 East University av east to S Forest av2222WILLARD—From 700 East University av east to S Forest av1107∆Bibbins Lawrence W © 1109∆Magill Fannie E Mrs 1∆Roos Theodora F Mrs 2∆Wiederhoft Leo H © 3∆Fulton Douglas 4 Pitts Lionel C Church intersects21207∆Rinker Geo C ∆Raymond John M Giebler Albert C ∆Slager Robt21212.14∆Frey Emerson A © 1213∠Jackson Lucy A Mrs AHughes Larry Rickard Thos C ARonis Benj2123∆Schviteman Robt A S 1223∆Schviteman Robt A S Main east to S State878787878787878787777777777777777777777777777777 <th></th> <th>328 Vost Arth F</th> <th></th>		328 Vost Arth F	
401∆Orbeck Martin J © 332∆Washtenaw Apts The 404∆Cox Burtus E © 332∆Washtenaw Apts The 405∆Swartout Geo C © 409 McBride Theo A 409 McBride Theo A 97∆Thomas Kath H Mrs 100∆Bennett Elsie 101∆Brink John W 100∆Bennett Elsie 101∆Brink John W 100∆Bennett Elsie 101∆Brink John W 100∆Magill Fannie E Mrs 104∆Rollman Mary E 1107∆Bibbins Lawrence W © 105∆Sprentall Florence M 1107∆Bibbins Lawrence W © Mrs 1107∆Bibbins Lawrence W © 106∆Stirling Bernice C 1103∆Fulton Douglas 109∆Henrikson Florence R 1207∆Rinker Geo C ∆Lemmens Lloyd J 1208∆Hanselman Geo © △Alughes Larry Kickard Thos C △ARonis Benj 1211∆Darsten Shary A Mrs 206∆Murphy Emma C △Aroms Benj 203∆Grismore Roger 1213∆Jackosn Lucy A Mrs 206∆Murphy Emma C		331 A Theyer Inc. A gov	
40542 Cox Burfus E ⊕ Apartments: 40542 Cox Burfus E ⊕ Apartments: 409 McBride Theo A 96 Vacant 409 McBride Theo A 97∆Thomas Kath H Mrs 409 McBride Theo A 99∆Paradise Elsie O Mrs 100∆Bennett Elsie 101∆Brink John W 222 101∆Brink John W 101ABrink John W 102∆Rash Grace 1010ABrink John W 102∆Rash Grace 1107∆Bibins Lawrence W ⊕ 105∆Sprentall Florence M 1107ABibins Lawrence W ⊕ 106∆Stirling Bernice C 1107ABibins Lawrence M 108∠Potter R J 107ABibios Lawrence M 201∆Rugert Rose M 21074Rinker Geo C 204 Mirsky Wm 2	401 Orbeck Martin J 💿	332AWashtenaw Ante The	
405∆Swartout Geo C © 96 Vacant 409 McBride Theo A 97∆Thomas Kath H Mrs Arbor View blvd 97∆Thomas Kath H Mrs Intersects 97∆Thomas Kath H Mrs City limits 97∆Thomas Kath H Mrs 22 90∆Paradise Elsie O Mrs 100∆Brandt Class 100∆Brandt Class 101∧DaBibbins Lawrence W © 102∆Rash Grace 1107∆Bibbins Lawrence W © 105∆Sprentall Florence M 1107∆Bibbins Lawrence W © 105∆Sprentall Florence M 1113 Apartments 106∆Stirling Bernice C 1∆Arot Nouglas 106∆Stirling Bernice C 1∆Arot Nouglas 109∆Henrikson Florence R 1207∆Rinker Geo C 200∆Cook Estelle M ∆Lemmens Lloyd J 201∆Rash Florence E 1210∆Arash Mary A Mrs 206∆Murphy Emma C ∆Slager Robt 201∆Grismore Roger 1214∆Frey Emerson A @ 204∆Mirsky Wm ∆Hughes Larry 204∆Rash Enatr Constance O 1214∆Bautsch Robt S 302 Sitter Carl E 1214∆andstra Kath S Mrs 302 Sitter Carl E 1214∆andstra Kath S Mrs 304∆Wart Thene 1214∆Arisen Robt A © 304∆Wart Than D Mrs 1204Arab		Apartments:	
Arbor View bivd intersects City limits98∆DeFur Esther M 99∆Paradise Elsie O Mrs 101∆Brink John W 101∆Brink John W 101∆Brink John W 101∆Brink John W 101∆Brink John W 101∆Brink John W 102∆Rash Grace 103∆Green Meriam 104∆Rollman Mary E 105∆Sprentall Florence M Mrs 106∆Stirling Bernice C 106∆Stirling Bernice C 108∆Potter R J 109∠Hileman Ralph A 1106∆Estelle M 200∆Cook Estelle M 200∆Aluer Freda 300∆Hubert Freda 300∆Ware Tina D Mrs 300∆Ware Tina D Mrs 300∆Ware Tina D Mrs 300∆Ware Tina D Mrs 300∆AWare Carolyn J AThompson Virginia M 308∆Meredith Joanne K 300∆Hynes Joseph A j		96 Vacant	
Intersects City limits99∆Paradise Elsie O Mrs222222WILLARD—From 700 East University av east to S Forest av 1109∆Magill Fannie E Mrs 1109∆Magill Fannie E Mrs 2∆Wiederhoft Leo H © 3∆Fulton Douglas 4 Pitts Lionel C Church intersects 1207∆Rinker Geo C ∆Lemmens Lloyd J106∆Stirling Bernice C 109∆Hileman Ralph A 109∆Hileman Ralph A 110∆Henrikson Florence R 201∆Rugert Rose M 201∆Rugert Rose M 201∆Allen F 203∆Churphy Emma C 301∆Jungquist Hazel M 301∆Jungquist Hazel M 301∆Allere Myrna O 305∆Smith Irene 306∆Maffett Andrew L 307∆Franke Carolyn J AThompson Virginia	A 1 1 1 1 1 1 1 1 1 1 1 1 1 1 1 1 1 1 1		
City limits100 A Bennett E Isie22WILLARD-From 700 East University av east to S Forest av101 A Brink John W 102 A Rash GraceWILLARD-From 700 East University av east to S Forest av103 A Green Meriam 104 A Rollman Mary E 105 A Sprentall Florence M Mrs1107 A Bibbins Lawrence W © 1109 A Magill Fannie E Mrs 1 A Roos Theodora F Mrs 2 A Wiederhoft Leo H © 3 A Fulton Douglas 4 Pitts Lionel C Church intersects 1207 A Rinker Geo C A Raymond John M Giebler Albert C A Lemmens Lloyd J 1208 A Hanselman Geo © A Thompson Danl C100 A Bennett E Isie 103 A Green Meriam 104 A Rollman Mary E 109 A Hill Bennice C Mrs1212 12 - 14 A Frey Emerson A @ A Hughes Larry Rickard Thos C A Ronis Benj201 A Rugert Rose M 2010 A Cowley A Mrs A Hughes Larry Rickard Thos C A Ronis Benj201 A Burst W m 2010 A Cowley A Mrs 2010 A Cowley A Mrs 2010 A Cowley A Mrs 2012 A Schviteman Robt A @ S Forest av inter- sects100 A Bennett E Isie 101 A Brink John W 102 A Ray Bennet A Cowley A Mrs 2010 A Cowley A Mrs 2010 A Cowley A Mrs 2010 A Lougert Therion O 2100 A Cowling Maine east to S State100 A Bennet E Isie 103 A Thompson Virginia M 308 A Meredith Joanne K 309 A Hynes Joseph A jr		and the second se	
22101∆Brink John WWILLARD-From 700 East University av east to S Forest av102∆Rash Grace 103∆Green Meriam 104∆Rollman Mary E 105∆Sprentall Florence M Mrs1109∆Magill Fannie E Mrs 1109∆Magill Fannie E Mrs 113 Apartments 1∆Roos Theodora F Mrs 2∆Wiederhoft Leo H © 3∆Fulton Douglas 4 Pitts Lionel C Church intersects106∆Stirling Bernice C Mrs1207∆Rinker Geo C ∆Raymond John M Giebler Albert C ∆Slager RobtMrs12122-14∆Frey Emerson A © ARonis Benj 1213∆Jackson Lucy A Mrs L214∆Erstens Mathan ∆Hughes Larry Rickard Thos C ∆Ronis Benj101∆Brink John W 104∆Rollman Mary E 106∆Stirling Bernice C Mrs12123∆Schviteman Robt A © S Forest av inter- sects201 200101 201∆Rugert Rose M 205∆Schatz Esther E 203∆Grismore Roger 204 Mirsky Wm 205∆Schatz Esther E 203∆Grismore Roger 204 Mirsky Wm 205∆Schatz Esther E 203∆Grismore Roger 204 Mirsky Wm 205∆Schatz Esther E 2094Loughrin Therion O 3004Hubert Freda 301∆Jungquist Hazel M 302 Sitter Carl E 3044Wallace Myrna O 305∆Smith Irene 306∆Maffett Andrew L 307∆Franke Carolyn J ∆Thompson Virginia M 308∆Meredith Joanne K 309∆Hynes Joseph A jr			
22102&Rash GraceWILLARD-From 700 East University av east to S Forest av103&Green Meriam 104&Rollman Mary E 105&Sprentall Florence M1107&Bibbins Lawrence W © 1109&Magill Fannie E Mrs 1&Roos Theodora F Mrs 2&Wiederhoft Leo H © 3&Fulton Douglas 4 Pitts Lionel C Church intersects106&Stirling Bernice C 109&Hileman Ralph A 109&Hileman Ralph A 100&Cook Estelle M 201&Rugert Rose M 201&Rugert Rose M 201&Rugert Rose M 201&Rugert Rose M 201&Rugert Rose M 201&Carismore RogerIntersects A 110&Henrikson Florence R 200&Cook Estelle M 201&Rugert Rose M 201&Rugert Rose M 201&Carismore RogerIntersect A Cook Cook Estelle M 201&Rugert Rose M 201&Carismore Roger 204 Mirsky Wm 205&Schatz Esther E 203&Grismore Roger 204 Mirsky Wm 205&Schatz Esther E 203&Conghrin Therion O AHughes Larry Rickard Thos C ARonis Benj 1213&Dattsch Robt S 1221AZandstra Kath S Mrs 1223&Schviteman Robt A © S Forest av inter- sects102 Amompson Virginia M 308&Meredith Joanne K 309&Hynes Joseph A jr8TLLIAM E-From 400 S Main east to S State302 309&Hynes Joseph A jr	City mints	100ABennett Elsie	
WILLARD From 700 East University av east to S Forest av103&Green Meriam 104&Rollman Mary E 105&Sprentall Florence M Mrs1109&A Magill Fannie E Mrs 1109&A Magill Fannie E Mrs 14Roos Theodora F Mrs 2&Wiederhoft Leo H © 3&Fulton Douglas 4 Pitts Lionel C Church intersects103&Green Meriam 104&Rollman Mary E 105&Sprentall Florence M Mrs1107 A Bay Mors Giebler Albert C A Raymond John M Giebler Albert C A Lemmens Lloyd J109&A Hileman Ralph A 100&A Hughes Larry Rickard Thos C ARonis Benj 1213&A Battsch Robt S 1221A Zandstra Kath S Mrs 1223&Schviteman Robt A © S Forest av inter- sects103&Green Meriam 104&Rollman Mary E 105&Sprentall Florence M 106&Stirling Bernice C 100% Hileman Ralph A 110&Henrikson Florence R 100% Hileman Ralph A 110&Henrikson Florence R 200&Cook Estelle M 201&Rugert Rose M 201&Rugert Rose M 201&Grismore Roger 204 Mirsky Wm 205&Schatz Esther E 206&Murphy Emma C 207&Paine Louise T Mrs 208&Rinehart Constance O 200&Loughrin Therion O 210&McWilliams Robt O 300AHubert Freda 304&Wallace Myrna O 305&Smith Irene 304&Wallace Myrna O 305&Smith Irene 306&Maffett Andrew L 307&Franke Carolyn J AThompson Virginia M 308&Meredith Joanne K 309&Hynes Joseph A jr			
University av east to S Forest av1044Rollman Mary E 1054Sprentall Florence M Mrs11074Bibbins Lawrence W © 11094Magill Fannie E Mrs 1113 Apartments 14Roos Theodora F Mrs 24Wiederhoft Leo H © 34Fulton Douglas 4 Pitts Lionel C Church intersects1064Stirling Bernice C 1074Posclask Pauline S 1084Potter R J 1092Hileman Ralph A 11094Henrikson Florence R Mrs12074Rinker Geo C ARaymond John M Giebler Albert C ALemmens Lloyd J1094Rollman Mary E 1054Sprentall Florence M Mrs12074Rinker Geo C ARaymond John M Giebler Albert C ALemmens Lloyd J2014Rugert Rose M 2014Rugert Rose M 2010AGrismore Roger 204 Mirsky Wm 2054Schatz Esther E 2084Rinehart Constance O AWhite Janet F 2094Loughrin Therion O 2104McWilliams Robt O 3004Hubert Freda 3014Jungquist Hazel M 302 Sitter Carl E 3034Ware Tina D Mrs 3034Ware Tina D Mrs 3044Wallace Myrna O 3054Smith Irene 3064Maffett Andrew L 3074Franke Carolyn J AThompson Virginia M 3084Meredith Joanne K 3094Hynes Joseph A jr	WILLARD-From 700 East		
Forest av1054Sprentall Florence M11074Bibbins Lawrence W ©1054Sprentall Florence M11094Magill Fannie E Mrs1064Stirling Bernice C1113 Apartments1064Stirling Bernice C14Roos Theodora F Mrs1064Stirling Bernice C24Wiederhoft Leo H ©34Fulton Douglas4 Pitts Lionel C1094Hileman Ralph AChurch intersects1114Allen M Fay12074Rinker Geo C2004Cook Estelle MARaymond John M2014Rugert Rose MGiebler Albert C2034Grismore Roger2084Hanselman Geo ©204 Mirsky WmAThompson Danl C2054Schatz Esther E1212-144Frey Emerson A ©2064Murphy Emma C2134 Jackson Lucy A Mrs2084Rinehart Constance OAHughes Larry2094 Loughrin Therion ORickard Thos C3004Hubert Freda3014 Jungquist Hazel M302 Sitter Carl E3034Ware Tina D Mrs3044 Wallace Myrna O3054Smith Irene3054Smith Irene3054Smith Irene3054Smith Irene3054Smith Irene3054Smith Irene3054Smith Irene3054Smith Irene3054Smith Irene3054Smith Irene3054Meredith Joanne K3094Hynes Joseph A jr			
1107∆Bibbins Lawrence W ⊚ Mrs 1109∆Magill Fannie E Mrs 106∆Stirling Bernice C A 1113 Apartments 107∆Posclask Pauline S 107∆Posclask Pauline S 1∆Roos Theodora F Mrs 108∆Potter R J 108∆Potter R J 2∆Wiederhoft Leo H @ 3∆Fulton Douglas 109∠Hileman Ralph A 4 Pitts Lionel C Mrs Church intersects 111∆Allen M Fay 1207∆Rinker Geo C 200∆Cook Estelle M ∆Lemmens Lloyd J 201∆Rugert Rose M 1208∆Hanselman Geo © 204 Mirsky Wm ∆Lermens Lloyd J 205∆Schatz Esther E F 1211∆Carstens Mary A Mrs 206∆Murphy Emma C 207∆Paine Louise T Mrs 1212-14∆Frey Emerson A © 209∆Loughrin Therion O 200∆CokHubert Freda 301∆Jungquist Hazel M 1218∆Butsch Robt S 301∆Jungquist Hazel M 302 Sitter Carl E 303∆Ware Tina D Mrs 1221∆Zandstra Kath S Mrs 304∆Wallace Myrna O 305∆Smith Irene 306∆Mafett Andrew L 307∆Franke Carolyn J ∆Thompson Virginia M 308∆Meredith Joanne K 309∆Hynes Joseph A jr		105∆Sprentall Florence M	
 1113 Apartments 14Roos Theodora F Mrs 24 Wiederhoft Leo H ⊕ 34 Fulton Douglas 4 Pitts Lionel C Church intersects 1094 Hileman Ralph A 1094 Hileman Ralph A 1040 Henrikson Florence R 2004 Cook Estelle M 2014 Rugert Rose M 2			
1113 Apartments 1 ΔRoos Theodora F Mrs 2ΔWiederhoft Leo H © 3ΔFulton Douglas 4 Pitts Lionel C Church intersects109ΔPotter R J 109ΔHileman Ralph A 		106∆Stirling Bernice C	A
2ΔWiederhoft Leo H @ 3ΔFulton Douglas 4 Pitts Lionel C Church intersects109Δ Hileman Ralph A 110ΔHenrikson Florence R Mrs1207Δ Rinker Geo C ΔRaymond John M Giebler Albert C ΔLemmens Lloyd J110Δ Henrikson Florence R Mrs1208Δ Hanselman Geo @ ΔThompson Danl C201Δ Rugert Rose M 201Δ Mirsky Wm 205Δ Schatz Esther E 208Δ Rinehart Constance O ΔWhite Janet F 209Δ Loughrin Therion O 210Δ McWilliams Robt O 300Δ Hubert Freda 301Δ Jungquist Hazel M 302 Sitter Carl E 301Δ Jungquist Hazel M 3024 Wallace Myrna O 305Δ Smith Irene 306Δ Maffett Andrew L 307Δ Franke Carolyn J ΔThompson Virginia M 308Δ Meredith Joanne K 309Δ Hynes Joseph A jrThere a 309Δ Hynes Joseph A jr		107 Posclask Pauline S	
3Δ Fulton Douglas 4 Pitts Lionel C Church intersects110ΔHenrikson Florence R Mrs1207Δ Rinker Geo C ΔRaymond John M Giebler Albert C ΔLemmens Lloyd J110ΔHenrikson Florence R Mrs1208Δ Hanselman Geo © ΔThompson Danl C201ΔRugert Rose M 201ΔRugert Rose M 201ΔArugert Rose Rose M 201ΔArugert Rose		1084 Potter R J	
4 Pitts Lionel C Church intersects Mrs 1207ARinker Geo C ARaymond John M Giebler Albert C ALemmens Lloyd J 200∆Cook Estelle M 201∆Rugert Rose M 201∆Arase Rose M 201∆Rugert Rose M 201∆Rugert Rose M 201∆Rugert Rose M 201∆Arase M 201∆Rugert Rose M 201∆Rugert Ro	34Fulton Douglas	1104 Henrikson Flancas D	
Church intersects111∆Allen M Fay1207∆Rinker Geo C ∆Raymond John M Giebler Albert C ↓Lemmens Lloyd J200∆Cook Estelle M 201∆Rugert Rose M 201∆Cook Estelle M 201∆Rugert Rose M 201∆Cook Estelle M 201∆Rugert Rose M 201∆Cook Estelle M 201∆Rugert Rose M 201∆Allace State S1210Athompson Danl C 201∆Acrishor Robe M 201∆Acrishor Robe M 201∆Acrishor Robe M 201∆Acrishor Robe N 201∆Acrishor Robe N 200∆Cook Estelle M 201∆Acrishor Robe T 201∆Acrishor Robe T 201∆Acrishor Robe N 200∆Cook Estelle M 201∆Acrishor Robe T 201∆Acrishor Robe T 201∆Acrishor Robe N 201∆Acrishor Robe N 201∆Acrishor Robe N 201∆Acrishor Robe N 201∆Acrishor Robe N 201∆Acrishor Robe N 200∆Cook Estelle M 201∆Acrishor Robe T 201∆Acrishor Robe N 201∆Acrishor Robe			
1207∆Rinker Geo C 200∆Cook Estelle M ∆Raymond John M 201∆Rugert Rose M Giebler Albert C 202∆Boyle Bernice E ∆Lemmens Lloyd J 203∆Grismore Roger 1208∆Hanselman Geo © 204 Mirsky Wm ∆Thompson Danl C 205∆Schatz Esther E F 1211∆Carstens Mary A Mrs 206∆Murphy Emma C 207∆Paine Louise T Mrs 2121∠14∆Frey Emerson A © 209∆Loughrin Therion O 209∆Loughrin Therion O 213∠Jackson Lucy A Mrs 209∆Loughrin Therion O 209∆Loughrin Therion O 2117∆Berlow Nathan 209∆Loughrin Therion O 200∆MeWilliams Robt O ∆Ronis Benj 301∆Jungquist Hazel M 1218∆Butsch Robt S 304∆Wallace Myrna O 1223∆Schviteman Robt A © 305∆Smith Irene 306∆Maffett Andrew L 307∆Franke Carolyn J % 308∆Meredith Joanne K 309∆Hynes Joseph A jr 309∆Hynes Joseph A jr	Church intersects		
ARaymond John M Giebler Albert C ALemmens Lloyd J201A Rugert Rose M 202ABoyle Bernice E 203AGrismore Roger1208AHanselman Geo © AThompson Danl C203AGrismore Roger 204 Mirsky Wm 205ASchatz Esther EF1211ACarstens Mary A Mrs ASlager Robt206AMurphy Emma C 207APaine Louise T Mrs 208ARinehart Constance O AWhite Janet FF1212-14AFrey Emerson A © 12132Jackson Lucy A Mrs AHughes Larry Rickard Thos C ARonis Benj208ARinehart Constance O 2004Loughrin Therion O 210AMcWilliams Robt O 300AHubert Freda 301AJungquist Hazel M 302 Sitter Carl E 304AWallace Myrna O 305ASmith Irene 306AMaffett Andrew L 307AFranke Carolyn J AThompson Virginia M 308AMeredith Joanne K 309AHynes Joseph A jr201A Rugert Rose M 202ABoyle Bernice E 203AGrismore Roger 204 Mirsky Wm 205ASchatz Esther EF			
Giebler Albert C202ABoyle Bernice EALemmens Lloyd J203AGrismore Roger1208AHanselman Geo @204 Mirsky WmAThompson Danl C205ASchatz Esther E1211ACarstens Mary A Mrs206AMurphy Emma CASlager Robt207APaine Louise T Mrs1212-14AFrey Emerson A @208ARinehart Constance O1213AJackson Lucy A Mrs209ALoughrin Therion O2134Jackson Lucy A Mrs209ALoughrin Therion OAltughes Larry200AHubert FredaARonis Benj301AJungquist Hazel M1218AButsch Robt S302 Sitter Carl E1223ASchviteman Robt A @3044Wallace Myrna OS Forest av Inter- sects306AMaffett Andrew L307AFranke Carolyn JAThompson Virginia M308AMeredith Joanne K309AHynes Joseph A jr		201∆Rugert Rose M	
1208ΔHanselman Geo © 204 Mirsky Wm 205ΔSchatz Esther E F 1211ΔCarstens Mary A Mrs ΔSlager Robt 205ΔSchatz Esther E F 1211ΔCarstens Mary A Mrs ΔSlager Robt 205ΔSchatz Esther E F 1212-14ΔFrey Emerson A © 207ΔPaine Louise T Mrs 1212-14ΔFrey Emerson A © 209ΔLoughrin Therion O 1213ΔJackson Lucy A Mrs 209ΔLoughrin Therion O 1217ΔBerlow Nathan ΔHughes Larry ΔHughes Larry 200ΔHubert Freda ΔRonis Benj 301ΔJungquist Hazel M 1218ΔButsch Robt S 302 Sitter Carl E 1221ΔZandstra Kath S Mrs 304ΔWalace Myrna O 305ΔSmith Irene 306ΔMaffett Andrew L 307ΔFranke Carolyn J ΔThompson Virginia M 308ΔMeredith Joanne K 309ΔHynes Joseph A jr		202∆Boyle Bernice E	
AThompson Danl C 1211∆Carstens Mary A Mrs ASlager Robt 1212-14∆Frey Emerson A © 1213∠Jackson Lucy A Mrs 1213∠Jackson Lucy A Mrs 1217∆Berlow Nathan AHughes Larry Rickard Thos C ARonis Benj 1218∆Butsch Robt S 1221∠Zandstra Kath S Mrs 1223∆Schviteman Robt A © S Forest av Inter- sects TLLIAM E—From 400 S Main east to S State 205∆Schatz Esther E 206∆Murphy Emma C 207∆Paine Louise T Mrs 208∆Rinehart Constance O AWhite Janet F 209∆Loughrin Therion O 210∆McWilliams Robt O 300∆Hubert Freda 301∆Jungquist Hazel M 302 Sitter Carl E 306∆Maffett Andrew L 306∆Maffett Andrew L 306∆Meredith Joanne K 309∆Hynes Joseph A jr	ALEMMENS Lloyd J	203AGrismore Roger	
1211∆Carstens Mary A Mrs ∆Slager Robt 206∆Murphy Emma C 207∆Paine Louise T Mrs 208∆Rinehart Constance O ∆White Janet F 209∆Loughrin Therion O 209∆Loughrin Therion O 209∆Loughrin Therion O 210∆McWilliams Robt O 300∆Hubert Freda 301∆Jungquist Hazel M 302 Sitter Carl E 303∆Ware Tina D Mrs 304∆Wallace Myrna O S Forest av inter- sects 305∆Smith Irene 306∆Maffett Andrew L 307∆Franke Carolyn J ∆Thompson Virginia M 308∆Meredith Joanne K 309∆Hynes Joseph A jr 308∆Meredith Joanne K 309∆Hynes Joseph A jr	AThompson Darl C	204 Mirsky Wm	
	1211ACarstens Mary A Mrs		F
1212-14∆Frey Emerson A © 208∆Rinehart Constance O Tr 1213∠Jackson Lucy A Mrs ∆White Janet F ∆White Janet F 1217∆Berlow Nathan ∆U9∆Loughrin Therion O ∆00∆Hubert Freda ∆Hughes Larry 301∆Jungquist Hazel M 301∆Jungquist Hazel M 1218∆Butsch Robt S 301∆Jungquist Hazel M 1221∆Zandstra Kath S Mrs 303∆Ware Tina D Mrs 1223∆Schviteman Robt A © 304∆Wallace Myrna O S Forest av inter-sects 306∆Maffett Andrew L 307∆Franke Carolyn J ∆Thompson Virginia M 308∆Meredith Joanne K 309∆Hynes Joseph A jr	4Slager Robt	2002 Mutphy Emma C 207A Paine Louise T Mar	
12134 Jackson Lucy A Mrs ∆White Janet F 12174 Berlow Nathan 2094 Loughrin Therion O ∆Hughes Larry 2104 McWilliams Robt O ∆Ronis Benj 3014 Jungquist Hazel M 12184 Butsch Robt S 302 Sitter Carl E 12214 Zandstra Kath S Mrs 3034 Ware Tina D Mrs 12234 Schviteman Robt A ⊚ 3044 Wallace Myrna O S Forest av inter- 3064 Malfett Andrew L 3074 Franke Carolyn J 4Thompson Virginia M 3084 Meredith Joanne K 3094 Hynes Joseph A jr	1212-14∆Frey Emerson A ⊚	208ARinehart Constance O	Ŧ
1217 ΔBerlow Nathan 209 Δ Loughrin Therion O ΔHughes Larry 210 Δ McWilliams Robt O Rickard Thos C 300 Δ Hubert Freda ΔRonis Benj 301 Δ Jungquist Hazel M 1218 Δ Butsch Robt S 302 Sitter Carl E 1221 Δ Zandstra Kath S Mrs 303 Δ Ware Tina D Mrs 1223 Δ Schviteman Robt A © 304 Δ Wallace Myrna O S Forest av inter- 306 Δ Maffett Andrew L 307 Δ Franke Carolyn J Δ Thompson Virginia M 308 Δ Meredith Joanne K 309 Δ Hynes Joseph A jr	12134 Jackson Lucy A Mrs	AWhite Janet F	11
AHugnes Larry 2104 McWilliams Robt O Rickard Thos C 3004 Hubert Freda ARonis Benj 3014 Jungquist Hazel M 12184 Butsch Robt S 302 Sitter Carl E 12214 Zandstra Kath S Mrs 3034 Wallace Myrna O 12234 Schviteman Robt A © 3054 Smith Irene S Forest av inter- 3064 Malfett Andrew L 3074 Franke Carolyn J 4Thompson Virginia M 3084 Meredith Joanne K 3094 Hynes Joseph A jr	1217 Berlow Nathan		1
		210AMcWilliams Robt O	1
1218∆Butsch Robt S 302 Sitter Carl E 1221∆Zandstra Kath S Mrs 303∆Ware Tina D Mrs 1223∆Schviteman Robt A © 304∆Wallace Myrna O S Forest av inter- sects 306∆Maffett Andrew L 307∆Franke Carolyn J ∆Thompson Virginia M 8 308∆Meredith Joanne K 309∆Hynes Joseph A jr 309∆Hynes Joseph A jr		300∆Hubert Freda	1
1221↓Zandstra Kath S Mrs 303↓Ware Tina D Mrs 1223↓Schviteman Robt A © 304↓Wallace Myrna O S Forest av inter- sects 305↓Smith Irene 306↓Maffett Andrew L 307↓Franke Carolyn J AThompson Virginia M 308↓Meredith Joanne K Main east to S State 309↓Hynes Joseph A jr		301 A Jungquist Hazel M	
1223∆Schviteman Robt A © 304∆Wallace Myrna O S Forest av inter- sects 305∆Smith Irene 306∆Maffett Andrew L 307∆Franke Carolyn J ∆Thompson Virginia M 308∆Meredith Joanne K Main east to S State 309∆Hynes Joseph A jr		302 Sitter Carl E	11
S Forest av inter- sects3054Smith Irene 3064Maffett Andrew L 3074Franke Carolyn J 4Thompson Virginia M 3084Meredith Joanne K 3094Hynes Joseph A jr		304AWallana Mars	11
sects306A Maffett Andrew L3074 Franke Carolyn JA Thompson Virginia M3084 Meredith Joanne K3094 Hynes Joseph A jr			11
8 3074 Franke Carolyn J 4 AThompson Virginia M 3084 Meredith Joanne K 3094 Hynes Joseph A jr			11
7ILLIAM E-From 400 S 308A Meredith Joanne K Main east to S State 309A Hynes Joseph A jr		3074Franke Carolyn J	11
ILLIAM E-From 400 S 3084 Meredith Joanne K Main east to S State 3094 Hynes Joseph A jr	8	∆Thompson Virginia M	
Main east to S State 309AHynes Joseph A jr	ILLIAM E-From 400 S	308∆Meredith Joanne K	11
	Main east to S State	309∆Hynes Joseph A jr	
VMALITH DADAR THUAVA	VMOUTH DODO		N/ [

Cross Street

-

Source Polk's City Directory

S MAIN ST 1951

cio 226∆Cunningham Drug
Stores Inc
Liberty intersects
secor Hutzel Bldg
(For occupants see 106
E Liberty) 3004Behnke Furn Co dlrs
301 AHutzel C J Shops The
women's wear
302∆Stadel & Sons mens clo
303 Card & Camera Shop
photo supplies
304∆Seyfried Jewelers 305∆Miller Pharmacy
drugs
305 ¹ / ₂ Reorganized Church
of Jesus Christ of Latter Day
Saints
306-10∆Kline's Dept Store
307A Mayflower Cafe restr 309A Staeb & Day men's clo
AGanzhorn Edwin C
phys
∆County Coroners 311∆Muehlig & Lamphear
hdw
312 Sears Roebuck & Co
dept store 315∆Muehlig Bertha E ©
318 Nagler's Furs
320 Wuerth Arcade Bidg
∆Wuerth Theatre bsmt Sunday Wm D barber
Rooms:
1 Vacant
2-3∆Knauf Edmund A
jwlr 4 Vacant
20AWuerth and Orpheum
Theatre (ofc) 21-22 Vacant
23-32 French Ruth real
est
26-29∆A A Real Estate Co & ins
30 Vacant
31 Smith S Allen tailor
33-34-35∆Talbot Hampton V photog
Street continued
321 Whitaker Building
Rooms: 201-03∆Grostic John F
chiro
∆Westfall Hollys K
chiro

Cross Street

<u>Source</u>

Polk's City Directory

S MAIN ST 1951

IU-12 DIOURS DIGG., 201-200 L. MAIN S-Contd 203-04 Crowley Studio photogs 206-08 Mutual Benefit Health & Accdt Assn ∆United Benefit Life Ins ∆Wilson E H Agcy ins 209A Maccabees Life Ins 210 Vacant 213 Beek James R lwyr 214 Vacant 215∆Wilson E H Agcy **∆Mutual Benefit Health** & Accdt Assn AUnited Benefit Life Ins 216-18 Vacant 219APhysicists Research Co (genl offices) 301-03 Vacant Street continued 322-24∆Fiegel's men's clo 325∆Grinnell Bros Music Home 326 Orpheum Theatre 327 Wilkinson Luggage Shop leather gds 328 White Spot restr 328 Nicholson Sue 328 ABennett Raymond 329AState Auto Licence Bureau ∆Fairway Lodge Inc (ofc) ∆Hobbs Wendell N and Edw W Schmidt real est ADobson Ins Agey 330 Apartments 1ANichols Robt H 2ABurnham Clifford 3ABuchanan Philip 4∆Pierce Richd A Street continued 331 AStofflet's Inc radios 333 Panayotides John shoe repr 334 A Ted's Snappy Serv restr 335 Aero Radio Sls & Serv 337 Pittsburgh Plate Glass Co 338AElks Temple AAnn Arbor Lodge No 325 (BPOE) 3394Christian Science **Reading Room** 341ANolting Paul Florist 343 Wagner Building Rooms: 200 Krutsch Max P tailor 201-10∆Physicists Research Co (plant and laby) 211 Bogema Richd D Street continued 344 Vacant 345 Vacant 347 Quality Bakery 349 Kokinakes Christ J shoe repr 353 Municipal Parking Lot 8 401-03∆Detroit Edison Co 402∆Jones Super Serv filling sta 410∆Haller Elsa L ©

413 Detroit Edison Co (engineering) 416△Nixon Lewis @ used cars 423∆Staebler Magdalene 424 Burd Mary Mrs Sprentall's Serv fill sta 427&Fitzgeral-Jordan Inc used cars 428 No Return 431∆Faber Harold C filling sta Packard begins 434∆Leslie Jessie M Mrs 436∆Elder Lawrence ∆Alt Glenn 440AGates Amelia C Mrs @ 446∆Hutzel Mtr Sls used cars W Jefferson begins 502AAA Tire Co dlrs 504 Naylor Mtr Sls Co Inc (used car lot) 512&Letterart Shop The printers 512 Sprague Frank A @ 517-21AIdeal Auto Body Shop auto reprg ARice Paul I neon signs 518 Carlson Howard A 523AHollaway Fred E 524AGill Lumber Co 525&Buckles Wm J Fahrner Clyde A 529AA & L Battery & Elec 533 Miller's Dairy Farm Store AARR Crosses 544 Engelhardt John @ 545AWholesale Distrs Co lbr whol 548∆Koken Paul @ lwyr Koken Lucille Mrs beauty shop 5524Perakis Nicholas A 556∆Rowe Andrew A ⊚ 560∆Ryan Pauline Mrs @ 563∆Cook Floyd G filling sta 564 Stoll Bicycle Mtr Sls **AKiddie Korner toys &** games 600∆Yates Drug Store 601 ANash Texaco Garage filling sta 602 Van's Self Serve Mkt gros 604&Baker Kath Mrs @ 606 Ivory's Photo photogs 6154A A Coca-Cola Btlg Co whse 6174Kauffman Raymond 618 General Electrical Shop contrs 624 Fox Tent & Awning Co 626 Vacant 627-29AKyer Model Lndry 6334A A Co-Operative Soc Inc fill sta 634∆Hogan Frank M jr © ∆Hitt Claude 635-37AA A Co-Operative Soc Inc gro meats and coal ∆A A Co-Operative Credit Union

_

Source

Polk's City Directory

E WILLIAM ST 1947

WILLARD—Contd Rawson Apts—Contd	3374Hinz Martha L Mrs @ 3404Wuerth Martha B Mrs @
3 Wright Bernard J 4AHunter Irving B	10 S Division intersects
1117¢Corman Saml R Church Intersects 1207¢Whitaker Wayne L ©	410&Willemin Ernest G @ civil eng 411 Morrow Max E @
1208 Hanselman Jacob 1211 AMullett Jonas L @	412AMcCaslin Henrietta ASmith Calvin D
1212 Spear Maurice R 1213AJackson Lucy Mrs 1214APhiDelta Theta Annex	414 Veterans Cab Co 415 Students (U of M) Thompson Intersects
12174 Hamilton Marvin jr 12184 Qakes Frank W 12214 Miura Geo G ()	ne cor StMary's Chapel for Cath- olle Students
S Forest av intersects	500 Williams Apartments Apartments:
8 WILLIAM E-From 400 S Main	14Wilner Julian P 24Dangel Nina M 34Roche Agnes
east to S State 114\Deer Depot The retail S 4th av intersects	4ANorton Hugh Z 5ALavinson Harold M
212 Benzin Marie E Benzin Hanna J drsmkr	6 Lo Pershing 7 Walsh Margt M 8AEldersveld Wilma
214 Beck Arth E 215 Brandt Walter M Rev S 5th av Intersects	Street continued 508-12 Chadwick Block
3084Balhoff Ivan S 310 Bolin Cleatis	5084Lyon & Healy music dlrs 5081/2 Wehrman Ethel
314ASpence Dean A @ 315APowers Grace	ÁWallace Myrna O 5104Campus Bike Shop bicycles 510½ Royster Franklin H
Powers Day & Boarding Nursery School 318 Alix Phillys J L O	512&Cottage Restr 512% ALeGrand Leon L Nowak Jos J
Hamilton pi begins 210AWilliam St Grocery	513 Apartments bsmt Stabler Geo 12Seifert Ernest
AWIIson Basil H rear Geary Elzora G Mrs 3234Klaphaak & Son uphol	1 Seifert Ernest 2 Dawson Eliz H 3 Mellencamp Robt E
Gates David 327 Apartments	4 Murphy Henry G
1 Johnson Harold A 2 Kienlen Nicholas E 3&Titus Helen M	514-162Gold Bond Cleaners clo clnrs 515 Gold Bond Cleaners (br)
4 Leslie Wm R 5 Gauss David W	517 White Spot Restr 518 ATabor Norman R @
64Vogan Roy E Street continued 328 Yost Arth E	519 Knights of Columbus Hall AKnights of Columbus Council No 587
3314Thayer Insurance Agency 3324Washtenaw Apts The Anartments :	519b Betke Benj confr 520 Cairns Paul E
96 Martin Mildred 97 Thomas Kath H	Maynard intersects 600 ABusch Hi Speed Service fill- ing sta
98 Ward John 990Paradise Nat A 100 Hillman Douglas	601 AArtway Cleaners cio clnrs 603 ASearles Volney A elec contr
101 AEschelbach Albert C mgr 102 ABallard Rose L Mrs	603½ Brown Jessie I Mrs Williams Nancy E Mrs 6074White Market The gro and
163 Cox Geo 104 Albin Frank J 105 ACline Marjorie	meats 6084Pilgrim Hall 4First Congregational Church
106 Sterling Bernice 107 Thompson Kath 1084Howarth Viola K Mrs	and office ABeauchamp Edw R
109 Brandstetter Otie 110AHenrikson Florence Mrs	609AJones Realty Co ALake Huron Cabin Co real est
111 Day Margt 200 Ames Ada D Mrs 2014Rugert Rose M	Alones Higgins Lake Cabin Co real est
202 Snyder Ruth 2034Davis Hanna 204 Perry Everette	Jones Frank 609½ Apartments 14Bennetti Julius M
2054 Good Bobt	24Davis John W 34Sidebottom Reva D
206 Lowery Mabel 207 Ebach Edw E 208AWolfe H M	44Helms Clara Mrs 54Birchfield Jas Street continued
209 Sherman Grace A Mrs 2104 Alin Jos 300 Huston Freeman	6114College Shoe Repair Shop 6134Tinker & Co tailors 615 Vacant
301 Schatz Esther 302ASitter Carl E 303AWare Tina D Mrs 304 Allen Lucius E	615 Vacant 6174Varsity Barber Sbop 6194Fashionable Tailors
304 Allen Lucius E ASprentall Florence 305 Whaley Loreen	621AHamilton Business College AHamilton Letter Shop
305 Whaley Loreen 306 Howarth Jas E 3074Thornburg Eliz	S State intersects
308ANeedle Jules S 309AOstafin Peter	WILLIAM WFrom 400 S Main west to 4th 104 Vacant
3104Smith Irene ADeFur Esther M Street continued	108 ABassett Louis APriddy Willard L 113 AFeiner John M ©
3034Gross Clara R @	113¢Feiner John M (0)

Target Street Cross Street Source Polk's City Directory S MAIN ST 1947 MAIN S-From Huron south beyond Golf View lane (dividing line for east and west streets) sw cor Ann Arbor Trust Bidg Ann Arbor Trust Co (For office locations see W Huron) 101-054Ann Arbor Bank **AAnn Arbor** Clearing House Assn Am Institute of Banking Washtenaw County Chapter) 106 Peck's Drug Store 2d flAHousehold Finance Corp loans 108AR & S Shoe Store 109-11^APreketes Ann Arbor Sugar Bowl confrs and restr 110 Merit Shoe Co Inc 112AMayer-Schairer Co office supplies and printers 113AAnn Arbor Cut Rate Store men's furngs 1131/2 Vacant 114 Kinney G R Co Inc shoes 115AWalk-Over Shop The shoes 115¹⁶ Lamba Chi Omega Club 1160 Mavfair Shop women's wear



Cross Street

Source

Polk's City Directory

S MAIN ST 1947

MAIN S—Contd 117AShoe Box The shoes 11742AModern Beauty Shop AModern Beauty Sch 118AMuir's Cut Rate Drugs 1194Rabideau-Harris men's clo 11942 Dettling Alf F tallor 120-22AWoolworth F W Co and 10c store Co '5 and 10c store and for store 1214Mast's Vitality Shoes 124AGoodyear Wm & Co Inc dept-store 125-27 Stato Savings Bank Bidg AState Savings Bank (For other occupants see 103 E Washington) 126AMuehlig Bertha E dry gds Washington intersects 200-02AKresge's S S Co 25c to \$1 Store 200-06 Kresge Bldg Rooms : 1-2-3ATremmel Co real est and ins Ann Arbor Hills Co real est 44Roth Home Prod Co store windows ΔRoth Constr Co contrs 5-6ΔArchitectural Studios archts 6ACook Harry dentist 7AVanity Beauty Shop Vacant 94Boy Scouts of Am Washte-naw Livingston Council Street continuod 201-05 First Nationsi Bidg bsmt Gold Mirrow Beauty Shop Rooms : 2d flAMichigan Bell Tel Co (dist traffic office, plant dept; coml dept) US Internal Revenue 212 Peirsol T R & Co real est and ins 301-024Burton Fred Abstract Co 301-024 Burton Fred Abstract Co 303ASchumacher Wm E phys 304AChapman Jas L optometrist 305-06ACook Walter J dentist 307ADraper Merrell H dentist 308 Vacant 308 Vacant S09AParnell Christopher hosp constn consultant 310-114Equitable Life Assurance Society of the US 3124Kelly Jas O lawyer 3134Frisinger Max R genl contr 315-194Johnston Optical Co 401-034Sergeant F A Co The real est AAetna Affiliated Companies ins 404AFinlayson John D ins AMassachusetts Mutual Life AMASSACHUSETS Multur Life Ins Co 405AWright Corwin R dentist ABeck Heinz O dentist 406-07ABassow Paul H phys 408-10ABarr Fralick & Falls Drs phys and surgeons ABarr Albert S phys AFralick F Bruce phys AFralick F Bruce phys AFralis Harold F phys ΔFalls Harold F phys 411-12ΔMichigan Hospital Service ΔBlue Cross Hospital Service 415-16ΔLane 'Victor H ir lawyer 417-19ΔLichty Dorman E phys 501-02ΔPeterson Victor W chiro 503ΔFisher Leonard P dentist 504ΔUSA OPA (Rent Control) 505-06ΔHartsook Jos T dentist 507-08ΔBlue Ross J dentist 507-08ΔBlue Ross J dentist 507-08ΔBlue Ross J dentist 507-10ΔA A Public Health Nursing Assn 511-12ΔWile Udo J dermatologist 513-14 Vacant 513-14 Vacant 516-17 Western Adj & Insp Co 518-19 A Federal Deposit ins Corp 601 Vacant

602AAget-Detroit Co dust collectors AHard & Co food process Alard & Co food process machy Alard Alf B Co adv 603AFarley Roth M real est APack Sani ins ALewis Floyd F ins 604-05AStoll Irwin E ins AEquitable Life Assur Soc of the US Accuitable Life Assur Soc of

 ΔChristman-Stoll Agency ins

 ΔChristman-Stoll Agency ins

 Ann Arbor Rifle Club

 Christman Lewis G lawyer

 6364Mull Fredk M CSP

 701-02ΔDimock Ralph H dentist

 7034Citizens Mutual Auto Ins Co

 ΔSchehan Ins Agency

 704ΔButter Ins Agency

 705ΔService Bureau The collns

 706ΔChamberlain Co of America

 storm window mfrs

 801-02ΔFurstenberg Albert C phys

 ΔMaxweli Jas H phys

 901-03ΔEarhart Foundation

 904ΔKennedy Jas A lawyer

 ΔDobson John S lawyer

 905 Vacant

 AChristman-Stoll Agency ins 905 Vacant 1001-04 ABlashfield Albert E lawyer ΔHooper & Blashfield lawyors ΔHooper Jas C lawyer 1005-08ΔAndrews-White Co real est Andrews Louis C jr lawyer Street continued 2014Hogan Hayes Furs Inc 204-064Kresge S S Co 5 and 10c store 2054Stadel & Sons men's wear 2074Thompson's Soda Grill & Restr 2d flQA A Beauty Shop Haase Eliz 208ASchlanderer & Sons jwlrs 209AHaarer & Goety men's clo 210AWanty & Reule sboes 211ACornell Dept Store ACornell G E and L A real 212 Linda Lee Shop women's wear 2134Cahow Drug Co Carbeck Erwin B confr 2134/ Philip Hector E tailor 214 Vacant 215 Thom McAn Shoe Store 215a 2d floGates Neif A phys 2d floTeed R Wailace phys 2d fiATeed R Wallace phys
3d fi Vacant
216 Vacant store
2d fi Vacant store
2d fi Vacant store
2d fi Vacant women's wear
Gainey Mildred Mrs mlnr Ann Arbor Hosiery
217a 2d fiAA A Clinical Laby
3d fi Vacant
219ASchiller's Millinery
220AArneid & Co jwlrs
221AKay-Jay Shop women's clo
223ADeFries Art Store
224ADixie Shops Inc women's an 2244Dixie Shops Inc women's and men's clo 2264Cunningham Drug Stores Inc iberty intersects se cor Hutzel Bldg Ge cor Hutzei Blag (For occupants see 108 E Liberty) 300 ABehnke Furn Co dlrs AWhite Sewing Mach Sis & Service 3014Hutzel C J Shops The women's wear 3024LaCasa Candy Kltchen 3034Card & Camera Shop photo sumplies 304 Sevfried Jewelers 3052 Mummery ArthE drugs 3054 Meorganized Church of Jesus Christ of Latter Day Saints 309.10ANUne's Dept Store 307AMayflower Cafe restr 3071/2 Vacant

309AStaeb & Day men's clo AGanzhorn Edwin C phys ACounty Coroners 311AMuehlig & Lanphear hdw 312-16ASears Roebuck & Co dept store 315¢Muehlig Bertha E @ 318¢Nagler's Furs 320 Wuerth Arcade Bldg Gansle Albert tailor AWuerth Theatre bsint Sunday Wm D barber Rooms: 1 Vacant 2-34Knauf Edmund A jwir 4 Vacant 20 Weurth and Orpheum Theatre (ofc) 21-22 Terrace Garden Dancing Studios Studios Payne Geo C 23AGreiner Albert B Co real est and ins 26-294Barnard & Norcross ius AA A Real Estate Co 30 Vacant 31 Smith S Allen tailor 34-354Stevens Studio photog 4Grand Lodge of Mich (KofP) Street continued 321 Whitaker Building Rooms nooms: 201-03AGrostic John F chiro AWestfall H K chiro 204ACrowley Studio photogs 206-08AMutual Benefit Health & Accdt Assn AUnited Benefit Life Ins Co 2094Maccabees Life Ins 2104Walters & Wilson Agency ins 213 ABeek Jas R lawyer 214-15 AHome Realty Co real est bldg contrs 216-18 Vacant 219 APhysicists Research Co (genl offices) 301-03 Vacant itreet continue Street continued 322-24AFlegel's men's clo 325AGrinnell Bros Music House 326AOrpheum Theatre 327AWilkinson Frank W leather gds 328AHill Billy Lunch restr AFarmer Audrey M 329ADobson Russell T jr ins AState Auto License Bureau AGeneral Insurance Agency ABaumgardner Henry C ins Fairchild Nathan acct

 ΔGaglis Wm N

 331ΔStofflet's radios

 333 Panayotides John shoe repr

 334ΔPrappas Geo restr

 335ΔAero Radio Sales & Service

 337ΔPittsburgh Plate Glass Co

 338ΔElks Temple

 ΔAnn Arbor Lodge No 325

 (BPOE)

 339ΔNut & Nibble Shop contrs

 341ΔNolting Paul Florist

 242 Wanner Building

 343 Wagner Building Rooms : 200 Krutsch Max P tailor 201-104Physicists Research Co (plant and laby) Street continued 344AA A Radio Cab Co ARadlo Cab Co Brown Edgar R 3454 Vogel Bros meats 3474 Quality Hakery 349 Kokinakes Christ J shoe 353AMInniss Mary R chlropodist **ASamborski** Anna Mrs

Cross Street

Source Polk's City Directory

S MAIN ST 1947

MAIN S-Contd 8 401-03^{AD}etroit Edison Co 4024Jones Super Service filling sta 410 AHaller Elsa L 413AMichigan Chandelier Co 4164 Nixon Lewis () used cars 419 Johnston Lawrence E **Aspell** Thos 423 Staebler Magdalene Mrs @ 424AStaebler-Kempf Tire Service dirs Wietzsch Herman filling sta AWhizzer Motor Sales Co of Mich Inc. AStoll Bicycle Motor Sales Burd Geo M 427 Vacant 428 Henning Eldridge Bussell Floyd E Gilmore Ray Heller Morris W 431 Faber Harold C Sinclair Products Packard begins 434ALeslie Jessie M Mrs 🔘 436 Duckworth Gene W 1404Gates Amelia C Mrs O 446 Hutzel Motor Sales used cars Korten Chauncey F artist W Jefferson begins 502AC & J Tire Service dlrs 504 Schlanderer Louise () 512 Vacant 517Aldeal Auto Body Shop ARice Paul signs 518 Lewis Rachel A Mrs O 521 AFuller's Heating & Air conditioning Engineers 523AHollaway Fred E ③ 524 Gill Lumber Co 525 James Arth W 529AA & L Battery & Electric Service 533AMiller's Dairy Farm Store 1430Wholesale Distributors lbr AARR crosses 544 Engelhardt John 🔘 5484Koken Paui @ lawyer Koken Lucille Mrs beauty shup 5524Davidson Kenneth D 556QRowe Andrew A O 560ARyan Pauline Mrs 🔘 563AStuhlmann Chauncey F filling sta 564 Huffman Lawrence Madison Intersects annakalandar's Drug Stare

<u>Source</u>

Polk's City Directory

E WILLIAM ST 1942

O PUICSU AV MICISCUS WILLIAM E—From 347 S Main east to S State, 3 south of E Huron 114^ABeer Depot The retail S Fourth av intersects 212^ABenzin Marie E © Benzin Hanna J drsmkr 214^ACurrie Geo H 215^AYoder Henry O Rev S Fifth av intersects 308^AWahr J Chas © S Fifth av i 3084Wahr J Chas © 3104Nelson Edwin T © Beer Kenneth 3144Jewell Mary A Mrs 4Mitchell Harry 3154Powers Grace day nursery 3184Oswald Harris Hamilton I Hamilton pl begins 3194William Street Grocery Constantine John © 319½ Wehner Edw H 3234 Kiaphaak & Son uphol 327 Apartments 1^ABooker H Bighman 2^ASiemens Adolph 3^ATitus Helen 4 Hinchey Clarence E 5^ADale Helen 60Cabhaun Welter 64Calhoun Walter Street continued 328 Austin League House Smith Ada B Mrs 331^AAshley Agency Inc The ins Am Automobile Ins Co ^AKeeney Iola B Mrs real est 3324Washtenaw Apts The Apartments: 9 Drouyor Wendell P mgr
97 Bark Betty
98⁴Frick Louis J
99⁴Tervo Walter P
100⁴Olmstead Frank R
101 Pierce Lillian W Mrs
102 Scofield Gerard M
103⁴Waterman Marilla Mrs 1034Waterman Marilla Mrs 104-Gleason Helen 105-Cline Marjorie 106-Baur Della R 1074-Posiack Pauline 1084-Howarth Viola K Mrs 1094-Derson H F 1094Anderson H F 1104Emerson Herbert W 1104Emerson Herbert W 2004Stumpf Norman H 201 Hoggs Walter 2024Rogers Lula M 2034Howland Russell S 2044Pace Jeffries 205 Ritter Harriett 206 Slatmyer Karel R jr 2074Paine Louise T Mrs 2084O'Rourke Paul V 209 Sherman Grace A M 209 Sherman Grace A Mrs 209 Sherman Grace A 210 Helm Fred P 300⁴Hamacher Floyd 301⁴McDowell C Blake 302 Sitter Carl 303⁴Lyons Dorothy 30⁴⁴Tilford John E jr 305 Vagner Robt S 306 Chase Harrison 307⁴Jarvis Garth L 308⁴Kamp Robt A jr 3084Kamp Robt A jr 309 Blower Paul E 3104DeFur Esther M Street continued 333⁴Gross Clara R © 337⁴Hinz Martha L Mrs © 340⁴Wuerth J Fred © S Division intersects 410¢Willemin Ernest G ⊚ 411¢Jobey Tressa W Mrs ⊚



Cross Street

<u>Source</u>

Polk's City Directory

S MAIN ST 1942

(1942) R. L. POLK & CO.'S 458 1001-04^AHooper & Hooper lawyers Hooper Albert W lawyer and Circuit Court comnr MAIN S-Contd 126^AMuehlig Bertha E dry gds Washington intersects 200-02^AKresge S S Co 25c to 1 Store Amich Mutual Liability Co 1005-08^AStivers Frank A lawyer 200-06 Kresge Bldg シュージンでのない 1005-08AStivers Frank A lawyer
Street continued
2014-Hogan-Hayes Furs Inc
204-06AKresge S S Co 5 and 10c store
205AStadel & Walker men's wear
207ARyerson Food Shop restr
20 fhDeLux Window Shade Co
AOffice Equipment Service Co
Sortor R Cyrel mus tchr
208ASchlanderer & Sons jwlrs
2094Lindenschmitt-Apfel Co men's clo
210AZiefle & Nissle shoes
211AMasten & Chase men's clo
2134Cahow Drug Co
2134Philp Hector E tailor
214ACunningham Drug Stores Inc
215 Thom McAn Shoe Store
2d fl Vacant
216-24 Vacant store
2d flAMack Christian Ins Agency
2174Kessel's Fashion Shop women's wear Rooms: 1-2 Vacant 3-4^Cook Harry dentist Street continued 5-6 Vacant 74Vanity Beauty Shop 8-9^ATremmel Co ins and real est ^AA A Hills Co real est Street continued 201-05 First Natl Bldg bsmt^Gold Mirror Beauty Shop The Rooms 200 Vacant 2014Provident Mutual Life Ins Co AConlin Francis J ins 202-034Service Bureau The collrs 204-05 Vacant 206 Vacant 2074Ramsay-Canfield Inc printers 301-02 Vacant 303⁴Noble-Grandmont Corp genl contrs 3044Chapman Jas L optometrist 305-064Cook Walter J dentist 307-09 Vacant 307-09 Vacant
310 Vacant
311-12&Payne & Mellott lawyers
AKelly Jas O
AMellott John B lawyer
Apayne Jay H lawyer
Mounteer H G tax consultant 217⁴Kessel's Fashion Shop women's 2d fl Vacant 2d fl Vacant 3d fl Vacant 2194Schiller's Millinery 2204Arnold & Co jwlrs 2214Kay-Jay Shop women's clo 2234DeFries Art Store Liberty intersects 313⁴Burton Fred Abstract Co 315-194Johnston Optical Co
 401-03 Sergeant F A Co real est Aetna Affiliated Companies ins
 404AFinlayson John D ins (For occupants see 106 E Liberty) 300-044Koch & Henne furn 301 Hutzel C J Shops The women's AMassachusetts Mutual Life Ins Co wear 405 Vacant 3024LaCasa Candy Kitchen 3034Cornell Dept Store Cornell G E & L A real est and ins 406-074Bassow Paul H phys 408-104Barr & Fralick oculists 411-12 Vacant 415-16ALane Victor H jr lawyer 417-19ALichty Dorman E phys 501-02APeterson Victor U chiropractor 503AFisher Leonard P dentist AHeld Harold W dentist 304 Seyfried Jewelers 3054 Mummery Arth E drugs 3054 Meorganized Church of Jesus Christ of Latter Day Saints 306-104 Kline's Dept Store 3074Moore Maytag Co electrical appli-5044Ohio State Life Ins Co 4VandeWalker Hugh E ins National Foundation for Infantile ances 307½ Vacant 3094Staeb & Day men's clo 4Ganzhorn Edwin C phys Paralysis AGanzhorn Edwin C phys AGanzhorn Edwin C phys AHagerman Geo W phys Meyers Wm 311^Muehlig & Lanphear hdw 312-16^Sears Roebuck & Co 315^Muehlig Bertha E 318^Nagler's Exclusive Furs 319^Starbuck's College Inn restr 320 Wurth Arcade Bldg 505-064Failing Jos H phys 507-084Thieme E Thurston phys 509-104Teed R Wallace phys 511-124Wile Udo J phys 4Curtis Arth C dermatologist 513-14 Vacant 516-174Western Adj & Insp Co 518-194Associates Discount Corp 601 Vacant 6024Mich Dist of Kiwanis Inter-national Rooms: 6024Blue Ross J chiropodist 1 Saxton's shoes 3^ACross Frank H jwlr 4 Cross Frank H confr 20^AWuerth and Orpheum Theatre 604-05^AStoll Irwin E ins ^AEquitable Life Assurance Society of the U S AChristman-Stoll Agency ins AChristman Lewis G lawyer AWashtenong Memorial Park Ceme-tery Assn (office) (office) 21-22 Terrace Garden Dancing Studios Payne Geo C 23 Cook Virginia mlnr 23-2006 Virginia minr 26-294 Barnard Earl S real est Barnard Hts Sub Div (office) 4 Barnard & Norcross ins 304 Wuerth J Fred real est 31 Smith S Allen tailor 328-354 Grand Lodge of Mich (KofP) 606 Vacant 701-024Dimock Ralph H dentist 7034Citizens Mutual Auto Ins Co AShehan Ins Agency 704⁴Butler Ins Agency 705-06 Vacant 801-02^AFurstenberg Albert C phys Street continued 4Maxwell Jas H phys 321 Whitker Building 901-03⁴Household Finance Corp Rooms 201-03⁴Grostic John F chiropractor 904⁴Underwriters Adjusting Co 905⁴Fry & Kasurin archts 204⁴Crowley Studio photogs



Cross Street

-

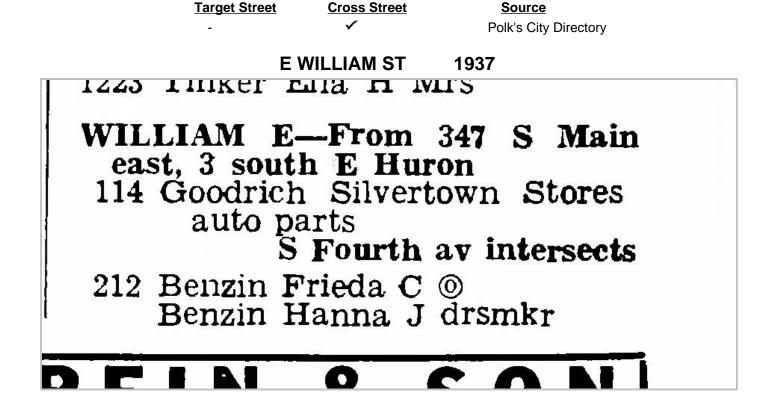
<u>Source</u>

Polk's City Directory

S MAIN ST 1942

	1342
ANN ARBOR DIRECTORY C	F HOUSEHOLDERS (1942) 459
206-084Farley Ruth M Mrs real est and	544 Engelhardt Flora A Mrs ©
ins	548 Vacant 552 Vacant
209-10 Siefert Christine E mus tchr 213 Spaulding Arnold L tailor	5564Rowe Pauline Mrs [©]
214-154Bobby's Beauty Salon	5604Ryan Pauline Mrs @
216-184 Treadgold Albert N phys	563AStuhlmann Chauncey F filling sta 564APrice Wm T jr
219 Vacant 301-03 Vacant	DeMarco Robt
Street continued	Madison intersects
322-24¢Fiegel's men's clothing	600∆Kolander's Drug Store 601⊅Cities Service Oil Co
3254Grinnell Bros Music House 3264Orpheum Theatre	ADunlap Super Service filling sta
3274Wilkinson Frank W leather gds	Heselschwerdt Albert B 6024Van's Market gros
3284Hill Billy Hamburger Shop restr 4Farmer Audrey M	604 Baker Caleb J
3294Dobson Russell T jr ins	6064 Pardon Oscar E gros and meats 6154 Michigan Interstate Motor Freight
AState Auto License Bureau ASaunders Win J real est and ins	Inc trucking
330 Vacant	617 Thompson Wallace O 6184General Electrical Shop
331 ^A Stofflet's radios 333 Panayotides John shoe repr	4 Kleem eier Robt W
334 Joe's Snappy Service restr	624 ^A Fox Tent & Awning Co
3354Purchase Radio & Camera Shop	626 Hogan Babetta C Mrs © 627-294 Kyer Laundry Co
3374Henne Walter D Paint & Wall Paper Co	633 A A Co-Operative Society Inc fill
Paper Co 338AElks Temple	sta 6344Hogan Frank M jr ©
Ann Arbor Lodge No 325 (BPOE) 3394Nut & Nibble Shop confrs	635-37 Å A Co-Operative Society Inc
3414Nolting Paul Florist	gro meats and coal rear ⁴ Ann Arbor Automatic Products Co
343 Wagner Bldg Rooms:	auto parts mfrs
200 Krutsch Max P tailor	Mosley intersects 701 ⁴ Hamann J Henry
201 ⁴ Physicists Research Co	ACarstens Esther
202-04 Vacant 2054Ann Arbor Roofing & Siding Co	705△Walker Window Cleaning Co △Walker Fred G ◎
Wagner John F real est	Adams av begins
206 Vacant 207-00 Vacant	710-Jacob Kate M Mrs ®
210 Witton Dorothy Mrs	712AStein Oswald H © 717AWeidmann Minnie Mrs ©
rear Physicists Research Co (laboratory) Street continued	7204Schlemmer Eliz Mrs © Koch av begins
3444Mac's Tax	7234Bauer Geo A (
ARadio Cab Co ACities Service Sta	7264Faber Lydia A Mrs U
Martin Kenneth	Burnham Neil L 7284Wright Harold E © vet surg
3454Vogel Bros meats	7294Fritz Adolph H @ Hill begins
3474Quality Bakery 349 Kokinakes Christ I shoe repr	800 Weir Henry [®]
3534 Minniss Mary R chiropodist	8014Pardon Oscar E ⁽⁰⁾
AGeorge Louise E William intersects	AAsprin Danl D 302ASchittenhelm Christian ©
401-034 Detroit Edison Co	807 Teufel Emma ©
402AJones Super Service filling sta 410AHaller Pauline Mrs ©	8104Braun Ida J © 8134Barbiaux Fernand A
4134Michigan Chandeller Co	818 Mueiler Henry F
416ANixon Lewis @ used cars	819ABriegel Gottlieb © 825 Seeger LeRoy F
4194Camp Edw N Johnston Lawrence E	826 Briegel Carl F
423AStaebler Edw W @	Fox Everett F ABrumbaugh Sherman
4240Staebler & Son coal 4Staebler-Kempf Oil Co Inc	8294Seeger Robt A ⁽⁰⁾
Burd Geo W	8304Simpson Wm G © 8324Wilder Flavius M © carp contr
4274Nixon Leroy B used cars 4284Schmid Nathaniel ®	8344Marz Fred J 🔘
4314Faber's Sinclair Service filling sta Packard begins	836 Hentz Max R (0)
4344Wilson Theresa H Mrs [®]	8374Hildinger Oscar A 8384Pierce Norman B gro
436 ⁴ Kauffman Raymond R	840 Pierce Norman B Davis av intersects
△Miller Lewis S 440△Gates Neil A ◎	9034Peters Wm ⁽¹⁾
446 Vacant	9044Blaess Oscar F 💿
W Jefferson begins	9074Working Lester D 9104Koengeter Edwin G © carp contr
502AC & J Tire Service 504 Schlanderer Louis ⁽⁰⁾	913 Haas Eug © 9164Gerstler Albert A © carp contr
512ABrown Claude H 2d hd clo	9164 Gerstier Albert A @ carp conti 917 Burch Fred @
518 Lewis Rachel A Mrs DeWolf Edgar	AGadberry Chas J
5214Ideal Auto Body Shop	921 ⁽¹⁾ Dickson John G ⁽¹⁾ pntr Hoover av intersects
5234Reynolds Miles M 5244Gill Lumber Co	1000AWeiser Felix @
595 Wagner John F' (0)	10034Meyer Gustave M © pntr 10044Blaess Hazel A Mrs ©
529AA & L Battery & Electric Service 5334Miller's Dairy Farm Store	Broomfield Grace L @
543ASauer C A Co The lumber_	1006 Gray Ora A ©
AARR crosses	1 1003~Felmer Herman IV

6744442.14 Page: A79



-

E WILLIAM ST 1937

E WILLIAW SI 1937	
ANN ARBOR DIRECTORY OI	<u>ו ק</u>
214 Currie Geo H 215 Yoder Henry O Rev S Fifth av intersects	
308 Wahr J Chas © 310 Nelson Edwin T 314 Walker Cornelius T ©	
314 Walker Cornelius T © Jewell Mary A Mrs 315 Vacant	
318 Oswald Harris 319 William Street Grocery	
Bacon Orin S jr Constantine John © 323 Moore Eliz ©	
Hamilton pl begins	
327 Drummond Emma B Mrs ©	
Bailey Carl J	
328 Austin Lucy E Mrs © 332 Washtenaw Apts	
Apartments: 96 O'Hara Ernest mgr	
97 Ward Dorothy I	
98 Eves Eug E	
99 Kerr Donald F	
100 Cole Nellie Mrs 101 Jenkins Emma R Mrs ins	
102 Rushmer Ernest L 103 Rogers Fred H 104 Noyes R Webb	
103 Rogers Fred H	
104 Noyes R. Webb 105 Fisher Lyman C	
105 Fisher Lyman C 106 Widmayer Irene E 107 Ross Doris G	
107 Ross Doris G	
108 Emerson Herbert W	
109 Hallan Elmer L 110 Vacant	
111 Sheffer Gladys R	
200 Rice Ethel F Mrs 201 Higbee Juva N	
201 Higbee Juva N 202 Hubbard Kate C Mrs	
202 Aubbalu Rate C Mis 203 Olmstead Frank R	
203 Olmstead Frank R 204 Babcock Edwin H	
205 Egan Alice	
206 Miller Fred A 207 Paine Louise T Mrs	
208 Hile Ralph O	-11
209 Sherman Grace A Mrs 210 Hedrick Ethel D	
210 Hedrick Ethel D	
300 Moody Mary E	
301 Hastings Lillian C 302 Cornell Bernice H	
303 Youtie Herbert C	
304 Wallace Myrna O 305 McCuskey Richd G	
305 McCuskey Richd G	
306 Smith Alex H 307 Smith H Irene	
307 Smith H Irene 308 Clancey Louise P Mrs	
309 Copley Frank O	
310 Carpenter Barbara S Street continued	
333 Hadsall Walter G	
Hardman Leonard	
337 Hinz Martha L Mrs ©	
340 Wuerth J Fred	
S Division intersects	`

Cross Street

Source Polk's City Directory

S MAIN ST 1937

Stivers Frank A lawyer Street continued 204-06 Kresge S S Co 5 and 10c store 205 Stadel & Walker clo 207 Crippen Drug Stores Inc No Superior Dairy Co restr Standard Window Shade Shop Bancroft Harry W tailor 208 Schlanderer & Sons jwlrs 209 Lindenschmitt-Apfel & Co clothing 210 Ziefle & Nissle shoes 211 Masten & Chase clothing 212 Pansy Shop women's wear 213 Cahow Drug Co 213½ Philp Hector E tailor 214 Cunningham's Drug Stores Inc 215 Thom McAn Shoe Co 2d fl Schumacher Fred W draperies 216-24 Mack & Co dept store Mack Christian Agency The ins P O Station No 2 217 Kessel's Fashion Shop women's wear 2d fl Vacant 3d fl Vacant 219 Schiller's Millinery 220 Arnold & Co jwlrs Arnold E H optometrist 221 Kroger Gro & Baking Co 221-23 Fritz Bldg (For occupants see 103 E Liberty) 223 DeFries Art Store Liberty intersects

Cross Street

-

<u>Source</u>

Polk's City Directory

S MAIN ST 1937

ANN ARBOR DIRECTORY OF	HOUSEHOLDERS (1937) 787
se cor Hutzel Bldg (For occupants see 106 E Liberty) 300-04 Koch & Henne furn 301 Hutzel C J Shops	Wolverine Mutual Motor Ins Co of Dowagiac Mich Wuerth J Fred real est Wuerth Theatre 322-24 Fiegel's clothing 323 Grinnell Bros Music House
women's wear 302 LaCasa Candy Kitchen 303 Harris Seed Store	325 Wilkinson Frank W leather 2ds
303 ½ Monroe Corinne E Mrs Tub and Jug Band 304 Seyfried Jewelers	326 Orpheum Theatre 327 Dobson Russell T office Dobson Russell T jr ins
305 Mummery Arth E drugs 305½ Reorganized Church of Jesus Christ of Latter Day Saints	Dick Radio Co Wahl's Cleaners 328 White Spot restr 329 Panayotides John shoe repr
306-10 Kline's Dept Store 307 Moore Maytag Co washing machines	330 Electric Service Co Tindall Burnell 331 Purchase-Radio
30716 Gibson Chas M chiropractor 309 Staeb & Day clothing Ganzhorn Edwin C phys and coroner	332 Joe's Snappy Service restr 333 Henne Walter D Paint & Wall Paper Co
 311 Muehlig & Lanphear hdw 312 Schumacher Hardware Co 314 Eibler John B jwlr Eibler Rudolph J optometrist 	 335 Foster's Smoke Shop 337 Great A & P Tea Co gros 337½ Wagner Bldg Honolulu Studios mus tehrs
315 Muehlig Bertha E 0 316 Nolting Paul florist 318 Nagler's Exclusive Furs 319 Starbuck's College Inn restr	Archart Ethel B Krutsch Max P tailor Bogema Richd D toilet prep- arations mfrs
319 Starbuck's Conege Init result 319-21 Marchese Bldg Rooms: 201-03 Grostie John F chiro-	Physicists Research Co Wagner Realty Co MacCready Walter E
practor 204 Vacant	rear Covert & Hoppe garage 338 Elks Temple B P O E Ann Arbor Lodge No 325
206 Rogers Claude A mus tchr Schumann Eug E mus tchr 207 Vacant	339 Vogel Bros meats 341 Quality Bakery 343 Kokinakes Christ J shoe
208-09 Marchese Bros tailors 210-15 Vacant 216-18 Treadgold Albert N phys 219 Farley Ruth M real est	repr 344 Strait-Vis Oil Co 347 George Louise E William intersects
301-03 Modern Beauty School Street continued 320 Wuerth Arcade Bldg	401-03 Detroit Edison Co Huron Farms Co
Barnard Earl S ins and real est Barnard Heights Subdivision	402 Shell Petroleum Corp filling sta 407 Ford Geo E
(office) Grand Lodge of Michigan (K of P)	410 Haller Pauline Mrs 411 Knight John W 413 Eiting Geo J sheet metal
Cross Frank H jwlr Hargis B Ray shoes Kelly Jos J ins	wks 415 Calhoun Walter D 416 Nixon Lewis 🛈 used cars 419 Hall Earl L
Minniss Mary R chiropodist Payne Geo C	419 Hall Earl E Strohm Kenneth H 423 Staebler Edw W 424 Staebler & Son_coal
Spaulding Arnold L tailor Spaulding's Costume Shop Sunday Wm D barber	Staebler Oil Co Inc Breningstall Lester A Burd Geo M
Sylvia Studio of Dance Terrace Garden Dancing Studios	427 Nixon Leroy B used cars 428 Schmid Nathaniel ©



Cross Street

Source Polk's City Directory

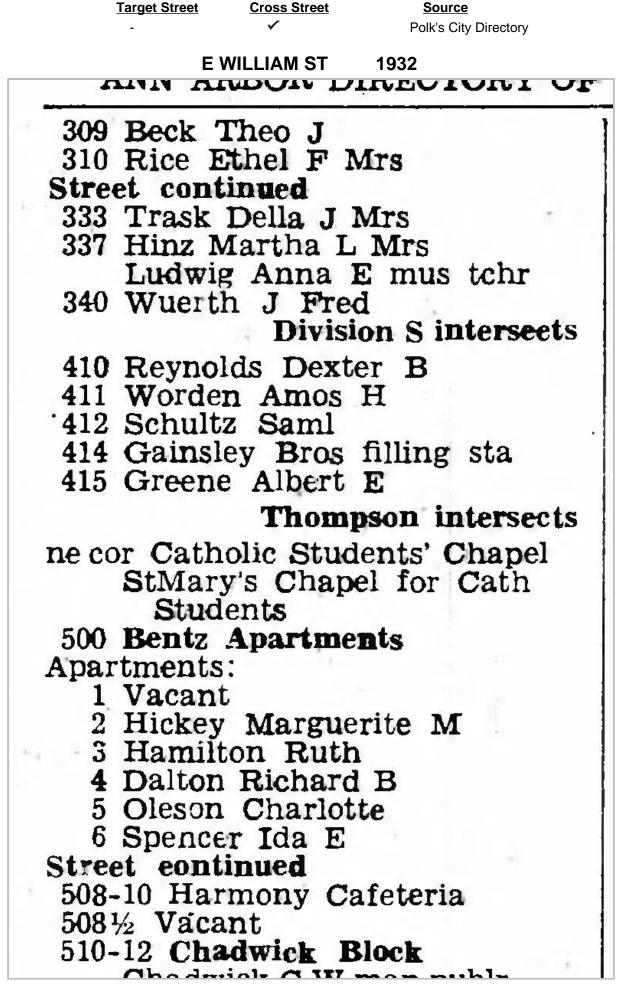
S MAIN ST 1937

788 (1937) R. L. J MAIN S-Contd 431 Jorn's Sinclair Servicenter filling sta 434 Wilson Theresa H Mrs 🔘 436 Kauffman Raymond R 440 Gates Neil A Dr 445 Reyer Theo 'A @ **Packard** begins W Jefferson intersects 502 Smith Tire Co 504 Schlanderer Louise 512 Brown Claude H 2d hd clo 517-21 Otto & Otto garage 518 Lewis Rachel A Mrs 521 Stewart Wm A oils 523 Reynolds Miles M 524 Gill Lumber Co 525 Hitchcock Melvin W 529 A & L Battery & Electric Service Inc. Delco Battery Sales & Serv-1ce 533 Miller's Dairy Farm Store 543 Sauer C A Co The lumber 544 Engelhardt Flora A Mrs 💿 548 Fowler Wilbur F 552 Dean Harold R 556 Rowe Pauline Mrs 560 Ryan Pauline Mrs 🕥 563 Abbott Gasoline Co fill sta 564 Novak Emil A Tice Francis A Madison intersects 600 Kolander's Drug Store

-

Source Polk's City Directory

E WILLIAM ST 1932





-

<u>Source</u>

Polk's City Directory

S MAIN ST 1932

Target Street \checkmark

-

S MAIN ST 1932

5 MAIN 51 1932
ANN ARBOR DIRECTORY OF
220 Talles Homple
338 Elks Temple B P O E Ann Arbor Lodge
No 325
339 Vogel Bros meats
341 Quality Baking Co
343 Kokinakes Christ shoe repr
Douvitos Angelos
344 Rogers Fred H
Lee Phelps A
347 Georg Conrad phys
William Intersects
401-03 Detroit Edison Co Huron Farms Co
402 Shell Petroleum Corp filling
sta
407 Ford Geo E
410 Haller Pauline Mrs
411 Khight John W
413 Eiting Geo J sheet metal wks 415 Calhoun Walter D
415 Calhoun Walter D
416 Nixon Lewis used cars and
wood 419 Stoll Bert
Bista Jos W
423 Staehler Edw W
423 Staebler Edw W 424 Staebler & Son coal
Staebler Oil Co Inc
Dixie Interstate oils
Dixie Interstate oils Inter City Trucking Service
Inc
Jacobsen Elsie C Mrs
427 Nixon LeRoy B used cars
428 Schmid Nathaniel 434 Wilson Albert C
436 Boes Louis H
Kauffman Raymond R
440 Gates Neil A Dr
446 Rever Theo A
ne cor Sinclair Refining Co filling
sta
Packard begins
Jefferson W intersects
502 Smith Tire Co Inc
504 Schlanderer Louise
512 Wilson Saml
518 Lewis Rachel A Mrs
521 Marquardt Alf C autos Packard Sales & Service
523 Comfort Frances A Mrs
524 Gill Lumber Co Inc
525 MacCready Walter E
529 A & L Battery & Electric
Service
Delco Battery Sales & Serv-
ice
533 Red Arrow Refinishing Shop
Weinberg Motor Sales
Graham Motor Sales
543 Sauer C A Co The lumber 544 Engelhardt Flora A Mrs
548 Sauer Adam J
552 Walker Fred G
556 Rowe Pauline Mrs

SECTION 10.5

Environmental Database Report

353 S Main 353 S Main Ann Arbor, MI 48104

Inquiry Number: 6744442.11s November 10, 2021

The EDR Radius Map[™] Report with GeoCheck®



6 Armstrong Road, 4th floor Shelton, CT 06484 Toll Free: 800.352.0050 www.edrnet.com

FORM-LBC-JUS

TABLE OF CONTENTS

SECTION

PAGE

Executive Summary	ES1
Overview Map	2
Detail Map	3
Map Findings Summary	4
Map Findings	8
Orphan Summary	335
Government Records Searched/Data Currency Tracking	GR-1

GEOCHECK ADDENDUM

Physical Setting Source Addendum	A-1
Physical Setting Source Summary	A-2
Physical Setting Source Map	A-8
Physical Setting Source Map Findings	A-9
Physical Setting Source Records Searched	PSGR-1

Thank you for your business. Please contact EDR at 1-800-352-0050 with any questions or comments.

Disclaimer - Copyright and Trademark Notice

This Report contains certain information obtained from a variety of public and other sources reasonably available to Environmental Data Resources, Inc. It cannot be concluded from this Report that coverage information for the target and surrounding properties does not exist from other sources. NO WARRANTY EXPRESSED OR IMPLIED, IS MADE WHATSOEVER IN CONNECTION WITH THIS REPORT. ENVIRONMENTAL DATA RESOURCES, INC. SPECIFICALLY DISCLAIMS THE MAKING OF ANY SUCH WARRANTIES, INCLUDING WITHOUT LIMITATION, MERCHANTABILITY OR FITNESS FOR A PARTICULAR USE OR PURPOSE. ALL RISK IS ASSUMED BY THE USER. IN NO EVENT SHALL ENVIRONMENTAL DATA RESOURCES, INC. BE LIABLE TO ANYONE, WHETHER ARISING OUT OF ERRORS OR OMISSIONS, NEGLIGENCE, ACCIDENT OR ANY OTHER CAUSE, FOR ANY LOSS OF DAMAGE, INCLUDING, WITHOUT LIMITATION, SPECIAL, INCIDENTAL, CONSEQUENTIAL, OR EXEMPLARY DAMAGES. ANY LIABILITY ON THE PART OF ENVIRONMENTAL DATA RESOURCES, INC. IS STRICTLY LIMITED TO A REFUND OF THE AMOUNT PAID FOR THIS REPORT. Purchaser accepts this Report "AS IS". Any analyses, estimates, ratings, environmental risk levels or risk codes provided in this Report are provided for illustrative purposes only, and are not intended to provide, nor should they be interpreted as providing any facts regarding, or prediction or forecast of, any environmental risk for any property. Only a Phase I Environmental St Assessment performed by an environmental professional can provide information regarding the environmental risk for any property. Additionally, the information provided in this Report is not to be construed as legal advice.

Copyright 2020 by Environmental Data Resources, Inc. All rights reserved. Reproduction in any media or format, in whole or in part, of any report or map of Environmental Data Resources, Inc., or its affiliates, is prohibited without prior written permission.

EDR and its logos (including Sanborn and Sanborn Map) are trademarks of Environmental Data Resources, Inc. or its affiliates. All other trademarks used herein are the property of their respective owners.

A search of available environmental records was conducted by Environmental Data Resources, Inc (EDR). The report was designed to assist parties seeking to meet the search requirements of EPA's Standards and Practices for All Appropriate Inquiries (40 CFR Part 312), the ASTM Standard Practice for Environmental Site Assessments (E 1527-13), the ASTM Standard Practice for Environmental Site Assessments for Forestland or Rural Property (E 2247-16), the ASTM Standard Practice for Limited Environmental Due Diligence: Transaction Screen Process (E 1528-14) or custom requirements developed for the evaluation of environmental risk associated with a parcel of real estate.

TARGET PROPERTY INFORMATION

ADDRESS

353 S MAIN ANN ARBOR, MI 48104

COORDINATES

Latitude (North):	42.2781150 - 42° 16' 41.21''
Longitude (West):	83.7483020 - 83° 44' 53.88''
Universal Tranverse Mercator:	Zone 17
UTM X (Meters):	273371.3
UTM Y (Meters):	4684100.0
Elevation:	840 ft. above sea level

USGS TOPOGRAPHIC MAP ASSOCIATED WITH TARGET PROPERTY

Target Property Map:	14468119 ANN ARBOR EAST, MI
Version Date:	2019
Northwest Map:	14468121 ANN ARBOR WEST, MI
Version Date:	2019

AERIAL PHOTOGRAPHY IN THIS REPORT

Portions of Photo from:	20140705
Source:	USDA

MAP ID	SITE NAME	ADDRESS	DATABASE ACRONYMS	RELATIVE ELEVATION	DIST (ft. & mi.) DIRECTION
A1	SIR SPEEDY	350 S MAIN ST	RCRA-VSQG, FINDS, ECHO	Lower	142, 0.027, WNW
A2		402 S MAIN	BEA	Lower	149, 0.028, SW
A3	GRAPP & REEDS SERVIC	402 S MAIN	EDR Hist Auto	Lower	149, 0.028, SW
A4	EMRE FUEL INC	402 S MAIN ST	RCRA-VSQG, UST, FINDS, ECHO, WDS	Lower	149, 0.028, SW
A5	MAIN STREET CONVENIE	402 S MAIN ST	LUST, BEA, Financial Assurance	Lower	149, 0.028, SW
A6	PRICKLY PEAR RESTAUR	328 S MAIN ST	RCRA NonGen / NLR, FINDS, ECHO	Lower	173, 0.033, NW
B7	DTE ELECTRIC COMPANY	425 S MAIN ST	RCRA-VSQG, FINDS, ECHO	Higher	271, 0.051, South
B 8	SOUTH MAIN PROPERTY	425 S MAIN ST STE 10	EDR Hist Auto	Higher	271, 0.051, South
C 9		314 SOUTH FORTH AVEN	INVENTORY	Higher	296, 0.056, NNE
C10		314 SOUTH FOURTH AVE	INVENTORY	Higher	315, 0.060, NNE
C11	314 SOUTH FOURTH STR	314 SOUTH FOURTH AVE	INVENTORY, BEA	Higher	315, 0.060, NNE
D12	350 SOUTH FIFTH AVEN	350 SOUTH FIFTH AVEN	INVENTORY, BEA	Higher	445, 0.084, East
D13	CITY OF ANN ARBOR	350 S 5TH AVE	RCRA NonGen / NLR	Higher	445, 0.084, East
D14		350 SOUTH FIFTH AVEN	INVENTORY	Higher	445, 0.084, East
D15		350 SOUTH FIFTH STRE	INVENTORY	Higher	445, 0.084, East
E16	MAIN STREET GAS STAT	428 S MAIN ST	LUST, UST	Lower	526, 0.100, SSW
F17	BUREAU OF ATF	200 E LIBERTY ST	RCRA-VSQG, FINDS, ECHO	Higher	542, 0.103, NE
F18	OIL RESORT LLC	200 E LIBERTY ST.	RCRA NonGen / NLR, FINDS, ECHO	Higher	542, 0.103, NE
G19	EATON CORPORATION	315 SOUTH FIRST STRE	PART 201	Lower	645, 0.122, West
G20	MORNINGSIDE ANN ARBO	315 S. 1ST ST.	RCRA-VSQG, FINDS, ECHO	Lower	645, 0.122, West
G21	EATON CORPORATION -	315 SOUTH FIRST STRE	INVENTORY, BEA	Lower	645, 0.122, West
E22	RIVER RUN LDHA LP	106 PACKARD ST	RCRA-VSQG	Lower	707, 0.134, South
H23	PAINTERS SUPPLY AND	211 W LIBERTY ST	RCRA NonGen / NLR, FINDS, ECHO	Lower	715, 0.135, NW
E24	502 S MAIN ST	502 S MAIN ST	INVENTORY, BEA	Lower	734, 0.139, SSW
E25		502 S MAIN ST	BEA	Lower	734, 0.139, SSW
H26	221 W LIBERTY ST	221 W LIBERTY ST	INVENTORY, BEA	Lower	756, 0.143, NW
H27		221 W LIBERTY ST	BEA	Lower	756, 0.143, NW
H28	LIBERTY STREET	221 W LIBERTY ST	LUST	Lower	756, 0.143, NW
H29	EATON CORP - ANN ARB	315 S FIRST & 311 S	INVENTORY	Lower	761, 0.144, WNW
H30	EATON CORP - ANN ARB	SW CORNER OF S FIRST	INVENTORY	Lower	761, 0.144, WNW
I 31	GREAT COPY CO	110 E WASHINGTON ST	RCRA NonGen / NLR, FINDS, ECHO	Higher	778, 0.147, North
J32	PAUL PRINTING SERVIC	301 E LIBERTY ST	RCRA NonGen / NLR, FINDS, ECHO	Higher	806, 0.153, NE
J33	SEVA INC	314 E LIBERTY ST	RCRA-VSQG	Higher	817, 0.155, ENE
H34	226 WEST LIBERTY	226 WEST LIBERTY	US BROWNFIELDS, FINDS	Lower	823, 0.156, NW
K35	507-511 S. ASHLEY	507-511 S. ASHLEY	BEA	Lower	834, 0.158, SSW
136	WEST WASHINGTON STRE	112 W WASHINGTON ST	RCRA NonGen / NLR, FINDS, ECHO	Lower	852, 0.161, North
L37	ASHLEY GROUP LLC	213-215 S ASHLEY ST	RCRA NonGen / NLR	Lower	859, 0.163, NNW
K38	ASHLEY AUTO SERVICE	509 S ASHLEY ST	RCRA NonGen / NLR, FINDS, ECHO	Lower	869, 0.165, SSW
M39	EATON CORP - ANN ARB	315 S FIRST & 311 S	BEA	Lower	882, 0.167, WNW

MAP ID	SITE NAME	ADDRESS	DATABASE ACRONYMS	RELATIVE ELEVATION	DIST (ft. & mi.) DIRECTION
L40	BUDGET RENT A CAR	200 S ASHLEY ST	BEA, WDS	Lower	884, 0.167, NNW
L41	200 S ASHLEY	200 S ASHLEY	BEA	Lower	884, 0.167, NNW
L42	200 SOUTH ASHLEY STR	200 SOUTH ASHLEY STR	US BROWNFIELDS, FINDS	Lower	884, 0.167, NNW
L43	BUDGET RENT A CAR	200 S ASHLEY ST	LUST, UST	Lower	884, 0.167, NNW
L44		200 S ASHLEY	INVENTORY	Lower	884, 0.167, NNW
H45	300 WEST LIBERTY STR	300 WEST LIBERTY STR	INVENTORY, BEA	Lower	913, 0.173, NW
H46		300 W. LIBERTY STREE	INVENTORY	Lower	913, 0.173, NW
H47	BLANK SLATE CREAMERY	300 W. LIBERTY	US BROWNFIELDS, FINDS	Lower	913, 0.173, NW
N48	HANSENS COLLISION LL	521 S MAIN ST	RCRA-SQG	Lower	967, 0.183, South
K49	521 S ASHLEY	521 S ASHLEY	BEA	Lower	977, 0.185, SSW
K50	A & L PARTS INC	521 S ASHLEY ST	LUST, UST, BEA	Lower	977, 0.185, SSW
M51	MORNINGSIDE ANN ARBO	305 W LIBERTY ST	RCRA NonGen / NLR	Lower	988, 0.187, WNW
52	ANN ARBOR IMPLEMENT	210 S 1ST ST	LUST, UST, WDS	Lower	998, 0.189, NW
M53	J B'S AUTO SERVICE	325 W LIBERTY ST	UST	Lower	1016, 0.192, WNW
N54	A AND L PARTS INC	529 S MAIN ST	RCRA NonGen / NLR, FINDS, ECHO	Lower	1049, 0.199, South
M55	MODERN CAR WASH	318 W LIBERTY ST	UST	Lower	1051, 0.199, WNW
O56	BANK OF ANN ARBOR	125 S FIFTH ST	RCRA NonGen / NLR, FINDS, ECHO	Higher	1084, 0.205, NE
57	NATIONAL CITY BANK	101 S MAIN ST	RCRA-VSQG	Lower	1089, 0.206, North
P58	ANN ARBOR CO (M65110	324 E WASHINGTON ST	LUST, UST, Financial Assurance, WDS	Higher	1145, 0.217, NE
P59	202 AND 212 SOUTH DI	202 AND 212 SOUTH DI	US BROWNFIELDS, FINDS	Higher	1215, 0.230, ENE
O 60	COMERICA BANK	312 E HURON ST	LUST, UST, WDS	Higher	1217, 0.230, NE
O61	COMERICA BANK	300 E HURON ST	LUST, UST	Higher	1239, 0.235, NNE
P62	202 S DIVISION	202 S DIVISION	BEA	Higher	1254, 0.237, NE
P63	CAMPUS AUTO	202 S DIVISION ST	LUST, UST, BEA	Higher	1254, 0.237, NE
P64		202 S DIVISION	INVENTORY	Higher	1254, 0.237, NE
O65	COMERICA INC	312-314 E HURON ST	RCRA NonGen / NLR	Higher	1270, 0.241, NE
66	FIRST MARTIN CORPORA	120 W HURON ST	RCRA NonGen / NLR, FINDS, ECHO	Lower	1271, 0.241, NNW
Q67		551 S. FOURTH AVENUE	INVENTORY	Lower	1289, 0.244, South
Q68		551 S FOURTH	INVENTORY	Lower	1298, 0.246, South
Q69	CABRIO CAMPUS PORTFO	551 S 4TH AVE	RCRA NonGen / NLR	Lower	1298, 0.246, South
Q70	551 S. 4TH AVENUE	551 S. 4TH AVENUE	INVENTORY, BEA	Lower	1298, 0.246, South
Q71		551 S FOURTH	BEA	Lower	1298, 0.246, South
R72	2020 COMMUNICATIONS	106 N 4TH AVE	RCRA NonGen / NLR	Higher	1306, 0.247, NNE
R73	CITY OF ANN ARBOR FI	111 N 5TH AVE	RCRA-VSQG, LUST, UST, FINDS, ECHO, WDS	Higher	1311, 0.248, NNE
S74		204 W HURON	INVENTORY	Lower	1326, 0.251, NNW
S75		204 W HURON	BEA	Lower	1326, 0.251, NNW
S76	204 W HURON	204 W HURON	BEA	Lower	1326, 0.251, NNW
S77	ASHLEY TERRANCE DEVE	208 W HURON ST	LUST, UST	Lower	1331, 0.252, NNW
T78	552 - 564 S MAIN ST	552 - 564 S MAIN ST	BEA	Lower	1339, 0.254, South

MAP ID	SITE NAME	ADDRESS	DATABASE ACRONYMS	RELATIVE ELEVATION	DIST (ft. & mi.) DIRECTION
U79	PARKS & RECREATION B	415 W WASHINGTON ST	LUST, UST, INVENTORY, AIRS	Lower	1343, 0.254, NW
T80	JAPANESE AUTO	563 S MAIN ST	LUST, UST, INVENTORY, WDS	Lower	1386, 0.262, South
T81	MADISON & MAIN STREE	MADISON AND MAIN STR	BROWNFIELDS	Lower	1446, 0.274, South
82	CITY OF ANN ARBOR	100 N 5TH AVE	LUST, WDS	Higher	1453, 0.275, NNE
U83		396 - 424 W WASHINGT	INVENTORY	Lower	1457, 0.276, NW
U84	396-424 W. WASHINGTO	396-424 W. WASHINGTO	PART 201, INVENTORY, BEA	Lower	1490, 0.282, NW
V85		401 & 411 E WASHINGT	BEA	Higher	1498, 0.284, NE
V86		401 & 411 E WASHINGT	INVENTORY	Higher	1498, 0.284, NE
V87	411 EAST WASHINGTON	411 EAST WASHINGTON	INVENTORY, BEA	Higher	1517, 0.287, ENE
V88		411 EAST WASHINGTON	INVENTORY	Higher	1517, 0.287, ENE
T89		601 S MAIN	BEA	Lower	1522, 0.288, South
T90	KRISHNA ASSOCIATE LL	601 S MAIN ST	LUST, UST, BEA	Lower	1522, 0.288, South
T 91	CLARK RETAIL ENTERPR	601 S MAIN ST	INVENTORY, Financial Assurance, WDS	Lower	1522, 0.288, South
W92	ARMEN CLEANERS	603 S. ASHLEY STREET	SEMS	Lower	1556, 0.295, SSW
93	WCP INVESTMENTS PART	117 N 1ST ST	LUST, UST	Lower	1642, 0.311, NNW
94	ILLIS SERVICE	401 W HURON ST	LUST, WDS	Higher	1689, 0.320, NE
95	FINGERLE LUMBER CO	202 E MADISON ST	LUST, UST, INVENTORY	Lower	1700, 0.322, South
X96		615, 633, AND 637 S.	INVENTORY	Lower	1720, 0.326, South
Y97	U OF M ARGUS BLDG	400 4TH ST	LUST, UST	Lower	1762, 0.334, West
Y98	U OF M ARGUS BUILDIN	400 FOURTH ST	PART 201	Lower	1762, 0.334, West
Y99	ARGUS II BLDG NOM	400 S FOURTH STREET	INVENTORY	Lower	1762, 0.334, West
Y100	400 4TH STREET - ARG	400 FOURTH ST	INVENTORY	Lower	1762, 0.334, West
Y101	U OF M ARGUS BLDG	400 4TH ST	INVENTORY	Lower	1762, 0.334, West
W102	FOX TENT & AWNING CO	618 S. MAIN STREET	INVENTORY, BEA	Lower	1767, 0.335, South
W103		618 S. MAIN STREET	INVENTORY	Lower	1767, 0.335, South
104	FINGERLE LUMBER CO	617 SOUTH FIFTH AVEN	AUL	Lower	1778, 0.337, SSE
X105	FORMER CARWASH BUILD	633 S MAIN ST	LUST, WDS	Lower	1795, 0.340, South
X106	FORMER CARWASH BUILD	633 S MAIN ST	LUST, INVENTORY	Lower	1795, 0.340, South
X107	637 S. MAIN STREET	637 S. MAIN STREET	INVENTORY, BEA	Lower	1849, 0.350, South
X108		637 SOUTH MAIN STREE	INVENTORY	Lower	1849, 0.350, South
Z109		212 -216 S STATE ST	INVENTORY	Higher	1869, 0.354, ENE
Z110	212 -216 S STATE ST	212 -216 S STATE ST	BEA	Higher	1902, 0.360, ENE
Z111	FORMER MAX GOLDMAN T	212 S STATE ST	LUST, UST, INVENTORY	Higher	1902, 0.360, ENE
Z112		212 -216 S STATE ST	BEA	Higher	1903, 0.360, ENE
Z113	H AND K CAMPUS PROPE	212-216 SOUTH STATE	INVENTORY, PART 201	Higher	1903, 0.360, ENE
AA114	ARMEN CLEANERS	630 S ASHLEY	BROWNFIELDS, PART 201, INVENTORY, DRYCLEANER	RS, WDBwer	1904, 0.361, SSW
AA115	ARMEN'S CLEANERS	630 S ASHLEY	SEMS-ARCHIVE, UST, RCRA NonGen / NLR	Lower	1904, 0.361, SSW
AB116	UNIVERSITY FUEL MART	300 N MAIN ST	LUST, UST, BEA, Financial Assurance, WDS	Lower	1910, 0.362, North
AB117		300 N MAIN	BEA	Lower	1910, 0.362, North

MAP ID	SITE NAME	ADDRESS	DATABASE ACRONYMS	RELATIVE ELEVATION	DIST (ft. & mi.) DIRECTION
AC118	NRT (10000227)	202 MILLER AVE	LUST, INVENTORY	Lower	1950, 0.369, NNW
AC119	110 MILLER	110 MILLER	BEA	Lower	1970, 0.373, North
AC120		110 MILLER	BEA	Lower	1970, 0.373, North
AC121	206 210 MILLER AVENU	206 210 MILLER AVENU	BEA	Lower	1972, 0.373, NNW
AD122		391 AND 401 MILLER R	BEA	Lower	2015, 0.382, NNW
AD123		391 AND 401 MILLER R	INVENTORY	Lower	2015, 0.382, NNW
AD124	391 AND 401 MILLER R	391 AND 401 MILLER R	BEA	Lower	2015, 0.382, NNW
125		127 ADAMS AVE	BEA	Lower	2040, 0.386, South
AE126	DE LONG BBQ PIT	314 DETROIT ST	LUST, UST, AUL, INVENTORY, BEA, WDS	Lower	2067, 0.391, NNE
AE127		314 DETROIT ST	INVENTORY	Lower	2067, 0.391, NNE
AD128	BILL MUNCYS SERVICE	423 MILLER AVE	LUST, UST, AUL, INVENTORY, WDS	Lower	2246, 0.425, NNW
129	BUHR BUILDING	200 HILL ST	LUST, UST, INVENTORY	Lower	2333, 0.442, South
130	BEAKES STREET SERVIC	101 BEAKES ST	LUST, UST	Lower	2449, 0.464, North
131	UNIVERSITY OF MICHIG		FUDS	Higher	3174, 0.601, East
AF132	MICH CON BEAKES ST	BEAKES & SUMMIT STS	PART 201, INVENTORY, BEA	Lower	3515, 0.666, NNE
AF133	CITY GAS WORKS	BEAKES STREET	EDR MGP	Lower	3627, 0.687, NNE
134	SHEFFIELD PHARMACEUT	912 N MAIN ST	PART 201, INVENTORY, WDS	Lower	4081, 0.773, North
135	ANN ARBOR BEARING &	815 WILDT ST	PART 201, INVENTORY, BEA, WDS	Lower	4106, 0.778, North
136	THE ANN ARBOR GAS CO	BROADWAY STREET	EDR MGP	Lower	4186, 0.793, NNE
137	MICH CON BROADWAY ST	841 BROADWAY STREET	BROWNFIELDS, PART 201, INVENTORY, WDS	Lower	4202, 0.796, NNE
138	MONTGOMERY PUMPING S	432 MONTGOMERY AVE	LUST, UST, DEL PART 201, WDS	Higher	4290, 0.812, West
139	BROADWAY COIN LAUNDR	1120 BROADWAY	BROWNFIELDS, PART 201, INVENTORY, BEA	Lower	5159, 0.977, NE

TARGET PROPERTY SEARCH RESULTS

The target property was not listed in any of the databases searched by EDR.

DATABASES WITH NO MAPPED SITES

No mapped sites were found in EDR's search of available ("reasonably ascertainable ") government records either on the target property or within the search radius around the target property for the following databases:

STANDARD ENVIRONMENTAL RECORDS

Federal NPL site list

NPL	National Priority List
Proposed NPL	Proposed National Priority List Sites
NPL LIENS	- Federal Superfund Liens

Federal Delisted NPL site list

Delisted NPL_____ National Priority List Deletions

Federal CERCLIS list

FEDERAL FACILITY...... Federal Facility Site Information listing

Federal RCRA CORRACTS facilities list

CORRACTS..... Corrective Action Report

Federal RCRA non-CORRACTS TSD facilities list

RCRA-TSDF..... RCRA - Treatment, Storage and Disposal

Federal RCRA generators list

RCRA-LQG______ RCRA - Large Quantity Generators

Federal institutional controls / engineering controls registries

LUCIS...... Land Use Control Information System US ENG CONTROLS...... Engineering Controls Sites List US INST CONTROLS...... Institutional Controls Sites List

Federal ERNS list

ERNS..... Emergency Response Notification System

State- and tribal - equivalent CERCLIS

SHWS______ This state does not maintain a SHWS list. See the Federal CERCLIS list and Federal NPL list.

State and tribal landfill and/or solid waste disposal site lists

SWF/LF..... Solid Waste Facilities Database

State and tribal leaking storage tank lists

INDIAN LUST..... Leaking Underground Storage Tanks on Indian Land

State and tribal registered storage tank lists

FEMA UST	Underground Storage Tank Listing
AST	Aboveground Tanks
INDIAN UST	Underground Storage Tanks on Indian Land

State and tribal voluntary cleanup sites

INDIAN VCP..... Voluntary Cleanup Priority Listing

ADDITIONAL ENVIRONMENTAL RECORDS

Local Lists of Landfill / Solid Waste Disposal Sites

HIST LF	Inactive Solid Waste Facilities
SWRCY	Recycling Facilities
INDIAN ODI	Report on the Status of Open Dumps on Indian Lands
DEBRIS REGION 9	Torres Martinez Reservation Illegal Dump Site Locations
ODI	Open Dump Inventory
IHS OPEN DUMPS	Open Dumps on Indian Land

Local Lists of Hazardous waste / Contaminated Sites

US HIST CDL	Delisted National Clandestine Laboratory Register
CDL	
US CDL	National Clandestine Laboratory Register
PFAS	PFAS Contaminated Sites Listing

Local Land Records

LIENS	Lien List
LIENS 2	CERCLA Lien Information

Records of Emergency Release Reports

HMIRS	Hazardous Materials	Information Reporting System
SPILLS	Pollution Emergency	Alerting System

Other Ascertainable Records

ment of Defense Sites
coalition for Remediation of Drycleaners Listing
al Assurance Information
ATCH LIST
orrective Action Program List

	Toxic Substances Control Act
	Toxic Chemical Release Inventory System
	Section 7 Tracking Systems
ROD	
RMP	
	RCRA Administrative Action Tracking System
	Potentially Responsible Parties
	PCB Activity Database System
	Integrated Compliance Information System
FTTS	FIFRA/ TSCA Tracking System - FIFRA (Federal Insecticide, Fungicide, & Rodenticide
	Act)/TSCA (Toxic Substances Control Act)
MLTS	Act)/TSCA (Toxic Substances Control Act) Material Licensing Tracking System
COAL ASH DOE	Steam-Electric Plant Operation Data
COAL ASH EPA	Coal Combustion Residues Surface Impoundments List
	PCB Transformer Registration Database
RADINFO	Radiation Information Database
HIST FTTS	- FIFRA/TSCA Tracking System Administrative Case Listing
DOT OPS	Incident and Accident Data
CONSENT	_ Superfund (CERCLA) Consent Decrees
INDIAN RESERV	Indian Reservations
FUSRAP	Formerly Utilized Sites Remedial Action Program
UMTRA	Uranium Mill Tailings Sites
LEAD SMELTERS	Lead Smelter Sites
US AIRS	Aerometric Information Retrieval System Facility Subsystem
US MINES	. Mines Master Index File
ABANDONED MINES	
FINDS	. Facility Index System/Facility Registry System
UXO	. Unexploded Ordnance Sites
ECHO	Enforcement & Compliance History Information
DOCKET HWC	Hazardous Waste Compliance Docket Listing
FUELS PROGRAM	EPA Fuels Program Registered Listing
AIRS	Permit and Emissions Inventory Data
ASBESTOS	
COAL ASH	
	. Drycleaning Establishments
Financial Assurance	Financial Assurance Information Listing
	Lead Safe Housing Registry
	List of Active NPDES Permits
UIC	. Underground Injection Wells Database
WDS	- Waste Data System
MINES MRDS	_ Mineral Resources Data System

EDR HIGH RISK HISTORICAL RECORDS

EDR Exclusive Records

EDR Hist Cleaner...... EDR Exclusive Historical Cleaners

EDR RECOVERED GOVERNMENT ARCHIVES

Exclusive Recovered Govt. Archives

RGA PART 201______ Recovered Government Archive State Hazardous Waste Facilities List

RGA LF	Recovered Government Archive Solid Waste Facilities List
RGA LUST	Recovered Government Archive Leaking Underground Storage Tank

SURROUNDING SITES: SEARCH RESULTS

Surrounding sites were identified in the following databases.

Elevations have been determined from the USGS Digital Elevation Model and should be evaluated on a relative (not an absolute) basis. Relative elevation information between sites of close proximity should be field verified. Sites with an elevation equal to or higher than the target property have been differentiated below from sites with an elevation lower than the target property. Page numbers and map identification numbers refer to the EDR Radius Map report where detailed

Sites listed in *bold italics* are in multiple databases.

Unmappable (orphan) sites are not considered in the foregoing analysis.

STANDARD ENVIRONMENTAL RECORDS

data on individual sites can be reviewed.

Federal CERCLIS list

SEMS: SEMS (Superfund Enterprise Management System) tracks hazardous waste sites, potentially hazardous waste sites, and remedial activities performed in support of EPA's Superfund Program across the United States. The list was formerly know as CERCLIS, renamed to SEMS by the EPA in 2015. The list contains data on potentially hazardous waste sites that have been reported to the USEPA by states, municipalities, private companies and private persons, pursuant to Section 103 of the Comprehensive Environmental Response, Compensation, and Liability Act (CERCLA). This dataset also contains sites which are either proposed to or on the National Priorities List (NPL) and the sites which are in the screening and assessment phase for possible inclusion on the NPL.

A review of the SEMS list, as provided by EDR, and dated 07/29/2021 has revealed that there is 1 SEMS site within approximately 0.5 miles of the target property.

Lower Elevation	Address	Direction / Distance	Map ID	Page
ARMEN CLEANERS Site ID: 0508741 EPA Id: MIN000508741	603 S. ASHLEY STREET	SSW 1/4 - 1/2 (0.295 mi.)	W92	259

Federal CERCLIS NFRAP site list

SEMS-ARCHIVE: SEMS-ARCHIVE (Superfund Enterprise Management System Archive) tracks sites that have no further interest under the Federal Superfund Program based on available information. The list was formerly known as the CERCLIS-NFRAP, renamed to SEMS ARCHIVE by the EPA in 2015. EPA may perform a minimal level of assessment work at a site while it is archived if site conditions change and/or new information becomes available. Archived sites have been removed and archived from the inventory of SEMS sites. Archived status indicates that, to the best of EPA's knowledge, assessment at a site has been completed and that EPA has determined no further steps will be taken to list the site on the National Priorities List (NPL), unless information indicates this decision was not appropriate or other considerations require a recommendation for listing at a later time. The decision does not necessarily mean that there is no hazard associated with a given site; it only means that. based upon available information, the location is not judged to be potential NPL site.

A review of the SEMS-ARCHIVE list, as provided by EDR, and dated 07/29/2021 has revealed that there

is 1 SEMS-ARCHIVE site within approximately 0.5 miles of the target property.

Lower Elevation	Address	Direction / Distance	Map ID	Page
ARMEN'S CLEANERS	630 S ASHLEY	SSW 1/4 - 1/2 (0.361 mi.)	AA115	286
Site ID: 0502410				
EPA Id: MID016708935				

Federal RCRA generators list

RCRA-SQG: RCRAInfo is EPA's comprehensive information system, providing access to data supporting the Resource Conservation and Recovery Act (RCRA) of 1976 and the Hazardous and Solid Waste Amendments (HSWA) of 1984. The database includes selective information on sites which generate, transport, store, treat and/or dispose of hazardous waste as defined by the Resource Conservation and Recovery Act (RCRA). Small quantity generators (SQGs) generate between 100 kg and 1,000 kg of hazardous waste per month.

A review of the RCRA-SQG list, as provided by EDR, and dated 09/13/2021 has revealed that there is 1 RCRA-SQG site within approximately 0.25 miles of the target property.

Lower Elevation	Address	Direction / Distance	Map ID	Page
HANSENS COLLISION LL	521 S MAIN ST	S 1/8 - 1/4 (0.183 mi.)	N48	153
EPA ID:: MID011099413				

RCRA-VSQG: RCRAInfo is EPA's comprehensive information system, providing access to data supporting the Resource Conservation and Recovery Act (RCRA) of 1976 and the Hazardous and Solid Waste Amendments (HSWA) of 1984. The database includes selective information on sites which generate, transport, store, treat and/or dispose of hazardous waste as defined by the Resource Conservation and Recovery Act (RCRA). Very small quantity generators (VSQGs) generate less than 100 kg of hazardous waste, or less than 1 kg of acutely hazardous waste per month.

A review of the RCRA-VSQG list, as provided by EDR, and dated 09/13/2021 has revealed that there are 9 RCRA-VSQG sites within approximately 0.25 miles of the target property.

Equal/Higher Elevation	Address	Direction / Distance	Map ID	Page
DTE ELECTRIC COMPANY EPA ID:: MIK486112092	425 S MAIN ST	S 0 - 1/8 (0.051 mi.)	B7	28
BUREAU OF ATF EPA ID:: MIK869370444	200 E LIBERTY ST	NE 0 - 1/8 (0.103 mi.)	F17	42
SEVA INC EPA ID:: MIK593761067	314 E LIBERTY ST	ENE 1/8 - 1/4 (0.155 mi.)	J33	83
CITY OF ANN ARBOR FI EPA ID:: MID985655208	111 N 5TH AVE	NNE 1/8 - 1/4 (0.248 mi.)	R73	227
Lower Elevation	Address	Direction / Distance	Map ID	Page
SIR SPEEDY EPA ID:: MIR000022152	350 S MAIN ST	WNW 0 - 1/8 (0.027 mi.)	A1	8
EMRE FUEL INC EPA ID:: MID985607720	402 S MAIN ST	SW 0 - 1/8 (0.028 mi.)	A4	12
MORNINGSIDE ANN ARBO	315 S. 1ST ST.	W 0 - 1/8 (0.122 mi.)	G20	49

EPA ID:: MID044256089				
RIVER RUN LDHA LP EPA ID:: MIK190110508	106 PACKARD ST	S 1/8 - 1/4 (0.134 mi.)	E22	64
NATIONAL CITY BANK EPA ID:: MIK354217168	101 S MAIN ST	N 1/8 - 1/4 (0.206 mi.)	57	191

State and tribal leaking storage tank lists

LUST: The Leaking Underground Storage Tank Incident Reports contain an inventory of reported leaking underground storage tank incidents. The data come from the Department of Environmental Quality's Leaking Underground Storage Tank (LUST) Database.

A review of the LUST list, as provided by EDR, and dated 08/03/2021 has revealed that there are 29 LUST sites within approximately 0.5 miles of the target property.

Equal/Higher Elevation	Address	Direction / Distance	Map ID	Page
ANN ARBOR CO (M65110 Release Status: Closed Substance Release: Unknown,Unknown Facility Id: 00011653	324 E WASHINGTON ST	NE 1/8 - 1/4 (0.217 mi.)	P58	193
COMERICA BANK Release Status: Closed Substance Release: Unknown Facility Id: 00035696	312 E HURON ST	NE 1/8 - 1/4 (0.230 mi.)	O 60	200
COMERICA BANK Release Status: Closed Facility Id: 00035726	300 E HURON ST	NNE 1/8 - 1/4 (0.235 mi.)	O61	202
CAMPUS AUTO Release Status: Closed Substance Release: Gasoline Facility Id: 00038007	202 S DIVISION ST	NE 1/8 - 1/4 (0.237 mi.)	P63	209
CITY OF ANN ARBOR FI Release Status: Closed Substance Release: Diesel Facility Id: 00012808	111 N 5TH AVE	NNE 1/8 - 1/4 (0.248 mi.)	R73	227
CITY OF ANN ARBOR Release Status: Closed Substance Release: Diesel Facility Id: 00010246	100 N 5TH AVE	NNE 1/4 - 1/2 (0.275 mi.)	82	246
ILLIS SERVICE Release Status: Closed Facility Id: 50001678	401 W HURON ST	NE 1/4 - 1/2 (0.320 mi.)	94	261
FORMER MAX GOLDMAN T Release Status: Closed Release Status: Open Substance Release: Gasoline Substance Release: Other,Other,Unknown Facility Id: 00038476	212 S STATE ST	ENE 1/4 - 1/2 (0.360 mi.)	Z111	274
Lower Elevation	Address	Direction / Distance	Map ID	Page
MAIN STREET CONVENIE	402 S MAIN ST	SW 0 - 1/8 (0.028 mi.)	A5	23

Release Status: Closed Substance Release: Unknown Substance Release: Gasoline Facility Id: 00005811				
MAIN STREET GAS STAT Release Status: Closed Substance Release: Unknown,Unknown Facility Id: 00033752	428 S MAIN ST	SSW 0 - 1/8 (0.100 mi.)	E16	39
LIBERTY STREET Release Status: Closed Facility Id: 50005381	221 W LIBERTY ST	NW 1/8 - 1/4 (0.143 mi.)	H28	73
BUDGET RENT A CAR Release Status: Closed Substance Release: Gasoline Facility Id: 00037272	200 S ASHLEY ST	NNW 1/8 - 1/4 (0.167 mi.)	L43	135
A & L PARTS INC Release Status: Closed Facility Id: 00015177	521 S ASHLEY ST	SSW 1/8 - 1/4 (0.185 mi.)	K50	173
ANN ARBOR IMPLEMENT Release Status: Closed Substance Release: Gasoline Facility Id: 00035555	210 S 1ST ST	NW 1/8 - 1/4 (0.189 mi.)	52	179
ASHLEY TERRANCE DEVE Release Status: Closed Substance Release: Gasoline,Diesel Facility Id: 00041872	208 W HURON ST	NNW 1/4 - 1/2 (0.252 mi.)	S77	237
PARKS & RECREATION B Release Status: Open Substance Release: Gasoline Facility Id: 00008428	415 W WASHINGTON ST	NW 1/4 - 1/2 (0.254 mi.)	U79	240
JAPANESE AUTO Release Status: Open Substance Release: Unknown,Unknown Facility Id: 00040309	563 S MAIN ST	S 1/4 - 1/2 (0.262 mi.)	T8 0	244
KRISHNA ASSOCIATE LL Release Status: Open Substance Release: Gasoline Facility Id: 00009879	601 S MAIN ST	S 1/4 - 1/2 (0.288 mi.)	T90	252
WCP INVESTMENTS PART Release Status: Closed Substance Release: Unknown Facility Id: 00035012	117 N 1ST ST	NNW 1/4 - 1/2 (0.311 mi.)	93	259
FINGERLE LUMBER CO Release Status: Closed Facility Id: 00021201	202 E MADISON ST	S 1/4 - 1/2 (0.322 mi.)	95	262
U OF M ARGUS BLDG Release Status: Open Facility Id: 50000735	400 4TH ST	W 1/4 - 1/2 (0.334 mi.)	Y97	264
FORMER CARWASH BUILD Release Status: Open	633 S MAIN ST	S 1/4 - 1/2 (0.340 mi.)	X105	270

Substance Release: Unknown,Unknown,Unknown Facility Id: 00042713

FORMER CARWASH BUILD Release Status: Open Facility Id: 10000003	633 S MAIN ST	S 1/4 - 1/2 (0.340 mi.)	X106	271
UNIVERSITY FUEL MART Release Status: Closed Substance Release: Gasoline Facility Id: 00005725	300 N MAIN ST	N 1/4 - 1/2 (0.362 mi.)	AB116	291
NRT (10000227) Release Status: Open Substance Release: Unknown Facility Id: 10000227 Facility Id: 50006051	202 MILLER AVE	NNW 1/4 - 1/2 (0.369 mi.)	AC118	298
DE LONG BBQ PIT Release Status: Closed Substance Release: Other Facility Id: 00040666	314 DETROIT ST	NNE 1/4 - 1/2 (0.391 mi.)	AE126	303
BILL MUNCYS SERVICE Release Status: Closed Substance Release: Unknown,Unknown Facility Id: 00037093	423 MILLER AVE	NNW 1/4 - 1/2 (0.425 mi.)	AD128	309
BUHR BUILDING Release Status: Open Release Status: Closed Substance Release: Other Substance Release: Unknown Facility Id: 00035710	200 HILL ST	S 1/4 - 1/2 (0.442 mi.)	129	311
BEAKES STREET SERVIC Release Status: Closed Facility Id: 00010245	101 BEAKES ST	N 1/4 - 1/2 (0.464 mi.)	130	314

State and tribal registered storage tank lists

UST: The Underground Storage Tank database contains registered USTs. USTs are regulated under Subtitle I of the Resource Conservation and Recovery Act (RCRA). The data come from the Department of Environmental Quality's Michigan UST database.

A review of the UST list, as provided by EDR, has revealed that there are 12 UST sites within approximately 0.25 miles of the target property.

Equal/Higher Elevation	Address	Direction / Distance	Map ID	Page
ANN ARBOR CO (M65110 Database: UST, Date of Governmen		NE 1/8 - 1/4 (0.217 mi.)	P58	193
Tank Status: Removed from Ground				
Tank Status: Currently In Use Facility Type: ACTIVE				
Facility Id: 00011653				
COMERICA BANK Database: UST, Date of Governmen	312 E HURON ST at Version: 04/26/2021	NE 1/8 - 1/4 (0.230 mi.)	O 60	200

Tank Status: Removed from Ground Facility Type: CLOSED Facility Id: 00035696				
COMERICA BANK Database: UST, Date of Government \ Tank Status: Removed from Ground Facility Type: CLOSED Facility Id: 00035726	300 E HURON ST /ersion: 04/26/2021	NNE 1/8 - 1/4 (0.235 mi.)	O61	202
CAMPUS AUTO Database: UST, Date of Government \ Tank Status: Removed from Ground Facility Type: CLOSED Facility Id: 00038007	202 S DIVISION ST /ersion: 04/26/2021	NE 1/8 - 1/4 (0.237 mi.)	P63	209
CITY OF ANN ARBOR FI Database: UST, Date of Government V Tank Status: Closed in Ground Tank Status: Removed from Ground Facility Type: CLOSED Facility Id: 00012808	111 N 5TH AVE /ersion: 04/26/2021	NNE 1/8 - 1/4 (0.248 mi.)	R73	227
Lower Elevation	Address	Direction / Distance	Map ID	Page
EMRE FUEL INC Database: UST, Date of Government V Tank Status: Removed from Ground Tank Status: Currently In Use Facility Type: ACTIVE Facility Id: 00005811	402 S MAIN ST /ersion: 04/26/2021	SW 0 - 1/8 (0.028 mi.)	Α4	12
MAIN STREET GAS STAT Database: UST, Date of Government \ Tank Status: Removed from Ground Facility Type: CLOSED Facility Id: 00033752	428 S MAIN ST /ersion: 04/26/2021	SSW 0 - 1/8 (0.100 mi.)	E16	39
BUDGET RENT A CAR Database: UST, Date of Government \ Tank Status: Removed from Ground	200 S ASHLEY ST /ersion: 04/26/2021	NNW 1/8 - 1/4 (0.167 mi.)	L43	135
Facility Type: CLOSED Facility Id: 00037272				
	521 S ASHLEY ST /ersion: 04/26/2021	SSW 1/8 - 1/4 (0.185 mi.)	K50	173
Facility Id: 00037272 A & L PARTS INC Database: UST, Date of Government V Tank Status: Removed from Ground Facility Type: CLOSED	/ersion: 04/26/2021 210 S 1ST ST	SSW 1/8 - 1/4 (0.185 mi.) NW 1/8 - 1/4 (0.189 mi.)	K50 52	173 179

Facility Id: 00011355

MODERN CAR WASH 318 W LIBERTY ST Database: UST, Date of Government Version: 04/26/2021 Tank Status: Removed from Ground Facility Type: CLOSED Facility Id: 00016297

WNW 1/8 - 1/4 (0.199 mi.) M55 186

State and tribal institutional control / engineering control registries

AUL: A listing of sites with institutional and/or engineering controls in place.

A review of the AUL list, as provided by EDR, and dated 05/21/2021 has revealed that there are 3 AUL sites within approximately 0.5 miles of the target property.

Lower Elevation	Address	Direction / Distance	Map ID	Page
FINGERLE LUMBER CO Facility ID: 00021201	617 SOUTH FIFTH AVEN	SSE 1/4 - 1/2 (0.337 mi.)	104	269
<i>DE LONG BBQ PIT</i> Facility ID: 00040666	314 DETROIT ST	NNE 1/4 - 1/2 (0.391 mi.)	AE126	303
BILL MUNCYS SERVICE Facility ID: 00037093	423 MILLER AVE	NNW 1/4 - 1/2 (0.425 mi.)	AD128	309

State and tribal Brownfields sites

BROWNFIELDS: Brownfields and USTfield Site Database.

A review of the BROWNFIELDS list, as provided by EDR, has revealed that there are 2 BROWNFIELDS sites within approximately 0.5 miles of the target property.

Lower Elevation	Address	Direction / Distance	Map ID	Page
MADISON & MAIN STREE	MADISON AND MAIN STR	S 1/4 - 1/2 (0.274 mi.)	T81	246
Database: BROWNFIELDS, Date of	f Government Version: 01/15/2016			
Facility Id: 50002420				
Ernie Id Number: 81000523				
ARMEN CLEANERS	630 S ASHLEY	SSW 1/4 - 1/2 (0.361 mi.)	AA114	284
Database: BROWNFIELDS, Date of	f Government Version: 01/15/2016			

ADDITIONAL ENVIRONMENTAL RECORDS

Ernie Id Number: 81000005

Local Brownfield lists

US BROWNFIELDS: The EPA's listing of Brownfields properties from the Cleanups in My Community program,

which provides information on Brownfields properties for which information is reported back to EPA, as well as areas served by Brownfields grant programs.

A review of the US BROWNFIELDS list, as provided by EDR, and dated 06/10/2021 has revealed that there are 4 US BROWNFIELDS sites within approximately 0.5 miles of the target property.

Equal/Higher Elevation	Address	Direction / Distance	Map ID	Page
202 AND 212 SOUTH DI ACRES property ID: 82001 Cleanup Completion Date: -	202 AND 212 SOUTH DI	ENE 1/8 - 1/4 (0.230 mi.)	P59	197
Lower Elevation	Address	Direction / Distance	Map ID	Page
226 WEST LIBERTY ACRES property ID: 37481 Cleanup Completion Date: -	226 WEST LIBERTY	NW 1/8 - 1/4 (0.156 mi.)	H34	86
200 SOUTH ASHLEY STR ACRES property ID: 21901 Cleanup Completion Date: -	200 SOUTH ASHLEY STR	NNW 1/8 - 1/4 (0.167 mi.)	L42	116
BLANK SLATE CREAMERY ACRES property ID: 169918 Cleanup Completion Date: -	300 W. LIBERTY	NW 1/8 - 1/4 (0.173 mi.)	H47	138

Local Lists of Hazardous waste / Contaminated Sites

INVENTORY: The Inventory of Facilities has three data sources: Facilities under Part 201, Environmental Remediation, of the Natural Resources and Environmental Protection Act, 1994 PA 451, as amended (NREPA) identified through state funded or private party response activities (Projects); Facilities under Part 213, Leaking Underground Storage Tanks of the NREPA; and Facilities identified through submittals of Baseline Environmental Assessments (BEA) submitted pursuant to Part 201 or Part 213 of the NREPA. The Part 201 Projects Inventory does not include all of the facilities that are subject to regulation under Part 201 because owners are not required to inform the Department of Environmental Quality (DEQ) about the facilities and can pursue cleanup independently. Facilities that are not known to DEQ are not on the Inventory, nor are locations with releases that resulted in low environmental impact. Part 213 facilities listed here may have more than one release: a list of releases for which corrective actions have been completed and list of releases for which corrective action has not been completed is located on the Leaking Underground Storage Tanks Site Search webpage. The DEQ may or may not have reviewed and concurred with the conclusion that the corrective actions described in a closure report meets criteria. A BEA is a document that new or prospective property owners/operations disclose to the DEQ identifying the property as a facility pursuant to Part 201 and Part 213. The Inventory of BEA Facilities overlaps in part with the Part 201 Projects facilities and Part 213 facilities. There may be more than one BEA for each facility.

A review of the INVENTORY list, as provided by EDR, and dated 01/20/2021 has revealed that there are 47 INVENTORY sites within approximately 0.5 miles of the target property.

Equal/Higher Elevation	Address	Direction / Distance	Map ID	Page
Not reported Facility ID: 81000594	314 SOUTH FORTH AVEN	NNE 0 - 1/8 (0.056 mi.)	C9	31
Not reported Facility ID: 81000594	314 SOUTH FOURTH AVE	NNE 0 - 1/8 (0.060 mi.)	C10	32
314 SOUTH FOURTH STR	314 SOUTH FOURTH AVE	NNE 0 - 1/8 (0.060 mi.)	C11	32

Facility ID: 81000594				
350 SOUTH FIFTH AVEN Facility ID: 81000600	350 SOUTH FIFTH AVEN	E 0 - 1/8 (0.084 mi.)	D12	33
Not reported Facility ID: 81000600	350 SOUTH FIFTH AVEN	E 0 - 1/8 (0.084 mi.)	D14	38
Not reported Facility ID: 81000600	350 SOUTH FIFTH STRE	E 0 - 1/8 (0.084 mi.)	D15	38
Not reported Not reported 411 EAST WASHINGTON Facility ID: 81000655	202 S DIVISION 401 & 411 E WASHINGT <i>411 EAST WASHINGTON</i>	NE 1/8 - 1/4 (0.237 mi.) NE 1/4 - 1/2 (0.284 mi.) <i>ENE 1/4 - 1/2 (0.287 mi.)</i>	P64 V86 V87	213 250 250
Not reported Facility ID: 81000655	411 EAST WASHINGTON	ENE 1/4 - 1/2 (0.287 mi.)	V88	251
Not reported FORMER MAX GOLDMAN T Facility ID: 00038476	212 -216 S STATE ST 212 S STATE ST	ENE 1/4 - 1/2 (0.354 mi.) <i>ENE 1/4 - 1/2 (0.360 mi.)</i>	Z109 Z111	273 274
H AND K CAMPUS PROPE Facility ID: 81000543	212-216 SOUTH STATE	ENE 1/4 - 1/2 (0.360 mi.)	Z113	284
Lower Elevation	Address	Direction / Distance	Map ID	Page
EATON CORPORATION - Facility ID: 81000540	315 SOUTH FIRST STRE	W 0 - 1/8 (0.122 mi.)	G21	62
502 S MAIN ST 221 W LIBERTY ST EATON CORP - ANN ARB Facility ID: 81000540	502 S MAIN ST 221 W LIBERTY ST 315 S FIRST & 311 S	SSW 1/8 - 1/4 (0.139 mi.) NW 1/8 - 1/4 (0.143 mi.) WNW 1/8 - 1/4 (0.144 mi.)	E24 H26 H29	70 71 74
EATON CORP - ANN ARB Facility ID: 81000540	SW CORNER OF S FIRST	WNW 1/8 - 1/4 (0.144 mi.)	H30	74
Not reported 300 WEST LIBERTY STR Facility ID: 81000633	200 S ASHLEY 300 WEST LIBERTY STR	NNW 1/8 - 1/4 (0.167 mi.) NW 1/8 - 1/4 (0.173 mi.)	L44 H45	137 137
Not reported Facility ID: 81000633	300 W. LIBERTY STREE	NW 1/8 - 1/4 (0.173 mi.)	H46	138
Not reported Facility ID: 81000608	551 S. FOURTH AVENUE	S 1/8 - 1/4 (0.244 mi.)	Q67	219
Not reported Facility ID: 81000608	551 S FOURTH	S 1/8 - 1/4 (0.246 mi.)	Q68	219
551 S. 4TH AVENUE Facility ID: 81000608	551 S. 4TH AVENUE	S 1/8 - 1/4 (0.246 mi.)	Q70	222
Not reported PARKS & RECREATION B Facility ID: 00008428	204 W HURON 415 W WASHINGTON ST	NNW 1/4 - 1/2 (0.251 mi.) NW 1/4 - 1/2 (0.254 mi.)	S74 U79	235 240
JAPANESE AUTO Facility ID: 00040309	563 S MAIN ST	S 1/4 - 1/2 (0.262 mi.)	T80	244
Not reported Facility ID: 81000555	396 - 424 W WASHINGT	NW 1/4 - 1/2 (0.276 mi.)	U83	248
396-424 W. WASHINGTO	396-424 W. WASHINGTO	NW 1/4 - 1/2 (0.282 mi.)	U84	248

601 S MAIN ST	S 1/4 - 1/2 (0.288 mi.)	T91	258
202 E MADISON ST	S 1/4 - 1/2 (0.322 mi.)	95	262
615, 633, AND 637 S.	S 1/4 - 1/2 (0.326 mi.)	X96	264
400 S FOURTH STREET	W 1/4 - 1/2 (0.334 mi.)	Y99	267
400 FOURTH ST	W 1/4 - 1/2 (0.334 mi.)	Y100	267
400 4TH ST	W 1/4 - 1/2 (0.334 mi.)	Y101	267
618 S. MAIN STREET	S 1/4 - 1/2 (0.335 mi.)	W102	268
618 S. MAIN STREET	S 1/4 - 1/2 (0.335 mi.)	W103	269
633 S MAIN ST	S 1/4 - 1/2 (0.340 mi.)	X106	271
637 S. MAIN STREET	S 1/4 - 1/2 (0.350 mi.)	X107	272
637 SOUTH MAIN STREE	S 1/4 - 1/2 (0.350 mi.)	X108	273
630 S ASHLEY	SSW 1/4 - 1/2 (0.361 mi.)	AA114	284
202 MILLER AVE	NNW 1/4 - 1/2 (0.369 mi.)	AC118	298
391 AND 401 MILLER R 314 DETROIT ST	NNW 1/4 - 1/2 (0.382 mi.) NNE 1/4 - 1/2 (0.391 mi.)	AD123 AE126	301 303
314 DETROIT ST 423 MILLER AVE	NNE 1/4 - 1/2 (0.391 mi.) <i>NNW 1/4 - 1/2 (0.425 mi.)</i>	AE127 AD128	308 309
200 HILL ST	S 1/4 - 1/2 (0.442 mi.)	129	311
	202 E MADISON ST 615, 633, AND 637 S. 400 S FOURTH STREET 400 FOURTH ST 400 4TH ST 618 S. MAIN STREET 618 S. MAIN STREET 633 S MAIN ST 637 S. MAIN STREET 637 SOUTH MAIN STREE 630 S ASHLEY 202 MILLER AVE 391 AND 401 MILLER R 314 DETROIT ST 423 MILLER AVE	202 E MADISON ST S 1/4 - 1/2 (0.322 mi.) 615, 633, AND 637 S. S 1/4 - 1/2 (0.326 mi.) 400 S FOURTH STREET W 1/4 - 1/2 (0.334 mi.) 400 FOURTH ST W 1/4 - 1/2 (0.334 mi.) 400 4TH ST W 1/4 - 1/2 (0.334 mi.) 400 4TH ST W 1/4 - 1/2 (0.334 mi.) 618 S. MAIN STREET S 1/4 - 1/2 (0.335 mi.) 618 S. MAIN STREET S 1/4 - 1/2 (0.335 mi.) 633 S MAIN ST S 1/4 - 1/2 (0.350 mi.) 637 S. MAIN STREET S 1/4 - 1/2 (0.350 mi.) 637 SOUTH MAIN STREET S 1/4 - 1/2 (0.350 mi.) 630 S ASHLEY SSW 1/4 - 1/2 (0.361 mi.) 391 AND 401 MILLER R NNW 1/4 - 1/2 (0.382 mi.) 314 DETROIT ST NNE 1/4 - 1/2 (0.391 mi.) 314 DETROIT ST NNE 1/4 - 1/2 (0.391 mi.)	202 E MADISON STS 1/4 - 1/2 (0.322 mi.)95615, 633, AND 637 S.S 1/4 - 1/2 (0.326 mi.)X96400 S FOURTH STREETW 1/4 - 1/2 (0.334 mi.)Y99400 FOURTH STW 1/4 - 1/2 (0.334 mi.)Y100400 4TH STW 1/4 - 1/2 (0.334 mi.)Y101618 S. MAIN STREETS 1/4 - 1/2 (0.335 mi.)W102618 S. MAIN STREETS 1/4 - 1/2 (0.335 mi.)W103633 S MAIN STS 1/4 - 1/2 (0.335 mi.)W103633 S MAIN STS 1/4 - 1/2 (0.340 mi.)X106637 S. MAIN STREETS 1/4 - 1/2 (0.350 mi.)X107637 SOUTH MAIN STREETS 1/4 - 1/2 (0.350 mi.)X108630 S ASHLEYSSW 1/4 - 1/2 (0.361 mi.)AA114202 MILLER AVENNW 1/4 - 1/2 (0.382 mi.)AD123314 DETROIT STNNE 1/4 - 1/2 (0.391 mi.)AE127314 DETROIT STNNE 1/4 - 1/2 (0.391 mi.)AE127423 MILLER AVENNW 1/4 - 1/2 (0.425 mi.)AD128

PART 201: A Part 201 Listed site is a location that has been evaluated and scored by the DEQ using the Part 201 scoring model. The location is or includes a "facility" as defined by Part 201, where there has been a release of a hazardous substance(s) in excess of the Part 201 residential criteria, and/or where corrective actions have not been completed under Part 201 to meet the applicable cleanup criteria for unrestricted residential use. The Part 201 List does not include all of the sites of contamination that are subject to regulation under Part 201 because owners are not required to inform the DEQ about the sites and can pursue cleanup independently. Sites of environmental contamination that are not known to DEQ are not on the list, nor are sites with releases that resulted in low environmental impact.

A review of the PART 201 list, as provided by EDR, and dated 10/01/2013 has revealed that there are 10 PART 201 sites within approximately 1 mile of the target property.

Equal/Higher Elevation	Address	Direction / Distance	Map ID	Page
<i>H AND K CAMPUS PROPE</i> Facility Status: Evaluation conducted Facility ID: 81000543	212-216 SOUTH STATE	ENE 1/4 - 1/2 (0.360 mi.)	Z113	284
Lower Elevation	Address	Direction / Distance	Map ID	Page
EATON CORPORATION Facility Status: Interim Response conduc Facility ID: 81000540	315 SOUTH FIRST STRE cted	W 0 - 1/8 (0.122 mi.)	G19	48
396-424 W. WASHINGTO Facility Status: Evaluation conducted Facility ID: 81000555	396-424 W. WASHINGTO	NW 1/4 - 1/2 (0.282 mi.)	U84	248
U OF M ARGUS BUILDIN Facility Status: See Leaking Undergroun Facility ID: 81000105	400 FOURTH ST d Storage Tank Site Database	W 1/4 - 1/2 (0.334 mi.)	Y98	266
ARMEN CLEANERS Facility Status: Interim Response in prog Facility ID: 81000005	630 S ASHLEY ress	SSW 1/4 - 1/2 (0.361 mi.)	AA114	284
MICH CON BEAKES ST Facility Status: Interim Response in prog Facility ID: 81000024	BEAKES & SUMMIT STS ress	NNE 1/2 - 1 (0.666 mi.)	AF132	319
SHEFFIELD PHARMACEUT Facility Status: Interim Response in prog Facility ID: 81000094	912 N MAIN ST ress	N 1/2 - 1 (0.773 mi.)	134	322
ANN ARBOR BEARING & Facility Status: Evaluation conducted Facility ID: 81000560	815 WILDT ST	N 1/2 - 1 (0.778 mi.)	135	322
MICH CON BROADWAY ST Facility Status: Interim Response in prog Facility ID: 81000025	841 BROADWAY STREET ress	NNE 1/2 - 1 (0.796 mi.)	137	324
BROADWAY COIN LAUNDR Facility Status: Evaluation conducted Facility ID: 81000497	1120 BROADWAY	NE 1/2 - 1 (0.977 mi.)	139	327

DEL PART 201: A deleted site has been removed from the Part 201 List because information known to the DEQ at the time of the evaluation does not support inclusion on the Part 201 List. This designation is often applied to sites where changes in cleanup criteria resulted in a determination that the site no longer exceeds any applicable cleanup criterion. A delisted site has been removed from the Part 201 List because response actions have reduced the levels of contaminants to concentrations which meet or are below the criteria for unrestricted residential use.

A review of the DEL PART 201 list, as provided by EDR, and dated 08/01/2013 has revealed that there is 1 DEL PART 201 site within approximately 1 mile of the target property.

Equal/Higher Elevation	Address	Direction / Distance	Map ID	Page
MONTGOMERY PUMPING S Facility Id: 81000314	432 MONTGOMERY AVE	W 1/2 - 1 (0.812 mi.)	138	325

Other Ascertainable Records

RCRA NonGen / NLR: RCRAInfo is EPA's comprehensive information system, providing access to data supporting the Resource Conservation and Recovery Act (RCRA) of 1976 and the Hazardous and Solid Waste Amendments (HSWA) of 1984. The database includes selective information on sites which generate, transport, store, treat and/or dispose of hazardous waste as defined by the Resource Conservation and Recovery Act (RCRA). Non-Generators do not presently generate hazardous waste.

A review of the RCRA NonGen / NLR list, as provided by EDR, and dated 09/13/2021 has revealed that there are 16 RCRA NonGen / NLR sites within approximately 0.25 miles of the target property.

Equal/Higher Elevation	Address	Direction / Distance	Map ID	Page
CITY OF ANN ARBOR EPA ID:: MIK153212360	350 S 5TH AVE	E 0 - 1/8 (0.084 mi.)	D13	35
OIL RESORT LLC EPA ID:: MIK207761541	200 E LIBERTY ST.	NE 0 - 1/8 (0.103 mi.)	F18	45
GREAT COPY CO EPA ID:: MID091606947	110 E WASHINGTON ST	N 1/8 - 1/4 (0.147 mi.)	I 31	74
PAUL PRINTING SERVIC EPA ID:: MIR000003384	301 E LIBERTY ST	NE 1/8 - 1/4 (0.153 mi.)	J32	78
BANK OF ANN ARBOR EPA ID:: MIK114491715	125 S FIFTH ST	NE 1/8 - 1/4 (0.205 mi.)	O56	188
COMERICA INC EPA ID:: MIP200000569	312-314 E HURON ST	NE 1/8 - 1/4 (0.241 mi.)	O65	213
2020 COMMUNICATIONS EPA ID:: MIK738994573	106 N 4TH AVE	NNE 1/8 - 1/4 (0.247 mi.)	R72	224
Lower Elevation	Address	Direction / Distance	Map ID	Page
PRICKLY PEAR RESTAUR EPA ID:: MIK180130292	328 S MAIN ST	NW 0 - 1/8 (0.033 mi.)	A6	24
PAINTERS SUPPLY AND EPA ID:: MIR000022046	211 W LIBERTY ST	NW 1/8 - 1/4 (0.135 mi.)	H23	66
WEST WASHINGTON STRE EPA ID:: MIR000006551	112 W WASHINGTON ST	N 1/8 - 1/4 (0.161 mi.)	<i>1</i> 36	101
ASHLEY GROUP LLC EPA ID:: MIK939489498	213-215 S ASHLEY ST	NNW 1/8 - 1/4 (0.163 mi.)	L37	104
ASHLEY AUTO SERVICE EPA ID:: MID016708968	509 S ASHLEY ST	SSW 1/8 - 1/4 (0.165 mi.)	K38	107
MORNINGSIDE ANN ARBO EPA ID:: MIK784869687	305 W LIBERTY ST	WNW 1/8 - 1/4 (0.187 mi.)	M51	175
A AND L PARTS INC EPA ID:: MID016708299	529 S MAIN ST	S 1/8 - 1/4 (0.199 mi.)	N54	182
FIRST MARTIN CORPORA EPA ID:: MIK136675556	120 W HURON ST	NNW 1/8 - 1/4 (0.241 mi.)	66	216
CABRIO CAMPUS PORTFO EPA ID:: MIK213503350	551 S 4TH AVE	S 1/8 - 1/4 (0.246 mi.)	Q69	220

FUDS: The Listing includes locations of Formerly Used Defense Sites Properties where the US Army Corps Of Engineers is actively working or will take necessary cleanup actions.

A review of the FUDS list, as provided by EDR, and dated 08/10/2021 has revealed that there is 1 FUDS site within approximately 1 mile of the target property.

Equal/Higher Elevation	Address	Direction / Distance	Map ID	Page
UNIVERSITY OF MICHIG		E 1/2 - 1 (0.601 mi.)	131	318

BEA: A BEA is a document that new or prospective property owners/operations disclose to the DEQ identifying the property as a facility pursuant to Part 201 and Part 213. The Inventory of BEA Facilities overlaps in part with the Part 201 Projects facilities and Part 213 facilities. There may be more than one BEA for each facility.

A review of the BEA list, as provided by EDR, and dated 05/11/2021 has revealed that there are 41 BEA sites within approximately 0.5 miles of the target property.

Equal/Higher Elevation	Address	Direction / Distance	Map ID	Page
314 SOUTH FOURTH STR	314 SOUTH FOURTH AVE	NNE 0 - 1/8 (0.060 mi.)	C11	32
350 SOUTH FIFTH AVEN	350 SOUTH FIFTH AVEN	E 0 - 1/8 (0.084 mi.)	D12	33
202 S DIVISION	202 S DIVISION	NE 1/8 - 1/4 (0.237 mi.)	P62	207
CAMPUS AUTO	202 S DIVISION ST	NE 1/8 - 1/4 (0.237 mi.)	P63	209
Not reported	401 & 411 E WASHINGT	NE 1/4 - 1/2 (0.284 mi.)	V85	249
411 EAST WASHINGTON	411 EAST WASHINGTON	ENE 1/4 - 1/2 (0.287 mi.)	V87	250
212 -216 S STATE ST	212 -216 S STATE ST	ENE 1/4 - 1/2 (0.360 mi.)	Z110	274
Not reported	212 -216 S STATE ST	ENE 1/4 - 1/2 (0.360 mi.)	Z112	283
Lower Elevation	Address	Direction / Distance	Map ID	Page
Not reported	402 S MAIN	SW 0 - 1/8 (0.028 mi.)	A2	11
MAIN STREET CONVENIE	402 S MAIN ST	SW 0 - 1/8 (0.028 mi.)	A5	23
EATON CORPORATION -	315 SOUTH FIRST STRE	W 0 - 1/8 (0.122 mi.)	G21	62
502 S MAIN ST	502 S MAIN ST	SSW 1/8 - 1/4 (0.139 mi.)	E24	70
Not reported	502 S MAIN ST	SSW 1/8 - 1/4 (0.139 mi.)	E25	71
221 W LIBERTY ST	221 W LIBERTY ST	NW 1/8 - 1/4 (0.143 mi.)	H26	71
Not reported	221 W LIBERTY ST	NW 1/8 - 1/4 (0.143 mi.)	H27	72
507-511 S. ASHLEY	507-511 S. ASHLEY	SSW 1/8 - 1/4 (0.158 mi.)	K35	100
EATON CORP - ANN ARB	315 S FIRST & 311 S	WNW 1/8 - 1/4 (0.167 mi.)	M39	113
BUDGET RENT A CAR	200 S ASHLEY ST	NNW 1/8 - 1/4 (0.167 mi.)	L40	114
200 S ASHLEY	200 S ASHLEY	NNW 1/8 - 1/4 (0.167 mi.)	L41	115
300 WEST LIBERTY STR	300 WEST LIBERTY STR	NW 1/8 - 1/4 (0.173 mi.)	H45	137
521 S ASHLEY	521 S ASHLEY	SSW 1/8 - 1/4 (0.185 mi.)	K49	172
A & L PARTS INC	521 S ASHLEY ST	SSW 1/8 - 1/4 (0.185 mi.)	K50	173
551 S. 4TH AVENUE	551 S. 4TH AVENUE	S 1/8 - 1/4 (0.246 mi.)	Q70	222
Not reported	551 S FOURTH	S 1/8 - 1/4 (0.246 mi.)	Q71	224
Not reported	204 W HURON	NNW 1/4 - 1/2 (0.251 mi.)	S75	235
204 W HURON	204 W HURON	NNW 1/4 - 1/2 (0.251 mi.)	S76	236
552 - 564 S MAIN ST	552 - 564 S MAIN ST	S 1/4 - 1/2 (0.254 mi.)	T78	240
396-424 W. WASHINGTO	396-424 W. WASHINGTO	NW 1/4 - 1/2 (0.282 mi.)	U84	248
Not reported	601 S MAIN	S 1/4 - 1/2 (0.288 mi.)	T89	251
KRISHNA ASSOCIATE LL	601 S MAIN ST	S 1/4 - 1/2 (0.288 mi.)	T9 0	252
FOX TENT & AWNING CO	618 S. MAIN STREET	S 1/4 - 1/2 (0.335 mi.)	W102	268
637 S. MAIN STREET	637 S. MAIN STREET	S 1/4 - 1/2 (0.350 mi.)	X107	272
UNIVERSITY FUEL MART	300 N MAIN ST	N 1/4 - 1/2 (0.362 mi.)	AB116	291
Not reported	300 N MAIN	N 1/4 - 1/2 (0.362 mi.)	AB117	297
110 MILLER	110 MILLER	N 1/4 - 1/2 (0.373 mi.)	AC119	299

Lower Elevation	Address	Direction / Distance	Map ID	Page
Not reported	110 MILLER	N 1/4 - 1/2 (0.373 mi.)	AC120	299
206 210 MILLER AVENU	206 210 MILLER AVENU	NNW 1/4 - 1/2 (0.373 mi.)	AC121	300
Not reported	391 AND 401 MILLER R	NNW 1/4 - 1/2 (0.382 mi.)	AD122	300
391 AND 401 MILLER R	391 AND 401 MILLER R	NNW 1/4 - 1/2 (0.382 mi.)	AD124	301
Not reported	127 ADAMS AVE	S 1/4 - 1/2 (0.386 mi.)	125	302
DE LONG BBQ PIT	314 DETROIT ST	NNE 1/4 - 1/2 (0.391 mi.)	AE126	303

EDR HIGH RISK HISTORICAL RECORDS

EDR Exclusive Records

EDR MGP: The EDR Proprietary Manufactured Gas Plant Database includes records of coal gas plants (manufactured gas plants) compiled by EDR's researchers. Manufactured gas sites were used in the United States from the 1800's to 1950's to produce a gas that could be distributed and used as fuel. These plants used whale oil, rosin, coal, or a mixture of coal, oil, and water that also produced a significant amount of waste. Many of the byproducts of the gas production, such as coal tar (oily waste containing volatile and non-volatile chemicals), sludges, oils and other compounds are potentially hazardous to human health and the environment. The byproduct from this process was frequently disposed of directly at the plant site and can remain or spread slowly, serving as a continuous source of soil and groundwater contamination.

A review of the EDR MGP list, as provided by EDR, has revealed that there are 2 EDR MGP sites within approximately 1 mile of the target property.

Lower Elevation	Address	Direction / Distance	Map ID	Page
CITY GAS WORKS	BEAKES STREET	NNE 1/2 - 1 (0.687 mi.)	AF133	321
THE ANN ARBOR GAS CO	BROADWAY STREET	NNE 1/2 - 1 (0.793 mi.)	136	324

EDR Hist Auto: EDR has searched selected national collections of business directories and has collected listings of potential gas station/filling station/service station sites that were available to EDR researchers. EDR's review was limited to those categories of sources that might, in EDR's opinion, include gas station/filling station/service station establishments. The categories reviewed included, but were not limited to gas, gas station, gasoline station, filling station, auto, automobile repair, auto service station, service station, etc. This database falls within a category of information EDR classifies as "High Risk Historical Records", or HRHR. EDR's HRHR effort presents unique and sometimes proprietary data about past sites and operations that typically create environmental concerns, but may not show up in current government records searches.

A review of the EDR Hist Auto list, as provided by EDR, has revealed that there are 2 EDR Hist Auto sites within approximately 0.125 miles of the target property.

Equal/Higher Elevation	Address	Direction / Distance	Map ID	Page
SOUTH MAIN PROPERTY	425 S MAIN ST STE 10	S 0 - 1/8 (0.051 mi.)	B8	31
Lower Elevation	Address	Direction / Distance	Map ID	Page

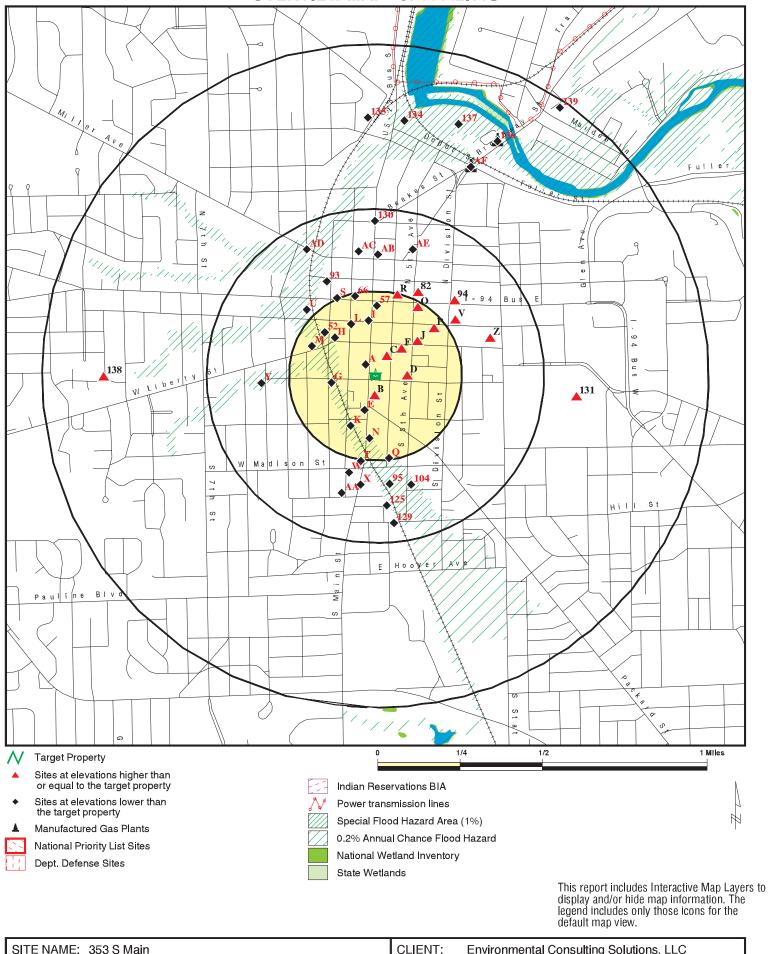
Due to poor or inadequate address information, the following sites were not mapped. Count: 3 records.

Site Name

STAEBLER ROAD GW CONTAM 210 WEST STADIUM BLVD. & 1336 S. M UNIVERSITY OF MICHIGAN LANDFILL #1 Database(s)

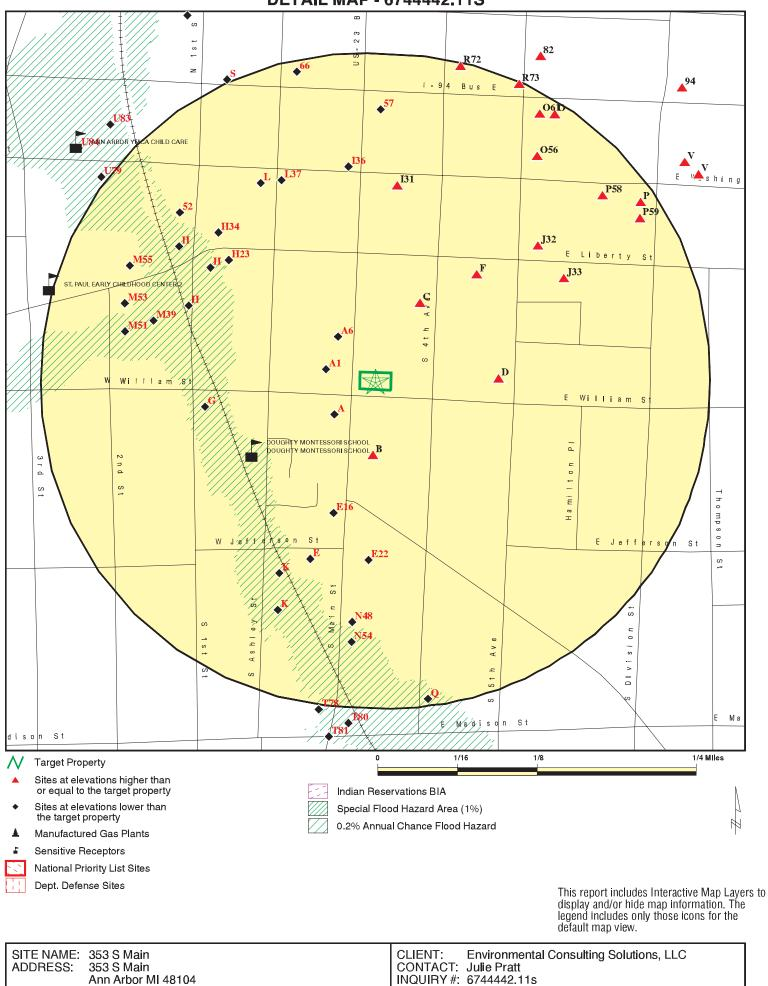
PART 201 INVENTORY, BEA SEMS-ARCHIVE

OVERVIEW MAP - 6744442.11S



SITE NAME: ADDRESS:		CLIENT: CONTACT:	
	Ann Arbor MI 48104	INQUIRY #:	6744442.11s
LAT/LONG:	42.278115 / 83.748302	DATE:	November 10, 2021 4:12 pm

DETAIL MAP - 6744442.11S



LAT/LONG:

42.278115 / 83.748302

DATE: November 10, 2021 4:15 pm

Copyright © 2021 EDR, Inc. © 2015 TomTom Rel. 2015.

Database	Search Distance (Miles)	Target Property	< 1/8	1/8 - 1/4	1/4 - 1/2	1/2 - 1	> 1	Total Plotted
STANDARD ENVIRONMEN	TAL RECORDS							
Federal NPL site list								
NPL Proposed NPL NPL LIENS	1.000 1.000 1.000		0 0 0	0 0 0	0 0 0	0 0 0	NR NR NR	0 0 0
Federal Delisted NPL sit	te list							
Delisted NPL	1.000		0	0	0	0	NR	0
Federal CERCLIS list								
FEDERAL FACILITY SEMS	0.500 0.500		0 0	0 0	0 1	NR NR	NR NR	0 1
Federal CERCLIS NFRA	P site list							
SEMS-ARCHIVE	0.500		0	0	1	NR	NR	1
Federal RCRA CORRAC	TS facilities li	st						
CORRACTS	1.000		0	0	0	0	NR	0
Federal RCRA non-COR	RACTS TSD f	acilities list						
RCRA-TSDF	0.500		0	0	0	NR	NR	0
Federal RCRA generato	rs list							
RCRA-LQG RCRA-SQG RCRA-VSQG	0.250 0.250 0.250		0 0 5	0 1 4	NR NR NR	NR NR NR	NR NR NR	0 1 9
Federal institutional cor engineering controls reg								
LUCIS US ENG CONTROLS US INST CONTROLS	0.500 0.500 0.500		0 0 0	0 0 0	0 0 0	NR NR NR	NR NR NR	0 0 0
Federal ERNS list								
ERNS	0.001		0	NR	NR	NR	NR	0
State- and tribal - equiva	alent CERCLIS	5						
SHWS	1.000		0	0	0	0	NR	0
State and tribal landfill a solid waste disposal site								
SWF/LF	0.500		0	0	0	NR	NR	0
State and tribal leaking	storage tank l	ists						
LUST INDIAN LUST	0.500 0.500		2 0	9 0	18 0	NR NR	NR NR	29 0
State and tribal register	ed storage tar	nk lists						
FEMA UST	0.250		0	0	NR	NR	NR	0

Database	Search Distance (Miles)	Target Property	< 1/8	1/8 - 1/4	1/4 - 1/2	1/2 - 1	> 1	Total Plotted
UST AST INDIAN UST	0.250 0.250 0.250		2 0 0	10 0 0	NR NR NR	NR NR NR	NR NR NR	12 0 0
State and tribal instituti control / engineering co		es						
AUL	0.500		0	0	3	NR	NR	3
State and tribal volunta	ry cleanup sit	es						
INDIAN VCP	0.500		0	0	0	NR	NR	0
State and tribal Brownfi	ields sites							
BROWNFIELDS	0.500		0	0	2	NR	NR	2
ADDITIONAL ENVIRONME	NTAL RECORD	<u>s</u>						
Local Brownfield lists								
US BROWNFIELDS	0.500		0	4	0	NR	NR	4
Local Lists of Landfill / Waste Disposal Sites	Solid							
HIST LF SWRCY INDIAN ODI DEBRIS REGION 9 ODI IHS OPEN DUMPS	0.500 0.500 0.500 0.500 0.500 0.500		0 0 0 0 0	0 0 0 0 0	0 0 0 0 0	NR NR NR NR NR	NR NR NR NR NR	0 0 0 0 0 0
Local Lists of Hazardou Contaminated Sites	is waste /							
US HIST CDL INVENTORY PART 201 CDL DEL PART 201 US CDL PFAS	0.001 0.500 1.000 0.001 1.000 0.001 0.500		0 7 1 0 0 0	NR 11 0 NR 0 NR 0	NR 29 4 NR 0 NR 0	NR NR 5 NR 1 NR NR	NR NR NR NR NR NR	0 47 10 0 1 0 0
Local Land Records								
LIENS LIENS 2	0.001 0.001		0 0	NR NR	NR NR	NR NR	NR NR	0 0
Records of Emergency	Release Repo	orts						
HMIRS SPILLS	0.001 0.001		0 0	NR NR	NR NR	NR NR	NR NR	0 0
Other Ascertainable Re	cords							
RCRA NonGen / NLR FUDS DOD	0.250 1.000 1.000		3 0 0	13 0 0	NR 0 0	NR 1 0	NR NR NR	16 1 0

Database	Search Distance (Miles)	Target Property	< 1/8	1/8 - 1/4	1/4 - 1/2	1/2 - 1	> 1	Total Plotted
	(<u></u>			
SCRD DRYCLEANERS	0.500		0	0	0	NR	NR	0
US FIN ASSUR	0.001		0	NR	NR	NR	NR	0
EPA WATCH LIST	0.001		0	NR	NR	NR	NR	0
2020 COR ACTION	0.250		0	0	NR	NR	NR	0
TSCA	0.001		0	NR	NR	NR	NR	0
TRIS	0.001		0	NR	NR	NR	NR	0
SSTS	0.001		0	NR	NR	NR	NR	0
ROD	1.000		0	0	0	0	NR	0
RMP	0.001		0	NR	NR	NR	NR	0
RAATS	0.001		0	NR	NR	NR	NR	0
PRP	0.001		0	NR	NR	NR	NR	0
PADS	0.001		0	NR	NR	NR	NR	0
ICIS	0.001		0	NR	NR	NR	NR	0
FTTS	0.001		0	NR	NR	NR	NR	0
MLTS	0.001		0	NR	NR	NR	NR	0
COAL ASH DOE	0.001		0	NR	NR	NR	NR	0
COAL ASH EPA	0.500		0	0	0	NR	NR	0
PCB TRANSFORMER	0.001		0	NR	NR	NR	NR	0
RADINFO	0.001		0	NR	NR	NR	NR	0
HIST FTTS	0.001		0	NR	NR	NR	NR	0
DOT OPS	0.001		0	NR	NR	NR	NR	0
CONSENT	1.000		0	0	0	0	NR	0
INDIAN RESERV	1.000		0	0	0	0	NR	0
FUSRAP	1.000		0	0	0	0	NR	0
	0.500		0	0	0	NR	NR	0
LEAD SMELTERS	0.001		0	NR	NR	NR	NR	0
	0.001		0	NR	NR	NR	NR	0
	0.250		0	0	NR	NR	NR	0
ABANDONED MINES FINDS	0.250 0.001		0 0	0 NR	NR NR	NR NR	NR NR	0 0
UXO	1.000		0	0	0	0	NR	0
ECHO	0.001		0	NR	NR	NR	NR	0
DOCKET HWC	0.001		0	NR	NR	NR	NR	0
FUELS PROGRAM	0.250		0	0	NR	NR	NR	0
AIRS	0.001		0	NR	NR	NR	NR	ŏ
ASBESTOS	0.001		Õ	NR	NR	NR	NR	Õ
BEA	0.500		5	15	21	NR	NR	41
COAL ASH	0.500		Ō	0	0	NR	NR	0
DRYCLEANERS	0.250		0	0	NR	NR	NR	0
Financial Assurance	0.001		0	NR	NR	NR	NR	0
LEAD	0.001		0	NR	NR	NR	NR	0
NPDES	0.001		0	NR	NR	NR	NR	0
UIC	0.001		0	NR	NR	NR	NR	0
WDS	0.001		0	NR	NR	NR	NR	0
MINES MRDS	0.001		0	NR	NR	NR	NR	0
EDR HIGH RISK HISTORICAL RECORDS								
EDR Exclusive Records								
EDR MGP	1.000		0	0	0	2	NR	2

Database	Search Distance (Miles)	Target Property	< 1/8	1/8 - 1/4	1/4 - 1/2	1/2 - 1	> 1	Total Plotted
EDR Hist Auto EDR Hist Cleaner	0.125 0.125		2 0	NR NR	NR NR	NR NR	NR NR	2 0
EDR RECOVERED GOVERNMENT ARCHIVES								
Exclusive Recovered Go	vt. Archives							
RGA PART 201 RGA LF RGA LUST	0.001 0.001 0.001		0 0 0	NR NR NR	NR NR NR	NR NR NR	NR NR NR	0 0 0
- Totals		0	27	67	79	9	0	182

NOTES:

TP = Target Property

NR = Not Requested at this Search Distance

Sites may be listed in more than one database

Database(s)

EDR ID Number EPA ID Number

A1 WNW < 1/8 0.027 mi.	SIR SPEEDY 350 S MAIN ST ANN ARBOR, MI 48104	RCRA-VSQG 1004724989 FINDS MIR000022152 ECHO
142 ft.	Site 1 of 6 in cluster A	
WNW < 1/8 0.027 mi.	350 S MAIN ST ANN ARBOR, MI 48104 Site 1 of 6 in cluster A RCRA-VSQG: Date Form Received by Agency: Handler Name: SIR SPEEDY Handler Address: Handler City,State,Zip: EPA ID: Contact Name: Contact Address: Contact Address: Contact Telephone: Contact Telephone: Contact Telephone: Contact Telephone: Contact Telephone: Contact Title: EPA Region: Land Type: Federal Waste Generator Description: Non-Notifier: Biennial Report Cycle: Accessibility: Active Site Indicator: State District Mailing Address: Mailing Address: Mailing Address: Mailing Address: Mailing Address: Mailing Address: Mailing Address: Mailing City,State,Zip: Owner Name: Operator Name: Operator Name: Operator Name: Operator Type: Short-Term Generator Activity: Impoter Activity: Mixed Waste Generator: Transporter Activity: Transfer Facility Activity: Recycler Activity with Storage: Small Quantity On-Site Burner Exemption:	FINDS MIR000022152 ECHO 19970310 350 S MAIN ST ANN ARBOR, MI 48104 MIR000022152 BASSEM KHAFAGI 350 S MAIN ST ANN ARBOR, MI 48104 313-997-9100 Not reported Not reported Soft reported Not reported Not reported Not reported Soft reported Not reported Not reported Not reported Not reported Not reported Not reported Not reported Soft reported Not reported Soft reported Not reported Not reported Not reported Soft reported Not reported Soft reported Not reported Not reported Not reported No No No No No No No No No No No No No
	Smelting Melting and Refining Furnace Exemption: Underground Injection Control: Off-Site Waste Receipt: Universal Waste Indicator: Universal Waste Destination Facility:	No No No No
	Federal Universal Waste Federal Universal Waste: Active Site Fed-Reg Treatment Storage and Disposal Facility: Active Site Converter Treatment storage and Disposal Facility: Active Site State-Reg Treatment Storage and Disposal Facility: Active Site State-Reg Handler:	No Not reported Not reported Not reported
	Federal Facility Indicator: Hazardous Secondary Material Indicator: Sub-Part K Indicator: Commercial TSD Indicator: Treatment Storage and Disposal Type: 2018 GPRA Permit Baseline:	Not reported NN Not reported No Not reported Not on the Baseline
	2018 GPRA Permit baseline: 2018 GPRA Renewals Baseline: Permit Renewals Workload Universe:	Not on the Baseline Not on the Baseline Not reported

Database(s)

EDR ID Number EPA ID Number

1004724989

SIR SPEEDY (Continued)

Permit Workload Universe: Permit Progress Universe: Post-Closure Workload Universe: Closure Workload Universe: 202 GPRA Corrective Action Baseline: Corrective Action Workload Universe: Subject to Corrective Action Universe: Non-TSDFs Where RCRA CA has Been Imposed Universe: TSDFs Potentially Subject to CA Under 3004 (u)/(v) Universe: TSDFs Only Subject to CA under Discretionary Auth Universe: Corrective Action Priority Ranking: Environmental Control Indicator: Institutional Control Indicator: Human Exposure Controls Indicator: Groundwater Controls Indicator: Operating TSDF Universe: Full Enforcement Universe: Significant Non-Complier Universe: Addressed Significant Non-Complier Universe: Significant Non-Complier Universe: Significant Non-Complier With a Compliance Schedule Universe: Financial Assurance Required: Handler Date of Last Change: Recognized Trader-Importer: Recognized Trader-Exporter: Importer of Spent Lead Acid Batteries:	Not reported Not reported Not reported No No No No No No No No NCAPS ranking No No N/A N/A N/A Not reported Not reported No No No No No No No No No No No No No
Importer of Spent Lead Acid Batteries:	No
Exporter of Spent Lead Acid Batteries:	No
Recycler Activity Without Storage:	Not reported
Manifest Broker:	Not reported
Sub-Part P Indicator:	No
	-

Hazardous Waste Summary: Waste Code: Waste Description:

D001 IGNITABLE WASTE

Handler - Owner Operator: Owner/Operator Indicator: Owner/Operator Name: Legal Status: Date Became Current: Date Ended Current: Owner/Operator Address: Owner/Operator City,State,Zip: Owner/Operator Telephone: Owner/Operator Telephone Ext: Owner/Operator Fax: Owner/Operator Email:

Owner/Operator Indicator: Owner/Operator Name: Legal Status: Date Became Current: Date Ended Current: Owner/Operator Address: Owner/Operator City,State,Zip: Operator KHAFAGI BASSEM Private 19700101 Not reported Owner

KHAFAGI BASSEM Private 19700101 Not reported Not reported Not reported

Database(s)

EDR ID Number EPA ID Number

1004724989

SIR SPEEDY (Contin	ued)			10
Owner/Operator Owner/Operator Owner/Operator Owner/Operator	Telephone Ext: Fax:		Not reported Not reported Not reported Not reported	
State District Ow Large Quantity H Recognized Trac Recognized Trac Spent Lead Acid	SIR SPEEDY enerator Description: ner: landler of Universal W ler Importer: ler Exporter: Battery Importer: Battery Exporter: cycler Activity:		19970310 Conditionally Exempt Small Quantity Generator Not reported No No No No Yes Not reported Not reported Not reported	
List of NAICS Code NAICS Code:	s and Descriptions: 1	11131		
NAICS Description	on: C	ORANGE GROVE	ES	
Facility Has Receive Violations:	ed Notices of Violation	ns:	No Violations Found	
Evaluation Action S Evaluations:	ummary:		No Evaluations Found	
FINDS: Registry ID:	11000370018	34		
Click Here:				
Environmental Inter	Conservation and R events and activities and treat, store, or c	onal information s Recovery Act (RC s related to faciliti dispose of hazard ck the notification	ystem that supports the Resource RA) program through the tracking of es that generate, transport, lous waste. RCRAInfo allows RCRA , permit, compliance, and nder RCRA.	
	Click this hyperlink v additional FINDS: d		your computer to access Site Report.	
ECHO: Envid: Registry ID: DFR URL: Name: Address: City,State,Zip:		1004724989 110003700184 http://echo.epa SIR SPEEDY 350 S MAIN S ANN ARBOR,	a.gov/detailed-facility-report?fid=110003700184 T	

MAP FINDINGS

Database(s)

EDR ID Number EPA ID Number

A2 SW < 1/8 0.028 mi.	402 S MAIN ANN ARBOR CITY, MI		BEA	S105768025 N/A
149 ft.	Site 2 of 6 in cluster A			
Relative: Lower Actual: 836 ft.	BEA: Name: Address: City,State,Zip: Secondary Address: BEA Number: District: Date Received: Submitter Name: Petition Determination: Petition Determination: Petition Disclosure: Category: Determination 20107A: Reviewer: Division Assigned: Location ID: Submittal Type: Submittal Type: Submittal Number: Approval Status: Workflow Status: Date Submitted: Date Completed: Township: Work Unit: Comments: Organization: Contact: Contact Type:	Not reported 402 S MAIN ANN ARBOR CITY, MI Not reported 399 Jackson 09/13/2002 Armada Oil & Gas Company Inc No Request 0 S No Request massonp STD Not reported Not reported		
A3 SW < 1/8 0.028 mi. 149 ft.	GRAPP & REEDS SERVICE 402 S MAIN ANN ARBOR, MI 48104 Site 3 of 6 in cluster A		EDR Hist Auto	1020831425 N/A
Relative: Lower	EDR Hist Auto			
Actual: 836 ft.	Year: Name: 1969 GRAPP & REEDS SERVICE 1970 GRAPP & REEDS SERVICE 1971 GRAPP & REEDS SERVICE 1972 GRAPP & REEDS SERVICE 1973 GRAPP & REEDS SERVICE 1974 GRAPP & REEDS SERVICE 1975 GRAPP & REEDS SERVICE 1983 GRAPP & REEDS SERVICE 1986 GRAPP & REEDS SERVICE 1986 GRAPP & REEDS SERVICE 1987 GRAPP & REEDS SERVICE 1988 GRAPP & REEDS SERVICE 1988 GRAPP & REEDS SERVICE 1989 GRAPP & REEDS SERVICE 1989 GRAPP & REEDS SERVICE 1991 SOUTH MAIN AMOCO 1992 SOUTH MAIN AMOCO	Type: Gasoline Service Stations Gasoline Service Stations		

MAP FINDINGS

Database(s)

EDR ID Number EPA ID Number

1020831425

GRAPP & REEDS SERVICE (Continued)

1993 1994 1995 1996 1997 1998 1999 2000 2002 2004	SOUTH MAIN AMOCO SOUTH MAIN AMOCO
2002 2004	SOUTH MAIN AMOCO SOUTH MAIN AMOCO

Federal Universal Waste:

Gasoline Service Stations
Gasoline Service Stations

G	1000466046
ST	MID985607720
)S	
0	

A4 SW < 1/8 0.028 mi. 149 ft.	EMRE FUEL INC 402 S MAIN ST ANN ARBOR, MI 48104 Site 4 of 6 in cluster A	RCRA-VSQG 1000466046 UST MID985607720 FINDS ECHO WDS
Relative: Lower Actual: 836 ft.	RCRA-VSQG: Date Form Received by Agency: Handler Name: EMRE FUEL INC Handler Address: Handler City,State,Zip: EPA ID: Contact Name: Contact Address: Contact City,State,Zip: Contact Telephone: Contact Fax: Contact Tax: Contact Title: EPA Region: Land Type: Federal Waste Generator Description: Non-Notifier: Biennial Report Cycle: Accessibility: Active Site Indicator: State District Mailing Address: Mailing City,State,Zip: Owner Name: Owner Type: Operator Name: Operator Name: Operator Name: Operator Name: Operator Name: Coperator Name: Coperator Name: Coperator Type: Short-Term Generator: Transfer Facility Activity: Mixed Waste Generator: Transfer Facility Activity: Recycler Activity with Storage: Small Quantity On-Site Burner Exemption: Smelting Melting and Refining Furnace Exemption: Underground Injection Control: Off-Site Waste Receipt: Universal Waste Indicator: Universal Waste Destination Facility:	20021231 402 S MAIN ST ANN ARBOR, MI 48104 MID985607720 NABIL HASSAN 402 S MAIN ST ANN ARBOR, MI 48104 313-761-1170 Not reported Not reported Not reported Not reported Not reported Not reported Handler Activities Not reported 402 S MAIN ST ANN ARBOR, MI 48104 AMOCO OIL CO Private MO No No No No No No No No
	Federal Universal Wester	No

No

Database(s)

EDR ID Number EPA ID Number

EMRE FUEL INC (Continued)

Ϋ́,	
Active Site Fed-Reg Treatment Storage and Disposal Facility:	Not reported
Active Site Converter Treatment storage and Disposal Facility:	Not reported
Active Site State-Reg Treatment Storage and Disposal Facility:	Not reported
Active Site State-Reg Handler:	
Federal Facility Indicator:	Not reported
Hazardous Secondary Material Indicator:	NN
Sub-Part K Indicator:	Not reported
Commercial TSD Indicator:	No
Treatment Storage and Disposal Type:	Not reported
2018 GPRA Permit Baseline:	Not on the Baseline
2018 GPRA Renewals Baseline:	Not on the Baseline
Permit Renewals Workload Universe:	Not reported
Permit Workload Universe:	Not reported
Permit Progress Universe:	Not reported
Post-Closure Workload Universe:	Not reported
Closure Workload Universe:	Not reported
202 GPRA Corrective Action Baseline:	No
Corrective Action Workload Universe:	No
Subject to Corrective Action Universe:	No
Non-TSDFs Where RCRA CA has Been Imposed Universe:	No
TSDFs Potentially Subject to CA Under 3004 (u)/(v) Universe:	No
TSDFs Only Subject to CA under Discretionary Auth Universe:	No
Corrective Action Priority Ranking:	No NCAPS ranking
Environmental Control Indicator:	No
Institutional Control Indicator:	No
Human Exposure Controls Indicator:	N/A
Groundwater Controls Indicator:	N/A
Operating TSDF Universe:	Not reported
Full Enforcement Universe:	Not reported
Significant Non-Complier Universe:	No
Unaddressed Significant Non-Complier Universe:	No
Addressed Significant Non-Complier Universe:	No
Significant Non-Complier With a Compliance Schedule Universe:	No
Financial Assurance Required:	Not reported
Handler Date of Last Change:	20110303
Recognized Trader-Importer:	No
Recognized Trader-Exporter:	No
Importer of Spent Lead Acid Batteries:	No
Exporter of Spent Lead Acid Batteries:	No
Recycler Activity Without Storage:	Not reported
Manifest Broker:	Not reported
Sub-Part P Indicator:	No

Hazardous Waste Summary: Waste Code: Waste Description:

D001 IGNITABLE WASTE

Handler - Owner Operator: Owner/Operator Indicator: Owner/Operator Name: Legal Status: Date Became Current: Date Ended Current: Owner/Operator Address: Owner/Operator City,State,Zip:

Owner AMOCO OIL CO Private 20010607 Not reported Not reported Not reported

Database(s)

EDR ID Number EPA ID Number

1000466046

EMRE FUEL INC (Continued)

Owner/Operator Telephone: Owner/Operator Telephone Ext: Owner/Operator Fax: Owner/Operator Email:

Owner/Operator Indicator: Owner/Operator Name: Legal Status: Date Became Current: Date Ended Current: Owner/Operator Address: Owner/Operator City,State,Zip: Owner/Operator Telephone: Owner/Operator Telephone Ext: Owner/Operator Fax: Owner/Operator Email:

Owner/Operator Indicator: Owner/Operator Name: Legal Status: Date Became Current: Date Ended Current: Owner/Operator Address: Owner/Operator City,State,Zip: Owner/Operator Telephone: Owner/Operator Telephone Ext: Owner/Operator Fax: Owner/Operator Email:

Owner/Operator Indicator: Owner/Operator Name: Legal Status: Date Became Current: Date Ended Current: Owner/Operator Address: Owner/Operator City,State,Zip: Owner/Operator Telephone: Owner/Operator Telephone Ext: Owner/Operator Fax: Owner/Operator Email:

Owner/Operator Indicator: Owner/Operator Name: Legal Status: Date Became Current: Date Ended Current: Owner/Operator Address: Owner/Operator City,State,Zip: Owner/Operator Telephone: Owner/Operator Telephone Ext: Owner/Operator Fax: Owner/Operator Email:

Owner/Operator Indicator: Owner/Operator Name: Legal Status: Date Became Current: Not reported Not reported Not reported Not reported Owner

AMOCO OIL CO Private 20010607 Not reported Not reported Not reported Not reported Not reported Not reported Not reported

Operator AMOCO OIL CO Private 20010607 Not reported Not reported Not reported Not reported Not reported Not reported Not reported

Operator AMOCO OIL CO Private 20010607 Not reported Not reported

Owner AMOCO OIL CO Private 20010607 Not reported Not reported Not reported Not reported Not reported Not reported Not reported

Operator AMOCO OIL CO Private 20010607

Database(s)

EDR ID Number EPA ID Number

1000466046

EMRE FUEL INC (Continued)

Date Ended Current: Owner/Operator Address: Owner/Operator City,State,Zip: Owner/Operator Telephone: Owner/Operator Telephone Ext: Owner/Operator Fax: Owner/Operator Email:

Owner/Operator Indicator: Owner/Operator Name: Legal Status: Date Became Current: Date Ended Current: Owner/Operator Address: Owner/Operator Telephone: Owner/Operator Telephone Ext: Owner/Operator Fax: Owner/Operator Email:

Owner/Operator Indicator: Owner/Operator Name: Legal Status: Date Became Current: Date Ended Current: Owner/Operator Address: Owner/Operator City,State,Zip: Owner/Operator Telephone: Owner/Operator Telephone Ext: Owner/Operator Fax: Owner/Operator Email:

Historic Generators:

Receive Date: Handler Name: EMRE FUEL INC Federal Waste Generator Description: State District Owner: Large Quantity Handler of Universal Waste: Recognized Trader Importer: Recognized Trader Exporter: Spent Lead Acid Battery Importer: Spent Lead Acid Battery Exporter: Current Record: Non Storage Recycler Activity: Electronic Manifest Broker:

Receive Date: Handler Name: EMRE FUEL INC Federal Waste Generator Description: State District Owner: Large Quantity Handler of Universal Waste: Recognized Trader Importer: Recognized Trader Exporter: Spent Lead Acid Battery Importer: Spent Lead Acid Battery Exporter: Current Record: Non Storage Recycler Activity: Not reported Operator AMOCO OIL CO Private 20010607 Not reported Owner AMOCO OIL CO Private 20010607 Not reported 19800101 Not a generator, verified

Not a generator, vering Not reported No No No No No No Not reported Not reported 19910305

Small Quantity Generator Not reported No No No No No Not reported

Database(s)

EDR ID Number EPA ID Number

1000466046

EMRE FUEL INC (Continued)

	OELINC (Continued)			10
Ele	ectronic Manifest Broker:		Not reported	
	eceive Date: andler Name: EMRE FUE	LINC	20010808	
Federal Waste Generator Description: State District Owner: Large Quantity Handler of Universal Waste: Recognized Trader Importer: Recognized Trader Exporter: Spent Lead Acid Battery Importer: Spent Lead Acid Battery Exporter: Current Record: Non Storage Recycler Activity:		-	Small Quantity Generator	
			Not reported	
		Waste:	No	
			No Not reported	
	ectronic Manifest Broker:		Not reported	
Da			00004004	
	eceive Date: andler Name: EMRE FUE	LINC	20021231	
	deral Waste Generator Description	-	Conditionally Exempt Small Quantity Generator	
	ate District Owner:		Not reported	
La	rge Quantity Handler of Universal	Waste:	No	
	ecognized Trader Importer:		No	
	cognized Trader Exporter:		No	
	ent Lead Acid Battery Importer:		No	
	ent Lead Acid Battery Exporter: Irrent Record:		No Yes	
	on Storage Recycler Activity:		Not reported	
	ectronic Manifest Broker:		Not reported	
NA	f NAICS Codes and Descriptions: AICS Code: AICS Description:	44719 OTHER GASOLIN	NE STATIONS	
	ty Has Received Notices of Violati	ons:	No Vislations Frund	
VIC	plations:		No Violations Found	
Evalu	ation Action Summary:			
Ev	aluations:		No Evaluations Found	
UST:				
Na	ame:		ONVENIENCE INC.	
		402 S MAIN ST		
	ty,State,Zip:	ANN ARBOR 481	04-2304	
	cility Type:	ACTIVE		
Facility ID:00005811Owner Name:SOUTH MAINOwner Address:402 S MAIN SOwner City:ANN ARBOROwner State:MIOwner Zip:48103				
Ov	vner Contact:	Not reported		
	vner Phone:	7347611170		
	ontact:	Daryoush Zahrare	9	
	ontact Phone:	(734) 780-5668		
Da	ate of Collection:	05/03/2002		

Database(s)

EDR ID Number EPA ID Number

EMRE FUEL INC (Continued)

Accuracy: 10 Horizontal Datum: Accuracy Value Unit: Source: Point Line Area: Desc Category: Method of Collection: District: Tank ID: 8 Capacity: Tank Status: Substance: Install Date: Remove Date: Tank Number: Tank Details Compartments: Tank Release Detection: Pipe Release Detection: **Piping Material:** Piping Type: Tank Construction: Impressed Device: Latitude: Longitude: Name: Address: City.State.Zip: Facility Type: Facility ID: Owner Name: Owner Address: Owner City: Owner State: MI Owner Zip: **Owner Contact:** Owner Phone: Contact: Contact Phone: Date of Collection: Accuracy: 10 Horizontal Datum: Accuracy Value Unit: Source: Point Line Area: Desc Category: Method of Collection: District: Tank ID: 7 Capacity: Tank Status: Substance: Install Date: Remove Date: Tank Number: Tank Details Compartments: Tank Release Detection:

NAD83 METERS STATE OF MICHIGAN POINT Plant Entrance (Freight) GPS Code Meas. Standard Positioning Service SA Off Region 2 - Jackson District Office 560 Removed from Ground Used Oil 10/25/1991 05/31/2008 Not reported 42.27782 -83.74921 MAIN STREET CONVENIENCE INC. 402 S MAIN ST ANN ARBOR 48104-2304 ACTIVE 00005811 SOUTH MAIN FUEL INC 402 S MAIN ST ANN ARBOR 48103 Not reported 7347611170 Daryoush Zahrare (734) 780-5668 05/03/2002 NAD83 METERS STATE OF MICHIGAN POINT Plant Entrance (Freight) GPS Code Meas. Standard Positioning Service SA Off Region 2 - Jackson District Office 12000 Currently In Use Gasoline 10/25/1991 Not reported Not reported Not reported Not reported

1000466046

Database(s)

EDR ID Number **EPA ID Number**

EMRE FUEL INC (Continued)

Name:

Source:

District:

Name:

Pipe Release Detection: Not reported Not reported Piping Material: Piping Type: Not reported Tank Construction: Not reported Impressed Device: No 42.27782 Latitude: -83.74921 Longitude: MAIN STREET CONVENIENCE INC. Address: 402 S MAIN ST City,State,Zip: ANN ARBOR 48104-2304 Facility Type: ACTIVE Facility ID: 00005811 **Owner Name:** SOUTH MAIN FUEL INC 402 S MAIN ST Owner Address: Owner City: ANN ARBOR MI **Owner State:** Owner Zip: 48103 **Owner Contact:** Not reported 7347611170 Owner Phone: Daryoush Zahrare Contact: (734) 780-5668 Contact Phone: Date of Collection: 05/03/2002 Accuracy: 10 Horizontal Datum: NAD83 Accuracy Value Unit: METERS STATE OF MICHIGAN Point Line Area: POINT Plant Entrance (Freight) Desc Category: Method of Collection: GPS Code Meas. Standard Positioning Service SA Off Region 2 - Jackson District Office Tank ID: 6 Capacity: 12000 Tank Status: Currently In Use Gasoline Substance: Install Date: 10/25/1991 Not reported Remove Date: Tank Number: Not reported Not reported Tank Details Compartments: Tank Release Detection: Not reported Not reported Pipe Release Detection: Piping Material: Not reported Piping Type: Not reported Not reported Tank Construction: Impressed Device: No Latitude: 42.27782 Longitude: -83.74921 MAIN STREET CONVENIENCE INC. Address: 402 S MAIN ST ANN ARBOR 48104-2304 City,State,Zip: Facility Type: ACTIVE Facility ID: 00005811 SOUTH MAIN FUEL INC **Owner Name: Owner Address:** 402 S MAIN ST Owner City: ANN ARBOR Owner State: MI

1000466046

Database(s)

EDR ID Number **EPA ID Number**

1000466046

EMRE FUEL INC (Continued)

Owner Zip:

Contact:

Source:

District:

Tank ID:

Capacity:

Tank Status:

Remove Date: Tank Number:

Piping Material:

Impressed Device:

Piping Type: Tank Construction:

Latitude:

Name:

Address:

City,State,Zip:

Facility Type: Facility ID:

Owner Name:

Owner City: Owner State:

Owner Zip:

Contact:

Source: Point Line Area:

District:

Tank ID:

Capacity:

Tank Status:

Owner Address:

Owner Contact:

Owner Phone:

Contact Phone:

Date of Collection: Accuracy:

Horizontal Datum:

Desc Category:

Accuracy Value Unit:

Method of Collection:

Longitude:

Tank Release Detection:

Pipe Release Detection:

Substance: Install Date:

Owner Contact: Owner Phone:

Contact Phone:

Date of Collection: Accuracy:

Horizontal Datum:

Point Line Area:

Desc Category:

Accuracy Value Unit:

Method of Collection:

48103 Not reported 7347611170 Daryoush Zahrare (734) 780-5668 05/03/2002 10 NAD83 METERS STATE OF MICHIGAN POINT Plant Entrance (Freight) GPS Code Meas. Standard Positioning Service SA Off Region 2 - Jackson District Office 5 12000 Currently In Use Gasoline 10/25/1991 Not reported Not reported Tank Details Compartments: Not reported Not reported Not reported Not reported Not reported Not reported No 42.27782 -83.74921 MAIN STREET CONVENIENCE INC. 402 S MAIN ST ANN ARBOR 48104-2304 ACTIVE 00005811 SOUTH MAIN FUEL INC 402 S MAIN ST ANN ARBOR MI 48103 Not reported 7347611170 Daryoush Zahrare (734) 780-5668 05/03/2002 10 NAD83 METERS STATE OF MICHIGAN POINT Plant Entrance (Freight) GPS Code Meas. Standard Positioning Service SA Off Region 2 - Jackson District Office 4 12000 Removed from Ground

Database(s)

EDR ID Number **EPA ID Number**

1000466046

EMRE FUEL INC (Continued)

Substance:

Install Date:

Remove Date:

Tank Number:

Piping Material:

Tank Construction:

Impressed Device:

Piping Type:

Latitude:

Name: Address:

Longitude:

City,State,Zip:

Facility Type: Facility ID:

Owner Name: Owner Address:

Owner City: **Owner State:**

Owner Zip:

Contact:

Source:

District:

Tank ID:

Capacity:

Tank Status: Substance:

Install Date:

Remove Date:

Tank Number:

Piping Material:

Tank Construction:

Impressed Device:

Piping Type:

Latitude:

Name:

Address:

City,State,Zip:

Longitude:

Owner Contact:

Contact Phone:

Date of Collection: Accuracy:

Horizontal Datum: Accuracy Value Unit:

Point Line Area:

Desc Category:

Method of Collection:

Owner Phone:

Gasoline 04/28/1970 10/25/1991 Not reported Tank Details Compartments: Not reported Tank Release Detection: Not reported Not reported Pipe Release Detection: Not reported Not reported Not reported Not reported 42.27782 -83.74921 MAIN STREET CONVENIENCE INC. 402 S MAIN ST ANN ARBOR 48104-2304 ACTIVE 00005811 SOUTH MAIN FUEL INC 402 S MAIN ST ANN ARBOR MI 48103 Not reported 7347611170 Daryoush Zahrare (734) 780-5668 05/03/2002 10 NAD83 METERS STATE OF MICHIGAN POINT Plant Entrance (Freight) GPS Code Meas. Standard Positioning Service SA Off Region 2 - Jackson District Office 3 12000 Removed from Ground Gasoline 04/28/1970 10/25/1991 Not reported Not reported Tank Details Compartments: Tank Release Detection: Not reported Pipe Release Detection: Not reported Not reported Not reported Not reported Not reported 42.27782 -83.74921 MAIN STREET CONVENIENCE INC. 402 S MAIN ST

ANN ARBOR 48104-2304

Database(s)

EDR ID Number EPA ID Number

EMRE FUEL INC (Continued)

Facility Type: Facility ID: Owner Name: Owner Address: Owner City: Owner State: Owner Zip: Owner Contact: Owner Phone: Contact: Contact Phone: Date of Collection: Accuracy: Horizontal Datum: Accuracy Value Unit: Source: Point Line Area: Desc Category: Method of Collection: District: Tank ID: Capacity: Tank Status: Substance: Install Date: Remove Date: Tank Number: Tank Details Compartments: Tank Release Detection: Pipe Release Detection: Piping Material: Piping Type: Tank Construction: Impressed Device: Latitude: Longitude: Name: Address: City,State,Zip: Facility Type: Facility ID: Owner Name: Owner Address: Owner City: Owner State: Owner Zip: **Owner Contact: Owner Phone:** Contact: Contact Phone: Date of Collection: Accuracy: Horizontal Datum: Accuracy Value Unit:

Source: Point Line Area: ACTIVE 00005811 SOUTH MAIN FUEL INC 402 S MAIN ST ANN ARBOR MI 48103 Not reported 7347611170 Daryoush Zahrare (734) 780-5668 05/03/2002 10 NAD83 METERS STATE OF MICHIGAN POINT Plant Entrance (Freight) GPS Code Meas. Standard Positioning Service SA Off Region 2 - Jackson District Office 2 8000 Removed from Ground Gasoline 04/28/1970 10/25/1991 Not reported 42.27782 -83.74921 MAIN STREET CONVENIENCE INC. 402 S MAIN ST ANN ARBOR 48104-2304 ACTIVE 00005811 SOUTH MAIN FUEL INC 402 S MAIN ST ANN ARBOR MI 48103 Not reported 7347611170 Daryoush Zahrare (734) 780-5668 05/03/2002 10 NAD83 METERS STATE OF MICHIGAN POINT

1000466046

Database(s)

EDR ID Number EPA ID Number

EMRE F

1000466046

MRE FUEL INC (Continued)					
Desc Category: Method of Collection: District: Tank ID: Capacity: Tank Status: Substance: Install Date: Remove Date: Tank Number: Tank Number: Tank Details Compartments: Tank Release Detection: Pipe Release Detection: Piping Material: Piping Type: Tank Construction: Impressed Device: Latitude: Longitude:	Plant Entrance (Freight) GPS Code Meas. Standard Positioning Service SA Off Region 2 - Jackson District Office 1 550 Removed from Ground Used Oil 04/28/1970 10/25/1991 Not reported Not reported And reported Not re				
FINDS: Registry ID: 1100	03653877				
Click Here:					
Conservation events and and treat, so program sta	on System: s a national information system that supports the Resource on and Recovery Act (RCRA) program through the tracking of activities related to facilities that generate, transport, tore, or dispose of hazardous waste. RCRAInfo allows RCRA aff to track the notification, permit, compliance, and action activities required under RCRA.				
<u>Click this hyperlink</u> while viewing on your computer to access additional FINDS: detail in the EDR Site Report.					
ECHO: Envid: Registry ID: DFR URL: Name: Address: City,State,Zip:	1000466046 110003653877 http://echo.epa.gov/detailed-facility-report?fid=110003653877 EMRE FUEL INC 402 S MAIN ST ANN ARBOR, MI 48104				
WDS: Name: Address: City,State,Zip: Site Id: WMD Id: Site Specific Name: Mailing Address: Mailing City/State/Zip: Mailing County:	EMRE FUEL INC 402 S MAIN ST ANN ARBOR, MI 48104 MID985607720 404664 SOUTH MAIN BP 402 S MAIN ST 48104 WASHTENAW				

Database(s)

EDR ID Number EPA ID Number

A5 SW	MAIN STREET CONVENIENCE 402 S MAIN ST		LUST BEA	S121113743 N/A
< 1/8 0.028 mi.	ANN ARBOR, MI 48104	I	Financial Assurance	
149 ft.	Site 5 of 6 in cluster A			
Relative: Lower Actual: 836 ft.	LUST: Name: Address: City,State,Zip: Facility ID: Source: Owner Name: Owner Address: Owner City,St,Zip: Owner Contact: Owner Phone: Country: District: Site Name: Latitude: Longitude: Date of Collection: Method of Collection: Accuracy: Accuracy Value Unit: Horizontal Data: Point Line Area: Desc Category: Regulatory Program: Risk Condition: Project Manager: Senate District: House District: US Congressional District: Leak Number: Release Date: Substance Released: Release Status: Release Closed Date: BEA: Name: Address: City,State,Zip:	C-0296-02 05/22/2002 Gasoline Closed 05/30/2003 C-2274-91 10/25/1991 Unknown Closed 01/10/1995 MAIN STREET CONVENIENCE INC. 402 S MAIN ST ANN ARBOR, MI 48104	f	
	Secondary Address: BEA Number:	Not reported		
	District: Date Received:	Not reported 09/13/2002		
	Submitter Name:	Not reported		
	Petition Determination: Petition Disclosure:	Not reported Not reported		
	Category:	Not reported		

Database(s)

EDR ID Number EPA ID Number

MAIN STREET CONVENIENCE INC. (Continued)

Determination 20107A: Not reported Not reported Reviewer: Division Assigned: Not reported Location ID: 00005811 Submittal Type: **Baseline Environmental Assessment** Submittal Number: B200200399JK Approval Status: **RRD** Received Submitted Workflow Status: Date Submitted: 2004-01-31 07:29:04 Date Completed: Not reported Township: Ann Arbor Work Unit: Jackson Comments: **RECORD MANAGER (LKG)** Organization: Armada Oil & Gas Company Inc Mr Allie Berry Contact: Contact Type: Submitter Contact

FINANCIAL ASSURANCE 3:

Name: Address: City,State,Zip: Facility ID: Exempt: Expiration Date: Bond Rating Tests: Commerical Insurance: Guarantee: Letter of Credit: Risk Retention Group: Self Insurance: State Funds: Surety Bond: Trust Funds: Year:

MAIN STREET CONVENIENCE INC. 402 S MAIN ST ANN ARBOR, MI 48104-2304 00005811 No 08/22/2020 Not reported Not reported Not reported Not reported Not reported Not reported CHECKED Not reported Not reported 2019

A6 NW < 1/8 0.033 mi. 173 ft.	PRICKLY PEAR RESTAURANT 328 S MAIN ST ANN ARBOR, MI 48104 Site 6 of 6 in cluster A	RCRA NonGen / NLR FINDS ECHO	1018276029 MIK180130292
Relative: Lower Actual: 836 ft.	RCRA NonGen / NLR: Date Form Received by Agency: Handler Name: Handler Address: Handler City,State,Zip: EPA ID: Contact Name: Contact Address: Contact City,State,Zip: Contact Telephone: Contact Telephone: Contact Fax: Contact Fax: Contact Email: Contact Title: EPA Region: Land Type: Federal Waste Generator Description	20151215 PRICKLY PEAR RESTAURANT 328 S MAIN ST ANN ARBOR, MI 48104 MIK180130292 MIKE GATIEN Not reported Not reported 734-975-1970 734-975-1973 MIKEG@APPLIEDENV.COM Not reported 05 Private Not a generator, verified	

S121113743

Database(s)

EDR ID Number EPA ID Number

PRICKLY PEAR RESTAURANT (Continued)

Niew Nie (Mein	Not see esta d
Non-Notifier:	Not reported
Biennial Report Cycle:	Not reported
Accessibility:	Not reported
Active Site Indicator:	Not reported
State District Owner:	Not reported
State District:	Not reported
Mailing Address:	328 S MAIN ST
Mailing City,State,Zip:	ANN ARBOR, MI 48104
Owner Name:	KENNITH & MARGARET LUDWIG
Owner Type:	Private
Operator Name:	KENNITH & MARGARET LUDWIG
Operator Type:	Private
Short-Term Generator Activity:	No
Importer Activity:	No
Mixed Waste Generator:	No
Transporter Activity:	No
Transfer Facility Activity:	No
Recycler Activity with Storage:	No
Small Quantity On-Site Burner Exemption:	No
Smelting Melting and Refining Furnace Exemption:	No
Underground Injection Control:	No
Off-Site Waste Receipt:	No
Universal Waste Indicator:	No
Universal Waste Destination Facility:	No
Federal Universal Waste:	No
Active Site Fed-Reg Treatment Storage and Disposal Facility:	Not reported
Active Site Converter Treatment storage and Disposal Facility:	Not reported
Active Site Converter Treatment Storage and Disposal Facility:	Not reported
Active Site State-Reg Handler:	
Federal Facility Indicator:	Not reported
Hazardous Secondary Material Indicator:	NN
Sub-Part K Indicator:	
Commercial TSD Indicator:	Not reported No
Treatment Storage and Disposal Type:	Not reported
2018 GPRA Permit Baseline:	Not on the Baseline
2018 GPRA Renewals Baseline:	Not on the Baseline
Permit Renewals Workload Universe:	Not reported
Permit Workload Universe:	Not reported
Permit Progress Universe:	Not reported
Post-Closure Workload Universe:	Not reported
Closure Workload Universe:	Not reported
202 GPRA Corrective Action Baseline:	No
Corrective Action Workload Universe:	No
Subject to Corrective Action Universe:	No
Non-TSDFs Where RCRA CA has Been Imposed Universe:	No
TSDFs Potentially Subject to CA Under 3004 (u)/(v) Universe:	No
TSDFs Only Subject to CA under Discretionary Auth Universe:	No
Corrective Action Priority Ranking:	No NCAPS ranking
Environmental Control Indicator:	No
Institutional Control Indicator:	No
Human Exposure Controls Indicator:	N/A
Groundwater Controls Indicator:	N/A
Operating TSDF Universe:	Not reported
Full Enforcement Universe:	Not reported
Significant Non-Complier Universe:	No
Unaddressed Significant Non-Complier Universe:	No
Addressed Significant Non-Complier Universe:	No
. aa. oood olymnount for oompilor onvolot.	

Database(s)

EDR ID Number EPA ID Number

PRICKLY PEAR RESTAURANT (Continued)

Significant Non-Complier With a Compliance Schedule Universe:	No
Financial Assurance Required:	Not reported
Handler Date of Last Change:	20160203
Recognized Trader-Importer:	No
Recognized Trader-Exporter:	No
Importer of Spent Lead Acid Batteries:	No
Exporter of Spent Lead Acid Batteries:	No
Recycler Activity Without Storage:	Not reported
Manifest Broker:	Not reported
Sub-Part P Indicator:	No

Hazardous Waste Summary: Waste Code: Waste Description:

D001 IGNITABLE WASTE

Handler - Owner Operator: Owner/Operator Indicator: Owner/Operator Name: Legal Status: Date Became Current: Date Ended Current: Owner/Operator Address: Owner/Operator City,State,Zip: Owner/Operator Telephone: Owner/Operator Telephone Ext: Owner/Operator Fax: Owner/Operator Email:

Owner/Operator Indicator: Owner/Operator Name: Legal Status: Date Became Current: Date Ended Current: Owner/Operator Address: Owner/Operator City,State,Zip: Owner/Operator Telephone: Owner/Operator Telephone Ext: Owner/Operator Fax: Owner/Operator Email:

Owner/Operator Indicator: Owner/Operator Name: Legal Status: Date Became Current: Date Ended Current: Owner/Operator Address: Owner/Operator City,State,Zip: Owner/Operator Telephone: Owner/Operator Telephone Ext: Owner/Operator Fax: Owner/Operator Email:

Owner/Operator Indicator: Owner/Operator Name: Legal Status: Owner KENNITH & MARGARET LUDWIG Private 19920601 Not reported Not reported

Owner KENNITH & MARGARET LUDWIG Private 19920601 Not reported Not reported

Operator KENNITH & MARGARET LUDWIG Private 19920601 Not reported Not reported

Operator KENNITH & MARGARET LUDWIG Private

1018276029

PRICKLY PEAR RESTAURANT (Continued)

MAP FINDINGS

Database(s)

Date Became Current:	19920601
Date Ended Current:	Not reported
Owner/Operator Address:	Not reported
Owner/Operator City,State,Zip:	Not reported
Owner/Operator Telephone:	Not reported
Owner/Operator Telephone Ext:	Not reported
Owner/Operator Fax:	Not reported
Owner/Operator Email:	Not reported
Historic Generators:	
Receive Date:	20151210
Handler Name: PRICKLY PEAR RESTA	AURANT
Federal Waste Generator Description:	Large Quantity Generator
State District Owner:	Not reported
Large Quantity Handler of Universal Waste:	No
Recognized Trader Importer:	No
Recognized Trader Exporter:	No
Spent Lead Acid Battery Importer:	No
Spent Lead Acid Battery Exporter:	No
Current Record:	No
Non Storage Recycler Activity:	Not reported
Electronic Manifest Broker:	Not reported
	00151015
Receive Date:	20151215
Handler Name: PRICKLY PEAR RESTA	-
Federal Waste Generator Description:	Not a generator, verified
State District Owner:	Not reported
Large Quantity Handler of Universal Waste:	No
Recognized Trader Importer:	No
Recognized Trader Exporter:	No
Spent Lead Acid Battery Importer:	No
Spent Lead Acid Battery Exporter:	No
Current Record:	Yes
Non Storage Recycler Activity:	Not reported
Electronic Manifest Broker:	Not reported
List of NAICS Codes and Descriptions:	
NAICS Code: 722511	
	VICE RESTAURANTS
Facility Has Received Notices of Violations:	
Violations:	No Violations Found
Evaluation Action Summary:	
Evaluation Action Summary.	No Evaluations Found
FINDS:	
Registry ID: 110067205740	
Click Here:	
Environmental Interest/Information System:	
	ation system that supports the Resource
	ct (RCRA) program through the tracking of
	, , , , , , , , , , , , , , , , , , ,

EDR ID Number Database(s) EPA ID Number

PRICKLY PEAR RESTAURANT (Continued) 1018276029 events and activities related to facilities that generate, transport, and treat, store, or dispose of hazardous waste. RCRAInfo allows RCRA program staff to track the notification, permit, compliance, and corrective action activities required under RCRA. Click this hyperlink while viewing on your computer to access additional FINDS: detail in the EDR Site Report. ECHO: Envid: 1018276029 Registry ID: 110067205740 DFR URL: http://echo.epa.gov/detailed-facility-report?fid=110067205740 Name: PRICKLY PEAR RESTAURANT 328 S MAIN ST Address: City,State,Zip: ANN ARBOR, MI 48104 **B7** DTE ELECTRIC COMPANY RCRA-VSQG 1018276197 South 425 S MAIN ST FINDS MIK486112092 < 1/8 ANN ARBOR, MI 48104 ECHO 0.051 mi. Site 1 of 2 in cluster B 271 ft. Relative: RCRA-VSQG: Higher Date Form Received by Agency: 20151216 Handler Name: DTE ELECTRIC COMPANY Actual: Handler Address: 425 S MAIN ST 840 ft. Handler City, State, Zip: ANN ARBOR, MI 48104 EPA ID: MIK486112092 BETTY WHITE-CLARK Contact Name: Contact Address: Not reported Contact City, State, Zip: Not reported Contact Telephone: 313-235-7382 Contact Fax: 313-235-5018 WHITE-CLARKB@DTEENERGY.COM Contact Email: Contact Title: Not reported 05 EPA Region: Land Type: Private Federal Waste Generator Description: Conditionally Exempt Small Quantity Generator Non-Notifier: Not reported **Biennial Report Cycle:** Not reported Accessibility: Not reported Active Site Indicator: Handler Activities State District Owner: Not reported State District: Not reported Mailing Address: ONE ENERGY PLAZA Mailing City, State, Zip: DETROIT, MI 48226 **Owner Name:** DTE ELECTRIC COMPANY Owner Type: Private **Operator Name:** DTE ELECTRIC COMPANY Operator Type: Private Short-Term Generator Activity: No Importer Activity: No Mixed Waste Generator: No Transporter Activity: No Transfer Facility Activity: No Recycler Activity with Storage: No Small Quantity On-Site Burner Exemption: No Smelting Melting and Refining Furnace Exemption: No

Database(s)

EDR ID Number EPA ID Number

DTE ELECTRIC COMPANY (Continued)

Underground Injection Control:	No
Off-Site Waste Receipt:	No
Universal Waste Indicator:	No
Universal Waste Destination Facility:	No
Federal Universal Waste:	No
Active Site Fed-Reg Treatment Storage and Disposal Facility:	Not reported
Active Site Converter Treatment storage and Disposal Facility:	Not reported
Active Site State-Reg Treatment Storage and Disposal Facility:	Not reported
Active Site State-Reg Handler:	 NI / / I
Federal Facility Indicator:	Not reported
Hazardous Secondary Material Indicator:	NN
Sub-Part K Indicator:	Not reported
Commercial TSD Indicator:	No
Treatment Storage and Disposal Type:	Not reported
2018 GPRA Permit Baseline:	Not on the Baseline
2018 GPRA Renewals Baseline:	Not on the Baseline
Permit Renewals Workload Universe:	Not reported
Permit Workload Universe:	Not reported
Permit Progress Universe:	Not reported
Post-Closure Workload Universe:	Not reported
Closure Workload Universe:	Not reported
202 GPRA Corrective Action Baseline:	No
Corrective Action Workload Universe:	No
Subject to Corrective Action Universe:	No
Non-TSDFs Where RCRA CA has Been Imposed Universe:	No
TSDFs Potentially Subject to CA Under 3004 (u)/(v) Universe:	No
TSDFs Only Subject to CA under Discretionary Auth Universe:	No
Corrective Action Priority Ranking:	No NCAPS ranking
Environmental Control Indicator:	No
Institutional Control Indicator:	No
Human Exposure Controls Indicator:	N/A
Groundwater Controls Indicator:	N/A
Operating TSDF Universe:	Not reported
Full Enforcement Universe:	Not reported
Significant Non-Complier Universe:	No
Unaddressed Significant Non-Complier Universe:	No
Addressed Significant Non-Complier Universe:	No
Significant Non-Complier With a Compliance Schedule Universe:	No
Financial Assurance Required:	Not reported
Handler Date of Last Change:	20160108
Recognized Trader-Importer:	No
Recognized Trader-Exporter:	No
Importer of Spent Lead Acid Batteries:	No
Exporter of Spent Lead Acid Batteries:	No
Recycler Activity Without Storage:	Not reported
Manifest Broker:	Not reported
Sub-Part P Indicator:	No

Hazardous Waste Summary: Waste Code: Waste Description:

D001 IGNITABLE WASTE

Handler - Owner Operator: Owner/Operator Indicator: Owner/Operator Name:

Operator DTE ELECTRIC COMPANY

Database(s)

EDR ID Number EPA ID Number

1018276197

DTE ELECTRIC COMPANY (Continued)					
Legal Status:	Private				
Date Became Current:	20151216				
Date Ended Current:	Not reported				
Owner/Operator Address:	Not reported				
Owner/Operator City,State,Zip:	Not reported				
Owner/Operator Telephone:	Not reported				
Owner/Operator Telephone Ext:	Not reported				
Owner/Operator Fax:	Not reported				
Owner/Operator Email:	Not reported				
Owner/Operator Indicator:	Owner				
Owner/Operator Name:	DTE ELECTRIC COMPANY				
Legal Status:	Private				
Date Became Current:	20151216				
Date Ended Current:	Not reported				
Owner/Operator Address:	Not reported				
Owner/Operator City,State,Zip:	Not reported				
Owner/Operator Telephone:	Not reported				
Owner/Operator Telephone Ext:	Not reported				
Owner/Operator Fax:	Not reported				
Owner/Operator Email:	Not reported				
Historic Generators:					
Receive Date:	20151216				
Handler Name: DTE ELECTRIC COMPANY					
Federal Waste Generator Description:	Conditionally Exempt Small Quantity Generator				
State District Owner:	Not reported				
Large Quantity Handler of Universal Waste:	No				
Recognized Trader Importer:	No				
Recognized Trader Exporter:	No				
Spent Lead Acid Battery Importer:	No				
Spent Lead Acid Battery Exporter:	No				
Current Record:	Yes				
Non Storage Recycler Activity:	Not reported				
Electronic Manifest Broker:	Not reported				
List of NAICS Codes and Descriptions:					
NAICS Code: 221112					
NAICS Description: FOSSIL FUEL EL	ECTRIC POWER GENERATION				
Facility Has Received Notices of Violations:					
Violations:	No Violations Found				
violations.					
Evaluation Action Summary:					
Evaluations:	No Evaluations Found				
FINDS:					
Registry ID: 110067206419					
Registry ID. 110007200419					
Click Here:					
Environmental Interest/Information System:					
RCRAInfo is a national information sy					
Conservation and Recovery Act (RCRA) program through the tracking of					

EDR ID Number Database(s) **EPA ID Number**

DTE ELECTRIC COMPANY (Continued) events and activities related to facilities that generate, transport, and treat, store, or dispose of hazardous waste. RCRAInfo allows RCRA program staff to track the notification, permit, compliance, and corrective action activities required under RCRA. Click this hyperlink while viewing on your computer to access additional FINDS: detail in the EDR Site Report. ECHO: Envid: 1018276197 Registry ID: 110067206419 DFR URL: http://echo.epa.gov/detailed-facility-report?fid=110067206419 Name: DTE ELECTRIC COMPANY Address: 425 S MAIN ST ANN ARBOR, MI 48104 City,State,Zip: **B**8 SOUTH MAIN PROPERTY LLC EDR Hist Auto 1021141488 South 425 S MAIN ST STE 104 N/A ANN ARBOR, MI 48104 < 1/8 0.051 mi. 271 ft. Site 2 of 2 in cluster B Relative: EDR Hist Auto Higher Year: Name: Type: Actual: 840 ft. 2005 SOUTH MAIN PROPERTY LLC Gasoline Service Stations, NEC 2006 SOUTH MAIN PROPERTY LLC Gasoline Service Stations, NEC Gasoline Service Stations, NEC 2007 SOUTH MAIN PROPERTY LLC 2008 SOUTH MAIN PROPERTY LLC Gasoline Service Stations, NEC 2011 **IREDELL TRANSMISSION** Automotive Transmission Repair Shops

C9

NNE **314 SOUTH FORTH AVENUE**

< 1/8 WASHTENAW (County), MI 48104

0.056 mi.

Site 1 of 3 in cluster C 296 ft.

Relative: Higher	INVENTORY: Name:	Not reported
Actual: 842 ft.	Address: City,State,Zip: Bea Number: Township: District: Data Source: Latitude:	314 SOUTH FORTH AVENUE MI 48104 201401335JK Ann Arbor City Jackson BEA 42.27899
	Longitude:	-83.74778

INVENTORY S116710604 N/A

MAP FINDINGS

Database(s)

C10 NNE < 1/8 0.060 mi. 315 ft.	314 SOUTH FOURTH WASHTENAW (Coun Site 2 of 3 in cluster (ty), MI 48104		INVENTORY	S116710605 N/A
Relative: Higher Actual: 843 ft.	INVENTORY: Name: Address: City,State,Zip: Bea Number: Township: District: Data Source: Latitude: Longitude:	Not reported 314 SOUTH FOURTH A MI 48104 201401336JK Ann Arbor City Jackson BEA 42.27899 -83.74778	AVENUE		
C11 NNE < 1/8 0.060 mi. 315 ft.	314 SOUTH FOURTH 314 SOUTH FOURTH ANN ARBOR, MI 481 Site 3 of 3 in cluster (AVENUE 04		INVENTORY BEA	S117324828 N/A
Relative: Higher Actual: 843 ft.	INVENTORY: Name: Address: City,State,Zip: Bea Number: Township: District: Data Source: Latitude: Longitude:	314 SOUTH FOURTH S 314 SOUTH FOURTH / ANN ARBOR, MI 48104 Not reported Ann Arbor City Jackson Part 201 42.27899 -83.74778	AVENUE		
	BEA: Name: Address: City,State,Zip: Secondary Addre BEA Number: District: Date Received: Submitter Name: Petition Determin Petition Disclosu Category: Determination 20 Reviewer: Division Assignet Location ID: Submittal Type: Submittal Type: Submittal Numbe Approval Status: Workflow Status: Date Completed: Township: Work Unit: Comments:	nation: re: 0107A: d: er:	314 SOUTH FOURTH STREET 314 SOUTH FOURTH AVENUE ANN ARBOR, MI 48104 Not reported Not reported 06/17/2014 Not reported Not reported Not reported Not reported Not reported Not reported Not reported Not reported 81000594 Baseline Environmental Assessment B201401336JK RRD Received Submitted 2014-06-20 10:32:08 Not reported Ann Arbor City Jackson RECORD MANAGER Category B1 Associ	ated Site ID # - 810	000594 REVIEW

EDR ID Number Database(s) **EPA ID Number**

OUTH FOURTH STREET (Continued)	S117324828
	CONCLUSION: BEA identifies a new concern, in whole or in part, and assessment of the available information indicates no imminent, ongoing or evident future significant risk exists. FURTHER ASSESSMENT, NOTIFICATION, AND/OR MITIGATION ACTION TO BE TAKEN: None No othe
Organization	information at this time.
Organization: Contact:	RCAA Development, LLC James E. Dixon
Contact Type:	Submitter Contact
contact Type.	Submitter Contact
Name:	314 SOUTH FOURTH STREET
Address:	314 SOUTH FOURTH AVENUE
City,State,Zip:	ANN ARBOR, MI 48104
Secondary Address:	Not reported
BEA Number:	Not reported
District:	Not reported
Date Received:	06/17/2014
Submitter Name:	Not reported
Petition Determination:	Not reported
Petition Disclosure:	Not reported
Category:	Not reported
Determination 20107A:	Not reported
Reviewer:	Not reported
Division Assigned:	Not reported
Location ID:	81000594
Submittal Type:	Baseline Environmental Assessment
Submittal Number:	B201401335JK
Approval Status:	RRD Received
Workflow Status:	Submitted
Date Submitted:	2014-06-20 10:26:42
Date Completed:	Not reported
Township:	Ann Arbor City
Work Unit:	Jackson
Comments:	RECORD MANAGER Category B1 Associated ID # - 81000594. REVIEW
	CONCLUSION: BEA identifies a new concern, in whole or in part, and
	assessment of the available information indicates no imminent, ongoing
	or evident future significant risk exists. FURTHER ASSESSMENT, NOTIFICATION, AND/OR MITIGATION ACTION TO BE TAKEN: None No othe
	information at this time.
Organization:	Amway Hotel Corporation
Contact:	James E. Dixon
	Submitter Contact
Contact Type:	Submitter Contact

D12 350 SOUTH FIFTH AVENUE East **350 SOUTH FIFTH AVENUE**

< 1/8 ANN ARBOR, MI 48104

0.084 mi. 445 ft.

Site 1 of 4 in cluster D

Relative: Higher INVENTORY: Name: 350 SOUTH FIFTH AVENUE Address: 350 SOUTH FIFTH AVENUE Actual: City,State,Zip: ANN ARBOR, MI 48104 853 ft. Bea Number: Not reported Township: Ann Arbor City District: Jackson Data Source: Part 201 42.27814 Latitude: -83.74683 Longitude:

INVENTORY S117324832 BEA N/A

TC6744442.11s Page 33

\$117324828

BEA:

MAP FINDINGS

Database(s)

EDR ID Number **EPA ID Number**

350 SOUTH FIFTH AVENUE (Continued)

350 SOUTH FIFTH AVENUE Name: 350 SOUTH FIFTH AVENUE Address: City,State,Zip: ANN ARBOR, MI 48104 Secondary Address: Not reported Not reported **BEA Number:** Not reported District: Date Received: 05/06/2014 Submitter Name: Not reported Petition Determination: Not reported Petition Disclosure: Not reported Not reported Category: Determination 20107A: Not reported Reviewer: Not reported Division Assigned: Not reported 81000600 Location ID: Submittal Type: **Baseline Environmental Assessment** Submittal Number: B201401321JK Approval Status: **RRD** Received Workflow Status: Submitted 2014-05-09 09:46:06 Date Submitted: Date Completed: Not reported Township: Ann Arbor City Work Unit: Jackson CONTENT MANAGER Category A1 Associated Site ID # - 81000600 REVIEW Comments: CONCLUSION: BEA is entirely of previously identified concerns, and concerns have already been dealt with appropriately. FURTHER ASSESSMENT, NOTIFICATION, AND/OR MITIGATION ACTION TO BE TAKEN: None No other information at this time. Organization: Fifth Fourth LLC Mark J. Quimby Contact: Contact Type: Submitter Contact 350 SOUTH FIFTH AVENUE Name: 350 SOUTH FIFTH AVENUE Address: ANN ARBOR, MI 48104 City,State,Zip: Secondary Address: Not reported **BEA Number:** Not reported District: Not reported 12/26/2018 Date Received: Submitter Name: Not reported Petition Determination: Not reported Petition Disclosure: Not reported Category: Not reported Determination 20107A: Not reported Not reported Reviewer: **Division Assigned:** Not reported 81000600 Location ID: **Baseline Environmental Assessment** Submittal Type: Submittal Number: B201801708JK Approval Status: **RRD** Received Workflow Status: Submitted 2019-01-09 10:35:02 Date Submitted: Date Completed: Not reported Ann Arbor City Township: Work Unit: Jackson Comments: Not reported

Database(s)

Organization: City of Ann Arbor Mr. Trop Helmick Contact Type: Submitter Contact P13 CITY OF ANN ARBOR Rest S05 STH AVE ANN ARBOR, ML 48104 Outsing ANN ARBOR, ML 48104 ANN ARBOR, ML 48104 MIK153212 ANN ARBOR, ML 48104 Stite 2 of 4 in cluster D Relative: RCRA NonGen / NLR: Higher Date Form Received by Agency: Handler Address: CITY OF ANN ARBOR Handler Address: ANN ARBOR, ML 48104 Handler City, State, Zpp: ANN ARBOR, ML 48104 Handler City, State, Zpp: Not reported Contact Address: ADRIAN IRAOLA Contact Tables: ADRIAN IRAOLA Contact Tables: ADRIAN IRAOLA Contact Tables: Not reported Contact Tables: Not repor		350 SOUTH FIFTH AVENUE (Continued)			S117324832
Contact Type: Submitter Contact Type: Submitter Contact Actual Type: Submitter Contact RCRA NonGen / NLR 101078467 RCRA NonGen / NLR 101078467 ANN ARBOR, MI 48104 Wilk152212 ANN ARBOR, MI 48104 Wilk152212 ANN ARBOR, MI 48104 Bate Form Received by Agency: Date Form Received by Agency: Date Form Received by Agency: CITY OF ANN ARBOR Relative: RCRA NonGen / NLR: Handler Adress: CITY OF ANN ARBOR Basis th: Handler Adress: CITY OF ANN ARBOR Basis th: Handler Adress: CITY OF ANN ARBOR, MI 48104 Contact Adress: Contact Adress: Contact Adress: Contact Adress: Contact Adress: Contact City, State Zip: Contact City, State Zip: Contact City, State Zip: Contact City, State Zip: Contact Text Contact Contact Contact Text Contact Contact		Organization:	City of Ann Arbor		
D13 East 305 STH AVE 43 ANARBOR, MI 48104 0.084 million 445 ft. RCRA NonGen / NLR: Milk153212 C17 OF ANN ARBOR, MI 48104 0.084 million 445 ft. Site 2 of 4 in cluster D Relative: RCRA NonGen / NLR: Date Form Received by Agency: Date Form Received by Agency: Cortact Address: Cortact Address: Cortact Address: Cortact Address: Cortact Address: Cortact Address: Cortact Address: Cortact Telephone: Cortact Te			•		
East 350 S 5TH AVE MiK153212 7/8 ANN ARBOR, MI 48104 20091231 0.084 mi. Site 2 of 4 in cluster D 20091231 Relative: RCRA NonGen / NLR: 20091231 Higher Date Form Received by Agency: 20091231 Actual: Handler Address: 350 S 5TH AVE BS3 ft. Handler Address: 350 S 5TH AVE Contact Address: 350 S 5TH AVE Contact Address: ANN ARBOR, MI 48104 Contact Address: Not reported Contact Chy, State_Zp: Not reported Contact Taine: 734-761-9530 Contact Taine: 734-761-9530 Contact Taine: Not reported Contact Familt: Not reported </th <th></th> <th>Contact Type:</th> <th>Submitter Contact</th> <th></th> <th></th>		Contact Type:	Submitter Contact		
East 350 S TH AVE MIK153212 718 ANN ARBOR, MI 48104 0.084 mi. 445 ft. Site 2 of 4 in cluster D RCRA NonGen /NLR: Higher Date Form Received by Agency: Actual: RCRA NonGen /NLR: Handler Name: CITY OF ANN ARBOR 853 ft. Handler Name: CITY OF ANN ARBOR 853 ft. Handler Address: CITY OF ANN ARBOR MI 48104 EPA 1D: Contact Address: 350 S 5TH AVE Contact Address: Not reported Contact Address: Not reported Contact City,State_Zp: Contact Address: Not reported Contact City,State_Zp: Contact Address: Not reported Contact City,State_Zp: Contact Famil: Con	D13			RCRA NonGen / NI R	1010784675
0.064 ml. 445 ft. Site 2 of 4 in cluster D Relative: RCRA NonGen / NLR: Higher Date Form Received by Agency: 20091231 Actual: Handler Adress: 350 S 5TH AVE 853 ft. Handler Adress: ANN ARBOR Bartine: CITY OF ANN ARBOR BARNA RANOLA Contact Address: ANN ARBOR ML 48104 Contact Address: Not reported Contact Address: Not reported Contact Address: 734-761-9530 Contact Fax: 734-761-9530 Contact Fax: 734-761-9530 Contact Tiele; Not reported Contact Tiele; Not reported Contact Fax: 734-761-9530 Contact Tiele; Not reported Ead Type: Other Federal Waste Generator Description: Not a generator, verified Non-Notifier: Not reported Active Site Indicator: Not reported Active Site Indicator: Not reported Active Site Indicator: Not reported Site District Not reported Malling Address: 350	-				MIK153212360
445 ft. Site 2 of 4 in cluster D Relative: RCRA NonGen / NLR: Higher Date Form Received by Agency: 20091231 Actual: Handler Name: CITY OF ANN ARBOR 853 ft. Handler Address: CITY OF ANN ARBOR Handler Address: ANN ARBOR, MI 48104 EPA ID: MIK153212360 Contact Name: ANN ARBOR, MI 48104 Contact Address: Not reported Contact Address: Not reported Contact Talephone: 734-649-0415 Contact Talephone: 734-649-0415 Contact Talephone: Not reported Contact Talephort Cycle: Not reported Land Type: Not reported EPA Region: State District Owner: Not reported Active Site Indicator: Not reported State District Mame: Not reported Mailing Address: State District Mame: No Cortret Name: Operator Ty	< 1/8	ANN ARBOR, MI 48104			
Relative: RCRA NonGen / NLR: Higher Date Form Received by Agency: 20091231 Actual: Handler Address: CITY OF ANN ARBOR BS3 ft. Handler Address: CITY OF ANN ARBOR BS3 ft. Handler Address: 300 S TH AVE Handler City, State, Zip: ANN ARBOR, MI 48104 EPA 1D: MIK153212360 Contact Name: ADRIAN IRAOLA Contact Address: Not reported Contact City, State, Zip: Not reported Contact Fleephone: 734-649-0415 Contact Fleephone: 734-649-0415 Contact Title: Not reported Contact Title: Not reported Contact Title: Not reported EPA Region: 05 Land Type: Other Federal Waste Generator Description: Not agenerator, verified Non-Notifier: Not reported Active Site Indicator: Not reported State District: Not reported Mailing Address: 350 S TH AVE Mailing Address: 350 S TH AVE Mailing Address: Not reported Mailing Address: Not Agenerator. Not Reported Mailing Address: Not Agenerator. Not Agenerat	0.084 mi.				
HigherDate Form Received by Agency:20091231Actual:Handler Name:CITY OF ANN ARBOR#Badler Address:Sto S 5TH AVEHandler City,State,Zip:ANN ARBOR, MI 48104EPA ID:Mix153212360Contact Name:ADRIAN IRAOLAContact City,State,Zip:Not reportedContact City,State,Zip:Not reportedContact Telephone:734-469-94015Contact Fax:734-761-9530Contact Fax:Not reportedContact Fax:Not reportedContact Fax:State DistrictContact Fax:OtherContact Fax:Not reportedContact Fax:Not reportedRower:Not reportedNotres:Not reportedNotres:Not reportedNotres:Not reportedState District Owner:Not reportedMailing Address:Not reportedMailing Address:Not Rower Name:Operator Name:No ACTIVE O/OP AS NOT GENERATING WASOperator Name:No ACTIVE O/OP AS NOT GENERATING WASOperator Type:PrivateO	445 ft.	Site 2 of 4 in cluster D			
Actual: Handler Name: CITY OF ANN ARBOR 853 h. Handler Adtress: 350 S 5 TH AVE Handler City, State.Zip: ANN ARBOR, MI 48104 EPA ID: MiK153212360 Contact Name: ADRIAN IRAOLA Contact Address: Not reported Contact City, State.Zip: Not reported Contact Telephone: 734-649-0415 Contact Fax: 734-761-9530 Contact Telephone: 734-761-9530 Contact Telephone: 734-761-9530 Contact Telephone: 05 Contact Title: Not reported EPA Region: 05 Land Type: Other Federal Waste Generator Description: Not reported Accessibility: Not reported Accessibility: Not reported Accessibility: Not reported Active Site Indicator: Not reported State District: Not reported Maling Address: 350 S STH AVE Maling Address: 350 S STH AVE Maling City, State.Zip: ANN ARBOR, MI 48104 Owner Type: Private	Relative:	RCRA NonGen / NLR:			
Actual:Handler Name:CITY OF ANN ARBOR953 ht.Handler Name:350 S 5TH AVEHandler City,State,Zip:ANN ARBOR, MI 48104EPA ID:MIK153212360Contact Name:ADRIAN IRAOLAContact Address:Not reportedContact City,State,Zip:Not reportedContact City,State,Zip:Not reportedContact Telephone:734-649-0415Contact Fax:734-649-0415Contact Telephone:734-649-0415Contact Telephone:734-649-0415Contact Telephone:734-649-0415Contact Title:Not reportedContact Title:Not reportedContact Title:Not reportedContact Title:OtherFederal Waste Generator Description:Not a generator, verifiedNon-Notifier:Not reportedNon-Notifier:Not reportedAccessibility:Not reportedAccessibility:Not reportedActive Site Indicator:Not reportedState District Owner:Not reportedState District Owner:Not reportedMailing Address:350 S 5TH AVEMailing City,State,Zip:No ANTEOwner Name:No ACTIVE O/OP AS NOT GENERATING WASOperator Name:NoOperator Name:NoOperator Name:NoOperator Name:NoOperator Name:NoNoit Reported Activity:NoTransporter Activity:NoNitze Benerator:NoNitze Benerator:No </th <td>Higher</td> <td>Date Form Received by Agency:</td> <td></td> <td>20091231</td> <td></td>	Higher	Date Form Received by Agency:		20091231	
853 ft. Handler Address: 305 STH AVE Handler City, State, Zip: ANN ARBOR, MI 48104 EPA ID: MIK153212360 Contact Name: ADRIAN IRAOLA Contact Address: ADRIAN IRAOLA Contact Address: Not reported Contact City, State, Zip: Not reported Contact City, State, Zip: Not reported Contact Fax: 734-649-0415 Contact Fax: 734-761-9530 Contact Fax: 734-761-9530 Contact Fax: 734-761-9530 Contact Title: Not reported Contact Title: Not reported Contact Fax: 734-761-9530 Contact Fax: 734-761-9530 Contact Fax: Not reported Contact Fax: 734-761-9530 Contact Fax: Not reported Contact Fax: Not reported Contact Fax: Not reported Land Type: Not reported Kate District Title: Not reported Active Site Indicator: Not reported State District: Not reported Mailing City, State, Zip: Not ARBOR, MI 48104 Mailing Address: State District Mailing Address: No ACTIVE O/OP AS NOT GENERATING WAS	Actual:		TY OF ANN ARBOR		
EPA ID:Mit15212360Contact Name:ADRIAN IRAOLAContact Address:Not reportedContact City,State,Zp:Not reportedContact Telephone:734-649-0415Contact Fax:734-761-9530Contact Tamali:Al@WENGCO.COMContact Title:Not reportedEPA Region:05Land Type:OtherFederal Waste Generator Description:Not reportedNot reportedNot reportedSite Indicator:Not reportedAccessibility:Not reportedAccessibility:Not reportedSite Indicator:Not reportedSite Indicator:Not reportedMailing Address:350 S 5TH AVEMailing Address:No A CTIVE O/OP AS NOT GENERATING WASOperator Type:PrivateOperator Type:PrivateOperator Type:PrivateNo ACTIVE O/OP AS NOT GENERATING WASOperator Type:NoOperator Type:PrivateNo ACTIVE O/OP AS NOT GENERATING WASOperator Type:PrivateNo ACTIVE Advivity:NoImporter Activity:NoTransporter Activity:NoTransporter Activity:NoTransporter Activity:NoMixed Waste Generator:NoTransporter Activity:NoMixed Waste Generator:NoNoSmelling and Refining Furnace Exemption:NoNoSmelling Metting and Refining Furnace Exemption:NoNoMailing Guntity On-St		Handler Address:		350 S 5TH AVE	
Contact Name:ADRIAN IRAOLAContact Address:Not reportedContact City, State, Zip:Not reportedContact Telephone:734-649-0415Contact Telephone:734-761-9530Contact Email:Al@WENGCO.COMContact Title:Not reportedEPA Region:05Land Type:OtherFederal Waste Generator Description:Not a generator, verifiedNon-Notifier:Not reportedBiennial Report Cycle:Not reportedAccessibility:Not reportedActive Site Indicator:Not reportedState District:Not reportedMailing Address:350 S STH AVEMailing Address:No A CTIVE O/OP AS NOT GENERATING WASOperator Type:PrivateOperator Type:NoOperator Type:PrivateNo ACTIVE O/OP AS NOT GENERATING WASOperator Type:NoNo ACTIVE O/OP AS NOT GENERATING WASOperator Type:NoTransfer Facility Activity:NoImporter Activity:NoImporter Activity:NoTransfer Facility Activity:NoTransfer Facility Activity:NoSmall Quantity On-Site Burner Exemption:NoNorder Faction:NoOurlear Transfer Facility Activity:NoUnderground Injection Control:NoOff-Site Waste Receipt:NoUniversal Waste Indicator:NoNorteportedNoContact FaceNoContact FaceNo <td></td> <td>Handler City,State,Zip:</td> <td></td> <td>ANN ARBOR, MI 48104</td> <td></td>		Handler City,State,Zip:		ANN ARBOR, MI 48104	
Contact Address:Not reportedContact City, State, Zip:Not reportedContact Telephone:734-649-0415Contact Fax:734-761-9530Contact Tamil:Al@WENGCO.COMContact Title:Not reportedEPA Region:05Land Type:OtherFederal Waste Generator Description:Not reportedNon-Notifier:Not reportedBiennial Report Cycle:Not reportedAccessibility:Not reportedAccessibility:Not reportedState District:Not reportedState District:Not reportedMailing Address:350 STH AVEMailing Address:State District:Mailing City, State, Zip:Not CTIVE O/OP AS NOT GENERATING WASOwner Name:No ACTIVE O/OP AS NOT GENERATING WASOperator Type:PrivateOperator Type:NoTransporter Activity:NoTransporter Activity:NoMiked Waste Generator:NoNo Miked Waste Generator:NoTransporter Activity:NoTransporter Activity:NoSmelling Metling and Refining Furnace Exemption:NoNoSmelling Metling and Refining Furnace Exemption:NoUniversal Waste Indicator:NoUniversal Waste Indicator:NoContact Type:NoContact Type:NoContact Type:NoContact Type:NoContact Type:NoContact Type:NoContact Type: </th <td></td> <td>EPA ID:</td> <td></td> <td>MIK153212360</td> <td></td>		EPA ID:		MIK153212360	
Contact City,State,Zip:Not reportedContact Telephone:734-649-0415Contact Fax:734-761-9530Contact Enail:Al@WENGCO.COMContact Title:Not reportedEPA Region:05Land Type:OtherFederal Waste Generator Description:Not a generator, verifiedNon-Notifier:Not reportedBiennial Report Cycle:Not reportedAccessibility:Not reportedAccessibility:Not reportedState District Owner:Not reportedState District Owner:Not reportedMailing Address:350 S TH AVEMailing City,State,Zip:ANN ARBOR, MI 48104Owner Type:PrivateOperator Type:PrivateOperator Type:PrivateOperator Type:PrivateOperator Type:NoAffield Waste Generator:NoMiked Pack Activity:NoMiked Pack Activity:NoMiked Pack Activity:NoMiked Pack Activity:NoMiked Pack Activity:NoMiked Pack Activity:NoNoTransporter Activity:NoNoTransforter Activity:NoNoSmelling Adfense:NoNoOperator Type:NoOperator Type:NoOperator Type:NoOperator Type:NoDifferer Activity With Storage:NoNoSmelling Melling and Refining Furnace Exemption:NoNoSm				ADRIAN IRAOLA	
Contact Telephone:734-649-0415Contact Fax:734-761-9530Contact Tinle:Al@WENGCO.COMContact Tille:Not reportedEPA Region:OfsLand Type:OtherFederal Waste Generator Description:Not a generator, verifiedNon-Notifier:Not reportedBiennial Report Cycle:Not reportedAccessibility:Not reportedAccessibility:Not reportedState District Owner:Not reportedState District Owner:Not reportedState District:Not reportedMailing City.State,Zip:ANN ARBOR, MI 48104Owner Name:No ACTIVE O/OP AS NOT GENERATING WASOperator Type:PrivateOperator Type:PrivateOperator Type:NoMixed Waste Generator:NoMixed Waste Generator:NoNoNoMixed Waste Generator:NoMixed Waste Generator:NoMixed Waste Generator:NoMixed Waste Generator:NoMixed Waste Generator:NoTransporter Activity:NoMixed Waste Generator:NoMixed Waste Generator				•	
Contact Fax:734-761-9530Contact Email:Al@WENGCO.COMContact Title:Not reportedEPA Region:05Land Type:OtherFederal Waste Generator Description:Not a generator, verifiedNon-Notifier:Not reportedBiennial Report Cycle:Not reportedAccessibility:Not reportedAccessibility:Not reportedState District Owner:Not reportedState District:Not reportedMailing Address:350 S 5TH AVEMailing City, State, Zip:ANN ARBOR, MI 48104Owner Type:PrivateOperator Type:PrivateOperator Type:PrivateShort-Term Generator.NoMiked Waste Generator:NoTransporter Activity:NoMiked Waste Generator:NoTransporter Activity:NoMiked Waste Generator:NoTransporter Activity:NoMiked Waste Generator:NoTransporter Activity:NoSmall Quantity On-Site Burner Exemption:NoSmall Quantity On-Site Burner Exemption:NoMiversal Waste IdeciantorNoUniversal Waste Destination Facility:NoUniversal Waste Destination Facility:NoActive Site Fed-Reg Treatment Storage and Disposal Facility:Not reportedActive Site Fed-Reg Treatment Storage and Disposal Facility:Not reported				•	
Contact Email:Al@WENGCO.COMContact Title:Not reportedEPA Region:O5Land Type:OtherFederal Waste Generator Description:Not a generator, verifiedNon-Notifier:Not reportedBiennial Report Cycle:Not reportedAccessibility:Not reportedAccessibility:Not reportedActive Site Indicator:Not reportedState District:Not reportedMailing Address:350 S 5TH AVEMailing City, State, Zip:ANN ARBOR, MI 48104Owner Name:NO ACTIVE O/OP AS NOT GENERATING WASOperator Name:NO ACTIVE O/OP AS NOT GENERATING WASOperator Type:PrivateShort-Term Generator Activity:NoImporter Activity:NoMixed Waste Generator:NoTransporter Activity:NoRecycler Activity with Storage:NoSmall Quantity On-Site Burner Exemption:NoSmall Quantity On-Site Burner Exemption:NoMaing Melting and Refining Furnace Exemption:NoUniversal Waste Destination Facility:NoUniversal Waste Destination Facility:NoConter ContertNoUniversal Waste Concept:NoActive Site Fed-Reg Treatment Storage and Disposal Facility.Not reportedActive Site Converter Treatment storage and Disposal Facility.Not reported					
Contact Title:Not reportedEPA Region:05Land Type:OtherFederal Waste Generator Description:Not a generator, verifiedNon-Notifier:Not reportedBiennial Report Cycle:Not reportedAccessibility:Not reportedAccessibility:Not reportedActive Site Indicator:Not reportedState DistrictNot reportedMaling Address:350 S STH AVEMaling City,State,Zip:ANN ARBOR, MI 48104Owner Name:NO ACTIVE O/OP AS NOT GENERATING WASOwner Type:PrivateOperator Type:PrivateOperator Type:PrivateShort-Term Generator Activity:NoImporter Activity:NoMiked Waste Generator:NoMiked Waste Generator:NoTransporter Activity with Storage:NoSmall Quantity On-Site Burner Exemption:NoSmelting Melting and Refining Furnace Exemption:NoOther Faceivity with Storage:NoUniversal Waste Destination Facility:NoUniversal Waste Destination Facility:NoUniversal Waste Destination Facility:NoUniversal Waste Destination Facility:NoActive Site Fed-Reg Treatment storage and Disposal Facility:Not reportedActive Site Fed-Reg Treatment storage and Disposal Facility:Not reported					
EPA Region:05Land Type:OtherFederal Waste Generator Description:Not a generator, verifiedNon-Notifier:Not reportedBiennial Report Cycle:Not reportedAccessibility:Not reportedAccessibility:Not reportedAccessibility:Not reportedActive Site Indicator:Not reportedState District Owner:Not reportedState District:Not reportedMailing Address:350 S STH AVEMailing City,State,Zip:ANN ARBOR, MI 48104Owner Name:NO ACTIVE O/OP AS NOT GENERATING WASOperator Name:NO ACTIVE O/OP AS NOT GENERATING WASOperator Type:PrivateOperator Type:NoMixed Waste Generator:NoTransporter Activity:NoMixed Waste Generator:NoTransporter Activity:NoTransporter Activity:NoRecycler Activity with Storage:NoSmall Quantity On-Site Burner Exemption:NoSmall Quantity Maste Destination Facility:NoUnderground Injection Control:NoUnderground Injection Control:NoUniversal Waste Destination Facility:NoUniversal Waste Destination Facility:NoCotive Site Fed-Reg Treatment Storage and Disposal Facility:Not reportedActive Site Fed-Reg Treatment storage and Disposal Facility:Not reported					
Land Type:OtherFederal Waste Generator Description:Not a generator, verifiedNon-Notifier:Not reportedBiennial Report Cycle:Not reportedAccessibility:Not reportedAccessibility:Not reportedActive Site Indicator:Not reportedState District Owner:Not reportedMailing Address:350 S 5TH AVEMailing City, State, Zip:ANN ARBOR, MI 48104Owner Name:NO ACTIVE O/OP AS NOT GENERATING WASOwner Type:PrivateOperator Name:NO ACTIVE O/OP AS NOT GENERATING WASOperator Type:PrivateShort-Term Generator Activity:NoImporter Activity:NoMixed Waste Generator:NoTransport Activity:NoTransfer Facility Activity:NoSmall Quantity On-Site Burner Exemption:NoSmelting Melting and Refining Furnace Exemption:NoUnderground Injection Control:NoUniversal Waste Destination Facility:NoUniversal Waste Indicator:NoUniversal Waste Destination Facility:NoActive Site Fed-Reg Treatment Storage and Disposal Facility:Not reported				•	
Federal Waste Generator Description:Not a generator, verifiedNon-Notifier:Not reportedBiennial Report Cycle:Not reportedAccessibility:Not reportedActive Site Indicator:Not reportedState District Owner:Not reportedState District:Not reportedMailing Address:350 S 5TH AVEMailing Address:350 S 5TH AVEMailing City,State,Zip:ANN ARBOR, MI 48104Owner Name:NO ACTIVE O/OP AS NOT GENERATING WASOperator Name:NO ACTIVE O/OP AS NOT GENERATING WASOperator Type:PrivateOperator Type:PrivateOperator Type:NoImporter Activity:NoImporter Activity:NoTransporter Activity:NoTransporter Activity:NoSmall Quantity On-Site Burner Exemption:NoSmelting Melting and Refining Furnace Exemption:NoOff-Site Waste Destination Facility:NoUniversal Waste Indicator:NoUniversal Waste Destination Facility:NoActive Site Converter Treatment Storage and Disposal Facility:Not reported		5			
Non-Notifier:Not reportedBiennial Report Cycle:Not reportedAccessibility:Not reportedAccessibility:Not reportedActive Site Indicator:Not reportedState District Owner:Not reportedState District:Not reportedMailing Address:So S STH AVEMailing City, State, Zip:ANN ARBOR, MI 48104Owner Name:NO ACTIVE O/OP AS NOT GENERATING WASOwner Type:PrivateOperator Name:NO ACTIVE O/OP AS NOT GENERATING WASOperator Name:NO ACTIVE O/OP AS NOT GENERATING WASOperator Name:NO ACTIVE O/OP AS NOT GENERATING WASOperator Strippe:PrivateOperator Activity:NoImporter Activity:NoMixed Waste Generator:NoTransporter Activity:NoTransfer Facility Activity:NoRecycler Activity with Storage:NoSmall Quantity On-Site Burner Exemption:NoUnderground Injection Control:NoUnderground Injection Control:NoUniversal Waste Destination Facility:NoUniversal Waste Destination Facility:NoUniversal Waste Destination Facility:NoNoFederal Universal Waste:NoActive Site Fed-Reg Treatment Storage and Disposal Facility:Not reportedActive Site Converter Treatment storage and Disposal Facility:Not reported					
Biennial Report Cycle:Not reportedAccessibility:Not reportedAccessibility:Not reportedActive Site Indicator:Not reportedState District Owner:Not reportedState District:Not reportedMailing Address:350 S 5TH AVEMailing City,State,Zip:ANN ARBOR, MI 48104Owner Name:NO ACTIVE O/OP AS NOT GENERATING WASOwner Type:PrivateOperator Name:NO ACTIVE O/OP AS NOT GENERATING WASOperator Type:PrivateOperator Type:PrivateShort-Term Generator Activity:NoImporter Activity:NoMixed Waste Generator:NoTransporter Activity:NoTransporter Activity:NoRecycler Activity with Storage:NoSmall Quantity On-Site Burner Exemption:NoMailing Melting and Refining Furnace Exemption:NoUniversal Waste Indicator:NoUniversal Waste Converter Treatment Storage and Disposal Facility:Not reportedActive Site Converter Treatment storage and Disposal Facility:Not reported		•		-	
Accessibility:Not reportedActive Site Indicator:Not reportedState District Owner:Not reportedState District:Not reportedMailing Address:350 S 5TH AVEMailing Address:350 S 5TH AVEMailing City,State,Zip:ANN ARBOR, MI 48104Owner Name:NO ACTIVE O/OP AS NOT GENERATING WASOwner Type:PrivateOperator Name:NO ACTIVE O/OP AS NOT GENERATING WASOperator Type:PrivateOperator Type:PrivateShort-Term Generator Activity:NoImporter Activity:NoMixed Waste Generator:NoTransporter Activity:NoTransporter Activity:NoRecycler Activity with Storage:NoSmall Quantity On-Site Burner Exemption:NoMitting and Refining Furnace Exemption:NoOff-Site Waste Receipt:NoUniversal Waste Indicator:NoUniversal Waste Indicator:NoUniversal Waste Indicator:NoUniversal Waste Destination Facility:NoActive Site Fed-Reg Treatment Storage and Disposal Facility:Not reportedActive Site Converter Treatment storage and Disposal Facility:Not reported				· · ·	
Active Site Indicator:Not reportedState District Owner:Not reportedState District:Not reportedMailing Address:350 S 5TH AVEMailing City,State,Zip:ANN ARBOR, MI 48104Owner Name:NO ACTIVE O/OP AS NOT GENERATING WASOwner Type:PrivateOperator Name:NO ACTIVE O/OP AS NOT GENERATING WASOperator Name:NO ACTIVE O/OP AS NOT GENERATING WASOperator Type:PrivateShort-Term Generator Activity:NoImporter Activity:NoMixed Waste Generator:NoTransfer Facility Activity:NoTransfer Facility Activity:NoRecycler Activity with Storage:NoSmelting Melting and Refining Furnace Exemption:NoUnderground Injection Control:NoUniversal Waste Indicator:NoUniversal Waste Indicator:NoUniversal Waste Indicator:NoUniversal Waste Indicator:NoControl:No </th <td></td> <td></td> <td></td> <td>· · ·</td> <td></td>				· · ·	
State District:Not reportedMailing Address:350 S 5TH AVEMailing City, State, Zip:ANN ARBOR, MI 48104Owner Name:NO ACTIVE O/OP AS NOT GENERATING WASOwner Type:PrivateOperator Name:NO ACTIVE O/OP AS NOT GENERATING WASOperator Name:NO ACTIVE O/OP AS NOT GENERATING WASOperator Name:NO ACTIVE O/OP AS NOT GENERATING WASOperator Type:PrivateShort-Term Generator Activity:NoImporter Activity:NoMixed Waste Generator:NoTransporter Activity:NoTransporter Activity:NoTransfer Facility Activity:NoRecycler Activity with Storage:NoSmall Quantity On-Site Burner Exemption:NoSmelting Melting and Refining Furnace Exemption:NoOff-Site Waste Receipt:NoUniversal Waste Indicator:NoUniversal Waste Destination Facility:NoVertiversal Waste:NoActive Site Fed-Reg Treatment Storage and Disposal Facility:Not reported		Active Site Indicator:		· · ·	
Mailing Address:350 S STH AVEMailing City,State,Zip:ANN ARBOR, MI 48104Owner Name:NO ACTIVE O/OP AS NOT GENERATING WASOwner Type:PrivateOperator Name:NO ACTIVE O/OP AS NOT GENERATING WASOperator Type:PrivateOperator Type:PrivateShort-Term Generator Activity:NoImporter Activity:NoMixed Waste Generator:NoTransporter Activity:NoTransfer Facility Activity:NoRecycler Activity with Storage:NoSmall Quantity On-Site Burner Exemption:NoSmelting Melting and Refining Furnace Exemption:NoOff-Site Waste Destination Facility:NoUniversal Waste Indicator:NoUniversal Waste Destination Facility:NoFederal Universal Waste:NoActive Site Fed-Reg Treatment Storage and Disposal Facility:Not reportedActive Site Converter Treatment storage and Disposal Facility:Not reported		State District Owner:		Not reported	
Mailing City, State, Zip:ANN ARBOR, MI 48104Owner Name:NO ACTIVE O/OP AS NOT GENERATING WASOwner Type:PrivateOperator Name:NO ACTIVE O/OP AS NOT GENERATING WASOperator Type:PrivateOperator Type:PrivateShort-Term Generator Activity:NoImporter Activity:NoMixed Waste Generator:NoTransporter Activity:NoTransporter Activity:NoRecycler Activity with Storage:NoSmall Quantity On-Site Burner Exemption:NoSmelting Melting and Refining Furnace Exemption:NoOff-Site Waste Receipt:NoUniversal Waste Indicator:NoUniversal Waste Destination Facility:NoFederal Universal Waste:NoActive Site Fed-Reg Treatment Storage and Disposal Facility:Not reportedActive Site Converter Treatment storage and Disposal Facility:Not reported		State District:		Not reported	
Owner Name:NO ACTIVE O/OP AS NOT GENERATING WASOwner Type:PrivateOperator Name:NO ACTIVE O/OP AS NOT GENERATING WASOperator Type:NO ACTIVE O/OP AS NOT GENERATING WASOperator Type:PrivateShort-Term Generator Activity:NoImporter Activity:NoMixed Waste Generator:NoTransporter Activity:NoTransporter Activity:NoRecycler Activity with Storage:NoSmall Quantity On-Site Burner Exemption:NoSmelting Melting and Refining Furnace Exemption:NoUnderground Injection Control:NoUniversal Waste Indicator:NoUniversal Waste Destination Facility:NoFederal Universal Waste:NoActive Site Fed-Reg Treatment Storage and Disposal Facility:Not reportedActive Site Converter Treatment storage and Disposal Facility:Not reported		Mailing Address:		350 S 5TH AVE	
Owner Type:PrivateOperator Name:NO ACTIVE O/OP AS NOT GENERATING WASOperator Type:PrivateShort-Term Generator Activity:NoImporter Activity:NoImporter Activity:NoMixed Waste Generator:NoTransporter Activity:NoTransfer Facility Activity:NoRecycler Activity with Storage:NoSmall Quantity On-Site Burner Exemption:NoSmelting Melting and Refining Furnace Exemption:NoUnderground Injection Control:NoOff-Site Waste Receipt:NoUniversal Waste Indicator:NoUniversal Waste Destination Facility:NoFederal Universal Waste:NoActive Site Fed-Reg Treatment Storage and Disposal Facility:Not reportedActive Site Converter Treatment storage and Disposal Facility:Not reported				-	
Operator Name:NO ACTIVE O/OP AS NOT GENERATING WASOperator Type:PrivateShort-Term Generator Activity:NoImporter Activity:NoMixed Waste Generator:NoTransporter Activity:NoTransfer Facility Activity:NoTransfer Facility Activity:NoRecycler Activity with Storage:NoSmelting Melting and Refining Furnace Exemption:NoSmelting Melting and Refining Furnace Exemption:NoUnderground Injection Control:NoOff-Site Waste Receipt:NoUniversal Waste Indicator:NoUniversal Waste Destination Facility:NoFederal Universal Waste:NoActive Site Fed-Reg Treatment Storage and Disposal Facility:Not reported					RATING WASTE
Operator Type:PrivateShort-Term Generator Activity:NoImporter Activity:NoMixed Waste Generator:NoTransporter Activity:NoTransfer Facility Activity:NoRecycler Activity with Storage:NoSmall Quantity On-Site Burner Exemption:NoSmelting Melting and Refining Furnace Exemption:NoUnderground Injection Control:NoUnderground State Receipt:NoUniversal Waste Destination Facility:NoLow State Destination Facility:NoKederal Universal Waste:NoActive Site Fed-Reg Treatment Storage and Disposal Facility:Not reported					
Short-Term Generator Activity:NoImporter Activity:NoMixed Waste Generator:NoTransporter Activity:NoTransfer Facility Activity:NoRecycler Activity with Storage:NoSmall Quantity On-Site Burner Exemption:NoSmelting Melting and Refining Furnace Exemption:NoUnderground Injection Control:NoOff-Site Waste Receipt:NoUniversal Waste Indicator:NoUniversal Waste Destination Facility:NoFederal Universal Waste:NoActive Site Fed-Reg Treatment Storage and Disposal Facility:Not reportedActive Site Converter Treatment storage and Disposal Facility:Not reported		•			RATING WASTE
Importer Activity:NoMixed Waste Generator:NoTransporter Activity:NoTransfer Facility Activity:NoRecycler Activity with Storage:NoSmall Quantity On-Site Burner Exemption:NoSmelting Melting and Refining Furnace Exemption:NoUnderground Injection Control:NoOff-Site Waste Receipt:NoUniversal Waste Indicator:NoUniversal Waste Destination Facility:NoFederal Universal Waste:NoActive Site Fed-Reg Treatment Storage and Disposal Facility:Not reportedActive Site Converter Treatment storage and Disposal Facility:Not reported					
Mixed Waste Generator:NoTransporter Activity:NoTransfer Facility Activity:NoRecycler Activity with Storage:NoSmall Quantity On-Site Burner Exemption:NoSmelting Melting and Refining Furnace Exemption:NoUnderground Injection Control:NoOff-Site Waste Receipt:NoUniversal Waste Indicator:NoUniversal Waste Destination Facility:NoFederal Universal Waste:NoActive Site Fed-Reg Treatment Storage and Disposal Facility:Not reportedActive Site Converter Treatment storage and Disposal Facility:Not reported					
Transporter Activity:NoTransfer Facility Activity:NoRecycler Activity with Storage:NoSmall Quantity On-Site Burner Exemption:NoSmelting Melting and Refining Furnace Exemption:NoUnderground Injection Control:NoOff-Site Waste Receipt:NoUniversal Waste Indicator:NoUniversal Waste Destination Facility:NoFederal Universal Waste:NoActive Site Fed-Reg Treatment Storage and Disposal Facility:Not reportedActive Site Converter Treatment storage and Disposal Facility:Not reported					
Transfer Facility Activity:NoRecycler Activity with Storage:NoSmall Quantity On-Site Burner Exemption:NoSmelting Melting and Refining Furnace Exemption:NoUnderground Injection Control:NoOff-Site Waste Receipt:NoUniversal Waste Indicator:NoUniversal Waste Destination Facility:NoFederal Universal Waste:NoActive Site Fed-Reg Treatment Storage and Disposal Facility:Not reportedActive Site Converter Treatment storage and Disposal Facility:Not reported					
Recycler Activity with Storage:NoSmall Quantity On-Site Burner Exemption:NoSmelting Melting and Refining Furnace Exemption:NoUnderground Injection Control:NoOff-Site Waste Receipt:NoUniversal Waste Indicator:NoUniversal Waste Destination Facility:NoFederal Universal Waste:NoActive Site Fed-Reg Treatment Storage and Disposal Facility:Not reportedActive Site Converter Treatment storage and Disposal Facility:Not reported					
Small Quantity On-Site Burner Exemption:NoSmelting Melting and Refining Furnace Exemption:NoUnderground Injection Control:NoOff-Site Waste Receipt:NoUniversal Waste Indicator:NoUniversal Waste Destination Facility:NoFederal Universal Waste:NoActive Site Fed-Reg Treatment Storage and Disposal Facility:Not reportedActive Site Converter Treatment storage and Disposal Facility:Not reported					
Smelting Melting and Refining Furnace Exemption:NoUnderground Injection Control:NoOff-Site Waste Receipt:NoUniversal Waste Indicator:NoUniversal Waste Destination Facility:NoFederal Universal Waste:NoActive Site Fed-Reg Treatment Storage and Disposal Facility:Not reportedActive Site Converter Treatment storage and Disposal Facility:Not reported			on:		
Underground Injection Control:NoOff-Site Waste Receipt:NoUniversal Waste Indicator:NoUniversal Waste Destination Facility:NoFederal Universal Waste:NoActive Site Fed-Reg Treatment Storage and Disposal Facility:Not reportedActive Site Converter Treatment storage and Disposal Facility:Not reported		, , , , , , , , , , , , , , , , , , , ,			
Off-Site Waste Receipt:NoUniversal Waste Indicator:NoUniversal Waste Destination Facility:NoFederal Universal Waste:NoActive Site Fed-Reg Treatment Storage and Disposal Facility:Not reportedActive Site Converter Treatment storage and Disposal Facility:Not reported				No	
Universal Waste Destination Facility:NoFederal Universal Waste:NoActive Site Fed-Reg Treatment Storage and Disposal Facility:Not reportedActive Site Converter Treatment storage and Disposal Facility:Not reported				No	
Federal Universal Waste:NoActive Site Fed-Reg Treatment Storage and Disposal Facility:Not reportedActive Site Converter Treatment storage and Disposal Facility:Not reported				No	
Active Site Fed-Reg Treatment Storage and Disposal Facility: Not reported Active Site Converter Treatment storage and Disposal Facility: Not reported		Universal Waste Destination Facility:			
Active Site Converter Treatment storage and Disposal Facility: Not reported					
				•	
Active Site State-Reg Treatment Storage and Disposal Facility: Not reported		•		1	
Antina Otta Dan Handlan			e and Disposal Facility:	•	
Active Site State-Reg Handler:		•			
Federal Facility Indicator: Not reported			e.	•	
Hazardous Secondary Material Indicator: NN Sub-Part K Indicator: Not reported		-	r.		
				Not reported	

Database(s)

EDR ID Number EPA ID Number

1010784675

CITY OF ANN ARBOR (Continued)

Commercial TSD Indicator: Treatment Storage and Disposal Type: 2018 GPRA Permit Baseline: 2018 GPRA Renewals Baseline: Permit Renewals Workload Universe: Permit Workload Universe: Permit Progress Universe: Post-Closure Workload Universe: 202 GPRA Corrective Action Baseline: Corrective Action Workload Universe: Subject to Corrective Action Baseline: Corrective Action Workload Universe: Subject to Corrective Action Universe: Non-TSDFs Where RCRA CA has Been Imposed Universe: TSDFs Potentially Subject to CA Under 3004 (u)/(v) Universe: TSDFs Only Subject to CA under Discretionary Auth Universe: Corrective Action Priority Ranking: Environmental Control Indicator: Institutional Control Indicator: Groundwater Controls Indicator: Groundwater Controls Indicator: Operating TSDF Universe: Full Enforcement Universe: Significant Non-Complier Universe: Significant Non-Complier Universe: Significant Non-Complier Universe: Significant Non-Complier Universe: Significant Non-Complier With a Compliance Schedule Universe: Financial Assurance Required: Handler Date of Last Change: Recognized Trader-Importer: Recognized Trader-Exporter: Importer of Spent Lead Acid Batteries: Exporter of Spent Lead Acid Batteries: Exporter of Spent Lead Acid Batteries: Recycler Activity Without Storage: Manifest Broker: Sub-Part P Indicator:	No Not reported Not on the Baseline Not on the Baseline Not reported Not reported Not reported Not reported No No No No No No No No No No No No No
---	--

Hazardous Waste Summary: Waste Code: Waste Description:

D001 IGNITABLE WASTE

Handler - Owner Operator: Owner/Operator Indicator: Owner/Operator Name: Legal Status: Date Became Current: Date Ended Current: Owner/Operator Address: Owner/Operator City,State,Zip: Owner/Operator Telephone: Owner/Operator Telephone Ext: Owner/Operator Fax: Owner/Operator Email:

Owner/Operator Indicator: Owner/Operator Name: Operator NO ACTIVE O/OP AS NOT GENERATING WASTE Private 20090101 Not reported Not reported

Owner NO ACTIVE O/OP AS NOT GENERATING WASTE

Database(s)

EDR ID Number EPA ID Number

1010784675

CITY OF ANN ARBOR (Continued)

Legal Status: Private 20090101 Date Became Current: Date Ended Current: Not reported Owner/Operator Address: Not reported Owner/Operator City,State,Zip: Not reported Owner/Operator Telephone: Not reported Not reported Owner/Operator Telephone Ext: Owner/Operator Fax: Not reported Owner/Operator Email: Not reported Owner/Operator Indicator: Operator Owner/Operator Name: NO ACTIVE O/OP AS NOT GENERATING WASTE Legal Status: Private Date Became Current: 20090101 Date Ended Current: Not reported Owner/Operator Address: Not reported Owner/Operator City,State,Zip: Not reported Owner/Operator Telephone: Not reported Owner/Operator Telephone Ext: Not reported Owner/Operator Fax: Not reported Owner/Operator Email: Not reported Owner/Operator Indicator: Owner Owner/Operator Name: NO ACTIVE O/OP AS NOT GENERATING WASTE Legal Status: Private Date Became Current: 20090101 Date Ended Current: Not reported Owner/Operator Address: Not reported Owner/Operator City,State,Zip: Not reported Owner/Operator Telephone: Not reported Owner/Operator Telephone Ext: Not reported Owner/Operator Fax: Not reported Owner/Operator Email: Not reported Historic Generators: Receive Date: 20080311 Handler Name: CITY OF ANN ARBOR Federal Waste Generator Description: Small Quantity Generator State District Owner: Not reported Large Quantity Handler of Universal Waste: No Recognized Trader Importer: No Recognized Trader Exporter: No Spent Lead Acid Battery Importer: No Spent Lead Acid Battery Exporter: No Current Record: No Non Storage Recycler Activity: Not reported Electronic Manifest Broker: Not reported Receive Date: 20091231 Handler Name: CITY OF ANN ARBOR Federal Waste Generator Description: Not a generator, verified State District Owner: Not reported Large Quantity Handler of Universal Waste: No Recognized Trader Importer: No Recognized Trader Exporter: No Spent Lead Acid Battery Importer: No Spent Lead Acid Battery Exporter: No

Map ID Direction			MAP FINI	DINGS		
Distance Elevation	Site				Database(s)	EDR ID Number EPA ID Number
	CITY OF ANN ARBO	R (Continued)				1010784675
	Current Record: Non Storage Re Electronic Manif	cycler Activity:		Yes Not reported Not reported		
	List of NAICS Code NAICS Code: NAICS Descripti	es and Descriptions:	92611	ON OF GENERAL ECONON	/IC PROGRAMS	
	Facility Has Receiv Violations:	red Notices of Violat	tions:	No Violations Found		
	Evaluation Action S Evaluations:	Summary:		No Evaluations Found		
D14 East < 1/8 0.084 mi.	350 SOUTH FIFTH A WASHTENAW (Cour	nty), MI 48104				S116710609 N/A
445 ft. Relative: Higher Actual: 853 ft.	Site 3 of 4 in cluster INVENTORY: Name: Address: City,State,Zip: Bea Number: Township: District: Data Source: Latitude: Longitude:	Not reported 350 SOUTH FIFT MI 48104 201401321JK Ann Arbor City Jackson BEA 42.27814 -83.74683	TH AVENUE			
D15 East < 1/8 0.084 mi. 445 ft.	350 SOUTH FIFTH S WASHTENAW (Cour Site 4 of 4 in cluster	nty), MI 48104			INVENTORY	S123340351 N/A
Relative: Higher Actual: 853 ft.	INVENTORY: Name: Address: City,State,Zip: Bea Number: Township: District: Data Source: Latitude: Longitude:	Not reported 350 SOUTH FIFT MI 48104 201801708JK Ann Arbor City Jackson BEA 42.27814 -83.74683	TH STREET			

F

Database(s)

E16 SSW < 1/8 0.100 mi. 526 ft.	MAIN STREET GAS STATION 428 S MAIN ST ANN ARBOR, MI 48104 Site 1 of 4 in cluster E		LUST UST	U000266408 N/A
Relative: Lower Actual: 834 ft.	LUST: Name: Address: City,State,Zip: Facility ID: Source: Owner Name: Owner Address: Owner City,St,Zip: Owner Contact: Owner Phone: Country: District: Site Name: Latitude: Longitude: Date of Collection: Method of Collection: Accuracy: Accuracy Value Unit: Horizontal Data: Point Line Area: Desc Category: Regulatory Program: Risk Condition: Project Manager: Senate District: House District: US Congressional District:	MAIN STREET GAS STATION 428 S MAIN ST ANN ARBOR, MI 48104- 00033752 STATE OF MICHIGAN Cityof Ann Arbor Not reported UNKNOWN, MI Not reported USA Jackson Main Street Gas Station 42.27729 -83.74899 01/11/2001 Address Matching-House Number 100 FEET NAD83 POINT Plant Entrance (Freight) Not reported Not re		
	Release Status: Release Closed Date:	Closed 09/21/1992		
	UST: Name: Address: City,State,Zip: Facility Type: Facility ID: Owner Name: Owner Address: Owner City: Owner Cottact: Owner Zip: Owner Contact: Owner Phone: Contact: Contact Phone: Date of Collection: Accuracy: Horizontal Datum:	MAIN STREET GAS STATION 428 S MAIN ST ANN ARBOR 48104-2304 CLOSED 00033752 CITY OF ANN ARBOR PO BOX 8647 100 N FIFTH AVE ANN ARBOR MI 48107 Not reported 7347946000 DANIEL J. CULLEN (734) 994-6696 01/11/2001 100 NAD83		

Database(s)

EDR ID Number EPA ID Number

MAIN STREET GAS STATION (Continued)

Accuracy Value Unit: Source: Point Line Area: Desc Category: Method of Collection: District: Tank ID: 4 Capacity: Tank Status: Substance: Install Date: Remove Date: Tank Number: Tank Details Compartments: Tank Release Detection: Pipe Release Detection: **Piping Material:** Piping Type: Tank Construction: Impressed Device: Latitude: Longitude: Name: Address: City,State,Zip: Facility Type: Facility ID: **Owner Name:** Owner Address: Owner City: **Owner State:** Owner Zip: **Owner Contact: Owner Phone:** Contact: Contact Phone: Date of Collection: Accuracy: Horizontal Datum: Accuracy Value Unit: Source: Point Line Area: Desc Category: Method of Collection: District: Tank ID: 3 Capacity: Tank Status: Substance: Install Date: Remove Date: Tank Number: Tank Details Compartments: Tank Release Detection: Pipe Release Detection: **Piping Material:**

FEET STATE OF MICHIGAN POINT Plant Entrance (Freight) Address Matching-House Number Region 2 - Jackson District Office 1500 Removed from Ground Other(UNKNOWN) Not reported 02/14/1992 Not reported 42.27729 -83.74899 MAIN STREET GAS STATION 428 S MAIN ST ANN ARBOR 48104-2304 CLOSED 00033752 CITY OF ANN ARBOR PO BOX 8647 100 N FIFTH AVE ANN ARBOR MI 48107 Not reported 7347946000 DANIEL J. CULLEN (734) 994-6696 01/11/2001 100 NAD83 FEET STATE OF MICHIGAN POINT Plant Entrance (Freight) Address Matching-House Number Region 2 - Jackson District Office 1500 Removed from Ground Other(UNKNOWN) Not reported 02/14/1992 Not reported Not reported Not reported Not reported Not reported

U000266408

Not reported Not reported Database(s)

EDR ID Number EPA ID Number

MAIN STREET GAS STATION (Continued)

Piping Type:

Tank Construction: Impressed Device: Latitude: Longitude: Name: Address: City,State,Zip: Facility Type: Facility ID: **Owner Name:** Owner Address: Owner City: Owner State: Owner Zip: **Owner Contact:** Owner Phone: Contact: Contact Phone: Date of Collection: Accuracy: Horizontal Datum: Accuracy Value Unit: Source: Point Line Area: Desc Category: Method of Collection: District: Tank ID: Capacity: Tank Status: Substance: Install Date: Remove Date: Tank Number: Tank Details Compartments: Tank Release Detection: Pipe Release Detection: **Piping Material:** Piping Type: Tank Construction: Impressed Device: Latitude: Longitude: Name: Address: City,State,Zip: Facility Type: Facility ID: **Owner Name: Owner Address:** Owner City: **Owner State:**

Owner Zip:

Owner Contact:

Not reported 42.27729 -83.74899 MAIN STREET GAS STATION 428 S MAIN ST ANN ARBOR 48104-2304 CLOSED 00033752 CITY OF ANN ARBOR PO BOX 8647 100 N FIFTH AVE ANN ARBOR MI 48107 Not reported 7347946000 DANIEL J. CULLEN (734) 994-6696 01/11/2001 100 NAD83 FEET STATE OF MICHIGAN POINT Plant Entrance (Freight) Address Matching-House Number Region 2 - Jackson District Office 2 1500 Removed from Ground Other(UNK) Not reported 02/14/1992 Not reported 42.27729 -83.74899 MAIN STREET GAS STATION 428 S MAIN ST ANN ARBOR 48104-2304 CLOSED 00033752 CITY OF ANN ARBOR PO BOX 8647 100 N FIFTH AVE ANN ARBOR MI 48107 Not reported

U000266408

Database(s)

EDR ID Number EPA ID Number

MAIN STREET GAS STATION (Continued)

7347946000 Owner Phone: DANIEL J. CULLEN Contact: Contact Phone: (734) 994-6696 Date of Collection: 01/11/2001 Accuracy: 100 Horizontal Datum: NAD83 Accuracy Value Unit: FEET STATE OF MICHIGAN Source: Point Line Area: POINT Desc Category: Plant Entrance (Freight) Method of Collection: Address Matching-House Number District: Region 2 - Jackson District Office Tank ID: 1 Capacity: 5000 Tank Status: Removed from Ground Substance: Other(UNK) Not reported Install Date: 02/14/1992 Remove Date: Tank Number: Not reported Tank Details Compartments: Not reported Tank Release Detection: Not reported Pipe Release Detection: Not reported Piping Material: Not reported Piping Type: Not reported Tank Construction: Not reported Impressed Device: Not reported 42.27729 Latitude: Longitude: -83.74899

F17BUREAU OF ATFNE200 E LIBERTY ST

NE < 1/8 0.103 mi.	ANN ARBOR, MI 48104	
542 ft.	Site 1 of 2 in cluster F	
Relative: Higher Actual: 848 ft.	RCRA-VSQG: Date Form Received by Agency: Handler Name: BUREAU OF ATF Handler Address: Handler City,State,Zip: EPA ID: Contact Name: Contact Address: Contact City,State,Zip: Contact Telephone: Contact Telephone: Contact Fax: Contact Fax: Contact Fax: Contact Fax: Contact Title: EPA Region: Land Type: Federal Waste Generator Description: Non-Notifier: Biennial Report Cycle: Accessibility: Active Site Indicator: State District Owner: State District: Mailing Address:	20150415 200 E LIBERTY S ANN ARBOR, MI MIK869370444 TED A CREWS Not reported 734-887-0068 734-887-0061 TED.CREWS@A ^T Not reported 05 Federal Conditionally Exer Not reported Not reported Not reported Handler Activities Not reported Handler Activities
	Maining Address.	1 0 BOX 7002

U000266408

RCRA-VSQG	1017787344
FINDS	MIK869370444
ECHO	

200 E LIBERTY ST ANN ARBOR, MI 48104 MIK869370444 TED A CREWS Not reported 734-887-0068 734-887-0061 TED.CREWS@ATF.GOV Not reported 05 Federal Conditionally Exempt Small Quantity Generator Not reported Not reported Not reported Handler Activities Not reported P O BOX 7062

Database(s)

EDR ID Number EPA ID Number

BUREAU OF ATF (Continued)

REAU OF ATF (Continued)	1017787344
Mailing City,State,Zip:	ANN ARBOR, MI 48107
Owner Name:	BUREAU OF ATF
Owner Type:	Federal
Operator Name:	BUREAU OF ATF
Operator Type:	Federal
Short-Term Generator Activity:	No
Importer Activity:	No
Mixed Waste Generator:	No
Transporter Activity:	No
Transfer Facility Activity:	No
Recycler Activity with Storage:	No
Small Quantity On-Site Burner Exemption:	No
Smelting Melting and Refining Furnace Exemption:	No
Underground Injection Control:	No
Off-Site Waste Receipt:	No
Universal Waste Indicator:	No
Universal Waste Destination Facility:	No
Federal Universal Waste:	No
Active Site Fed-Reg Treatment Storage and Disposal Facility:	Not reported
Active Site Converter Treatment storage and Disposal Facility:	Not reported
Active Site State-Reg Treatment Storage and Disposal Facility:	Not reported
Active Site State-Reg Handler:	
Federal Facility Indicator:	The land is federally-owned, The site is federally-owned, The site is
rederar racinty maleator.	federally-operated
Hazardous Secondary Material Indicator:	NN
Sub-Part K Indicator:	Not reported
Commercial TSD Indicator:	No
Treatment Storage and Disposal Type:	Not reported
2018 GPRA Permit Baseline:	Not on the Baseline
2018 GPRA Renewals Baseline:	Not on the Baseline
Permit Renewals Workload Universe:	Not reported
Permit Workload Universe:	Not reported
Permit Progress Universe:	Not reported
Post-Closure Workload Universe:	Not reported
Closure Workload Universe:	Not reported
202 GPRA Corrective Action Baseline:	No
Corrective Action Workload Universe:	No
Subject to Corrective Action Universe:	No
Non-TSDFs Where RCRA CA has Been Imposed Universe:	No
TSDFs Potentially Subject to CA Under 3004 (u)/(v) Universe:	No
TSDFs Only Subject to CA under Discretionary Auth Universe:	No
Corrective Action Priority Ranking:	No NCAPS ranking
Environmental Control Indicator:	No
Institutional Control Indicator:	No
Human Exposure Controls Indicator:	N/A
Groundwater Controls Indicator:	N/A
Operating TSDF Universe:	Not reported
Full Enforcement Universe:	Not reported
Significant Non-Complier Universe:	No
Unaddressed Significant Non-Complier Universe:	No
Addressed Significant Non-Complier Universe:	No
Significant Non-Complier With a Compliance Schedule Universe:	No
Financial Assurance Required:	Not reported
Handler Date of Last Change:	20150504
Recognized Trader-Importer:	No
Recognized Trader-Exporter:	No
Importer of Spent Lead Acid Batteries:	No

Database(s)

EDR ID Number EPA ID Number

Waste Code: D001 Waste Description: IGNITABLE WASTE Handler - Owner /Operator Indicator: Owner Owner/Operator Indicator: Owner Owner/Operator Name: BUREAU OF ATF Legal Status: Federal Date Ended Current: 20020101 Date Ended Current: Not reported Owner/Operator Telephone: Not reported Owner/Operator Telephone Ext: Not reported Owner/Operator Telephone Ext: Not reported Owner/Operator Telephone Ext: Not reported Owner/Operator Tailephone Ext: Not reported Owner/Operator Indicator: Operator Owner/Operator Indicator: Operator Owner/Operator Address: Not reported Owner/Operator Indicator: Operator Owner/Operator Indicator: Operator Date Ended Current: 20020101 Date Ended Current: Not reported Owner/Operator City, State,Zip: Not reported Owner/Operator Falephone: Not reported Owner/Operator Fax: Not reported Owner/Operator Fax: Not reported	Manifest Broker: Sub-Part P Indicator:		Not reported Not reported No	
Waste Description: IGNITABLE WASTE Handler - Owner Operator: Owner/Operator Indicator: Owner Owner/Operator Indicator: Owner Date Became Current: 20020101 Date Ended Current: Not reported Owner/Operator Talephone: Not reported Owner/Operator Telephone State Date Ended Current: Dot reported Owner/Operator Name: BUREAU OF ATF Legal Status: Federal Date Ended Current: Not reported Owner/Operator Telephone: Not reported Owner/Operator Telephone				
Waste Description: IGNITABLE WASTE Handler - Owner Operator: Owner/Operator Indicator: Owner Owner/Operator Indicator: Owner Date Became Current: 20020101 Date Ended Current: Not reported Owner/Operator Talephone: Not reported Owner/Operator Telephone State Date Ended Current: Dot reported Owner/Operator Name: BUREAU OF ATF Legal Status: Federal Date Ended Current: Not reported Owner/Operator Telephone: Not reported Owner/Operator Telephone				
Handler - Owner Operator: Owner/Operator Indicator: Owner/Operator Name: Legal Status: Date Became Current: Date Became Current: Date Became Current: Owner/Operator State,Zip: Owner/Operator Telephone: Owner/Operator Telephone Ext: Not reported Owner/Operator Name: BuREAU OF ATF Legal Status: Date Ended Current: Date Ended Current: Date Ended Current: Date Ended Current: Not reported Owner/Operator Telephone: Not reported Owner/Operator Telephone: Not reported Owner/Operator Telephone: Not reported Owner/Operator Telephone: Not reported Owner/Operator Address: Not reported Owner/Operator Telephone: Not reported Owner/Operator Fax: Not reported Owner/Operator Fax: Not reported Owner/Operator Ext: Not reported Owner/Operator Fax: Not reported Owner/Operator Fax: Not reported Owner/Operator Ext: Not reported Owner/Operator Fax: Not reported Owner/Operator Fax: Not reported Owner/Operator Fax: Not reported Owner/Operator Fax: Not reported Owner/Operator Fax: Not reported Diversity Faxed Generators: Receive Date: List of NAICS Codes and Descriptions: NAICS Code: 92212				
Owner/Operator Name:BUREAU OF ATFLegal Status:FederalDate Became Current:20020101Date Ended Current:Not reportedOwner/Operator Address:Not reportedOwner/Operator Telephone:Not reportedOwner/Operator Telephone Ext:Not reportedOwner/Operator Indicator:OperatorOwner/Operator Name:BUREAU OF ATFLegal Status:FederalDate Ended Current:Not reportedOwner/Operator Telephone Ext:Not reportedOwner/Operator Name:BUREAU OF ATFLegal Status:FederalDate Ended Current:20020101Date Ended Current:Not reportedOwner/Operator Telephone:Not reportedOwner/Operator Fax:Not reportedOwner/Operator Fax:Not reportedOwner/Operator Endition:Conditionally Exempt Small Quantity GeneratorNate District Owner:Not reportedOwner/Operator Telephone:Not reportedOwner/Operator Fax:Not reportedOwner/Operator Fax:Not reportedOwner/Operator Fax:Not reportedOwner/Operator Ende	Waste Description:	IGNITABLE WASTE		
Owner/Operator Name: BUREAU OF ATF Legal Status: Federal Date Became Current: 20020101 Date Ended Current: Not reported Owner/Operator Address: Not reported Owner/Operator Telephone: Not reported Owner/Operator Telephone Ext: Not reported Owner/Operator Indicator: Operator Owner/Operator Name: BUREAU OF ATF Legal Status: Federal Owner/Operator Name: BUREAU OF ATF Legal Status: Federal Date Became Current: 20020101 Date Ended Current: Not reported Owner/Operator Name: BUREAU OF ATF Legal Status: Federal Date Ended Current: 20020101 Date Ended Current: Not reported Owner/Operator Telephone: Not reported Owner/Operator Telephone: Not reported Owner/Operator Telephone Ext: Not reported Owner/Operator Telephone Ext: Not reported Owner/Operator Telephone Ext: Not reported Owner/Operator Fax: Not reported Owner/Operator Fax: Not reported Owner/Operator Fax: Not reported Owner/Operator Fax: Not reported Owner/Operato	Handler - Owner Operator:			
Legal Status: Federal Date Ended Current: 20020101 Date Ended Current: Not reported Owner/Operator Address: Not reported Owner/Operator Telephone Not reported Owner/Operator Telephone Ext: Not reported Owner/Operator Telephone Ext: Not reported Owner/Operator Fax: Not reported Owner/Operator Fax: Not reported Owner/Operator Indicator: Operator Owner/Operator Name: BUREAU OF ATF Legal Status: Federal Date Ended Current: 20020101 Date Ended Current: Not reported Owner/Operator Telephone Ext: Not reported Owner/Operator Fax: Not reported Owner/Operator State_District Owner:	Owner/Operator Indicator:	Owner		
Date Became Current: 20020101 Date Ended Current: Not reported Owner/Operator City, State, Zip: Not reported Owner/Operator Telephone Not reported Owner/Operator Telephone Ext: Not reported Owner/Operator Telephone Ext: Not reported Owner/Operator Telephone Ext: Not reported Owner/Operator Take: Not reported Owner/Operator Take: Not reported Owner/Operator Indicator: Operator Owner/Operator Name: BUREAU OF ATF Legal Status: Federal Date Became Current: 20020101 Date Became Current: Not reported Owner/Operator Telephone Not reported Owner/Operator Fax: Not reported Owner/Operator Telephone Not reported Owner/Operator Fax: Not reported Owner/Operator Fax: Not reported Owner/Operator Elephone Somet	Owner/Operator Name:	BUREAL	J OF ATF	
Date Ended Current: Not reported Owner/Operator Address: Not reported Owner/Operator Telephone: Not reported Owner/Operator Telephone Ext: Not reported Owner/Operator Fax: Not reported Owner/Operator Indicator: Operator Owner/Operator Name: BUREAU OF ATF Legal Status: Federal Date Encame Current: 20020101 Date Encaded Current: Not reported Owner/Operator Telephone: Not reported Owner/Operator Fax: Not reported Owner/Operator Fax: Not reported Owner/Operator Fax: Not	Legal Status:	Federal		
Owner/Operator Address: Not reported Owner/Operator Telephone: Not reported Owner/Operator Telephone Ext: Not reported Owner/Operator Temail: Operator Owner/Operator Name: BUREAU OF ATF Legal Status: Federal Date Became Current: 20020101 Date Ended Current: Not reported Owner/Operator Telephone Ext: Not reported Owner/Operator Fax: Not reported Owner/Operator Telephone Ext: Not reported Owner/Operator Senter Not reported Querty BUREAU OF ATF Federal Waste Generator Description: Conditionally Exempt Small Quantity Generator State District Owner: Not reported	Date Became Current:	2002010	1	
Owner/Operator Address: Not reported Owner/Operator Telephone: Not reported Owner/Operator Telephone Ext: Not reported Owner/Operator Telephone Ext: Not reported Owner/Operator Telephone Ext: Not reported Owner/Operator Fax: Not reported Owner/Operator Fax: Not reported Owner/Operator Indicator: Operator Owner/Operator Name: BUREAU OF ATF Legal Status: Federal Date Became Current: 20020101 Date Ended Current: Not reported Owner/Operator Telephone: Not reported Owner/Operator Telephone Ext: Not reported Owner/Operator Email: Not reported Owner/Operator Email: Not reported Owner/Operator Telephone Ext: Not reported Owner/Operator Emails: Not reported Carge Quantity Handler of Description: Conditionally Exempt Small Quantity Generator	Date Ended Current:	Not repo	rted	
Owner/Operator City, State,Zip: Not reported Owner/Operator Telephone Not reported Owner/Operator Telephone Ext: Not reported Owner/Operator Indicator: Operator Owner/Operator Indicator: Operator Owner/Operator Name: BUREAU OF ATF Legal Status: Federal Date Ended Current: 20020101 Date Ended Current: Not reported Owner/Operator Telephone Ext: Not reported Owner/Operator Email: Not reported Owner/Operator Email: Not reported Owner/Operator Fax: Not reported Owner/Operator Email: Not reported Owner/Operator Email: Not reported Owner/Operator Telephone Not reported Owner/Operator Email: Not reported Historic Generators: Receive Date: 20150415 Handler Na	Owner/Operator Address:			
Owner/Operator Telephone: Not reported Owner/Operator Telephone Ext: Not reported Owner/Operator Email: Not reported Owner/Operator Indicator: Operator Owner/Operator Name: BUREAU OF ATF Legal Status: Federal Date Became Current: 20020101 Date Bede Current: Not reported Owner/Operator Telephone Ext: Not reported Owner/Operator City, State, Zip: Not reported Owner/Operator Telephone Ext: Not reported Owner/Operator Fax: Not reported Owner/Operator Fax: Not reported Owner/Operator Email: Not reported Historic Generators: 20150415 Receive Date: BUREAU OF ATF Federal Waste Generator Description: Conditionally Exempt Small Quantity Generator State District Owner: Not reported Large Quantity Handler of Universal Waste: No				
Owner/Operator Telephone Ext:Not reportedOwner/Operator Fax:Not reportedOwner/Operator Indicator:OperatorOwner/Operator Name:BUREAU OF ATFLegal Status:FederalDate Became Current:20020101Date Ended Current:Not reportedOwner/Operator Telephone Ext:Not reportedOwner/Operator Telephone:Not reportedOwner/Operator Email:Not reportedOwner/Operator Email:Not reportedItator Istrict Owner:Not reportedReceive Date:20150415Handler of Universal Waste:NoRecognized Trader Importer:NoRecognized Trader Importer:NoSpent Lead Acid Battery Importer:NoSpent Lead Acid Battery Importer:NoSpent Lead Acid Battery Importer:NoNon Storage Recycler Activity:Not reportedList of N		•		
Owner/Operator Fax: Not reported Owner/Operator Indicator: Operator Owner/Operator Name: BUREAU OF ATF Legal Status: Federal Date Became Current: 20020101 Date Ended Current: Not reported Owner/Operator Tidephone: Not reported Owner/Operator Telephone: Not reported Owner/Operator Fax: Not reported Owner/Operator Fax: Not reported Owner/Operator Fax: Not reported Owner/Operator Second Not reported Owner/Operator Fax: Not reported Receive Date: BUREAU OF ATF Federal Waste Generator Description: Conditionally Exempt Small Quantity Generator <t< td=""><td></td><td>•</td><td></td><td></td></t<>		•		
Owner/Operator Email: Not reported Owner/Operator Indicator: Operator Owner/Operator Name: BUREAU OF ATF Legal Status: Federal Date Became Current: 20020101 Date Ended Current: Not reported Owner/Operator Address: Not reported Owner/Operator Telephone: Not reported Owner/Operator Telephone Ext: Not reported Owner/Operator Fax: Not reported Owner/Operator Fax: Not reported Owner/Operator Email: Not reported Owner/Operator Second Not reported Owner/Operator Telephone Ext: Not reported Owner/Operator Second Not reported Owner/Operator Second Not reported Owner/Operator Second Not reported Owner/Operator Ext: Not reported Owner/Operator Second Not reported Receive Date: 20150415 Handler Name: BUREAU OF ATF Federal Waste Generator Description: Conditionally Exempt Small Quantity Generator State District Owner: No Recognized Trader Importer: No <tr< td=""><td></td><td>•</td><td></td><td></td></tr<>		•		
Owner/Operator Name:BUREAU OF ATFLegal Status:FederalDate Became Current:20020101Date Ended Current:Not reportedOwner/Operator Addresss:Not reportedOwner/Operator City, State, Zip:Not reportedOwner/Operator Telephone:Not reportedOwner/Operator Telephone Ext:Not reportedOwner/Operator Email:Not reportedOwner/Operator Email:Not reportedHistoric Generators:20150415Receive Date:20150415Handler Name:BUREAU OF ATFFederal Waste Generator Description:Conditionally Exempt Small Quantity GeneratorState District Owner:Not reportedLarge Quantity Handler of Universal Waste:NoRecognized Trader Importer:NoSpent Lead Acid Battery Importer:NoSpent Lead Acid Battery Exporter:NoSpent Lead Acid Battery Exporter:NoSpent Lead Acid Battery Exporter:NoSpent Lead Acid Battery Exporter:NoSpent Lead Acid Battery Exporter:NoStarge Recycler Activity:Not reportedList of NAICS Codes and Descriptions:YesNAICS Code:92212		•		
Legal Status:FederalDate Became Current:20020101Date Ended Current:Not reportedOwner/Operator Address:Not reportedOwner/Operator City, State, Zip:Not reportedOwner/Operator Telephone:Not reportedOwner/Operator Telephone Ext:Not reportedOwner/Operator Email:Not reportedOwner/Operator Email:Not reportedOwner/Operator Email:Not reportedOwner/Operator Email:Not reportedHistoric Generators:Conditionally Exempt Small Quantity GeneratorReceive Date:20150415Handler Name:BUREAU OF ATFFederal Waste Generator Description:Conditionally Exempt Small Quantity GeneratorState District Owner:Not reportedLarge Quantity Handler of Universal Waste:NoRecognized Trader Importer:NoRecognized Trader Exporter:NoSpent Lead Acid Battery Importer:NoSpent Lead Acid Battery Exporter:NoSpent Lead Acid Battery Exporter:NoNon Storage Recycler Activity:Not reportedList of NAICS Codes and Descriptions:Not reportedList of NAICS Codes:92212	Owner/Operator Indicator:	Operator		
Date Became Current:20020101Date Ended Current:Not reportedOwner/Operator Address:Not reportedOwner/Operator City,State,Zip:Not reportedOwner/Operator Telephone:Not reportedOwner/Operator Telephone Ext:Not reportedOwner/Operator Fax:Not reportedOwner/Operator Telephone Ext:Not reportedOwner/Operator Email:Not reportedOwner/Operator Email:Not reportedHistoric Generators:20150415Receive Date:20150415Handler Name:BUREAU OF ATFFederal Waste Generator Description:Conditionally Exempt Small Quantity GeneratorState District Owner:Not reportedLarge Quantity Handler of Universal Waste:NoRecognized Trader Exporter:NoRecognized Trader Exporter:NoSpent Lead Acid Battery Importer:NoSpent Lead Acid Battery Exporter:NoSpent Lead Acid Battery Exporter:NoNon Storage Recycler Activity:Not reportedList of NAICS Codes and Descriptions:Not reportedList of NAICS Code:92212	Owner/Operator Name:	BUREAL	J OF ATF	
Date Ended Current:Not reportedOwner/Operator Address:Not reportedOwner/Operator Telephone:Not reportedOwner/Operator Telephone Ext:Not reportedOwner/Operator Email:Not reportedOwner/Operator Email:Not reportedHistoric Generators:20150415Receive Date:20150415Handler Name:BUREAU OF ATFFederal Waste Generator Description:Conditionally Exempt Small Quantity GeneratorState District Owner:Not reportedLarge Quantity Handler of Universal Waste:NoRecognized Trader Importer:NoSpent Lead Acid Battery Importer:NoSpent Lead Acid Battery Exporter:NoSpent Lead Acid Battery Exporter:NoNon Storage Recycler Activity:Not reportedList of NAICS Codes and Descriptions:Not reportedNAICS Code:92212	Legal Status:	Federal		
Owner/Operator Address: Not reported Owner/Operator City, State, Zip: Not reported Owner/Operator Telephone: Not reported Owner/Operator Telephone Ext: Not reported Owner/Operator Fax: Not reported Owner/Operator State, Zip: Not reported Owner/Operator Telephone Ext: Not reported Owner/Operator Fax: Not reported Owner/Operator Email: Not reported Historic Generators: Receive Date: Receive Date: 20150415 Handler Name: BUREAU OF ATF Federal Waste Generator Description: Conditionally Exempt Small Quantity Generator State District Owner: Not reported Large Quantity Handler of Universal Waste: No Recognized Trader Importer: No Recognized Trader Exporter: No Spent Lead Acid Battery Importer: No Spent Lead Acid Battery Exporter: No Non Storage Recycler Activity: Not reported List of NAICS Codes and Descriptions: Not reported List of NAICS Code: 92212	Date Became Current:	2002010	1	
Owner/Operator City,State,Zip:Not reportedOwner/Operator Telephone:Not reportedOwner/Operator Telephone Ext:Not reportedOwner/Operator Fax:Not reportedOwner/Operator Fax:Not reportedOwner/Operator Email:Not reportedWorer/Operator Email:Not reportedHistoric Generators:20150415Receive Date:20150415Handler Name:BUREAU OF ATFFederal Waste Generator Description:Conditionally Exempt Small Quantity GeneratorState District Owner:Not reportedLarge Quantity Handler of Universal Waste:NoRecognized Trader Importer:NoRecognized Trader Exporter:NoSpent Lead Acid Battery Importer:NoSpent Lead Acid Battery Exporter:NoNon Storage Recycler Activity:Not reportedList of NAICS Codes and Descriptions:YesNAICS Code:92212	Date Ended Current:	Not repo	rted	
Owner/Operator Telephone:Not reportedOwner/Operator Telephone Ext:Not reportedOwner/Operator Fax:Not reportedOwner/Operator Fax:Not reportedOwner/Operator Email:Not reportedHistoric Generators:20150415Receive Date:20150415Handler Name:BUREAU OF ATFFederal Waste Generator Description:Conditionally Exempt Small Quantity GeneratorState District Owner:Not reportedLarge Quantity Handler of Universal Waste:NoRecognized Trader Importer:NoSpent Lead Acid Battery Importer:NoSpent Lead Acid Battery Exporter:NoNo Storage Recycler Activity:Not reportedList of NAICS Codes and Descriptions:Not reportedList of NAICS Code:92212	Owner/Operator Address:	Not repo	rted	
Owner/Operator Telephone Ext:Not reportedOwner/Operator Fax:Not reportedOwner/Operator Email:Not reportedHistoric Generators:20150415Receive Date:20150415Handler Name:BUREAU OF ATFFederal Waste Generator Description:Conditionally Exempt Small Quantity GeneratorState District Owner:Not reportedLarge Quantity Handler of Universal Waste:NoRecognized Trader Importer:NoRecognized Trader Exporter:NoSpent Lead Acid Battery Importer:NoSpent Lead Acid Battery Exporter:NoStorage Recycler Activity:Not reportedList of NAICS Codes and Descriptions:YesNAICS Code:92212	Owner/Operator City,State,Zip:	Not repo	rted	
Owner/Operator Fax:Not reportedOwner/Operator Email:Not reportedHistoric Generators:20150415Receive Date:20150415Handler Name:BUREAU OF ATFFederal Waste Generator Description:Conditionally Exempt Small Quantity GeneratorState District Owner:Not reportedLarge Quantity Handler of Universal Waste:NoRecognized Trader Importer:NoRecognized Trader Exporter:NoSpent Lead Acid Battery Importer:NoSpent Lead Acid Battery Exporter:NoCurrent Record:YesNon Storage Recycler Activity:Not reportedElectronic Manifest Broker:Not reportedList of NAICS Codes and Descriptions:Not reported	Owner/Operator Telephone:	Not repo	rted	
Owner/Operator Email: Not reported Historic Generators: 20150415 Receive Date: 20150415 Handler Name: BUREAU OF ATF Federal Waste Generator Description: Conditionally Exempt Small Quantity Generator State District Owner: Not reported Large Quantity Handler of Universal Waste: No Recognized Trader Importer: No Recognized Trader Exporter: No Spent Lead Acid Battery Importer: No Spent Lead Acid Battery Exporter: No Spent Lead Acid Battery Exporter: No Current Record: Yes Non Storage Recycler Activity: Not reported Electronic Manifest Broker: Not reported List of NAICS Codes and Descriptions: Not reported NAICS Code: 92212	Owner/Operator Telephone Ext:	Not repo	rted	
Historic Generators: Receive Date: 20150415 Handler Name: BUREAU OF ATF Federal Waste Generator Description: Conditionally Exempt Small Quantity Generator State District Owner: Not reported Large Quantity Handler of Universal Waste: No Recognized Trader Importer: No Recognized Trader Exporter: No Spent Lead Acid Battery Importer: No Spent Lead Acid Battery Exporter: No Spent Lead Acid Battery Exporter: No Current Record: Yes Non Storage Recycler Activity: Not reported Electronic Manifest Broker: Not reported List of NAICS Codes and Descriptions: NAICS Code: 92212	Owner/Operator Fax:	Not repo	rted	
Receive Date:20150415Handler Name:BUREAU OF ATFFederal Waste Generator Description:Conditionally Exempt Small Quantity GeneratorState District Owner:Not reportedLarge Quantity Handler of Universal Waste:NoRecognized Trader Importer:NoRecognized Trader Exporter:NoSpent Lead Acid Battery Importer:NoSpent Lead Acid Battery Exporter:NoCurrent Record:YesNon Storage Recycler Activity:Not reportedList of NAICS Codes and Descriptions:Not reportedNAICS Code:92212	Owner/Operator Email:	Not repo	rted	
Receive Date:20150415Handler Name:BUREAU OF ATFFederal Waste Generator Description:Conditionally Exempt Small Quantity GeneratorState District Owner:Not reportedLarge Quantity Handler of Universal Waste:NoRecognized Trader Importer:NoRecognized Trader Exporter:NoSpent Lead Acid Battery Importer:NoSpent Lead Acid Battery Exporter:NoCurrent Record:YesNon Storage Recycler Activity:Not reportedList of NAICS Codes and Descriptions:Not reportedNAICS Code:92212	Historic Generators:			
Federal Waste Generator Description: Conditionally Exempt Small Quantity Generator State District Owner: Not reported Large Quantity Handler of Universal Waste: No Recognized Trader Importer: No Recognized Trader Exporter: No Spent Lead Acid Battery Importer: No Spent Lead Acid Battery Exporter: No Current Record: Yes Non Storage Recycler Activity: Not reported Electronic Manifest Broker: Not reported List of NAICS Codes and Descriptions: 92212		2015041	5	
State District Owner: Not reported Large Quantity Handler of Universal Waste: No Recognized Trader Importer: No Recognized Trader Exporter: No Spent Lead Acid Battery Importer: No Spent Lead Acid Battery Exporter: No Current Record: Yes Non Storage Recycler Activity: Not reported Electronic Manifest Broker: Not reported List of NAICS Codes and Descriptions: 92212	Handler Name: BUREAU C	DF ATF		
State District Owner: Not reported Large Quantity Handler of Universal Waste: No Recognized Trader Importer: No Recognized Trader Exporter: No Spent Lead Acid Battery Importer: No Spent Lead Acid Battery Exporter: No Current Record: Yes Non Storage Recycler Activity: Not reported Electronic Manifest Broker: Not reported List of NAICS Codes and Descriptions: 92212	Federal Waste Generator Description	n: Condition	nally Exempt Small Quantity Ger	erator
Large Quantity Handler of Universal Waste: No Recognized Trader Importer: No Recognized Trader Exporter: No Spent Lead Acid Battery Importer: No Spent Lead Acid Battery Exporter: No Spent Lead Acid Battery Exporter: No Current Record: Yes Non Storage Recycler Activity: Not reported Electronic Manifest Broker: Not reported List of NAICS Codes and Descriptions: 92212				
Recognized Trader Importer: No Recognized Trader Exporter: No Spent Lead Acid Battery Importer: No Spent Lead Acid Battery Exporter: No Current Record: Yes Non Storage Recycler Activity: Not reported Electronic Manifest Broker: Not reported List of NAICS Codes and Descriptions: 92212	Large Quantity Handler of Universal			
Recognized Trader Exporter: No Spent Lead Acid Battery Importer: No Spent Lead Acid Battery Exporter: No Current Record: Yes Non Storage Recycler Activity: Not reported Electronic Manifest Broker: Not reported List of NAICS Codes and Descriptions: 92212				
Spent Lead Acid Battery Importer: No Spent Lead Acid Battery Exporter: No Current Record: Yes Non Storage Recycler Activity: Not reported Electronic Manifest Broker: Not reported List of NAICS Codes and Descriptions: 92212				
Spent Lead Acid Battery Exporter: No Current Record: Yes Non Storage Recycler Activity: Not reported Electronic Manifest Broker: Not reported List of NAICS Codes and Descriptions: 92212				
Current Record: Yes Non Storage Recycler Activity: Not reported Electronic Manifest Broker: Not reported List of NAICS Codes and Descriptions: NAICS Code: 92212				
Non Storage Recycler Activity: Not reported Electronic Manifest Broker: Not reported List of NAICS Codes and Descriptions: 92212	, , , ,			
Electronic Manifest Broker: Not reported List of NAICS Codes and Descriptions: 92212			rted	
NAICS Code: 92212				
NAICS Code: 92212	List of NAICS Codes and Descriptions:			
	•			
INALIS DESCHOODD PUBLIC PROTECTION	NAICS Description:	POLICE PROTECTION		

Violations:

No Violations Found

Database(s)

	BUREAU OF ATF (Continued)		1017787344
	Evaluation Action Summary: Evaluations:	No Evaluations Found	
	FINDS: Registry ID: 1100643813	342	
	Click Here:		
	Conservation and events and activitie and treat, store, or program staff to tra corrective action ac	ional information system that supports the Resource Recovery Act (RCRA) program through the tracking of es related to facilities that generate, transport, dispose of hazardous waste. RCRAInfo allows RCRA ack the notification, permit, compliance, and ctivities required under RCRA.	
		while viewing on your computer to access detail in the EDR Site Report.	
	ECHO: Envid: Registry ID: DFR URL: Name: Address: City,State,Zip:	1017787344 110064381342 http://echo.epa.gov/detailed-facility-report?fid=110064381 BUREAU OF ATF 200 E LIBERTY ST ANN ARBOR, MI 48104	1342
F18 NE < 1/8 0.103 mi. 542 ft.	OIL RESORT LLC 200 E LIBERTY ST. ANN ARBOR, MI 48104 Site 2 of 2 in cluster F		/ NLR 1019900647 FINDS MIK207761541 ECHO
Relative: Higher Actual: 848 ft.	RCRA NonGen / NLR: Date Form Received by Agency: Handler Name: Handler Address: Handler City,State,Zip: EPA ID: Contact Name: Contact Address: Contact City,State,Zip: Contact Telephone: Contact Telephone: Contact Fax: Contact Email: Contact Title: EPA Region: Land Type: Federal Waste Generator Description Non-Notifier: Biennial Report Cycle: Accessibility: Active Site Indicator: State District Owner: State District: Mailing Address: Mailing City,State,Zip:	20161114 OIL RESORT LLC 200 E LIBERTY ST. ANN ARBOR, MI 48104 MIK207761541 DEANDRE R O'NEILL Not reported Not reported 1NFO@OILRESORT.COM Not reported 05 Private Not a generator, verified Not reported Not Reporte	

Database(s)

EDR ID Number EPA ID Number

OIL RESORT LLC (Continued)

Owner Name:	OIL RESORT
Owner Type:	Private
Operator Name:	DEANDRE O'NEILL
Operator Type:	Private
Short-Term Generator Activity:	No
Importer Activity:	No
Mixed Waste Generator:	No
Transporter Activity:	No
Transfer Facility Activity:	No
Recycler Activity with Storage:	No
Small Quantity On-Site Burner Exemption:	No
Smelting Melting and Refining Furnace Exemption:	No
Underground Injection Control:	No
Off-Site Waste Receipt:	No
Universal Waste Indicator:	No
Universal Waste Destination Facility:	No
Federal Universal Waste:	No
Active Site Fed-Reg Treatment Storage and Disposal Facility:	Not reported
Active Site Converter Treatment storage and Disposal Facility:	Not reported
Active Site State-Reg Treatment Storage and Disposal Facility:	Not reported
Active Site State-Reg Handler:	
Federal Facility Indicator:	Not reported
Hazardous Secondary Material Indicator:	NN
Sub-Part K Indicator:	Not reported
Commercial TSD Indicator:	No
Treatment Storage and Disposal Type:	Not reported
2018 GPRA Permit Baseline:	Not on the Baseline
2018 GPRA Renewals Baseline:	Not on the Baseline
Permit Renewals Workload Universe:	Not reported
Permit Workload Universe:	Not reported
Permit Progress Universe:	Not reported
Post-Closure Workload Universe:	Not reported
Closure Workload Universe:	Not reported
202 GPRA Corrective Action Baseline:	No
Corrective Action Workload Universe:	No
Subject to Corrective Action Universe:	No
Non-TSDFs Where RCRA CA has Been Imposed Universe:	No
TSDFs Potentially Subject to CA Under 3004 (u)/(v) Universe:	No
TSDFs Only Subject to CA under Discretionary Auth Universe:	No
Corrective Action Priority Ranking:	No NCAPS ranking
Environmental Control Indicator:	No
Institutional Control Indicator:	No
Human Exposure Controls Indicator:	N/A
Groundwater Controls Indicator:	N/A
Operating TSDF Universe:	Not reported
Full Enforcement Universe:	Not reported
Significant Non-Complier Universe:	No
Unaddressed Significant Non-Complier Universe:	No
Addressed Significant Non-Complier Universe:	No
Significant Non-Complier With a Compliance Schedule Universe:	No
Financial Assurance Required:	Not reported
Handler Date of Last Change:	20161205
Recognized Trader-Importer:	No
Recognized Trader-Exporter:	No
Importer of Spent Lead Acid Batteries:	No
Exporter of Spent Lead Acid Batteries:	No
Recycler Activity Without Storage:	Not reported
	-

1019900647

Database(s) EPA ID

EDR ID Number EPA ID Number

Manifest Broker:	Not reported	
Sub-Part P Indicator:	No	
Hazardous Waste Summary:		
Waste Code:	D001	
Waste Description:	IGNITABLE WASTE	
Handler - Owner Operator:		
Owner/Operator Indicator:	Owner	
Owner/Operator Name:	OIL RESORT	
Legal Status:	Private	
Date Became Current:	20161108	
Date Ended Current:	Not reported	
Owner/Operator Address:	Not reported	
Owner/Operator City,State,Zip:	Not reported	
Owner/Operator Telephone:	Not reported	
Owner/Operator Telephone Ext:	Not reported	
Owner/Operator Fax:	Not reported	
Owner/Operator Email:	Not reported	
Owner/Operator Indicator:	Operator	
Owner/Operator Name:	DEANDRE O'NEILL	
Legal Status:	Private	
Date Became Current:	20161108	
Date Ended Current:	Not reported	
Owner/Operator Address:	Not reported	
Owner/Operator City,State,Zip:	Not reported	
Owner/Operator Telephone:	Not reported	
Owner/Operator Telephone Ext:	Not reported	
Owner/Operator Fax:	Not reported	
Owner/Operator Email:	Not reported	
Historic Generators:		
Receive Date:	20161114	
Handler Name: OIL RESOR		
Federal Waste Generator Description		
State District Owner:	Not reported	
Large Quantity Handler of Universal		
Recognized Trader Importer:	No	
Recognized Trader Exporter:	No	
Spent Lead Acid Battery Importer:	No	
Spent Lead Acid Battery Exporter:	No	
Current Record:	Yes	
Non Storage Recycler Activity:	Not reported	
Electronic Manifest Broker:	Not reported	
List of NAICS Codes and Descriptions:		
NAICS Code:	811191	
NAICS Description:	AUTOMOTIVE OIL CHANGE AND LUBRICATION SHOPS	

Facility Has Received Notices of Violations: Violations:

No Violations Found

Database(s)

		ontinued)	1019900647
	Evaluation Action Se Evaluations:	ummary: No Evaluations Found	
	FINDS: Registry ID:	110070121168	
	Click Here:		
	Environmental Inter	est/Information System: RCRAInfo is a national information system that supports the Resource Conservation and Recovery Act (RCRA) program through the tracking of events and activities related to facilities that generate, transport, and treat, store, or dispose of hazardous waste. RCRAInfo allows RCRA program staff to track the notification, permit, compliance, and corrective action activities required under RCRA.	
		<u>Click this hyperlink</u> while viewing on your computer to access additional FINDS: detail in the EDR Site Report.	
	ECHO: Envid: Registry ID: DFR URL: Name: Address: City,State,Zip:	1019900647 110070121168 http://echo.epa.gov/detailed-facility-report?fid=110070121168 OIL RESORT LLC 200 E LIBERTY ST. ANN ARBOR, MI 48104	
G19 West < 1/8 0.122 mi.	EATON CORPORATIO 315 SOUTH FIRST ST ANN ARBOR, MI 481	REET 03	S108632632 N/A
645 ft. Relative: Lower Actual: 820 ft.	Site 1 of 3 in cluster (PART 201: Facility ID: Facility Status: Source: SAM Score: SAM Score Date Township: Range: Section: Quarter: Quarter: Pollutants:	81000540 Interim Response conducted Not reported 35	

Database(s)

G20	MORNINGSIDE ANN ARBOR COMMERCIAL LLC	RCRA-VSQG 1000128636
West	315 S. 1ST ST.	FINDS MID044256089
< 1/8	ANN ARBOR, MI 48104	ECHO
0.122 mi. 645 ft.	Site 2 of 3 in cluster G	
Relative:	RCRA-VSQG:	
Lower	Date Form Received by Agency:	20060606
Actual:	Handler Name: MORNINGSIDE ANN ARB	OR COMMERCIAL LLC
820 ft.	Handler Address:	315 S 1ST ST
	Handler City,State,Zip:	ANN ARBOR, MI 48104
	EPA ID:	MID044256089
	Contact Name:	RONALD MUCHA
	Contact Address:	315 S 1ST ST
	Contact City,State,Zip:	ANN ARBOR, MI 48104
	Contact Telephone:	312-280-7770 Not reported
	Contact Fax: Contact Email:	Not reported Not reported
	Contact Title:	Not reported
	EPA Region:	05
	Land Type:	Private
	Federal Waste Generator Description:	Conditionally Exempt Small Quantity Generator
	Non-Notifier:	Not reported
	Biennial Report Cycle:	Not reported
	Accessibility:	Not reported
	Active Site Indicator:	Handler Activities
	State District Owner:	Not reported
	State District:	Not reported
	Mailing Address:	223 W ERIE ST
	Mailing City,State,Zip:	
	Owner Name:	MORNINGSIDE ANN ARBOR COMMERCIAL LLC Private
	Owner Type: Operator Name:	MORNINGSIDE ANN ARBOR COMMERCIAL LLC
	Operator Type:	Private
	Short-Term Generator Activity:	No
	Importer Activity:	No
	Mixed Waste Generator:	No
	Transporter Activity:	No
	Transfer Facility Activity:	No
	Recycler Activity with Storage:	No
	Small Quantity On-Site Burner Exemption:	No
	Smelting Melting and Refining Furnace Exemption:	No
	Underground Injection Control:	No
	Off-Site Waste Receipt:	No
	Universal Waste Indicator:	No No
	Universal Waste Destination Facility: Federal Universal Waste:	No
	Active Site Fed-Reg Treatment Storage and Disposal Facility:	Not reported
	Active Site Converter Treatment storage and Disposal Facility:	Not reported
	Active Site State-Reg Treatment Storage and Disposal Facility:	Not reported
	Active Site State-Reg Handler:	
	Federal Facility Indicator:	Not reported
	Hazardous Secondary Material Indicator:	NN
	Sub-Part K Indicator:	Not reported
	Commercial TSD Indicator:	No
	Treatment Storage and Disposal Type:	Not reported
	2018 GPRA Permit Baseline:	Not on the Baseline
	2018 GPRA Renewals Baseline:	Not on the Baseline
	Permit Renewals Workload Universe:	Not reported

Map ID Direction Distance Elevation Site

MAP FINDINGS

Database(s)

EDR ID Number EPA ID Number

MORNINGSIDE ANN ARBOR COMMERCIAL LLC (Continued)

Permit Workload Universe: Permit Progress Universe: Post-Closure Workload Universe: Closure Workload Universe: 202 GPRA Corrective Action Basel Corrective Action Workload Univers Subject to Corrective Action Univer Non-TSDFs Where RCRA CA has TSDFs Potentially Subject to CA U TSDFs Only Subject to CA under E Corrective Action Priority Ranking: Environmental Control Indicator: Institutional Control Indicator: Human Exposure Controls Indicator Groundwater Controls Indicator: Operating TSDF Universe: Full Enforcement Universe: Significant Non-Complier Universe Unaddressed Significant Non-Complie Significant Non-Complier With a Co Financial Assurance Required: Handler Date of Last Change: Recognized Trader-Importer: Recognized Trader-Exporter: Importer of Spent Lead Acid Batter Exporter of Spent Lead Acid Batter Recycler Activity Without Storage: Manifest Broker: Sub-Part P Indicator:	se: se: Been Imposed Universe nder 3004 (u)/(v) Univer: Discretionary Auth Univer or: plier Universe: er Universe: ompliance Schedule Univ	rse: No rse: No No NCAPS ranking No N/A N/A N/A Not reported Not reported No No No
Biennial: List of Years Year:	2005	
Click Here for Biennial Reporting S Year:	ystem Data: 2003	
Click Here for Biennial Reporting S Year:	ystem Data: 2001	
Click Here for Biennial Reporting S	ystem Data:	
Hazardous Waste Summary: Waste Code: Waste Description:	D001 IGNITABLE WASTE	
Handler - Owner Operator: Owner/Operator Indicator: Owner/Operator Name: Legal Status: Date Became Current: Date Ended Current: Owner/Operator Address: Owner/Operator Telephone: Owner/Operator Telephone Ext:	MC Pri 200 No No No No	vner DRNINGSIDE ANN ARBOR COMMERCIAL LLC ivate 041201 ot reported ot reported ot reported ot reported ot reported ot reported

Database(s) EPA ID N

EDR ID Number EPA ID Number

1000128636

MORNINGSIDE ANN ARBOR COMMERCIAL LLC (Continued)

Owner/Operator Fax: Owner/Operator Email:

Owner/Operator Indicator: Owner/Operator Name: Legal Status: Date Became Current: Date Ended Current: Owner/Operator Address: Owner/Operator City,State,Zip: Owner/Operator Telephone: Owner/Operator Telephone Ext: Owner/Operator Fax: Owner/Operator Email:

Owner/Operator Indicator: Owner/Operator Name: Legal Status: Date Became Current: Date Ended Current: Owner/Operator Address: Owner/Operator City,State,Zip: Owner/Operator Telephone: Owner/Operator Telephone Ext: Owner/Operator Fax: Owner/Operator Email:

Owner/Operator Indicator: Owner/Operator Name: Legal Status: Date Became Current: Date Ended Current: Owner/Operator Address: Owner/Operator City,State,Zip: Owner/Operator Telephone: Owner/Operator Telephone Ext: Owner/Operator Fax: Owner/Operator Email:

Owner/Operator Indicator: Owner/Operator Name: Legal Status: Date Became Current: Date Ended Current: Owner/Operator Address: Owner/Operator Telephone: Owner/Operator Telephone Ext: Owner/Operator Fax: Owner/Operator Email:

Owner/Operator Indicator: Owner/Operator Name: Legal Status: Date Became Current: Date Ended Current: Owner/Operator Address:

Not reported Not reported Owner MORNINGSIDE ANN ARBOR COMMERCIAL LLC Private 20041201 Not reported Operator G W MUNGER Private 19700101 Not reported Operator MORNINGSIDE ANN ARBOR COMMERCIAL LLC Private 20041201 Not reported Operator MORNINGSIDE ANN ARBOR COMMERCIAL LLC Private 20041201 Not reported Operator MORNINGSIDE ANN ARBOR COMMERCIAL LLC Private 20041201 Not reported Not reported

Database(s)

MORNINGSIDE ANN ARBOR COMMERCIAL LLC (C	ontinued) 10
Owner/Operator City,State,Zip:	Not reported
Owner/Operator Telephone:	Not reported
Owner/Operator Telephone Ext:	Not reported
Owner/Operator Fax:	Not reported
Owner/Operator Email:	Not reported
Owner/Operator Indicator:	Owner
Owner/Operator Name:	MORNINGSIDE ANN ARBOR COMMERCIAL LLC
Legal Status:	Private
Date Became Current:	20041201
Date Ended Current:	Not reported
Owner/Operator Address:	Not reported
Owner/Operator City,State,Zip:	Not reported
Owner/Operator Telephone:	Not reported
Owner/Operator Telephone Ext:	Not reported
Owner/Operator Fax:	Not reported
Owner/Operator Email:	Not reported
Owner/Operator Indicator:	Owner
Owner/Operator Name:	MORNINGSIDE ANN ARBOR COMMERCIAL LLC
Legal Status:	Private
Date Became Current:	20041201
Date Ended Current:	Not reported
Owner/Operator Address:	Not reported
Owner/Operator City,State,Zip:	Not reported
Owner/Operator Telephone:	Not reported
Owner/Operator Telephone Ext:	Not reported
Owner/Operator Fax:	Not reported
Owner/Operator Email:	Not reported
Owner/Operator Indicator:	Operator
Owner/Operator Name:	MORNINGSIDE ANN ARBOR COMMERCIAL LLC
Legal Status:	Private
Date Became Current:	20041201
Date Ended Current:	Not reported
Owner/Operator Address:	Not reported
Owner/Operator City,State,Zip:	Not reported
Owner/Operator Telephone:	Not reported
Owner/Operator Telephone Ext:	Not reported
Owner/Operator Fax:	Not reported
Owner/Operator Email:	Not reported
Owner/Operator Indicator:	Owner
Owner/Operator Name:	MORNINGSIDE ANN ARBOR COMMERCIAL LLC
Legal Status:	Private
Date Became Current:	20041201
Date Ended Current:	Not reported
Owner/Operator Address:	Not reported
Owner/Operator City,State,Zip:	Not reported
Owner/Operator Telephone:	Not reported
Owner/Operator Telephone Ext:	Not reported
Owner/Operator Fax:	Not reported
Owner/Operator Email:	Not reported
Owner/Operator Indicator:	Owner
Owner/Operator Name:	MORNINGSIDE ANN ARBOR COMMERCIAL LLC
Legal Status:	Private

Map ID Direction Distance Elevation Site

MAP FINDINGS

Database(s)

EDR ID Number EPA ID Number

MORN	INGSIDE ANN ARBOR COMMERCIAL LLC (Co	ntinued) 1000
D	Date Became Current:	20041201
D	Date Ended Current:	Not reported
C	Owner/Operator Address:	Not reported
C	Owner/Operator City,State,Zip:	Not reported
C	Owner/Operator Telephone:	Not reported
C	Owner/Operator Telephone Ext:	Not reported
C	Owner/Operator Fax:	Not reported
C	Owner/Operator Email:	Not reported
	Owner/Operator Indicator:	Owner
C	Owner/Operator Name:	EATON CORPORTATION
L	egal Status:	Private
D	Date Became Current:	19980217
	Date Ended Current:	Not reported
	Owner/Operator Address:	Not reported
	Owner/Operator City,State,Zip:	Not reported
	Owner/Operator Telephone:	Not reported
	Owner/Operator Telephone Ext:	Not reported
	Owner/Operator Fax:	Not reported
C	Owner/Operator Email:	Not reported
С	Owner/Operator Indicator:	Owner
C	Owner/Operator Name:	INACTIVE SITE - NO ACTIVE OWNER/OPERATOR
	egal Status:	Other
D	Date Became Current:	20060616
	Date Ended Current:	Not reported
	Owner/Operator Address:	Not reported
	Owner/Operator City,State,Zip:	Not reported
	Owner/Operator Telephone:	Not reported
	Owner/Operator Telephone Ext:	Not reported
	Owner/Operator Fax:	Not reported
C	Owner/Operator Email:	Not reported
	Owner/Operator Indicator:	Owner
	Owner/Operator Name:	MORNINGSIDE ANN ARBOR COMMERCIAL LLC
	egal Status:	Private
	Date Became Current:	20041201
	Date Ended Current:	Not reported
	Owner/Operator Address:	Not reported
	Owner/Operator City,State,Zip:	Not reported
	Owner/Operator Telephone:	Not reported
	Dwner/Operator Telephone Ext: Dwner/Operator Fax:	Not reported Not reported
	Dwner/Operator Email:	Not reported
ſ	Owner/Operator Indicator:	Operator
	Owner/Operator Name:	MORNINGSIDE ANN ARBOR COMMERCIAL LLC
	egal Status:	Private
	Date Became Current:	20041201
	Date Ended Current:	Not reported
	Dwner/Operator Address:	Not reported
	Owner/Operator City,State,Zip:	Not reported
	Owner/Operator Telephone:	Not reported
	Owner/Operator Telephone Ext:	Not reported
	Owner/Operator Fax:	Not reported
C	Owner/Operator Email:	Not reported

1000128636

EDR ID Number Database(s) EPA ID Number

MORNINGSIDE ANN ARBOR COMMERCIAL LLC (Continued)

Owner/Operator Indicator: Owner/Operator Name: Legal Status: Date Became Current: Date Ended Current: Owner/Operator Address: Owner/Operator City,State,Zip: Owner/Operator Telephone: Owner/Operator Telephone Ext: Owner/Operator Fax: Owner/Operator Email:

Owner/Operator Indicator: Owner/Operator Name: Legal Status: Date Became Current: Date Ended Current: Owner/Operator Address: Owner/Operator City,State,Zip: Owner/Operator Telephone: Owner/Operator Telephone Ext: Owner/Operator Fax: Owner/Operator Email:

Owner/Operator Indicator: Owner/Operator Name: Legal Status: Date Became Current: Date Ended Current: Owner/Operator Address: Owner/Operator City,State,Zip: Owner/Operator Telephone: Owner/Operator Telephone Ext: Owner/Operator Fax: Owner/Operator Email:

Owner/Operator Indicator: Owner/Operator Name: Legal Status: Date Became Current: Date Ended Current: Owner/Operator Address: Owner/Operator City,State,Zip: Owner/Operator Telephone: Owner/Operator Telephone Ext: Owner/Operator Fax: Owner/Operator Email:

Owner/Operator Indicator: Owner/Operator Name: Legal Status: Date Became Current: Date Ended Current: Owner/Operator Address: Owner/Operator City,State,Zip: Owner/Operator Telephone: Owner/Operator Telephone Ext:

Operator MORNINGSIDE ANN ARBOR COMMERCIAL LLC Private 20041201 Not reported Owner MORNINGSIDE ANN ARBOR COMMERCIAL LLC Private 20041201 Not reported Operator MORNINGSIDE ANN ARBOR COMMERCIAL LLC Private 20041201 Not reported Owner MORNINGSIDE ANN ARBOR COMMERCIAL LLC Private 20041201 Not reported Operator EATON CORPORTATION Private 20011206 Not reported Not reported Not reported Not reported Not reported

Database(s)

EDR ID Number EPA ID Number

1000128636

MORNINGSIDE ANN ARBOR COMMERCIAL LLC (Continued)

Owner/Operator Fax: Owner/Operator Email:

Owner/Operator Indicator: Owner/Operator Name: Legal Status: Date Became Current: Date Ended Current: Owner/Operator Address: Owner/Operator City,State,Zip: Owner/Operator Telephone: Owner/Operator Telephone Ext: Owner/Operator Fax: Owner/Operator Email:

Owner/Operator Indicator: Owner/Operator Name: Legal Status: Date Became Current: Date Ended Current: Owner/Operator Address: Owner/Operator City,State,Zip: Owner/Operator Telephone: Owner/Operator Telephone Ext: Owner/Operator Fax: Owner/Operator Email:

Owner/Operator Indicator: Owner/Operator Name: Legal Status: Date Became Current: Date Ended Current: Owner/Operator Address: Owner/Operator Telephone: Owner/Operator Telephone Ext: Owner/Operator Fax: Owner/Operator Email:

Owner/Operator Indicator: Owner/Operator Name: Legal Status: Date Became Current: Date Ended Current: Owner/Operator Address: Owner/Operator Telephone: Owner/Operator Telephone Ext: Owner/Operator Fax: Owner/Operator Email:

Owner/Operator Indicator: Owner/Operator Name: Legal Status: Date Became Current: Date Ended Current: Owner/Operator Address:

Not reported Not reported Operator EATON CORPORTATION Private 19980217 Not reported Operator INACTIVE SITE - NO ACTIVE OWNER/OPERATOR Other 20060616 Not reported Operator MORNINGSIDE ANN ARBOR COMMERCIAL LLC Private 20041201 Not reported Operator MORNINGSIDE ANN ARBOR COMMERCIAL LLC Private 20041201 Not reported Not reported Not reported

Not reported Not reported Not reported Not reported Not reported

Owner EATON CORPORTATION Private 20011206 Not reported Not reported

TC6744442.11s Page 55

Map ID Direction Distance Elevation Site

Database(s)

MORNINGSIDE ANN ARBOR COMMERCIAL LLC (Continued)				
Owner/Operator City,State,Zip:	Not reported			
Owner/Operator Telephone:	Not reported			
Owner/Operator Telephone Ext:	Not reported			
Owner/Operator Fax:	Not reported			
Owner/Operator Email:	Not reported			
Historic Generators:				
Receive Date:	19801119			
Handler Name: MORNINGSIDE ANN ARBOR				
Federal Waste Generator Description:	Not a generator, verified			
State District Owner:	Not reported			
Large Quantity Handler of Universal Waste:	No			
Recognized Trader Importer:	No			
Recognized Trader Exporter:	No			
Spent Lead Acid Battery Importer:	No			
Spent Lead Acid Battery Exporter:	No			
Current Record:	No			
Non Storage Recycler Activity:	Not reported			
Electronic Manifest Broker:	Not reported			
Receive Date:	19980323			
Handler Name: MORNINGSIDE ANN ARBOR				
Federal Waste Generator Description:	Small Quantity Generator			
State District Owner:	Not reported			
Large Quantity Handler of Universal Waste:	No			
Recognized Trader Importer:	No			
Recognized Trader Exporter:	No			
Spent Lead Acid Battery Importer:	No			
Spent Lead Acid Battery Exporter:	No			
Current Record:	No			
Non Storage Recycler Activity: Electronic Manifest Broker:	Not reported Not reported			
	Notreponed			
Receive Date:	19800818			
Handler Name: MORNINGSIDE ANN ARBOR				
Federal Waste Generator Description:	Large Quantity Generator			
State District Owner:	Not reported			
Large Quantity Handler of Universal Waste:	No			
Recognized Trader Importer:	No			
Recognized Trader Exporter:	No			
Spent Lead Acid Battery Importer:	No			
Spent Lead Acid Battery Exporter:	No			
Current Record:	No Not reported			
Non Storage Recycler Activity: Electronic Manifest Broker:	Not reported Not reported			
Receive Date:	20010305			
Handler Name: MORNINGSIDE ANN ARBOR				
Federal Waste Generator Description:	Large Quantity Generator			
State District Owner:	Not reported			
Large Quantity Handler of Universal Waste:	No No			
Recognized Trader Importer: Recognized Trader Exporter:	No			
Spent Lead Acid Battery Importer:	No			
Spent Lead Acid Battery Exporter:	No			
Current Record:	No			
Non Storage Recycler Activity:	Not reported			
	•			

EDR ID Number Database(s) EPA ID Number

MORNINGSIDE ANN ARBOR COMMERCIAL LLC (Conti	nued) 1000128636
Electronic Manifest Broker:	Not reported
Receive Date:	20020515
Handler Name: MORNINGSIDE ANN ARBOR	
Federal Waste Generator Description:	Large Quantity Generator
State District Owner:	Not reported
Large Quantity Handler of Universal Waste:	No
Recognized Trader Importer:	No
÷ .	
Recognized Trader Exporter:	No
Spent Lead Acid Battery Importer:	No
Spent Lead Acid Battery Exporter:	No
Current Record:	No
Non Storage Recycler Activity:	Not reported
Electronic Manifest Broker:	Not reported
Receive Date:	20030610
Handler Name: MORNINGSIDE ANN ARBOR	R COMMERCIAL LLC
Federal Waste Generator Description:	Large Quantity Generator
State District Owner:	Not reported
Large Quantity Handler of Universal Waste:	No
Recognized Trader Importer:	No
Recognized Trader Exporter:	No
Spent Lead Acid Battery Importer:	No
Spent Lead Acid Battery Exporter:	No
Current Record:	No
Non Storage Recycler Activity:	Not reported
Electronic Manifest Broker:	Not reported
Receive Date: Handler Name: MORNINGSIDE ANN ARBOF Federal Waste Generator Description: State District Owner: Large Quantity Handler of Universal Waste: Recognized Trader Importer: Recognized Trader Exporter: Spent Lead Acid Battery Importer: Spent Lead Acid Battery Exporter: Current Record: Non Storage Recycler Activity: Electronic Manifest Broker: Receive Date: Handler Name: MORNINGSIDE ANN ARBOF	Large Quantity Generator Not reported No No No No No Not reported Not reported 20050615
Federal Waste Generator Description:	Not a generator, verified
State District Owner:	Not reported
Large Quantity Handler of Universal Waste:	No
Recognized Trader Importer:	No
Recognized Trader Exporter:	No
Spent Lead Acid Battery Importer:	No
Spent Lead Acid Battery Exporter:	No
Current Record:	No
Non Storage Recycler Activity:	Not reported
Electronic Manifest Broker:	Not reported
Receive Date:	20060606
Handler Name: MORNINGSIDE ANN ARBOR	R COMMERCIAL LLC
Federal Waste Generator Description:	Conditionally Exempt Small Quantity Generator

Map ID Direction Distance Elevation Site

Database(s)

State District Owner:	Not reported
Large Quantity Handler of Universal Waste:	No
Recognized Trader Importer:	No
Recognized Trader Exporter:	No
Spent Lead Acid Battery Importer:	No
Spent Lead Acid Battery Exporter:	No
Current Record:	Yes
Non Storage Recycler Activity:	Not reported
Electronic Manifest Broker:	Not reported
Receive Date:	20020301
Handler Name: EATON CORPORATION	
Federal Waste Generator Description:	Large Quantity Generator
State District Owner:	Not reported
Large Quantity Handler of Universal Waste:	No
Recognized Trader Importer:	No
Recognized Trader Exporter:	No
Spent Lead Acid Battery Importer:	No
Spent Lead Acid Battery Exporter:	No
Current Record:	No
Non Storage Recycler Activity:	Not reported
Electronic Manifest Broker:	Not reported
Electionic Maniest Broker.	Notreponed
Receive Date: Handler Name: EATON CORPORATION	20040301
	Lorgo Quantity Concreter
Federal Waste Generator Description:	Large Quantity Generator
State District Owner:	Not reported
Large Quantity Handler of Universal Waste:	No
Recognized Trader Importer:	No
Recognized Trader Exporter:	No
Spent Lead Acid Battery Importer:	No
Spent Lead Acid Battery Exporter:	No
Current Record:	No
Non Storage Recycler Activity:	Not reported
Electronic Manifest Broker:	Not reported
Receive Date:	20060301
Handler Name: EATON CORPORATION	
Federal Waste Generator Description:	Not a generator, verified
State District Owner:	Not reported
Large Quantity Handler of Universal Waste:	No
Recognized Trader Importer:	No
Recognized Trader Exporter:	No
Spent Lead Acid Battery Importer:	No
Spent Lead Acid Battery Exporter:	No
Current Record:	No
Non Storage Recycler Activity:	Not reported
Electronic Manifest Broker:	Not reported
ist of NAICS Codes and Descriptions:	
NAICS Code: 336399	
	MOTOR VEHICLE PARTS MANUFACTURING
NAICS Code: 531311	
100 000 0 . 331311	L PROPERTY MANAGERS

Database(s)

EDR ID Number EPA ID Number

MORNINGSIDE ANN ARBOR COMMERCIAL LLC (Continued)

Facility Has Received Notices of Violation: Found Violation: Yes EPA Agency Which Determined Violation: Violation Short Description: Generators - General Date Violation was Determined: 20030820 20040129 Actual Return to Compliance Date: Return to Compliance Qualifier: Documented Violation Responsible Agency: EPA Scheduled Compliance Date: Not reported Enforcement Identifier: 001 20031217 Date of Enforcement Action: Enforcement Responsible Agency: EPA Enforcement Docket Number: Not reported Enforcement Attorney: Not reported Corrective Action Component: No Appeal Initiated Date: Not reported Appeal Resolution Date: Not reported Disposition Status Date: Not reported **Disposition Status:** Not reported **Disposition Status Description:** Not reported Consent/Final Order Sequence Number:Not reported Consent/Final Order Respondent Name: Not reported Consent/Final Order Lead Agency: Not reported WRITTEN INFORMAL Enforcement Type: Enforcement Responsible Person: PPA Enforcement Responsible Sub-Organization: Not reported SEP Sequence Number: Not reported SEP Expenditure Amount: Not reported SEP Scheduled Completion Date: Not reported Not reported SEP Actual Date: SEP Defaulted Date: Not reported SEP Type: Not reported SEP Type Description: Not reported Not reported **Proposed Amount:** Final Monetary Amount: Not reported Paid Amount: Not reported Final Count: Not reported Final Amount: Not reported Found Violation: Yes Agency Which Determined Violation: EPA Violation Short Description: LDR - General Date Violation was Determined: 19980227 Actual Return to Compliance Date: 19990408 Return to Compliance Qualifier: Documented Violation Responsible Agency: EPA Scheduled Compliance Date: Not reported Enforcement Identifier: 001 19980304 Date of Enforcement Action: Enforcement Responsible Agency: State Enforcement Docket Number: Not reported Enforcement Attorney: Not reported Corrective Action Component: No Appeal Initiated Date: Not reported Appeal Resolution Date: Not reported **Disposition Status Date:** Not reported **Disposition Status:** Not reported

1000128636

Database(s)

EDR ID Number EPA ID Number

MORNINGSIDE ANN ARBOR COMMERCIAL LLC (Continued)

Disposition Status Description:	Not reported
Consent/Final Order Sequence Number:Not reported	
Consent/Final Order Respondent Name:	Not reported
Consent/Final Order Lead Agency:	Not reported
Enforcement Type: WRITTEN INFOR	
Enforcement Responsible Person:	Not reported
Enforcement Responsible Sub-Organization:	Not reported
SEP Sequence Number: Not reported	Not reported
SEP Expenditure Amount: SEP Scheduled Completion Date:	Not reported Not reported
SEP Actual Date:	Not reported
SEP Defaulted Date:	Not reported
SEP Type:	Not reported
SEP Type Description:	Not reported
Proposed Amount:	Not reported
Final Monetary Amount:	Not reported
Paid Amount:	Not reported
Final Count:	Not reported
Final Amount:	Not reported
Found Violation:	Yes
Agency Which Determined Violation:	State
Violation Short Description:	Generators - Pre-transport
Date Violation was Determined:	19980304
Actual Return to Compliance Date:	19990408
Return to Compliance Qualifier:	Observed
Violation Responsible Agency:	State
Scheduled Compliance Date:	19980407
Enforcement Identifier:	001
Date of Enforcement Action:	19980304
Enforcement Responsible Agency:	State Net reported
Enforcement Docket Number:	Not reported
Enforcement Attorney: Corrective Action Component:	Not reported No
Appeal Initiated Date:	Not reported
Appeal Resolution Date:	Not reported
Disposition Status Date:	Not reported
Disposition Status:	Not reported
Disposition Status Description:	Not reported
Consent/Final Order Sequence Number:Not reported	
Consent/Final Order Respondent Name:	Not reported
Consent/Final Order Lead Agency:	Not reported
Enforcement Type: WRITTEN INFOR	MAL
Enforcement Responsible Person:	Not reported
Enforcement Responsible Sub-Organization:	Not reported
SEP Sequence Number: Not reported	
SEP Expenditure Amount:	Not reported
SEP Scheduled Completion Date:	Not reported
SEP Actual Date:	Not reported
SEP Defaulted Date:	Not reported
SEP Type:	Not reported
SEP Type Description:	Not reported
Proposed Amount:	Not reported
Final Monetary Amount: Paid Amount:	Not reported Not reported
Final Count:	Not reported
Final Amount:	Not reported

Database(s) EPA ID

EDR ID Number EPA ID Number

MORNINGSIDE ANN ARBOR COMMERCIAL LLC (Continued)

1000128636

Evaluation Date: 20030820 Evaluation Responsible Agency: EPA Found Violation: Yes Evaluation Type Description: COMPLIANCE EVALUATION INSPECTION ON-SITE Evaluation Responsible Person Identifier: PPA Evaluation Responsible Sub-Organization: Not reported Actual Return to Compliance Date: 20040129 Scheduled Compliance Date: Not reported Date of Request: Not reported Request Agency: Not reported Former Citation: Not reported Evaluation Responsible Agency: EPA Found Violation: Yes Evaluation Responsible Sub-Organization: MW Actual Return to Compliance Date: 19990408 Scheduled Compliance Date: Not reported Date Response Received: Not reported Request Agency: Not reported <t< th=""><th>Evaluation Action Summary:</th><th></th></t<>	Evaluation Action Summary:	
Found Violation:YesEvaluation Type Description:COMPLIANCE EVALUATION INSPECTION ON-SITEEvaluation Responsible Person Identifier:PPAEvaluation Responsible Sub-Organization:Not reportedActual Return to Compliance Date:20040129Scheduled Compliance Date:Not reportedDate of Request:Not reportedDate af Request:Not reportedDate Response Received:Not reportedRequest Agency:EPAFound Violation:YesEvaluation Date:19980227Evaluation Responsible Agency:EPAFound Violation:YesEvaluation Type Description:COMPLIANCE EVALUATION INSPECTION ON-SITEEvaluation Responsible Agency:EPAFound Violation:YesEvaluation Responsible Person Identifier:Not reportedEvaluation Responsible Sub-Organization:MWActual Return to Compliance Date:19980408Scheduled Compliance Date:Not reportedDate of Request:Not reportedDate af Request:Not reportedDate Response Received:Not reportedDate Responsible Agency:StateFormer Citation:YesEvaluation Type Description:COMPLIANCE EVALUATION INSPECTION ON-SITEEvaluation Date:19980227Evaluation Date:19980227Evaluation Type Description:COMPLIANCE EVALUATION INSPECTION ON-SITEEvaluation Type Description:COMPLIANCE EVALUATION INSPECTION ON-SITEEvaluation Responsible Agency:Sta		
Evaluation Type Description:COMPLIANCE EVALUATION INSPECTION ON-SITEEvaluation Responsible Sub-Organization:Not reportedEvaluation Responsible Sub-Organization:Not reportedActual Return to Compliance Date:20040129Scheduled Compliance Date:Not reportedDate of Request:Not reportedDate Response Received:Not reportedRequest Agency:Not reportedFormer Citation:19980227Evaluation Date:19980227Evaluation Responsible Agency:EPAFound Violation:YesEvaluation Responsible Sub-Organization:MWActual Return to Compliance Date:19990408Scheduled Compliance Date:Not reportedEvaluation Responsible Sub-Organization:MWActual Return to Compliance Date:Not reportedEvaluation Responsible Sub-Organization:MWActual Return to Compliance Date:Not reportedDate of Request:Not reportedDate Response Received:Not reportedRequest Agency:Not reportedPormer Citation:Not reportedEvaluation Responsible Agency:StateFormer Citation:YesEvaluation Date:19980227Evaluation Responsible Agency:StateFound Violation:YesEvaluation Responsible Person Identifier:Not reportedFound Violation:YesEvaluation Responsible Agency:StateFound Violation:YesEvaluation Responsible Agency:State		
Evaluation Responsible Person Identifier:PPAEvaluation Responsible Sub-Organization:Not reportedActual Return to Compliance Date:20040129Scheduled Compliance Date:Not reportedDate of Request:Not reportedDate of Request:Not reportedDate Agency:Not reportedFormer Citation:Not reportedEvaluation Date:19980227Evaluation Responsible Agency:EPAFound Violation:YesEvaluation Responsible Person Identifier:Not reportedEvaluation Responsible Sub-Organization:MWActual Return to Compliance Date:19990408Scheduled Compliance Date:Not reportedDate of Request:Not reportedDate Response Received:Not reportedRequest Agency:Not reportedFormer Citation:YesEvaluation Responsible Agency:StateFound Violation:YesEvaluation Responsible Person Identifier:Not reportedEvaluation Responsible Person Identifier:Not reportedEvaluation Responsible Sub-Organization:Not reportedEvaluation Responsible Sub-Organization: <td< td=""><td></td><td></td></td<>		
Evaluation Responsible Sub-Organization:Not reportedActual Return to Compliance Date:20040129Scheduled Compliance Date:Not reportedDate of Request:Not reportedDate Response Received:Not reportedRequest Agency:Not reportedFormer Citation:19980227Evaluation Date:19980227Evaluation Responsible Agency:EPAFound Violation:YesEvaluation Responsible Person Identifier:Not reportedEvaluation Responsible Sub-Organization:WWActual Return to Compliance Date:19990408Scheduled Compliance Date:Not reportedDate of Request:Not reportedPate Response Received:Not reportedEvaluation Responsible Sub-Organization:MWActual Return to Compliance Date:19990408Scheduled Compliance Date:Not reportedDate of Request:Not reportedDate Response Received:Not reportedFormer Citation:Not reportedEvaluation Date:19980227Evaluation Date:19980227Evaluation Responsible Agency:StateFound Violation:YesEvaluation Responsible Person Identifier:Not reportedEvaluation Responsible Sub-Organization:Not reportedEvaluation Responsible Person Identifier:Not reportedFound Violation:YesEvaluation Responsible Sub-Organization:Not reportedEvaluation Responsible Person Identifier:Not reportedEvaluation R		
Actual Return to Compliance Date:20040129Scheduled Compliance Date:Not reportedDate of Request:Not reportedDate Response Received:Not reportedRequest Agency:Not reportedFormer Citation:19980227Evaluation Date:19980227Evaluation Type Description:COMPLIANCE EVALUATION INSPECTION ON-SITEEvaluation Responsible Agency:PAFound Violation:YesEvaluation Responsible Person Identifier:Not reportedEvaluation Responsible Person Identifier:Not reportedDate of Request:Not reportedDate Response Received:Not reportedDate Response Received:Not reportedFormer Citation:YesEvaluation Date:19980227Evaluation Responsible Agency:StateFound Violation:YesEvaluation Responsible Person Identifier:Not reportedEvaluation Responsible Person Identifier:Not reportedEvaluation Responsible Person Identifier:Not reportedEvaluation Responsible Sub-Organization:Not reportedEvaluation Responsible Sub-Organization:Not reportedEvaluation Responsible Person Identifier:Not reportedEv	•	
Scheduled Compliance Date:Not reportedDate of Request:Not reportedDate Response Received:Not reportedRequest Agency:Not reportedFormer Citation:Not reportedEvaluation Date:19980227Evaluation Responsible Agency:EPAFound Violation:YesEvaluation Responsible Person Identifier:Not reportedEvaluation Responsible Person Identifier:Not reportedEvaluation Responsible Sub-Organization:MWActual Return to Compliance Date:19990408Scheduled Compliance Date:Not reportedDate Response Received:Not reportedRequest Agency:Not reportedEvaluation Responsible Agency:Not reportedEvaluation Responsible Sub-Organization:MWActual Return to Compliance Date:Not reportedDate of Request:Not reportedDate Response Received:Not reportedFormer Citation:Not reportedEvaluation Date:19980227Evaluation Responsible Agency:StateFound Violation:YesEvaluation Responsible Person Identifier:Not reportedEvaluation Responsible Person Identifier:Not reportedActual Return to Compliance Date:19990408Scheduled Compliance Date:19990408Scheduled Compliance Date:19990408Scheduled Compliance Date:19990408Scheduled Compliance Date:19990408Scheduled Compliance Date:19990408Scheduled Compliance Date: <td></td> <td></td>		
Date of Request:Not reportedDate Response Received:Not reportedRequest Agency:Not reportedFormer Citation:Not reportedEvaluation Date:19980227Evaluation Date:19980227Evaluation Responsible Agency:EPAFound Violation:YesEvaluation Type Description:COMPLIANCE EVALUATION INSPECTION ON-SITEEvaluation Responsible Person Identifier:Not reportedEvaluation Responsible Sub-Organization:MWActual Return to Compliance Date:19990408Scheduled Compliance Date:Not reportedDate Response Received:Not reportedRequest Agency:Not reportedEvaluation Responsible Agency:StateFound Violation:YesEvaluation Responsible Agency:StateFound Violation:YesEvaluation Responsible Person Identifier:Not reportedEvaluation Responsible Agency:StateFound Violation:YesEvaluation Responsible Person Identifier:Not reportedActual Return to Compliance Date:19990408Scheduled Compliance Date:19990408Scheduled Compliance Date:19980427Evaluation Responsible Person Identifier:Not reportedActual Return to Compliance Date:19990408Scheduled Compliance Date:19990408Scheduled Compliance Date:19990408Scheduled Compliance Date:19990408Scheduled Compliance Date:19990408Scheduled Compliance Date:19	•	
Date Response Received:Not reportedRequest Agency:Not reportedFormer Citation:Not reportedEvaluation Date:19980227Evaluation Responsible Agency:EPAFound Violation:YesEvaluation Type Description:COMPLIANCE EVALUATION INSPECTION ON-SITEEvaluation Responsible Person Identifier:Not reportedEvaluation Responsible Sub-Organization:MWActual Return to Compliance Date:19990408Scheduled Compliance Date:Not reportedDate of Request:Not reportedDate Responsible Agency:Not reportedRequest Agency:Not reportedFormer Citation:Not reportedEvaluation Date:19980227Evaluation Responsible Agency:StateFound Violation:YesEvaluation Responsible Agency:StateFound Violation:YesEvaluation Type Description:COMPLIANCE EVALUATION INSPECTION ON-SITEEvaluation Responsible Agency:StateFound Violation:YesEvaluation Responsible Agency:Not reportedEvaluation Responsible Agency:Not reportedActual Return to Compliance Date:19990408Scheduled Compliance Date:19990408Scheduled Compliance Date:19980227Evaluation Responsible Agency:StateFound Violation:YesEvaluation Responsible Person Identifier:Not reportedActual Return to Compliance Date:19990408Scheduled Compliance Date:19990408<	•	•
Request Ågency:Not reportedFormer Citation:Not reportedEvaluation Date:19980227Evaluation Responsible Agency:EPAFound Violation:YesEvaluation Type Description:COMPLIANCE EVALUATION INSPECTION ON-SITEEvaluation Responsible Person Identifier:Not reportedEvaluation Responsible Sub-Organization:MWActual Return to Compliance Date:19990408Scheduled Compliance Date:19990408Scheduled Compliance Date:Not reportedDate of Request:Not reportedDate Responsible Sub-Organization:Not reportedRequest Agency:Not reportedFormer Citation:Not reportedEvaluation Date:19980227Evaluation Responsible Agency:StateFound Violation:YesEvaluation Responsible Person Identifier:Not reportedEvaluation Responsible Agency:StateFound Violation:YesEvaluation Responsible Person Identifier:Not reportedEvaluation Responsible Person Identifier:Not reportedActual Return to Compliance Date:19990408Scheduled Compliance Date:	•	
Former Citation:Not reportedEvaluation Date:19980227Evaluation Responsible Agency:EPAFound Violation:YesEvaluation Type Description:COMPLIANCE EVALUATION INSPECTION ON-SITEEvaluation Responsible Person Identifier:Not reportedEvaluation Responsible Sub-Organization:MWActual Return to Compliance Date:19990408Scheduled Compliance Date:Not reportedDate of Request:Not reportedDate Response Received:Not reportedFormer Citation:YesEvaluation Responsible Agency:StateFound Violation:YesEvaluation Responsible Agency:StateFound Violation:YesEvaluation Responsible Person Identifier:Not reportedEvaluation Date:19980227Evaluation Responsible Agency:StateFound Violation:YesEvaluation Responsible Person Identifier:Not reportedEvaluation Responsible Person Identifier:Not reportedEvaluation Responsible Person Identifier:Not reportedEvaluation Responsible Person Identifier:Not reportedActual Return to Compliance Date:19990408Scheduled Compliance Date:19990408Scheduled Compliance Date:19990408Scheduled Compliance Date:19990408Scheduled Compliance Date:19990408Scheduled Compliance Date:19990408Scheduled Compliance Date:19980407Date of Request:Not reportedDate Response	•	•
Evaluation Date:19980227Evaluation Responsible Agency:EPAFound Violation:YesEvaluation Type Description:COMPLIANCE EVALUATION INSPECTION ON-SITEEvaluation Responsible Person Identifier:Not reportedEvaluation Responsible Sub-Organization:MWActual Return to Compliance Date:19990408Scheduled Compliance Date:Not reportedDate of Request:Not reportedDate Response Received:Not reportedRequest Agency:Not reportedFound Violation:YesEvaluation Date:19980227Evaluation Responsible Agency:StateFound Violation:YesEvaluation Responsible Agency:StateFound Violation:YesEvaluation Responsible Agency:StateFound Violation:YesEvaluation Responsible Person Identifier:Not reportedEvaluation Responsible Agency:StateFound Violation:YesEvaluation Responsible Person Identifier:Not reportedEvaluation Responsible Person Identifier:Not reportedActual Return to Compliance Date:19990408Scheduled Compliance Date:19990408Scheduled Compliance Date:19990408Scheduled Compliance Date:19990408Scheduled Compliance Date:19990408Scheduled Compliance Date:19990408Scheduled Compliance Date:19980407Date of Request:Not reportedDate Response Received:Not reportedDate		•
Evaluation Responsible Agency:EPAFound Violation:YesEvaluation Type Description:COMPLIANCE EVALUATION INSPECTION ON-SITEEvaluation Responsible Person Identifier:Not reportedEvaluation Responsible Sub-Organization:MWActual Return to Compliance Date:19990408Scheduled Compliance Date:Not reportedDate of Request:Not reportedDate Response Received:Not reportedRequest Agency:Not reportedFormer Citation:YesEvaluation Date:19980227Evaluation Responsible Agency:StateFound Violation:YesEvaluation Responsible Person Identifier:Not reportedEvaluation Date:19980227Evaluation Responsible Agency:StateFound Violation:YesEvaluation Responsible Person Identifier:Not reportedEvaluation Responsible Sub-Organization:Not reportedActual Return to Compliance Date:19980408Scheduled Compliance Date:19980407Date of Request:Not reportedActual Return to Compliance Date:19980407Date of Request:Not reportedDate of Request:Not reportedDate of Request:Not reportedDate Response Received:Not reportedRequest Agency:Not reportedRequest Agency:Not reported	ronner onation.	Not reported
Found Violation:YesEvaluation Type Description:COMPLIANCE EVALUATION INSPECTION ON-SITEEvaluation Responsible Person Identifier:Not reportedEvaluation Responsible Sub-Organization:MWActual Return to Compliance Date:1990408Scheduled Compliance Date:Not reportedDate of Request:Not reportedDate Response Received:Not reportedRequest Agency:Not reportedFormer Citation:19980227Evaluation Date:19980227Evaluation Date:19980227Evaluation Type Description:COMPLIANCE EVALUATION INSPECTION ON-SITEEvaluation Responsible Agency:StateFound Violation:YesEvaluation Responsible Person Identifier:Not reportedEvaluation Responsible Person Identifier:Not reportedEvaluation Responsible Person Identifier:Not reportedActual Return to Compliance Date:19980407Date of Request:Not reportedActual Return to Compliance Date:19980407Date Response Received:Not reportedActual Return to Compliance Date:19980407Date Response Received:Not reportedRequest Agency:Not reported	Evaluation Date:	19980227
Evaluation Type Description:COMPLIANCE EVALUATION INSPECTION ON-SITEEvaluation Responsible Person Identifier:Not reportedEvaluation Responsible Sub-Organization:MWActual Return to Compliance Date:19990408Scheduled Compliance Date:19990408Date of Request:Not reportedDate Response Received:Not reportedRequest Agency:Not reportedFormer Citation:Not reportedEvaluation Date:19980227Evaluation Responsible Agency:StateFound Violation:YesEvaluation Responsible Person Identifier:Not reportedEvaluation Responsible Person Identifier:Not reportedEvaluation Responsible Sub-Organization:Not reportedActual Return to Compliance Date:19990408Scheduled Compliance Date:19990408Scheduled Compliance Date:19980407Date of Request:Not reportedActual Return to Compliance Date:19980407Date of Request:Not reportedDate Response Received:Not reportedRequest Agency:Not reported	Evaluation Responsible Agency:	EPA
Evaluation Responsible Person Identifier:Not reportedEvaluation Responsible Sub-Organization:MWActual Return to Compliance Date:19990408Scheduled Compliance Date:Not reportedDate of Request:Not reportedDate Response Received:Not reportedRequest Agency:Not reportedFormer Citation:Not reportedEvaluation Date:19980227Evaluation Responsible Agency:StateFound Violation:YesEvaluation Responsible Person Identifier:Not reportedEvaluation Responsible Person Identifier:Not reportedEvaluation Responsible Person Identifier:Not reportedEvaluation Responsible Person Identifier:Not reportedEvaluation Responsible Person Identifier:Not reportedActual Return to Compliance Date:19990408Scheduled Compliance Date:19990408Scheduled Compliance Date:19990408Scheduled Compliance Date:19980407Date of Request:Not reportedActual Return to Compliance Date:19980407Date of Request:Not reportedDate Response Received:Not reportedRequest Agency:Not reported	Found Violation:	Yes
Evaluation Responsible Sub-Organization:MWActual Return to Compliance Date:19990408Scheduled Compliance Date:Not reportedDate of Request:Not reportedDate Response Received:Not reportedRequest Agency:Not reportedFormer Citation:Not reportedEvaluation Date:19980227Evaluation Responsible Agency:StateFound Violation:YesEvaluation Type Description:COMPLIANCE EVALUATION INSPECTION ON-SITEEvaluation Responsible Person Identifier:Not reportedEvaluation Responsible Sub-Organization:Not reportedActual Return to Compliance Date:19980407Date of Request:Not reportedActual Return to Compliance Date:19980407Date of Request:Not reportedDate Response Received:Not reportedRequest Agency:Not reported	Evaluation Type Description:	COMPLIANCE EVALUATION INSPECTION ON-SITE
Actual Return to Compliance Date:19990408Scheduled Compliance Date:Not reportedDate of Request:Not reportedDate Response Received:Not reportedRequest Agency:Not reportedFormer Citation:Not reportedEvaluation Date:19980227Evaluation Responsible Agency:StateFound Violation:YesEvaluation Type Description:COMPLIANCE EVALUATION INSPECTION ON-SITEEvaluation Responsible Person Identifier:Not reportedEvaluation Responsible Sub-Organization:Not reportedActual Return to Compliance Date:19980407Date of Request:Not reportedDate of Request:Not reportedDate Actual Return to Compliance Date:19980407Date of Request:Not reportedRequest Agency:Not reportedRequest Agency:Not reported	Evaluation Responsible Person Identifier:	Not reported
Scheduled Compliance Date:Not reportedDate of Request:Not reportedDate Response Received:Not reportedRequest Agency:Not reportedFormer Citation:Not reportedEvaluation Date:19980227Evaluation Responsible Agency:StateFound Violation:YesEvaluation Type Description:COMPLIANCE EVALUATION INSPECTION ON-SITEEvaluation Responsible Person Identifier:Not reportedEvaluation Responsible Sub-Organization:Not reportedActual Return to Compliance Date:19980407Date of Request:Not reportedDate Response Received:Not reportedRequest Agency:Not reported	Evaluation Responsible Sub-Organization:	MW
Date of Request:Not reportedDate Response Received:Not reportedRequest Agency:Not reportedFormer Citation:Not reportedEvaluation Date:19980227Evaluation Responsible Agency:StateFound Violation:YesEvaluation Type Description:COMPLIANCE EVALUATION INSPECTION ON-SITEEvaluation Responsible Person Identifier:Not reportedEvaluation Responsible Sub-Organization:Not reportedActual Return to Compliance Date:19980407Date of Request:Not reportedDate Response Received:Not reportedRequest Agency:Not reported	Actual Return to Compliance Date:	19990408
Date Response Received:Not reportedRequest Agency:Not reportedFormer Citation:Not reportedEvaluation Date:19980227Evaluation Responsible Agency:StateFound Violation:YesEvaluation Type Description:COMPLIANCE EVALUATION INSPECTION ON-SITEEvaluation Responsible Person Identifier:Not reportedEvaluation Responsible Sub-Organization:Not reportedActual Return to Compliance Date:19990408Scheduled Compliance Date:19980407Date of Request:Not reportedDate Response Received:Not reportedRequest Agency:Not reported	Scheduled Compliance Date:	Not reported
Request Ågency:Not reportedFormer Citation:Not reportedEvaluation Date:19980227Evaluation Responsible Ågency:StateFound Violation:YesEvaluation Type Description:COMPLIANCE EVALUATION INSPECTION ON-SITEEvaluation Responsible Person Identifier:Not reportedEvaluation Responsible Sub-Organization:Not reportedActual Return to Compliance Date:19990408Scheduled Compliance Date:19980407Date of Request:Not reportedDate Response Received:Not reportedRequest Ågency:Not reported	Date of Request:	Not reported
Former Citation:Not reportedEvaluation Date:19980227Evaluation Responsible Agency:StateFound Violation:YesEvaluation Type Description:COMPLIANCE EVALUATION INSPECTION ON-SITEEvaluation Responsible Person Identifier:Not reportedEvaluation Responsible Sub-Organization:Not reportedActual Return to Compliance Date:19990408Scheduled Compliance Date:19980407Date of Request:Not reportedDate Response Received:Not reportedRequest Agency:Not reported	•	
Evaluation Date:19980227Evaluation Responsible Agency:StateFound Violation:YesEvaluation Type Description:COMPLIANCE EVALUATION INSPECTION ON-SITEEvaluation Responsible Person Identifier:Not reportedEvaluation Responsible Sub-Organization:Not reportedActual Return to Compliance Date:19990408Scheduled Compliance Date:19980407Date of Request:Not reportedDate Response Received:Not reportedRequest Agency:Not reported		
Evaluation Responsible Agency:StateFound Violation:YesEvaluation Type Description:COMPLIANCE EVALUATION INSPECTION ON-SITEEvaluation Responsible Person Identifier:Not reportedEvaluation Responsible Sub-Organization:Not reportedActual Return to Compliance Date:19990408Scheduled Compliance Date:19980407Date of Request:Not reportedDate Response Received:Not reportedRequest Agency:Not reported	Former Citation:	Not reported
Evaluation Responsible Agency:StateFound Violation:YesEvaluation Type Description:COMPLIANCE EVALUATION INSPECTION ON-SITEEvaluation Responsible Person Identifier:Not reportedEvaluation Responsible Sub-Organization:Not reportedActual Return to Compliance Date:19990408Scheduled Compliance Date:19980407Date of Request:Not reportedDate Response Received:Not reportedRequest Agency:Not reported	Evaluation Date:	19980227
Found Violation:YesEvaluation Type Description:COMPLIANCE EVALUATION INSPECTION ON-SITEEvaluation Responsible Person Identifier:Not reportedEvaluation Responsible Sub-Organization:Not reportedActual Return to Compliance Date:19990408Scheduled Compliance Date:19980407Date of Request:Not reportedDate Response Received:Not reportedRequest Agency:Not reported		
Evaluation Responsible Person Identifier:Not reportedEvaluation Responsible Sub-Organization:Not reportedActual Return to Compliance Date:19990408Scheduled Compliance Date:19980407Date of Request:Not reportedDate Response Received:Not reportedRequest Agency:Not reported		Yes
Evaluation Responsible Person Identifier:Not reportedEvaluation Responsible Sub-Organization:Not reportedActual Return to Compliance Date:19990408Scheduled Compliance Date:19980407Date of Request:Not reportedDate Response Received:Not reportedRequest Agency:Not reported	Evaluation Type Description:	COMPLIANCE EVALUATION INSPECTION ON-SITE
Evaluation Responsible Sub-Organization:Not reportedActual Return to Compliance Date:19990408Scheduled Compliance Date:19980407Date of Request:Not reportedDate Response Received:Not reportedRequest Agency:Not reported		Not reported
Scheduled Compliance Date:19980407Date of Request:Not reportedDate Response Received:Not reportedRequest Agency:Not reported	•	Not reported
Date of Request:Not reportedDate Response Received:Not reportedRequest Agency:Not reported	Actual Return to Compliance Date:	19990408
Date Response Received: Not reported Request Agency: Not reported	Scheduled Compliance Date:	19980407
Request Agency: Not reported	Date of Request:	Not reported
	Date Response Received:	Not reported
Former Citation: Not reported	Request Agency:	Not reported
	Former Citation:	Not reported

FINDS: Registry ID:

110002117245

Click Here:

Environmental Interest/Information System:

NCDB (National Compliance Data Base) supports implementation of the Federal Insecticide, Fungicide, and Rodenticide Act (FIFRA) and the Toxic Substances Control Act (TSCA). The system tracks inspections in regions and states with cooperative agreements, enforcement actions, and settlements. US EPA TRIS (Toxics Release Inventory System) contains information

from facilities on the amounts of over 300 listed toxic chemicals that these facilities release directly to air, water, land, or that are transported off-site.

EDR ID Number Database(s)

1000128636

EPA ID Number

MORNINGSIDE ANN ARBOR COMMERCIAL LLC (Continued)

RCRAInfo is a national information system that supports the Resource Conservation and Recovery Act (RCRA) program through the tracking of events and activities related to facilities that generate, transport, and treat, store, or dispose of hazardous waste. RCRAInfo allows RCRA program staff to track the notification, permit, compliance, and corrective action activities required under RCRA. HAZARDOUS WASTE BIENNIAL REPORTER

Click this hyperlink while viewing on your computer to access additional FINDS: detail in the EDR Site Report.

ECHO: Envid:

Name:

Address:

Date Completed:

1000128636 Registry ID: 110002117245 DFR URL: http://echo.epa.gov/detailed-facility-report?fid=110002117245 MORNINGSIDE ANN ARBOR COMMERCIAL LLC 315 S. 1ST ST. ANN ARBOR, MI 48104 City,State,Zip:

G21 West < 1/8 0.122 mi. 645 ft.	EATON CORPORAT 315 SOUTH FIRST S ANN ARBOR, MI 48 Site 3 of 3 in cluster	TREET 103		INVENTORY BEA	S121186500 N/A
Relative: Lower Actual: 820 ft.	INVENTORY: Name: Address: City,State,Zip: Bea Number: Township: District: Data Source: Latitude: Longitude:	EATON CORPORATIO 315 SOUTH FIRST ST ANN ARBOR, MI 4810 Not reported Ann Arbor City Jackson Part 201 42.27897 -83.75116	TREET		
	BEA: Name: Address: City,State,Zip: Secondary Addr BEA Number: District: Date Received: Submitter Name Petition Determi Petition Disclosu Category: Determination 2 Reviewer: Division Assigne Location ID: Submittal Type: Submittal Numb Approval Status Workflow Status Date Submitted:	e: ination: ure: 0107A: ed: er: :	EATON CORPORATION - ANN ARBOR 315 SOUTH FIRST STREET ANN ARBOR, MI 48103 Not reported Not reported 09/29/2004 Not reported Not reported Not reported Not reported Not reported Not reported Not reported Not reported Not reported Submitted 2004-09-30 08:17:02		

Not reported

EDR ID Number Database(s) EPA ID Number

EATON CORPORATION - ANN ARBOR (Continued)

S121186500

Г	ON CORPORATION - ANN ARBOR (Con	tinued)	S12118
	Township:	Ann Arbor City	
	Work Unit:	Jackson	
	Comments:	9/29/04 - BEA received as a Category D. 10/12/04 - BEA subr	mittal
		received changing it to a Category N BEA.	
	Organization:	Morningside Ann Arbor LLC	
	Contact:	Ronald Mucha	
	Contact Type:	Submitter Contact	
	Name:	EATON CORPORATION - ANN ARBOR	
	Address:	315 SOUTH FIRST STREET	
	City,State,Zip:	ANN ARBOR, MI 48103	
	Secondary Address:	Not reported	
	BEA Number: District:	Not reported	
	Date Received:	Not reported 06/28/2005	
	Submitter Name:	Not reported	
	Petition Determination:	Not reported	
	Petition Disclosure:	Not reported	
	Category:	Not reported	
	Determination 20107A:	Not reported	
	Reviewer:	Not reported	
	Division Assigned:	Not reported	
	Location ID:	81000540	
	Submittal Type:	Baseline Environmental Assessment	
	Submittal Number:	B200500636JK	
	Approval Status:	RRD Received	
	Workflow Status:	Submitted	
	Date Submitted:	2005-06-28 12:02:18	
	Date Completed:	Not reported	
	Township:	Ann Arbor City	
	Work Unit:	Jackson	
	Comments:	Not reported	
	Organization:	Morningside Ann Arbor Commercial LLC	
	Contact:	Ronald Mucha	
	Contact Type:	Submitter Contact	
	Name:	EATON CORPORATION - ANN ARBOR	
	Address:	315 SOUTH FIRST STREET	
	City,State,Zip:	ANN ARBOR, MI 48103	
	Secondary Address:	Not reported	
	BEA Number:	Not reported	
	District:	Not reported	
	Date Received:	06/27/2005	
	Submitter Name:	Not reported	
	Petition Determination:	Not reported	
	Petition Disclosure:	Not reported	
	Category:	Not reported	
	Determination 20107A:	Not reported	
	Reviewer:	Not reported	
	Division Assigned:	Not reported	
	Location ID:	81000540 Resoling Environmental Accessment	
	Submittal Type: Submittal Number:	Baseline Environmental Assessment B200500635JK	
	Approval Status:	RRD Received	
	Workflow Status:	Submitted	
	Date Submitted:	2005-06-24 15:18:45	
	Date Completed:	Not reported	

Database(s)

EDR ID Number EPA ID Number

	EATON CORPORATION - ANN ARBOR	(Continued)		S121186500
	Township: Work Unit: Comments: Organization: Contact: Contact Type:	Ann Arbor City Jackson Not reported Liberty Lofts Condomi Ronald Mucha Submitter Contact	inium Assoc	
E22 South 1/8-1/4 0.134 mi. 707 ft.	RIVER RUN LDHA LP 106 PACKARD ST ANN ARBOR, MI 48104 Site 2 of 4 in cluster E		RCRA-VSQG	1017770780 MIK190110508
Relative: Lower Actual: 837 ft.	RCRA-VSQG: Date Form Received by Agency: Handler Name: Handler Address: Handler City,State,Zip: EPA ID: Contact Name: Contact Address: Contact City,State,Zip: Contact Telephone: Contact Telephone: Contact Telephone: Contact Title: EPA Region: Land Type: Federal Waste Generator Description Non-Notifier: Biennial Report Cycle: Accessibility: Active Site Indicator: State District Owner: State District Owner: State District: Mailing Address: Mailing City,State,Zip: Owner Name: Owner Type: Operator Name: Operator Type: Short-Term Generator Activity: Importer Activity: Mixed Waste Generator: Transporter Activity: Transfer Facility Activity: Recycler Activity with Storage: Small Quantity On-Site Burner Exer Smelting Melting and Refining Furna Underground Injection Control: Off-Site Waste Indicator:	nption:	20150120 106 PACKARD ST ANN ARBOR, MI 48104 MIK190110508 LANCE R MITCHELL Not reported 734-794-6720 47229 734-994-0781 LMITCHELL@A2GOV.ORG Not reported 05 Private Conditionally Exempt Small Quant Not reported Not reported Not reported Handler Activities Not reported Handler Activities Not reported 106 PACKARD ST ANN ARBOR, MI 48104 RIVER RUN LDHA LP Private RIVER RUN LDHA LP Private RIVER RUN LDHA LP Private No No No No No No No No No No	ity Generator
	Universal Waste Indicator: Universal Waste Destination Facility Federal Universal Waste: Active Site Fed-Reg Treatment Stor Active Site Converter Treatment stor Active Site State-Reg Treatment Stor Active Site State-Reg Handler:	rage and Disposal Facility: orage and Disposal Facility:	No No Not reported Not reported Not reported 	

TC6744442.11s Page 64

Database(s)

EDR ID Number EPA ID Number

RIVER RUN LDHA LP (Continued)

Federal Facility Indicator:	Not reported
Hazardous Secondary Material Indicator:	NN
Sub-Part K Indicator:	Not reported
Commercial TSD Indicator:	No
Treatment Storage and Disposal Type:	Not reported
2018 GPRA Permit Baseline:	Not on the Baseline
2018 GPRA Renewals Baseline:	Not on the Baseline
Permit Renewals Workload Universe:	Not reported
Permit Workload Universe:	Not reported
Permit Progress Universe:	Not reported
Post-Closure Workload Universe:	Not reported
Closure Workload Universe:	Not reported
202 GPRA Corrective Action Baseline:	No
Corrective Action Workload Universe:	No
Subject to Corrective Action Universe:	No
Non-TSDFs Where RCRA CA has Been Imposed Universe:	No
TSDFs Potentially Subject to CA Under 3004 (u)/(v) Universe:	No
TSDFs Only Subject to CA under Discretionary Auth Universe:	No
Corrective Action Priority Ranking:	No NCAPS ranking
Environmental Control Indicator:	No
Institutional Control Indicator:	No
Human Exposure Controls Indicator:	N/A
Groundwater Controls Indicator:	N/A
Operating TSDF Universe:	Not reported
Full Enforcement Universe:	Not reported
Significant Non-Complier Universe:	No
Unaddressed Significant Non-Complier Universe:	No
Addressed Significant Non-Complier Universe:	No
Significant Non-Complier With a Compliance Schedule Universe:	No
Financial Assurance Required:	Not reported
Handler Date of Last Change:	20150130
Recognized Trader-Importer:	No
Recognized Trader-Exporter:	No
Importer of Spent Lead Acid Batteries:	No
Exporter of Spent Lead Acid Batteries:	No
Recycler Activity Without Storage:	Not reported
Manifest Broker:	Not reported
Sub-Part P Indicator:	No

Hazardous Waste Summary: Waste Code: Waste Description:

D001 IGNITABLE WASTE

Handler - Owner Operator: Owner/Operator Indicator: Owner/Operator Name: Legal Status: Date Became Current: Date Ended Current: Owner/Operator Address: Owner/Operator City,State,Zip: Owner/Operator Telephone: Owner/Operator Telephone Ext: Owner/Operator Fax: Owner/Operator Email:

Owner RIVER RUN LDHA LP Private 20140918 Not reported Not reported

Database(s)

EDR ID Number EPA ID Number

	RIVER RUN LDHA LP (Continued)				1017770780
	Owner/Operator Indicator:		Operator		
	Owner/Operator Name:		RIVER RUN LDHA LP		
	Legal Status:		Private		
	Date Became Current:		20140918		
	Date Ended Current:		Not reported		
	Owner/Operator Address:		Not reported		
	Owner/Operator City,State,Zip:		Not reported		
	Owner/Operator Telephone:		Not reported		
	Owner/Operator Telephone Ext:		Not reported		
	Owner/Operator Fax:		Not reported		
	Owner/Operator Email:		Not reported		
	Historic Generators:		00450400		
	Receive Date:		20150120		
	Handler Name: RIVER RUN				
	Federal Waste Generator Descriptio State District Owner:	n:	Conditionally Exempt Small Quantity Go Not reported	enerator	
	Large Quantity Handler of Universal	Waste:	No		
	Recognized Trader Importer:		No		
	Recognized Trader Exporter:		No		
	Spent Lead Acid Battery Importer:		No		
	Spent Lead Acid Battery Exporter:		No		
	Current Record:		Yes		
	Non Storage Recycler Activity:		Not reported		
	Electronic Manifest Broker:		Not reported		
	List of NAICS Codes and Descriptions: NAICS Code: NAICS Description:	531110	ESIDENTIAL BUILDINGS AND DWELLIN	IGS	
	Facility Has Received Notices of Violati Violations:	ions:	No Violations Found		
	Evaluation Action Summary: Evaluations:		No Evaluations Found		
H23 NW 1/8-1/4 0.135 mi. 715 ft.	PAINTERS SUPPLY AND EQUIPMENT 211 W LIBERTY ST ANN ARBOR, MI 48104 Site 1 of 10 in cluster H	со	RCRA NonGe	n / NLR FINDS ECHO	1004724985 MIR000022046
	PCPA NonCon / NI P				
Relative: Lower	RCRA NonGen / NLR: Date Form Received by Agency:		20030609		
Actual:	Handler Name:	PAINTERS SUP	PLY AND EQUIPMENT CO		
825 ft.	Handler Address:		211 W LIBERTY ST		
02010	Handler City,State,Zip:		ANN ARBOR, MI 48104		
	EPA ID:		MIR000022046		
	Contact Name:		DONALD WITT		
	Contact Address:		211 W LIBERTY ST		
	Contact City,State,Zip:		ANN ARBOR, MI 48104		
	Contact Telephone:		313-946-1282		
	Contact Fax:		Not reported		
	Contact Email:		Not reported		
	Contact Title:		Not reported		

Database(s)

EDR ID Number EPA ID Number

1004724985

PAINTERS SUPPLY AND EQUIPMENT CO (Continued)

EPA Region:	05
Land Type:	Other
Federal Waste Generator Description:	Not a generator, verified
Non-Notifier:	Not a generation, vermed
Biennial Report Cycle:	Not reported
Accessibility:	Not reported
Active Site Indicator:	Not reported
State District Owner:	Not reported
State District:	Not reported
Mailing Address:	PO BOX 1477
Mailing City, State, Zip:	TAYLOR, MI 48180
Owner Name:	NO ACTIVE O/OP AS NOT GENERATING WASTE
Owner Type:	Private
Operator Name:	NO ACTIVE O/OP AS NOT GENERATING WASTE
Operator Type:	Private
Short-Term Generator Activity:	No
Importer Activity:	No
Mixed Waste Generator:	No
Transporter Activity:	No
Transfer Facility Activity:	No
Recycler Activity with Storage:	No
Small Quantity On-Site Burner Exemption:	No
Smelting Melting and Refining Furnace Exemption:	No
Underground Injection Control:	No
Off-Site Waste Receipt:	No
Universal Waste Indicator:	No
Universal Waste Indicator. Universal Waste Destination Facility:	No
Federal Universal Waste:	No
Active Site Fed-Reg Treatment Storage and Disposal Facility:	Not reported
Active Site Converter Treatment storage and Disposal Facility:	Not reported
Active Site State-Reg Treatment Storage and Disposal Facility:	Not reported
Active Site State-Reg Handler:	
Federal Facility Indicator:	Not reported
Hazardous Secondary Material Indicator:	NN
Sub-Part K Indicator:	Not reported
Commercial TSD Indicator:	No
Treatment Storage and Disposal Type:	Not reported
2018 GPRA Permit Baseline:	Not on the Baseline
2018 GPRA Renewals Baseline:	Not on the Baseline
Permit Renewals Workload Universe:	Not reported
Permit Workload Universe:	Not reported
Permit Progress Universe:	Not reported
Post-Closure Workload Universe:	Not reported
Closure Workload Universe:	Not reported
202 GPRA Corrective Action Baseline:	No
Corrective Action Workload Universe:	No
Subject to Corrective Action Universe:	No
Non-TSDFs Where RCRA CA has Been Imposed Universe:	No
TSDFs Potentially Subject to CA Under 3004 (u)/(v) Universe:	No
TSDFs Only Subject to CA under Discretionary Auth Universe:	No
Corrective Action Priority Ranking:	No NCAPS ranking
Environmental Control Indicator:	No
Institutional Control Indicator:	No
Human Exposure Controls Indicator:	N/A
Groundwater Controls Indicator:	N/A
Operating TSDF Universe:	Not reported
Full Enforcement Universe:	Not reported

PAINTERS SUPPLY AND EQUIPMENT CO (Continued) Significant Non-Complier Universe: Unaddressed Significant Non-Complier Universe: Addressed Significant Non-Complier Universe: Significant Non-Complier With a Compliance Schedule Universe: Financial Assurance Required: Handler Date of Last Change: Recognized Trader-Importer: Recognized Trader-Exporter: Importer of Spent Lead Acid Batteries: Exporter of Spent Lead Acid Batteries: Recycler Activity Without Storage: Manifest Broker: Sub-Part P Indicator: Hazardous Waste Summary: Waste Code: D001 Waste Description: **IGNITABLE WASTE** Handler - Owner Operator: Owner/Operator Indicator: Owner/Operator Name: Legal Status:

Map ID Direction

Distance Elevation

> Operator NO ACTIVE O/OP AS NOT GENERATING WASTE Private Date Became Current: 20030610 Date Ended Current: Not reported Owner/Operator Address: Not reported Owner/Operator City, State, Zip: Not reported Owner/Operator Telephone: Not reported Owner/Operator Telephone Ext: Not reported Owner/Operator Fax: Not reported Owner/Operator Email: Not reported Owner/Operator Indicator: Operator Owner/Operator Name: NO ACTIVE O/OP AS NOT GENERATING WASTE Legal Status: Private Date Became Current: 20030610 Date Ended Current: Not reported Owner/Operator Address: Not reported Owner/Operator City,State,Zip: Not reported Owner/Operator Telephone: Not reported Owner/Operator Telephone Ext: Not reported Owner/Operator Fax: Not reported Owner/Operator Email: Not reported Owner/Operator Indicator: Owner Owner/Operator Name: NO ACTIVE O/OP AS NOT GENERATING WASTE Legal Status: Private Date Became Current: 20030610 Date Ended Current: Not reported Owner/Operator Address: Not reported Owner/Operator City,State,Zip: Not reported Not reported Owner/Operator Telephone: Owner/Operator Telephone Ext: Not reported **Owner/Operator Fax:** Not reported Owner/Operator Email: Not reported

EDR ID Number **EPA ID Number**

1004724985

Database(s)

MAP FINDINGS

No

No

No

No

No

No

No

No

Not reported

Not reported

Not reported

Map ID Direction Distance Elevation Site

MAP FINDINGS

EDR ID Number Database(s) EPA ID Number

AINTERS SUPPLY AND EQUIPMENT CO (Continued)	1004724985
Owner/Operator Indicator:	Owner
Owner/Operator Name:	NO ACTIVE O/OP AS NOT GENERATING WASTE
Legal Status:	Private
Date Became Current:	20030610
Date Ended Current:	Not reported
Owner/Operator Address:	Not reported
Owner/Operator City,State,Zip:	Not reported
Owner/Operator Telephone:	Not reported
Owner/Operator Telephone Ext:	Not reported
Owner/Operator Fax:	Not reported
Owner/Operator Email:	Not reported
Historic Generators:	
Receive Date:	19970303
Handler Name: PAINTERS SUPPLY AND EQ	
Federal Waste Generator Description:	Conditionally Exempt Small Quantity Generator
State District Owner:	Not reported
Large Quantity Handler of Universal Waste:	No
o j	No
Recognized Trader Importer: Recognized Trader Exporter:	NO
Spent Lead Acid Battery Importer:	No
Spent Lead Acid Battery Exporter:	No
Current Record:	No
Non Storage Recycler Activity:	Not reported
Electronic Manifest Broker:	Not reported
Receive Date:	20030609
Handler Name: PAINTERS SUPPLY AND EQ	UIPMENT CO
Federal Waste Generator Description:	Not a generator, verified
State District Owner:	Not reported
Large Quantity Handler of Universal Waste:	No
Recognized Trader Importer:	No
Recognized Trader Exporter:	No
Spent Lead Acid Battery Importer:	No
Spent Lead Acid Battery Exporter:	No
Current Record:	Yes
Non Storage Recycler Activity:	Not reported
Electronic Manifest Broker:	Not reported
List of NAICS Codes and Descriptions:	
NAICS Code: 42495	
	AND SUDDIES MERCHANT WUCH ESALERS
NAICS Description. PAINT, VARNISH	I, AND SUPPLIES MERCHANT WHOLESALERS
Facility Has Received Notices of Violations:	
Violations:	No Violations Found
Evaluation Action Summary:	
Evaluations:	No Evaluations Found
FINDS:	
Registry ID: 110003700086	

Click Here:

TC6744442.11s Page 69

Database(s) EPA ID N

EDR ID Number EPA ID Number

1004724985

Environmental Interest/Information System:

RCRAInfo is a national information system that supports the Resource Conservation and Recovery Act (RCRA) program through the tracking of events and activities related to facilities that generate, transport, and treat, store, or dispose of hazardous waste. RCRAInfo allows RCRA program staff to track the notification, permit, compliance, and corrective action activities required under RCRA.

<u>Click this hyperlink</u> while viewing on your computer to access additional FINDS: detail in the EDR Site Report.

ECHO: Envid:

Registry ID:

DFR URL:

Name:

Address:

City,State,Zip:

1004724985 110003700086 http://echo.epa.gov/detailed-facility-report?fid=110003700086 PAINTERS SUPPLY AND EQUIPMENT CO 211 W LIBERTY ST ANN ARBOR, MI 48104

E24 502 S MAIN ST SSW 502 S MAIN ST

SSW 1/8-1/4 0.139 mi.	502 S MAIN ST WASHTENAW (County	y), MI 48103	
734 ft.	Site 3 of 4 in cluster E		
Relative: Lower Actual: 824 ft.	INVENTORY: Name: Address: City,State,Zip: Bea Number: Township: District: Data Source: Latitude: Longitude:	Not reported 502 S MAIN ST MI 48103 200500604JK Ann Arbor City Jackson BEA Not reported Not reported	
	BEA: Name: Address: City,State,Zip: Secondary Addres BEA Number: District: Date Received: Submitter Name: Petition Determina Petition Disclosure Category: Determination 20' Reviewer: Division Assigned Location ID: Submittal Type: Submittal Number Approval Status: Workflow Status: Date Submitted:	ation: e: 107A: I:	502 S MAIN ST 502 S MAIN ST MI 48103 Not reported Not reported 02/08/2005 Not reported Not reported Not reported Not reported Not reported Not reported Not reported Not reported 81000790 Baseline Environmental Assessment P200500604JK RRD Received Submitted 2005-02-09 15:11:21

INVENTORY S114027448 BEA N/A

EDR ID Number Database(s) **EPA ID Number**

S114027448

502 S MAIN ST (Continued)

Date Completed:	Not reported
Township:	Ann Arbor City
Work Unit:	Jackson
Comments:	2/22/05 - Vicki emailed consultant of amendments that are needed to
	approve BEA & 7a CA. 3/1/05 - Received requested amendments. RECORD
	MANAGER
Organization:	502 S Main LLC
Contact:	Charles M Groh
Contact Type:	Submitter Contact

E25

E25	
SSW	502 S MAIN ST
1/8-1/4	ANN ARBOR CITY, MI 48103
0.139 mi.	
734 ft.	Site 4 of 4 in cluster E
Relative:	BEA:
Lower	Name:
Actual:	Address:
0044	City,State,Zip:
824 ft.	ony, State, Zip.

City,State,Zip: Secondary Address: **BEA Number:** District: Date Received: Submitter Name: Petition Determination: Petition Disclosure: Category: Determination 20107A: Reviewer: **Division Assigned:** Location ID: Submittal Type: Submittal Number: Approval Status: Workflow Status: Date Submitted: Date Completed: Township: Work Unit: Comments: Organization: Contact: Contact Type:

H26	221 W LIBERTY ST
NW	221 W LIBERTY ST
1/8-1/4	WASHTENAW (County), MI 48103
0.143 mi.	
756 ft.	Site 2 of 10 in cluster H

Site 2 of 10 in cluster H

Relative:	INVENTORY:	
Lower	Name:	Not reported
Actual:	Address:	221 W LIBERTY ST
823 ft.	City,State,Zip:	MI 48103
	Bea Number:	200400564JK

INVENTORY S114023928 BEA N/A

BEA S106802581 N/A

Database(s)

EDR ID Number EPA ID Number

S114023928

221 W LIBERTY ST (Continued)

Township:	Ann Arbor City
District:	Jackson
Data Source:	BEA
Latitude:	Not reported
Longitude:	Not reported

BEA:

Name: Address: City,State,Zip: Secondary Address: BEA Number: District: Date Received: Submitter Name: Petition Determination: Petition Disclosure: Category: Determination 20107A: Reviewer: Division Assigned: Location ID: Submittal Type: Submittal Number: Approval Status: Workflow Status: Date Submitted: Date Completed: Township: Work Unit: Comments: Organization: Contact: Contact Type:

221 W LIBERTY ST 221 W LIBERTY ST
MI 48103
Not reported
Not reported
Not reported
08/04/2004
Not reported
81000724
Baseline Environmental Assessment
P200400564JK
RRD Received
Submitted
2004-08-05 13:26:37
Not reported
Ann Arbor City
Jackson
Not reported
221 West Liberty, L.L.C.
Ms. Teresa Welsh
Submitter Contact

H27

NW 1/8-1/4 0.143 mi. 756 ft.	221 W LIBERTY ST ANN ARBOR CITY, MI 48103 Site 3 of 10 in cluster H	
Relative:	BEA:	
Lower	Name:	Not reported
Actual:	Address:	221 W LIBERTY ST
823 ft.	City,State,Zip:	ANN ARBOR CITY, MI 48103
	Secondary Address:	Not reported
	BEA Number:	564
	District:	Jackson
	Date Received:	08/04/2004
	Submitter Name:	221 West Liberty, L.L.C.
	Petition Determination:	Affirmed
	Petition Disclosure:	1
	Category:	Ν
	Determination 20107A:	Pending
	Reviewer:	englishc
	Division Assigned:	STD
	Location ID:	Not reported

BEA S106521766 N/A

Map ID Direction Distance Elevation

MAP FINDINGS

Database(s)

EDR ID Number **EPA ID Number**

S106521766

(Continued)

Site

Submittal Type: Submittal Number: Approval Status: Workflow Status: Date Submitted: Date Completed: Township: Work Unit: Comments: Organization: Contact: Contact Type:

Not reported Not reported

H28 LIBERTY STREET

	ZZI W LIDERII SI
1/8-1/4	ANN ARBOR, MI 48104
0.143 mi.	
756 ft.	Site 4 of 10 in cluster H

Relative: Lower Actual:

823 ft.

A 11A/

ster H LUST: LIBERTY STREET Name: Address: 221 W LIBERTY ST City,State,Zip: ANN ARBOR, MI 48104-Facility ID: 50005381 Source: STATE OF MICHIGAN Owner Name: OWNERADDRESS UNKNOWN Owner Address: Not Recorded Owner City, St, Zip: Not Recorded, MI 99999-**Owner Contact:** Not reported Owner Phone: Not reported Country: USA District: Jackson Site Name: Liberty Street Latitude: 42.27939 Longitude: -83.75013 Date of Collection: Not reported Method of Collection: Interpolation-Map Accuracy: 15 Accuracy Value Unit: METERS Horizontal Data: NAD83 Point Line Area: POINT Desc Category: Not reported Regulatory Program: Not reported **Risk Condition:** Not reported Project Manager: Not reported Senate District: Not reported House District: Not reported US Congressional District: Not reported Leak Number: C-0534-04 Release Date: 07/13/2004 Substance Released: Not reported Release Status: Closed Release Closed Date: 04/23/2015

LUST S108986888 N/A

Map ID		MAP FINDINGS		
Direction Distance		Ч		EDR ID Number
Elevation	Site		Database(s)	EPA ID Number
H29 WNW 1/8-1/4 0.144 mi.			INVENTORY	S114030726 N/A
761 ft.	Site 5 of 10 in cluste	rH		
Relative: Lower Actual: 819 ft.	INVENTORY: Name: Address: City,State,Zip: Bea Number:	EATON CORP - ANN ARBOR 315 S FIRST & 311 S SECOND STS MI 48103 200500635JK		
	Township: District: Data Source: Latitude: Longitude:	Ann Arbor City Jackson BEA 42.27897 -83.75116		
H30 WNW 1/8-1/4 0.144 mi. 761 ft.	EATON CORP - ANN SW CORNER OF S F WASHTENAW (Cour Site 6 of 10 in cluste	IRST & W LIBERTY STS hty), MI 48103	INVENTORY	S114030727 N/A
Relative: Lower Actual: 819 ft.	INVENTORY: Name: Address: City,State,Zip: Bea Number: Township: District: Data Source: Latitude: Longitude:	EATON CORP - ANN ARBOR SW CORNER OF S FIRST & W LIBERTY STS MI 48103 200500636JK Ann Arbor City Jackson BEA 42.27897 -83.75116		
l31 North 1/8-1/4 0.147 mi.	GREAT COPY CO 110 E WASHINGTON ANN ARBOR, MI 48		RCRA NonGen / NLR FINDS ECHO	MID091606947
778 ft.	Site 1 of 2 in cluster	I		
Relative: Higher Actual: 841 ft.	Handler Name: Handler Address Handler City,Sta EPA ID: Contact Name: Contact Address Contact City,Sta Contact Telepho Contact Fax: Contact Fax: Contact Email: Contact Title: EPA Region: Land Type: Federal Waste C	GREAT COPY CO GREAT COPY CO s: te,Zip: te,Zip:	20021231 110 E WASHINGTON ST ANN ARBOR, MI 48104 MID091606947 BILL TERNES 110 E WASHINGTON ST ANN ARBOR, MI 48104 313-994-0222 Not reported Not reported Not reported Not reported 05 Other Not a generator, verified	
	Non-Notifier: Biennial Report	Cvcle:	Not reported Not reported	

Non-Notifier: Biennial Report Cycle:

Not reported

Database(s) El

EDR ID Number EPA ID Number

1000158456

GREAT COPY CO (Continued)

Accessibility:	Not reported
Active Site Indicator:	Not reported
State District Owner:	Not reported
State District:	Not reported
Mailing Address:	PO BOX 8110
Mailing City, State, Zip:	ANN ARBOR, MI 48107
Owner Name:	NO ACTIVE O/OP AS NOT GENERATING WASTE
Owner Type:	Private
Operator Name:	NO ACTIVE O/OP AS NOT GENERATING WASTE
Operator Type:	Private
Short-Term Generator Activity:	No
Importer Activity:	No
Mixed Waste Generator:	No
Transporter Activity:	No
Transfer Facility Activity:	No
Recycler Activity with Storage:	No
Small Quantity On-Site Burner Exemption:	No
Smelting Melting and Refining Furnace Exemption:	No
Underground Injection Control:	No
Off-Site Waste Receipt:	No
Universal Waste Indicator:	No
Universal Waste Destination Facility:	No
Federal Universal Waste:	No
Active Site Fed-Reg Treatment Storage and Disposal Facility:	Not reported
Active Site Converter Treatment storage and Disposal Facility:	Not reported
Active Site State-Reg Treatment Storage and Disposal Facility:	Not reported
Active Site State-Reg Handler:	
Federal Facility Indicator:	Not reported
Hazardous Secondary Material Indicator:	NN
Sub-Part K Indicator:	Not reported
Commercial TSD Indicator:	No
Treatment Storage and Disposal Type:	Not reported
2018 GPRA Permit Baseline:	Not on the Baseline
2018 GPRA Renewals Baseline:	Not on the Baseline
Permit Renewals Workload Universe:	Not reported
Permit Workload Universe:	Not reported
Permit Progress Universe:	Not reported
Post-Closure Workload Universe:	Not reported
Closure Workload Universe:	Not reported
202 GPRA Corrective Action Baseline:	No
Corrective Action Workload Universe:	No
Subject to Corrective Action Universe:	No
Non-TSDFs Where RCRA CA has Been Imposed Universe:	No
TSDFs Potentially Subject to CA Under 3004 (u)/(v) Universe:	No
TSDFs Only Subject to CA under Discretionary Auth Universe:	No
Corrective Action Priority Ranking:	No NCAPS ranking
Environmental Control Indicator:	No
Institutional Control Indicator:	No
Human Exposure Controls Indicator:	N/A
Groundwater Controls Indicator:	N/A
Operating TSDF Universe:	Not reported
Full Enforcement Universe:	Not reported
Significant Non-Complier Universe:	No
Unaddressed Significant Non-Complier Universe:	No
Addressed Significant Non-Complier Universe:	No
Significant Non-Complier With a Compliance Schedule Universe:	No
Financial Assurance Required:	Not reported
-	

Database(s)

EDR ID Number EPA ID Number

No
No
es: No
les: No
Not reported
Not reported
No
D 224
IGNITABLE WASTE
Owner
NO ACTIVE O/OP AS NOT GENERATING WASTE
Private
20020101
Not reported
Operator
NO ACTIVE O/OP AS NOT GENERATING WASTE
Private
20020101
Not reported
Owner
NO ACTIVE O/OP AS NOT GENERATING WASTE
Private
20020101
Not reported
Operator
NO ACTIVE O/OP AS NOT GENERATING WASTE
Private
20020101

Database(s)

EDR ID Number EPA ID Number

GREAT COPY CO (Continued)	100			
Owner/Operator Address:	Not reported			
Owner/Operator City,State,Zip:	Not reported			
Owner/Operator Telephone:	Not reported			
Owner/Operator Telephone Ext:	Not reported			
Owner/Operator Fax:	Not reported			
Owner/Operator Email:	Not reported			
Historic Generators:				
Receive Date:	20021231			
Handler Name: GREAT COPY CO				
Federal Waste Generator Description:	Not a generator, verified			
State District Owner:	Not reported			
Large Quantity Handler of Universal Waste:	No			
Recognized Trader Importer:	No			
Recognized Trader Exporter:	No			
Spent Lead Acid Battery Importer:	No			
Spent Lead Acid Battery Exporter:	No			
Current Record:	Yes			
Non Storage Recycler Activity:	Not reported			
Electronic Manifest Broker:	Not reported			
Receive Date:	19880902			
Handler Name: GREAT COPY CO				
Federal Waste Generator Description:	Small Quantity Generator			
State District Owner:	Not reported			
Large Quantity Handler of Universal Waste:	No			
Recognized Trader Importer:	No			
Recognized Trader Exporter:	No			
Spent Lead Acid Battery Importer:	No			
Spent Lead Acid Battery Exporter:	No			
Current Record:	No			
Non Storage Recycler Activity:	Not reported			
Electronic Manifest Broker:	Not reported			
List of NAICS Codes and Descriptions.				
List of NAICS Codes and Descriptions: NAICS Code: 561439				
	ESS SERVICE CENTERS (INCLUDING COPY SHOPS)			
NAICS Description. OTHER BOSIN	LISS SERVICE CENTERS (INCLUDING COFT SHOPS)			
Facility Has Received Notices of Violations:				
Violations:	No Violations Found			
Further Artice Overserver				
Evaluation Action Summary:	No Evaluations Found			
Evaluations:	No Evaluations Found			
FINDS:				
Registry ID: 110003607605				
Click Here:				
Environmental Interest/Information System:				
	system that supports the Resource			
	CRA) program through the tracking of			
events and activities related to faci				
	ardous waste. RCRAInfo allows RCRA			
, , , , , , , , , , , , , , , , , , , ,				

Database(s) EPA ID

EDR ID Number EPA ID Number

1000158456

GREAT COPY CO (Continued)

program staff to track the notification, permit, compliance, and corrective action activities required under RCRA.

<u>Click this hyperlink</u> while viewing on your computer to access additional FINDS: detail in the EDR Site Report.

ECHO: Envid: Registry ID: DFR URL: Name: Address:

City,State,Zip:

1000158456 110003607605 http://echo.epa.gov/detailed-facility-report?fid=110003607605 GREAT COPY CO 110 E WASHINGTON ST ANN ARBOR, MI 48104

J32	PAUL PRINTING SERVICE INC		RCRA NonGen / NLR 1001025976
NE	301 E LIBERTY ST		FINDS MIR000003384
1/8-1/4	ANN ARBOR, MI 48104		ECHO
0.153 mi. 806 ft.	Site 1 of 2 in cluster J		
Relative:	RCRA NonGen / NLR:		
Higher	Date Form Received by Agency:		20050930
Actual:		PAUL PRINTING SERVICE II	
854 ft.	Handler Address:		301 E LIBERTY ST
	Handler City,State,Zip:		ANN ARBOR, MI 48104
	EPA ID:		MIR000003384
	Contact Name:		PEGGY HELLYER
	Contact Address:		301 E LIBERTY ST
	Contact City,State,Zip:		ANN ARBOR, MI 48104
	Contact Telephone:		734-741-9108
	Contact Fax:		Not reported
	Contact Email:		Not reported
	Contact Title:		Not reported
	EPA Region:		05
	Land Type:		Other
	Federal Waste Generator Description	:	Not a generator, verified
	Non-Notifier:		Not reported
	Biennial Report Cycle:		Not reported
	Accessibility:		Not reported
	Active Site Indicator:		Not reported
	State District Owner:		Not reported
	State District:		Not reported
	Mailing Address:		301 E LIBERTY ST
	Mailing City, State, Zip:		ANN ARBOR, MI 48104
	Owner Name:		NO ACTIVE O/OP AS NOT GENERATING WASTE
	Owner Type:		Private
	Operator Name:		NO ACTIVE O/OP AS NOT GENERATING WASTE
	Operator Type:		Private
	Short-Term Generator Activity:		No
	Importer Activity:		No
	Mixed Waste Generator:		No
	Transporter Activity:		No
	Transfer Facility Activity:		No
	Recycler Activity with Storage:		No
	Small Quantity On-Site Burner Exemp	otion:	No
	Smelting Melting and Refining Furnad	ce Exemption:	No
	Underground Injection Control:	-	No
	Off-Site Waste Receipt:		No

Database(s)

EDR ID Number EPA ID Number

PAUL PRINTING SERVICE INC (Continued)

Universal Waste Indicator:	No
Universal Waste Destination Facility:	No
Federal Universal Waste:	No
Active Site Fed-Reg Treatment Storage and Disposal Facility:	Not reported
Active Site Converter Treatment storage and Disposal Facility:	Not reported
Active Site State-Reg Treatment Storage and Disposal Facility:	Not reported
Active Site State-Reg Handler:	
Federal Facility Indicator:	Not reported
Hazardous Secondary Material Indicator:	NN
Sub-Part K Indicator:	Not reported
Commercial TSD Indicator:	No
Treatment Storage and Disposal Type:	Not reported
2018 GPRA Permit Baseline:	Not on the Baseline
2018 GPRA Renewals Baseline:	Not on the Baseline
Permit Renewals Workload Universe:	Not reported
Permit Workload Universe:	Not reported
Permit Progress Universe:	Not reported
Post-Closure Workload Universe:	Not reported
Closure Workload Universe:	Not reported
202 GPRA Corrective Action Baseline:	No
Corrective Action Workload Universe:	No
Subject to Corrective Action Universe:	No
Non-TSDFs Where RCRA CA has Been Imposed Universe:	No
TSDFs Potentially Subject to CA Under 3004 (u)/(v) Universe:	No
TSDFs Only Subject to CA under Discretionary Auth Universe:	No
Corrective Action Priority Ranking:	No NCAPS ranking
Environmental Control Indicator:	No
Institutional Control Indicator:	No
Human Exposure Controls Indicator:	N/A
Groundwater Controls Indicator:	N/A
Operating TSDF Universe:	Not reported
Full Enforcement Universe:	Not reported
Significant Non-Complier Universe:	No
Unaddressed Significant Non-Complier Universe:	No
Addressed Significant Non-Complier Universe:	No
Significant Non-Complier With a Compliance Schedule Universe:	No
Financial Assurance Required:	Not reported
Handler Date of Last Change:	20110303
Recognized Trader-Importer:	No
Recognized Trader-Exporter:	No
Importer of Spent Lead Acid Batteries:	No
Exporter of Spent Lead Acid Batteries:	No
Recycler Activity Without Storage:	Not reported
Manifest Broker:	Not reported
Sub-Part P Indicator:	No

1001025976

Hazardous Waste Summary: Waste Code: Waste Description:

D001 IGNITABLE WASTE

Handler - Owner Operator: Owner/Operator Indicator: Owner/Operator Name: Legal Status: Date Became Current:

Operator NO ACTIVE O/OP AS NOT GENERATING WASTE Private 20051001

Database(s)

EDR ID Number EPA ID Number

1001025976

PAUL PRINTING SERVICE INC (Continued)

Date Ended Current: Owner/Operator Address: Owner/Operator City,State,Zip: Owner/Operator Telephone: Owner/Operator Telephone Ext: Owner/Operator Fax: Owner/Operator Email:

Owner/Operator Indicator: Owner/Operator Name: Legal Status: Date Became Current: Date Ended Current: Owner/Operator Address: Owner/Operator Telephone: Owner/Operator Telephone Ext: Owner/Operator Fax: Owner/Operator Email:

Owner/Operator Indicator: Owner/Operator Name: Legal Status: Date Became Current: Date Ended Current: Owner/Operator Address: Owner/Operator City,State,Zip: Owner/Operator Telephone: Owner/Operator Telephone Ext: Owner/Operator Fax: Owner/Operator Email:

Owner/Operator Indicator: Owner/Operator Name: Legal Status: Date Became Current: Date Ended Current: Owner/Operator Address: Owner/Operator City,State,Zip: Owner/Operator Telephone: Owner/Operator Telephone Ext: Owner/Operator Fax: Owner/Operator Email:

Owner/Operator Indicator: Owner/Operator Name: Legal Status: Date Became Current: Date Ended Current: Owner/Operator Address: Owner/Operator City,State,Zip: Owner/Operator Telephone: Owner/Operator Telephone Ext: Owner/Operator Fax: Owner/Operator Email:

Owner/Operator Indicator:

Not reported Owner NO ACTIVE O/OP AS NOT GENERATING WASTE Private 20051001 Not reported Operator NO ACTIVE O/OP AS NOT GENERATING WASTE Private 20051001 Not reported Owner NO ACTIVE O/OP AS NOT GENERATING WASTE Private 20051001 Not reported Owner NO ACTIVE O/OP AS NOT GENERATING WASTE Private 20051001 Not reported Operator

Private

20051001

Not reported

Not reported

Not reported

EDR ID Number Database(s) EPA ID Number

PAUL PRINTING SERVICE INC (Continued)

Owner/Operator Name: Legal Status: Date Became Current: Date Ended Current: Owner/Operator Address: Owner/Operator City,State,Zip: Owner/Operator Telephone: Owner/Operator Telephone Ext: Owner/Operator Fax: Owner/Operator Email:

Owner/Operator Indicator: Owner/Operator Name: Legal Status: Date Became Current: Date Ended Current: Owner/Operator Address: Owner/Operator City,State,Zip: Owner/Operator Telephone: Owner/Operator Telephone Ext: Owner/Operator Fax: Owner/Operator Email:

Owner/Operator Indicator: Owner/Operator Name: Legal Status: Date Became Current: Date Ended Current: Owner/Operator Address: Owner/Operator City,State,Zip: Owner/Operator Telephone: Owner/Operator Telephone Ext: Owner/Operator Fax: Owner/Operator Email: Not reported Not reported Not reported Not reported Operator NO ACTIVE O/OP AS NOT GENERATING WASTE Private 20051001 Not reported Not reported

NO ACTIVE O/OP AS NOT GENERATING WASTE

Owner NO ACTIVE O/OP AS NOT GENERATING WASTE Private 20051001 Not reported Not reported

Historic Generators:	
Receive Date:	19800101
Handler Name: PAUL PRINTING SERVICE	INC
Federal Waste Generator Description:	Not a generator, verified
State District Owner:	Not reported
Large Quantity Handler of Universal Waste:	No
Recognized Trader Importer:	No
Recognized Trader Exporter:	No
Spent Lead Acid Battery Importer:	No
Spent Lead Acid Battery Exporter:	No
Current Record:	No
Non Storage Recycler Activity:	Not reported
Electronic Manifest Broker:	Not reported
Receive Date:	20050930
Handler Name: PAUL PRINTING SERVICE	INC
Federal Waste Generator Description:	Not a generator, verified
State District Owner:	Not reported
Large Quantity Handler of Universal Waste:	No
Recognized Trader Importer:	No
Recognized Trader Exporter:	No
Spent Lead Acid Battery Importer:	No

Database(s)

EDR ID Number EPA ID Number

1001025976

PAUL PRINTING SERVICE INC (Continued) Spent Lead Acid Battery Exporter: No Current Record: Yes Non Storage Recycler Activity: Not reported Electronic Manifest Broker: Not reported 19950519 Receive Date: PAUL PRINTING SERVICE INC Handler Name: Federal Waste Generator Description: Small Quantity Generator State District Owner: Not reported Large Quantity Handler of Universal Waste: No Recognized Trader Importer: No Recognized Trader Exporter: No Spent Lead Acid Battery Importer: No Spent Lead Acid Battery Exporter: No Current Record: No Non Storage Recycler Activity: Not reported Electronic Manifest Broker: Not reported 20020830 Receive Date: PAUL PRINTING SERVICE INC Handler Name: Federal Waste Generator Description: Small Quantity Generator State District Owner: Not reported Large Quantity Handler of Universal Waste: No Recognized Trader Importer: No Recognized Trader Exporter: No Spent Lead Acid Battery Importer: No Spent Lead Acid Battery Exporter: No Current Record: No Non Storage Recycler Activity: Not reported Electronic Manifest Broker: Not reported List of NAICS Codes and Descriptions: NAICS Code: 32311 NAICS Description: PRINTING NAICS Code: 323114 NAICS Description: QUICK PRINTING NAICS Code: 323122 PREPRESS SERVICES NAICS Description: Facility Has Received Notices of Violations: Violations: No Violations Found **Evaluation Action Summary:** Evaluations: No Evaluations Found FINDS: Registry ID: 110003688796 Click Here: Environmental Interest/Information System: RCRAInfo is a national information system that supports the Resource

PAUL PRINTING SERVICE INC (Continued)

events and activities related to facilities that generate, transport, and treat, store, or dispose of hazardous waste. RCRAInfo allows RCRA program staff to track the notification, permit, compliance, and corrective action activities required under RCRA.

<u>Click this hyperlink</u> while viewing on your computer to access additional FINDS: detail in the EDR Site Report.

ECHO:

Envid: Registry ID: DFR URL: Name: Address: City,State,Zip: 1001025976 110003688796 http://echo.epa.gov/detailed-facility-report?fid=110003688796 PAUL PRINTING SERVICE INC 301 E LIBERTY ST ANN ARBOR, MI 48104

J33 SEVA INC

	314 E LIDER I I SI
1/8-1/4	ANN ARBOR, MI 48104
0.155 mi.	
817 ft.	Site 2 of 2 in cluster J

Relative: RCRA-VSQG: Higher Date Form Received by Agency: Handler Name: SEVA INC Actual: Handler Address: 858 ft. Handler City, State, Zip: EPA ID: Contact Name: Contact Address: Contact City, State, Zip: Contact Telephone: Contact Fax: Contact Email: Contact Title: EPA Region: Land Type: Federal Waste Generator Description: Non-Notifier: **Biennial Report Cycle:** Accessibility: Active Site Indicator: State District Owner: State District: Mailing Address: Mailing City, State, Zip: **Owner Name:** Owner Type: **Operator Name:** Operator Type: Short-Term Generator Activity: Importer Activity: Mixed Waste Generator: Transporter Activity: Transfer Facility Activity: Recycler Activity with Storage: Small Quantity On-Site Burner Exemption: Smelting Melting and Refining Furnace Exemption: RCRA-VSQG 1014924971 MIK593761067

20110512

314 E LIBERTY ST ANN ARBOR, MI 48104 MIK593761067 AIKIA LAHTA Not reported Not reported 734-662-2285 Not reported SEVAREST@AOL.COM Not reported 05 Private Conditionally Exempt Small Quantity Generator Not reported Not reported Not reported Handler Activities Not reported Not reported 314 E LIBERTY ST ANN ARBOR, MI 48104 MAREN JACKSON Private MAREN JACKSON Private No No No No No No No No

Database(s)

EDR ID Number EPA ID Number

SEVA INC (Continued)

Underground Injection Control:	No
Off-Site Waste Receipt:	No
Universal Waste Indicator:	No
Universal Waste Destination Facility:	No
Federal Universal Waste:	No
Active Site Fed-Reg Treatment Storage and Disposal Facility:	Not reported
Active Site Converter Treatment storage and Disposal Facility:	Not reported
Active Site State-Reg Treatment Storage and Disposal Facility:	Not reported
Active Site State-Reg Handler:	
Federal Facility Indicator:	Not reported
Hazardous Secondary Material Indicator:	NN .
Sub-Part K Indicator:	Not reported
Commercial TSD Indicator:	No
Treatment Storage and Disposal Type:	Not reported
2018 GPRA Permit Baseline:	Not on the Baseline
2018 GPRA Renewals Baseline:	Not on the Baseline
Permit Renewals Workload Universe:	Not reported
Permit Workload Universe:	Not reported
Permit Progress Universe:	Not reported
Post-Closure Workload Universe:	Not reported
Closure Workload Universe:	Not reported
202 GPRA Corrective Action Baseline:	No
Corrective Action Workload Universe:	No
Subject to Corrective Action Universe:	No
Non-TSDFs Where RCRA CA has Been Imposed Universe:	No
TSDFs Potentially Subject to CA Under 3004 (u)/(v) Universe:	No
TSDFs Only Subject to CA under Discretionary Auth Universe:	No No NCARE realized
Corrective Action Priority Ranking:	No NCAPS ranking
Environmental Control Indicator:	No
Institutional Control Indicator:	No
Human Exposure Controls Indicator:	N/A
Groundwater Controls Indicator:	N/A
Operating TSDF Universe:	Not reported
Full Enforcement Universe:	Not reported
Significant Non-Complier Universe:	No
Unaddressed Significant Non-Complier Universe:	No
Addressed Significant Non-Complier Universe:	No
Significant Non-Complier With a Compliance Schedule Universe:	No
Financial Assurance Required:	Not reported
Handler Date of Last Change:	20111227
Recognized Trader-Importer:	No
Recognized Trader-Exporter:	No
Importer of Spent Lead Acid Batteries:	No
Exporter of Spent Lead Acid Batteries:	No
Recycler Activity Without Storage:	Not reported
Manifest Broker:	Not reported
Sub-Part P Indicator:	No

Hazardous Waste Summary: Waste Code: Waste Description:

D001 **IGNITABLE WASTE**

Handler - Owner Operator: Owner/Operator Indicator: Owner/Operator Name:

Owner MAREN JACKSON

Map ID Direction Distance Elevation Site

MAP FINDINGS

Database(s)

EDR ID Number EPA ID Number

SEVA INC (Continued)	
Legal Status:	Private
Date Became Current:	20110401
Date Ended Current:	Not reported
Owner/Operator Address:	Not reported
Owner/Operator City,State,Zip:	Not reported
Owner/Operator Telephone:	Not reported
Owner/Operator Telephone Ext:	Not reported
Owner/Operator Fax:	Not reported
Owner/Operator Email:	Not reported
Owner/Operator Indicator:	Operator
Owner/Operator Name:	MAREN JACKSON
Legal Status:	Private
Date Became Current:	20110401
Date Ended Current:	Not reported
Owner/Operator Address:	Not reported
Owner/Operator City,State,Zip:	Not reported
Owner/Operator Telephone:	Not reported
Owner/Operator Telephone Ext:	Not reported
Owner/Operator Fax:	Not reported
Owner/Operator Email:	Not reported
Historic Generators:	
Receive Date:	20110512
Handler Name: SEVA INC	20110012
Federal Waste Generator Descriptio	n: Conditionally Exempt Small Quantity Generator
State District Owner:	Not reported
Large Quantity Handler of Universal	•
Recognized Trader Importer:	No
Recognized Trader Exporter:	No
Spent Lead Acid Battery Importer:	No
Spent Lead Acid Battery Exporter:	No
Current Record:	Yes
Non Storage Recycler Activity:	Not reported
Electronic Manifest Broker:	Not reported
List of NAICS Codes and Descriptions:	700//
NAICS Code:	
NAICS Description:	FULL-SERVICE RESTAURANTS
Facility Has Received Notices of Violati	ons:
Violations:	No Violations Found
Evaluation Action Summary:	
Evaluation Schon Schmary.	No Evaluations Found

EDR ID Number Database(s) EPA ID Number

H34	226 WEST LIBERTY	US BROWNFIELDS	1010353143
NW	226 WEST LIBERTY	FINDS	N/A
1/8-1/4	ANN ARBOR, MI 48104		
0.156 mi. 823 ft.	Site 7 of 10 in cluster H		
Relative:	US BROWNFIELDS:		
Lower	Name:	226 WEST LIBERTY	
Actual:	Address:	226 WEST LIBERTY	
825 ft.	City,State,Zip:	ANN ARBOR, MI 48104	
	Recipient Name:	Washtenaw County	
	Grant Type:	Assessment	
	Property Number: Parcel size:	09-09-29-224-002 .2	
	Latitude:	42.2799	
	Longitude:	-83.75088	
	HCM Label:	-	
	Map Scale:		
	Point of Reference:		
	Highlights:	Former Use: Mainly an Auto Repair and Body Shop	
	Datum:	North American Datum of 1983	
	Acres Property ID:	37481	
	IC Data Access:	-	
	Start Date:	-	
	Redev Completition Date: Completed Date:	-	
	Acres Cleaned Up:	-	
	Cleanup Funding:	-	
	Cleanup Funding Source:	-	
	Assessment Funding:	1500	
	Assessment Funding Source:	-	
	Redevelopment Funding:	-	
	Redev. Funding Source:	-	
	Redev. Funding Entity Name:	-	
	Redevelopment Start Date:	-	
	Assessment Funding Entity:	US EPA - Brownfields Assessment Cooperative Agreement	
	Cleanup Funding Entity:	- Petroleum	
	Grant Type: Accomplishment Type:	Phase I Environmental Assessment	
	Accomplishment Count:	Y	
	Cooperative Agreement Number:	96583901	
	Start Date:	06/27/2006	
	Ownership Entity:	Private	
	Completion Date:	07/28/2006	
	Current Owner:	Dr. Gui Ponce de Leon	
	Did Owner Change:	N	
	Cleanup Required:	Y	
	Video Available: Photo Available:	N Y	
	Institutional Controls Required:	t N	
	IC Category Proprietary Controls:		
	IC Cat. Info. Devices:	_	
	IC Cat. Gov. Controls:	<u>-</u>	
	IC Cat. Enforcement Permit Tools:	-	
	IC in place date:	-	
	IC in place:	Ν	
	State/tribal program date:	-	
	State/tribal program ID:	-	
	State/tribal NFA date:	-	

Database(s)

EDR ID Number EPA ID Number

WEST LIBERTY (Continued)	
Air cleaned:	-
Asbestos found:	-
Asbestos cleaned:	-
Controled substance found:	-
Controled substance cleaned:	-
Drinking water affected:	-
Drinking water cleaned:	-
Groundwater affected:	-
Groundwater cleaned:	-
Lead contaminant found:	Y
Lead cleaned up:	-
No media affected:	Not reported
Unknown media affected:	-
Other cleaned up:	-
Other metals found:	-
Other metals cleaned:	-
Other contaminants found:	-
Other contams found description:	-
PAHs found:	-
PAHs cleaned up:	-
PCBs found:	-
PCBs cleaned up:	-
Petro products found:	-
Petro products cleaned:	-
Sediments found:	-
Sediments cleaned:	-
Soil affected:	-
Soil cleaned up:	-
Surface water cleaned:	-
VOCs found:	_
VOCs cleaned:	_
Cleanup other description:	_
Num. of cleanup and re-dev. jobs:	_
Past use greenspace acreage:	_
Past use residential acreage:	_
Surface Water:	_
Past use commercial acreage:	.2
Past use industrial acreage:	.2
Future use greenspace acreage:	_
Future use residential acreage:	-
Future use commercial acreage:	.2
Future use industrial acreage:	.2
Superfund Fed. landowner flag:	-
Arsenic cleaned up:	_
Cadmium cleaned up:	_
Chromium cleaned up:	_
Copper cleaned up:	_
Iron cleaned up:	_
mercury cleaned up:	-
Nickel Cleaned Up:	_
No clean up:	-
Pesticides cleaned up:	-
Selenium cleaned up:	_
SVOCs cleaned up:	_
Unknown clean up:	-
Arsenic contaminant found:	_
Cadmium contaminant found:	_
Gaumum contaminant lounu.	-

Database(s)

EDR ID Number EPA ID Number

226 WEST LIBERTY (Continued)

Chromium contaminant found: Copper contaminant found: Iron contaminant found: Mercury contaminant found: Nickel contaminant found: No contaminant found: Pesticides contaminant found: Selenium contaminant found: SVOCs contaminant found: Unknown contaminant found: Future Use: Multistory Media affected Bluiding Material: Media affected indoor air: Building material media cleaned up: Indoor air media cleaned up: -Unknown media cleaned up: Past Use: Multistory Not reported Property Description: Mainly an Auto Repair and Body Shop Below Poverty Number: 3388 Below Poverty Percent: 45.28 Meidan Income: 5186 Meidan Income Number: 4387 58.63 Meidan Income Percent: Vacant Housing Number: 381 Vacant Housing Percent: 9.54 Unemployed Number: 321 **Unemployed Percent:** 4.29 Name: 226 WEST LIBERTY Address: 226 WEST LIBERTY City,State,Zip: ANN ARBOR, MI 48104 Recipient Name: Washtenaw County Grant Type: Assessment Property Number: 09-09-29-224-002 Parcel size: .2 Latitude: 42.2799 Longitude: -83.75088 HCM Label: Map Scale: . Point of Reference: Highlights: Former Use: Mainly an Auto Repair and Body Shop Datum: North American Datum of 1983 Acres Property ID: 37481 IC Data Access: Start Date: Redev Completition Date: Completed Date: Acres Cleaned Up: **Cleanup Funding:** -Cleanup Funding Source: Assessment Funding: 1500 Assessment Funding Source: Redevelopment Funding: -Redev. Funding Source: . Redev. Funding Entity Name: Redevelopment Start Date: Assessment Funding Entity: US EPA - Brownfields Assessment Cooperative Agreement

Database(s)

EDR ID Number EPA ID Number

226 WEST LIBERTY (Continued)

Cleanup Funding Entity: Grant Type: Petroleum Accomplishment Type: Phase I Environmental Assessment Accomplishment Count: Υ Cooperative Agreement Number: 96583901 Start Date: 06/27/2006 Ownership Entity: Private Completion Date: 07/28/2006 Current Owner: Dr. Gui Ponce de Leon Did Owner Change: Ν Cleanup Required: Υ Video Available: Ν Photo Available: Υ Institutional Controls Required: Ν IC Category Proprietary Controls: IC Cat. Info. Devices: . IC Cat. Gov. Controls: IC Cat. Enforcement Permit Tools: IC in place date: IC in place: Ν State/tribal program date: -State/tribal program ID: State/tribal NFA date: Air cleaned: Asbestos found: Asbestos cleaned: Controled substance found: Controled substance cleaned: Drinking water affected: Drinking water cleaned: Groundwater affected: Groundwater cleaned: Lead contaminant found: Υ Lead cleaned up: No media affected: Not reported Unknown media affected: Other cleaned up: Other metals found: Other metals cleaned: Other contaminants found: Other contams found description: PAHs found: PAHs cleaned up: PCBs found: PCBs cleaned up: Petro products found: Petro products cleaned: Sediments found: Sediments cleaned: Soil affected: Soil cleaned up: Surface water cleaned: VOCs found: VOCs cleaned: Cleanup other description: Num. of cleanup and re-dev. jobs: Past use greenspace acreage:

Database(s)

EDR ID Number EPA ID Number

6 WEST LIBERTY (Continued)	
Past use residential acreage:	<u>.</u>
Surface Water:	<u>_</u>
Past use commercial acreage:	.2
Past use industrial acreage:	.2
	-
Future use greenspace acreage: Future use residential acreage:	-
6	-
Future use commercial acreage:	.2
Future use industrial acreage:	-
Superfund Fed. landowner flag:	-
Arsenic cleaned up:	-
Cadmium cleaned up:	-
Chromium cleaned up:	-
Copper cleaned up:	-
Iron cleaned up:	-
mercury cleaned up:	-
Nickel Cleaned Up:	-
No clean up:	-
Pesticides cleaned up:	-
Selenium cleaned up:	-
SVOCs cleaned up:	-
Unknown clean up:	-
Arsenic contaminant found:	-
Cadmium contaminant found:	-
Chromium contaminant found:	-
Copper contaminant found:	-
Iron contaminant found:	-
Mercury contaminant found:	-
Nickel contaminant found:	-
No contaminant found:	-
Pesticides contaminant found:	-
Selenium contaminant found:	-
SVOCs contaminant found:	-
Unknown contaminant found:	-
Future Use: Multistory	-
Media affected Bluiding Material:	-
Media affected indoor air:	-
Building material media cleaned up:	-
Indoor air media cleaned up:	-
Unknown media cleaned up:	-
Past Use: Multistory	Not reported
Property Description:	Mainly an Auto Repair and Body Shop
Below Poverty Number:	3388
Below Poverty Percent:	45.28
Meidan Income:	5186
Meidan Income Number:	4387
Meidan Income Percent:	58.63
Vacant Housing Number:	381
Vacant Housing Percent:	9.54
Unemployed Number:	321
Unemployed Percent:	4.29
Name:	226 WEST LIBERTY
Address:	226 WEST LIBERTY
City,State,Zip:	ANN ARBOR, MI 48104
Recipient Name:	Washtenaw County
Grant Type:	Assessment
Property Number:	09-09-29-224-002

Database(s)

EDR ID Number EPA ID Number

1010353143

226 WEST LIBERTY (Continued)

Parcel size: .2 42.2799 Latitude: Longitude: -83.75088 HCM Label: Map Scale: Point of Reference: Highlights: Former Use: Mainly an Auto Repair and Body Shop Datum: North American Datum of 1983 Acres Property ID: 37481 IC Data Access: Start Date: Redev Completition Date: -Completed Date: Acres Cleaned Up: Cleanup Funding: -Cleanup Funding Source: -Assessment Funding: 6275 Assessment Funding Source: Redevelopment Funding: Redev. Funding Source: Redev. Funding Entity Name: Redevelopment Start Date: Assessment Funding Entity: US EPA - Brownfields Assessment Cooperative Agreement Cleanup Funding Entity: Grant Type: Petroleum Accomplishment Type: Phase II Environmental Assessment Accomplishment Count: Ν Cooperative Agreement Number: 96583901 Start Date: 10/24/2006 Ownership Entity: Private Completion Date: 11/15/2006 Current Owner: Dr. Gui Ponce de Leon Did Owner Change: Ν **Cleanup Required:** Υ Video Available: Ν Photo Available: Υ Institutional Controls Required: Ν IC Category Proprietary Controls: IC Cat. Info. Devices: IC Cat. Gov. Controls: IC Cat. Enforcement Permit Tools: IC in place date: IC in place: Ν State/tribal program date: -State/tribal program ID: State/tribal NFA date: Air cleaned: Asbestos found: Asbestos cleaned: Controled substance found: Controled substance cleaned: Drinking water affected: Drinking water cleaned: Groundwater affected: -Groundwater cleaned: Lead contaminant found: Υ Lead cleaned up:

Database(s)

EDR ID Number EPA ID Number

226 WEST LIBERTY (Continued)

- ()	
No media affected:	Not reported
Unknown media affected:	
Other cleaned up:	-
Other metals found:	-
Other metals cleaned:	-
Other contaminants found:	-
Other contams found description:	-
PAHs found:	-
PAHs cleaned up:	-
PCBs found:	-
PCBs cleaned up:	-
Petro products found:	-
Petro products cleaned:	-
Sediments found:	-
Sediments cleaned:	-
Soil affected:	-
Soil cleaned up:	-
Surface water cleaned: VOCs found:	-
VOCs cleaned:	-
Cleanup other description:	-
Num. of cleanup and re-dev. jobs:	-
Past use greenspace acreage:	_
Past use residential acreage:	_
Surface Water:	_
Past use commercial acreage:	.2
Past use industrial acreage:	-
Future use greenspace acreage:	-
Future use residential acreage:	-
Future use commercial acreage:	.2
Future use industrial acreage:	-
Superfund Fed. landowner flag:	-
Arsenic cleaned up:	-
Cadmium cleaned up:	-
Chromium cleaned up:	-
Copper cleaned up:	-
Iron cleaned up:	-
mercury cleaned up:	-
Nickel Cleaned Up:	-
No clean up:	-
Pesticides cleaned up:	-
Selenium cleaned up:	-
SVOCs cleaned up:	-
Unknown clean up:	-
Arsenic contaminant found:	-
Cadmium contaminant found:	-
Chromium contaminant found:	-
Copper contaminant found:	-
Iron contaminant found:	-
Mercury contaminant found:	-
Nickel contaminant found: No contaminant found:	-
Pesticides contaminant found:	-
Selenium contaminant found:	-
Selenium contaminant found: SVOCs contaminant found:	-
Unknown contaminant found:	-
Future Use: Multistory	_

Database(s)

EDR ID Number EPA ID Number

226 WEST LIBERTY (Continued)

Media affected Bluiding Material: Media affected indoor air: Building material media cleaned up: Indoor air media cleaned up: Unknown media cleaned up: Past Use: Multistory Not reported Property Description: Mainly an Auto Repair and Body Shop Below Poverty Number: 3388 Below Poverty Percent: 45.28 Meidan Income: 5186 Meidan Income Number: 4387 Meidan Income Percent: 58.63 Vacant Housing Number: 381 Vacant Housing Percent: 9.54 Unemployed Number: 321 **Unemployed Percent:** 4.29 226 WEST LIBERTY Name: Address: 226 WEST LIBERTY ANN ARBOR, MI 48104 City,State,Zip: Recipient Name: Washtenaw County Grant Type: Assessment Property Number: 09-09-29-224-002 Parcel size: .2 42.2799 Latitude: Longitude: -83.75088 HCM Label: Map Scale: Point of Reference: Highlights: Former Use: Mainly an Auto Repair and Body Shop North American Datum of 1983 Datum: Acres Property ID: 37481 IC Data Access: Start Date: . Redev Completition Date: -Completed Date: Acres Cleaned Up: **Cleanup Funding:** Cleanup Funding Source: Assessment Funding: 5525 Assessment Funding Source: PMA Consultants, LLC Redevelopment Funding: Redev. Funding Source: Redev. Funding Entity Name: Redevelopment Start Date: Assessment Funding Entity: Private/Other Funding Cleanup Funding Entity: Grant Type: Petroleum Accomplishment Type: Phase II Environmental Assessment Accomplishment Count: Ν Cooperative Agreement Number: 96583901 Start Date: 10/24/2006 Ownership Entity: Private 11/15/2006 Completion Date: Current Owner: Dr. Gui Ponce de Leon Did Owner Change: Ν **Cleanup Required:** Y

Database(s)

EDR ID Number EPA ID Number

WEST LIBERTY (Continued)	
Video Available:	Ν
Photo Available:	Y
Institutional Controls Required:	Ν
IC Category Proprietary Controls:	-
IC Cat. Info. Devices:	-
IC Cat. Gov. Controls:	-
IC Cat. Enforcement Permit Tools:	-
IC in place date:	-
IC in place:	Ν
State/tribal program date:	-
State/tribal program ID:	-
State/tribal NFA date:	-
Air cleaned:	-
Asbestos found:	-
Asbestos cleaned:	-
Controled substance found:	-
Controled substance cleaned:	-
Drinking water affected:	-
Drinking water cleaned:	-
Groundwater affected:	-
Groundwater cleaned:	-
Lead contaminant found:	Y
Lead cleaned up:	-
No media affected:	Not reported
Unknown media affected:	-
Other cleaned up:	-
Other metals found:	-
Other metals cleaned:	-
Other contaminants found:	-
Other contams found description:	-
PAHs found:	-
PAHs cleaned up:	-
PCBs found:	-
PCBs cleaned up:	-
Petro products found:	-
Petro products cleaned:	-
Sediments found:	-
Sediments cleaned:	-
Soil affected:	-
Soil cleaned up:	-
Surface water cleaned:	-
VOCs found:	-
VOCs cleaned:	-
Cleanup other description:	-
Num. of cleanup and re-dev. jobs:	-
Past use greenspace acreage:	-
Past use residential acreage:	-
Surface Water:	-
Past use commercial acreage:	.2
Past use industrial acreage:	-
Future use greenspace acreage:	-
Future use residential acreage:	-
Future use commercial acreage:	.2
Future use industrial acreage:	-
Superfund Fed. landowner flag:	-
Arsenic cleaned up:	-
Cadmium cleaned up:	-

Database(s)

EDR ID Number EPA ID Number

226 WEST LIBERTY (Continued)

WEST EIDERTT (Continued)	
Chromium cleaned up:	-
Copper cleaned up:	-
Iron cleaned up:	-
mercury cleaned up:	-
Nickel Cleaned Up:	-
No clean up:	-
Pesticides cleaned up:	-
Selenium cleaned up:	-
SVOCs cleaned up:	-
Unknown clean up:	-
Arsenic contaminant found:	-
Cadmium contaminant found:	-
Chromium contaminant found:	-
Copper contaminant found:	-
Iron contaminant found:	-
Mercury contaminant found:	-
Nickel contaminant found:	-
No contaminant found:	-
Pesticides contaminant found:	-
Selenium contaminant found:	-
SVOCs contaminant found:	-
Unknown contaminant found:	-
Future Use: Multistory	-
Media affected Bluiding Material:	-
Media affected indoor air:	-
Building material media cleaned up:	-
Indoor air media cleaned up:	-
Unknown media cleaned up:	-
Past Use: Multistory	Not reported
Property Description:	Mainly an Auto Repair and Body Shop
Below Poverty Number:	3388
Below Poverty Percent:	45.28
Meidan Income:	5186
Meidan Income Number:	4387
Meidan Income Percent:	58.63
Vacant Housing Number:	381
Vacant Housing Percent:	9.54
Unemployed Number:	321
Unemployed Percent:	4.29
Name:	226 WEST LIBERTY
Address:	226 WEST LIBERTY
City,State,Zip:	ANN ARBOR, MI 48104
Recipient Name:	Washtenaw County
Grant Type:	Assessment
Property Number:	09-09-29-224-002
Parcel size:	.2
Latitude:	42.2799
Longitude:	-83.75088
HCM Label:	-
Map Scale:	_
Point of Reference:	-
Highlights:	Former Use: Mainly an Auto Repair and Body Shop
Datum:	North American Datum of 1983
Acres Property ID:	37481
IC Data Access:	-
Start Date:	-

Database(s)

EDR ID Number EPA ID Number

226 WEST LIBERTY (Continued)	
Redev Completition Date:	<u>.</u>
Completed Date:	<u>-</u>
Acres Cleaned Up:	<u>-</u>
Cleanup Funding:	<u>-</u>
Cleanup Funding Source:	_
Assessment Funding:	1500
Assessment Funding Source:	-
Redevelopment Funding:	_
Redev. Funding Source:	
Redev. Funding Entity Name:	
Redevelopment Start Date:	
Assessment Funding Entity:	US EPA - Brownfields Assessment Cooperative Agreement
Cleanup Funding Entity:	
Grant Type:	Petroleum
Accomplishment Type:	Phase I Environmental Assessment
Accomplishment Count:	Y
Cooperative Agreement Number:	96583901
Start Date:	06/27/2006
Ownership Entity:	Private
Completion Date:	07/28/2006
Current Owner:	Dr. Gui Ponce de Leon
Did Owner Change:	N
Cleanup Required:	Y
Video Available:	N
Photo Available:	Y
Institutional Controls Required:	N
IC Category Proprietary Controls:	-
IC Cat. Info. Devices:	<u>_</u>
IC Cat. Gov. Controls:	<u>.</u>
IC Cat. Enforcement Permit Tools:	<u>.</u>
IC in place date:	-
IC in place:	Ν
State/tribal program date:	-
State/tribal program ID:	-
State/tribal NFA date:	-
Air cleaned:	-
Asbestos found:	-
Asbestos cleaned:	-
Controled substance found:	-
Controled substance cleaned:	-
Drinking water affected:	-
Drinking water cleaned:	-
Groundwater affected:	-
Groundwater cleaned:	-
Lead contaminant found:	Y
Lead cleaned up:	- -
No media affected:	Not reported
Unknown media affected:	-
Other cleaned up:	-
Other metals found:	-
Other metals cleaned:	-
Other contaminants found:	-
Other contams found description:	-
PAHs found:	-
PAHs cleaned up: PCBs found:	-
PCBs found: PCBs cleaned up:	-
i Obs cleaned up.	

Database(s)

EDR ID Number EPA ID Number

220	WEST LIBERTY (Continued)	
	Petro products found:	-
	Petro products cleaned:	-
	Sediments found:	-
	Sediments cleaned:	-
	Soil affected:	-
	Soil cleaned up:	-
	Surface water cleaned:	-
	VOCs found:	-
	VOCs cleaned:	-
	Cleanup other description:	-
	Num. of cleanup and re-dev. jobs:	-
	Past use greenspace acreage:	-
	Past use residential acreage:	-
	Surface Water:	-
	Past use commercial acreage:	.2
	Past use industrial acreage:	-
	Future use greenspace acreage:	-
	Future use residential acreage:	-
	Future use commercial acreage:	.2
	Future use industrial acreage:	-
	Superfund Fed. landowner flag:	-
	Arsenic cleaned up:	-
	Cadmium cleaned up:	-
	Chromium cleaned up:	-
	Copper cleaned up:	-
	Iron cleaned up:	-
	mercury cleaned up:	-
	Nickel Cleaned Up:	-
	No clean up:	-
	Pesticides cleaned up:	-
	Selenium cleaned up:	-
	SVOCs cleaned up:	-
	Unknown clean up:	-
	Arsenic contaminant found:	-
	Cadmium contaminant found:	-
	Chromium contaminant found:	-
	Copper contaminant found:	-
	Iron contaminant found:	-
	Mercury contaminant found:	-
	Nickel contaminant found:	-
	No contaminant found:	-
	Pesticides contaminant found:	-
	Selenium contaminant found:	-
	SVOCs contaminant found:	-
	Unknown contaminant found:	-
	Future Use: Multistory	-
	Media affected Bluiding Material:	-
	Media affected indoor air:	-
	Building material media cleaned up:	-
	Indoor air media cleaned up:	-
	Unknown media cleaned up:	-
	Past Use: Multistory	Not reported
	Property Description:	Mainly an Auto Repair and Body Shop
	Below Poverty Number:	3388
	Below Poverty Percent:	45.28
	Meidan Income:	5186
	Meidan Income Number:	4387

Database(s)

EDR ID Number EPA ID Number

226 WEST LIBERTY (Continued)

Meidan Income Percent: 58.63 Vacant Housing Number: 381 Vacant Housing Percent: 9.54 Unemployed Number: 321 Unemployed Percent: 4.29 226 WEST LIBERTY Name: Address: 226 WEST LIBERTY City,State,Zip: ANN ARBOR, MI 48104 Recipient Name: Washtenaw County Grant Type: Assessment 09-09-29-224-002 Property Number: Parcel size: .2 Latitude: 42.2799 Longitude: -83.75088 HCM Label: Map Scale: Point of Reference: Highlights: Former Use: Mainly an Auto Repair and Body Shop North American Datum of 1983 Datum: Acres Property ID: 37481 IC Data Access: Start Date: -Redev Completition Date: -Completed Date: Acres Cleaned Up: -**Cleanup Funding: Cleanup Funding Source:** Assessment Funding: 1500 Assessment Funding Source: Redevelopment Funding: Redev. Funding Source: Redev. Funding Entity Name: Redevelopment Start Date: Assessment Funding Entity: US EPA - Brownfields Assessment Cooperative Agreement Cleanup Funding Entity: Grant Type: Petroleum Accomplishment Type: Phase I Environmental Assessment Accomplishment Count: Υ Cooperative Agreement Number: 96583901 Start Date: 06/27/2006 Ownership Entity: Private Completion Date: 07/28/2006 Current Owner: Dr. Gui Ponce de Leon Did Owner Change: N **Cleanup Required:** Y Video Available: Ν Photo Available: Y Institutional Controls Required: Ν IC Category Proprietary Controls: -IC Cat. Info. Devices: -IC Cat. Gov. Controls: IC Cat. Enforcement Permit Tools: _ IC in place date: -IC in place: Ν State/tribal program date: State/tribal program ID:

Database(s)

EDR ID Number EPA ID Number

WEST LIBERTY (Continued)	
State/tribal NFA date:	-
Air cleaned:	-
Asbestos found:	-
Asbestos cleaned:	-
Controled substance found:	-
Controled substance cleaned:	-
Drinking water affected:	-
Drinking water cleaned:	-
Groundwater affected:	-
Groundwater cleaned:	-
Lead contaminant found:	Y
Lead cleaned up:	-
No media affected:	Not reported
Unknown media affected:	-
Other cleaned up:	-
Other metals found:	-
Other metals cleaned:	-
Other contaminants found:	-
Other contams found description:	-
PAHs found:	-
PAHs cleaned up:	-
PCBs found:	-
PCBs cleaned up:	-
Petro products found:	-
Petro products cleaned:	-
Sediments found:	-
Sediments cleaned:	-
Soil affected:	-
Soil cleaned up:	-
Surface water cleaned:	-
VOCs found:	-
VOCs cleaned:	-
Cleanup other description:	-
Num. of cleanup and re-dev. jobs:	-
Past use greenspace acreage:	-
Past use residential acreage: Surface Water:	-
Past use commercial acreage:	- .2
Past use industrial acreage:	.2
Future use greenspace acreage:	-
Future use residential acreage:	_
Future use commercial acreage:	.2
Future use industrial acreage:	.∠ -
Superfund Fed. landowner flag:	-
Arsenic cleaned up:	-
Cadmium cleaned up:	-
Chromium cleaned up:	-
Copper cleaned up:	-
Iron cleaned up:	-
mercury cleaned up:	-
Nickel Cleaned Up:	-
No clean up:	-
Pesticides cleaned up:	-
Selenium cleaned up:	-
SVOCs cleaned up:	-
Unknown clean up:	-
Arsenic contaminant found:	-

Database(s)

EDR ID Number EPA ID Number

1010353143

226 WEST LIBERTY (Continued)

Cadmium contaminant found:	-
Chromium contaminant found:	-
Copper contaminant found:	-
Iron contaminant found:	-
Mercury contaminant found:	-
Nickel contaminant found:	-
No contaminant found:	-
Pesticides contaminant found:	-
Selenium contaminant found:	-
SVOCs contaminant found:	-
Unknown contaminant found:	-
Future Use: Multistory	-
Media affected Bluiding Material:	-
Media affected indoor air:	-
Building material media cleaned up:	-
Indoor air media cleaned up:	-
Unknown media cleaned up:	-
Past Use: Multistory	Not reported
Property Description:	Mainly an Auto Repair and Body Shop
Below Poverty Number:	3388
Below Poverty Percent:	45.28
Meidan Income:	5186
Meidan Income Number:	4387
Meidan Income Percent:	58.63
Vacant Housing Number:	381
Vacant Housing Percent:	9.54
Unemployed Number:	321
Unemployed Percent:	4.29

FINDS:

Registry ID: 110038707628

Click Here:

Environmental Interest/Information System:

US EPA Assessment, Cleanup and Redevelopment Exchange System (ACRES) is an federal online database for Brownfields Grantees to electronically submit data directly to EPA.

<u>Click this hyperlink</u> while viewing on your computer to access additional FINDS: detail in the EDR Site Report.

K35 SSW 1/8-1/4 0.158 mi. 834 ft.	507-511 S. ASHLEY 507-511 S. ASHLEY WASHTENAW (County), MI 48103 Site 1 of 4 in cluster K		BEA	S127500126 N/A
Relative: Lower Actual: 820 ft.	BEA: Name: Address: City,State,Zip: Secondary Address: BEA Number: District: Date Received: Submitter Name: Petition Determination: Petition Disclosure:	507-511 S. ASHLEY 507-511 S. ASHLEY MI 48103 Not reported Not reported Not reported 07/30/2012 Not reported Not reported Not reported Not reported		

507-511 S. ASHLEY (Continued)

Short-Term Generator Activity:

MAP FINDINGS

Database(s)

EDR ID Number EPA ID Number

S127500126

	JUI-JII J. ASHLET (Continued)		5127500120
	Category:	Not reported	
	Determination 20107A:	Not reported	
	Reviewer:	Not reported	
	Division Assigned:	Not reported	
	5		
	Location ID:	81000793	
	Submittal Type:	Baseline Environmental	Assessment
	Submittal Number:	B201201186JK	
	Approval Status:	RRD Received	
	Workflow Status:	Submitted	
	Date Submitted:	2012-08-03 15:16:09	
	Date Completed:	Not reported	
	Township:	Ann Arbor City	
	Work Unit:	Jackson	
	Comments:	Category B1 facility id 0	0-0016105 REVIEW CONCLUSION: BEA identifies a
		• • •	or in part, and assessment of the available
		-	p imminent, ongoing or evident future
			URTHER ASSESSMENT, NOTIFICATION, AND/OR
		-	TO BE TAKEN: Define extent of metals impact and
		close out UST.	TO BE TAREN. Denne extent of metals impact and
	Orneriation		
	Organization:	AQRE529, LLC	
	Contact:	George Kandler	
	Contact Type:	Submitter Contact	
I36 North 1/8-1/4 0.161 mi.	WEST WASHINGTON STREET ASSOCIATI 112 W WASHINGTON ST ANN ARBOR, MI 48104	ES	RCRA NonGen / NLR 1001026222 FINDS MIR000006551 ECHO
852 ft.	Site 2 of 2 in cluster I		
Relative:	RCRA NonGen / NLR:		
Lower	Date Form Received by Agency:		19950808
		EST WASHINGTON STREE	
Actual:		EST WASHINGTON STREE	
838 ft.	Handler Address:		112 W WASHINGTON ST
	Handler City,State,Zip:		ANN ARBOR, MI 48104
	EPA ID:		MIR000006551
	Contact Name:		JON CARLSON
	Contact Address:		112 W WASHINGTON ST
	Contact City,State,Zip:		ANN ARBOR, MI 48104
	Contact Telephone:		734-741-9371
	Contact Fax:		Not reported
	Contact Email:		Not reported
	Contact Title:		Not reported
	EPA Region:		05
	Land Type:		Private
	Federal Waste Generator Description:		Not a generator, verified
	Non-Notifier:		Not reported
	Biennial Report Cycle:		Not reported
	Accessibility:		Not reported
	Active Site Indicator:		Not reported
	State District Owner:		Not reported
	State District:		Not reported
	Mailing Address:		116 W WASHINGTON ST
	-		
	Mailing City,State,Zip:		ANN ARBOR, MI 48104
	Owner Name:		WEST WASHINGTON STREET ASSOCIATES
	Owner Type:		
	Operator Name:		WEST WASHINGTON STREET ASSOCIATES
	Operator Type:		Private
	Short-Term Generator Activity		No

No

Database(s)

EDR ID Number EPA ID Number

WEST WASHINGTON STREET ASSOCIATES (Continued)

Importer Activity:	No
Mixed Waste Generator:	No
Transporter Activity:	No
Transfer Facility Activity:	No
Recycler Activity with Storage:	No
Small Quantity On-Site Burner Exemption:	No
Smelting Melting and Refining Furnace Exemption:	No
Underground Injection Control:	No
Off-Site Waste Receipt:	No
Universal Waste Indicator:	No
Universal Waste Destination Facility:	No
Federal Universal Waste:	No
Active Site Fed-Reg Treatment Storage and Disposal Facility:	Not reported
Active Site Converter Treatment storage and Disposal Facility:	Not reported
Active Site State-Reg Treatment Storage and Disposal Facility:	Not reported
Active Site State-Reg Handler:	
Federal Facility Indicator:	Not reported
Hazardous Secondary Material Indicator:	NN
Sub-Part K Indicator:	Not reported
Commercial TSD Indicator:	No
Treatment Storage and Disposal Type:	Not reported
2018 GPRA Permit Baseline:	Not on the Baseline
2018 GPRA Renewals Baseline:	Not on the Baseline
Permit Renewals Workload Universe:	Not reported
Permit Workload Universe:	Not reported
Permit Progress Universe:	Not reported
Post-Closure Workload Universe:	Not reported
Closure Workload Universe:	Not reported
202 GPRA Corrective Action Baseline:	No
Corrective Action Workload Universe:	No
Subject to Corrective Action Universe:	No
Non-TSDFs Where RCRA CA has Been Imposed Universe:	No
TSDFs Potentially Subject to CA Under 3004 (u)/(v) Universe:	No
TSDFs Only Subject to CA under Discretionary Auth Universe:	No
Corrective Action Priority Ranking:	No NCAPS ranking
Environmental Control Indicator:	No
Institutional Control Indicator:	No
Human Exposure Controls Indicator:	N/A
Groundwater Controls Indicator:	N/A
Operating TSDF Universe:	Not reported
Full Enforcement Universe:	Not reported
Significant Non-Complier Universe:	No
Unaddressed Significant Non-Complier Universe:	No
Addressed Significant Non-Complier Universe:	No
Significant Non-Complier With a Compliance Schedule Universe:	No
Financial Assurance Required:	Not reported
Handler Date of Last Change:	20110303
Recognized Trader-Importer:	No
Recognized Trader-Exporter:	No
Importer of Spent Lead Acid Batteries:	No
Exporter of Spent Lead Acid Batteries:	No
Recycler Activity Without Storage:	Not reported
Manifest Broker:	Not reported
Sub-Part P Indicator:	No

Database(s)

EDR ID Number EPA ID Number

WEST WASHINGTON STREET ASSOCIATES (Continued)

Hazardous Waste Summary: Waste Code: Waste Description:

D001 IGNITABLE WASTE

Handler - Owner Operator: Owner/Operator Indicator: Owner/Operator Name: Legal Status: Date Became Current: Date Ended Current: Owner/Operator Address: Owner/Operator City,State,Zip: Owner/Operator Telephone: Owner/Operator Telephone Ext: Owner/Operator Fax: Owner/Operator Email:		Owner WEST WASHINGTON STREET ASSOCIATES Private 19700101 Not reported Not reported Not reported Not reported Not reported Not reported Not reported Not reported Not reported
Owner/Operator Indicator: Owner/Operator Name: Legal Status: Date Became Current: Date Ended Current: Owner/Operator Address: Owner/Operator City,State,Zip: Owner/Operator Telephone: Owner/Operator Telephone Ext: Owner/Operator Fax: Owner/Operator Email:		Operator WEST WASHINGTON STREET ASSOCIATES Private 19700101 Not reported Not reported Not reported Not reported Not reported Not reported Not reported Not reported Not reported
Historic Generators: Receive Date: Handler Name: WEST WAS Federal Waste Generator Descriptio State District Owner: Large Quantity Handler of Universal Recognized Trader Importer: Recognized Trader Exporter: Spent Lead Acid Battery Importer: Spent Lead Acid Battery Exporter: Current Record: Non Storage Recycler Activity: Electronic Manifest Broker:		19950808 ET ASSOCIATES Not a generator, verified Not reported No No No No No Yes Not reported Not reported
List of NAICS Codes and Descriptions: NAICS Code: NAICS Description:	11131 ORANGE GROVI	ΞS
Facility Has Received Notices of Violati Violations:	ions:	No Violations Found
Evaluation Action Summary: Evaluations:		No Evaluations Found

Database(s)

EDR ID Number EPA ID Number

	WEST WASHINGTON STREET ASSOC	IATES (Continued)		1001026222
	FINDS: Registry ID: 110003690)471		
	Registry ID. 110003090	1471		
	Click Here:			
	Conservation and events and activit and treat, store, of program staff to t corrective action <u>Click this hyperlir</u>	titional information system that d Recovery Act (RCRA) progr ties related to facilities that ge or dispose of hazardous wast rack the notification, permit, or activities required under RCR	ram through the tracking of enerate, transport, e. RCRAInfo allows RCRA compliance, and RA. puter to access	
	additional FINDS	: detail in the EDR Site Repo	rt.	
	ECHO: Envid: Registry ID: DFR URL: Name: Address: City,State,Zip:	1001026222 110003690471 http://echo.epa.gov/deta WEST WASHINGTON S 112 W WASHINGTON S ANN ARBOR, MI 48104	ST	
L37 NNW 1/8-1/4 0.163 mi. 859 ft.	ASHLEY GROUP LLC 213-215 S ASHLEY ST ANN ARBOR, MI 48104 Site 1 of 6 in cluster L		RCRA NonGen / NLR	1007101146 MIK939489498
Relative: Lower Actual: 833 ft.	RCRA NonGen / NLR: Date Form Received by Agency: Handler Name: Handler Address: Handler City,State,Zip: EPA ID: Contact Name: Contact Address: Contact City,State,Zip: Contact City,State,Zip: Contact Telephone: Contact Telephone: Contact Fax: Contact Title: EPA Region: Land Type: Federal Waste Generator Description Non-Notifier: Biennial Report Cycle: Accessibility: Active Site Indicator: State District: Mailing Address: Mailing Address: Mailing City,State,Zip: Owner Name: Owner Type: Operator Name: Operator Type:	ASHLEY GROUP LLC	20011120 213-215 S ASHLEY ST ANN ARBOR, MI 48104 MIK939489498 BILL KINLEY 213-215 S ASHLEY ST ANN ARBOR, MI 48104 734-487-9640 Not reported Not repo	

Database(s)

EDR ID Number EPA ID Number

ASHLEY GROUP LLC (Continued)

Short-Term Generator Activity:	No
Importer Activity:	No
Mixed Waste Generator:	No
Transporter Activity:	No
Transfer Facility Activity:	No
Recycler Activity with Storage:	No
Small Quantity On-Site Burner Exemption:	No
Smelting Melting and Refining Furnace Exemption:	No
Underground Injection Control:	No
Off-Site Waste Receipt:	No
Universal Waste Indicator:	No
Universal Waste Destination Facility:	No
Federal Universal Waste:	No
Active Site Fed-Reg Treatment Storage and Disposal Facility:	Not reported
Active Site Converter Treatment storage and Disposal Facility:	Not reported
Active Site State-Reg Treatment Storage and Disposal Facility:	Not reported
Active Site State-Reg Handler:	
Federal Facility Indicator:	Not reported
Hazardous Secondary Material Indicator:	NN
Sub-Part K Indicator:	Not reported
Commercial TSD Indicator:	No
Treatment Storage and Disposal Type:	Not reported
2018 GPRA Permit Baseline:	Not on the Baseline
2018 GPRA Renewals Baseline:	Not on the Baseline
Permit Renewals Workload Universe:	Not reported
Permit Workload Universe:	Not reported
Permit Progress Universe:	Not reported
Post-Closure Workload Universe:	Not reported
Closure Workload Universe:	Not reported
202 GPRA Corrective Action Baseline:	No
Corrective Action Workload Universe:	No
Subject to Corrective Action Universe:	No
Non-TSDFs Where RCRA CA has Been Imposed Universe:	No
TSDFs Potentially Subject to CA Under 3004 (u)/(v) Universe:	No
TSDFs Only Subject to CA under Discretionary Auth Universe:	No
Corrective Action Priority Ranking:	No NCAPS ranking
Environmental Control Indicator:	No
Institutional Control Indicator:	No
Human Exposure Controls Indicator:	N/A
Groundwater Controls Indicator:	N/A
Operating TSDF Universe:	Not reported
Full Enforcement Universe:	Not reported
Significant Non-Complier Universe:	No
Unaddressed Significant Non-Complier Universe:	No
Addressed Significant Non-Complier Universe:	No
Significant Non-Complier With a Compliance Schedule Universe:	No
Financial Assurance Required:	Not reported
Handler Date of Last Change:	20110303
Recognized Trader-Importer:	No
Recognized Trader-Exporter:	No
Importer of Spent Lead Acid Batteries:	No
Exporter of Spent Lead Acid Batteries:	No Not reported
Recycler Activity Without Storage:	Not reported
Manifest Broker: Sub-Part P Indicator:	Not reported No

Database(s)

EDR ID Number EPA ID Number

1007101146

ASHLEY GROUP LLC (Continued)

Hazardous Waste Summary: Waste Code: Waste Description:

D001 IGNITABLE WASTE

Handler - Owner Operator: Owner/Operator Indicator: Operator Owner/Operator Name: ASHLEY GROUP LLC Legal Status: Private Date Became Current: 20011120 Date Ended Current: Not reported Not reported Owner/Operator Address: Owner/Operator City,State,Zip: Not reported Owner/Operator Telephone: Not reported Owner/Operator Telephone Ext: Not reported **Owner/Operator Fax:** Not reported Owner/Operator Email: Not reported Owner/Operator Indicator: Owner ASHLEY GROUP LLC Owner/Operator Name: Legal Status: Private Date Became Current: 20011120 Date Ended Current: Not reported Owner/Operator Address: Not reported Owner/Operator City,State,Zip: Not reported Owner/Operator Telephone: Not reported Owner/Operator Telephone Ext: Not reported **Owner/Operator Fax:** Not reported Owner/Operator Email: Not reported Historic Generators: Receive Date: 20011120 Handler Name: ASHLEY GROUP LLC Federal Waste Generator Description: Not a generator, verified Not reported State District Owner: Large Quantity Handler of Universal Waste: No Recognized Trader Importer: No Recognized Trader Exporter: No Spent Lead Acid Battery Importer: No Spent Lead Acid Battery Exporter: No Current Record: Yes Non Storage Recycler Activity: Not reported Electronic Manifest Broker: Not reported List of NAICS Codes and Descriptions: NAICS Code: 53112 LESSORS OF NONRESIDENTIAL BUILDINGS (EXCEPT MINIWAREHOUSES) NAICS Description: Facility Has Received Notices of Violations: Violations: No Violations Found **Evaluation Action Summary:** Evaluations: No Evaluations Found

TC6744442.11s Page 106

Database(s) EPA ID

EDR ID Number EPA ID Number

K38	ASHLEY AUTO SERVICE LLC		RCRA NonGen / NLR	
SSW 1/8-1/4	509 S ASHLEY ST ANN ARBOR, MI 48103		FINDS ECHO	
0.165 mi.				
869 ft.	Site 2 of 4 in cluster K			
Relative:	RCRA NonGen / NLR:			
Lower	Date Form Received by Agency: Handler Name:	ASHLEY AUTO SERVICE LLO	20120910	
Actual: 820 ft.	Handler Address:	ASHLET AUTO SERVICE LLC	509 S ASHLEY ST	
020 11.	Handler City,State,Zip:		ANN ARBOR, MI 48103	
	EPA ID:		MID016708968	
	Contact Name:		RICK LYONS	
	Contact Address:		Not reported	
	Contact City,State,Zip:		Not reported	
	Contact Telephone: Contact Fax:		734-878-1474 734-426-5532	
	Contact Email:		Not reported	
	Contact Title:		Not reported	
	EPA Region:		05	
	Land Type:		Other	
	Federal Waste Generator Description	on:	Not a generator, verified	
	Non-Notifier:		Not reported	
	Biennial Report Cycle:		Not reported	
	Accessibility: Active Site Indicator:		Not reported Not reported	
	State District Owner:		Not reported	
	State District:		Not reported	
	Mailing Address:		509 S ASHLEY ST	
	Mailing City,State,Zip:		ANN ARBOR, MI 48103	
	Owner Name:		NO ACTIVE O/OP AS NOT GENE	RATING WASTE
	Owner Type:			
	Operator Name: Operator Type:		NO ACTIVE O/OP AS NOT GENE Private	RATING WASTE
	Short-Term Generator Activity:		No	
	Importer Activity:		No	
	Mixed Waste Generator:		No	
	Transporter Activity:		No	
	Transfer Facility Activity:		No	
	Recycler Activity with Storage:		No	
	Small Quantity On-Site Burner Exen	•	No No	
	Smelting Melting and Refining Furna Underground Injection Control:	ace Exemption.	No	
	Off-Site Waste Receipt:		No	
	Universal Waste Indicator:		No	
	Universal Waste Destination Facility	r:	No	
	Federal Universal Waste:		No	
	Active Site Fed-Reg Treatment Stor		Not reported	
	Active Site Converter Treatment sto		Not reported	
	Active Site State-Reg Treatment Sto Active Site State-Reg Handler:	brage and Disposal Facility:	Not reported	
	Federal Facility Indicator:		 Not reported	
	Hazardous Secondary Material India	cator:	NN	
	Sub-Part K Indicator:		Not reported	
	Commercial TSD Indicator:		No	
	Treatment Storage and Disposal Ty	pe:	Not reported	
	2018 GPRA Permit Baseline:		Not on the Baseline	
	2018 GPRA Renewals Baseline:	o.	Not on the Baseline	
	Permit Renewals Workload Universe	σ.	Not reported	

Database(s)

EDR ID Number EPA ID Number

ASHLEY AUTO SERVICE LLC (Continued)

Permit Workload Universe:	Not reported
Permit Progress Universe:	Not reported
Post-Closure Workload Universe:	Not reported
Closure Workload Universe:	Not reported
202 GPRA Corrective Action Baseline:	No
Corrective Action Workload Universe:	No
Subject to Corrective Action Universe:	No
Non-TSDFs Where RCRA CA has Been Imposed Universe:	No
TSDFs Potentially Subject to CA Under 3004 (u)/(v) Universe:	No
TSDFs Only Subject to CA under Discretionary Auth Universe:	No
Corrective Action Priority Ranking:	No NCAPS ranking
Environmental Control Indicator:	No
Institutional Control Indicator:	No
Human Exposure Controls Indicator:	N/A
Groundwater Controls Indicator:	N/A
Operating TSDF Universe:	Not reported
Full Enforcement Universe:	Not reported
Significant Non-Complier Universe:	No
Unaddressed Significant Non-Complier Universe:	No
Addressed Significant Non-Complier Universe:	No
Significant Non-Complier With a Compliance Schedule Universe:	No
Financial Assurance Required:	Not reported
Handler Date of Last Change:	20121003
Recognized Trader-Importer:	No
Recognized Trader-Exporter:	No
Importer of Spent Lead Acid Batteries:	No
Exporter of Spent Lead Acid Batteries:	No
Recycler Activity Without Storage:	Not reported
Manifest Broker:	Not reported
Sub-Part P Indicator:	No

Hazardous Waste Summary: Waste Code: Waste Description:

D001 IGNITABLE WASTE

Handler - Owner Operator: Owner/Operator Indicator: Owner/Operator Name: Legal Status: Date Became Current: Date Ended Current: Owner/Operator Address: Owner/Operator City,State,Zip: Owner/Operator Telephone: Owner/Operator Telephone Ext: Owner/Operator Fax: Owner/Operator Email:

Owner/Operator Indicator: Owner/Operator Name: Legal Status: Date Became Current: Date Ended Current: Owner/Operator Address: Owner/Operator City,State,Zip: Operator DANIEL T LYONS TRUST #1 Private 20070209 Not reported Not reported

Operator DANIEL T LYONS TRUST #1 Private 20070209 Not reported Not reported Not reported

Database(s)

EDR ID Number EPA ID Number

ASHLEY AUTO SERVICE LLC (Continued)

Owner/Operator Telephone: Owner/Operator Telephone Ext: Owner/Operator Fax: Owner/Operator Email:

Owner/Operator Indicator: Owner/Operator Name: Legal Status: Date Became Current: Date Ended Current: Owner/Operator Address: Owner/Operator City,State,Zip: Owner/Operator Telephone: Owner/Operator Telephone Ext: Owner/Operator Fax: Owner/Operator Email:

Owner/Operator Indicator: Owner/Operator Name: Legal Status: Date Became Current: Date Ended Current: Owner/Operator Address: Owner/Operator City,State,Zip: Owner/Operator Telephone: Owner/Operator Telephone Ext: Owner/Operator Fax: Owner/Operator Email:

Owner/Operator Indicator: Owner/Operator Name: Legal Status: Date Became Current: Date Ended Current: Owner/Operator Address: Owner/Operator City,State,Zip: Owner/Operator Telephone: Owner/Operator Telephone Ext: Owner/Operator Fax: Owner/Operator Email:

Owner/Operator Indicator: Owner/Operator Name: Legal Status: Date Became Current: Date Ended Current: Owner/Operator Address: Owner/Operator City,State,Zip: Owner/Operator Telephone: Owner/Operator Telephone Ext: Owner/Operator Fax: Owner/Operator Email:

Owner/Operator Indicator: Owner/Operator Name: Legal Status: Date Became Current: Not reported Not reported Not reported Not reported

Owner DANIEL T LYONS TRUST #1 Private 20070209 Not reported Not reported

Owner DANIEL T LYONS TRUST #1 Private 20070209 Not reported Not reported

Operator DANIEL T LYONS TRUST #1 Private 20070209 Not reported Not reported

Operator NO ACTIVE O/OP AS NOT GENERATING WASTE Private 20120721 Not reported Not reported

Owner DANIEL T LYONS TRUST #1 Private 20070209

Database(s)

EDR ID Number EPA ID Number

1000282878

ASHLEY AUTO SERVICE LLC (Continued)

Date Ended Current: Owner/Operator Address: Owner/Operator City,State,Zip: Owner/Operator Telephone: Owner/Operator Telephone Ext: Owner/Operator Fax: Owner/Operator Email:

Owner/Operator Indicator: Owner/Operator Name: Legal Status: Date Became Current: Date Ended Current: Owner/Operator Address: Owner/Operator Telephone: Owner/Operator Telephone Ext: Owner/Operator Fax: Owner/Operator Email:

Owner/Operator Indicator: Owner/Operator Name: Legal Status: Date Became Current: Date Ended Current: Owner/Operator Address: Owner/Operator City,State,Zip: Owner/Operator Telephone: Owner/Operator Telephone Ext: Owner/Operator Fax: Owner/Operator Email:

Owner/Operator Indicator: Owner/Operator Name: Legal Status: Date Became Current: Date Ended Current: Owner/Operator Address: Owner/Operator City,State,Zip: Owner/Operator Telephone: Owner/Operator Telephone Ext: Owner/Operator Fax: Owner/Operator Email:

Owner/Operator Indicator: Owner/Operator Name: Legal Status: Date Became Current: Date Ended Current: Owner/Operator Address: Owner/Operator City,State,Zip: Owner/Operator Telephone: Owner/Operator Telephone Ext: Owner/Operator Fax: Owner/Operator Email:

Owner/Operator Indicator:

Not reported Not reported Not reported Not reported Not reported Not reported Owner DANIEL T LYONS TRUST #1 Private 20070209 Not reported Operator

Not reported

DANIEL T LYONS TRUST #1 Private 20070209 Not reported Not reported

Owner DANIEL T LYONS TRUST #1 Private 20070209 Not reported Not reported

Owner NO ACTIVE O/OP AS NOT GENERATING WASTE Private 20120721 Not reported Not reported

Operator

Database(s)

EDR ID Number EPA ID Number

ASHLEY AUTO SERVICE LLC (Continued)	
Owner/Operator Name:	DANIEL T LYONS TRUST #1
Legal Status:	Private
Date Became Current:	20070209
Date Ended Current:	Not reported
Owner/Operator Address:	Not reported
Owner/Operator City,State,Zip:	Not reported
Owner/Operator Telephone:	Not reported
Owner/Operator Telephone Ext:	Not reported
Owner/Operator Fax:	Not reported
Owner/Operator Email:	Not reported
Historic Generators:	
Receive Date:	19870512
Handler Name: ASHLEY AUTO SERVICE LLC	C
Federal Waste Generator Description:	Small Quantity Generator
State District Owner:	Not reported
Large Quantity Handler of Universal Waste:	No
Recognized Trader Importer:	No
Recognized Trader Exporter:	No
Spent Lead Acid Battery Importer:	No
Spent Lead Acid Battery Exporter:	No
Current Record:	No
Non Storage Recycler Activity:	Not reported
Electronic Manifest Broker:	Not reported
Receive Date:	20020819
Handler Name: ASHLEY AUTO SERVICE LLC	
Federal Waste Generator Description:	Not a generator, verified
State District Owner:	Not reported No
Large Quantity Handler of Universal Waste: Recognized Trader Importer:	No
Recognized Trader Exporter:	No
Spent Lead Acid Battery Importer:	No
Spent Lead Acid Battery Exporter:	No
Current Record:	No
Non Storage Recycler Activity:	Not reported
Electronic Manifest Broker:	Not reported
Receive Date:	20090411
Handler Name: ASHLEY AUTO SERVICE LLC	C
Federal Waste Generator Description:	Not a generator, verified
State District Owner:	Not reported
Large Quantity Handler of Universal Waste:	No
Recognized Trader Importer:	No
Recognized Trader Exporter:	No
Spent Lead Acid Battery Importer:	No
Spent Lead Acid Battery Exporter:	No
Current Record:	No
Non Storage Recycler Activity:	Not reported
Electronic Manifest Broker:	Not reported
Receive Date:	20110712
Handler Name: ASHLEY AUTO SERVICE LLC	
Federal Waste Generator Description:	Not a generator, verified
State District Owner: Large Quantity Handler of Universal Waste:	Not reported No
Recognized Trader Importer:	No
Necognized tradel importer.	

Database(s)

EDR ID Number EPA ID Number

1000282878

ASHLEY AUTO SERVICE LLC (Continued)

Recognized Trader Exporter:	No	
Spent Lead Acid Battery Importer:	No	
Spent Lead Acid Battery Exporter:	No	
Current Record:	No	
Non Storage Recycler Activity:	Not reported	
Electronic Manifest Broker:	Not reported	
Receive Date:	20120605	
Handler Name: ASHLEY AUTO SERVICE LLO		
Federal Waste Generator Description:	Not a generator, verified	
State District Owner:	Not reported	
Large Quantity Handler of Universal Waste:	No	
Recognized Trader Importer:	No	
Recognized Trader Exporter:	No	
Spent Lead Acid Battery Importer:	No	
Spent Lead Acid Battery Exporter:	No	
Current Record:	No	
Non Storage Recycler Activity:	Not reported	
Electronic Manifest Broker:	Not reported	
Receive Date:	20120910	
Handler Name: ASHLEY AUTO SERVICE LL		
Federal Waste Generator Description:	Not a generator, verified	
State District Owner:	Not reported	
Large Quantity Handler of Universal Waste:	No	
Recognized Trader Importer:	No	
Recognized Trader Exporter:	No	
Spent Lead Acid Battery Importer:	No	
Spent Lead Acid Battery Exporter:	No	
Current Record:	Yes	
Non Storage Recycler Activity:	Not reported	
Electronic Manifest Broker:	Not reported	
List of NAICS Codes and Descriptions:		
NAICS Code: 811111		
NAICS Description: GENERAL AUTOMOTIVE REPAIR		
Facility Has Received Notices of Violations:		
Violations:	No Violations Found	
Evaluation Action Summary:		
Evaluations:	No Evaluations Found	
FINDS:		
Registry ID: 110001844443		
Click Here:		
Environmental Interest/Information System:		
RCRAInfo is a national information s	system that supports the Resource	
Conservation and Recovery Act (RC		
events and activities related to facilities that generate, transport,		
	dous waste. RCRAInfo allows RCRA	
program staff to track the notification, permit, compliance, and		

corrective action activities required under RCRA.

Database(s)

EDR ID Number **EPA ID Number**

ASHLEY AUTO SERVICE LLC (Continued)

Click this hyperlink while viewing on your computer to access additional FINDS: detail in the EDR Site Report.

ECHO: Envid: Registry ID: DFR URL: Name: Address: City,State,Zip:

1000282878 110001844443 http://echo.epa.gov/detailed-facility-report?fid=110001844443 ASHLEY AUTO SERVICE LLC 509 S ASHLEY ST ANN ARBOR, MI 48103

FATON CORP - ANN ARBOR M20

W39	EATON CORP - ANN ARBOR
WNW	315 S FIRST & 311 S SECOND STS
1/8-1/4	ANN ARBOR CITY, MI 48103
0.167 mi.	
882 ft.	Site 1 of 4 in cluster M
Relative:	BEA:
Lower	Name:
LOWEI	INAILIE.

Actual: 818 ft.

Name: Address: City,State,Zip: Secondary Address: **BEA Number:** District: Date Received: Submitter Name: Petition Determination: Petition Disclosure: Category: Determination 20107A: Reviewer: **Division Assigned:** Location ID: Submittal Type: Submittal Number: **Approval Status:** Workflow Status: Date Submitted: Date Completed: Township: Work Unit: Comments: Organization: Contact: Contact Type: Name: Address: City,State,Zip: Secondary Address: **BEA Number:** District: Date Received: Submitter Name: Petition Determination: Petition Disclosure: Category:

EATON CORP - ANN ARBOR 315 S FIRST & 311 S SECOND STS ANN ARBOR CITY, MI 48103 Not reported 635 Jackson 06/27/2005 Liberty Lofts Condominium Assoc No Request 0 Ν No Request katkov ERD Not reported 315 S FIRST & 311 S SECOND STS ANN ARBOR CITY, MI 48106 Not reported 576 Jackson 09/29/2004 Morningside Ann Arbor LLC Affirmed 1 Ν

1000282878

BEA S106676484 N/A

Database(s) EPA

EDR ID Number EPA ID Number

S106676484

EATON CORP - ANN ARBOR (Continued)

Determination 20107A: Reviewer: Division Assigned: Location ID: Submittal Type: Submittal Number: Approval Status: Workflow Status: Date Submitted: Date Completed: Township: Work Unit: Comments: Organization: Contact: Contact Type:

BUDGET RENT A CAR

ANN ARBOR, MI 48104

200 S ASHLEY ST

Affirmed katkov ERD Not reported Not reported

L40 NNW

1/8-1/4

0.167 mi. 884 ft.

Site 2 of 6 in cluster L BEA: **Relative:** Lower Name: Address: Actual: City,State,Zip: 830 ft. Secondary Address: BEA Number: District: Date Received: Submitter Name: Petition Determination: Petition Disclosure: Category: Determination 20107A: Reviewer: Division Assigned: Location ID: Submittal Type: Submittal Number: Approval Status: Workflow Status:

Not reported 200 S ASHLEY ANN ARBOR CITY, MI 48104 Not reported 803 Jackson 03/01/2007 **Tierra Equities** Affirmed Ν Affirmed katkov ERD Not reported Not reported

WDS:

Name: Address: City,State,Zip: Site Id:

Date Submitted:

Date Completed:

Township:

Work Unit:

Comments: Organization:

Contact Type:

Contact:

BUDGET RENT A CAR 200 S ASHLEY ST ANN ARBOR, MI 48104 MIG000019366 BEA S108414364 WDS N/A

Map ID	
Direction	
Distance	
Elevation	Site

Database(s)

EDR ID Number EPA ID Number

	BUDGET RENT A CAR (Contin WMD Id: Site Specific Name: Mailing Address: Mailing City/State/Zip: Mailing County:	Aued) S108414364 453592 BUDGET RENT A CAR 200 S ASHLEY ST 48104 WASHTENAW
L41 NNW 1/8-1/4 0.167 mi. 884 ft.	200 S ASHLEY 200 S ASHLEY WASHTENAW (County), MI 48 Site 3 of 6 in cluster L	BEA S127499071 N/A
Relative: Lower	BEA:	
Actual: 830 ft.	Name: Address: City,State,Zip: Secondary Address: BEA Number: District: Date Received: Submitter Name: Petition Determination: Petition Disclosure: Category: Determination 20107A: Reviewer: Division Assigned: Location ID: Submittal Type: Submittal Type: Submittal Number: Approval Status: Workflow Status: Date Submitted: Date Completed: Township: Work Unit: Comments: Organization: Contact: Contact Type:	200 S ASHLEY 200 S ASHLEY MI 48104 Not reported Not reported 03/01/2007 Not reported Not reported Not reported Not reported Not reported Not reported Not reported 81000705 Baseline Environmental Assessment P20070803JK RRD Received Submitted 2007-03-01 15:55:48 Not reported Ann Arbor City Jackson RECORD MANAGER Category A1 (Associated ID #s like ITS and Site ID go here.) REVIEW CONCLUSION: BEA is entirely of previously identified concerns, and concerns have already been dealt with appropriately. Closed UST site, the only contamination found at the property consisted of PNAs in a few spots, not significantly above criteria. FURTHER ASSESSMENT, NOTIFICATION, AND/OR MITIGATION ACTION TO BE TAKEN: (any other information is entered here) Notification provided to: Tierra Equities Gui Ponce de Leon Submitter Contact

EDR ID Number Database(s) EPA ID Number

L42 **200 SOUTH ASHLEY STREET US BROWNFIELDS** 1010353140 NNW 200 SOUTH ASHLEY STREET FINDS N/A 1/8-1/4 ANN ARBOR, MI 48104 0.167 mi. 884 ft. Site 4 of 6 in cluster L US BROWNFIELDS: Relative: Lower 200 SOUTH ASHLEY STREET Name: 200 SOUTH ASHLEY STREET Address: Actual: City,State,Zip: ANN ARBOR, MI 48104 830 ft. Recipient Name: Washtenaw County Grant Type: Assessment 09-09-29-146-006 Property Number: Parcel size: .1 42.28064 Latitude: Longitude: -83.74931 HCM Label: Address Matching-House Number Map Scale: 1:24,000 Point of Reference: Center of a Facility or Station Former Use: Main use as a gasoline station and car rental business Highlights: Datum: North American Datum of 1983 Acres Property ID: 21901 IC Data Access: Start Date: Redev Completition Date: _ Completed Date: Acres Cleaned Up: **Cleanup Funding:** Cleanup Funding Source: Assessment Funding: 5650 Assessment Funding Source: EPA Redevelopment Funding: Redev. Funding Source: Redev. Funding Entity Name: Redevelopment Start Date: Assessment Funding Entity: US EPA - Brownfields Assessment Cooperative Agreement Cleanup Funding Entity: Grant Type: Petroleum Accomplishment Type: Phase II Environmental Assessment Accomplishment Count: Ν Cooperative Agreement Number: 96583901 04/26/2006 Start Date: Ownership Entity: Private Completion Date: 05/22/2006 Current Owner: Gui Ponce de Leon Did Owner Change: N Cleanup Required: Υ Video Available: Ν Photo Available: Y Institutional Controls Required: U IC Category Proprietary Controls: -IC Cat. Info. Devices: _ IC Cat. Gov. Controls: -IC Cat. Enforcement Permit Tools: -IC in place date: IC in place: U State/tribal program date: -State/tribal program ID: State/tribal NFA date:

Database(s)

EDR ID Number EPA ID Number

200 SOUTH ASHLEY STREET (Continued)

Air cleaned: Asbestos found: Asbestos cleaned: Controled substance found: Controled substance cleaned: Drinking water affected: Drinking water cleaned: Groundwater affected: Groundwater cleaned: Lead contaminant found: Lead cleaned up: No media affected: Not reported Unknown media affected: Other cleaned up: Other metals found: Other metals cleaned: . Other contaminants found: Other contams found description: PAHs found: PAHs cleaned up: PCBs found: PCBs cleaned up: Petro products found: Y Petro products cleaned: Υ Sediments found: Sediments cleaned: Soil affected: Y Soil cleaned up: Υ Surface water cleaned: VOCs found: VOCs cleaned: Cleanup other description: Num. of cleanup and re-dev. jobs: Past use greenspace acreage: Past use residential acreage: Surface Water: Past use commercial acreage: .1 Past use industrial acreage: Future use greenspace acreage: Future use residential acreage: Future use commercial acreage: Future use industrial acreage: Superfund Fed. landowner flag: Arsenic cleaned up: Cadmium cleaned up: Chromium cleaned up: Copper cleaned up: Iron cleaned up: mercury cleaned up: Nickel Cleaned Up: No clean up: Pesticides cleaned up: Selenium cleaned up: SVOCs cleaned up: Unknown clean up: Arsenic contaminant found: Cadmium contaminant found:

Database(s)

EDR ID Number EPA ID Number

SOUTH ASHLEY STREET (Continued)	1010353140
Chromium contaminant found:	-
Copper contaminant found:	-
Iron contaminant found:	-
Mercury contaminant found:	-
Nickel contaminant found:	-
No contaminant found:	-
Pesticides contaminant found:	-
Selenium contaminant found:	-
SVOCs contaminant found:	
Unknown contaminant found:	-
Future Use: Multistory	-
Media affected Bluiding Material:	
Media affected indoor air:	-
Building material media cleaned up:	-
Indoor air media cleaned up:	-
Unknown media cleaned up:	-
Past Use: Multistory	Not reported
Property Description:	Main use as a gasoline station and car rental business
Below Poverty Number:	3542
Below Poverty Percent:	45.29
Meidan Income:	8025
Meidan Income Number:	4606
Meidan Income Percent:	58.9
Vacant Housing Number:	444
Vacant Housing Percent:	10.63
Unemployed Number:	334
Unemployed Percent:	4.27
Name:	200 SOUTH ASHLEY STREET
Address:	200 SOUTH ASHLEY STREET
City,State,Zip:	ANN ARBOR, MI 48104
Recipient Name:	Washtenaw County
Grant Type:	Assessment
Property Number:	09-09-29-146-006
Parcel size:	.1
Latitude:	42.28064
Longitude:	-83.74931
HCM Label:	Address Matching-House Number
Map Scale:	1:24,000
Point of Reference:	Center of a Facility or Station
Highlights:	Former Use: Main use as a gasoline station and car rental business
Datum:	North American Datum of 1983
Acres Property ID:	21901
IC Data Access:	-
Start Date:	-
Redev Completition Date:	·
Completed Date:	-
Acres Cleaned Up:	-
Cleanup Funding:	-
Cleanup Funding Source:	-
Assessment Funding:	1500 EDA
Assessment Funding Source:	EPA
Redevelopment Funding:	-
Redev. Funding Source:	
Redev. Funding Entity Name: Redevelopment Start Date:	
Assessment Funding Entity:	- US EPA - Brownfields Assessment Cooperative Agreement
Assessment runuing Littity.	oo Er A - brownieus Assessment oooperative Ayreement

200 SOUTH ASHLEY STREET (Continued)

Database(s)

EDR ID Number EPA ID Number

200 SOUTH ASHLEY STREET (Continued)

Cleanup Funding Entity: Grant Type: Petroleum Accomplishment Type: Phase I Environmental Assessment Accomplishment Count: Y Cooperative Agreement Number: 96583901 Start Date: 03/01/2003 Ownership Entity: Private Completion Date: 03/30/2006 Current Owner: Gui Ponce de Leon Did Owner Change: Ν Cleanup Required: Υ Video Available: Ν Photo Available: Υ Institutional Controls Required: U IC Category Proprietary Controls: _ IC Cat. Info. Devices: -IC Cat. Gov. Controls: IC Cat. Enforcement Permit Tools: IC in place date: U IC in place: State/tribal program date: -State/tribal program ID: State/tribal NFA date: Air cleaned: Asbestos found: Asbestos cleaned: Controled substance found: Controled substance cleaned: Drinking water affected: Drinking water cleaned: Groundwater affected: Groundwater cleaned: Lead contaminant found: Lead cleaned up: No media affected: Not reported Unknown media affected: Other cleaned up: Other metals found: Other metals cleaned: Other contaminants found: Other contams found description: PAHs found: PAHs cleaned up: PCBs found: PCBs cleaned up: Petro products found: Υ Petro products cleaned: Y Sediments found: Sediments cleaned: -Soil affected: Υ Soil cleaned up: Υ Surface water cleaned: VOCs found: VOCs cleaned: Cleanup other description: Num. of cleanup and re-dev. jobs: Past use greenspace acreage:

09-09-29-146-006

Database(s)

EDR ID Number EPA ID Number

SOUTH ASHLEY STREET (Continued)	
Past use residential acreage:	-
Surface Water:	-
Past use commercial acreage:	.1
Past use industrial acreage:	-
Future use greenspace acreage:	-
Future use residential acreage:	-
Future use commercial acreage:	-
Future use industrial acreage:	-
Superfund Fed. landowner flag:	-
Arsenic cleaned up:	-
Cadmium cleaned up:	-
Chromium cleaned up:	-
Copper cleaned up:	-
Iron cleaned up:	-
mercury cleaned up:	-
Nickel Cleaned Up:	-
No clean up:	-
Pesticides cleaned up:	-
Selenium cleaned up:	-
SVOCs cleaned up:	-
Unknown clean up:	-
Arsenic contaminant found:	-
Cadmium contaminant found:	-
Chromium contaminant found:	-
Copper contaminant found:	-
Iron contaminant found:	-
Mercury contaminant found:	-
Nickel contaminant found:	-
No contaminant found:	-
Pesticides contaminant found:	-
Selenium contaminant found:	-
SVOCs contaminant found:	-
Unknown contaminant found:	-
Future Use: Multistory	-
Media affected Bluiding Material:	-
Media affected indoor air:	-
Building material media cleaned up:	-
Indoor air media cleaned up:	-
Unknown media cleaned up: Past Use: Multistory	- Not reported
Property Description:	Not reported Main use as a gasoline station and car rental business
Below Poverty Number:	3542
Below Poverty Percent:	45.29
Meidan Income:	8025
Meidan Income Number:	4606
Meidan Income Percent:	58.9
Vacant Housing Number:	444
Vacant Housing Percent:	10.63
Unemployed Number:	334
Unemployed Percent:	4.27
Name:	200 SOUTH ASHLEY STREET
Address:	200 SOUTH ASHLEY STREET
City,State,Zip:	ANN ARBOR, MI 48104
Recipient Name:	Washtenaw County
Grant Type:	Assessment
Property Number:	09-09-29-146-006

Property Number:

Database(s) EF

EDR ID Number EPA ID Number

200 SOUTH ASHLEY STREET (Continued)

SOUTH ASHLET STREET (Continued)	10103
Parcel size:	.1
Latitude:	42.28064
Longitude:	-83.74931
HCM Label:	Address Matching-House Number
Map Scale:	1:24,000
Point of Reference:	Center of a Facility or Station
Highlights:	Former Use: Main use as a gasoline station and car rental business
Datum:	North American Datum of 1983
Acres Property ID:	21901
IC Data Access:	-
Start Date:	-
Redev Completition Date:	-
Completed Date:	-
Acres Cleaned Up:	-
Cleanup Funding:	-
Cleanup Funding Source:	-
Assessment Funding:	1500
Assessment Funding Source:	EPA
Redevelopment Funding:	-
Redev. Funding Source:	-
Redev. Funding Entity Name:	-
Redevelopment Start Date:	-
Assessment Funding Entity:	US EPA - Brownfields Assessment Cooperative Agreement
Cleanup Funding Entity:	-
Grant Type:	Petroleum
Accomplishment Type:	Phase I Environmental Assessment
Accomplishment Count:	Y
Cooperative Agreement Number:	96583901
Start Date:	03/01/2003
Ownership Entity:	Private
Completion Date:	03/30/2006
Current Owner:	Gui Ponce de Leon
Did Owner Change:	Ν
Cleanup Required:	Y
Video Available:	N
Photo Available:	Y
Institutional Controls Required:	U
IC Category Proprietary Controls:	-
IC Cat. Info. Devices:	-
IC Cat. Gov. Controls:	-
IC Cat. Enforcement Permit Tools:	-
IC in place date:	-
IC in place:	U
State/tribal program date:	-
State/tribal program ID:	-
State/tribal NFA date:	-
Air cleaned:	-
Asbestos found:	-
Asbestos cleaned:	-
Controled substance found:	-
Controled substance cleaned:	-
Drinking water affected:	-
Drinking water cleaned:	-
Groundwater affected:	-
Groundwater cleaned:	-
Lead contaminant found:	-
Lead cleaned up:	-

Database(s)

EDR ID Number EPA ID Number

Soonnasheen shkeen (continued)	
No media affected:	Not reported
Unknown media affected:	
Other cleaned up:	-
Other metals found:	-
Other metals cleaned:	-
Other contaminants found:	_
Other contams found description:	_
PAHs found:	_
PAHs cleaned up:	
PCBs found:	-
PCBs cleaned up:	-
•	Y
Petro products found:	r Y
Petro products cleaned:	Ŷ
Sediments found:	-
Sediments cleaned:	-
Soil affected:	Y
Soil cleaned up:	Y
Surface water cleaned:	-
VOCs found:	-
VOCs cleaned:	-
Cleanup other description:	-
Num. of cleanup and re-dev. jobs:	-
Past use greenspace acreage:	-
Past use residential acreage:	-
Surface Water:	-
Past use commercial acreage:	.1
Past use industrial acreage:	-
Future use greenspace acreage:	-
Future use residential acreage:	-
Future use commercial acreage:	-
Future use industrial acreage:	-
Superfund Fed. landowner flag:	-
Arsenic cleaned up:	-
Cadmium cleaned up:	-
Chromium cleaned up:	-
Copper cleaned up:	-
Iron cleaned up:	-
mercury cleaned up:	-
Nickel Cleaned Up:	-
No clean up:	-
Pesticides cleaned up:	-
Selenium cleaned up:	-
SVOCs cleaned up:	-
Unknown clean up:	-
Arsenic contaminant found:	-
Cadmium contaminant found:	-
Chromium contaminant found:	-
Copper contaminant found:	-
Iron contaminant found:	-
Mercury contaminant found:	-
Nickel contaminant found:	-
No contaminant found:	-
Pesticides contaminant found:	-
Selenium contaminant found:	-
SVOCs contaminant found:	-
Unknown contaminant found:	-
Future Use: Multistory	-

Map ID Direction Distance Elevation Site

MAP FINDINGS

Database(s)

EDR ID Number EPA ID Number

1010353140

200 SOUTH ASHLEY STREET (Continued)

Media affected Bluiding Material: Media affected indoor air: Building material media cleaned up: Indoor air media cleaned up: Unknown media cleaned up: Past Use: Multistory Property Description: Below Poverty Number: Below Poverty Percent: Meidan Income: Meidan Income Number: Meidan Income Percent: Vacant Housing Number: Vacant Housing Percent: Unemployed Number: **Unemployed Percent:** Name: Address: City,State,Zip: Recipient Name: Grant Type: Property Number: Parcel size: Latitude: Longitude: HCM Label: Map Scale: Point of Reference: Highlights: Datum: Acres Property ID: IC Data Access: Start Date: Redev Completition Date: Completed Date: Acres Cleaned Up: **Cleanup Funding:** Cleanup Funding Source: Assessment Funding: Assessment Funding Source: Redevelopment Funding: Redev. Funding Source: Redev. Funding Entity Name: Redevelopment Start Date: Assessment Funding Entity: **Cleanup Funding Entity:** Grant Type: Accomplishment Type: Accomplishment Count: Cooperative Agreement Number: Start Date: Ownership Entity: Completion Date: Current Owner: Did Owner Change: **Cleanup Required:**

Not reported Main use as a gasoline station and car rental business 3542 45.29 8025 4606 58.9 444 10.63 334 4.27 200 SOUTH ASHLEY STREET 200 SOUTH ASHLEY STREET ANN ARBOR, MI 48104 Washtenaw County Assessment 09-09-29-146-006 .1 42.28064 -83.74931 Address Matching-House Number 1:24,000 Center of a Facility or Station Former Use: Main use as a gasoline station and car rental business North American Datum of 1983 21901 --1500 EPA -US EPA - Brownfields Assessment Cooperative Agreement Petroleum Phase I Environmental Assessment 96583901 03/01/2003 Private 03/30/2006 Gui Ponce de Leon Ν Y

Database(s)

EDR ID Number EPA ID Number

200 SOUTH ASHLEY STREET (Continued)

Soom ASHEET STREET (Continued)	
Video Available:	Ν
Photo Available:	Y
Institutional Controls Required:	U
IC Category Proprietary Controls:	-
IC Cat. Info. Devices:	-
IC Cat. Gov. Controls:	-
IC Cat. Enforcement Permit Tools:	-
IC in place date:	-
IC in place:	U
State/tribal program date:	-
State/tribal program ID:	-
State/tribal NFA date:	-
Air cleaned:	-
Asbestos found:	-
Asbestos cleaned:	-
Controled substance found:	-
Controled substance cleaned:	-
Drinking water affected:	-
Drinking water cleaned:	-
Groundwater affected:	-
Groundwater cleaned:	-
Lead contaminant found:	-
Lead cleaned up:	-
No media affected:	Not reported
Unknown media affected:	-
Other cleaned up:	-
Other metals found:	-
Other metals cleaned:	-
Other contaminants found:	-
Other contams found description:	-
PAHs found:	-
PAHs cleaned up:	-
PCBs found:	-
PCBs cleaned up:	-
Petro products found:	Y
Petro products cleaned:	Y
Sediments found:	-
Sediments cleaned:	-
Soil affected:	Υ
Soil cleaned up:	Y
Surface water cleaned:	-
VOCs found:	-
VOCs cleaned:	-
Cleanup other description:	-
Num. of cleanup and re-dev. jobs:	-
Past use greenspace acreage:	-
Past use residential acreage:	-
Surface Water:	-
Past use commercial acreage:	.1
Past use industrial acreage:	-
Future use greenspace acreage:	-
Future use residential acreage:	-
Future use commercial acreage:	-
Future use industrial acreage:	-
Superfund Fed. landowner flag:	-
Arsenic cleaned up:	-
Cadmium cleaned up:	-

Database(s)

EDR ID Number EPA ID Number

200 SOUTH ASHLEY STREET (Continued)

Chromium cleaned up: Copper cleaned up: Iron cleaned up: mercury cleaned up: Nickel Cleaned Up: No clean up: Pesticides cleaned up: Selenium cleaned up: SVOCs cleaned up: Unknown clean up: Arsenic contaminant found: Cadmium contaminant found: Chromium contaminant found: Copper contaminant found: Iron contaminant found: Mercury contaminant found: Nickel contaminant found: No contaminant found: Pesticides contaminant found: Selenium contaminant found: SVOCs contaminant found: Unknown contaminant found: Future Use: Multistory Media affected Bluiding Material: Media affected indoor air: Building material media cleaned up: Indoor air media cleaned up: Unknown media cleaned up: Past Use: Multistory Not reported Property Description: Main use as a gasoline station and car rental business Below Poverty Number: 3542 Below Poverty Percent: 45.29 Meidan Income: 8025 Meidan Income Number: 4606 58.9 Meidan Income Percent: Vacant Housing Number: 444 Vacant Housing Percent: 10.63 Unemployed Number: 334 **Unemployed Percent:** 4.27 200 SOUTH ASHLEY STREET Name: Address: 200 SOUTH ASHLEY STREET City,State,Zip: ANN ARBOR, MI 48104 Recipient Name: Washtenaw County Grant Type: Assessment Property Number: 09-09-29-146-006 Parcel size: .1 Latitude: 42.28064 Longitude: -83.74931 HCM Label: Address Matching-House Number Map Scale: 1:24,000 Point of Reference: Center of a Facility or Station Former Use: Main use as a gasoline station and car rental business Highlights: Datum: North American Datum of 1983 Acres Property ID: 21901 IC Data Access: Start Date:

Database(s)

EDR ID Number EPA ID Number

200	SOUTH ASHLEY STREET (Continued)		1
	Redev Completition Date:	_	
	Completed Date:	-	
	Acres Cleaned Up:	-	
	Cleanup Funding:	-	
	Cleanup Funding Source:	-	
	Assessment Funding:	1500	
	Assessment Funding Source:	EPA	
	Redevelopment Funding:	-	
	Redev. Funding Source:	-	
	Redev. Funding Entity Name:		
	Redevelopment Start Date:		
	Assessment Funding Entity:	US EPA - Brownfields Assessment Cooperative Agreement	
	Cleanup Funding Entity:	-	
	Grant Type:	Petroleum	
	Accomplishment Type:	Phase I Environmental Assessment	
	Accomplishment Count:	Y	
	Cooperative Agreement Number:	96583901	
	Start Date:	03/01/2003	
	Ownership Entity:	Private	
	Completion Date:	03/30/2006	
	Current Owner:	Gui Ponce de Leon	
	Did Owner Change:	N	
	Cleanup Required:	Y	
	Video Available:	N	
	Photo Available:	Y	
	Institutional Controls Required:	U	
	IC Category Proprietary Controls:	-	
	IC Cat. Info. Devices:	-	
	IC Cat. Gov. Controls:	-	
	IC Cat. Enforcement Permit Tools:	-	
	IC in place date:	-	
	IC in place:	U	
	State/tribal program date:	-	
	State/tribal program ID: State/tribal NFA date:	-	
	Air cleaned:	-	
	All cleaned. Asbestos found:		
	Asbestos iound: Asbestos cleaned:		
	Controled substance found:		
	Controled substance cleaned:		
	Drinking water affected:		
	Drinking water cleaned:	_	
	Groundwater affected:	-	
	Groundwater cleaned:	-	
	Lead contaminant found:	-	
	Lead cleaned up:	-	
	No media affected:	Not reported	
	Unknown media affected:	- '	
	Other cleaned up:	-	
	Other metals found:	-	
	Other metals cleaned:	-	
	Other contaminants found:	-	
	Other contams found description:	-	
	PAHs found:	-	
	PAHs cleaned up:	-	
	PCBs found:	-	
	PCBs cleaned up:	-	

Database(s)

EDR ID Number EPA ID Number

200	SOUTH ASHLET STREET (Continued)	
	Petro products found:	Y
	Petro products cleaned:	Y
	Sediments found:	-
	Sediments cleaned:	-
	Soil affected:	Y
	Soil cleaned up:	Y
	Surface water cleaned:	-
	VOCs found:	-
	VOCs cleaned:	-
	Cleanup other description:	-
	Num. of cleanup and re-dev. jobs:	-
	Past use greenspace acreage:	-
	Past use residential acreage:	-
	Surface Water:	-
	Past use commercial acreage:	.1
	Past use industrial acreage:	-
	Future use greenspace acreage:	-
	Future use residential acreage:	-
	Future use commercial acreage:	-
	Future use industrial acreage:	-
	Superfund Fed. landowner flag:	-
	Arsenic cleaned up:	-
	Cadmium cleaned up:	-
	Chromium cleaned up:	-
	Copper cleaned up:	-
	Iron cleaned up:	-
	mercury cleaned up:	-
	Nickel Cleaned Up:	-
	No clean up:	-
	Pesticides cleaned up:	-
	Selenium cleaned up:	-
	SVOCs cleaned up:	-
	Unknown clean up:	-
	Arsenic contaminant found:	-
	Cadmium contaminant found:	-
	Chromium contaminant found:	-
	Copper contaminant found:	-
	Iron contaminant found:	-
	Mercury contaminant found:	-
	Nickel contaminant found:	-
	No contaminant found:	-
	Pesticides contaminant found:	-
	Selenium contaminant found:	-
	SVOCs contaminant found:	-
	Unknown contaminant found:	-
	Future Use: Multistory	-
	Media affected Bluiding Material:	-
	Media affected indoor air: Building material media cleaned up:	-
	5	-
	Indoor air media cleaned up:	-
	Unknown media cleaned up: Past Use: Multistory	- Not reported
	,	Not reported
	Property Description: Below Poverty Number:	Main use as a gasoline station and 3542
	Below Poverty Number: Below Poverty Percent:	3542 45.29
	Meidan Income:	45.29 8025
	Meidan Income Number:	4606
		-000

1010353140

car rental business

58.9

Database(s)

EDR ID Number EPA ID Number

1010353140

200 SOUTH ASHLEY STREET (Continued)

Meidan Income Percent:

Vacant Housing Number:

Vacant Housing Percent:

Unemployed Number:

Unemployed Percent:

Name: Address:

City,State,Zip:

Grant Type:

Parcel size:

Latitude:

Longitude:

HCM Label:

Map Scale:

Highlights:

Datum:

Recipient Name:

Property Number:

Point of Reference:

Acres Property ID:

Redev Completition Date: Completed Date: Acres Cleaned Up:

Assessment Funding Source:

Redevelopment Funding: Redev. Funding Source: Redev. Funding Entity Name: Redevelopment Start Date: Assessment Funding Entity:

Cleanup Funding Entity:

Accomplishment Type:

Accomplishment Count:

Cooperative Agreement Number:

Institutional Controls Required:

IC Category Proprietary Controls:

IC Cat. Enforcement Permit Tools:

Grant Type:

Start Date:

Ownership Entity:

Completion Date: Current Owner:

Did Owner Change:

Cleanup Required:

IC Cat. Info. Devices:

IC Cat. Gov. Controls:

State/tribal program date:

State/tribal program ID:

Video Available:

Photo Available:

IC in place date:

IC in place:

IC Data Access: Start Date:

Cleanup Funding: Cleanup Funding Source: Assessment Funding:

444 10.63 334 4.27 200 SOUTH ASHLEY STREET 200 SOUTH ASHLEY STREET ANN ARBOR, MI 48104 Washtenaw County Assessment 09-09-29-146-006 .1 42.28064 -83.74931 Address Matching-House Number 1:24.000 Center of a Facility or Station Former Use: Main use as a gasoline station and car rental business North American Datum of 1983 21901 -5650 PMA

-Private/Other Funding

Ν

Y

U

-

-

_

-

U

-

Petroleum Phase II Environmental Assessment N 96583901 04/26/2006 Private 05/22/2006 Gui Ponce de Leon N Y

Database(s)

EDR ID Number EPA ID Number

SOUTH ASHLEY STREET (Continued)	
State/tribal NFA date:	-
Air cleaned:	-
Asbestos found:	-
Asbestos cleaned:	-
Controled substance found:	-
Controled substance cleaned:	-
Drinking water affected:	-
Drinking water cleaned:	-
Groundwater affected:	-
Groundwater cleaned:	-
Lead contaminant found:	-
Lead cleaned up:	-
No media affected:	Not reported
Unknown media affected:	-
Other cleaned up:	-
Other metals found:	-
Other metals cleaned:	-
Other contaminants found:	-
Other contams found description:	-
PAHs found:	-
PAHs cleaned up:	-
PCBs found:	-
PCBs cleaned up:	-
Petro products found:	Y
Petro products cleaned:	Y
Sediments found:	-
Sediments cleaned:	-
Soil affected:	Y
Soil cleaned up:	Y
Surface water cleaned:	-
VOCs found:	-
VOCs cleaned:	-
Cleanup other description:	-
Num. of cleanup and re-dev. jobs:	-
Past use greenspace acreage: Past use residential acreage:	-
Surface Water:	-
Past use commercial acreage:	.1
Past use industrial acreage:	.1
Future use greenspace acreage:	-
Future use residential acreage:	_
Future use commercial acreage:	_
Future use industrial acreage:	-
Superfund Fed. landowner flag:	-
Arsenic cleaned up:	-
Cadmium cleaned up:	-
Chromium cleaned up:	-
Copper cleaned up:	-
Iron cleaned up:	-
mercury cleaned up:	-
Nickel Cleaned Up:	-
No clean up:	-
Pesticides cleaned up:	-
Selenium cleaned up:	-
SVOCs cleaned up:	-
Unknown clean up:	-
Arsenic contaminant found:	-

Database(s)

EDR ID Number EPA ID Number

SOUTH ASHLEY STREET (Continued)	1010353140
Cadmium contaminant found:	-
Chromium contaminant found:	-
Copper contaminant found:	-
Iron contaminant found:	-
Mercury contaminant found:	-
Nickel contaminant found:	
No contaminant found:	-
Pesticides contaminant found:	-
Selenium contaminant found:	-
SVOCs contaminant found:	-
Unknown contaminant found:	-
Future Use: Multistory	-
Media affected Bluiding Material:	
Media affected indoor air:	-
Building material media cleaned up:	-
Indoor air media cleaned up:	-
Unknown media cleaned up:	-
Past Use: Multistory	Not reported
Property Description:	Main use as a gasoline station and car rental business
Below Poverty Number:	3542
Below Poverty Percent: Meidan Income:	45.29
Meidan Income Number:	8025 4606
Meidan Income Percent:	58.9
Vacant Housing Number:	444
Vacant Housing Percent:	10.63
Unemployed Number:	334
Unemployed Percent:	4.27
Name:	200 SOUTH ASHLEY STREET
Address:	200 SOUTH ASHLEY STREET
City,State,Zip:	ANN ARBOR, MI 48104
Recipient Name: Grant Type:	Washtenaw County Assessment
Property Number:	09-09-29-146-006
Parcel size:	.1
Latitude:	42.28064
Longitude:	-83.74931
HCM Label:	Address Matching-House Number
Map Scale:	1:24,000
Point of Reference:	Center of a Facility or Station
Highlights:	Former Use: Main use as a gasoline station and car rental business
Datum:	North American Datum of 1983
Acres Property ID:	21901
IC Data Access:	-
Start Date:	-
Redev Completition Date:	·
Completed Date:	•
Acres Cleaned Up:	·
Cleanup Funding:	-
Cleanup Funding Source:	-
Assessment Funding:	5650 DMA
Assessment Funding Source: Redevelopment Funding:	РМА
Redevelopment Funding: Redev. Funding Source:	
Redev. Funding Source. Redev. Funding Entity Name:	_
Redevelopment Start Date:	_
to a voio priorit otart Dato.	

Database(s)

EDR ID Number **EPA ID Number**

1010353140

200 SOUTH ASHLEY STREET (Continued)

Assessment Funding Entity: Cleanup Funding Entity: Grant Type: Accomplishment Type: Accomplishment Count: Ν Cooperative Agreement Number: Start Date: Ownership Entity: Completion Date: Current Owner: Gui Ponce de Leon Did Owner Change: N Cleanup Required: Y Video Available: Ν Photo Available: Υ Institutional Controls Required: U IC Category Proprietary Controls: -IC Cat. Info. Devices: IC Cat. Gov. Controls: IC Cat. Enforcement Permit Tools: IC in place date: IC in place: U State/tribal program date: -State/tribal program ID: State/tribal NFA date: Air cleaned: Asbestos found: Asbestos cleaned: Controled substance found: Controled substance cleaned: Drinking water affected: Drinking water cleaned: Groundwater affected: Groundwater cleaned: Lead contaminant found: Lead cleaned up: No media affected: Not reported Unknown media affected: Other cleaned up: Other metals found: Other metals cleaned: Other contaminants found: Other contams found description: PAHs found: PAHs cleaned up: PCBs found: PCBs cleaned up: Petro products found: Y Petro products cleaned: Y Sediments found: Sediments cleaned: Soil affected: Υ Soil cleaned up: Υ Surface water cleaned: VOCs found: VOCs cleaned: Cleanup other description: Num. of cleanup and re-dev. jobs:

Private/Other Funding Petroleum Phase II Environmental Assessment 96583901 04/26/2006 Private 05/22/2006

Database(s)

EDR ID Number EPA ID Number

200 SOUTH ASHLEY STREET (Continued)

· · · · ·	
Past use greenspace acreage:	-
Past use residential acreage:	-
Surface Water:	-
Past use commercial acreage:	.1
Past use industrial acreage:	-
Future use greenspace acreage:	-
Future use residential acreage:	-
Future use commercial acreage:	-
Future use industrial acreage:	-
Superfund Fed. landowner flag:	-
Arsenic cleaned up:	-
Cadmium cleaned up:	-
Chromium cleaned up:	-
Copper cleaned up:	-
Iron cleaned up:	-
mercury cleaned up:	-
Nickel Cleaned Up:	-
No clean up:	-
Pesticides cleaned up:	-
Selenium cleaned up:	-
SVOCs cleaned up:	-
Unknown clean up:	-
Arsenic contaminant found:	-
Cadmium contaminant found:	-
Chromium contaminant found:	-
Copper contaminant found:	-
Iron contaminant found:	-
Mercury contaminant found:	-
Nickel contaminant found:	-
No contaminant found:	-
Pesticides contaminant found:	-
Selenium contaminant found:	-
SVOCs contaminant found:	-
Unknown contaminant found:	-
Future Use: Multistory	-
Media affected Bluiding Material:	-
Media affected indoor air:	-
Building material media cleaned up:	-
Indoor air media cleaned up:	-
Unknown media cleaned up:	-
Past Use: Multistory	Not reported
Property Description:	Main use as a gasoline station and car rental business
Below Poverty Number:	3542
Below Poverty Percent:	45.29
Meidan Income:	8025
Meidan Income Number:	4606
Meidan Income Percent:	58.9
Vacant Housing Number:	444
Vacant Housing Percent:	10.63
Unemployed Number:	334
Unemployed Percent:	4.27
Name:	200 SOUTH ASHLEY STREET
Address:	200 SOUTH ASHLEY STREET

City,State,Zip:

Grant Type:

Recipient Name:

1010353140

ANN ARBOR, MI 48104 Washtenaw County Assessment

Database(s) E

EDR ID Number EPA ID Number

1010353140

200 SOUTH ASHLEY STREET (Continued)

Lead contaminant found:

Property Number: 09-09-29-146-006 Parcel size: .1 42.28064 Latitude: Longitude: -83.74931 HCM Label: Address Matching-House Number Map Scale: 1:24,000 Point of Reference: Center of a Facility or Station Former Use: Main use as a gasoline station and car rental business Highlights: Datum: North American Datum of 1983 Acres Property ID: 21901 IC Data Access: Start Date: -Redev Completition Date: Completed Date: Acres Cleaned Up: . **Cleanup Funding:** -Cleanup Funding Source: Assessment Funding: 5650 Assessment Funding Source: EPA Redevelopment Funding: Redev. Funding Source: Redev. Funding Entity Name: Redevelopment Start Date: Assessment Funding Entity: US EPA - Brownfields Assessment Cooperative Agreement Cleanup Funding Entity: Petroleum Grant Type: Accomplishment Type: Phase II Environmental Assessment Accomplishment Count: Ν Cooperative Agreement Number: 96583901 Start Date: 04/26/2006 Ownership Entity: Private Completion Date: 05/22/2006 Current Owner: Gui Ponce de Leon Did Owner Change: Ν Cleanup Required: Υ Video Available: Ν Photo Available: Y Institutional Controls Required: U IC Category Proprietary Controls: . IC Cat. Info. Devices: IC Cat. Gov. Controls: IC Cat. Enforcement Permit Tools: IC in place date: . IC in place: U State/tribal program date: -State/tribal program ID: State/tribal NFA date: Air cleaned: Asbestos found: Asbestos cleaned: Controled substance found: Controled substance cleaned: Drinking water affected: Drinking water cleaned: Groundwater affected: Groundwater cleaned:

Database(s)

EDR ID Number EPA ID Number

Lood alconed up:	,
Lead cleaned up: No media affected:	- Not reported
Unknown media affected:	-
Other cleaned up:	-
Other metals found:	-
Other metals cleaned:	-
Other contaminants found:	-
Other contams found description:	-
PAHs found:	-
PAHs cleaned up:	-
PCBs found:	-
PCBs cleaned up:	-
Petro products found:	Y
Petro products cleaned:	Y
Sediments found:	-
Sediments cleaned:	-
Soil affected:	Y
Soil cleaned up:	Y
Surface water cleaned:	-
VOCs found:	-
VOCs cleaned:	-
Cleanup other description:	-
Num. of cleanup and re-dev. jobs:	-
Past use greenspace acreage:	-
Past use residential acreage:	-
Surface Water:	-
Past use commercial acreage:	.1
Past use industrial acreage:	-
Future use greenspace acreage:	-
Future use residential acreage:	-
Future use commercial acreage:	-
Future use industrial acreage:	-
Superfund Fed. landowner flag: Arsenic cleaned up:	-
Cadmium cleaned up:	-
Chromium cleaned up:	_
Copper cleaned up:	_
Iron cleaned up:	_
mercury cleaned up:	-
Nickel Cleaned Up:	-
No clean up:	-
Pesticides cleaned up:	-
Selenium cleaned up:	-
SVOCs cleaned up:	-
Unknown clean up:	-
Arsenic contaminant found:	-
Cadmium contaminant found:	-
Chromium contaminant found:	-
Copper contaminant found:	-
Iron contaminant found:	-
Mercury contaminant found:	-
Nickel contaminant found:	-
No contaminant found:	-
Pesticides contaminant found:	-
Selenium contaminant found:	-
SVOCs contaminant found:	-
Unknown contaminant found:	-

MartiD	Γ				
Map ID Direction	L_		MAP FINDINGS		
Distance	0.44				EDR ID Number
Elevation	Site			Database(s)	EPA ID Number
	200 SOUTH ASHLEY STREET	(Continued)			1010353140
	Future Use: Multistory		-		
	Media affected Bluiding M	aterial:	-		
	Media affected indoor air:	aanad un:	-		
	Building material media cl Indoor air media cleaned		-		
	Unknown media cleaned u		-		
	Past Use: Multistory		Not reported		
	Property Description: Below Poverty Number:		Main use as a gasoline station and car re 3542	ntal business	
	Below Poverty Percent:		45.29		
	Meidan Income:		8025		
	Meidan Income Number:		4606		
	Meidan Income Percent: Vacant Housing Number:		58.9 444		
	Vacant Housing Percent:		10.63		
	Unemployed Number:		334		
	Unemployed Percent:		4.27		
	FINDS:				
		10038697041			
	Click Here:				
	Environmental Interest/Inform	nation System:			
			Cleanup and Redevelopment Exchange Sys	stem (ACRES)	
			base for Brownfields Grantees to ta directly to EPA.		
	Click th	ia hyporlink while			
			e viewing on your computer to access in the EDR Site Report.		
L43	BUDGET RENT A CAR			LUST	U001148628
NNW 1/8-1/4	200 S ASHLEY ST			UST	N/A
0.167 mi.	ANN ARBOR, MI 48104				
884 ft.	Site 5 of 6 in cluster L				
Relative:	LUST:		H A CAD		
Lower	Name: Address:	BUDGET REN 200 S ASHLE	-		
Actual: 830 ft.	City,State,Zip:	ANN ARBOR,			
	Facility ID:	00037272			
	Source:	STATE OF MI			
	Owner Name: Owner Address:	Not reported	Car System Inc		
	Owner City,St,Zip:	UNKNOWN, N	ЛІ		
	Owner Contact:	Not reported			
	Owner Phone:	Not reported			
	Country: District:	USA Jackson			
	Site Name:	Budget Rent-a	i-car		
	Latitude:	42.28033			
	Longitude:	-83.75003			
	Date of Collection: Method of Collection:	01/11/2001 Address Match	hing-House Number		
	Accuracy:	100			
	Accuracy Value Unit:	FEET			
	Horizontal Data:	NAD83			
	Point Line Area:	POINT			

Database(s)

EDR ID Number EPA ID Number

BUDGET RENT A CAR (Continued)

Desc Category: Plant Entrance (Freight) Regulatory Program: Not reported **Risk Condition:** Not reported Project Manager: Not reported Senate District: Not reported Not reported House District: US Congressional District: Not reported Leak Number: C-0508-93 Release Date: 04/28/1993 Substance Released: Gasoline **Release Status:** Closed 08/05/1993 Release Closed Date: UST: BUDGET RENT A CAR Name: Address: 200 S ASHLEY ST City,State,Zip: ANN ARBOR 48104-1349 Facility Type: CLOSED Facility ID: 00037272 BUDGET RENT A CAR SYSTEM INC **Owner Name:** Owner Address: 4225 NAPERVILLE RD LISLE Owner City: Owner State: IL 60532 Owner Zip: **Owner Contact:** Not reported **Owner Phone:** 6309557203 DAVID MCDONALD Contact: Contact Phone: (734) 941-8198 Date of Collection: 01/11/2001 Accuracy: 100 Horizontal Datum: NAD83 Accuracy Value Unit: FEET STATE OF MICHIGAN Source: POINT Point Line Area: Desc Category: Plant Entrance (Freight) Method of Collection: Address Matching-House Number District: Region 2 - Jackson District Office Tank ID: 1 6000 Capacity: Tank Status: Removed from Ground Gasoline Substance: Install Date: 04/01/1988 Remove Date: 04/28/1993 Tank Number: Not reported Not reported Tank Details Compartments: Tank Release Detection: Not reported Pipe Release Detection: Not reported Piping Material: Not reported Piping Type: Not reported Tank Construction: Not reported Not reported Impressed Device: 42.28033 Latitude: Longitude: -83.75003

U001148628

MAP FINDINGS

Map ID Direction Distance Elevation Site

Database(s)

EDR ID Number EPA ID Number

L44 NNW 1/8-1/4 0.167 mi. 884 ft. Relative: Lower Actual: 830 ft.	200 S ASHLEY WASHTENAW (Coun Site 6 of 6 in cluster INVENTORY: Name: Address: City,State,Zip: Bea Number: Township: District: Data Source: Latitude: Longitude:			INVENTORY	S114023530 N/A
H45 NW 1/8-1/4 0.173 mi.	300 WEST LIBERTY 300 WEST LIBERTY ANN ARBOR, MI 481	STREET 103		INVENTORY BEA	S123340542 N/A
913 ft.	Site 8 of 10 in cluster	r H			
Relative: Lower Actual: 818 ft.	INVENTORY: Name: Address: City,State,Zip: Bea Number: Township: District: Data Source: Latitude: Longitude:	300 WEST LIBERTY S 300 WEST LIBERTY S ANN ARBOR, MI Not reported Jackson Part 201 42.27987 -83.75128			
	BEA: Name: Address: City,State,Zip: Secondary Addre BEA Number: District: Date Received: Submitter Name Petition Determin Petition Disclosu Category: Determination 20 Reviewer: Division Assigne Location ID: Submittal Type: Submittal Numbo Approval Status: Workflow Status Date Submitted: Date Completed Township: Work Unit: Comments:	: nation: ire: D107A: d: er: :	300 WEST LIBERTY STREET 300 WEST LIBERTY STREET ANN ARBOR, MI 48103 Not reported Not reported 11/06/2013 Not reported Not reported Not reported Not reported Not reported Not reported Not reported 81000633 Baseline Environmental Assessment B201301268JK RRD Received Submitted 2013-11-08 15:08:29 Not reported Not reported Not reported Submitted 2013-11-08 15:08:29 Not reported Jackson Category B1 No Associated ID #s identified	1. REVIEW CONC	LUSION: BEA

H46

NW

1/8-1/4

MAP FINDINGS

EDR ID Number Database(s) EPA ID Number

300 WEST LIBERTY STREET (Continued)

S123340542

identifies a new concern, in whole or in part, and assessment of the available information indicates no imminent, ongoing or evident future significant risk exists. FURTHER ASSESSMENT, NOTIFICATION, AND/OR MITIGATION ACTION TO BE TAKEN: None Documentation of Due Care Compliance (DDCC) was reviewed and approved by DEQ on 1/16/14. Block M Properties, LLC Louis Stultz Submitter Contact

Organization:
Contact:
Contact Type:

300 W. LIBERTY STREET

WASHTENAW (County), MI 48103

INVENTORY S114564861 N/A

0.173 mi. 913 ft. Site 9 of 10 in cluster H

Relative: Lower	INVENTORY:	Not reported
LOWEI	Name:	Not reported
Actual:	Address:	300 W. LIBERTY STREET
818 ft.	City,State,Zip:	MI 48103
	Bea Number:	201301268JK
	Township:	Ann Arbor City
	District:	Jackson
	Data Source:	BEA
	Latitude:	42.27987
	Longitude:	-83.75128

US BROWNFIELDS 1016456591 FINDS N/A

NW 300 W. LIBERTY 1/8-1/4 ANN ARBOR, MI 48103 0.173 mi.

913 ft. Site 10 of 10 in cluster H

Relative: Lower Actual: 818 ft.

H47

US BROWNFIELDS: Name: Address: City,State,Zip: Recipient Name: Grant Type: Property Number: Parcel size: Latitude: Longitude: HCM Label: Map Scale: Point of Reference: Highlights:

BLANK SLATE CREAMERY

BLANK SLATE CREAMERY 300 W. LIBERTY ANN ARBOR, MI 48103 Downriver Community Conference Assessment

.12 42.279645 -83.751305 Address Matching-House Number

Entrance Point of a Facility or Station

Site is a former gasoline fueling station. Developer is looking to remodel into a creamery with potential residential units. Former Use: The subject property has been developed since at least 1888 with the subject building (utilized for wool storage), and a residential dwelling on the southern portion of the subject property. The residential dwelling was converted into a furniture storage building and an annex was constructed between the two buildings. By 1925, the annex and furniture storage building had been demolished, leaving the Subject Building. The site was converted into a gasoline filling station and auto service garage and existed as such, until approximately 1968, when Ann Arbor Implement utilized the subject

EDR ID Number Database(s) EPA ID Number

BLANK SLATE CREAMERY (Continued)

, , , , , , , , , , , , , , , , , , ,	
	property as storage. In 1972, a grocery store was opened on the
	subject property utilizing the subject building, until 1994 when the
	subject property was vacated.
Datum:	North American Datum of 1983
Acres Property ID:	169918
IC Data Access:	-
Start Date:	-
Redev Completition Date:	-
Completed Date:	-
Acres Cleaned Up:	-
Cleanup Funding:	-
Cleanup Funding Source:	-
Assessment Funding:	4500
Assessment Funding Source:	EPA
Redevelopment Funding:	-
Redev. Funding Source:	-
Redev. Funding Entity Name:	-
Redevelopment Start Date:	-
Assessment Funding Entity:	US EPA - Brownfields Assessment Cooperative Agreement
Cleanup Funding Entity:	-
Grant Type:	Petroleum
Accomplishment Type:	Supplemental Assessment
Accomplishment Count:	N
Cooperative Agreement Number:	00E01038
Start Date:	09/30/2013
Ownership Entity:	Private
Completion Date:	10/30/2013
Current Owner:	10/50/2015
	-
Did Owner Change:	N
Cleanup Required:	Ý
Video Available:	N
Photo Available:	Y
Institutional Controls Required:	U
IC Category Proprietary Controls:	-
IC Cat. Info. Devices:	-
IC Cat. Gov. Controls:	-
IC Cat. Enforcement Permit Tools:	-
IC in place date:	-
IC in place:	N
State/tribal program date:	-
State/tribal program ID:	-
State/tribal NFA date:	-
Air cleaned:	-
Asbestos found:	-
Asbestos cleaned:	-
Controled substance found:	-
Controled substance cleaned:	-
Drinking water affected:	
Drinking water cleaned:	
Groundwater affected:	Y
Groundwater cleaned:	-
Lead contaminant found:	-
Lead cleaned up:	_
No media affected:	Not reported
Unknown media affected:	-
Other cleaned up:	_
Other metals found:	_

Database(s)

EDR ID Number EPA ID Number

-
-
-
-
-
-
- Y
Y
-
-
- Y
_
_
_
-
-
-
-
-
-
.12
-
-
-
.12
-
-
-
-
-
-
-
-
-
-
_
_
-
-
-
-
-
-
-
-
-
-
-
-
-
-
-
-

Database(s)

EDR ID Number EPA ID Number

BLANK SLATE CREAMERY (Continued)

NK SLATE CREAMERY (Continued)	101645659
Unknown media cleaned up:	-
Past Use: Multistory	Not reported
Property Description:	The subject property has been developed since at least 1888 with the subject building (utilized for wool storage), and a residential dwelling on the southern portion of the subject property. The
	residential dwelling was converted into a furniture storage building and an annex was constructed between the two buildings. By 1925, the
	annex and furniture storage building had been demolished, leaving the Subject Building. The site was converted into a gasoline filling
	station and auto service garage and existed as such, until approximately 1968, when Ann Arbor Implement utilized the subject
	property as storage. In 1972, a grocery store was opened on the subject property utilizing the subject building, until 1994 when the
	subject property was vacated.
Below Poverty Number:	3005
Below Poverty Percent:	43.58
Meidan Income:	5186
Meidan Income Number:	3910
Meidan Income Percent:	56.7
Vacant Housing Number: Vacant Housing Percent:	326 8.81
Unemployed Number:	312
Unemployed Percent:	4.52
Name:	BLANK SLATE CREAMERY
Address:	300 W. LIBERTY
City,State,Zip:	ANN ARBOR, MI 48103
Recipient Name:	Downriver Community Conference
Grant Type:	Assessment
Property Number:	-
Parcel size:	.12
Latitude:	42.279645
Longitude:	-83.751305
HCM Label:	Address Matching-House Number
Map Scale:	-
Point of Reference:	Entrance Point of a Facility or Station
Highlights:	Site is a former gasoline fueling station. Developer is looking to remodel into a creamery with potential residential units. Former Use:
	The subject property has been developed since at least 1888 with the subject building (utilized for wool storage), and a residential
	dwelling on the southern portion of the subject property. The
	residential dwelling was converted into a furniture storage building
	and an annex was constructed between the two buildings. By 1925, the
	annex and furniture storage building had been demolished, leaving the Subject Building. The site was converted into a gasoline filling
	station and auto service garage and existed as such, until
	approximately 1968, when Ann Arbor Implement utilized the subject
	property as storage. In 1972, a grocery store was opened on the
	subject property utilizing the subject building, until 1994 when the
	subject property was vacated.
Datum:	North American Datum of 1983
Acres Property ID:	169918
IC Data Access:	-
Start Date:	-
Redev Completition Date:	-
Completed Date:	-
Acres Cleaned Up:	-

Database(s)

EDR ID Number EPA ID Number

Cleanup Funding:	
	-
Cleanup Funding Source:	-
Assessment Funding:	4500
Assessment Funding Source:	EPA
Redevelopment Funding:	-
Redev. Funding Source:	-
Redev. Funding Entity Name:	-
Redevelopment Start Date:	-
Assessment Funding Entity:	US EPA - Brownfields Assessment Cooperative Agreement
Cleanup Funding Entity:	-
Grant Type:	Petroleum
Accomplishment Type:	Supplemental Assessment
Accomplishment Count:	N
Cooperative Agreement Number:	00E01038
Start Date:	09/30/2013
Ownership Entity:	Private
Completion Date:	10/30/2013
Current Owner:	-
Did Owner Change:	Ν
Cleanup Required:	Y
Video Available:	N
Photo Available:	N Y
	T U
Institutional Controls Required:	-
IC Category Proprietary Controls: IC Cat. Info. Devices:	-
	-
IC Cat. Gov. Controls:	-
IC Cat. Enforcement Permit Tools:	-
IC in place date:	- N
IC in place:	Ν
State/tribal program date:	-
State/tribal program ID:	-
State/tribal NFA date:	-
Air cleaned:	-
Asbestos found:	-
Asbestos cleaned:	-
Controled substance found:	-
Controled substance cleaned:	-
Drinking water affected:	-
Drinking water cleaned:	-
Groundwater affected:	Y
Groundwater cleaned:	-
Lead contaminant found:	-
Lead cleaned up:	- • • •
No media affected:	Not reported
Unknown media affected:	-
Other cleaned up:	-
Other metals found:	-
Other metals cleaned:	-
Other contaminants found:	-
Other contams found description:	-
PAHs found:	-
PAHs cleaned up:	-
PCBs found:	-
PCBs cleaned up:	-
Petro products found:	Y
Petro products cleaned:	-
Sediments found:	-

Database(s)

EDR ID Number EPA ID Number

Sediments cleaned:	-
Soil affected:	Y
Soil cleaned up:	-
Surface water cleaned:	-
VOCs found:	-
VOCs cleaned:	-
Cleanup other description:	-
Num. of cleanup and re-dev. jobs:	-
Past use greenspace acreage:	-
Past use residential acreage: Surface Water:	-
	- .12
Past use commercial acreage: Past use industrial acreage:	
Future use greenspace acreage:	-
Future use residential acreage:	_
Future use commercial acreage:	.12
Future use industrial acreage:	.12
Superfund Fed. landowner flag:	_
Arsenic cleaned up:	_
Cadmium cleaned up:	_
Chromium cleaned up:	-
Copper cleaned up:	-
Iron cleaned up:	-
mercury cleaned up:	-
Nickel Cleaned Up:	-
No clean up:	-
Pesticides cleaned up:	-
Selenium cleaned up:	-
SVOCs cleaned up:	-
Unknown clean up:	-
Arsenic contaminant found:	-
Cadmium contaminant found:	-
Chromium contaminant found:	-
Copper contaminant found:	-
Iron contaminant found:	-
Mercury contaminant found:	-
Nickel contaminant found:	-
No contaminant found:	-
Pesticides contaminant found:	-
Selenium contaminant found:	-
SVOCs contaminant found:	-
Unknown contaminant found:	-
Future Use: Multistory	-
Media affected Bluiding Material:	-
Media affected indoor air:	
Building material media cleaned up Indoor air media cleaned up:	· -
Unknown media cleaned up:	-
Past Use: Multistory	- Not
Property Description:	The
	subj
	300

Not reported The subject r

The subject property has been developed since at least 1888 with the subject building (utilized for wool storage), and a residential dwelling on the southern portion of the subject property. The residential dwelling was converted into a furniture storage building and an annex was constructed between the two buildings. By 1925, the annex and furniture storage building had been demolished, leaving the Subject Building. The site was converted into a gasoline filling station and auto service garage and existed as such, until

EDR ID Number Database(s) EPA ID Number

BLANK SLATE CREAMERY (Continued)

1016456591

Below Poverty Number: Below Poverty Percent: Meidan Income: Meidan Income Number: Meidan Income Percent: Vacant Housing Number: Vacant Housing Percent: Unemployed Number: Unemployed Percent:

Name: Address: City,State,Zip: Recipient Name: Grant Type: Property Number: Parcel size: Latitude: Longitude: HCM Label: Map Scale: Point of Reference: Highlights:

Datum: Acres Property ID: IC Data Access: Start Date: Redev Completition Date: Completed Date: Acres Cleaned Up: **Cleanup Funding:** Cleanup Funding Source: Assessment Funding: Assessment Funding Source: Redevelopment Funding: Redev. Funding Source: Redev. Funding Entity Name: Redevelopment Start Date: Assessment Funding Entity: **Cleanup Funding Entity:**

approximately 1968, when Ann Arbor Implement utilized the subject property as storage. In 1972, a grocery store was opened on the subject property utilizing the subject building, until 1994 when the subject property was vacated. 3005

5186 3910 56.7 326 8.81 312 4.52

43.58

BLANK SLATE CREAMERY 300 W. LIBERTY ANN ARBOR, MI 48103 Downriver Community Conference Assessment

~

.12 42.279645 -83.751305 Address Matching-House Number

Entrance Point of a Facility or Station

Site is a former gasoline fueling station. Developer is looking to remodel into a creamery with potential residential units. Former Use: The subject property has been developed since at least 1888 with the subject building (utilized for wool storage), and a residential dwelling on the southern portion of the subject property. The residential dwelling was converted into a furniture storage building and an annex was constructed between the two buildings. By 1925, the annex and furniture storage building had been demolished, leaving the Subject Building. The site was converted into a gasoline filling station and auto service garage and existed as such, until approximately 1968, when Ann Arbor Implement utilized the subject property utilizing the subject building, until 1994 when the subject property was vacated. North American Datum of 1983

169918

-

-

-2100

Developer

Private/Other Funding

Database(s)

EDR ID Number EPA ID Number

BLANK SLATE CREAMERY (Continued)

ANK SEATE CREAMENT (Continued)	
Grant Type:	Petroleum
Accomplishment Type:	Phase I Environmental Assessment
Accomplishment Count:	N
Cooperative Agreement Number:	00E01038
Start Date:	07/26/2013
Ownership Entity:	Private
Completion Date:	09/13/2013
Current Owner:	09/13/2013
	- N
Did Owner Change:	N Y
Cleanup Required:	
Video Available:	N
Photo Available:	Ŷ
Institutional Controls Required:	U
IC Category Proprietary Controls:	-
IC Cat. Info. Devices:	-
IC Cat. Gov. Controls:	-
IC Cat. Enforcement Permit Tools:	-
IC in place date:	-
IC in place:	Ν
State/tribal program date:	-
State/tribal program ID:	-
State/tribal NFA date:	-
Air cleaned:	-
Asbestos found:	-
Asbestos cleaned:	-
Controled substance found:	-
Controled substance cleaned:	-
Drinking water affected:	-
Drinking water cleaned:	-
Groundwater affected:	Y
Groundwater cleaned:	-
Lead contaminant found:	-
Lead cleaned up:	-
No media affected:	Not reported
Unknown media affected:	-
Other cleaned up:	-
Other metals found:	-
Other metals cleaned:	-
Other contaminants found:	-
Other contams found description:	-
PAHs found:	-
PAHs cleaned up:	-
PCBs found:	-
PCBs cleaned up:	-
Petro products found:	Y
Petro products cleaned:	-
Sediments found:	-
Sediments cleaned:	-
Soil affected:	Y
Soil cleaned up:	-
Surface water cleaned:	-
VOCs found:	-
VOCs cleaned:	-
Cleanup other description:	-
Num. of cleanup and re-dev. jobs:	-
Past use greenspace acreage:	-
Past use residential acreage:	-

Database(s)

EDR ID Number **EPA ID Number**

ANK SLATE CREAMERY (Continued)	101645655
Surface Water:	
Past use commercial acreage:	.12
Past use industrial acreage:	-
Future use greenspace acreage:	
Future use residential acreage:	
Future use commercial acreage:	.12
Future use industrial acreage:	<u>-</u>
Superfund Fed. landowner flag:	
Arsenic cleaned up:	
Cadmium cleaned up:	-
Chromium cleaned up:	<u>-</u>
Copper cleaned up:	-
Iron cleaned up:	-
mercury cleaned up:	-
Nickel Cleaned Up:	-
No clean up:	-
Pesticides cleaned up:	-
Selenium cleaned up:	-
SVOCs cleaned up:	-
Unknown clean up:	-
Arsenic contaminant found:	-
Cadmium contaminant found:	-
Chromium contaminant found:	-
Copper contaminant found:	-
Iron contaminant found:	-
Mercury contaminant found:	-
Nickel contaminant found:	-
No contaminant found:	-
Pesticides contaminant found:	-
Selenium contaminant found:	-
SVOCs contaminant found:	-
Unknown contaminant found:	-
Future Use: Multistory	-
Media affected Bluiding Material:	-
Media affected indoor air:	-
Building material media cleaned up: Indoor air media cleaned up:	-
Unknown media cleaned up:	-
Past Use: Multistory	- Not reported
Property Description:	The subject property has been developed since at least 1888 with the
Toperty Description.	subject building (utilized for wool storage), and a residential
	dwelling on the southern portion of the subject property. The
	residential dwelling was converted into a furniture storage building
	and an annex was constructed between the two buildings. By 1925, the
	annex and furniture storage building had been demolished, leaving the
	Subject Building. The site was converted into a gasoline filling
	station and auto service garage and existed as such, until
	approximately 1968, when Ann Arbor Implement utilized the subject
	property as storage. In 1972, a grocery store was opened on the
	subject property utilizing the subject building, until 1994 when the
	subject property was vacated.
Below Poverty Number:	3005
Below Poverty Percent:	43.58
Maidan Incomo	5400

5186

3910

56.7

326

Meidan Income Percent: Vacant Housing Number:

Meidan Income: Meidan Income Number:

Database(s)

EDR ID Number EPA ID Number

BLANK SLATE CREAMERY (Continued)

Vacant Housing Percent: 8.81 Unemployed Number: 312 Unemployed Percent: 4.52 Name: **BLANK SLATE CREAMERY** Address: 300 W. LIBERTY City,State,Zip: ANN ARBOR, MI 48103 Recipient Name: **Downriver Community Conference** Grant Type: Assessment Property Number: Parcel size: .12 Latitude: 42.279645 Longitude: -83.751305 HCM Label: Address Matching-House Number Map Scale: Point of Reference: Entrance Point of a Facility or Station Site is a former gasoline fueling station. Developer is looking to Highlights: remodel into a creamery with potential residential units. Former Use: The subject property has been developed since at least 1888 with the subject building (utilized for wool storage), and a residential dwelling on the southern portion of the subject property. The residential dwelling was converted into a furniture storage building and an annex was constructed between the two buildings. By 1925, the annex and furniture storage building had been demolished, leaving the Subject Building. The site was converted into a gasoline filling station and auto service garage and existed as such, until approximately 1968, when Ann Arbor Implement utilized the subject property as storage. In 1972, a grocery store was opened on the subject property utilizing the subject building, until 1994 when the subject property was vacated. North American Datum of 1983 Datum: Acres Property ID: 169918 IC Data Access: Start Date: -Redev Completition Date: -Completed Date: Acres Cleaned Up: **Cleanup Funding:** _ Cleanup Funding Source: Assessment Funding: 12495 Assessment Funding Source: EPA Redevelopment Funding: -Redev. Funding Source: Redev. Funding Entity Name: Redevelopment Start Date: Assessment Funding Entity: US EPA - Brownfields Assessment Cooperative Agreement Cleanup Funding Entity: Grant Type: Petroleum Accomplishment Type: Phase II Environmental Assessment Accomplishment Count: **Cooperative Agreement Number:** 00E01038 Start Date: 09/30/2013 Ownership Entity: Private Completion Date: 10/30/2013 Current Owner: Did Owner Change: Ν **Cleanup Required:** Y

Database(s)

EDR ID Number EPA ID Number

BLANK SLATE CREAMERY (Continued)

In OLATE OREAMENT (Continued)	
Video Available:	Ν
Photo Available:	Y
Institutional Controls Required:	U
IC Category Proprietary Controls:	-
IC Cat. Info. Devices:	-
IC Cat. Gov. Controls: IC Cat. Enforcement Permit Tools:	-
IC in place date:	-
IC in place:	N
State/tribal program date:	-
State/tribal program ID:	-
State/tribal NFA date:	-
Air cleaned:	-
Asbestos found:	-
Asbestos cleaned:	-
Controled substance found:	-
Controled substance cleaned:	-
Drinking water affected:	-
Drinking water cleaned:	-
Groundwater affected:	Y
Groundwater cleaned:	-
Lead contaminant found:	-
Lead cleaned up: No media affected:	- Not reported
Unknown media affected:	Not reported
Other cleaned up:	_
Other metals found:	_
Other metals cleaned:	-
Other contaminants found:	-
Other contams found description:	-
PAHs found:	-
PAHs cleaned up:	-
PCBs found:	-
PCBs cleaned up:	-
Petro products found:	Y
Petro products cleaned:	-
Sediments found:	-
Sediments cleaned:	-
Soil affected:	Y
Soil cleaned up: Surface water cleaned:	-
VOCs found:	-
VOCs cleaned:	-
Cleanup other description:	_
Num. of cleanup and re-dev. jobs:	-
Past use greenspace acreage:	-
Past use residential acreage:	-
Surface Water:	-
Past use commercial acreage:	.12
Past use industrial acreage:	-
Future use greenspace acreage:	-
Future use residential acreage:	-
Future use commercial acreage:	.12
Future use industrial acreage:	-
Superfund Fed. landowner flag:	-
Arsenic cleaned up:	-
Cadmium cleaned up:	-

Database(s)

EDR ID Number EPA ID Number

1016456591

BLANK SLATE CREAMERY (Continued)

IN DEATE OREAMENT (Continued)
Chromium cleaned up: Copper cleaned up: Iron cleaned up: Mickel Cleaned up: No clean up: Pesticides cleaned up: Selenium cleaned up: SVOCs cleaned up: Unknown clean up: Arsenic contaminant found: Cadmium contaminant found: Chromium contaminant found: Iron contaminant found: Iron contaminant found: Nickel contaminant found: No contaminant found: No contaminant found: SVOCs contaminant found: Unknown contaminant found: SUCS contaminant found: SVOCs contaminant found: Unknown contaminant found: Future Use: Multistory Media affected Bluiding Material: Media affected indoor air: Building material media cleaned up: Indoor air media cleaned up: Past Use: Multistory Property Description:
Below Poverty Number: Below Poverty Percent: Meidan Income: Meidan Income Number: Meidan Income Percent: Vacant Housing Number: Vacant Housing Percent: Unemployed Number: Unemployed Percent:
Name: Address: City,State,Zip: Recipient Name:

Not reported

43.58 5186 3910 56.7 326 8.81 312 4.52

The subject property has been developed since at least 1888 with the subject building (utilized for wool storage), and a residential dwelling on the southern portion of the subject property. The residential dwelling was converted into a furniture storage building and an annex was constructed between the two buildings. By 1925, the annex and furniture storage building had been demolished, leaving the Subject Building. The site was converted into a gasoline filling station and auto service garage and existed as such, until approximately 1968, when Ann Arbor Implement utilized the subject property as storage. In 1972, a grocery store was opened on the subject property utilizing the subject building, until 1994 when the subject property was vacated. 3005

Name: Address: City,State,Zip: Recipient Name: Grant Type: Property Number: BLANK SLATE CREAMERY 300 W. LIBERTY ANN ARBOR, MI 48103 Downriver Community Conference Assessment

Database(s)

EDR ID Number EPA ID Number

NK SLATE CREAMERY (Continued)	10164
Parcel size:	.12
Latitude:	42.279645
Longitude:	-83.751305
HCM Label:	Address Matching-House Number
Map Scale:	
Point of Reference: Highlights:	Entrance Point of a Facility or Station Site is a former gasoline fueling station. Developer is looking to remodel into a creamery with potential residential units. Former Use: The subject property has been developed since at least 1888 with th subject building (utilized for wool storage), and a residential dwelling on the southern portion of the subject property. The residential dwelling was converted into a furniture storage building and an annex was constructed between the two buildings. By 1925, t annex and furniture storage building had been demolished, leaving th Subject Building. The site was converted into a gasoline filling station and auto service garage and existed as such, until approximately 1968, when Ann Arbor Implement utilized the subject property as storage. In 1972, a grocery store was opened on the subject property utilizing the subject building, until 1994 when the subject property was vacated.
Dotum	
Datum: Acres Property ID:	North American Datum of 1983 169918
IC Data Access:	-
Start Date:	-
Redev Completition Date:	
Completed Date:	
Acres Cleaned Up:	
Cleanup Funding:	
Cleanup Funding Source:	<u>_</u>
Assessment Funding:	2100
Assessment Funding Source:	Developer
Redevelopment Funding:	-
Redev. Funding Source:	-
Redev. Funding Entity Name:	-
Redevelopment Start Date:	-
Assessment Funding Entity:	Private/Other Funding
Cleanup Funding Entity:	-
Grant Type:	Petroleum
Accomplishment Type:	Phase I Environmental Assessment
Accomplishment Count:	Ν
Cooperative Agreement Number:	00E01038
Start Date:	07/26/2013
Ownership Entity:	Private
Completion Date:	09/13/2013
Current Owner:	-
Did Owner Change:	N
Cleanup Required:	Y
Video Available:	N
Photo Available:	Y
Institutional Controls Required:	U
IC Category Proprietary Controls:	-
IC Cat. Info. Devices:	-
IC Cat. Gov. Controls:	-
IC Cat. Enforcement Permit Tools:	
IC in place date: IC in place:	- N
State/tribal program date:	IN

Database(s)

EDR ID Number EPA ID Number

INK SLATE CREAMENT (Continued)	
State/tribal program ID:	-
State/tribal NFA date:	-
Air cleaned:	-
Asbestos found:	-
Asbestos cleaned:	-
Controled substance found:	-
Controled substance cleaned:	-
Drinking water affected:	-
Drinking water cleaned:	-
Groundwater affected:	Y
Groundwater cleaned:	-
Lead contaminant found:	-
Lead cleaned up:	-
No media affected:	Not reported
Unknown media affected:	-
Other cleaned up:	-
Other metals found:	-
Other metals cleaned:	-
Other contaminants found:	-
Other contams found description:	-
PAHs found:	-
PAHs cleaned up:	-
PCBs found:	-
PCBs cleaned up:	- Y
Petro products found:	
Petro products cleaned:	-
Sediments found:	-
Sediments cleaned:	- Y
Soil affected:	Ŷ
Soil cleaned up: Surface water cleaned:	-
VOCs found:	-
VOCs cleaned:	-
Cleanup other description:	-
Num. of cleanup and re-dev. jobs:	-
Past use greenspace acreage:	_
Past use residential acreage:	_
Surface Water:	_
Past use commercial acreage:	.12
Past use industrial acreage:	-
Future use greenspace acreage:	-
Future use residential acreage:	-
Future use commercial acreage:	.12
Future use industrial acreage:	-
Superfund Fed. landowner flag:	-
Arsenic cleaned up:	-
Cadmium cleaned up:	-
Chromium cleaned up:	-
Copper cleaned up:	-
Iron cleaned up:	-
mercury cleaned up:	-
Nickel Cleaned Up:	-
No clean up:	-
Pesticides cleaned up:	-
Selenium cleaned up:	-
SVOCs cleaned up:	-
Unknown clean up:	-

Database(s)

EDR ID Number EPA ID Number

BLANK SLATE CREAMERY (Continued)	1016456591
Arsenic contaminant found:	-
Cadmium contaminant found:	-
Chromium contaminant found:	-
Copper contaminant found:	-
Iron contaminant found:	-
Mercury contaminant found:	-
Nickel contaminant found:	-
No contaminant found:	-
Pesticides contaminant found:	-
Selenium contaminant found:	-
SVOCs contaminant found:	-
Unknown contaminant found:	-
Future Use: Multistory	-
Media affected Bluiding Material:	-
Media affected indoor air:	-
Building material media cleaned up:	-
Indoor air media cleaned up:	-
Unknown media cleaned up:	-
Past Use: Multistory	Not reported
Property Description: Below Poverty Number: Below Poverty Percent:	The subject property has been developed since at least 1888 with the subject building (utilized for wool storage), and a residential dwelling on the southern portion of the subject property. The residential dwelling was converted into a furniture storage building and an annex was constructed between the two buildings. By 1925, the annex and furniture storage building had been demolished, leaving the Subject Building. The site was converted into a gasoline filling station and auto service garage and existed as such, until approximately 1968, when Ann Arbor Implement utilized the subject property as storage. In 1972, a grocery store was opened on the subject property was vacated. 3005 43.58
Meidan Income:	5186
Meidan Income Number:	3910
Meidan Income Percent:	56.7
Vacant Housing Number:	326
Vacant Housing Percent:	8.81
Unemployed Number:	312
Unemployed Percent:	4.52
FINDS: Registry ID: 110057204190	
registry iD. 110057204190	

Click Here:

Environmental Interest/Information System:

US EPA Assessment, Cleanup and Redevelopment Exchange System (ACRES) is an federal online database for Brownfields Grantees to electronically submit data directly to EPA.

Click this hyperlink while viewing on your computer to access additional FINDS: detail in the EDR Site Report.

Database(s)

EDR ID Number EPA ID Number

N48 South 1/8-1/4 0.183 mi.	HANSENS COLLISION LLC 521 S MAIN ST ANN ARBOR, MI 48104		RCRA-SQG	1004722611 MID011099413
967 ft.	Site 1 of 2 in cluster N			
Relative: Lower	RCRA-SQG: Date Form Received by Agency:		20190531	
		nption: ace Exemption: /: rage and Disposal Facility: rage and Disposal Facility: orage and Disposal Facility: orage and Disposal Facility:	20190531 521 S MAIN ST ANN ARBOR, MI 48104 MID011099413 KENNETH SCRITCHFIELD Not reported 734-996-2325 Not reported KENNETH.SCRITCHFIELD@GER Not reported 05 Private Small Quantity Generator Not reported Not REDREAL Private KENNETH SCRITCHFIELD Private KENNETH SCRITCHFIELD Private No No No No No No No No No No	BERCOLLISION.COM
	2018 GPRA Permit Baseline: 2018 GPRA Renewals Baseline:		Not on the Baseline Not on the Baseline	
	Permit Renewals Workload Universe	e:	Not reported	

Database(s)

EDR ID Number EPA ID Number

HANSENS COLLISION LLC (Continued)

Permit Workload Universe:	Not reported
Permit Progress Universe:	Not reported
Post-Closure Workload Universe:	Not reported
Closure Workload Universe:	Not reported
202 GPRA Corrective Action Baseline:	No
Corrective Action Workload Universe:	No
Subject to Corrective Action Universe:	No
Non-TSDFs Where RCRA CA has Been Imposed Universe:	No
TSDFs Potentially Subject to CA Under 3004 (u)/(v) Universe:	No
TSDFs Only Subject to CA under Discretionary Auth Universe:	No
Corrective Action Priority Ranking:	No NCAPS ranking
Environmental Control Indicator:	No
Institutional Control Indicator:	No
Human Exposure Controls Indicator:	N/A
Groundwater Controls Indicator:	N/A
Operating TSDF Universe:	Not reported
Full Enforcement Universe:	Not reported
Significant Non-Complier Universe:	No
Unaddressed Significant Non-Complier Universe:	No
Addressed Significant Non-Complier Universe:	No
Significant Non-Complier With a Compliance Schedule Universe:	No
Financial Assurance Required:	Not reported
Handler Date of Last Change:	20190619
Recognized Trader-Importer:	No
Recognized Trader-Exporter:	No
Importer of Spent Lead Acid Batteries:	No
Exporter of Spent Lead Acid Batteries:	No
Recycler Activity Without Storage:	No
Manifest Broker:	No
Sub-Part P Indicator:	No

Hazardous Waste Summary: Waste Code: Waste Description:

D001 IGNITABLE WASTE

Handler - Owner Operator: Owner/Operator Indicator: Owner/Operator Name: Legal Status: Date Became Current: Date Ended Current: Owner/Operator Address: Owner/Operator City,State,Zip: Owner/Operator Telephone: Owner/Operator Telephone Ext: Owner/Operator Fax: Owner/Operator Email:

Owner/Operator Indicator: Owner/Operator Name: Legal Status: Date Became Current: Date Ended Current: Owner/Operator Address: Owner/Operator City,State,Zip: Operator DUSTY WHITNEY Private 20100713 Not reported Not reported

Owner DUSTYS COLLISION INC Other 20100713 Not reported Not reported Not reported

Database(s)

EDR ID Number EPA ID Number

HANSENS COLLISION LLC (Continued)

Owner/Operator Telephone: Owner/Operator Telephone Ext: Owner/Operator Fax: Owner/Operator Email:

Owner/Operator Indicator: Owner/Operator Name: Legal Status: Date Became Current: Date Ended Current: Owner/Operator Address: Owner/Operator City,State,Zip: Owner/Operator Telephone: Owner/Operator Telephone Ext: Owner/Operator Fax: Owner/Operator Email:

Owner/Operator Indicator: Owner/Operator Name: Legal Status: Date Became Current: Date Ended Current: Owner/Operator Address: Owner/Operator City,State,Zip: Owner/Operator Telephone: Owner/Operator Telephone Ext: Owner/Operator Fax: Owner/Operator Email:

Owner/Operator Indicator: Owner/Operator Name: Legal Status: Date Became Current: Date Ended Current: Owner/Operator Address: Owner/Operator City,State,Zip: Owner/Operator Telephone: Owner/Operator Telephone Ext: Owner/Operator Fax: Owner/Operator Email:

Owner/Operator Indicator: Owner/Operator Name: Legal Status: Date Became Current: Date Ended Current: Owner/Operator Address: Owner/Operator City,State,Zip: Owner/Operator Telephone: Owner/Operator Telephone Ext: Owner/Operator Fax: Owner/Operator Email:

Owner/Operator Indicator: Owner/Operator Name: Legal Status: Date Became Current: Not reported Not reported Not reported Not reported

Owner DUSTYS COLLISION INC Other 20100713 Not reported Not reported

Operator DUSTY WHITNEY Private 20100713 Not reported Not reported Not reported Not reported Not reported Not reported Not reported

Owner HANSENS COLLISION LLC Private 20190308 Not reported 521 S MAIN ST ANN ARBOR, MI 48104-2920 Not reported Not reported Not reported Not reported Not reported

Operator DUSTYS COLLISION INC Other 20100713 Not reported Not reported

Owner DUSTY WHITNEY Private 20100713

Database(s)

EDR ID Number EPA ID Number

1004722611

HANSENS COLLISION LLC (Continued)

Date Ended Current: Owner/Operator Address: Owner/Operator City,State,Zip: Owner/Operator Telephone: Owner/Operator Telephone Ext: Owner/Operator Fax: Owner/Operator Email:

Owner/Operator Indicator: Owner/Operator Name: Legal Status: Date Became Current: Date Ended Current: Owner/Operator Address: Owner/Operator Telephone: Owner/Operator Telephone Ext: Owner/Operator Fax: Owner/Operator Email:

Owner/Operator Indicator: Owner/Operator Name: Legal Status: Date Became Current: Date Ended Current: Owner/Operator Address: Owner/Operator City,State,Zip: Owner/Operator Telephone: Owner/Operator Telephone Ext: Owner/Operator Fax: Owner/Operator Email:

Owner/Operator Indicator: Owner/Operator Name: Legal Status: Date Became Current: Date Ended Current: Owner/Operator Address: Owner/Operator City,State,Zip: Owner/Operator Telephone: Owner/Operator Telephone Ext: Owner/Operator Fax: Owner/Operator Email:

Owner/Operator Indicator: Owner/Operator Name: Legal Status: Date Became Current: Date Ended Current: Owner/Operator Address: Owner/Operator City,State,Zip: Owner/Operator Telephone: Owner/Operator Telephone Ext: Owner/Operator Fax: Owner/Operator Email:

Owner/Operator Indicator:

Not reported Operator DUSTY WHITNEY Private 20100713 Not reported Owner DUSTY WHITNEY Private 20100713 Not reported Operator **KENNETH SCRITCHFIELD** Private 20190308 Not reported 521 S MAIN ST ANN ARBOR, MI 48104-2920

Not reported Not reported Not reported Owner DUSTY WHITNEY Private 20100713 Not reported Not reported Not reported

Not reported Not reported Not reported

Not reported

Owner

Database(s)

EDR ID Number EPA ID Number

1004722611

HANSENS COLLISION LLC (Continued)

Owner/Operator Name: Legal Status: Date Became Current: Date Ended Current: Owner/Operator Address: Owner/Operator City,State,Zip: Owner/Operator Telephone: Owner/Operator Telephone Ext: Owner/Operator Fax: Owner/Operator Email:

Owner/Operator Indicator: Owner/Operator Name: Legal Status: Date Became Current: Date Ended Current: Owner/Operator Address: Owner/Operator City,State,Zip: Owner/Operator Telephone: Owner/Operator Telephone Ext: Owner/Operator Fax: Owner/Operator Email:

Owner/Operator Indicator: Owner/Operator Name: Legal Status: Date Became Current: Date Ended Current: Owner/Operator Address: Owner/Operator City,State,Zip: Owner/Operator Telephone: Owner/Operator Telephone Ext: Owner/Operator Fax: Owner/Operator Email:

Owner/Operator Indicator: Owner/Operator Name: Legal Status: Date Became Current: Date Ended Current: Owner/Operator Address: Owner/Operator City,State,Zip: Owner/Operator Telephone: Owner/Operator Telephone Ext: Owner/Operator Fax: Owner/Operator Email:

Owner/Operator Indicator: Owner/Operator Name: Legal Status: Date Became Current: Date Ended Current: Owner/Operator Address: Owner/Operator City,State,Zip: Owner/Operator Telephone: Owner/Operator Telephone Ext: Owner/Operator Fax: DUSTY WHITNEY Private 20100713 Not reported Not reported Not reported Not reported Not reported Not reported Not reported

Owner DUSTYS COLLISION INC Other 20100713 Not reported Operator DUSTYS COLLISION INC Other 20100713 Not reported Not reported Not reported Not reported Not reported Not reported Not reported

Operator DUSTYS COLLISION INC Other 20100713 Not reported Not reported

Owner DUSTYS COLLISION INC Other 20100713 Not reported Not reported Not reported Not reported Not reported Not reported Not reported

Database(s)

EDR ID Number EPA ID Number

HANSENS COLLISION LLC (Continued)

Owner/Operator Email: Not reported Owner/Operator Indicator: Operator Owner/Operator Name: DUSTYS COLLISION INC Legal Status: Other Date Became Current: 20100713 Date Ended Current: Not reported Owner/Operator Address: Not reported Owner/Operator City,State,Zip: Not reported Owner/Operator Telephone: Not reported Owner/Operator Telephone Ext: Not reported Owner/Operator Fax: Not reported Owner/Operator Email: Not reported Owner/Operator Indicator: Operator Owner/Operator Name: DUSTY WHITNEY Legal Status: Private Date Became Current: 20100713 Date Ended Current: Not reported Owner/Operator Address: Not reported Owner/Operator City,State,Zip: Not reported Owner/Operator Telephone: Not reported Owner/Operator Telephone Ext: Not reported Owner/Operator Fax: Not reported Owner/Operator Email: Not reported Historic Generators: Receive Date: 19930929 DUSTYS COLLISION INC Handler Name: Federal Waste Generator Description: Conditionally Exempt Small Quantity Generator State District Owner: Not reported Large Quantity Handler of Universal Waste: No Recognized Trader Importer: No Recognized Trader Exporter: No Spent Lead Acid Battery Importer: No Spent Lead Acid Battery Exporter: No Current Record: No Non Storage Recycler Activity: Not reported Electronic Manifest Broker: Not reported Receive Date: 19870211 Handler Name: DUSTYS COLLISION INC Federal Waste Generator Description: Small Quantity Generator State District Owner: Not reported Large Quantity Handler of Universal Waste: No Recognized Trader Importer: No Recognized Trader Exporter: No Spent Lead Acid Battery Importer: No Spent Lead Acid Battery Exporter: No Current Record: No Non Storage Recycler Activity: Not reported Electronic Manifest Broker: Not reported Receive Date: 20100713 DUSTYS COLLISION INC Handler Name: Federal Waste Generator Description: Small Quantity Generator State District Owner: Not reported

Database(s)

EDR ID Number EPA ID Number

HANSENS COLLISION LLC (Continued) 1004722611 Large Quantity Handler of Universal Waste: No Recognized Trader Importer: No Recognized Trader Exporter: No Spent Lead Acid Battery Importer: No Spent Lead Acid Battery Exporter: No Current Record: No Non Storage Recycler Activity: Not reported Electronic Manifest Broker: Not reported Receive Date: 20111231 DUSTYS COLLISION INC Handler Name: Federal Waste Generator Description: Conditionally Exempt Small Quantity Generator State District Owner: Not reported Large Quantity Handler of Universal Waste: No Recognized Trader Importer: No Recognized Trader Exporter: No Spent Lead Acid Battery Importer: No . Spent Lead Acid Battery Exporter: No Current Record: No Non Storage Recycler Activity: Not reported Electronic Manifest Broker: Not reported Receive Date: 20190531 Handler Name: HANSENS COLLISION LLC Federal Waste Generator Description: Small Quantity Generator State District Owner: Not reported Large Quantity Handler of Universal Waste: No Recognized Trader Importer: No Recognized Trader Exporter: No Spent Lead Acid Battery Importer: No Spent Lead Acid Battery Exporter: No Current Record: Yes Non Storage Recycler Activity: Not reported Electronic Manifest Broker: Not reported List of NAICS Codes and Descriptions: NAICS Code: 81112 NAICS Description: AUTOMOTIVE BODY, PAINT, INTERIOR, AND GLASS REPAIR NAICS Code: 811121 AUTOMOTIVE BODY, PAINT, AND INTERIOR REPAIR AND MAINTENANCE NAICS Description: Facility Has Received Notices of Violation: Found Violation: Yes Agency Which Determined Violation: State Violation Short Description: LDR - General Date Violation was Determined: 20110601 Actual Return to Compliance Date: 20111026 Return to Compliance Qualifier: Documented Violation Responsible Agency: State Scheduled Compliance Date: Not reported Enforcement Identifier: 001 Date of Enforcement Action: 20110620 Enforcement Responsible Agency: State Enforcement Docket Number: Not reported Enforcement Attorney: Not reported

Database(s)

EDR ID Number EPA ID Number

HANSENS COLLISION LLC (Continued)

Corrective Action Component:	No
Appeal Initiated Date:	Not reported
Appeal Resolution Date:	Not reported
Disposition Status Date:	Not reported
Disposition Status:	Not reported
Disposition Status Description:	Not reported
Consent/Final Order Sequence Number:Not reported	
Consent/Final Order Respondent Name:	Not reported
•	Not reported
Consent/Final Order Lead Agency:	Not reported
Enforcement Type: WRITTEN INFOR	
Enforcement Responsible Person:	Not reported
Enforcement Responsible Sub-Organization:	Not reported
SEP Sequence Number: Not reported	
SEP Expenditure Amount:	Not reported
SEP Scheduled Completion Date:	Not reported
SEP Actual Date:	Not reported
SEP Defaulted Date:	Not reported
	•
SEP Type:	Not reported
SEP Type Description:	Not reported
Proposed Amount:	Not reported
Final Monetary Amount:	Not reported
Paid Amount:	Not reported
Final Count:	Not reported
Final Amount:	Not reported
	·
Found Violation:	Yes
Agency Which Determined Violation:	State
Violation Short Description:	Generators - General
Date Violation was Determined:	20110601
Actual Return to Compliance Date:	20111026
Return to Compliance Qualifier:	Documented
Violation Responsible Agency:	State
Scheduled Compliance Date:	Not reported
Enforcement Identifier:	001
Date of Enforcement Action:	20110620
Enforcement Responsible Agency:	State
Enforcement Docket Number:	Not reported
Enforcement Attorney:	
	Not reported
Corrective Action Component:	No
Appeal Initiated Date:	Not reported
Appeal Resolution Date:	Not reported
Disposition Status Date:	Not reported
Disposition Status:	Not reported
Disposition Status Description:	Not reported
Consent/Final Order Sequence Number:Not reported	
Consent/Final Order Respondent Name:	
Consent/Final Order Lead Agency:	Not reported
	Not reported
	Not reported
Enforcement Type: WRITTEN INFOR	Not reported MAL
Enforcement Type: WRITTEN INFOR Enforcement Responsible Person:	Not reported MAL Not reported
Enforcement Type: WRITTEN INFOR Enforcement Responsible Person: Enforcement Responsible Sub-Organization:	Not reported MAL
Enforcement Type: WRITTEN INFOR Enforcement Responsible Person: Enforcement Responsible Sub-Organization: SEP Sequence Number: Not reported	Not reported MAL Not reported Not reported
Enforcement Type: WRITTEN INFOR Enforcement Responsible Person: Enforcement Responsible Sub-Organization: SEP Sequence Number: Not reported SEP Expenditure Amount:	Not reported MAL Not reported Not reported Not reported
Enforcement Type: WRITTEN INFOR Enforcement Responsible Person: Enforcement Responsible Sub-Organization: SEP Sequence Number: Not reported SEP Expenditure Amount: SEP Scheduled Completion Date:	Not reported MAL Not reported Not reported Not reported Not reported
Enforcement Type: WRITTEN INFOR Enforcement Responsible Person: Enforcement Responsible Sub-Organization: SEP Sequence Number: Not reported SEP Expenditure Amount:	Not reported MAL Not reported Not reported Not reported
Enforcement Type: WRITTEN INFOR Enforcement Responsible Person: Enforcement Responsible Sub-Organization: SEP Sequence Number: Not reported SEP Expenditure Amount: SEP Scheduled Completion Date:	Not reported MAL Not reported Not reported Not reported Not reported
Enforcement Type: WRITTEN INFOR Enforcement Responsible Person: Enforcement Responsible Sub-Organization: SEP Sequence Number: Not reported SEP Expenditure Amount: SEP Scheduled Completion Date: SEP Actual Date: SEP Defaulted Date:	Not reported MAL Not reported Not reported Not reported Not reported Not reported
Enforcement Type: WRITTEN INFOR Enforcement Responsible Person: Enforcement Responsible Sub-Organization: SEP Sequence Number: Not reported SEP Expenditure Amount: SEP Scheduled Completion Date: SEP Actual Date:	Not reported MAL Not reported Not reported Not reported Not reported Not reported Not reported

Database(s)

EDR ID Number EPA ID Number

HANSENS COLLISION LLC (Continued)

Proposed Amount:	Not reported
Final Monetary Amount:	Not reported
Paid Amount:	Not reported
Final Count:	
	Not reported
Final Amount:	Not reported
Found Violation:	Yes
Agency Which Determined Violation:	State
Violation Short Description:	LDR - General
Date Violation was Determined:	20191108
Actual Return to Compliance Date:	20200131
Return to Compliance Qualifier:	Documented
Violation Responsible Agency:	State
Scheduled Compliance Date:	Not reported
Enforcement Identifier:	001
Date of Enforcement Action:	20191113
Enforcement Responsible Agency:	State
Enforcement Docket Number:	Not reported
Enforcement Attorney:	Not reported
Corrective Action Component:	No
Appeal Initiated Date:	Not reported
Appeal Resolution Date:	Not reported
	•
Disposition Status Date:	Not reported
Disposition Status:	Not reported
Disposition Status Description:	Not reported
Consent/Final Order Sequence Number:Not reported	
Consent/Final Order Respondent Name:	Not reported
Consent/Final Order Lead Agency:	Not reported
Enforcement Type: WRITTEN INFOR	
Enforcement Responsible Person:	Not reported
Enforcement Responsible Sub-Organization:	Not reported
SEP Sequence Number: Not reported	
SEP Expenditure Amount:	Not reported
SEP Scheduled Completion Date:	Not reported
SEP Actual Date:	Not reported
SEP Defaulted Date:	Not reported
SEP Type:	Not reported
SEP Type Description:	Not reported
Proposed Amount:	Not reported
•	
Final Monetary Amount:	Not reported
Final Monetary Amount: Paid Amount:	Not reported Not reported
Paid Amount:	Not reported
Paid Amount: Final Count:	Not reported Not reported
Paid Amount:	Not reported
Paid Amount: Final Count: Final Amount:	Not reported Not reported Not reported
Paid Amount: Final Count: Final Amount: Found Violation:	Not reported Not reported Not reported Yes
Paid Amount: Final Count: Final Amount: Found Violation: Agency Which Determined Violation:	Not reported Not reported Not reported Yes State
Paid Amount: Final Count: Final Amount: Found Violation: Agency Which Determined Violation: Violation Short Description:	Not reported Not reported Not reported Yes State Used Oil - Generators
Paid Amount: Final Count: Final Amount: Found Violation: Agency Which Determined Violation: Violation Short Description: Date Violation was Determined:	Not reported Not reported Not reported Yes State Used Oil - Generators 20110601
Paid Amount: Final Count: Final Amount: Found Violation: Agency Which Determined Violation: Violation Short Description: Date Violation was Determined: Actual Return to Compliance Date:	Not reported Not reported Not reported Yes State Used Oil - Generators 20110601 20110816
Paid Amount: Final Count: Final Amount: Found Violation: Agency Which Determined Violation: Violation Short Description: Date Violation was Determined: Actual Return to Compliance Date: Return to Compliance Qualifier:	Not reported Not reported Not reported Yes State Used Oil - Generators 20110601 20110816 Documented
Paid Amount: Final Count: Final Amount: Found Violation: Agency Which Determined Violation: Violation Short Description: Date Violation was Determined: Actual Return to Compliance Date: Return to Compliance Qualifier: Violation Responsible Agency:	Not reported Not reported Not reported Yes State Used Oil - Generators 20110601 20110816 Documented State
Paid Amount: Final Count: Final Amount: Found Violation: Agency Which Determined Violation: Violation Short Description: Date Violation was Determined: Actual Return to Compliance Date: Return to Compliance Qualifier: Violation Responsible Agency: Scheduled Compliance Date:	Not reported Not reported Not reported Yes State Used Oil - Generators 20110601 20110816 Documented State Not reported
Paid Amount: Final Count: Final Amount: Found Violation: Agency Which Determined Violation: Violation Short Description: Date Violation was Determined: Actual Return to Compliance Date: Return to Compliance Qualifier: Violation Responsible Agency: Scheduled Compliance Date: Enforcement Identifier:	Not reported Not reported Not reported Yes State Used Oil - Generators 20110601 20110816 Documented State Not reported 001
Paid Amount: Final Count: Final Amount: Found Violation: Agency Which Determined Violation: Violation Short Description: Date Violation was Determined: Actual Return to Compliance Date: Return to Compliance Qualifier: Violation Responsible Agency: Scheduled Compliance Date: Enforcement Identifier: Date of Enforcement Action:	Not reported Not reported Not reported Yes State Used Oil - Generators 20110601 20110816 Documented State Not reported 001 20110620
Paid Amount: Final Count: Final Amount: Found Violation: Agency Which Determined Violation: Violation Short Description: Date Violation was Determined: Actual Return to Compliance Date: Return to Compliance Qualifier: Violation Responsible Agency: Scheduled Compliance Date: Enforcement Identifier: Date of Enforcement Action: Enforcement Responsible Agency:	Not reported Not reported Not reported Yes State Used Oil - Generators 20110601 20110816 Documented State Not reported 001 20110620 State
Paid Amount: Final Count: Final Amount: Found Violation: Agency Which Determined Violation: Violation Short Description: Date Violation was Determined: Actual Return to Compliance Date: Return to Compliance Qualifier: Violation Responsible Agency: Scheduled Compliance Date: Enforcement Identifier: Date of Enforcement Action: Enforcement Responsible Agency: Enforcement Docket Number:	Not reported Not reported Not reported Yes State Used Oil - Generators 20110601 20110816 Documented State Not reported 001 20110620 State Not reported
Paid Amount: Final Count: Final Amount: Found Violation: Agency Which Determined Violation: Violation Short Description: Date Violation was Determined: Actual Return to Compliance Date: Return to Compliance Qualifier: Violation Responsible Agency: Scheduled Compliance Date: Enforcement Identifier: Date of Enforcement Action: Enforcement Responsible Agency:	Not reported Not reported Not reported Yes State Used Oil - Generators 20110601 20110816 Documented State Not reported 001 20110620 State

Database(s)

EDR ID Number EPA ID Number

HANSENS COLLISION LLC (Continued)

Corrective Action Component: Appeal Initiated Date:	No Not reported
Appeal Resolution Date:	Not reported
Disposition Status Date:	Not reported
Disposition Status:	Not reported
Disposition Status Description:	Not reported
Consent/Final Order Sequence Number:Not reported	
Consent/Final Order Respondent Name:	Not reported
Consent/Final Order Lead Agency:	Not reported
Enforcement Type: WRITTEN INFOR	
Enforcement Responsible Person:	Not reported
Enforcement Responsible Sub-Organization:	Not reported
SEP Sequence Number: Not reported	
SEP Expenditure Amount:	Not reported
SEP Scheduled Completion Date:	Not reported
SEP Actual Date:	Not reported
SEP Defaulted Date:	Not reported
SEP Type:	Not reported
SEP Type Description:	Not reported
Proposed Amount:	Not reported
Final Monetary Amount:	Not reported
Paid Amount:	Not reported
Final Count:	Not reported
Final Amount:	Not reported
Found Violation:	Yes
Agency Which Determined Violation:	State
Violation Short Description:	Generators - Records/Reporting
Date Violation was Determined:	20191108
Actual Return to Compliance Date:	20200131
Return to Compliance Qualifier:	Documented
Violation Responsible Agency:	State
Scheduled Compliance Date:	Not reported
Enforcement Identifier:	001
Date of Enforcement Action:	20191113
Enforcement Responsible Agency:	State
Enforcement Docket Number:	Not reported
Enforcement Attorney:	Not reported
Corrective Action Component:	No
Appeal Initiated Date:	Not reported
Appeal Resolution Date:	Not reported
Disposition Status Date:	Not reported
Disposition Status:	Not reported
Disposition Status Description:	Not reported
Consent/Final Order Sequence Number:Not reported	
Consent/Final Order Respondent Name:	Not reported
Consent/Final Order Lead Agency:	Not reported
Enforcement Type: WRITTEN INFOR	•
Enforcement Responsible Person:	Not reported
Enforcement Responsible Sub-Organization:	Not reported
SEP Sequence Number: Not reported	Notreponed
SEP Expenditure Amount:	Not reported
SEP Scheduled Completion Date:	Not reported
SEP Actual Date:	Not reported
SEP Defaulted Date:	•
	Not reported
SEP Type: SEP Type Description:	Not reported Not reported Not reported

Database(s)

EDR ID Number EPA ID Number

HANSENS COLLISION LLC (Continued)

Proposed Amount: Final Monetary Amount: Paid Amount: Final Count: Final Amount:	Not reported Not reported Not reported Not reported Not reported
Found Violation: Agency Which Determined Violation: Violation Short Description: Date Violation was Determined: Actual Return to Compliance Date: Return to Compliance Qualifier: Violation Responsible Agency: Scheduled Compliance Date: Enforcement Identifier: Date of Enforcement Action: Enforcement Responsible Agency:	Yes State Generators - Manifest 20191108 20200131 Documented State Not reported 001 20191113 State
Enforcement Docket Number: Enforcement Attorney: Corrective Action Component: Appeal Initiated Date: Appeal Resolution Date:	Not reported Not reported No Not reported Not reported
Disposition Status Date: Disposition Status: Disposition Status Description: Consent/Final Order Sequence Number:Not reported Consent/Final Order Respondent Name:	Not reported Not reported Not reported Not reported
Consent/Final Order Lead Agency: Enforcement Type: WRITTEN INFO Enforcement Responsible Person: Enforcement Responsible Sub-Organization:	Not reported
SEP Sequence Number:Not reportedSEP Expenditure Amount:SEP Expenditure Amount:SEP Scheduled Completion Date:SEP Actual Date:SEP Actual Date:SEP Type:SEP TypeSEP Type Description:Proposed Amount:Final Monetary Amount:Paid Amount:Final Count:Final Amount:Senal Count:	Not reported Not reported
Found Violation: Agency Which Determined Violation: Violation Short Description: Date Violation was Determined: Actual Return to Compliance Date: Return to Compliance Qualifier: Violation Responsible Agency: Scheduled Compliance Date: Enforcement Identifier: Date of Enforcement Action: Enforcement Responsible Agency: Enforcement Docket Number: Enforcement Attorney:	Yes State Generators - General 20110601 20111026 Documented State Not reported 001 20110816 State Not reported Not reported Not reported

Database(s)

EDR ID Number EPA ID Number

HANSENS COLLISION LLC (Continued)

Corrective Action Component:	No
Appeal Initiated Date:	Not reported
Appeal Resolution Date:	Not reported
Disposition Status Date:	Not reported
Disposition Status:	Not reported
Disposition Status Description:	Not reported
Consent/Final Order Sequence Number:Not reported	
Consent/Final Order Respondent Name:	Not reported
Consent/Final Order Lead Agency:	Not reported
Enforcement Type: WRITTEN INFOR	MAL
Enforcement Responsible Person:	Not reported
Enforcement Responsible Sub-Organization:	Not reported
SEP Sequence Number: Not reported	Hetropolied
SEP Expenditure Amount:	Not reported
SEP Scheduled Completion Date:	Not reported
SEP Actual Date:	
	Not reported
SEP Defaulted Date:	Not reported
SEP Type:	Not reported
SEP Type Description:	Not reported
Proposed Amount:	Not reported
Final Monetary Amount:	Not reported
Paid Amount:	Not reported
Final Count:	Not reported
Final Amount:	Not reported
	Vee
Found Violation:	Yes
Agency Which Determined Violation:	State
Violation Short Description:	Generators - Pre-transport
Date Violation was Determined:	20110601
Actual Return to Compliance Date:	20110816
Return to Compliance Qualifier:	Documented
Violation Responsible Agency:	State
Scheduled Compliance Date:	Not reported
Enforcement Identifier:	001
Date of Enforcement Action:	20110620
Enforcement Responsible Agency:	State
Enforcement Docket Number:	Not reported
Enforcement Attorney:	Not reported
Corrective Action Component:	No
Appeal Initiated Date:	Not reported
Appeal Resolution Date:	Not reported
Disposition Status Date:	Not reported
Disposition Status:	Not reported
Disposition Status Description:	Not reported
Consent/Final Order Sequence Number:Not reported	Not reported
Consent/Final Order Respondent Name:	Not reported
Consent/Final Order Lead Agency:	Not reported
Enforcement Type: WRITTEN INFOR	
Enforcement Responsible Person:	Not reported
Enforcement Responsible Sub-Organization:	Not reported
SEP Sequence Number: Not reported	
SEP Expenditure Amount:	Not reported
SEP Scheduled Completion Date:	Not reported
SEP Actual Date:	Not reported
SEP Defaulted Date:	Not reported
SEP Type:	Not reported
SEP Type Description:	Not reported
	Not reported

Database(s)

EDR ID Number EPA ID Number

HANSENS COLLISION LLC (Continued)

Proposed Amount:	Not reported
Final Monetary Amount:	Not reported
Paid Amount:	Not reported
Final Count:	Not reported
Final Amount:	Not reported
Found Violation:	Yes
Agency Which Determined Violation:	State
Violation Short Description:	State Statute or Regulation
Date Violation was Determined:	20110601
Actual Return to Compliance Date:	20110816
Return to Compliance Qualifier:	Documented
Violation Responsible Agency:	State
Scheduled Compliance Date:	Not reported
Enforcement Identifier:	001
Date of Enforcement Action:	20110620
Enforcement Responsible Agency:	State
Enforcement Docket Number:	Not reported
Enforcement Attorney: Corrective Action Component: Appeal Initiated Date: Appeal Resolution Date: Disposition Status Date: Disposition Status Description: Consent/Final Order Sequence Number:Not reported Consent/Final Order Respondent Name:	Not reported No Not reported Not reported Not reported Not reported Not reported
Consent/Final Order Lead Agency: Enforcement Type: WRITTEN INFOR Enforcement Responsible Person: Enforcement Responsible Sub-Organization: SEP Sequence Number: Not reported SEP Expenditure Amount:	Not reported Not reported Not reported
SEP Scheduled Completion Date:	Not reported
SEP Actual Date:	Not reported
SEP Defaulted Date:	Not reported
SEP Type:	Not reported
SEP Type Description:	Not reported
Proposed Amount:	Not reported
Final Monetary Amount:	Not reported
Paid Amount:	Not reported
Final Count:	Not reported
Final Amount:	Not reported
Found Violation:	Yes
Agency Which Determined Violation: Violation Short Description: Date Violation was Determined: Actual Return to Compliance Date: Return to Compliance Qualifier: Violation Responsible Agency: Scheduled Compliance Date: Enforcement Identifier: Date of Enforcement Action: Enforcement Responsible Agency: Enforcement Docket Number: Enforcement Attorney:	State Generators - Pre-transport 20191108 20200131 Documented State Not reported 001 20191113 State Not reported Not reported Not reported

Database(s)

EDR ID Number EPA ID Number

HANSENS COLLISION LLC (Continued)

Corrective Action Component:	No
Appeal Initiated Date:	Not reported
Appeal Resolution Date:	Not reported
Disposition Status Date:	Not reported
Disposition Status:	Not reported
Disposition Status Description:	Not reported
Consent/Final Order Sequence Number:Not reported	
Consent/Final Order Respondent Name:	Not reported
Consent/Final Order Lead Agency:	Not reported
Enforcement Type: WRITTEN INFOR	
Enforcement Responsible Person:	Not reported
Enforcement Responsible Sub-Organization:	•
	Not reported
SEP Sequence Number: Not reported	Not non-out-oil
SEP Expenditure Amount:	Not reported
SEP Scheduled Completion Date:	Not reported
SEP Actual Date:	Not reported
SEP Defaulted Date:	Not reported
SEP Type:	Not reported
SEP Type Description:	Not reported
Proposed Amount:	Not reported
Final Monetary Amount:	Not reported
Paid Amount:	Not reported
Final Count:	Not reported
Final Amount:	Not reported
Found Violation:	Yes
Agency Which Determined Violation:	State
Violation Short Description:	LDR - General
Date Violation was Determined:	20110601
Actual Return to Compliance Date:	20111026
Return to Compliance Qualifier:	Documented
Violation Responsible Agency:	State
Scheduled Compliance Date:	Not reported
Enforcement Identifier:	001
Date of Enforcement Action:	20110816
Enforcement Responsible Agency:	State
Enforcement Docket Number:	Not reported
Enforcement Attorney:	Not reported
Corrective Action Component:	No
Appeal Initiated Date:	Not reported
Appeal Resolution Date:	Not reported
Disposition Status Date:	Not reported
Disposition Status:	Not reported
Disposition Status Description:	Not reported
Consent/Final Order Sequence Number:Not reported	Notropolitou
Consent/Final Order Respondent Name:	Not reported
Consent/Final Order Lead Agency:	Not reported
Enforcement Type: WRITTEN INFOR	•
Enforcement Responsible Person:	
	Not reported
Enforcement Responsible Sub-Organization:	Not reported
SEP Sequence Number: Not reported	N 1 1
SEP Expenditure Amount:	Not reported
SEP Scheduled Completion Date:	Not reported
SEP Actual Date:	Not reported
SEP Defaulted Date:	Not reported
SEP Type:	
	Not reported
SEP Type Description:	Not reported Not reported

Database(s)

EDR ID Number EPA ID Number

1004722611

HANSENS COLLISION LLC (Continued)

Proposed Amount: Final Monetary Amount: Paid Amount: Final Count: Final Amount:	Not reported Not reported Not reported Not reported Not reported
Found Violation: Agency Which Determined Violation: Violation Short Description: Date Violation was Determined: Actual Return to Compliance Date: Return to Compliance Qualifier: Violation Responsible Agency: Scheduled Compliance Date: Enforcement Identifier: Date of Enforcement Action: Enforcement Responsible Agency: Enforcement Docket Number:	Yes State State Statute or Regulation 20110601 20111026 Documented State Not reported 001 20110816 State Not reported
Enforcement Attorney: Corrective Action Component: Appeal Initiated Date: Appeal Resolution Date: Disposition Status Date: Disposition Status: Disposition Status Description: Consent/Final Order Sequence Number:Not reported Consent/Final Order Respondent Name: Consent/Final Order Lead Agency:	Not reported No Not reported Not reported Not reported Not reported Not reported Not reported Not reported
Enforcement Type: WRITTEN INFOR Enforcement Responsible Person: Enforcement Responsible Sub-Organization: SEP Sequence Number: Not reported SEP Expenditure Amount: SEP Scheduled Completion Date:	MAL Not reported Not reported Not reported Not reported
SEP Actual Date: SEP Defaulted Date: SEP Type: SEP Type Description: Proposed Amount:	Not reported Not reported Not reported Not reported Not reported
Final Monetary Amount: Paid Amount: Final Count: Final Amount: Found Violation:	Not reported Not reported Not reported Yes
Agency Which Determined Violation: Violation Short Description: Date Violation was Determined: Actual Return to Compliance Date: Return to Compliance Qualifier: Violation Responsible Agency: Scheduled Compliance Date: Enforcement Identifier: Date of Enforcement Action: Enforcement Responsible Agency: Enforcement Docket Number: Enforcement Attorney:	State State Statute or Regulation 20110601 20111026 Documented State Not reported 001 20110620 State Not reported Not reported Not reported

Database(s)

EDR ID Number EPA ID Number

HANSENS COLLISION LLC (Continued)

Corrective Action Component: Appeal Initiated Date: Appeal Resolution Date: Disposition Status Date:	No Not reported Not reported Not reported
Disposition Status:	Not reported
Disposition Status Description:	Not reported
Consent/Final Order Sequence Number:Not reported	Not reported
Consent/Final Order Respondent Name:	Not reported
•	Not reported
Consent/Final Order Lead Agency: Enforcement Type: WRITTEN INFOR	
Enforcement Responsible Person: Enforcement Responsible Sub-Organization:	Not reported Not reported
SEP Sequence Number: Not reported	Not reported
SEP Expenditure Amount:	Not reported
•	Not reported Not reported
SEP Scheduled Completion Date: SEP Actual Date:	
SEP Defaulted Date:	Not reported
	Not reported
SEP Type:	Not reported
SEP Type Description:	Not reported
Proposed Amount:	Not reported
Final Monetary Amount:	Not reported
Paid Amount:	Not reported
Final Count:	Not reported
Final Amount:	Not reported
Found Violation:	Yes
Agency Which Determined Violation:	State
Violation Short Description:	Generators - Records/Reporting
Date Violation was Determined:	20110601
Actual Return to Compliance Date:	20110816
Return to Compliance Qualifier:	Documented
Violation Responsible Agency:	State
Scheduled Compliance Date:	Not reported
Enforcement Identifier:	001
Date of Enforcement Action:	20110620
Enforcement Responsible Agency:	State
Enforcement Docket Number:	Not reported
Enforcement Attorney:	Not reported
Corrective Action Component:	No
Appeal Initiated Date:	Not reported
Appeal Resolution Date:	Not reported
Disposition Status Date:	Not reported
Disposition Status:	Not reported
Disposition Status Description:	Not reported
Consent/Final Order Sequence Number:Not reported	
Consent/Final Order Respondent Name:	Not reported
Consent/Final Order Lead Agency:	Not reported
Enforcement Type: WRITTEN INFOR	•
Enforcement Responsible Person:	Not reported
Enforcement Responsible Sub-Organization:	Not reported
SEP Sequence Number: Not reported	
SEP Expenditure Amount:	Not reported
SEP Scheduled Completion Date:	Not reported
SEP Actual Date:	Not reported
SEP Defaulted Date:	Not reported
SEP Type:	
	NOLIEDOILED
SEP Type Description:	Not reported Not reported

1004722611

Database(s)

EDR ID Number EPA ID Number

1004722611

HANSENS COLLISION LLC (Continued)	10047
Proposed Amount:	Not reported
Final Monetary Amount:	Not reported
Paid Amount:	Not reported
Final Count:	Not reported
Final Amount:	Not reported
Evaluation Action Summary:	
Evaluation Date:	20110601
Evaluation Responsible Agency:	State
Found Violation:	Yes
Evaluation Type Description:	COMPLIANCE EVALUATION INSPECTION ON-SITE
Evaluation Responsible Person Identifier:	Not reported
Evaluation Responsible Sub-Organization:	Not reported
Actual Return to Compliance Date:	20111026
Scheduled Compliance Date:	Not reported
Date of Request:	Not reported
Date Response Received: Request Agency:	Not reported
Former Citation:	Not reported Not reported
	•
Evaluation Date:	20110601
Evaluation Responsible Agency:	State
Found Violation: Evaluation Type Description:	Yes COMPLIANCE EVALUATION INSPECTION ON-SITE
Evaluation Responsible Person Identifier:	Not reported
Evaluation Responsible Sub-Organization:	Not reported
Actual Return to Compliance Date:	20111026
Scheduled Compliance Date:	Not reported
Date of Request:	Not reported
Date Response Received:	Not reported
Request Agency:	Not reported
Former Citation:	Not reported
Evaluation Date:	20191108
Evaluation Responsible Agency:	State
Found Violation:	Yes
Evaluation Type Description:	COMPLIANCE EVALUATION INSPECTION ON-SITE
Evaluation Responsible Person Identifier:	Not reported
Evaluation Responsible Sub-Organization: Actual Return to Compliance Date:	Not reported
Scheduled Compliance Date:	20200131 Not reported
Date of Request:	Not reported
Date Response Received:	Not reported
Request Agency:	Not reported
Former Citation:	Not reported
Evaluation Date:	20110601
Evaluation Responsible Agency:	State
Found Violation:	Yes
Evaluation Type Description:	COMPLIANCE EVALUATION INSPECTION ON-SITE
Evaluation Responsible Person Identifier:	Not reported
Evaluation Responsible Sub-Organization:	Not reported
Actual Return to Compliance Date:	20110816 Not reported
Scheduled Compliance Date: Date of Reguest:	Not reported Not reported
Date Response Received:	Not reported
Request Agency:	Not reported
1 3	

Database(s)

EDR ID Number **EPA ID Number**

HANSENS COLLISION LLC (Continued)

1004722611 Former Citation: Not reported 20191108 **Evaluation Date:** Evaluation Responsible Agency: State Found Violation: Yes **Evaluation Type Description:** COMPLIANCE EVALUATION INSPECTION ON-SITE Evaluation Responsible Person Identifier: Not reported Evaluation Responsible Sub-Organization: Not reported Actual Return to Compliance Date: 20200131 Scheduled Compliance Date: Not reported Date of Request: Not reported Not reported Date Response Received: Request Agency: Not reported Former Citation: Not reported 20191108 **Evaluation Date: Evaluation Responsible Agency:** State Found Violation: Yes COMPLIANCE EVALUATION INSPECTION ON-SITE **Evaluation Type Description:** Evaluation Responsible Person Identifier: Not reported Evaluation Responsible Sub-Organization: Not reported Actual Return to Compliance Date: 20200131 Scheduled Compliance Date: Not reported Date of Request: Not reported Date Response Received: Not reported Request Agency: Not reported Former Citation: Not reported 20110601 **Evaluation Date: Evaluation Responsible Agency:** State Found Violation: Yes Evaluation Type Description: COMPLIANCE EVALUATION INSPECTION ON-SITE Evaluation Responsible Person Identifier: Not reported Evaluation Responsible Sub-Organization: Not reported 20111026 Actual Return to Compliance Date: Scheduled Compliance Date: Not reported Date of Request: Not reported Date Response Received: Not reported Request Agency: Not reported Former Citation: Not reported **Evaluation Date:** 20110601 **Evaluation Responsible Agency:** State Found Violation: Yes Evaluation Type Description: COMPLIANCE EVALUATION INSPECTION ON-SITE Evaluation Responsible Person Identifier: Not reported Evaluation Responsible Sub-Organization: Not reported 20110816 Actual Return to Compliance Date: Scheduled Compliance Date: Not reported Date of Request: Not reported Date Response Received: Not reported Request Agency: Not reported Former Citation: Not reported **Evaluation Date:** 20110601 Evaluation Responsible Agency: State Found Violation: Yes

EDR ID Number Database(s) **EPA ID Number**

HANSENS COLLISION LLC (Continued)

Evaluation Type Description: Evaluation Responsible Person Identifier: Evaluation Responsible Sub-Organization: Actual Return to Compliance Date: Scheduled Compliance Date: Date of Request: Date Response Received: Request Agency: Former Citation:

Evaluation Date: Evaluation Responsible Agency: Found Violation: Evaluation Type Description: Evaluation Responsible Person Identifier: Evaluation Responsible Sub-Organization: Actual Return to Compliance Date: Scheduled Compliance Date: Date of Request: Date Response Received: Request Agency: Former Citation:

Evaluation Date: Evaluation Responsible Agency: Found Violation: Evaluation Type Description: Evaluation Responsible Person Identifier: Evaluation Responsible Sub-Organization: Actual Return to Compliance Date: Scheduled Compliance Date: Date of Request: Date Response Received: Request Agency: Former Citation:

Evaluation Date: Evaluation Responsible Agency: Found Violation: **Evaluation Type Description:** Evaluation Responsible Person Identifier: Evaluation Responsible Sub-Organization: Actual Return to Compliance Date: Scheduled Compliance Date: Date of Request: Date Response Received: Request Agency: Former Citation:

Evaluation Date: Evaluation Responsible Agency: Found Violation: Evaluation Type Description: Evaluation Responsible Person Identifier: Evaluation Responsible Sub-Organization: Actual Return to Compliance Date: Scheduled Compliance Date:

COMPLIANCE EVALUATION INSPECTION ON-SITE Not reported Not reported 20110816 Not reported Not reported Not reported Not reported Not reported 20191108 State Yes COMPLIANCE EVALUATION INSPECTION ON-SITE Not reported Not reported 20200131 Not reported Not reported Not reported Not reported Not reported 20110601 State Yes COMPLIANCE EVALUATION INSPECTION ON-SITE Not reported Not reported 20111026 Not reported Not reported Not reported Not reported Not reported 20110601 State Yes COMPLIANCE EVALUATION INSPECTION ON-SITE Not reported Not reported 20111026 Not reported Not reported Not reported Not reported Not reported 20110601 State Yes COMPLIANCE EVALUATION INSPECTION ON-SITE Not reported

Not reported

Not reported

20111026

1004722611

Database(s)

EDR ID Number EPA ID Number

1004722611

Date of Request: Date Response Received:	Not reported Not reported
Request Agency:	Not reported
Former Citation:	Not reported
Evaluation Date:	20110601
Evaluation Responsible Agency:	State
Found Violation:	Yes
Evaluation Type Description:	COMPLIANCE EVALUATION INSPECTION ON-SITE
Evaluation Responsible Person Identifier:	Not reported
Evaluation Responsible Sub-Organization:	Not reported
Actual Return to Compliance Date:	20110816
Scheduled Compliance Date:	Not reported
Date of Request:	Not reported
Date Response Received:	Not reported
Request Agency:	Not reported
Former Citation:	Not reported

K49	521 S ASHLEY	
SSW	521 S ASHLEY	
1/8-1/4	WASHTENAW (County), MI 48103	
0.185 mi.		
977 ft.	Site 3 of 4 in cluster K	
Relative:	BEA:	
Lower	Name:	521 S ASHLEY
Actual:	Address:	521 S ASHLEY
819 ft.	City,State,Zip:	MI 48103
	Secondary Address:	Not reported
	BEA Number:	Not reported
	District:	Not reported
	Date Received:	09/29/2004
	Submitter Name:	Not reported
	Petition Determination:	Not reported
	Petition Disclosure:	Not reported
	Category:	Not reported
	Determination 20107A:	Not reported
	Reviewer:	Not reported
	Division Assigned:	Not reported
	Location ID:	81000800
	Submittal Type:	Baseline Environmental Assessment
	Submittal Number:	P200400577JK
	Approval Status:	RRD Received
	Workflow Status:	Submitted
	Date Submitted:	2004-09-30 08:24:32
	Date Completed:	Not reported
	Township:	Ann Arbor City
	Work Unit:	Jackson
	Comments:	Not reported
	Organization:	Morningside Ann Arbor LLC
	Contact:	Ronald Mucha
	Contact Type:	Submitter Contact

BEA S127500150 N/A

Database(s)

EDR ID Number EPA ID Number

K50 SSW 1/8-1/4 0.185 mi. 977 ft.	A & L PARTS INC 521 S ASHLEY ST ANN ARBOR, MI 48103 Site 4 of 4 in cluster K		LUST UST BEA	U000714612 N/A
977 ft. Relative: Lower Actual: 819 ft.	Site 4 of 4 in cluster K LUST: Name: Address: City,State,Zip: Facility ID: Source: Owner Name: Owner Address: Owner City,St,Zip: Owner Contact: Owner Contact: Owner Phone: Country: District: Site Name: Latitude: Longitude: Date of Collection: Method of Collection: Method of Collection: Accuracy: Accuracy Value Unit: Horizontal Data: Point Line Area: Desc Category: Regulatory Program: Risk Condition: Project Manager: Senate District: House District: US Congressional District:	A & L PARTS INC 521 S ASHLEY ST ANN ARBOR, MI 48103- 00015177 STATE OF MICHIGAN A& L Parts Inc Not reported UNKNOWN, MI Not reported USA Jackson A&I Parts 42.27567 -83.74987 01/11/2001 Address Matching-House Number 100 FEET NAD83 POINT Plant Entrance (Freight) Not reported Not reported		
	Leak Number: Release Date: Substance Released: Release Status: Release Closed Date: UST: Name: Address: City,State,Zip: Facility Type: Facility Type: Facility ID: Owner Name: Owner Address: Owner City: Owner Cottact: Owner Zip: Owner Contact: Owner Phone: Contact Phone: Date of Collection: Accuracy: Horizontal Datum:	C-0564-92 04/08/1992 Not reported Closed 11/12/1992 A & L PARTS INC 521 S ASHLEY ST ANN ARBOR 48103-4905 CLOSED 00015177 A & L PARTS INC 529 S MAIN ST ANN ARBOR MI 48104-2920 Not reported 7346654411 ROBERT WINKLE (734) 665-4411 01/11/2001 100 NAD83		

Database(s)

EDR ID Number EPA ID Number

U000714612

A & L PARTS INC (Continued)

Accuracy Value Unit: FEET STATE OF MICHIGAN Source: POINT Point Line Area: Desc Category: Plant Entrance (Freight) Method of Collection: Address Matching-House Number Region 2 - Jackson District Office District: Tank ID: 2 6000 Capacity: Tank Status: Removed from Ground Substance: Gasoline 04/07/1976 Install Date: 04/08/1992 Remove Date: Tank Number: Not reported Tank Details Compartments: Not reported Tank Release Detection: Not reported Pipe Release Detection: Not reported **Piping Material:** Not reported Piping Type: Not reported Tank Construction: Not reported Impressed Device: Not reported 42.27567 Latitude: Longitude: -83.74987 Name: A & L PARTS INC Address: 521 S ASHLEY ST City,State,Zip: ANN ARBOR 48103-4905 Facility Type: CLOSED Facility ID: 00015177 **Owner Name:** A & L PARTS INC 529 S MAIN ST Owner Address: ANN ARBOR Owner City: **Owner State:** MI Owner Zip: 48104-2920 **Owner Contact:** Not reported Owner Phone: 7346654411 ROBERT WINKLE Contact: Contact Phone: (734) 665-4411 Date of Collection: 01/11/2001 Accuracy: 100 Horizontal Datum: NAD83 Accuracy Value Unit: FEET STATE OF MICHIGAN Source: Point Line Area: POINT Plant Entrance (Freight) Desc Category: Address Matching-House Number Method of Collection: Region 2 - Jackson District Office District: Tank ID: 1 Capacity: 6000 Tank Status: Removed from Ground Gasoline Substance: Install Date: 04/07/1976 Remove Date: 04/08/1992 Tank Number: Not reported Tank Details Compartments: Not reported Tank Release Detection: Not reported Pipe Release Detection: Not reported **Piping Material:** Not reported

Not reported Not reported

Not reported

42.27567

-83.74987

Database(s)

EDR ID Number EPA ID Number

A & L PARTS INC (Continued)

Piping Type:
Tank Construction:
Impressed Device:
Latitude:
Longitude:

BEA:

Name: Address: City,State,Zip: Secondary Address: **BEA Number:** District: Date Received: Submitter Name: Petition Determination: Petition Disclosure: Category: Determination 20107A: Reviewer: **Division Assigned:** Location ID: Submittal Type: Submittal Number: Approval Status: Workflow Status: Date Submitted: Date Completed: Township: Work Unit: Comments: Organization: Contact: Contact Type:

Not reported 521 S ASHLEY ANN ARBOR CITY, MI Not reported 577 Jackson 09/29/2004 Morningside Ann Arbor LLC Affirmed 1 Ν No Request katkov ERD Not reported Not reported

WNW 305 W LIBERTY ST 1/8-1/4 ANN ARBOR, MI 48103 0.187 mi.

Site 2 of 4 in cluster M

RCRA NonGen / NLR:

Handler Name:

EPA ID: Contact Name:

Handler Address:

Contact Address:

Contact Fax:

Contact Email:

Contact Title:

EPA Region:

Land Type:

Handler City, State, Zip:

Contact City, State, Zip:

Contact Telephone:

MORNINGSIDE ANN ARBOR LLC

Date Form Received by Agency:

Federal Waste Generator Description:

M51

988 ft.

Lower

Actual:

819 ft.

Relative:

RCRA NonGen / NLR 1010564624 MIK784869687

20150904 MORNINGSIDE ANN ARBOR LLC 305 W LIBERTY ST

305 W LIBERTY ST ANN ARBOR, MI 48103 MIK784869687 RONALD MUCHA Not reported 312-804-2134 312-280-5353 RMUCHA@MORNINGSIDEUSA.COM Not reported 05 Private Not a generator, verified

Database(s)

EDR ID Number EPA ID Number

1010564624

MORNINGSIDE ANN ARBOR LLC (Continued)

Non-Notifier: Not reported **Biennial Report Cycle:** Not reported Not reported Accessibility: Active Site Indicator: Not reported State District Owner: Not reported State District: Not reported 223 W ERIE ST, 3RD FLOOR Mailing Address: Mailing City, State, Zip: CHICAGO, IL 60654 Owner Name: MORNINGSIDE ANN ARBOR LLC (PROPERTY OWNE Owner Type: Private MORNINGSIDE ANN ARBOR LLC (PROPERTY OWNE **Operator Name:** Operator Type: Private Short-Term Generator Activity: No Importer Activity: No Mixed Waste Generator: No Transporter Activity: No Transfer Facility Activity: No Recycler Activity with Storage: No Small Quantity On-Site Burner Exemption: No Smelting Melting and Refining Furnace Exemption: No **Underground Injection Control:** No Off-Site Waste Receipt: No Universal Waste Indicator: No Universal Waste Destination Facility: No Federal Universal Waste: No Active Site Fed-Reg Treatment Storage and Disposal Facility: Not reported Active Site Converter Treatment storage and Disposal Facility: Not reported Active Site State-Reg Treatment Storage and Disposal Facility: Not reported Active Site State-Reg Handler: Federal Facility Indicator: Not reported Hazardous Secondary Material Indicator: NN Sub-Part K Indicator: Not reported Commercial TSD Indicator: No Treatment Storage and Disposal Type: Not reported 2018 GPRA Permit Baseline: Not on the Baseline 2018 GPRA Renewals Baseline: Not on the Baseline Permit Renewals Workload Universe: Not reported Permit Workload Universe: Not reported Permit Progress Universe: Not reported Post-Closure Workload Universe: Not reported Closure Workload Universe: Not reported 202 GPRA Corrective Action Baseline: No Corrective Action Workload Universe: No Subject to Corrective Action Universe: No Non-TSDFs Where RCRA CA has Been Imposed Universe: No TSDFs Potentially Subject to CA Under 3004 (u)/(v) Universe: No TSDFs Only Subject to CA under Discretionary Auth Universe: No Corrective Action Priority Ranking: No NCAPS ranking **Environmental Control Indicator:** No Institutional Control Indicator: No Human Exposure Controls Indicator: N/A Groundwater Controls Indicator: N/A Operating TSDF Universe: Not reported Full Enforcement Universe: Not reported Significant Non-Complier Universe: No Unaddressed Significant Non-Complier Universe: No Addressed Significant Non-Complier Universe: No

Map ID		MAP FINDIN	IGS			
Direction Distance Elevation	Site				Database(s)	EDR ID Number EPA ID Number
	MORNINGSIDE ANN ARBOR LLC (Con	ntinued)				1010564624
	Significant Non-Complier With a Co	mpliance Schedule U	niverse:	No		
	Financial Assurance Required: Handler Date of Last Change:			Not reported 20150909		
	Recognized Trader-Importer:			20150909 No		
	Recognized Trader-Exporter:			No		
	Importer of Spent Lead Acid Batteri			No		
	Exporter of Spent Lead Acid Batteri	es:		No		
	Recycler Activity Without Storage:			Not reported		
	Manifest Broker: Sub-Part P Indicator:			Not reported No		
	Sub-Fait F Indicator.		I	INU		
	Hazardous Waste Summary:					
	Waste Code:	D001				
	Waste Description:	IGNITABLE WASTE	Ξ			
	Handler - Owner Operator: Owner/Operator Indicator:	C	Owner			
	Owner/Operator Name:			DE ANN ARBOR	LLC.	
	Legal Status:		Private		LLO	
	Date Became Current:		20041201			
	Date Ended Current:	Ν	Not reported			
	Owner/Operator Address:		Not reported			
	Owner/Operator City,State,Zip:		Not reported			
	Owner/Operator Telephone:		Not reported			
	Owner/Operator Telephone Ext: Owner/Operator Fax:		Not reported Not reported			
	Owner/Operator Email:		Not reported			
	Owner/Operator Indicator:	C	Owner			
	Owner/Operator Name:			DE ANN ARBOR	LLC (PROPERT)	YOWNE
	Legal Status:		Private		- (-	
	Date Became Current:	2	20041201			
	Date Ended Current:		Not reported			
	Owner/Operator Address:		Not reported			
	Owner/Operator City,State,Zip: Owner/Operator Telephone:		Not reported			
	Owner/Operator Telephone Ext:		Not reported Not reported			
	Owner/Operator Fax:		Not reported			
	Owner/Operator Email:		Not reported			
	Owner/Operator Indicator:		Operator			
	Owner/Operator Name:			DE ANN ARBOR	LLC (PROPERTY	YOWNE
	Legal Status:		Private			
	Date Became Current:		20041201			
	Date Ended Current: Owner/Operator Address:		Not reported Not reported			
	Owner/Operator City,State,Zip:		Not reported			
	Owner/Operator Telephone:		Not reported			
	Owner/Operator Telephone Ext:		Not reported			
	Owner/Operator Fax:		Not reported			
	Owner/Operator Email:	Ν	Not reported			
	Owner/Operator Indicator:	C	Operator			
	Owner/Operator Name:	N	MORNINGS	DE ANN ARBOR	LLC	
	Legal Status:	F	Private			

Map ID Direction Distance Elevation Site

Database(s)

EDR ID Number EPA ID Number

ORNINGSIDE ANN ARBOR LLC (Con	tinued)		1010564624
Date Became Current:		20041201	
Date Ended Current:		Not reported	
Owner/Operator Address:		Not reported	
Owner/Operator City,State,Zip:		Not reported	
Owner/Operator Telephone:		Not reported	
Owner/Operator Telephone Ext:		Not reported	
Owner/Operator Fax:		Not reported	
Owner/Operator Email:		Not reported	
		Notreponeu	
Historic Generators:			
Receive Date:		20070406	
Handler Name: MORNINGS	SIDE ANN ARBOR	LLC	
Federal Waste Generator Description	n:	Conditionally Exempt Small Quantity Generator	
State District Owner:		Not reported	
Large Quantity Handler of Universal	Waste:	No	
Recognized Trader Importer:		No	
Recognized Trader Exporter:		No	
Spent Lead Acid Battery Importer:		No	
Spent Lead Acid Battery Exporter:		No	
Current Record:		No	
Non Storage Recycler Activity: Electronic Manifest Broker:		Not reported	
Electronic Manifest Broker.		Not reported	
Receive Date:		20150904	
	SIDE ANN ARBOR	LLC	
Federal Waste Generator Description	n:	Not a generator, verified	
State District Owner:		Not reported	
Large Quantity Handler of Universal	Waste:	No	
Recognized Trader Importer:		No	
Recognized Trader Exporter:		No	
Spent Lead Acid Battery Importer:		No	
Spent Lead Acid Battery Exporter:		No	
Current Record:		Yes	
		Not reported	
Non Storage Recycler Activity: Electronic Manifest Broker:		•	
Electronic Manilest Broker.		Not reported	
List of NAICS Codes and Descriptions:			
NAICS Code:	531311		
NAICS Description:	RESIDENTIAL PR	ROPERTY MANAGERS	
NAICS Code:	562910		
NAICS Description:	REMEDIATION S	ERVICES	
NAICS Code:	72211		
NAICS Description:	FULL-SERVICE R	RESTAURANTS	
Facility Has Received Notices of Violati	ons:		
Violations:		No Violations Found	
Evaluation Action Summary:			
Evaluations:		No Evaluations Found	

Database(s)

EDR ID Number EPA ID Number

52 NW 1/8-1/4 0.189 mi. 998 ft.	ANN ARBOR IMPLEMENT CO 210 S 1ST ST ANN ARBOR, MI 48104		LUST UST WDS	U000715216 N/A
Relative: Lower Actual: 818 ft.	LUST: Name: Address: City,State,Zip: Facility ID: Source: Owner Name: Owner Address: Owner Cottact: Owner Contact: Owner Contact: Owner Phone: Country: District: Site Name: Latitude: Longitude: Date of Collection: Accuracy: Accuracy Value Unit: Horizontal Data: Point Line Area: Desc Category: Regulatory Program: Risk Condition: Project Manager: Senate District: House District: US Congressional District:	ANN ARBOR IMPLEMENT CO 210 S 1ST ST ANN ARBOR, MI 48104- 00035555 STATE OF MICHIGAN AnnArbor Implement Co Not reported UNKNOWN, MI Not reported USA Jackson Ann Arbor Implement 42.28031 -83.75120 01/11/2001 Address Matching-House Number 100 FEET NAD83 POINT Plant Entrance (Freight) Not reported Not reported		
	Release Status: Release Closed Date: UST: Name: Address: City,State,Zip:	Closed 10/06/1993 ANN ARBOR IMPLEMENT CO 210 S 1ST ST ANN ARBOR 48104-1306		
	Facility Type: Facility Type: Facility ID: Owner Name: Owner Address: Owner City: Owner City: Owner Zip: Owner Zip: Owner Contact: Owner Phone: Contact: Contact Phone: Date of Collection: Accuracy: Horizontal Datum:	CLOSED 00035555 ANN ARBOR IMPLEMENT CO 3614 WINDWHEEL PT PINCKNEY MI 48169-8437 Not reported 7346632495 PAUL E. LOHR (734) 663-2495 01/11/2001 100 NAD83		

Database(s)

EDR ID Number **EPA ID Number**

ANN ARBOR IMPLEMENT CO (Continued)

Accuracy Value Unit: FEET STATE OF MICHIGAN Source: Point Line Area: POINT Desc Category: Plant Entrance (Freight) Address Matching-House Number Method of Collection: Region 2 - Jackson District Office District: Tank ID: 1 1000 Capacity: Tank Status: Removed from Ground Substance: Gasoline Install Date: 01/01/1976 06/11/1993 Remove Date: Tank Number: Not reported Tank Details Compartments: Not reported Tank Release Detection: Not reported Not reported Pipe Release Detection: Piping Material: Not reported Piping Type: Not reported Tank Construction: Not reported Impressed Device: Not reported Latitude: 42.28031 Longitude: -83.75120

WDS:

ANN ARBOR IMPLEMENT Name: Address: 210 S 1ST ST City,State,Zip: ANN ARBOR, MI 48104 Site Id: MIG000040501 WMD Id: 417046 Site Specific Name: ANN ARBOR IMPLEMENT Mailing Address: 210 S 1ST ST Mailing City/State/Zip: 48104 Mailing County: WASHTENAW

40

M53 WNW 1/8-1/4 0.192 mi. 1016 ft.	J B'S AUTO SERVICE 325 W LIBERTY ST ANN ARBOR, MI 48103 Site 3 of 4 in cluster M	
Relative:	UST:	
Lower	Name:	J B'S AUTO SERVICE
Actual:	Address:	325 W LIBERTY ST
819 ft.	City,State,Zip:	ANN ARBOR 48103-4340
	Facility Type:	CLOSED
	Facility ID:	00011355
	Owner Name:	FIFTH AVENUE LIMITED PARTNERSHIP
	Owner Address:	202 E MADISON
	Owner City:	ANN ARBOR
	Owner State:	MI
	Owner Zip:	48104
	Owner Contact:	Not reported
	Owner Phone:	7347618990
	Contact:	Alex de Parry
	Contact Phone:	(734) 761-8990
	Date of Collection:	06/10/2003

Accuracy:

UST U004225570 N/A

U000715216

TC6744442.11s Page 180

Database(s)

EDR ID Number EPA ID Number

J B'S AUTO SERVICE (Continued)

SAUTO SERVICE (Continued)	
Horizontal Datum:	NAD83
Accuracy Value Unit:	FEET
Source:	STATE OF MICHIGAN
Point Line Area:	POINT
Desc Category:	Plant Entrance (Freight)
Method of Collection:	GPS Code Meas. Standard Positioning Service SA Off
District:	Region 2 - Jackson District Office
Tank ID:	3
Capacity:	6000
Tank Status:	Removed from Ground
Substance:	Gasoline
Install Date:	05/06/1974
Remove Date:	06/30/2014
Tank Number:	Not reported
Tank Details Compartments:	Not reported
Tank Release Detection:	Not reported
Pipe Release Detection:	Not reported
Piping Material:	Not reported
Piping Type:	Not reported
Tank Construction:	Not reported
Impressed Device:	Yes
Latitude:	42.27889
Longitude:	-83.75135
201.91.4401	
Name:	J B'S AUTO SERVICE
Address:	325 W LIBERTY ST
City,State,Zip:	ANN ARBOR 48103-4340
Facility Type:	CLOSED
Facility ID:	00011355
Owner Name:	FIFTH AVENUE LIMITED PARTNERSHIP
Owner Address:	202 E MADISON
Owner City:	ANN ARBOR
Owner State:	MI
Owner Zip:	48104
Owner Contact:	Not reported
Owner Phone:	7347618990
Contact:	Alex de Parry
Contact Phone:	(734) 761-8990
Date of Collection:	06/10/2003
Accuracy:	40
Horizontal Datum:	NAD83
Accuracy Value Unit:	FEET
Source:	STATE OF MICHIGAN
Point Line Area:	POINT
Desc Category:	Plant Entrance (Freight)
Method of Collection:	GPS Code Meas. Standard Positioning Service SA Off
District:	Region 2 - Jackson District Office
Tank ID:	2
Capacity:	4000
Tank Status:	Removed from Ground
Substance:	Gasoline
Install Date:	05/06/1974
Remove Date:	06/30/2014
Tank Number:	Not reported
Tank Details Compartments:	Not reported
Tank Release Detection:	Not reported
Pipe Release Detection:	Not reported
,	

Database(s)

EDR ID Number **EPA ID Number**

J B'S AUTO SERVICE (Continued)

Piping Type:

Latitude:

Name: Address:

Longitude:

Facility Type:

Owner Name:

Owner City:

Owner Zip:

Contact:

Accuracy:

Source:

District:

Tank ID:

Capacity:

Tank Status:

Substance:

Install Date:

Piping Type:

Latitude:

Longitude:

Owner State:

Facility ID:

Piping Material: Not reported Not reported Tank Construction: Not reported Impressed Device: Yes 42.27889 -83.75135 J B'S AUTO SERVICE 325 W LIBERTY ST City,State,Zip: ANN ARBOR 48103-4340 CLOSED 00011355 FIFTH AVENUE LIMITED PARTNERSHIP Owner Address: 202 E MADISON ANN ARBOR MI 48104 **Owner Contact:** Not reported Owner Phone: 7347618990 Alex de Parry Contact Phone: (734) 761-8990 06/10/2003 Date of Collection: 40 Horizontal Datum: NAD83 Accuracy Value Unit: FEET STATE OF MICHIGAN POINT Point Line Area: Desc Category: Plant Entrance (Freight) GPS Code Meas. Standard Positioning Service SA Off Method of Collection: Region 2 - Jackson District Office 1 2000 Removed from Ground Gasoline 05/06/1974 06/30/2014 Remove Date: Tank Number: Not reported Tank Details Compartments: Not reported Not reported Tank Release Detection: Pipe Release Detection: Not reported Piping Material: Not reported Not reported Tank Construction: Not reported Impressed Device: Yes 42.27889 -83.75135

N54 South 1/8-1/4 0.199 mi. 1049 ft.	A AND L PARTS INC 529 S MAIN ST ANN ARBOR, MI 48104 Site 2 of 2 in cluster N		RCRA NonGen / NLR FINDS ECHO	1000309441 MID016708299
Relative: Lower Actual: 821 ft.	RCRA NonGen / NLR: Date Form Received by Agency: Handler Name: Handler Address: Handler City,State,Zip:	A AND L PARTS INC	20021231 529 S MAIN ST ANN ARBOR, MI 48104	

EDR ID Number Database(s) EPA ID Number

1000309441

A AND L PARTS INC (Continued)

EPA ID: MID016708299 Contact Name: ROBERT WINKLE Contact Address: 529 S MAIN ST Contact City, State, Zip: ANN ARBOR, MI 48104 Contact Telephone: 313-665-4411 Contact Fax: Not reported Contact Email: Not reported Contact Title: Not reported EPA Region: 05 Land Type: Other Federal Waste Generator Description: Not a generator, verified Non-Notifier: Not reported **Biennial Report Cycle:** Not reported Accessibility: Not reported Active Site Indicator: Not reported State District Owner: Not reported Not reported State District: Mailing Address: 529 S MAIN ST Mailing City, State, Zip: ANN ARBOR, MI 48104 NO ACTIVE O/OP AS NOT GENERATING WASTE Owner Name: Owner Type: Private **Operator Name:** NO ACTIVE O/OP AS NOT GENERATING WASTE Operator Type: Private Short-Term Generator Activity: No Importer Activity: No Mixed Waste Generator: No Transporter Activity: No Transfer Facility Activity: No Recycler Activity with Storage: No Small Quantity On-Site Burner Exemption: No Smelting Melting and Refining Furnace Exemption: No **Underground Injection Control:** No Off-Site Waste Receipt: No Universal Waste Indicator: No Universal Waste Destination Facility: No Federal Universal Waste: No Active Site Fed-Reg Treatment Storage and Disposal Facility: Not reported Active Site Converter Treatment storage and Disposal Facility: Not reported Active Site State-Reg Treatment Storage and Disposal Facility: Not reported Active Site State-Reg Handler: ---Federal Facility Indicator: Not reported Hazardous Secondary Material Indicator: NN Sub-Part K Indicator: Not reported Commercial TSD Indicator: No Treatment Storage and Disposal Type: Not reported 2018 GPRA Permit Baseline: Not on the Baseline 2018 GPRA Renewals Baseline: Not on the Baseline Permit Renewals Workload Universe: Not reported Permit Workload Universe: Not reported Permit Progress Universe: Not reported Post-Closure Workload Universe: Not reported Closure Workload Universe: Not reported 202 GPRA Corrective Action Baseline: No Corrective Action Workload Universe: No Subject to Corrective Action Universe: No Non-TSDFs Where RCRA CA has Been Imposed Universe: No TSDFs Potentially Subject to CA Under 3004 (u)/(v) Universe: No

Database(s)

EDR ID Number EPA ID Number

1000309441

A AND L PARTS INC (Continued)

TSDFs Only Subject to CA under Discretionary Auth Universe: Corrective Action Priority Ranking:	No No NCAPS ranking
Environmental Control Indicator:	No
Institutional Control Indicator:	No
Human Exposure Controls Indicator:	N/A
Groundwater Controls Indicator:	N/A
Operating TSDF Universe:	Not reported
Full Enforcement Universe:	Not reported
Significant Non-Complier Universe:	No
Unaddressed Significant Non-Complier Universe:	No
Addressed Significant Non-Complier Universe:	No
Significant Non-Complier With a Compliance Schedule Universe:	No
Financial Assurance Required:	Not reported
Handler Date of Last Change:	20110303
Recognized Trader-Importer:	No
Recognized Trader-Exporter:	No
Importer of Spent Lead Acid Batteries:	No
Exporter of Spent Lead Acid Batteries:	No
Recycler Activity Without Storage:	Not reported
Manifest Broker:	Not reported
Sub-Part P Indicator:	No

Hazardous Waste Summary: Waste Code: Waste Description:

D001 IGNITABLE WASTE

Handler - Owner Operator: Owner/Operator Indicator: Owner/Operator Name: Legal Status: Date Became Current: Date Ended Current: Owner/Operator Address: Owner/Operator City,State,Zip: Owner/Operator Telephone: Owner/Operator Telephone Ext: Owner/Operator Fax: Owner/Operator Email:

Owner/Operator Indicator: Owner/Operator Name: Legal Status: Date Became Current: Date Ended Current: Owner/Operator Address: Owner/Operator City,State,Zip: Owner/Operator Telephone: Owner/Operator Telephone Ext: Owner/Operator Fax: Owner/Operator Email:

Owner/Operator Indicator: Owner/Operator Name: Legal Status: Date Became Current: Operator NO ACTIVE O/OP AS NOT GENERATING WASTE Private 20020101 Not reported Not reported

Private 20020101 Not reported Owner

NO ACTIVE O/OP AS NOT GENERATING WASTE Private 20020101

Database(s)

EDR ID Number EPA ID Number

1000309441

A AND L PARTS INC (Continued)

A AND L PARTS INC (Continued)	100
Date Ended Current:	Not reported
Owner/Operator Address:	Not reported
Owner/Operator City,State,Zip:	Not reported
Owner/Operator Telephone:	Not reported
Owner/Operator Telephone Ext:	Not reported
Owner/Operator Fax:	Not reported
Owner/Operator Email:	Not reported
Owner/Operator Indicator:	Owner
Owner/Operator Name:	NO ACTIVE O/OP AS NOT GENERATING WASTE
Legal Status:	Private
Date Became Current:	20020101
Date Ended Current:	Not reported
Owner/Operator Address:	Not reported
Owner/Operator City,State,Zip:	Not reported
Owner/Operator Telephone:	Not reported
Owner/Operator Telephone Ext:	Not reported
Owner/Operator Fax:	Not reported
Owner/Operator Email:	Not reported
Historic Generators:	
Receive Date:	20021231
Handler Name: A AND L PAI	RTS INC
Federal Waste Generator Description	Not a generator, verified
State District Owner:	Not reported
Large Quantity Handler of Universal V	Vaste: No
Recognized Trader Importer:	No
Recognized Trader Exporter:	No
Spent Lead Acid Battery Importer:	No
Spent Lead Acid Battery Exporter:	No
Current Record:	Yes
Non Storage Recycler Activity:	Not reported
Electronic Manifest Broker:	Not reported
Receive Date:	19870512
Handler Name: A AND L PAI	
Federal Waste Generator Description	•
State District Owner:	Not reported
Large Quantity Handler of Universal V	
Recognized Trader Importer:	No
Recognized Trader Exporter:	No
Spent Lead Acid Battery Importer:	No
Spent Lead Acid Battery Exporter:	No
Current Record:	No
Non Storage Recycler Activity:	Not reported
Electronic Manifest Broker:	Not reported
List of NAICS Codes and Descriptions:	
	11131
NAICS Description:	DRANGE GROVES
Facility Has Received Notices of Violatio	ns:
Violations:	No Violations Found

Evaluation Action Summary:

Database(s)

EDR ID Number EPA ID Number

	A AND L PARTS INC	(Continued)	1000309441
	Evaluations:	No Evaluations Found	
	FINDS:		
	Registry ID:	110003586094	
	Click Here:		
	Environmental Inter	est/Information System: RCRAInfo is a national information system that supports the Resource Conservation and Recovery Act (RCRA) program through the tracking of events and activities related to facilities that generate, transport, and treat, store, or dispose of hazardous waste. RCRAInfo allows RCRA program staff to track the notification, permit, compliance, and corrective action activities required under RCRA.	
		<u>Click this hyperlink</u> while viewing on your computer to access additional FINDS: detail in the EDR Site Report.	
	ECHO: Envid: Registry ID: DFR URL: Name: Address: City,State,Zip:	1000309441 110003586094 http://echo.epa.gov/detailed-facility-report?fid=110003586094 A AND L PARTS INC 529 S MAIN ST ANN ARBOR, MI 48104	
M55 WNW 1/8-1/4 0.199 mi. 1051 ft.	MODERN CAR WASH 318 W LIBERTY ST ANN ARBOR, MI 481 Site 4 of 4 in cluster	03	U002303306 N/A
Relative:	UST:		
Lower	Name: Address:	MODERN CAR WASH 318 W LIBERTY ST	
Actual: 817 ft.	City,State,Zip:	ANN ARBOR 48103-4341	
• • • • • •	Facility Type:	CLOSED	
	Facility ID:		
	Owner Name: Owner Address:	DONALD DEWHIRST 3496 DALEVIEW DR	
	Owner City:	ANN ARBOR	
	Owner State:	MI 19105-0090	
	Owner Zip: Owner Contact:	48105-9686 Not reported	
	Owner Phone:	3133237994	
	Contact:	DONALD DEWHIRST	
	Contact Phone: Date of Collectio	(734) 995-0117 n: 01/11/2001	
	Accuracy:	100	
	Horizontal Datun		
	Accuracy Value		
	Source: Point Line Area:	STATE OF MICHIGAN POINT	
	Desc Category:	Plant Entrance (Freight)	
	Method of Collect	8	
	District: Tank ID:	Region 2 - Jackson District Office 2	
		2	

Database(s)

EDR ID Number EPA ID Number

MODERN CAR WASH (Continued)

Capacity: Tank Status: Substance: Install Date: Remove Date: Tank Number: Tank Details Compartments: Tank Release Detection: Pipe Release Detection: Piping Material: Piping Type: Tank Construction: Impressed Device: Latitude: Longitude: Name: Address: City,State,Zip: Facility Type: Facility ID: **Owner Name:** Owner Address: Owner City: Owner State: MI Owner Zip: **Owner Contact: Owner Phone:** Contact: Contact Phone: Date of Collection: Accuracy: 100 Horizontal Datum: NAD83 Accuracy Value Unit: FEET Source: POINT Point Line Area: Desc Category: Method of Collection: District: Tank ID: 1 Capacity: 1000 Tank Status: Substance: Install Date: Remove Date: Tank Number: Tank Details Compartments: Tank Release Detection: Pipe Release Detection: Piping Material: Piping Type: Tank Construction: Impressed Device: Latitude: Longitude: -83.75158

600 Removed from Ground Gasoline 01/01/1966 11/13/1995 Not reported 42.27948 -83.75158 MODERN CAR WASH 318 W LIBERTY ST ANN ARBOR 48103-4341 CLOSED 00016297 DONALD DEWHIRST 3496 DALEVIEW DR ANN ARBOR 48105-9686 Not reported 3133237994 DONALD DEWHIRST (734) 995-0117 01/11/2001 STATE OF MICHIGAN Plant Entrance (Freight) Address Matching-House Number Region 2 - Jackson District Office Removed from Ground Gasoline 04/25/1966 11/13/1995 Not reported 42.27948

Database(s) EPA

EDR ID Number EPA ID Number

O56 NE 1/8-1/4 0.205 mi. 1084 ft.	BANK OF ANN ARBOR 125 S FIFTH ST ANN ARBOR, MI 48104 Site 1 of 4 in cluster O		RCRA NonGen / NLR FINDS ECHO	
Relative: Higher Actual:	RCRA NonGen / NLR: Date Form Received by Agency: Handler Name: Handler Address:	BANK OF ANN ARBOR	20141002 125 S FIFTH ST	
851 ft.	Handler City,State,Zip: EPA ID: Contact Name:		ANN ARBOR, MI 48104 MIK114491715 KIMBERLY SAYENGA	
	Contact Address: Contact City,State,Zip: Contact Telephone:		Not reported Not reported 734-437-9671	
	Contact Fax: Contact Email: Contact Title:		Not reported KSAYENGA@ERGENVIRONMEN Not reported	TAL.COM
	EPA Region: Land Type: Federal Waste Generator Descriptic Non-Notifier:	on:	05 Private Not a generator, verified Not reported	
	Biennial Report Cycle: Accessibility: Active Site Indicator:		Not reported Not reported Not reported	
	State District Owner: State District: Mailing Address:		Not reported Not reported 125 S FIFTH ST	
	Mailing City,State,Zip: Owner Name: Owner Type: Operator Name:		ANN ARBOR, MI 48104 BANK OF ANN ARBOR Private BANK OF ANN ARBOR	
	Operator Type: Short-Term Generator Activity: Importer Activity:		Private No No	
	Mixed Waste Generator: Transporter Activity: Transfer Facility Activity: Recycler Activity with Storage:		No No No No	
	Small Quantity On-Site Burner Exer Smelting Melting and Refining Furna Underground Injection Control:	•	No No No	
	Off-Site Waste Receipt: Universal Waste Indicator: Universal Waste Destination Facility	r.	No No No	
	Federal Universal Waste: Active Site Fed-Reg Treatment Stor Active Site Converter Treatment sto Active Site State-Reg Treatment Sto	rage and Disposal Facility:	No Not reported Not reported Not reported	
	Active Site State-Reg Handler: Federal Facility Indicator: Hazardous Secondary Material Indic		Not reported	
	Sub-Part K Indicator: Commercial TSD Indicator: Treatment Storage and Disposal Ty		Not reported No Not reported	
	2018 GPRA Permit Baseline: 2018 GPRA Renewals Baseline: Permit Renewals Workload Universe	e:	Not on the Baseline Not on the Baseline Not reported	

Database(s)

EDR ID Number EPA ID Number

BANK OF ANN ARBOR (Continued)

Permit Workload Universe:	Not reported
Permit Progress Universe:	Not reported
Post-Closure Workload Universe:	Not reported
Closure Workload Universe:	Not reported
202 GPRA Corrective Action Baseline:	No
Corrective Action Workload Universe:	No
Subject to Corrective Action Universe:	No
Non-TSDFs Where RCRA CA has Been Imposed Universe:	No
TSDFs Potentially Subject to CA Under 3004 (u)/(v) Universe:	No
TSDFs Only Subject to CA under Discretionary Auth Universe:	No
Corrective Action Priority Ranking:	No NCAPS ranking
Environmental Control Indicator:	No
Institutional Control Indicator:	No
Human Exposure Controls Indicator:	N/A
Groundwater Controls Indicator:	N/A
Operating TSDF Universe:	Not reported
Full Enforcement Universe:	Not reported
Significant Non-Complier Universe:	No
Unaddressed Significant Non-Complier Universe:	No
Addressed Significant Non-Complier Universe:	No
Significant Non-Complier With a Compliance Schedule Universe:	No
Financial Assurance Required:	Not reported
Handler Date of Last Change:	20150406
Recognized Trader-Importer:	No
Recognized Trader-Exporter:	No
Importer of Spent Lead Acid Batteries:	No
Exporter of Spent Lead Acid Batteries:	No
Recycler Activity Without Storage:	Not reported
Manifest Broker:	Not reported
Sub-Part P Indicator:	No

Hazardous Waste Summary: Waste Code: Waste Description:

D001 IGNITABLE WASTE

Handler - Owner Operator: Owner/Operator Indicator: Owner/Operator Name: Legal Status: Date Became Current: Date Ended Current: Owner/Operator Address: Owner/Operator City,State,Zip: Owner/Operator Telephone: Owner/Operator Telephone Ext: Owner/Operator Fax: Owner/Operator Email:

Owner/Operator Indicator: Owner/Operator Name: Legal Status: Date Became Current: Date Ended Current: Owner/Operator Address: Owner/Operator City,State,Zip: Operator BANK OF ANN ARBOR Private 20141002 Not reported Not reported

Owner BANK OF ANN ARBOR Private 20141002 Not reported Not reported Not reported BANK OF ANN ARBOR (Continued)

MAP FINDINGS

Database(s)

EDR ID Number EPA ID Number

1017787052

Owner/Operator Owner/Operator Owner/Operator Owner/Operator	Telephone Ext: Fax:	Not reported Not reported Not reported Not reported
State District Ow Large Quantity H Recognized Trac Recognized Trac Spent Lead Acid	BANK OF ANN AF Generator Description: mer: landler of Universal Waste der Importer: der Exporter: Battery Importer: Battery Exporter: cycler Activity:	Not a generator, verified Not reported
List of NAICS Code NAICS Code: NAICS Descripti	ns and Descriptions: 56291 on: REME	0 EDIATION SERVICES
Facility Has Receiv Violations:	ed Notices of Violations:	No Violations Found
Evaluation Action S Evaluations:	ummary:	No Evaluations Found
FINDS: Registry ID:	110064019299	
Click Here:		
Environmental Interest/Information System: RCRAInfo is a national information system that supports the Resource Conservation and Recovery Act (RCRA) program through the tracking of events and activities related to facilities that generate, transport, and treat, store, or dispose of hazardous waste. RCRAInfo allows RCRA program staff to track the notification, permit, compliance, and corrective action activities required under RCRA. <u>Click this hyperlink</u> while viewing on your computer to access		
	additional FINDS: detail	
ECHO: Envid: Registry ID: DFR URL: Name: Address: City,State,Zip:	11 htt BA 12	17787052 0064019299 p://echo.epa.gov/detailed-facility-report?fid=110064019299 NK OF ANN ARBOR 5 S FIFTH ST IN ARBOR, MI 48104

Database(s)

EDR ID Number EPA ID Number

57 North	NATIONAL CITY BANK	RCRA-VSQG 1007880051
North 1/8-1/4	101 S MAIN ST ANN ARBOR, MI 48104	MIK354217168
0.206 mi.		
1089 ft.		
Relative:	RCRA-VSQG:	
Lower	Date Form Received by Agency:	20051227
Actual:	Handler Name: NATIONAL CITY BANK	
839 ft.	Handler Address:	101 S MAIN ST
	Handler City,State,Zip:	ANN ARBOR, MI 48104
	EPA ID:	MIK354217168
	Contact Name:	
	Contact Address:	101 S MAIN ST
	Contact City,State,Zip: Contact Telephone:	ANN ARBOR, MI 48104 734-721-5511
	Contact Fax:	Not reported
	Contact Email:	Not reported
	Contact Title:	Not reported
	EPA Region:	05
	Land Type:	Private
	Federal Waste Generator Description:	Conditionally Exempt Small Quantity Generator
	Non-Notifier: Biennial Report Cycle:	Not reported Not reported
	Accessibility:	Not reported
	Active Site Indicator:	Handler Activities
	State District Owner:	Not reported
	State District:	Not reported
	Mailing Address:	101 S MAIN ST
	Mailing City,State,Zip:	ANN ARBOR, MI 48104
	Owner Name:	NATIONAL CITY BANK Private
	Owner Type: Operator Name:	NATIONAL CITY BANK
	Operator Type:	Private
	Short-Term Generator Activity:	No
	Importer Activity:	No
	Mixed Waste Generator:	No
	Transporter Activity:	No
	Transfer Facility Activity:	No
	Recycler Activity with Storage: Small Quantity On-Site Burner Exemption:	No No
	Small guarity on-Site Burner Exemption. Smelting Melting and Refining Furnace Exemption:	No
	Underground Injection Control:	No
	Off-Site Waste Receipt:	No
	Universal Waste Indicator:	No
	Universal Waste Destination Facility:	No
	Federal Universal Waste:	No
	Active Site Fed-Reg Treatment Storage and Disposal Facility:	Not reported
	Active Site Converter Treatment storage and Disposal Facility: Active Site State-Reg Treatment Storage and Disposal Facility:	Not reported Not reported
	Active Site State-Reg Heatment Storage and Disposal Facility.	
	Federal Facility Indicator:	Not reported
	Hazardous Secondary Material Indicator:	NN
	Sub-Part K Indicator:	Not reported
	Commercial TSD Indicator:	No
	Treatment Storage and Disposal Type:	Not reported
	2018 GPRA Permit Baseline: 2018 GPRA Renewals Baseline:	Not on the Baseline Not on the Baseline
	Permit Renewals Workload Universe:	Not reported

Database(s)

EDR ID Number EPA ID Number

NATIONAL CITY BANK (Continued)

Permit Workload Universe:	Not reported
Permit Progress Universe:	Not reported
Post-Closure Workload Universe:	Not reported
Closure Workload Universe:	Not reported
202 GPRA Corrective Action Baseline:	No
Corrective Action Workload Universe:	No
Subject to Corrective Action Universe:	No
Non-TSDFs Where RCRA CA has Been Imposed Universe:	No
TSDFs Potentially Subject to CA Under 3004 (u)/(v) Universe:	No
TSDFs Only Subject to CA under Discretionary Auth Universe:	No
Corrective Action Priority Ranking:	No NCAPS ranking
Environmental Control Indicator:	No
Institutional Control Indicator:	No
Human Exposure Controls Indicator:	N/A
Groundwater Controls Indicator:	N/A
Operating TSDF Universe:	Not reported
Full Enforcement Universe:	Not reported
Significant Non-Complier Universe:	No
Unaddressed Significant Non-Complier Universe:	No
Addressed Significant Non-Complier Universe:	No
Significant Non-Complier With a Compliance Schedule Universe:	No
Financial Assurance Required:	Not reported
Handler Date of Last Change:	20110303
Recognized Trader-Importer:	No
Recognized Trader-Exporter:	No
Importer of Spent Lead Acid Batteries:	No
Exporter of Spent Lead Acid Batteries:	No
Recycler Activity Without Storage:	Not reported
Manifest Broker:	Not reported
Sub-Part P Indicator:	No

Hazardous Waste Summary: Waste Code: Waste Description:

D001 IGNITABLE WASTE

Handler - Owner Operator: Owner/Operator Indicator: Owner/Operator Name: Legal Status: Date Became Current: Date Ended Current: Owner/Operator Address: Owner/Operator City,State,Zip: Owner/Operator Telephone: Owner/Operator Telephone Ext: Owner/Operator Fax: Owner/Operator Email:

Owner/Operator Indicator: Owner/Operator Name: Legal Status: Date Became Current: Date Ended Current: Owner/Operator Address: Owner/Operator City,State,Zip: Owner NATIONAL CITY BANK Private 20051227 Not reported Not reported

Operator NATIONAL CITY BANK Private 20051227 Not reported Not reported Not reported

P58

NE 1/8-1/4 0.217 mi. 1145 ft.

Relative: Higher

Actual: 859 ft.

Accuracy:

Accuracy Value Unit:

10

METERS

MAP FINDINGS

Database(s)

EDR ID Number EPA ID Number

80051

Owner/Operator Telepho	one:	Not reported	
Owner/Operator Telepho		Not reported	
Owner/Operator Fax:		Not reported	
Owner/Operator Email:		Not reported	
Historic Generators:			
Receive Date:		20051227	
	NATIONAL CITY BANK		
Federal Waste Generato	or Description:	Conditionally Exempt Small Quantity Generator	
State District Owner: Large Quantity Handler	of Universal Waste	Not reported No	
Recognized Trader Impo		No	
Recognized Trader Expo		No	
Spent Lead Acid Battery		No	
Spent Lead Acid Battery		No	
Current Record:		Yes	
Non Storage Recycler A	ctivity:	Not reported	
Electronic Manifest Brok	er:	Not reported	
List of NAICS Codes and D			
NAICS Code:	52211		
NAICS Description:	COMMERCIAL I	BANKING	
Facility Has Received Notic	es of Violations:		
Violations:		No Violations Found	
Evaluation Action Summary Evaluations:	<i>r</i> .	No Evaluations Found	
NN ARBOR CO (M65110) 24 E WASHINGTON ST NN ARBOR, MI 48104 ite 1 of 5 in cluster P		LUST UST Financial Assurance WDS	U00026634 N/A
24 E WASHINGTON ST NN ARBOR, MI 48104 tite 1 of 5 in cluster P		UST Financial Assurance	
24 E WASHINGTON ST NN ARBOR, MI 48104	ANN ARBOR CO (M6511	UST Financial Assurance WDS	
24 E WASHINGTON ST NN ARBOR, MI 48104 lite 1 of 5 in cluster P	ANN ARBOR CO (M6511 324 E WASHINGTON ST	UST Financial Assurance WDS	
24 E WASHINGTON ST NN ARBOR, MI 48104 ite 1 of 5 in cluster P LUST: Name: Address:	324 E WASHINGTON ST	UST Financial Assurance WDS	
24 E WASHINGTON ST NN ARBOR, MI 48104 ite 1 of 5 in cluster P LUST: Name:	(UST Financial Assurance WDS	
24 E WASHINGTON ST NN ARBOR, MI 48104 ite 1 of 5 in cluster P LUST: Name: Address: City,State,Zip:	324 E WASHINGTON ST ANN ARBOR, MI 48104-	UST Financial Assurance WDS	
24 E WASHINGTON ST NN ARBOR, MI 48104 ite 1 of 5 in cluster P LUST: Name: Address: City,State,Zip: Facility ID:	324 E WASHINGTON ST ANN ARBOR, MI 48104- 00011653	UST Financial Assurance WDS	
24 E WASHINGTON ST NN ARBOR, MI 48104 ite 1 of 5 in cluster P LUST: Name: Address: City,State,Zip: Facility ID: Source:	324 E WASHINGTON ST ANN ARBOR, MI 48104- 00011653 STATE OF MICHIGAN	UST Financial Assurance WDS	
24 E WASHINGTON ST NN ARBOR, MI 48104 ite 1 of 5 in cluster P LUST: Name: Address: City,State,Zip: Facility ID: Source: Owner Name:	324 E WASHINGTON ST ANN ARBOR, MI 48104- 00011653 STATE OF MICHIGAN AT&TMichigan	UST Financial Assurance WDS	
24 E WASHINGTON ST NN ARBOR, MI 48104 ite 1 of 5 in cluster P LUST: Name: Address: City,State,Zip: Facility ID: Source: Owner Name: Owner Address:	324 E WASHINGTON ST ANN ARBOR, MI 48104- 00011653 STATE OF MICHIGAN AT&TMichigan Not reported	UST Financial Assurance WDS	
24 E WASHINGTON ST NN ARBOR, MI 48104 ite 1 of 5 in cluster P LUST: Name: Address: City,State,Zip: Facility ID: Source: Owner Name: Owner Address: Owner City,St,Zip:	324 E WASHINGTON ST ANN ARBOR, MI 48104- 00011653 STATE OF MICHIGAN AT&TMichigan Not reported UNKNOWN, MI	UST Financial Assurance WDS	
24 E WASHINGTON ST NN ARBOR, MI 48104 ite 1 of 5 in cluster P LUST: Name: Address: City,State,Zip: Facility ID: Source: Owner Name: Owner Address: Owner City,St,Zip: Owner Contact:	324 E WASHINGTON ST ANN ARBOR, MI 48104- 00011653 STATE OF MICHIGAN AT&TMichigan Not reported UNKNOWN, MI Not reported	UST Financial Assurance WDS	
24 E WASHINGTON ST NN ARBOR, MI 48104 ite 1 of 5 in cluster P LUST: Name: Address: City,State,Zip: Facility ID: Source: Owner Name: Owner Address: Owner City,St,Zip: Owner Contact: Owner Phone:	324 E WASHINGTON ST ANN ARBOR, MI 48104- 00011653 STATE OF MICHIGAN AT&TMichigan Not reported UNKNOWN, MI Not reported Not reported	UST Financial Assurance WDS	
24 E WASHINGTON ST INN ARBOR, MI 48104 ite 1 of 5 in cluster P LUST: Name: Address: City,State,Zip: Facility ID: Source: Owner Name: Owner Address: Owner City,St,Zip: Owner Contact: Owner Phone: Country:	324 E WASHINGTON ST ANN ARBOR, MI 48104- 00011653 STATE OF MICHIGAN AT&TMichigan Not reported UNKNOWN, MI Not reported Not reported USA	UST Financial Assurance WDS	
24 E WASHINGTON ST NN ARBOR, MI 48104 site 1 of 5 in cluster P LUST: Name: Address: City,State,Zip: Facility ID: Source: Owner Name: Owner Address: Owner City,St,Zip: Owner Contact: Owner Contact: Owner Phone: Country: District:	324 E WASHINGTON ST ANN ARBOR, MI 48104- 00011653 STATE OF MICHIGAN AT&TMichigan Not reported UNKNOWN, MI Not reported Not reported USA Jackson	UST Financial Assurance WDS	
24 E WASHINGTON ST NN ARBOR, MI 48104 Site 1 of 5 in cluster P LUST: Name: Address: City,State,Zip: Facility ID: Source: Owner Name: Owner Address: Owner City,St,Zip: Owner Contact: Owner Contact: Owner Phone: Country: District: Site Name: Latitude: Longitude:	324 E WASHINGTON ST ANN ARBOR, MI 48104- 00011653 STATE OF MICHIGAN AT&TMichigan Not reported UNKNOWN, MI Not reported Not reported USA Jackson Michigan Bell Telephone 42.28132 -83.74544	UST Financial Assurance WDS	
24 E WASHINGTON ST INN ARBOR, MI 48104 ite 1 of 5 in cluster P LUST: Name: Address: City,State,Zip: Facility ID: Source: Owner Name: Owner Address: Owner City,St,Zip: Owner Contact: Owner Contact: Owner Phone: Country: District: Site Name: Latitude: Longitude: Date of Collection:	324 E WASHINGTON ST ANN ARBOR, MI 48104- 00011653 STATE OF MICHIGAN AT&TMichigan Not reported UNKNOWN, MI Not reported USA Jackson Michigan Bell Telephone 42.28132 -83.74544 10/21/2003	UST Financial Assurance WDS	
24 E WASHINGTON ST INN ARBOR, MI 48104 ite 1 of 5 in cluster P LUST: Name: Address: City,State,Zip: Facility ID: Source: Owner Name: Owner Address: Owner City,St,Zip: Owner Contact: Owner Contact: Owner Phone: Country: District: Site Name: Latitude: Longitude:	324 E WASHINGTON ST ANN ARBOR, MI 48104- 00011653 STATE OF MICHIGAN AT&TMichigan Not reported UNKNOWN, MI Not reported USA Jackson Michigan Bell Telephone 42.28132 -83.74544 10/21/2003	UST Financial Assurance WDS	

Database(s)

EDR ID Number EPA ID Number

ANN ARBOR CO (M65110) (Continued)

Horizontal Data: Point Line Area: Desc Category: Regulatory Program: Risk Condition: Project Manager: Senate District: House District: US Congressional District: Leak Number:	NAD83 POINT Plant Entrance (Freight) Not reported Not reported Not reported Not reported Not reported Not reported C-2440-91
Release Date: Substance Released:	11/20/1991 Unknown,Unknown
Release Status: Release Closed Date:	Closed 11/16/1992
UST:	
Name:	ANN ARBOR CO (M65110)
Address:	324 E WASHINGTON ST
City,State,Zip:	ANN ARBOR 48104-2010
Facility Type:	ACTIVE
Facility ID:	00011653
Owner Name:	
Owner Address:	308 S AKARD STE 1700
Owner City: Owner State:	DALLAS TX
Owner Zip:	75202
Owner Contact:	Not reported
Owner Phone:	8776482073
Contact:	Chris McCaslin
Contact Phone:	(214) 464-5553
Date of Collection:	10/21/2003
Accuracy:	10
Horizontal Datum:	NAD83
Accuracy Value Unit:	METERS
Source:	STATE OF MICHIGAN
Point Line Area:	POINT
Desc Category:	Plant Entrance (Freight)
Method of Collection:	GPS Code Meas. Standard Positioning Service SA Off
District: Tank ID:	Region 2 - Jackson District Office 4
Capacity:	20000
Tank Status:	Currently In Use
Substance:	Kerosene
Install Date:	05/14/1992
Remove Date:	Not reported
Tank Number:	Not reported
Tank Details Compartment	•
Tank Release Detection:	Not reported
Pipe Release Detection:	Not reported
Piping Material:	Not reported
Piping Type: Tank Construction:	Not reported
Impressed Device:	Not reported Not reported
Latitude:	42.28132
Longitude:	-83.74544
Name:	ANN ARBOR CO (M65110)

Database(s)

EDR ID Number EPA ID Number

ANN ARBOR CO (M65110) (Continued)

Address: City,State,Zip: Facility Type: Facility ID: **Owner Name:** Owner Address: Owner City: **Owner State:** Owner Zip: **Owner Contact:** Owner Phone: Contact: Contact Phone: Date of Collection: Accuracy: Horizontal Datum: Accuracy Value Unit: Source: Point Line Area: Desc Category: Method of Collection: District: Tank ID: Capacity: Tank Status: Substance: Install Date: Remove Date: Tank Number: Tank Details Compartments: Tank Release Detection: Pipe Release Detection: **Piping Material:** Piping Type: Tank Construction: Impressed Device: Latitude: Longitude: Name: Address: City,State,Zip: Facility Type: Facility ID: Owner Name: Owner Address: Owner City: Owner State: Owner Zip: Owner Contact: **Owner Phone:** Contact: Contact Phone: Date of Collection: Accuracy:

Horizontal Datum:

Accuracy Value Unit:

324 E WASHINGTON ST ANN ARBOR 48104-2010 ACTIVE 00011653 AT&T MICHIGAN 308 S AKARD STE 1700 DALLAS ΤХ 75202 Not reported 8776482073 Chris McCaslin (214) 464-5553 10/21/2003 10 NAD83 METERS STATE OF MICHIGAN POINT Plant Entrance (Freight) GPS Code Meas. Standard Positioning Service SA Off Region 2 - Jackson District Office 3 6000 Removed from Ground Kerosene 05/08/1976 07/09/1991 Not reported 42.28132 -83.74544 ANN ARBOR CO (M65110) 324 E WASHINGTON ST ANN ARBOR 48104-2010 ACTIVE 00011653 AT&T MICHIGAN 308 S AKARD STE 1700 DALLAS ТΧ 75202 Not reported 8776482073 Chris McCaslin (214) 464-5553 10/21/2003 10 NAD83 METERS

Database(s)

EDR ID Number EPA ID Number

ANN ARBOR CO (M65110) (Continued)

)
Source:	STATE OF MICHIGAN
Point Line Area:	POINT
Desc Category:	Plant Entrance (Freight)
Method of Collection:	GPS Code Meas. Standard Positioning Service SA Off
District:	Region 2 - Jackson District Office
Tank ID:	2
Capacity:	15000
Tank Status:	Removed from Ground
Substance:	Diesel
Install Date:	05/08/1968
Remove Date:	11/15/1991
Tank Number:	Not reported
Tank Details Compartments:	Not reported
Tank Release Detection:	Not reported
Pipe Release Detection:	Not reported
Piping Material:	Not reported
Piping Type:	Not reported
Tank Construction:	Not reported
Impressed Device:	Not reported
Latitude:	42.28132
Longitude:	-83.74544
0	
Name:	ANN ARBOR CO (M65110)
Address:	324 E WASHINGTON ST
City,State,Zip:	ANN ARBOR 48104-2010
Facility Type:	ACTIVE
Facility ID:	00011653
Owner Name:	AT&T MICHIGAN
Owner Address:	308 S AKARD STE 1700
Owner City:	DALLAS
Owner State:	ТХ
Owner Zip:	75202
Owner Contact:	Not reported
Owner Phone:	8776482073
Contact:	Chris McCaslin
Contact Phone:	(214) 464-5553
Date of Collection:	10/21/2003
Accuracy:	10
Horizontal Datum:	NAD83
Accuracy Value Unit:	METERS
Source:	STATE OF MICHIGAN
Point Line Area:	POINT
Desc Category:	Plant Entrance (Freight)
Method of Collection:	GPS Code Meas. Standard Positioning Service SA Off
District:	Region 2 - Jackson District Office
Tank ID:	1
Capacity:	15000
Tank Status:	Removed from Ground
Substance:	Diesel
Install Date:	05/08/1968
Remove Date:	11/15/1991
Tank Number:	Not reported
Tank Details Compartments:	Not reported
Tank Release Detection:	Not reported
Pipe Release Detection:	Not reported
Piping Material:	Not reported
Piping Type:	Not reported

ANN ARBOR CO (M65110) 324 E WASHINGTON ST ANN ARBOR, MI 48104-2010

00011653 No 06/01/2024 Not reported CHECKED Not reported 2021

Database(s)

EDR ID Number **EPA ID Number**

ANN ARBOR CO (M65110) (Continued)

Tank Construction:	Not reported
Impressed Device:	Not reported
Latitude:	42.28132
Longitude:	-83.74544

FINANCIAL ASSURANCE 3:

Name:
Address:
City,State,Zip:
Facility ID:
Exempt:
Expiration Date:
Bond Rating Tests:
Commerical Insurance:
Guarantee:
Letter of Credit:
Risk Retention Group:
Self Insurance:
State Funds:
Surety Bond:
Trust Funds:
Year:

WDS:

Name:

Site Id:

WMD Id:

Address:

AMERITECH CORP 324 E HURON ST City,State,Zip: ANN ARBOR, MI 48104 MIT270011018 414461 Site Specific Name: AMERITECH CORP Mailing Address: 105 E BETHUNE ST Mailing City/State/Zip: 48202 Mailing County: WAYNE

P59 202 AND 212 SOUTH DIVISION ENE 202 AND 212 SOUTH DIVISION 1/8-1/4 CITY OF ANN ARBOR, MI 48104

Site 2 of 5 in cluster P

City,State,Zip:

Grant Type:

Parcel size:

Latitude:

Longitude:

Highlights:

Datum:

HCM Label: Map Scale:

Recipient Name:

Name: Address:

Relative: Higher Actual: 863 ft.

0.230 mi. 1215 ft.

> **US BROWNFIELDS:** 202 AND 212 SOUTH DIVISION 202 AND 212 SOUTH DIVISION CITY OF ANN ARBOR, MI 48104 Washtenaw County Assessment Property Number: 09-09-29-112-003 and 09-09-29-112-004 .2 42.28075 -83.74447 Point of Reference: Former Use: Past Use: residential; commerical automobile retail. Currently a parking lot with small commercial building. World Geodetic System of 1984 Acres Property ID: 82001

U000266343

US BROWNFIELDS 1016348289 FINDS N/A

Database(s)

EDR ID Number EPA ID Number

1016348289

202 AND 212 SOUTH DIVISION (Continued)

IC Data Access: Start Date: Redev Completition Date: Completed Date: Acres Cleaned Up: **Cleanup Funding:** Cleanup Funding Source: Assessment Funding: 4055 Assessment Funding Source: EPA Redevelopment Funding: Redev. Funding Source: Redev. Funding Entity Name: Redevelopment Start Date: Assessment Funding Entity: US EPA - Brownfields Assessment Cooperative Agreement Cleanup Funding Entity: Grant Type: Petroleum Accomplishment Type: Phase II Environmental Assessment Accomplishment Count: Y Cooperative Agreement Number: 96583901 Start Date: 04/02/2008 **Ownership Entity:** Private Completion Date: 04/21/2008 Current Owner: First ADT, LLC Did Owner Change: Ν Cleanup Required: Υ Video Available: Ν Photo Available: Υ Institutional Controls Required: IC Category Proprietary Controls: IC Cat. Info. Devices: IC Cat. Gov. Controls: IC Cat. Enforcement Permit Tools: IC in place date: IC in place: State/tribal program date: State/tribal program ID: State/tribal NFA date: Air cleaned: Asbestos found: Asbestos cleaned: Controled substance found: Controled substance cleaned: Drinking water affected: Drinking water cleaned: Groundwater affected: Groundwater cleaned: Lead contaminant found: Y Lead cleaned up: No media affected: Not reported Unknown media affected: Other cleaned up: Other metals found: Other metals cleaned: Other contaminants found: Other contams found description: PAHs found: PAHs cleaned up:

Database(s)

EDR ID Number EPA ID Number

1016348289

202 AND 212 SOUTH DIVISION (Continued)

PCBs found:	-
PCBs cleaned up:	-
Petro products found:	-
Petro products cleaned:	-
Sediments found:	-
Sediments cleaned:	
Soil affected:	v
Soil cleaned up:	
Surface water cleaned:	-
VOCs found:	-
	-
VOCs cleaned:	-
Cleanup other description:	-
Num. of cleanup and re-dev. jobs:	-
Past use greenspace acreage:	-
Past use residential acreage:	-
Surface Water:	-
Past use commercial acreage:	.2
Past use industrial acreage:	-
Future use greenspace acreage:	-
Future use residential acreage:	-
Future use commercial acreage:	-
Future use industrial acreage:	-
Superfund Fed. landowner flag:	-
Arsenic cleaned up:	-
Cadmium cleaned up:	-
Chromium cleaned up:	-
Copper cleaned up:	-
Iron cleaned up:	-
mercury cleaned up:	-
Nickel Cleaned Up:	-
No clean up:	-
Pesticides cleaned up:	-
Selenium cleaned up:	-
SVOCs cleaned up:	-
Unknown clean up:	-
Arsenic contaminant found:	-
Cadmium contaminant found:	-
Chromium contaminant found:	
Copper contaminant found:	
Iron contaminant found:	_
Mercury contaminant found:	-
Nickel contaminant found:	-
No contaminant found:	-
	-
Pesticides contaminant found:	-
Selenium contaminant found:	-
SVOCs contaminant found:	-
Unknown contaminant found:	-
Future Use: Multistory	-
Media affected Bluiding Material:	-
Media affected indoor air:	-
Building material media cleaned up:	-
Indoor air media cleaned up:	-
Unknown media cleaned up:	-
Past Use: Multistory	No
Property Description:	Pa
	pa

Below Poverty Number:

Not reported Past Use: residential; commerical automobile retail. Currently a parking lot with small commercial building. 4102

Database(s)

EDR ID Number EPA ID Number

1016348289

202 AND 212 SOUTH DIVISION (Continued)

Below Poverty Percent:	44.56
Meidan Income:	6676
Meidan Income Number:	5345
Meidan Income Percent:	58.06
Vacant Housing Number:	522
Vacant Housing Percent:	12.97
Unemployed Number:	450
Unemployed Percent:	4.89

FINDS:

Registry ID:	110038736767

Click Here:

Environmental Interest/Information System:

US EPA Assessment, Cleanup and Redevelopment Exchange System (ACRES) is an federal online database for Brownfields Grantees to electronically submit data directly to EPA.

<u>Click this hyperlink</u> while viewing on your computer to access additional FINDS: detail in the EDR Site Report.

O60 COMERICA BANK NE 312 E HURON ST 1/8-1/4 ANN ARBOR, MI 48104 0.230 mi. Image: Comparison of Co

1217 ft. Site 2 of 4 in cluster O

Relative: Higher

Actual: 852 ft.

LUST:	
Name:	COMERICA BANK
Address:	312 E HURON ST
City,State,Zip:	ANN ARBOR, MI 48104-
Facility ID:	00035696
Source:	STATE OF MICHIGAN
Owner Name:	ComericaBank
Owner Address:	Not reported
Owner City,St,Zip:	UNKNOWN, MI
Owner Contact:	Not reported
Owner Phone:	Not reported
Country:	USA
District:	Jackson
Site Name:	Comerica Bank
Latitude:	42.28118
Longitude:	-83.74545
Date of Collection:	01/11/2001
Method of Collection:	Address Matching-House Number
Accuracy:	100
Accuracy Value Unit:	FEET
Horizontal Data:	NAD83
Point Line Area:	POINT
Desc Category:	Plant Entrance (Freight)
Regulatory Program:	Not reported
Risk Condition:	Not reported
Project Manager:	Not reported
Senate District:	Not reported
House District:	Not reported
US Congressional District:	Not reported
Leak Number:	C-2100-91

LUST	U000715327
UST	N/A
WDS	

Database(s)

EDR ID Number EPA ID Number

COMERICA BANK (Continued)

Release Date:	10/09/1991
Substance Released:	Unknown
Release Status:	Closed
Release Closed Date:	03/24/1993
UST:	
Name:	COMERICA BANK
Address:	312 E HURON ST
City,State,Zip:	ANN ARBOR 48104-1909
Facility Type:	CLOSED
Facility ID:	00035696
Owner Name:	COMERICA BANK
Owner Address:	3701 HAMLIN RD MC 2220
Owner City:	AUBURN HILLS
Owner State:	MI
Owner Zip:	48326
Owner Contact:	Not reported
Owner Phone:	2483714500
Contact:	Robert L Eder
Contact Phone:	(517) 788-5697
Date of Collection:	01/11/2001
Accuracy: Horizontal Datum:	100 NAD83
Accuracy Value Unit:	FEET
Source:	STATE OF MICHIGAN
Point Line Area:	POINT
Desc Category:	Plant Entrance (Freight)
Method of Collection:	Address Matching-House Number
District:	Region 2 - Jackson District Office
Tank ID:	2
Capacity:	1500
Tank Status:	Removed from Ground
Substance:	Used Oil
Install Date:	Not reported
Remove Date:	09/24/1991
Tank Number:	Not reported
Tank Details Compartmen	•
Tank Release Detection: Pipe Release Detection:	Not reported Not reported
Piping Material:	Not reported
Piping Type:	Not reported
Tank Construction:	Not reported
Impressed Device:	Not reported
Latitude:	42.28118
Longitude:	-83.74545
Name:	COMERICA BANK
Address:	312 E HURON ST
City,State,Zip:	ANN ARBOR 48104-1909
Facility Type:	CLOSED
Facility ID: Owner Name:	00035696 COMERICA RANK
Owner Name: Owner Address:	COMERICA BANK 3701 HAMLIN RD MC 2220
Owner City:	AUBURN HILLS
Owner State:	MI
Owner Zip:	48326
Owner Contact:	Not reported
Owner Phone:	2483714500

Robert L Eder (517) 788-5697

STATE OF MICHIGAN

Plant Entrance (Freight)

Removed from Ground

Address Matching-House Number Region 2 - Jackson District Office

01/11/2001

100 NAD83

FEET

POINT

Used Oil

Not reported 09/24/1991

Not reported

Not reported Not reported

Not reported

Not reported Not reported

Not reported

Not reported 42.28118

-83.74545

1 1500 Database(s)

EDR ID Number **EPA ID Number**

COMERICA BANK (Continued)

Contact: Contact Phone: Date of Collection: Accuracy: Horizontal Datum: Accuracy Value Unit: Source: Point Line Area: Desc Category: Method of Collection: District: Tank ID: Capacity: Tank Status: Substance: Install Date: Remove Date: Tank Number: Tank Details Compartments: Tank Release Detection: Pipe Release Detection: Piping Material: Piping Type: Tank Construction: Impressed Device: Latitude: Longitude:

WDS:

COMERICA INC Name: Address: 312-314 E HURON ST City,State,Zip: ANN ARBOR, MI 48104 Site Id: MIP200000569 WMD Id: 436033 Site Specific Name: COMERICA INC Mailing Address: 312-314 N HURON ST Mailing City/State/Zip: 48104 Mailing County: WASHTENAW

O61 NNE 1/8-1/4 0.235 mi. 1239 ft.	COMERICA BANK 300 E HURON ST ANN ARBOR, MI 48104 Site 3 of 4 in cluster O		LUST UST	U000 ⁻ N/A
Relative: Higher Actual: 850 ft.	LUST: Name: Address: City,State,Zip: Facility ID: Source: Owner Name: Owner Address: Owner City,St,Zip: Owner Contact: Owner Phone: Country:	COMERICA BANK 300 E HURON ST ANN ARBOR, MI 48104- 00035726 STATE OF MICHIGAN Comericalnc Not reported UNKNOWN, MI Not reported Not reported USA		

0715355 Α

U000715327

TC6744442.11s Page 202

Database(s)

EDR ID Number EPA ID Number

COMERICA BANK (Continued)

District: Jackson Comerica Bank Property Site Name: 42.28118 Latitude: Longitude: -83.74563 Date of Collection: 01/11/2001 Method of Collection: Address Matching-House Number Accuracy: 100 Accuracy Value Unit: FEET Horizontal Data: NAD83 Point Line Area: POINT Desc Category: Plant Entrance (Freight) Not reported Regulatory Program: Not reported **Risk Condition:** Project Manager: Not reported Senate District: Not reported House District: Not reported US Congressional District: Not reported Leak Number: C-0439-85 10/08/1991 Release Date: Substance Released: Not reported **Release Status:** Closed Release Closed Date: 03/24/1993 UST: Name: COMERICA BANK Address: 300 E HURON ST ANN ARBOR 48104-1909 City,State,Zip: Facility Type: CLOSED Facility ID: 00035726 COMERICA INC Owner Name: Owner Address: 211 W FORT ST Owner City: DETROIT **Owner State:** MI Owner Zip: 48226 Owner Contact: Not reported Owner Phone: 3137885697 Contact: ROBERT L. EDER Contact Phone: (517) 788-5697 01/11/2001 Date of Collection: Accuracy: 100 NAD83 Horizontal Datum: Accuracy Value Unit: FEET Source: STATE OF MICHIGAN POINT Point Line Area: Desc Category: Plant Entrance (Freight) Method of Collection: Address Matching-House Number District: Region 2 - Jackson District Office Tank ID: 5 Capacity: 1000 Removed from Ground Tank Status: Substance: Used Oil Install Date: Not reported 10/10/1991 Remove Date: Not reported Tank Number: Tank Details Compartments: Not reported Tank Release Detection: Not reported Pipe Release Detection: Not reported

Not reported Not reported

Not reported

Database(s)

EDR ID Number EPA ID Number

COMERICA BANK (Continued)

Piping Material: Piping Type: Tank Construction: Impressed Device: Latitude: Longitude: Name: Address: City,State,Zip: Facility Type: Facility ID: Owner Name: Owner Address: Owner City: Owner State: Owner Zip: Owner Contact: Owner Phone: Contact: Contact Phone: Date of Collection: Accuracy: Horizontal Datum: Accuracy Value Unit: Source: Point Line Area: Desc Category: Method of Collection: District: Tank ID: Capacity: Tank Status: Substance: Install Date: Remove Date: Tank Number: Tank Details Compartments: Tank Release Detection: Pipe Release Detection: Piping Material: Piping Type: Tank Construction: Impressed Device: Latitude: Longitude: Name: Address: City,State,Zip: Facility Type: Facility ID: **Owner Name:** Owner Address: Owner City: **Owner State:** Owner Zip:

Not reported 42.28118 -83.74563 COMERICA BANK 300 E HURON ST ANN ARBOR 48104-1909 CLOSED 00035726 COMERICA INC 211 W FORT ST DETROIT MI 48226 Not reported 3137885697 ROBERT L. EDER (517) 788-5697 01/11/2001 100 NAD83 FEET STATE OF MICHIGAN POINT Plant Entrance (Freight) Address Matching-House Number Region 2 - Jackson District Office 4 1000 Removed from Ground Heating Oil Not reported 10/10/1991 Not reported 42.28118 -83.74563 COMERICA BANK 300 E HURON ST ANN ARBOR 48104-1909 CLOSED 00035726 COMERICA INC 211 W FORT ST DETROIT MI 48226

Database(s)

EDR ID Number EPA ID Number

COMERICA BANK (Continued)

Owner Contact: Owner Phone: Contact: Contact Phone: Date of Collection: Accuracy Horizontal Datum: Accuracy Value Unit: Source: Point Line Area: Desc Category: Method of Collection: District: Tank ID: Capacity: Tank Status: Substance: Install Date: Remove Date: Tank Number: Tank Details Compartments: Tank Release Detection: Pipe Release Detection: **Piping Material:** Piping Type: Tank Construction: Impressed Device: Latitude: Longitude: Name: Address: City.State.Zip: Facility Type: Facility ID: Owner Name: Owner Address: Owner City: Owner State: Owner Zip: **Owner Contact:** Owner Phone: Contact: Contact Phone: Date of Collection: Accuracy: Horizontal Datum: Accuracy Value Unit: Source: Point Line Area: Desc Category: Method of Collection: District: Tank ID: Capacity: Tank Status: Substance:

Not reported 3137885697 ROBERT L. EDER (517) 788-5697 01/11/2001 100 NAD83 FEET STATE OF MICHIGAN POINT Plant Entrance (Freight) Address Matching-House Number Region 2 - Jackson District Office 3 3000 Removed from Ground Gasoline 01/01/1974 09/24/1991 Not reported 42.28118 -83.74563 COMERICA BANK 300 E HURON ST ANN ARBOR 48104-1909 CLOSED 00035726 COMERICA INC 211 W FORT ST DETROIT MI 48226 Not reported 3137885697 ROBERT L. EDER (517) 788-5697 01/11/2001 100 NAD83 FEET STATE OF MICHIGAN POINT Plant Entrance (Freight) Address Matching-House Number Region 2 - Jackson District Office 2 1000 Removed from Ground Gasoline

Database(s)

EDR ID Number **EPA ID Number**

U000715355

COMERICA BANK (Continued)

Install Date:

Remove Date:

Tank Number:

Piping Material:

Piping Type:

Latitude:

Name:

Address:

City,State,Zip:

Facility Type:

Owner Name:

Owner State:

Owner Zip:

Accuracy:

Source:

District: Tank ID:

Capacity:

Tank Status: Substance:

Install Date:

Remove Date:

Tank Number:

Piping Material:

Piping Type:

Latitude: Longitude:

Owner Address: Owner City:

Owner Contact:

Owner Phone: Contact:

Contact Phone:

Point Line Area:

Desc Category:

Facility ID:

Longitude:

01/01/1974 09/24/1991 Not reported Tank Details Compartments: Not reported Tank Release Detection: Not reported Pipe Release Detection: Not reported Not reported Not reported Tank Construction: Not reported Impressed Device: Not reported 42.28118 -83.74563 COMERICA BANK 300 E HURON ST ANN ARBOR 48104-1909 CLOSED 00035726 COMERICA INC 211 W FORT ST DETROIT MI 48226 Not reported 3137885697 ROBERT L. EDER (517) 788-5697 Date of Collection: 01/11/2001 100 Horizontal Datum: NAD83 Accuracy Value Unit: FEET STATE OF MICHIGAN POINT Plant Entrance (Freight) Method of Collection: Address Matching-House Number Region 2 - Jackson District Office 1 1000 Removed from Ground Gasoline 01/01/1974 09/24/1991 Not reported Not reported Tank Details Compartments: Not reported Tank Release Detection: Pipe Release Detection: Not reported Not reported Not reported Tank Construction: Not reported Impressed Device: Not reported 42.28118

-83.74563

TC6744442.11s Page 206

Database(s)

EDR ID Number EPA ID Number

P62 NE 1/8-1/4 0.237 mi. 1254 ft.	202 S DIVISION 202 S DIVISION WASHTENAW (County), MI 48104 Site 3 of 5 in cluster P	BEA S127499098 N/A
1 2 34 ft.	Site 3 of 5 in cluster P	
Relative: Higher Actual: 863 ft.	BEA: Name: Address: City,State,Zip: Secondary Address: BEA Number: District: Date Received: Submitter Name: Petition Determination: Petition Disclosure: Category: Determination 20107A: Reviewer: Division Assigned:	202 S DIVISION 202 S DIVISION MI 48104 Not reported Not reported 03/17/2005 Not reported Not reported
	Location ID: Submittal Type: Submittal Number: Approval Status: Workflow Status: Date Submitted: Date Completed: Township: Work Unit: Comments:	 81000708 Baseline Environmental Assessment B200500611JK RRD Received Submitted 2005-03-17 11:38:28 Not reported Ann Arbor City Jackson CONTENT MANAGER Category A1 (Associated ID #s like ITS and Site ID go here.) REVIEW CONCLUSION: BEA is entirely of previously identified concerns, and concerns have already been dealt with appropriately. Closed UST site and lead issue remaining from fill. FURTHER ASSESSMENT, NOTIFICATION, AND/OR MITIGATION ACTION TO BE TAKEN: (any other information is entered here) Notification provided to: Date: (Name here)
	Organization: Contact: Contact Type: Name: Address: City,State,Zip: Secondary Address: BEA Number: District: Date Received: Submitter Name: Petition Determination: Petition Determination: Petition Disclosure: Category: Determination 20107A: Reviewer: Division Assigned: Location ID: Submittal Type: Submittal Number: Approval Status:	McKinley Financial Center LLC Leslie Lynn Cook Submitter Contact 202 S DIVISION 202 S DIVISION MI 48104 Not reported Not reported S1000708 Baseline Environmental Assessment B200500613JK RRD Received

Database(s)

EDR ID Number EPA ID Number

202 S DIVISION (Continued) S127499098 Workflow Status: Submitted 2005-03-17 11:46:26 Date Submitted: Date Completed: Not reported Township: Ann Arbor City Work Unit: Jackson CONTENT MANAGER Category A1 (Associated ID #s like ITS and Site ID go Comments: here.) REVIEW CONCLUSION: BEA is entirely of previously identified concerns, and concerns have already been dealt with appropriately. Closed UST site and lead issue remaining from fill. FURTHER ASSESSMENT, NOTIFICATION, AND/OR MITIGATION ACTION TO BE TAKEN: (any other information is entered here) Notification provided to: Date: (Name here) Organization: McKinley Financial Holdings LLC Contact: Leslie Lynn Cook Contact Type: Submitter Contact 202 S DIVISION Name: 202 S DIVISION Address: City,State,Zip: MI 48104 Secondary Address: Not reported **BEA Number:** Not reported District: Not reported Date Received: 03/17/2005 Submitter Name: Not reported Petition Determination: Not reported Petition Disclosure: Not reported Category: Not reported Determination 20107A: Not reported Reviewer: Not reported Not reported **Division Assigned:** 81000708 Location ID: Submittal Type: **Baseline Environmental Assessment** Submittal Number: B200500612JK Approval Status: **RRD** Received Workflow Status: Submitted Date Submitted: 2005-03-17 11:41:27 Date Completed: Not reported Township: Ann Arbor City Work Unit: Jackson Comments: CONTENT MANAGER Category A1 (Associated ID #s like ITS and Site ID go here.) REVIEW CONCLUSION: BEA is entirely of previously identified concerns, and concerns have already been dealt with appropriately. Closed UST site and lead issue remaining from fill. FURTHER ASSESSMENT, NOTIFICATION, AND/OR MITIGATION ACTION TO BE TAKEN: (any other information is entered here) Notification provided to: Date: (Name here) Organization: **Division Street Parking LLC** Contact: Leslie Lynn Cook Contact Type: Submitter Contact 202 S DIVISION Name: Address: 202 S DIVISION MI 48104 City,State,Zip: Secondary Address: Not reported **BEA Number:** Not reported Not reported District: Date Received: 10/09/1995

Database(s)

EDR ID Number EPA ID Number

S127499098

Submitter Name:	Not reported
Petition Determination:	Not reported
Petition Disclosure:	Not reported

Petition Disclosure: Category: Determination 20107A: Reviewer: Division Assigned: Location ID: Submittal Type: Submittal Number: Approval Status: Workflow Status: Date Submitted: Date Completed: Township: Work Unit: Comments:

202 S DIVISION (Continued)

Organization: Contact: Contact Type:

Not reported Not reported Not reported Not reported 81000708 **Baseline Environmental Assessment** P199500006JK **RRD** Received Submitted 2004-01-31 07:29:04 Not reported Ann Arbor City Jackson CONTENT MANAGER Category A1 (Associated ID #s like ITS and Site ID go here.) REVIEW CONCLUSION: BEA is entirely of previously identified concerns, and concerns have already been dealt with appropriately. Closed UST site and lead issue remaining from fill. FURTHER ASSESSMENT, NOTIFICATION, AND/OR MITIGATION ACTION TO BE TAKEN: (any other information is entered here) Notification provided to: Date: (Name here) Great Lakes Bancorp Greg Stricker Submitter Contact

P63 CAMPUS AUTO

P63 NE 1/8-1/4 0.237 mi. 1254 ft.	CAMPUS AUTO 202 S DIVISION ST ANN ARBOR, MI 48104 Site 4 of 5 in cluster P	
Relative: Higher Actual: 863 ft.	LUST: Name: Address: City,State,Zip: Facility ID: Source: Owner Name: Owner Address: Owner City,St,Zip: Owner Contact: Owner Phone: Country: District: Site Name: Latitude: Longitude: Date of Collection: Method of Collection: Accuracy: Accuracy Value Unit: Horizontal Data: Point Line Area: Desc Category: Regulatory Program: Risk Condition:	CAMPUS AUTO 202 S DIVISION ST ANN ARBOR, MI 48104- 00038007 STATE OF MICHIGAN JohnP & Nancy W Donwes Not reported UNKNOWN, MI Not reported USA Jackson Campus Auto Rental 42.28018 -83.74428 01/11/2001 Address Matching-House Number 100 FEET NAD83 POINT Plant Entrance (Freight) Not reported Not reported

LUST U002303282 UST N/A BEA

Database(s)

EDR ID Number EPA ID Number

CAMPUS AUTO (Continued)

Project Manager:	Not reported
Senate District:	Not reported
House District:	Not reported
US Congressional District:	Not reported
Leak Number:	C-1075-94
Release Date:	09/22/1994
Substance Released:	Gasoline
Release Status:	Closed
Release Closed Date:	02/27/1995
UST:	
Name: Address: City,State,Zip: Facility Type: Facility ID: Owner Name: Owner Address: Owner City: Owner State: Owner Zip: Owner Contact: Owner Phone: Contact: Contact Phone: Date of Collection: Accuracy: Horizontal Datum: Accuracy Value Unit: Source: Point Line Area: Desc Category: Method of Collection: District: Tank ID: Capacity: Tank Status: Substance: Install Date: Remove Date: Tank Number: Tank Number: Tank Release Detection: Pipe Release Detection: Piping Material: Piping Type: Tank Construction:	Not reported Not reported Not reported Not reported Not reported
Impressed Device:	Not reported
Latitude:	42.28018
Longitude:	-83.74428

BEA:

Name: Address: City,State,Zip: Secondary Address: Not reported 202 S DIVISION ST ANN ARBOR TOWNSHIP, MI Not reported

Database(s)

EDR ID Number EPA ID Number

CAMPUS AUTO (Continued)

BEA Number: District: Date Received: Submitter Name: Petition Determination: Petition Disclosure: Category: Determination 20107A: Reviewer: **Division Assigned:** Location ID: Submittal Type: Submittal Number: Approval Status: Workflow Status: Date Submitted: Date Completed: Township: Work Unit: Comments: Organization: Contact: Contact Type: Name: Address: City,State,Zip: Secondary Address: BEA Number: District: Date Received: Submitter Name: Petition Determination: Petition Disclosure: Category: Determination 20107A: Reviewer: **Division Assigned:** Location ID: Submittal Type: Submittal Number: Approval Status: Workflow Status: Date Submitted: Date Completed: Township: Work Unit: Comments: Organization: Contact: Contact Type: Name:

Address: City,State,Zip: Secondary Address: BEA Number: 6 Jackson 10/09/1995 Great Lakes Bancorp Affirmed Ν Pending temppm ERD Not reported 202 S DIVISION ANN ARBOR CITY, MI 48104 Not reported 611 Jackson 03/17/2005 McKinley Financial Center LLC No Request 0 Ν No Request massonp ERD Not reported 202 S DIVISION ANN ARBOR CITY, MI 48104

Not reported

612

Database(s)

EDR ID Number EPA ID Number

CAMPUS AUTO (Continued)

District: Date Received: Submitter Name: Petition Determination: Petition Disclosure: Category: Determination 20107A: Reviewer: **Division Assigned:** Location ID: Submittal Type: Submittal Number: Approval Status: Workflow Status: Date Submitted: Date Completed: Township: Work Unit: Comments: Organization: Contact: Contact Type: Name: Address: City,State,Zip: Secondary Address: **BEA Number:** District: Date Received: Submitter Name: Petition Determination: Petition Disclosure: Category: Determination 20107A: Reviewer: **Division Assigned:** Location ID: Submittal Type: Submittal Number: Approval Status: Workflow Status: Date Submitted: Date Completed: Township: Work Unit: Comments: Organization: Contact: Contact Type:

Jackson 03/17/2005 **Division Street Parking LLC** No Request 0 Ν No Request massonp ERD Not reported 202 S DIVISION ANN ARBOR CITY, MI 48104 Not reported 613 Jackson 03/17/2005 McKinley Financial Holdings LLC No Request 0 Ν No Request massonp ERD Not reported Not reported

MAP FINDINGS

Database(s)

EDR ID Number EPA ID Number

P64 NE 1/8-1/4 0.237 mi.	202 S DIVISION WASHTENAW (Cour			INVENTORY	S114023651 N/A
1254 ft. Relative: Higher Actual: 863 ft.	Site 5 of 5 in cluster INVENTORY: Name: Address: City,State,Zip: Bea Number: Township: District: Data Source: Latitude: Longitude: Name: Address: City,State,Zip: Bea Number: Township: District: Data Source: Latitude: Longitude: Name: Address: City,State,Zip: Bea Number: Township: District: Data Source: Latitude: Longitude: Name: Address: City,State,Zip: Bea Number: Township: District: Data Source: Latitude: Longitude: Name: Address: City,State,Zip: Bea Number: Township: District: Data Source: Latitude: Longitude: Latitude: Longitude: City,State,Zip: Bea Number: Township: District: Data Source: Latitude: Longitude: City,State,Zip: Bea Number: Township: District: Data Source: Latitude: Longitu	P Not reported 202 S DIVISION MI 48104 200500612JK Ann Arbor City Jackson BEA Not reported Not reported 202 S DIVISION MI 48104 200500613JK Ann Arbor City Jackson BEA Not reported Not reported Not reported 202 S DIVISION MI 48104 200500611JK Ann Arbor City Jackson BEA Not reported 202 S DIVISION MI 48104 200500611JK Ann Arbor City Jackson BEA Not reported Not reported			
O65 NE 1/8-1/4 0.241 mi. 1270 ft. Relative: Higher Actual: 851 ft.	Handler Name: Handler Address Handler City,Sta EPA ID: Contact Name: Contact Address Contact City,Sta Contact Telepho Contact Fax: Contact Fax: Contact Email: Contact Title: EPA Region: Land Type:	104 O LR: pived by Agency: s: ate,Zip: s: tte,Zip:	COMERICA INC	RCRA NonGen / NLR 19800101 312-314 E HURON ST ANN ARBOR, MI 48104 MIP200000569 ROBERT NOT OBTAINED 312-314 E HURON ST ANN ARBOR, MI 48104 313-000-0000 Not reported Not reported Not reported Not reported O5 Private Not a generator, verified Not reported	1007101636 MIP200000569

Database(s)

EDR ID Number EPA ID Number

COMERICA INC (Continued)

Discusial Descent Quals	Not see aste d
Biennial Report Cycle:	Not reported
Accessibility:	Not reported
Active Site Indicator:	Not reported
State District Owner:	Not reported
State District:	Not reported
Mailing Address:	312-314 N HURON ST
Mailing City,State,Zip:	ANN ARBOR, MI 48104
Owner Name:	COMERICA INC
Owner Type:	Private
Operator Name:	COMERICA INC
Operator Type:	Private
Short-Term Generator Activity:	No
Importer Activity:	No
Mixed Waste Generator:	No
Transporter Activity:	No
Transfer Facility Activity:	No
Recycler Activity with Storage:	No
Small Quantity On-Site Burner Exemption:	No
Smelting Melting and Refining Furnace Exemption:	No
Underground Injection Control:	No
Off-Site Waste Receipt:	No
Universal Waste Indicator:	No
Universal Waste Destination Facility:	No
Federal Universal Waste:	No
Active Site Fed-Reg Treatment Storage and Disposal Facility:	Not reported
Active Site Converter Treatment storage and Disposal Facility:	Not reported
Active Site State-Reg Treatment Storage and Disposal Facility:	Not reported
Active Site State-Reg Handler:	
Federal Facility Indicator:	Not reported
Hazardous Secondary Material Indicator:	NN
Sub-Part K Indicator:	Not reported
Commercial TSD Indicator:	No
Treatment Storage and Disposal Type:	Not reported
2018 GPRA Permit Baseline:	Not on the Baseline
2018 GPRA Renewals Baseline:	Not on the Baseline
Permit Renewals Workload Universe:	Not reported
Permit Workload Universe:	Not reported
Permit Progress Universe:	
Post-Closure Workload Universe:	Not reported Not reported
Closure Workload Universe:	
202 GPRA Corrective Action Baseline:	Not reported
	No
Corrective Action Workload Universe:	No
Subject to Corrective Action Universe:	No
Non-TSDFs Where RCRA CA has Been Imposed Universe:	No
TSDFs Potentially Subject to CA Under 3004 (u)/(v) Universe:	No
TSDFs Only Subject to CA under Discretionary Auth Universe:	No
Corrective Action Priority Ranking:	No NCAPS ranking
Environmental Control Indicator:	No
Institutional Control Indicator:	No
Human Exposure Controls Indicator:	N/A
Groundwater Controls Indicator:	N/A
Operating TSDF Universe:	Not reported
Full Enforcement Universe:	Not reported
Significant Non-Complier Universe:	No
Unaddressed Significant Non-Complier Universe:	No
Addressed Significant Non-Complier Universe:	No
Significant Non-Complier With a Compliance Schedule Universe:	No

Database(s)

EDR ID Number EPA ID Number

COMERICA INC (Continued)

Financial Assurance Required: Handler Date of Last Change: Recognized Trader-Importer: Recognized Trader-Exporter: Importer of Spent Lead Acid Batteries: Exporter of Spent Lead Acid Batteries: Recycler Activity Without Storage: Manifest Broker: Sub-Part P Indicator:

Hazardous Waste Summary: Waste Code: Waste Description:

D001 IGNITABLE WASTE

Handler - Owner Operator: Owner/Operator Indicator: Owner/Operator Name: Legal Status: Date Became Current: Date Ended Current: Owner/Operator Address: Owner/Operator City,State,Zip: Owner/Operator Telephone: Owner/Operator Telephone Ext: Owner/Operator Fax: Owner/Operator Email:

Owner/Operator Indicator: Owner/Operator Name: Legal Status: Date Became Current: Date Ended Current: Owner/Operator Address: Owner/Operator City,State,Zip: Owner/Operator Telephone: Owner/Operator Telephone Ext: Owner/Operator Fax: Owner/Operator Email:

Historic Generators: Receive Date: Handler Name: COMERICA INC Federal Waste Generator Description: State District Owner: Large Quantity Handler of Universal Waste: Recognized Trader Importer: Recognized Trader Exporter: Spent Lead Acid Battery Importer: Spent Lead Acid Battery Exporter: Current Record: Non Storage Recycler Activity: Electronic Manifest Broker:

List of NAICS Codes and Descriptions:

COMERICA INC Private 19700101 Not reported Owner COMERICA INC Private 19700101 Not reported Not reported

Operator

Not reported Not reported Not reported Not reported Not reported

19800101

Not a generator, verified Not reported No No No No Yes Not reported Not reported

1007101636

No No Not reported Not reported No

Not reported 20110303

No

ted ted 1 nerator, verified ted

Database(s)

EDR ID Number EPA ID Number

	COMERICA INC (Continued)	1007101636
	NAICS Code:	52211
	NAICS Description:	COMMERCIAL BANKING
	·	
	Facility Has Received Notices of Violati	ons:
	Violations:	No Violations Found
	Evaluation Action Summary:	No Evoluctions Found
	Evaluations:	No Evaluations Found
66	FIRST MARTIN CORPORATION	RCRA NonGen / NLR 1016676484
NNW	120 W HURON ST	FINDS MIK136675556
1/8-1/4	ANN ARBOR, MI 48104	ECHO
0.241 mi.		
1271 ft.		
Relative:	RCRA NonGen / NLR:	
Lower	Date Form Received by Agency:	20140226
Actual:	Handler Name:	FIRST MARTIN CORPORATION
831 ft.	Handler Address:	120 W HURON ST
00111.	Handler City,State,Zip:	ANN ARBOR, MI 48104
	EPA ID:	MIK136675556
	Contact Name:	DARREN MCKINNON
	Contact Address:	Not reported
	Contact City,State,Zip:	Not reported
	Contact Telephone:	734-994-5050
	Contact Fax:	734-761-6151
	Contact Email:	DMCKINNON@FIRSTMARTIN.COM
	Contact Title:	Not reported
	EPA Region:	05 Definition
	Land Type: Federal Waste Generator Description	Private Not a generator verified
	Non-Notifier:	n: Not a generator, verified Not reported
	Biennial Report Cycle:	Not reported
	Accessibility:	Not reported
	Active Site Indicator:	Not reported
	State District Owner:	Not reported
	State District:	Not reported
	Mailing Address:	120 W HURON ST
	Mailing City,State,Zip:	ANN ARBOR, MI 48104
	Owner Name:	FIRST MARTIN CORPORATION / WILLIAM C MAR
	Owner Type:	
	Operator Name: Operator Type:	FIRST MARTIN CORPORATION / WILLIAM C MAR Private
	Short-Term Generator Activity:	No
	Importer Activity:	No
	Mixed Waste Generator:	No
	Transporter Activity:	No
	Transfer Facility Activity:	No
	Recycler Activity with Storage:	No
	Small Quantity On-Site Burner Exem	•
	Smelting Melting and Refining Furna	•
	Underground Injection Control:	No
	Off-Site Waste Receipt:	No
	Universal Waste Indicator:	No
	Universal Waste Destination Facility: Federal Universal Waste:	No No
		NU

Database(s)

EDR ID Number EPA ID Number

FIRST MARTIN CORPORATION (Continued)

Astise O'to Faid Days Transformed Otomorphic and Dispersed Faisility	
Active Site Fed-Reg Treatment Storage and Disposal Facility:	Not reported
Active Site Converter Treatment storage and Disposal Facility:	Not reported
Active Site State-Reg Treatment Storage and Disposal Facility:	Not reported
Active Site State-Reg Handler:	
Federal Facility Indicator:	Not reported
Hazardous Secondary Material Indicator:	NN
Sub-Part K Indicator:	Not reported
Commercial TSD Indicator:	No
Treatment Storage and Disposal Type:	Not reported
2018 GPRA Permit Baseline:	Not on the Baseline
2018 GPRA Renewals Baseline:	Not on the Baseline
Permit Renewals Workload Universe:	Not reported
Permit Workload Universe:	Not reported
Permit Progress Universe:	Not reported
Post-Closure Workload Universe:	Not reported
Closure Workload Universe:	Not reported
202 GPRA Corrective Action Baseline:	No
Corrective Action Workload Universe:	No
Subject to Corrective Action Universe:	No
Non-TSDFs Where RCRA CA has Been Imposed Universe:	No
TSDFs Potentially Subject to CA Under 3004 (u)/(v) Universe:	No
TSDFs Only Subject to CA under Discretionary Auth Universe:	No
Corrective Action Priority Ranking:	No NCAPS ranking
Environmental Control Indicator:	No
Institutional Control Indicator:	No
Human Exposure Controls Indicator:	N/A
Groundwater Controls Indicator:	N/A
Operating TSDF Universe:	Not reported
Full Enforcement Universe:	Not reported
Significant Non-Complier Universe:	No
Unaddressed Significant Non-Complier Universe:	No
Addressed Significant Non-Complier Universe:	No
Significant Non-Complier With a Compliance Schedule Universe:	No
Financial Assurance Required:	Not reported
Handler Date of Last Change:	20140402
Recognized Trader-Importer:	No
Recognized Trader-Exporter:	No
Importer of Spent Lead Acid Batteries:	No
Exporter of Spent Lead Acid Batteries:	No
Recycler Activity Without Storage:	Not reported
Manifest Broker:	Not reported
Sub-Part P Indicator:	No

Hazardous Waste Summary: Waste Code: Waste Description:

D001 IGNITABLE WASTE

Handler - Owner Operator: Owner/Operator Indicator: Owner/Operator Name: Legal Status: Date Became Current: Date Ended Current: Owner/Operator Address: Owner/Operator City,State,Zip:

Owner FIRST MARTIN CORPORATION / WILLIAM C MAR Private 19690601 Not reported Not reported Not reported

FIRST MARTIN CORPORATION (Continued)

MAP FINDINGS

Database(s)

EDR ID Number EPA ID Number

Owner/Operato Owner/Operato Owner/Operato Owner/Operato	r Telephone Ext: r Fax:		Not reported Not reported Not reported Not reported
Owner/Operato	r Name: Current: rrent: r Address: r City,State,Zip: r Telephone: r Telephone Ext: r Telephone Ext: r Fax:		Operator FIRST MARTIN CORPORATION / WILLIAM C MAR Private 19690601 Not reported Not reported Not reported Not reported Not reported Not reported Not reported Not reported Not reported
Historic Generator	'S:		
Receive Date:			20140226
Handler Name:		RTIN CORPORATI	
	Generator Descriptio	on:	Not a generator, verified
State District O	wner: Handler of Universa	Masta:	Not reported No
Recognized Tra		wasie.	No
Recognized Tra			No
•	d Battery Importer:		No
	d Battery Exporter:		No
Current Record			Yes
Non Storage Re	ecycler Activity:		Not reported
Electronic Mani	fest Broker:		Not reported
List of NAICS Cod	les and Descriptions		
NAICS Code:		53112	
NAICS Descrip	tion:		ONRESIDENTIAL BUILDINGS (EXCEPT MINIWAREHOUSES)
Facility Has Recei	ved Notices of Violat	ions:	
Violations:			No Violations Found
Evaluation Action	Summary:		
Evaluations:			No Evaluations Found
FINDS: Registry ID:	110058887	147	
Click Here:			
Environmental Inte	Conservation and events and activit and treat, store, c program staff to t	tional information s I Recovery Act (RC ies related to facilit or dispose of hazard	system that supports the Resource RA) program through the tracking of ies that generate, transport, dous waste. RCRAInfo allows RCRA n, permit, compliance, and under RCRA.

Database(s)

EDR ID Number **EPA ID Number**

FIRST MARTIN CORPORATION (Continued)

1016676484

Click this hyperlink while viewing on your computer to access additional FINDS: detail in the EDR Site Report.

ECHO: Envid: Registry ID: DFR URL: Name: Address: City,State,Zip:

1016676484 110058887147 http://echo.epa.gov/detailed-facility-report?fid=110058887147 FIRST MARTIN CORPORATION 120 W HURON ST ANN ARBOR, MI 48104

Q67

South 551 S. FOURTH AVENUE 1/8-1/4 WASHTENAW (County), MI 0.244 mi.

1289 ft. Site 1 of 5 in cluster Q

Relative:	INVENTORY:	
Lower	Name:	Not reported
Actual:	Address:	551 S. FOURTH AVENUE
821 ft.	City,State,Zip:	MI
	Bea Number:	201401361JK
	Township:	Ann Arbor City
	District:	Jackson
	Data Source:	BEA
	Latitude:	42.2745
	Longitude:	-83.7475

INVENTORY S114027859 N/A

INVENTORY S117324846

N/A

Q68 South

551 S FOURTH WASHTENAW (County), MI 48104 1/8-1/4 0.246 mi.

1298 ft. Site 2 of 5 in cluster Q

Relative: Lower	INVENTORY:	Not non-orte d
Lower	Name:	Not reported
Actual:	Address:	551 S FOURTH
822 ft.	City,State,Zip:	MI 48104
	Bea Number:	201001020JK
	Township:	Ann Arbor City
	District:	Jackson
	Data Source:	BEA
	Latitude:	42.2745
	Longitude:	-83.7475

EDR ID Number Database(s) EPA ID Number

Q69 South 1/8-1/4 0.246 mi.	CABRIO CAMPUS PORTFOLIS LLC 551 S 4TH AVE ANN ARBOR, MI 48104		RCRA NonGen / NLR	1016958259 MIK213503350
1298 ft.	Site 3 of 5 in cluster Q			
South 1/8-1/4 0.246 mi.	551 S 4TH AVE ANN ARBOR, MI 48104	aption: .ce Exemption:	20140918	MIK213503350 IES.COM
	Active Site Converter Treatment stor Active Site State-Reg Treatment Sto	age and Disposal Facility:	Not reported Not reported	
	Active Site State-Reg Handler: Federal Facility Indicator:		 Not reported	
	Hazardous Secondary Material Indic Sub-Part K Indicator:	ator:	NN Not reported	
	Commercial TSD Indicator: Treatment Storage and Disposal Typ	be:	No Not reported	
	2018 GPRA Permit Baseline: 2018 GPRA Renewals Baseline:	-	Not on the Baseline Not on the Baseline	
	Permit Renewals Workload Universe	e:	Not reported	

Database(s)

EDR ID Number EPA ID Number

CABRIO CAMPUS PORTFOLIS LLC (Continued)

Permit Workload Universe:	Not reported
Permit Progress Universe:	Not reported
Post-Closure Workload Universe:	Not reported
Closure Workload Universe:	Not reported
202 GPRA Corrective Action Baseline:	No
Corrective Action Workload Universe:	No
Subject to Corrective Action Universe:	No
Non-TSDFs Where RCRA CA has Been Imposed Universe:	No
TSDFs Potentially Subject to CA Under 3004 (u)/(v) Universe:	No
TSDFs Only Subject to CA under Discretionary Auth Universe:	No
Corrective Action Priority Ranking:	No NCAPS ranking
Environmental Control Indicator:	No
Institutional Control Indicator:	No
Human Exposure Controls Indicator:	N/A
Groundwater Controls Indicator:	N/A
Operating TSDF Universe:	Not reported
Full Enforcement Universe:	Not reported
Significant Non-Complier Universe:	No
Unaddressed Significant Non-Complier Universe:	No
Addressed Significant Non-Complier Universe:	No
Significant Non-Complier With a Compliance Schedule Universe:	No
Financial Assurance Required:	Not reported
Handler Date of Last Change:	20140926
Recognized Trader-Importer:	No
Recognized Trader-Exporter:	No
Importer of Spent Lead Acid Batteries:	No
Exporter of Spent Lead Acid Batteries:	No
Recycler Activity Without Storage:	Not reported
Manifest Broker:	Not reported
Sub-Part P Indicator:	No

Hazardous Waste Summary: Waste Code: Waste Description:

D001 IGNITABLE WASTE

Handler - Owner Operator: Owner/Operator Indicator: Owner/Operator Name: Legal Status: Date Became Current: Date Ended Current: Owner/Operator Address: Owner/Operator City,State,Zip: Owner/Operator Telephone: Owner/Operator Telephone Ext: Owner/Operator Fax: Owner/Operator Email:

Owner/Operator Indicator: Owner/Operator Name: Legal Status: Date Became Current: Date Ended Current: Owner/Operator Address: Owner/Operator City,State,Zip: Owner CABRIO CAMPUS PORTFOLIS LLC Private 20140814 Not reported Not reported

Operator CABRIO CAMPUS PORTFOLIS LLC Private 20140814 Not reported Not reported Not reported

Map ID Direction		MAP FIND	INGS		
Distance Elevation	Site			Database(s)	EDR ID Number EPA ID Number
	CABRIO CAMPUS PORTFOLIS LLC (C	ontinued)			1016958259
	Owner/Operator Telephone:		Not reported		
	Owner/Operator Telephone Ext:		Not reported		
	Owner/Operator Fax:		Not reported		
	Owner/Operator Email:		Not reported		
	Historic Generators:				
	Receive Date:		20140918		
	Handler Name: CABRIO C	AMPUS PORTFOL	IS LLC		
	Federal Waste Generator Descriptic	on:	Not a generator, verified		
	State District Owner:		Not reported		
	Large Quantity Handler of Universal	Waste:	No		
	Recognized Trader Importer:		No		
	Recognized Trader Exporter:		No		
	Spent Lead Acid Battery Importer:		No		
	Spent Lead Acid Battery Exporter:		No		
	Current Record:		Yes		
	Non Storage Recycler Activity:		Not reported		
	Electronic Manifest Broker:		Not reported		
	List of NAICS Codes and Descriptions:				
	NAICS Code:	53112			
	NAICS Description:	LESSORS OF NO	ONRESIDENTIAL BUILDINGS	(EXCEPT MINIWA	REHOUSES)
	Facility Has Received Notices of Violat	ions:			
	Violations:		No Violations Found		
	Evaluation Action Summary:				
	Evaluations:		No Evaluations Found		

Q70 South 1/8-1/4 0.246 mi.	551 S. 4TH AVENUE 551 S. 4TH AVENUE ANN ARBOR, MI 48′	104		INVENTORY BEA	S117440342 N/A
1298 ft.	Site 4 of 5 in cluster	Q			
Relative: Lower Actual: 822 ft.	INVENTORY: Name: Address: City,State,Zip: Bea Number: Township: District: Data Source: Latitude: Longitude: BEA: Name: Address: City,State,Zip: Secondary Addr BEA Number: District: Date Received:	551 S. 4TH AVENUE 551 S. 4TH AVENUE ANN ARBOR, MI 48104 Not reported Ann Arbor City Jackson Part 201 42.2745 -83.7475	4 551 S. 4TH AVENUE 551 S. 4TH AVENUE ANN ARBOR, MI 48104 Not reported Not reported Not reported Not reported 09/12/2014		

Database(s)

EDR ID Number EPA ID Number

S117440342

551 S. 4TH AVENUE (Continued)

Submitter Name: Petition Determination: Petition Disclosure: Category: Determination 20107A: Reviewer: **Division Assigned:** Location ID: Submittal Type: Submittal Number: Approval Status: Workflow Status: Date Submitted: Date Completed: Township: Work Unit: Comments: Organization: Contact: Contact Type: Name: Address: City,State,Zip: Secondary Address: **BEA Number:** District: Date Received: Submitter Name: Petition Determination: Petition Disclosure: Category: Determination 20107A: Reviewer: **Division Assigned:** Location ID: Submittal Type: Submittal Number: Approval Status: Workflow Status: Date Submitted: Date Completed: Township: Work Unit: Comments: Organization: Contact: Contact Type:

Not reported 81000608 **Baseline Environmental Assessment** B201401361JK **RRD** Received Submitted 2014-09-23 15:41:01 Not reported Ann Arbor City Jackson Category A1 Site ID # 81000608 REVIEW CONCLUSION: BEA is entirely of previously identified concerns, and concerns have already been dealt with appropriately. FURTHER ASSESSMENT, NOTIFICATION, AND/OR MITIGATION ACTION TO BE TAKEN: None No other information at this time. Cabrio Campus Portfolio, LLC Ryan Dunning Submitter Contact 551 S. 4TH AVENUE 551 S. 4TH AVENUE ANN ARBOR, MI 48104 Not reported Not reported Not reported 03/17/2010 Not reported 81000608 **Baseline Environmental Assessment** P201001020JK **RRD** Received Submitted 2010-03-19 14:19:44 Not reported Ann Arbor City Jackson Not reported Prestige Properties Ann Arbor LLC Greg Schaefer Submitter Contact

Database(s)

EDR ID Number EPA ID Number

Q71 South 1/8-1/4 0.246 mi.	551 S FOURTH ANN ARBOR CITY, MI 48104			BEA	S110300723 N/A
1298 ft.	Site 5 of 5 in cluster Q				
Relative: Lower Actual: 822 ft.	BEA: Name: Address: City,State,Zip: Secondary Address: BEA Number: District: Date Received: Submitter Name: Petition Determination: Petition Determination: Petition Determination: Petition Disclosure: Category: Determination 20107A: Reviewer: Division Assigned: Location ID: Submittal Type: Submittal Type: Submittal Number: Approval Status: Date Submitted: Date Completed: Township: Work Unit: Comments: Organization: Contact: Contact Type:	Not reported 551 S FOURTH ANN ARBOR CITY, MI Not reported 1020 Jackson 03/17/2010 Prestige Properties And Affirmed 1 N No Request katkov RRD Not reported Not reported			
R72 NNE 1/8-1/4 0.247 mi. 1306 ft.	2020 COMMUNICATIONS 106 N 4TH AVE ANN ARBOR, MI 48104 Site 1 of 2 in cluster R		RCRA NonGen	/ NLR	1010320772 MIK738994573
Relative: Higher Actual: 842 ft.	RCRA NonGen / NLR: Date Form Received by Agency: Handler Name: Handler Address: Handler City,State,Zip: EPA ID: Contact Name: Contact Address: Contact City,State,Zip: Contact City,State,Zip: Contact Telephone: Contact Telephone: Contact Fax: Contact Fax: Contact Email: Contact Email: Contact Title: EPA Region: Land Type: Federal Waste Generator Description Non-Notifier: Biennial Report Cycle: Accessibility:	2020 COMMUNICATIONS	20070619 106 N 4TH AVE ANN ARBOR, MI 48104 MIK738994573 MARK SMITH 106 N 4TH AVE ANN ARBOR, MI 48104 734-327-5416 Not reported Not reported		

Database(s)

EDR ID Number EPA ID Number

2020 COMMUNICATIONS (Continued)

A stine Oite testine test	Not some side al
Active Site Indicator:	Not reported
State District Owner:	Not reported
State District:	Not reported
Mailing Address:	106 N 4TH AVE
Mailing City,State,Zip:	ANN ARBOR, MI 48104
Owner Name:	MARK MCCLEARY
Owner Type:	Private
Operator Name:	MARK SMITH
Operator Type:	Private
Short-Term Generator Activity:	No
Importer Activity:	No
Mixed Waste Generator:	No
Transporter Activity:	No
Transfer Facility Activity:	No
Recycler Activity with Storage:	No
Small Quantity On-Site Burner Exemption:	No
Smelting Melting and Refining Furnace Exemption:	No
Underground Injection Control:	No
Off-Site Waste Receipt:	No
Universal Waste Indicator:	No
Universal Waste Destination Facility:	No
Federal Universal Waste:	No
Active Site Fed-Reg Treatment Storage and Disposal Facility:	
Active Site Converter Treatment Storage and Disposal Facility:	Not reported
Active Site State-Reg Treatment Storage and Disposal Facility:	Not reported
	Not reported
Active Site State-Reg Handler: Federal Facility Indicator:	
Hazardous Secondary Material Indicator:	Not reported NN
Sub-Part K Indicator:	
Commercial TSD Indicator:	Not reported No
Treatment Storage and Disposal Type: 2018 GPRA Permit Baseline:	Not reported Not on the Baseline
2018 GPRA Renewals Baseline:	
Permit Renewals Workload Universe:	Not on the Baseline
Permit Workload Universe:	Not reported
	Not reported
Permit Progress Universe:	Not reported
Post-Closure Workload Universe:	Not reported
Closure Workload Universe:	Not reported
202 GPRA Corrective Action Baseline:	No
Corrective Action Workload Universe:	No
Subject to Corrective Action Universe:	No
Non-TSDFs Where RCRA CA has Been Imposed Universe:	No
TSDFs Potentially Subject to CA Under 3004 (u)/(v) Universe:	No
TSDFs Only Subject to CA under Discretionary Auth Universe:	No
Corrective Action Priority Ranking:	No NCAPS ranking
Environmental Control Indicator:	No
Institutional Control Indicator:	No
Human Exposure Controls Indicator:	N/A
Groundwater Controls Indicator:	N/A
Operating TSDF Universe:	Not reported
Full Enforcement Universe:	Not reported
Significant Non-Complier Universe:	No
Unaddressed Significant Non-Complier Universe:	No
Addressed Significant Non-Complier Universe:	No
Significant Non-Complier With a Compliance Schedule Universe:	No Not reported
Financial Assurance Required:	Not reported
Handler Date of Last Change:	20110303

Database(s)

EDR ID Number EPA ID Number

2020 COMMUNICATIONS (Continued)

Recognized Trader-Importer:	No
Recognized Trader-Exporter:	No
Importer of Spent Lead Acid Batteries:	No
Exporter of Spent Lead Acid Batteries:	No
Recycler Activity Without Storage:	Not reported
Manifest Broker:	Not reported
Sub-Part P Indicator:	No

Hazardous Waste Summary: Waste Code: Waste Description:

D001 IGNITABLE WASTE

Handler - Owner Operator: Owner/Operator Indicator: Owner/Operator Name: Legal Status: Date Became Current: Date Ended Current: Owner/Operator Address: Owner/Operator City,State,Zip: Owner/Operator Telephone: Owner/Operator Telephone Ext: Owner/Operator Fax: Owner/Operator Email:

Owner/Operator Indicator: Owner/Operator Name: Legal Status: Date Became Current: Date Ended Current: Owner/Operator Address: Owner/Operator City,State,Zip: Owner/Operator Telephone: Owner/Operator Telephone Ext: Owner/Operator Fax: Owner/Operator Email:

Owner/Operator Indicator: Owner/Operator Name: Legal Status: Date Became Current: Date Ended Current: Owner/Operator Address: Owner/Operator City,State,Zip: Owner/Operator Telephone: Owner/Operator Telephone Ext: Owner/Operator Fax: Owner/Operator Email:

Owner/Operator Indicator: Owner/Operator Name: Legal Status: Date Became Current: Date Ended Current: Owner/Operator Address:

MARK SMITH Private 20060101 Not reported Operator MARK SMITH Private 20060101 Not reported Not reported Not reported Not reported

Operator

Not reported Not reported Not reported

Owner MARK MCCLEARY Private 20060101 Not reported Not reported

Owner MARK MCCLEARY Private 20060101 Not reported Not reported

1010320772

TC6744442.11s Page 226

2020 COMMUNICATIONS (Continued)

MAP FINDINGS

Database(s)

EDR ID Number EPA ID Number

1010320772

Relative: Higher Actual: 847 ft.	RCRA-VSQG: Date Form Received by Agency: Handler Name: Handler Address: Handler City,State,Zip:	CITY OF ANN A	20070919 RBOR FIRE DEPT 111 N 5TH AVE ANN ARBOR, M	I 48104
NNE 1/8-1/4 0.248 mi. 1311 ft.	111 N 5TH AVE ANN ARBOR, MI 48104 Site 2 of 2 in cluster R			LUST UST FINDS ECHO WDS
R73	CITY OF ANN ARBOR FIRE DEPT			RCRA-VSQG
	Evaluation Action Summary: Evaluations:		No Evaluations Found	
	Facility Has Received Notices of Violat Violations:	ions:	No Violations Found	
	List of NAICS Codes and Descriptions: NAICS Code: NAICS Description:	517212	OTHER WIRELESS TELECO	MMUNICATIONS
	Spent Lead Acid Battery Importer: Spent Lead Acid Battery Exporter: Current Record: Non Storage Recycler Activity: Electronic Manifest Broker:		No No Yes Not reported Not reported	
	State District Owner: Large Quantity Handler of Universal Recognized Trader Importer: Recognized Trader Exporter:	Waste:	Not reported No No No	
	Federal Waste Generator Description	MUNICATIONS	20070619 Not a generator, verified	
	Current Record: Non Storage Recycler Activity: Electronic Manifest Broker:		No Not reported Not reported	
	Recognized Trader Importer: Recognized Trader Exporter: Spent Lead Acid Battery Importer: Spent Lead Acid Battery Exporter:		No No No No	
	Historic Generators: Receive Date: Handler Name: 2020 COM Federal Waste Generator Descriptic State District Owner: Large Quantity Handler of Universal		20060505 Small Quantity Generator Not reported No	
	Owner/Operator City,State,Zip: Owner/Operator Telephone: Owner/Operator Telephone Ext: Owner/Operator Fax: Owner/Operator Email:		Not reported Not reported Not reported Not reported Not reported	
	Ourpor/Operator City State Zin		Not reported	

1000828449

MID985655208

EDR ID Number Database(s) EPA ID Number

CITY OF ANN ARBOR FIRE DEPT (Continued)

EPA ID: Contact Name: Contact Address: Contact City, State, Zip: Contact Telephone: Contact Fax: Contact Email: Contact Title: EPA Region: Land Type: Federal Waste Generator Description: Non-Notifier: **Biennial Report Cycle:** Accessibility: Active Site Indicator: State District Owner: State District: Mailing Address: Mailing City, State, Zip: Owner Name: Owner Type: **Operator Name:** Operator Type: Short-Term Generator Activity: Importer Activity: Mixed Waste Generator: Transporter Activity: Transfer Facility Activity: Recycler Activity with Storage: Small Quantity On-Site Burner Exemption: Smelting Melting and Refining Furnace Exemption: **Underground Injection Control:** Off-Site Waste Receipt: Universal Waste Indicator: Universal Waste Destination Facility: Federal Universal Waste: Active Site Fed-Reg Treatment Storage and Disposal Facility: Active Site Converter Treatment storage and Disposal Facility: Active Site State-Reg Treatment Storage and Disposal Facility: Active Site State-Reg Handler: Federal Facility Indicator: Hazardous Secondary Material Indicator: Sub-Part K Indicator: Commercial TSD Indicator: Treatment Storage and Disposal Type: 2018 GPRA Permit Baseline: 2018 GPRA Renewals Baseline: Permit Renewals Workload Universe: Permit Workload Universe: Permit Progress Universe: Post-Closure Workload Universe: Closure Workload Universe: 202 GPRA Corrective Action Baseline: Corrective Action Workload Universe: Subject to Corrective Action Universe: Non-TSDFs Where RCRA CA has Been Imposed Universe: TSDFs Potentially Subject to CA Under 3004 (u)/(v) Universe:

1000828449

MID985655208 MIKE MASTEN 111 N 5TH AVE ANN ARBOR, MI 48104 734-994-2773 Not reported Not reported Not reported 05 Municipal Conditionally Exempt Small Quantity Generator Not reported Not reported Not reported Handler Activities Not reported Not reported 111 N 5TH AVE ANN ARBOR, MI 48104 CITY OF ANN ARBOR FIRE DEPT Municipal CITY OF ANN ARBOR FIRE DEPT Municipal No Not reported Not reported Not reported Not reported NN Not reported No Not reported Not on the Baseline Not on the Baseline Not reported Not reported Not reported Not reported Not reported No No No No No

Database(s)

EDR ID Number EPA ID Number

1000828449

CITY OF ANN ARBOR FIRE DEPT (Continued)

Hazardous Waste Summary: Waste Code: Waste Description:

D001 IGNITABLE WASTE

Handler - Owner Operator: Owner/Operator Indicator: Owner/Operator Name: Legal Status: Date Became Current: Date Ended Current: Owner/Operator Address: Owner/Operator City,State,Zip: Owner/Operator Telephone: Owner/Operator Telephone Ext: Owner/Operator Fax: Owner/Operator Email:

Owner/Operator Indicator: Owner/Operator Name: Legal Status: Date Became Current: Date Ended Current: Owner/Operator Address: Owner/Operator City,State,Zip: Owner/Operator Telephone: Owner/Operator Telephone Ext: Owner/Operator Fax: Owner/Operator Email:

Owner/Operator Indicator: Owner/Operator Name: Legal Status: Date Became Current: Owner CITY OF ANN ARBOR FIRE DEPT Municipal 19780101 Not reported Not reported

Operator CITY OF ANN ARBOR FIRE DEPT Municipal 19780101 Not reported Not reported

Operator CITY OF ANN ARBOR FIRE DEPT Municipal 19780101

Database(s)

EDR ID Number **EPA ID Number**

1000828449

CITY OF ANN ARBOR FIRE DEPT (Continued)

Date Ended Current: Owner/Operator Address: Owner/Operator City,State,Zip: Owner/Operator Telephone: Owner/Operator Telephone Ext: Owner/Operator Fax: Owner/Operator Email:

Owner/Operator Indicator: Owner/Operator Name: Legal Status: Date Became Current: Date Ended Current: Owner/Operator Address: Owner/Operator City,State,Zip: Owner/Operator Telephone: Owner/Operator Telephone Ext: **Owner/Operator Fax:** Owner/Operator Email:

Owner/Operator Indicator: Owner/Operator Name: Legal Status: Date Became Current: Date Ended Current: Owner/Operator Address: Owner/Operator City,State,Zip: Owner/Operator Telephone: Owner/Operator Telephone Ext: Owner/Operator Fax: Owner/Operator Email:

Owner/Operator Indicator: Owner/Operator Name: Legal Status: Date Became Current: Date Ended Current: Owner/Operator Address: Owner/Operator City,State,Zip: Owner/Operator Telephone: Owner/Operator Telephone Ext: Owner/Operator Fax: Owner/Operator Email:

Not reported Owner CITY OF ANN ARBOR FIRE DEPT Municipal 19780101 Not reported Owner CITY OF ANN ARBOR FIRE DEPT Municipal 19780101 Not reported Operator CITY OF ANN ARBOR FIRE DEPT Municipal 19780101 Not reported Not reported Not reported Not reported Not reported Not reported Not reported

Historic Generators:	
Receive Date:	20021231
Handler Name: CITY OF ANI	N ARBOR FIRE DEPT
Federal Waste Generator Description:	Not a generator, verified
State District Owner:	Not reported
Large Quantity Handler of Universal V	Vaste: No
Recognized Trader Importer:	No
Recognized Trader Exporter:	No
Spent Lead Acid Battery Importer:	No
Spent Lead Acid Battery Exporter:	No
Current Record:	No
Non Storage Recycler Activity:	Not reported
Electronic Manifest Broker:	Not reported

Database(s)

EDR ID Number EPA ID Number

CITY OF ANN ARBOR FIRE DE	EPT (Continued)		1000828449
	· · ·	19921223	
Receive Date:	ITY OF ANN ARBOR FIRE [
Federal Waste Generator	Description.	Small Quantity Generator Not reported	
Large Quantity Handler of	Liniversal Waste	No	
Recognized Trader Import		No	
Recognized Trader Export		No	
Spent Lead Acid Battery Ir		No	
Spent Lead Acid Battery E	•	No	
Current Record:	xporter.	No	
Non Storage Recycler Acti	vitve	Not reported	
Electronic Manifest Broker		Not reported	
Electronic Mainlest Broker		Not reported	
Receive Date:		20070919	
	ITY OF ANN ARBOR FIRE [
Federal Waste Generator		Conditionally Exempt Small Quantity Generator	
State District Owner:	Description	Not reported	
Large Quantity Handler of	I Iniversal Waste	No	
Recognized Trader Import		No	
Recognized Trader Export		No	
Spent Lead Acid Battery Ir		No	
Spent Lead Acid Battery E		No	
Current Record:	xponer.	Yes	
	v itv		
Non Storage Recycler Acti Electronic Manifest Broker		Not reported Not reported	
List of NAICS Codes and Des NAICS Code: NAICS Description:	scriptions: 92212 POLICE PROTEC	CTION	
Facility Has Received Notices Violations:	s of Violations:	No Violations Found	
Evaluation Action Summary:			
Evaluations:		No Evaluations Found	
LUST:			
Name:	ANN ARBOR FIRE DEPT		
Address:	111 N 5TH AVE		
City,State,Zip:	ANN ARBOR, MI 48104-		
Facility ID:	00012808		
Source:	STATE OF MICHIGAN		
Owner Name:	CityOf Ann Arbor		
Owner Address:	5		
	Not reported UNKNOWN, MI		
Owner City,St,Zip: Owner Contact:	Not reported		
Owner Phone:	Not reported		
	•		
Country:	USA		
District:	Jackson		
Site Name:	Ann Arbor Fire Station #1		
Latitude:	42.28154		
Longitude:	-83.74628		
Date of Collection:	01/11/2001		
Method of Collection:	Address Matching-House N	number	

Database(s)

EDR ID Number EPA ID Number

CITY OF ANN ARBOR FIRE DEPT (Continued)

••••		(001	linuou)
	Accuracy:	100	
	Accuracy Value Unit:	FEET	
	Horizontal Data:	NAD83	
	Point Line Area:	POINT	
	Desc Category:		trance (Freight)
	Regulatory Program:	Not repo	
	Risk Condition:	Not repo	
	Project Manager:	Not repo	
	Senate District:	Not repo	
	House District:	Not repo	
	US Congressional District:	Not repo	rted
	Leak Number:	C-1558-9	92
	Release Date:	09/10/19	92
	Substance Released:	Diesel	
	Release Status:	Closed	
	Release Closed Date:	11/25/19	92
119	ST:		
0	Name:		ANN ARBOR FIRE DEPT
	Address:		111 N 5TH AVE
	City,State,Zip:		ANN ARBOR 48104-1405
			CLOSED
	Facility Type:		
	Facility ID:		00012808
	Owner Name:		CITY OF ANN ARBOR
	Owner Address:		111 N 5TH AVE
	Owner City:		ANN ARBOR
	Owner State:		MI
	Owner Zip:		48104-1405
	Owner Contact:		Not reported
	Owner Phone:		7349942772
	Contact:		DENNIS HASLEY
	Contact Phone:		(734) 994-4907
	Date of Collection:		01/11/2001
	Accuracy:		100
	Horizontal Datum:		NAD83
			FEET
	Accuracy Value Unit:		
	Source:		STATE OF MICHIGAN
	Point Line Area:		POINT
	Desc Category:		Plant Entrance (Freight)
	Method of Collection:		Address Matching-House Number
	District:		Region 2 - Jackson District Office
	Tank ID:		3
	Capacity:		3000
	Tank Status:		Removed from Ground
	Substance:		Diesel,Other(DIESEL)
	Install Date:		03/19/1977
	Remove Date:		08/08/1992
	Tank Number:		Not reported
	Tank Details Compartment	c.	Not reported
	Tank Release Detection:	э.	Not reported
			•
	Pipe Release Detection:		Not reported
	Piping Material:		Not reported
	Piping Type:		Not reported
	Tank Construction:		Not reported
	Impressed Device:		Not reported
	Latitude:		42.28154
	Longitude:		-83.74628
	-		

Database(s)

EDR ID Number EPA ID Number

CITY OF ANN ARBOR FIRE DEPT (Continued)

Name: Address: City,State,Zip: Facility Type: Facility ID: **Owner Name:** Owner Address: Owner City: Owner State: Owner Zip: **Owner Contact:** Owner Phone: Contact: Contact Phone: Date of Collection: Accuracy Horizontal Datum: Accuracy Value Unit: Source: Point Line Area: Desc Category: Method of Collection: District: Tank ID: Capacity: Tank Status: Substance: Install Date: Remove Date: Tank Number: Tank Details Compartments: Tank Release Detection: Pipe Release Detection: **Piping Material:** Piping Type: Tank Construction: Impressed Device: Latitude: Longitude: Name: Address: City,State,Zip: Facility Type: Facility ID: Owner Name: Owner Address:

Owner City:

Owner Zip:

Contact:

Accuracy: Horizontal Datum:

Owner State:

Owner Contact:

Contact Phone:

Date of Collection:

Owner Phone:

ANN ARBOR FIRE DEPT 111 N 5TH AVE ANN ARBOR 48104-1405 CLOSED 00012808 CITY OF ANN ARBOR 111 N 5TH AVE ANN ARBOR MI 48104-1405 Not reported 7349942772 DENNIS HASLEY (734) 994-4907 01/11/2001 100 NAD83 FEET STATE OF MICHIGAN POINT Plant Entrance (Freight) Address Matching-House Number Region 2 - Jackson District Office 2 1000 Removed from Ground Gasoline 03/19/1977 08/08/1992 Not reported 42.28154 -83.74628 ANN ARBOR FIRE DEPT 111 N 5TH AVE ANN ARBOR 48104-1405 CLOSED 00012808 CITY OF ANN ARBOR 111 N 5TH AVE ANN ARBOR MI 48104-1405 Not reported 7349942772 DENNIS HASLEY (734) 994-4907 01/11/2001 100 NAD83

Database(s)

EDR ID Number EPA ID Number

CITY OF ANN ARBOR FIRE DEPT (Continued)

Accuracy Value Unit: FEET STATE OF MICHIGAN Source: Point Line Area: POINT Desc Category: Plant Entrance (Freight) Method of Collection: Address Matching-House Number Region 2 - Jackson District Office District: Tank ID: 1 300 Capacity: Tank Status: Closed in Ground Substance: Used Oil Install Date: 03/19/1977 09/15/1991 Remove Date: Tank Number: Not reported Tank Details Compartments: Not reported Tank Release Detection: Not reported Not reported Pipe Release Detection: Piping Material: Not reported Piping Type: Not reported Tank Construction: Not reported Impressed Device: Not reported Latitude: 42.28154 Longitude: -83.74628

FINDS:

Registry ID:

110009393398

Click Here:

Environmental Interest/Information System:

RCRAInfo is a national information system that supports the Resource Conservation and Recovery Act (RCRA) program through the tracking of events and activities related to facilities that generate, transport, and treat, store, or dispose of hazardous waste. RCRAInfo allows RCRA program staff to track the notification, permit, compliance, and corrective action activities required under RCRA.

<u>Click this hyperlink</u> while viewing on your computer to access additional FINDS: detail in the EDR Site Report.

ECHO:

Envid: Registry ID: DFR URL: Name: Address: City,State,Zip: 1000828449 110009393398 http://echo.epa.gov/detailed-facility-report?fid=110009393398 CITY OF ANN ARBOR FIRE DEPT 111 N 5TH AVE ANN ARBOR, MI 48104

WDS:

Name: Address: City,State,Zip: Site Id: WMD Id: Site Specific Name: Mailing Address: Mailing City/State/Zip: Mailing County: CITY OF ANN ARBOR FIRE DEPT 111 N 5TH AVE ANN ARBOR, MI 48104 MID985655208 408074 CITY OF ANN ARBOR FIRE DEPT 111 N 5TH AVE 48104 WASHTENAW

Database(s)

EDR ID Number **EPA ID Number**

S74 NNW 1/4-1/2 0.251 mi. 1326 ft.	204 W HURON WASHTENAW (Coun Site 1 of 4 in cluster		INVENTORY	S114023675 N/A
Relative: Lower Actual: 825 ft.	INVENTORY: Name: Address: City,State,Zip: Bea Number: Township: District: Data Source: Latitude: Longitude: Name: Address: City,State,Zip: Bea Number: Township: District: Data Source:	Not reported 204 W HURON MI 48104 200500670JK Ann Arbor City Jackson BEA Not reported Not reported 204 W HURON MI 48104 200500669JK Ann Arbor City Jackson BEA		

S75

S75 NNW 1/4-1/2 0.251 mi. 1326 ft.	204 W HURON ANN ARBOR CITY, MI 48104 Site 2 of 4 in cluster S
Relative:	BEA:
Lower	Name:
Actual: 825 ft.	Address:
	City,State,Zip:
	Secondary Address:
	BEA Number:
	District:
	Date Received:
	Submitter Name:
	Petition Determination:
	Petition Disclosure:
	Category: Determination 20107A
	Reviewer:
	Division Assigned:
	Location ID:
	Submittal Type:
	Submittal Number:
	Approval Status:
	Workflow Status:
	Date Submitted:
	Date Completed:
	Township:

Work Unit:

Comments:

Contact:

Organization:

Latitude:

Longitude:

Not reported

Not reported

Not reported 204 W HURON ANN ARBOR CITY, MI 48104 Not reported 669 Jackson 11/22/2005 Ashley Terrace Holdings LLC Affirmed 1 Ν No Request katkov ERD Not reported Not reported

BEA S107466504 N/A

Database(s)

EDR ID Number EPA ID Number

S107466504

(Continued)

Contact Type:

Name: Address: City,State,Zip: Secondary Address: BEA Number: District: Date Received: Submitter Name: Petition Determination: Petition Disclosure: Category: Determination 20107A: Reviewer: **Division Assigned:** Location ID: Submittal Type: Submittal Number: Approval Status: Workflow Status: Date Submitted: Date Completed: Township: Work Unit: Comments: Organization: Contact: Contact Type:

Not reported

Not reported 204 W HURON ANN ARBOR CITY, MI 48104 Not reported 670 Jackson 11/22/2005 Ashley Terrace Condominiums LLC Affirmed 1 Ν No Request katkov ERD Not reported Not reported

S76 204 W HURON NNW 204 W HURON

1/4-1/2 WASHTENAW (County), MI 48104 0.251 mi.

Site 3 of 4 in cluster S

1326 ft. Relative: Lower Actual:

825 ft.

BEA: Name: Address: City,State,Zip: Secondary Address: **BEA Number:** District: Date Received: Submitter Name: Petition Determination: Petition Disclosure: Category: Determination 20107A: Reviewer: **Division Assigned:** Location ID: Submittal Type: Submittal Number: Approval Status: Workflow Status: Date Submitted: Date Completed:

204 W HURON 204 W HURON MI 48104 Not reported Not reported Not reported 11/22/2005 Not reported 81000710 **Baseline Environmental Assessment** P200500669JK **RRD** Received Submitted 2005-11-23 08:24:34 Not reported

BEA S127499109 N/A

Database(s) EPA ID I

EDR ID Number EPA ID Number

204 W HURON (Continued)

S127499109

4 W HURON (Continued)	S127499109
Township:	Not reported
Work Unit:	Jackson
Comments:	CONTENT MANAGER Category B1 (Associated ID #s like ITS and Site ID go
	here.) REVIEW CONCLUSION: BEA identifies a new concern, in whole or in
	part, and assessment of the available information indicates no
	imminent, ongoing or evident future significant risk exists. FURTHER
	ASSESSMENT, NOTIFICATION, AND/OR MITIGATION ACTION TO BE TAKEN: (any
	other information is entered here) Notification provided to: Date:
	(Name here)
Organization:	Ashley Terrace Holdings LLC
Contact:	Mr Laith Hermiz
Contact Type:	Submitter Contact
Name:	204 W HURON
Address:	204 W HURON
City,State,Zip:	MI 48104
Secondary Address:	Not reported
BEA Number:	Not reported
District:	Not reported
Date Received:	11/22/2005
Submitter Name:	Not reported
Petition Determination:	Not reported
Petition Disclosure:	Not reported
Category:	Not reported
Determination 20107A:	Not reported
Reviewer:	Not reported
Division Assigned:	Not reported
Location ID:	81000710
Submittal Type:	Baseline Environmental Assessment
Submittal Number:	P200500670JK
Approval Status:	RRD Received
Workflow Status:	Submitted
Date Submitted:	2005-11-23 08:57:33
Date Completed:	Not reported
Township:	Not reported
Work Unit:	Jackson
Comments:	CONTENT MANAGER Category B1 (Associated ID #s like ITS and Site ID go
	here.) REVIEW CONCLUSION: BEA identifies a new concern, in whole or in
	part, and assessment of the available information indicates no
	imminent, ongoing or evident future significant risk exists. FURTHER
	ASSESSMENT, NOTIFICATION, AND/OR MITIGATION ACTION TO BE TAKEN: (any
	other information is entered here) Notification provided to: Date:
	(Name here)
Organization:	Ashley Terrace Condominiums LLC
Contact:	Mr Laith Hermiz
Contact Type:	Submitter Contact

S77 NNW 1/4-1/2 0.252 mi.	ASHLEY TERRANCE DEVELOPMENT 208 W HURON ST ANN ARBOR, MI 48104		
1331 ft.	Site 4 of 4 in cluster S		
Relative: Lower	LUST: Name:	ASHLEY TERRANCE DEVELOPMENT	
Actual: 824 ft.	Address: City,State,Zip: Facility ID:	208 W HURON ST ANN ARBOR, MI 48104- 00041872	

LUST U004051408 UST N/A

UST:

MAP FINDINGS

Database(s)

EDR ID Number EPA ID Number

ASHLEY TERRANCE DEVELOPMENT (Continued)

Source: STATE OF MICHIGAN Owner Name: AshleyTerrace Holdings LLC Not reported Owner Address: Owner City, St, Zip: UNKNOWN, MI **Owner Contact:** Not reported Not reported **Owner Phone:** Country: USA District: Jackson Site Name: Ashley Terrance Development Latitude: 42.28161 Longitude: -83.75020 Date of Collection: 10/07/2006 Method of Collection: GPS Code Meas. Standard Positioning Service SA Off Accuracy: 40 Accuracy Value Unit: FEET Horizontal Data: NAD83 POINT Point Line Area: Desc Category: Plant Entrance (Freight) Regulatory Program: Not reported **Risk Condition:** Not reported Project Manager: Not reported Senate District: Not reported Not reported House District: US Congressional District: Not reported Leak Number: C-0249-06 Release Date: 07/24/2006 Substance Released: Gasoline, Diesel **Release Status:** Closed Release Closed Date: 01/08/2008 Name: ASHLEY TERRANCE DEVELOPMENT Address: 208 W HURON ST City,State,Zip: ANN ARBOR 48104-1319 Facility Type: CLOSED Facility ID: 00041872 **Owner Name:** ASHLEY TERRACE HOLDINGS LLC 30600 TELEGRAPH RD SUITE 4290 Owner Address: Owner City: **BINGHAM FARMS** Owner State: MI 48025 Owner Zip: **Owner Contact:** Not reported **Owner Phone:** 2482036458 Contact: Jim Hehle Contact Phone: (248) 203-6458 Date of Collection: 10/07/2006 Accuracy: 40 Horizontal Datum: NAD83 Accuracy Value Unit: FEET STATE OF MICHIGAN Source: Point Line Area: POINT Desc Category: Plant Entrance (Freight) GPS Code Meas. Standard Positioning Service SA Off Method of Collection: Region 2 - Jackson District Office District: Tank ID: 2 Capacity: 650 Removed from Ground Tank Status:

Database(s)

EDR ID Number EPA ID Number

ASHLEY TERRANCE DEVELOPMENT (Continued)

Substance: Gasoline Not reported Install Date: 07/12/2006 Remove Date: Tank Number: Not reported Tank Details Compartments: Not reported Tank Release Detection: Not reported Not reported Pipe Release Detection: Piping Material: Not reported Piping Type: Not reported Tank Construction: Not reported Impressed Device: Not reported Latitude: 42.28161 -83.75020 Longitude: ASHLEY TERRANCE DEVELOPMENT Name: Address: 208 W HURON ST City,State,Zip: ANN ARBOR 48104-1319 CLOSED Facility Type: Facility ID: 00041872 ASHLEY TERRACE HOLDINGS LLC Owner Name: Owner Address: 30600 TELEGRAPH RD SUITE 4290 **BINGHAM FARMS** Owner City: **Owner State:** MI Owner Zip: 48025 **Owner Contact:** Not reported Owner Phone: 2482036458 Contact: Jim Hehle Contact Phone: (248) 203-6458 Date of Collection: 10/07/2006 40 Accuracy: Horizontal Datum: NAD83 Accuracy Value Unit: FEET Source: STATE OF MICHIGAN Point Line Area: POINT Desc Category: Plant Entrance (Freight) Method of Collection: GPS Code Meas. Standard Positioning Service SA Off District: Region 2 - Jackson District Office Tank ID: 1 Capacity: 1000 Removed from Ground Tank Status: Substance: Gasoline Install Date: Not reported Remove Date: 07/12/2006 Not reported Tank Number: Not reported Tank Details Compartments: Tank Release Detection: Not reported Pipe Release Detection: Not reported **Piping Material:** Not reported Piping Type: Not reported Tank Construction: Not reported Impressed Device: Not reported Latitude: 42.28161 -83.75020 Longitude:

Database(s)

EDR ID Number EPA ID Number

T78 South	552 - 564 S MAIN ST 552 - 564 S MAIN ST		BEA	S127500203 N/A
1/4-1/2	WASHTENAW (County), MI 4	8104		N/A
0.254 mi. 1339 ft.	Site 1 of 6 in cluster T			
Relative:	BEA:			
Lower	Name: Address:	552 - 564 S MAIN ST		
Actual: 819 ft.	City,State,Zip:	552 - 564 S MAIN ST MI 48104		
01011.	Secondary Address:	Not reported		
	BEA Number:	Not reported		
	District: Date Received:	Not reported 09/19/2003		
	Submitter Name:	Not reported		
	Petition Determination:	Not reported		
	Petition Disclosure:	Not reported		
	Category:	Not reported		
	Determination 20107A: Reviewer:	Not reported Not reported		
	Division Assigned:	Not reported		
	Location ID:	81000807		
	Submittal Type:	Baseline Environmental Assessment		
	Submittal Number:	B200300487JK RRD Received		
	Approval Status: Workflow Status:	Submitted		
	Date Submitted:	2004-01-31 07:29:04		
	Date Completed:	Not reported		
	Township:	Ann Arbor City		
	Work Unit: Comments:	Jackson 9/19/03 - BEA received and filed with Part 201 f	files as BEA	
	Commenta.	disclosure form indicates. 6/2/05 - BEA transfer		3 (per
		consensus of Dowe Parsons/Vicki Katko/Terry	Hiske).	
	Organization:	Main Madison Center LLC		
	Contact: Contact Type:	Mr H Nicholas Genova Submitter Contact		
U79 NW	PARKS & RECREATION BLD 415 W WASHINGTON ST	G	LUST UST	U000266403 N/A
1/4-1/2 0.254 mi.	ANN ARBOR, MI 48103	1	NVENTORY	
1343 ft.	Site 1 of 3 in cluster U			
Relative:	LUST:			
Lower	Name: Address:	PARKS & RECREATION BLDG 415 W WASHINGTON ST		
Actual: 808 ft.	City,State,Zip:	ANN ARBOR, MI 48103-		
00011	Facility ID:	00008428		
	Source:	STATE OF MICHIGAN		
	Owner Name:	Cityof Ann Arbor		
	Owner Address:	Not reported UNKNOWN, MI		
	Owner City,St,Zip: Owner Contact:	Not reported		
	Owner Phone:	Not reported		
	Country:	USA		
	District:	Jackson		
	Site Name:	Parks & Recreation Bldg		
	Latitude: Longitude:	42.28043 -83.75225		
	Date of Collection:	01/11/2001		

Database(s)

EDR ID Number EPA ID Number

PARKS & RECREATION BLDG (Continued)

Method of Collection:Address Matching-House NumberAccuracy:100Accuracy Value Unit:FEETHorizontal Data:NAD83Point Line Area:POINTDesc Category:Plant Entrance (Freight)Regulatory Program:Not reportedRisk Condition:Not reportedProject Manager:Not reportedSenate District:Not reportedHouse District:Not reportedUse Congressional District:Not reportedUS Congressional District:Not reportedLeak Number:C-0371-92Release Date:03/06/1992Substance Released:GasolineRelease Date:00/19/1989Substance Released:Not reportedLeak Number:C-0549-89Release Date:00/19/1989Substance Released:Not reportedRelease Date:OpenRelease Date:Not reportedRelease Date:Not reportedRelease Closed Date:Not reportedLeak Number:C-1222-89Release Date:Not reportedRelease Closed Date:Not reportedUST:Name:Name:PARKS & RECREATION BLDGAddress:OpenRelease Closed Date:Not reportedUST:ANN ARBOR 48103-4229Facility Type:CLOSEDFacility Type:CLOSEDFacility Type:CLOSEDFacility Type:ANN ARBOROwner Address:PO BOX 8647 100 N FIFTH AVEOwner Address:		(commute)
Release Date:03/06/1992Substance Released:GasolineRelease Status:OpenRelease Closed Date:Not reportedLeak Number:C-0549-89Release Date:09/19/1989Substance Released:Not reportedRelease Status:OpenRelease Status:OpenRelease Closed Date:Not reportedLeak Number:C-1222-89Release Date:12/20/1989Substance Released:Not reportedRelease Date:12/20/1989Substance Released:Not reportedRelease Status:OpenRelease Closed Date:Not reportedUST:Name:Name:PARKS & RECREATION BLDGAddress:415 W WASHINGTON STCity,State,Zip:ANN ARBOR 48103-4229Facility Type:CLOSEDFacility ID:00008428Owner Name:CITY OF ANN ARBOROwner City:ANN ARBOROwner City:ANN ARBOROwner State:MIOwner Zip:48107Owner Phone:7347946000Contact:DANIEL J. CULLENContact:DANIEL J. CULLENContact Phone:(734) 994-6696Date of Collection:M1/11/2001Accuracy:100Horizontal Datum:NAD83Accuracy Value Unit:FEETSource:STATE OF MICHIGANPoint Line Area:POINTDesc Category:Plant Entrance (Freight)Method of Collection:Address Matching-	Accuracy: Accuracy Value Unit: Horizontal Data: Point Line Area: Desc Category: Regulatory Program: Risk Condition: Project Manager: Senate District: House District:	100 FEET NAD83 POINT Plant Entrance (Freight) Not reported Not reported Not reported Not reported Not reported Not reported
Release Date:09/19/1989Substance Released:Not reportedRelease Status:OpenRelease Closed Date:Not reportedLeak Number:C-1222-89Release Date:12/20/1989Substance Released:Not reportedRelease Status:OpenRelease Closed Date:Not reportedWST:PARKS & RECREATION BLDGAddress:415 W WASHINGTON STCity, State, Zip:ANN ARBOR 48103-4229Facility Type:CLOSEDFacility Type:CLOSEDFacility Type:CLOSEDFacility ID:00008428Owner Name:CITY OF ANN ARBOROwner Address:PO BOX 8647 100 N FIFTH AVEOwner City:ANN ARBOROwner State:MIOwner Zip:48107Owner Contact:Not reportedOwner Phone:7347946000Contact:DANIEL J. CULLENContact Phone:(734) 994-6696Date of Collection:01/11/2001Accuracy:100Horizontal Datum:NAD83Accuracy Value Unit:FEETSource:STATE OF MICHIGANPoint Line Area:POINTDesc Category:Plant Entrance (Freight)Method of Collection:Address Matching-House NumberDistrict:Regoin 2 - Jackson District OfficeTank ID:3Capacity:1000	Release Date: Substance Released: Release Status:	03/06/1992 Gasoline Open
Release Date:12/20/1989Substance Released:Not reportedRelease Status:OpenRelease Closed Date:Not reportedUST:Name:Name:PARKS & RECREATION BLDGAddress:415 W WASHINGTON STCity,State,Zip:ANN ARBOR 48103-4229Facility Type:CLOSEDFacility Type:CLOSEDFacility ID:00008428Owner Name:CITY OF ANN ARBOROwner Address:PO BOX 8647 100 N FIFTH AVEOwner City:ANN ARBOROwner Zip:48107Owner Contact:Not reportedOwner Phone:7347946000Contact:DANIEL J. CULLENContact Phone:(734) 994-6696Date of Collection:01/11/2001Accuracy:100Horizontal Datum:NAD83Accuracy Value Unit:FEETSource:STATE OF MICHIGANPoint Line Area:POINTDesc Category:Plant Entrance (Freight)Method of Collection:Address Matching-House NumberDistrict:Region 2 - Jackson District OfficeTank ID:3Capacity:1000	Release Date: Substance Released: Release Status:	09/19/1989 Not reported Open
Name:PARKS & RECREATION BLDGAddress:415 W WASHINGTON STCity,State,Zip:ANN ARBOR 48103-4229Facility Type:CLOSEDFacility ID:00008428Owner Name:CITY OF ANN ARBOROwner Address:PO BOX 8647 100 N FIFTH AVEOwner City:ANN ARBOROwner State:MIOwner Zip:48107Owner Contact:Not reportedOwner Phone:7347946000Contact:DANIEL J. CULLENContact Phone:(734) 994-6696Date of Collection:01/11/2001Accuracy:100Horizontal Datum:NAD83Accuracy Value Unit:FEETSource:STATE OF MICHIGANPoint Line Area:POINTDesc Category:Plant Entrance (Freight)Method of Collection:Address Matching-House NumberDistrict:Region 2 - Jackson District OfficeTank ID:3Capacity:1000	Release Date: Substance Released: Release Status:	12/20/1989 Not reported Open
Tank Status: Removed from Ground	Name: Address: City,State,Zip: Facility Type: Facility ID: Owner Name: Owner Address: Owner City: Owner City: Owner Contact: Owner Zip: Owner Contact: Owner Phone: Contact: Contact Phone: Date of Collection: Accuracy: Horizontal Datum: Accuracy Value Unit: Source: Point Line Area: Desc Category: Method of Collection: District: Tank ID:	415 W WASHINGTON ST ANN ARBOR 48103-4229 CLOSED 00008428 CITY OF ANN ARBOR PO BOX 8647 100 N FIFTH AVE ANN ARBOR MI 48107 Not reported 7347946000 DANIEL J. CULLEN (734) 994-6696 01/11/2001 100 NAD83 FEET STATE OF MICHIGAN POINT Plant Entrance (Freight) Address Matching-House Number Region 2 - Jackson District Office 3

Database(s)

EDR ID Number **EPA ID Number**

PARKS & RECREATION BLDG (Continued)

Substance: Diesel 04/02/1982 Install Date: 12/19/1989 Remove Date: Tank Number: Not reported Tank Details Compartments: Not reported Tank Release Detection: Not reported Not reported Pipe Release Detection: Piping Material: Not reported Piping Type: Not reported Tank Construction: Not reported Impressed Device: Not reported Latitude: 42.28043 -83.75225 Longitude: Name: Address: City,State,Zip: Facility Type: CLOSED Facility ID: 00008428 Owner Name: Owner Address: Owner City: ANN ARBOR **Owner State:** MI Owner Zip: 48107 Owner Contact: Not reported Owner Phone: 7347946000 Contact: Contact Phone: (734) 994-6696 Date of Collection: 01/11/2001 Accuracy: 100 Horizontal Datum: NAD83 Accuracy Value Unit: FEET Source: Point Line Area: POINT Desc Category: Method of Collection: District: Tank ID: 2 Capacity: 6000 Tank Status: Substance: Gasoline Install Date: 04/02/1982 Remove Date: 02/19/1993 Tank Number: Not reported Not reported Tank Details Compartments: Tank Release Detection: Not reported Pipe Release Detection: Not reported **Piping Material:** Not reported Piping Type: Not reported Tank Construction: Not reported Impressed Device: Not reported 42.28043 Latitude: -83.75225 Longitude: PARKS & RECREATION BLDG Name:

Address: City,State,Zip:

PARKS & RECREATION BLDG 415 W WASHINGTON ST ANN ARBOR 48103-4229 CITY OF ANN ARBOR PO BOX 8647 100 N FIFTH AVE DANIEL J. CULLEN STATE OF MICHIGAN Plant Entrance (Freight) Address Matching-House Number Region 2 - Jackson District Office Removed from Ground

415 W WASHINGTON ST ANN ARBOR 48103-4229

CLOSED

00008428

MI

48107

100

NAD83

FEET

POINT

1

6000

Gasoline 04/02/1982

02/19/1993

Not reported

Not reported 42.28043

-83.75225

ANN ARBOR

Not reported

7347946000

DANIEL J. CULLEN

STATE OF MICHIGAN

Plant Entrance (Freight)

Removed from Ground

Address Matching-House Number Region 2 - Jackson District Office

(734) 994-6696 01/11/2001

CITY OF ANN ARBOR

PO BOX 8647 100 N FIFTH AVE

Database(s)

EDR ID Number EPA ID Number

PARKS & RECREATION BLDG (Continued)

Facility Type: Facility ID: Owner Name: Owner Address: Owner City: Owner State: Owner Zip: Owner Contact: Owner Phone: Contact: Contact Phone: Date of Collection: Accuracy: Horizontal Datum: Accuracy Value Unit: Source: Point Line Area: Desc Category: Method of Collection: District: Tank ID: Capacity: Tank Status: Substance: Install Date: Remove Date: Tank Number: Tank Details Compartments: Tank Release Detection: Pipe Release Detection: Piping Material: Piping Type: Tank Construction: Impressed Device: Latitude: Longitude:

INVENTORY:

PARKS & RECREATION BLDG Name: Address: 415 W WASHINGTON ST ANN ARBOR, MI 48103 City,State,Zip: Bea Number: Not reported Township: Not reported District: Jackson Data Source: Part 213 42.28043 Latitude: Longitude: -83.75225

AIRS:

Name: Address: City,State,Zip: State Registration Number: Naics Code: Contact Email: Contact Name: ANN ARBOR, CITY OF 415 W WASHINGTON STREET ANN ARBOR, MI 48107 N5977 Not reported Not reported WILLIAM WHEELER

Database(s) EP

EDR ID Number EPA ID Number

PARKS & RECREATION BLDG (Continued)

Contact Phone:	3139942744
Contact Address:	P.O. BOX 8647
Contact City,St,Zip:	ANN ARBOR, MI 48107
Permit Number:	392-96
Date Received:	08/09/1996
Application Reason:	REMEDIATION SYSTEM FOR SOIL CONTAM W/ GASOL & F.O
Record Type:	Not reported
State County FIPS:	Not reported
Facility Category:	Not reported
SIC Primary:	Not reported
Tribal Code:	Not reported
Facility Status Code:	Not reported
Facility Status:	InActive
Supplemental Location Text:	Not reported
Business Name:	Not reported
Principal Product:	Not reported
Principal Product Description:	Not reported
UTM Zone (Geo Coordinates University)	
UTM Horizontal Coord:	Not reported
UTM Vertical Coord:	Not reported
Mailing Name:	Not reported
Mailing Contact Person:	Not reported
Mailing Street:	Not reported
Mailing City:	Not reported
Mailing State:	Not reported
Mailing Zip:	Not reported
Mailing Zip 4 Extension:	Not reported
Compliance Person:	Not reported
Compliance Area Code:	Not reported
Compliance Phone Number:	Not reported
Emission Inventory Contact Person:	Not reported
El Contact Area Code:	Not reported
El Contact Phone Number:	Not reported
Permit Contact Person:	Not reported
Permit Contact Person Area Code:	Not reported
Permit Contact Person Phone Number	•
Federal Employer Id Number:	Not reported
# Of Employees:	Not reported
Reporting Year:	Not reported
Date Record Was Created:	Not reported

T80 South 1/4-1/2 0.262 mi. 1386 ft.	JAPANESE AUTO 563 S MAIN ST ANN ARBOR, MI 48104 Site 2 of 6 in cluster T		LUST UST INVENTORY WDS	U003758793 N/A
Relative: Lower Actual: 819 ft.	LUST: Name: Address: City,State,Zip: Facility ID: Source: Owner Name: Owner Address: Owner City,St,Zip: Owner Contact: Owner Phone:	JAPANESE AUTO 563 S MAIN ST ANN ARBOR, MI 48104- 00040309 STATE OF MICHIGAN Cityof Ann Arbor Not reported UNKNOWN, MI Not reported Not reported		

Database(s)

EDR ID Number EPA ID Number

JAPANESE AUTO (Continued)

Country: USA District: Jackson Site Name: Japanese Auto Latitude: 42.27446 Longitude: -83.74882 Date of Collection: 01/11/2001 Method of Collection: Address Matching-House Number Accuracy: 100 Accuracy Value Unit: FEET Horizontal Data: NAD83 POINT Point Line Area: Desc Category: Plant Entrance (Freight) Regulatory Program: Not reported **Risk Condition:** Not reported Project Manager: Not reported Senate District: Not reported House District: Not reported US Congressional District: Not reported Leak Number: C-1301-99 Release Date: 01/04/2000 Substance Released: Unknown, Unknown Release Status: Open Release Closed Date: Not reported UST: Name: JAPANESE AUTO Address: 563 S MAIN ST City.State.Zip: ANN ARBOR 48104-2920 Facility Type: CLOSED 00040309 Facility ID: Owner Name: CITY OF ANN ARBOR **Owner Address:** PO BOX 8647 100 N FIFTH AVE Owner City: ANN ARBOR **Owner State:** MI 48107 Owner Zip: Owner Contact: Not reported **Owner Phone:** 7347946000 Contact: JANINE MUELLER (734) 994-6095 Contact Phone: Date of Collection: 01/11/2001 Accuracy: 100 Horizontal Datum: NAD83 Accuracy Value Unit: FEET STATE OF MICHIGAN Source: Point Line Area: POINT Desc Category: Plant Entrance (Freight) Method of Collection: Address Matching-House Number Region 2 - Jackson District Office District: Tank ID: 1 Capacity: 2000 Tank Status: Removed from Ground Substance: Used Oil Install Date: Not reported 12/15/1999 Remove Date: Tank Number: Not reported Tank Details Compartments: Not reported Tank Release Detection: Not reported

JAPANESE AUTO (Continued)

Pipe Release Detection:

MAP FINDINGS

Not reported

Database(s)

EDR ID Number EPA ID Number

Relative: Higher Actual: 847 ft.	LUST: Name: Address: City,State,Zip: Facility ID:	CITY OF ANN ARBOR 100 N 5TH AVE ANN ARBOR, MI 48104- 00010246		
82 NNE 1/4-1/2 0.275 mi. 1453 ft.	CITY OF ANN ARBOR 100 N 5TH AVE ANN ARBOR, MI 481		LUST WDS	S110483418 N/A
0.274 mi. 1446 ft. Relative: Lower Actual: 819 ft.	Site 3 of 6 in cluster BROWNFIELDS: Facility ID: Region: Status: Properry Use: BEA: Ernie Id Number:	50002420 1 Not reported Not reported No		
T81 South 1/4-1/2	Mailing Address: Mailing City/State Mailing County: MADISON & MAIN ST MADISON AND MAIN ANN ARBOR, MI	563 S MAIN ST e/Zip: 48104 WASHTENAW	BROWNFIELDS	S110532133 N/A
	WDS: Name: Address: City,State,Zip: Site Id: WMD Id: Site Specific Nar	JAPANESE AUTO PRO SERVICE 563 S MAIN ST ANN ARBOR, MI 48104 MIG000016014 455423 me: JAPANESE AUTO PRO SERVICE		
	INVENTORY: Name: Address: City,State,Zip: Bea Number: Township: District: Data Source: Latitude: Longitude:	JAPANESE AUTO 563 S MAIN ST ANN ARBOR, MI 48104 Not reported Jackson Part 213 42.27447 -83.74883		
	Piping Material: Piping Type: Tank Constructic Impressed Devic Latitude: Longitude:	•		

Database(s)

EDR ID Number EPA ID Number

CITY OF ANN ARBOR (Continued)

STATE OF MICHIGAN Source: Cityof Ann Arbor Owner Name: Owner Address: Not reported Owner City, St, Zip: UNKNOWN, MI **Owner Contact:** Not reported Owner Phone: Not reported Country: USA District: Jackson Site Name: City Hall Latitude: 42.28222 Longitude: -83.74487 Date of Collection: 03/13/2002 Method of Collection: GPS Code Meas. Standard Positioning Service SA Off Accuracy: 10 Accuracy Value Unit: METERS Horizontal Data: NAD83 Point Line Area: POINT Desc Category: Plant Entrance (Freight) Regulatory Program: Not reported **Risk Condition:** Not reported Project Manager: Not reported Senate District: Not reported House District: Not reported US Congressional District: Not reported Leak Number: C-0155-11 Release Date: 09/28/2011 Substance Released: Diesel **Release Status:** Closed Release Closed Date: 01/30/2012 WDS: Name: CITY OF ANN ARBOR Address: 100 N 5TH AVE City,State,Zip: ANN ARBOR, MI 48104 Site Id: MIG000029066 WMD Id: 448368 Site Specific Name: CITY OF ANN ARBOR CITY HALL Mailing Address: 100 N 5TH AVE Mailing City/State/Zip: 48104 Mailing County: WASHTENAW Name: ANN ARBOR COMPOST AREA Address: 100 N 5TH AVE City,State,Zip: ANN ARBOR, MI 48104 Site Id: Not reported WMD Id: 465399 Site Specific Name: ANN ARBOR COMPOST AREA 100 N 5TH AVE Mailing Address: Mailing City/State/Zip: 48104 Mailing County: WASHTENAW

S110483418

Database(s)

U83 NW 1/4-1/2 0.276 mi. 1457 ft.	396 - 424 W WASHING WASHTENAW (Count Site 2 of 3 in cluster U	зу), MI		INVENTORY	S114025926 N/A
Relative: Lower Actual: 805 ft.	INVENTORY: Name: Address: City,State,Zip: Bea Number: Township: District: Data Source: Latitude: Longitude:	Not reported 396 - 424 W WASHING MI 200200337JK Ann Arbor City Jackson BEA 42.28103 -83.75236	STON		
U84 NW 1/4-1/2 0.282 mi. 1490 ft.	396-424 W. WASHING 396-424 W. WASHING ANN ARBOR, MI 4810 Site 3 of 3 in cluster U	03	A	PART 201 INVENTORY BEA	S110126804 N/A
Relative: Lower Actual: 804 ft.	PART 201: Facility ID: Facility Status: Source: SAM Score: SAM Score Date: Township: Range: Section: Quarter: Quarter: Pollutants:	Not reporte 36	5 ed ed		
	INVENTORY: Name: Address: City,State,Zip: Bea Number: Township: District: Data Source: Latitude: Longitude:	396-424 W. WASHING 396-424 W. WASHING ANN ARBOR, MI 48103 Not reported Ann Arbor City Jackson Part 201 42.28103 -83.75236			
	BEA: Name: Address: City,State,Zip: Secondary Addre BEA Number: District: Date Received: Submitter Name: Petition Determin Petition Disclosur Category:	ation:	396-424 W. WASHINGTON/ANNARBOR YM 396-424 W. WASHINGTON ST. ANN ARBOR, MI 48103 Not reported Not reported Not reported 01/28/2002 Not reported Not reported Not reported Not reported Not reported	CA	

Database(s)

EDR ID Number EPA ID Number

396-424 W. WASHINGTON/ANNARBOR YMCA (Continued)

Determination 20107A: Reviewer: Division Assigned: Location ID: Submittal Type: Submittal Number: Approval Status: Workflow Status: Date Submitted: Date Completed: Township: Work Unit: Comments: Organization:

S110126804 Not reported Not reported Not reported 81000555 **Baseline Environmental Assessment** P200200337JK **RRD** Received Submitted 2004-01-31 07:29:04 Not reported Ann Arbor City Jackson I responded with a brief written e-mail and telephone call on 2/13/02. Awaiting a response within 15 business days of this date. Ann Arbor YMCA Cathi Duchon Submitter Contact

NE401 & 411 E WASHINGTON1/4-1/2ANN ARBOR CITY, MI 481040.284 mi....1498 ft.Site 1 of 4 in cluster VRelative:BEA:HigherName:Actual:Address:865 ft.City, State, Zip:
Secondary Address:

V85

Contact: Contact Type:

Secondary Address: BEA Number: District: Date Received: Submitter Name: Petition Determination: Petition Disclosure: Category: Determination 20107A: Reviewer: Division Assigned: Location ID: Submittal Type: Submittal Number: Approval Status: Workflow Status: Date Submitted: Date Completed: Township: Work Unit: Comments: Organization: Contact: Contact Type:

Not reported 401 & 411 E WASHINGTON ANN ARBOR CITY, MI 48104 Not reported 742 Jackson 06/14/2006 Washington Division Holdings LLC Affirmed 1 Ν No Request katkov ERD Not reported Not reported

BEA S107812208 N/A

TC6744442.11s Page 249

Database(s)

V86 NE 1/4-1/2 0.284 mi. 1498 ft.	401 & 411 E WASHIN WASHTENAW (Coun Site 2 of 4 in cluster	ty), MI 48104		INVENTORY	S114026056 N/A
Relative: Higher Actual: 865 ft.	INVENTORY: Name: Address: City,State,Zip: Bea Number: Township: District: Data Source: Latitude: Longitude:	Not reported 401 & 411 E WASHING MI 48104 200600742JK Ann Arbor City Jackson BEA Not reported Not reported	GTON		
V87 ENE 1/4-1/2 0.287 mi. 1517 ft.	411 EAST WASHING 411 EAST WASHING ANN ARBOR, MI 481 Site 3 of 4 in cluster	TON ST. 103		INVENTORY BEA	S123643137 N/A
Relative: Higher Actual: 866 ft.	INVENTORY: Name: Address: City,State,Zip: Bea Number: Township: District: Data Source: Latitude: Longitude: BEA: Name: Address: City,State,Zip: Secondary Addr BEA Number: District: Date Received: Submitter Name Petition Determin Petition Determin Petition Determin Petition Determin Petition Determin Petition Disclosu Category: Determination 20 Reviewer: Division Assigne Location ID: Submittal Type:	: nation: ıre: 0107A:	ATTENTION ST. 411 EAST WASHINGTON ST 411 EAST WASHINGTON ST. ANN ARBOR, MI 48103 Not reported Not reported No		
	Submittal Type: Submittal Number Approval Status: Workflow Status Date Submitted: Date Completed Township: Work Unit: Comments:		Baseline Environmental Assessment B201701622JK RRD Received Submitted 2018-03-02 14:38:42 Not reported Not reported Jackson Not reported		

EDR ID Number EPA ID Number

411 EAST WASHINGTON ST (Continued)

Organization: Contact: Contact Type: Michigan Student Housing, DST Kevin McCartney Submitter Contact

V88

ENE **411 EAST WASHINGTON STREET** 1/4-1/2 WASHTENAW (County), MI 48104 0.287 mi. 1517 ft. Site 4 of 4 in cluster V **Relative:** INVENTORY: Higher Name: Not reported Address: Actual: City,State,Zip: MI 48104 866 ft. Bea Number: Township: District: Jackson Data Source:

Contact Type:

VENTORY: Name: Not reported Address: 411 EAST WASHINGTON STREET City,State,Zip: MI 48104 Bea Number: 201701622JK Township: Ann Arbor City District: Jackson Data Source: BEA Latitude: 42.28064 Longitude: -83.74358

T89

South **601 S MAIN** 1/4-1/2 ANN ARBOR CITY, MI 0.288 mi. Site 4 of 6 in cluster T 1522 ft. BEA: **Relative:** Lower Name: Not reported Address: 601 S MAIN Actual: City,State,Zip: ANN ARBOR CITY, MI 819 ft. Secondary Address: Not reported BEA Number: 627 District: Jackson Date Received: 05/25/2005 Krishna Associates LLC Submitter Name: Petition Determination: No Request Petition Disclosure: 0 Category: S Determination 20107A: No Request Reviewer: hisket STD **Division Assigned:** Location ID: Not reported Submittal Type: Not reported Submittal Number: Not reported **Approval Status:** Not reported Workflow Status: Not reported Date Submitted: Not reported Date Completed: Not reported Not reported Township: Work Unit: Not reported Comments: Not reported Organization: Not reported Contact: Not reported

Not reported

BEA U003561510 N/A

INVENTORY S122251854 N/A

Database(s)

TC6744442.11s Page 251

Database(s)

T90 South 1/4-1/2 0.288 mi. 1522 ft.	KRISHNA ASSOCIATE LLC 601 S MAIN ST ANN ARBOR, MI 48104 Site 5 of 6 in cluster T		LUST UST BEA	U004246126 N/A
Relative:	LUST:			
Lower	Name:	KRISHNA ASSOCIATE LLC		
Actual:	Address:	601 S MAIN ST		
819 ft.	City,State,Zip:	ANN ARBOR, MI 48104-		
	Facility ID:	00009879		
	Source:	STATE OF MICHIGAN		
	Owner Name: Owner Address:	KrishnaAssociates LLC		
	Owner City,St,Zip:	Not reported UNKNOWN, MI		
	Owner Contact:	Not reported		
	Owner Phone:	Not reported		
	Country:	USA		
	District:	Jackson		
	Site Name:	Hop In #505		
	Latitude:	42.27370		
	Longitude:	-83.74888		
	Date of Collection:	10/21/2003		
	Method of Collection:	GPS Code Meas. Standard Positioning Service SA Off		
	Accuracy: Accuracy Value Unit:	100 FEET		
	Horizontal Data:	NAD83		
	Point Line Area:	POINT		
	Desc Category:	Plant Entrance (Freight)		
	Regulatory Program:	Not reported		
	Risk Condition:	Not reported		
	Project Manager:	Not reported		
	Senate District:	Not reported		
	House District:	Not reported		
	US Congressional District:	Not reported		
	Leak Number:	C-0381-94		
	Release Date:	04/26/1994		
	Substance Released:	Gasoline		
	Release Status:	Open		
	Release Closed Date:	Not reported		
	UST:			
	Name:			
	Address:	601 S MAIN ST		
	City,State,Zip: Facility Type:	ANN ARBOR 48104-2922 ACTIVE		
	Facility ID:	00009879		
	Owner Name:	KRISHNA ASSOCIATES LLC		
	Owner Address:	601 S. MAIN		
	Owner City:	ANN ARBOR		
	Owner State:	MI		
	Owner Zip:	48104		
	Owner Contact:	Not reported		
	Owner Phone:	7346656606		
	Contact:	Ras Anghan		
	Contact Phone: Date of Collection:	(734) 330-1028 10/21/2003		
	Accuracy:	10/21/2003		
	Horizontal Datum:	NAD83		

Database(s)

EDR ID Number EPA ID Number

KRISHNA ASSOCIATE LLC (Continued)

SHNA ASSOCIATE LLC (Continue	d)
Accuracy Value Unit:	FEET
Source:	STATE OF MICHIGAN
Point Line Area:	POINT
Desc Category:	Plant Entrance (Freight)
Method of Collection:	GPS Code Meas. Standard Positioning Service SA Off
District:	Region 2 - Jackson District Office
Tank ID:	7
Capacity:	12000
Tank Status:	Currently In Use
Substance:	Gasoline
Install Date:	09/20/1996
Remove Date:	Not reported
Tank Number:	Not reported
Tank Details Compartments:	Not reported
Tank Release Detection:	Not reported
Pipe Release Detection:	Not reported
Piping Material:	Not reported
Piping Type:	Not reported
Tank Construction:	Not reported
Impressed Device:	Not reported
Latitude	42.27370
Longitude:	-83.74888
Name:	KRISHNA ASSOCIATE LLC
Address:	601 S MAIN ST
City,State,Zip:	ANN ARBOR 48104-2922
Facility Type:	ACTIVE
Facility ID:	00009879
Owner Name:	KRISHNA ASSOCIATES LLC
Owner Address:	601 S. MAIN
Owner City:	ANN ARBOR
Owner State:	MI
Owner Zip:	48104
Owner Contact:	Not reported
Owner Phone:	7346656606
Contact: Contact Phone:	Ras Anghan (734) 330 1028
Date of Collection:	(734) 330-1028 10/21/2003
Accuracy:	10/2 1/2003
Horizontal Datum:	NAD83
Accuracy Value Unit:	FEET
Source:	STATE OF MICHIGAN
Point Line Area:	POINT
Desc Category:	Plant Entrance (Freight)
Method of Collection:	GPS Code Meas. Standard Positioning Service SA Off
District:	Region 2 - Jackson District Office
Tank ID:	6
Capacity:	6000
Tank Status:	Currently In Use
Substance:	Gasoline
Install Date:	09/20/1996
Remove Date:	Not reported
Tank Number:	Not reported
Tank Details Compartments:	Not reported
Tank Release Detection:	Not reported
Pipe Release Detection:	Not reported
Piping Material:	Not reported

Not reported Not reported Database(s)

EDR ID Number EPA ID Number

KRISHNA ASSOCIATE LLC (Continued)

Piping Type:

Tank Construction: Impressed Device: Latitude: Longitude: Name: Address: City,State,Zip: Facility Type: Facility ID: **Owner Name:** Owner Address: Owner City: Owner State: Owner Zip: **Owner Contact:** Owner Phone: Contact: Contact Phone: Date of Collection: Accuracy: Horizontal Datum: Accuracy Value Unit: Source: Point Line Area: Desc Category: Method of Collection: District: Tank ID: Capacity: Tank Status: Substance: Install Date: Remove Date: Tank Number: Tank Details Compartments: Tank Release Detection: Pipe Release Detection: **Piping Material:** Piping Type: Tank Construction: Impressed Device: Latitude: Longitude: Name: Address: City,State,Zip: Facility Type: Facility ID: **Owner Name:** Owner Address: Owner City: **Owner State:**

Owner Zip:

Owner Contact:

Not reported 42.27370 -83.74888 **KRISHNA ASSOCIATE LLC** 601 S MAIN ST ANN ARBOR 48104-2922 ACTIVE 00009879 KRISHNA ASSOCIATES LLC 601 S. MAIN ANN ARBOR MI 48104 Not reported 7346656606 Ras Anghan (734) 330-1028 10/21/2003 100 NAD83 FEET STATE OF MICHIGAN POINT Plant Entrance (Freight) GPS Code Meas. Standard Positioning Service SA Off Region 2 - Jackson District Office 5 2000 Removed from Ground Gasoline 04/28/1960 09/01/1996 Not reported 42.27370 -83.74888 **KRISHNA ASSOCIATE LLC** 601 S MAIN ST ANN ARBOR 48104-2922 ACTIVE 00009879 KRISHNA ASSOCIATES LLC 601 S. MAIN ANN ARBOR MI 48104 Not reported

Database(s)

EDR ID Number **EPA ID Number**

KRISHNA ASSOCIATE LLC (Continued)

	70 (0050000
Owner Phone:	7346656606
Contact:	Ras Anghan
Contact Phone:	(734) 330-1028
Date of Collection:	10/21/2003
Accuracy:	100
Horizontal Datum:	NAD83
Accuracy Value Unit:	FEET
Source:	STATE OF MICHIGAN
Point Line Area:	POINT
Desc Category:	Plant Entrance (Freight)
Method of Collection:	GPS Code Meas. Standard Positioning Service SA Off
District:	Region 2 - Jackson District Office
Tank ID:	4
Capacity:	3000
Tank Status:	Removed from Ground
Substance:	Gasoline
Install Date:	04/28/1960
Remove Date:	09/01/1996
Tank Number:	Not reported
Tank Details Compartments:	Not reported
Tank Release Detection:	Not reported
Pipe Release Detection:	Not reported
Piping Material:	Not reported
Piping Type:	Not reported
Tank Construction:	Not reported
Impressed Device:	Not reported
Latitude:	42.27370
Longitude:	-83.74888
Name [.]	KRISHNA ASSOCIATE LLC
Name: Address:	KRISHNA ASSOCIATE LLC
Address:	601 S MAIN ST
Address: City,State,Zip:	601 S MAIN ST ANN ARBOR 48104-2922
Address: City,State,Zip: Facility Type:	601 S MAIN ST ANN ARBOR 48104-2922 ACTIVE
Address: City,State,Zip: Facility Type: Facility ID:	601 S MAIN ST ANN ARBOR 48104-2922 ACTIVE 00009879
Address: City,State,Zip: Facility Type: Facility ID: Owner Name:	601 S MAIN ST ANN ARBOR 48104-2922 ACTIVE 00009879 KRISHNA ASSOCIATES LLC
Address: City,State,Zip: Facility Type: Facility ID: Owner Name: Owner Address:	601 S MAIN ST ANN ARBOR 48104-2922 ACTIVE 00009879 KRISHNA ASSOCIATES LLC 601 S. MAIN
Address: City,State,Zip: Facility Type: Facility ID: Owner Name: Owner Address: Owner City:	601 S MAIN ST ANN ARBOR 48104-2922 ACTIVE 00009879 KRISHNA ASSOCIATES LLC 601 S. MAIN ANN ARBOR
Address: City,State,Zip: Facility Type: Facility ID: Owner Name: Owner Address: Owner City: Owner State:	601 S MAIN ST ANN ARBOR 48104-2922 ACTIVE 00009879 KRISHNA ASSOCIATES LLC 601 S. MAIN ANN ARBOR MI
Address: City,State,Zip: Facility Type: Facility ID: Owner Name: Owner Address: Owner City: Owner State: Owner Zip:	601 S MAIN ST ANN ARBOR 48104-2922 ACTIVE 00009879 KRISHNA ASSOCIATES LLC 601 S. MAIN ANN ARBOR MI 48104
Address: City,State,Zip: Facility Type: Facility ID: Owner Name: Owner Address: Owner City: Owner State: Owner Zip: Owner Contact:	601 S MAIN ST ANN ARBOR 48104-2922 ACTIVE 00009879 KRISHNA ASSOCIATES LLC 601 S. MAIN ANN ARBOR MI 48104 Not reported
Address: City,State,Zip: Facility Type: Facility ID: Owner Name: Owner Address: Owner City: Owner City: Owner State: Owner Zip: Owner Contact: Owner Phone:	601 S MAIN ST ANN ARBOR 48104-2922 ACTIVE 00009879 KRISHNA ASSOCIATES LLC 601 S. MAIN ANN ARBOR MI 48104 Not reported 7346656606
Address: City,State,Zip: Facility Type: Facility ID: Owner Name: Owner Address: Owner City: Owner City: Owner State: Owner Zip: Owner Contact: Owner Phone: Contact:	601 S MAIN ST ANN ARBOR 48104-2922 ACTIVE 00009879 KRISHNA ASSOCIATES LLC 601 S. MAIN ANN ARBOR MI 48104 Not reported 7346656606 Ras Anghan
Address: City,State,Zip: Facility Type: Facility ID: Owner Name: Owner Address: Owner City: Owner City: Owner State: Owner Zip: Owner Contact: Owner Phone: Contact: Contact Phone:	601 S MAIN ST ANN ARBOR 48104-2922 ACTIVE 00009879 KRISHNA ASSOCIATES LLC 601 S. MAIN ANN ARBOR MI 48104 Not reported 7346656606 Ras Anghan (734) 330-1028
Address: City,State,Zip: Facility Type: Facility ID: Owner Name: Owner Address: Owner City: Owner City: Owner State: Owner Zip: Owner Contact: Owner Phone: Contact: Contact Phone: Date of Collection:	601 S MAIN ST ANN ARBOR 48104-2922 ACTIVE 00009879 KRISHNA ASSOCIATES LLC 601 S. MAIN ANN ARBOR MI 48104 Not reported 7346656606 Ras Anghan (734) 330-1028 10/21/2003
Address: City,State,Zip: Facility Type: Facility ID: Owner Name: Owner Address: Owner City: Owner City: Owner State: Owner Zip: Owner Contact: Owner Phone: Contact: Contact Phone: Date of Collection: Accuracy:	601 S MAIN ST ANN ARBOR 48104-2922 ACTIVE 00009879 KRISHNA ASSOCIATES LLC 601 S. MAIN ANN ARBOR MI 48104 Not reported 7346656606 Ras Anghan (734) 330-1028 10/21/2003 100
Address: City,State,Zip: Facility Type: Facility ID: Owner Name: Owner Address: Owner City: Owner City: Owner State: Owner Zip: Owner Contact: Owner Phone: Contact: Contact Phone: Date of Collection: Accuracy: Horizontal Datum:	601 S MAIN ST ANN ARBOR 48104-2922 ACTIVE 00009879 KRISHNA ASSOCIATES LLC 601 S. MAIN ANN ARBOR MI 48104 Not reported 7346656606 Ras Anghan (734) 330-1028 10/21/2003 100 NAD83
Address: City,State,Zip: Facility Type: Facility ID: Owner Name: Owner Address: Owner City: Owner City: Owner State: Owner Zip: Owner Contact: Owner Phone: Contact: Contact Phone: Date of Collection: Accuracy:	601 S MAIN ST ANN ARBOR 48104-2922 ACTIVE 00009879 KRISHNA ASSOCIATES LLC 601 S. MAIN ANN ARBOR MI 48104 Not reported 7346656606 Ras Anghan (734) 330-1028 10/21/2003 100
Address: City,State,Zip: Facility Type: Facility ID: Owner Name: Owner Address: Owner City: Owner City: Owner State: Owner Zip: Owner Contact: Owner Phone: Contact: Contact Phone: Date of Collection: Accuracy: Horizontal Datum: Accuracy Value Unit: Source:	601 S MAIN ST ANN ARBOR 48104-2922 ACTIVE 00009879 KRISHNA ASSOCIATES LLC 601 S. MAIN ANN ARBOR MI 48104 Not reported 7346656606 Ras Anghan (734) 330-1028 10/21/2003 100 NAD83 FEET
Address: City,State,Zip: Facility Type: Facility ID: Owner Name: Owner Address: Owner City: Owner City: Owner State: Owner Zip: Owner Contact: Owner Phone: Contact: Contact Phone: Date of Collection: Accuracy: Horizontal Datum: Accuracy Value Unit: Source: Point Line Area:	601 S MAIN ST ANN ARBOR 48104-2922 ACTIVE 00009879 KRISHNA ASSOCIATES LLC 601 S. MAIN ANN ARBOR MI 48104 Not reported 7346656606 Ras Anghan (734) 330-1028 10/21/2003 100 NAD83 FEET STATE OF MICHIGAN POINT
Address: City,State,Zip: Facility Type: Facility ID: Owner Name: Owner Address: Owner City: Owner City: Owner State: Owner Zip: Owner Contact: Owner Phone: Contact: Contact Phone: Date of Collection: Accuracy: Horizontal Datum: Accuracy Value Unit: Source: Point Line Area: Desc Category:	601 S MAIN ST ANN ARBOR 48104-2922 ACTIVE 00009879 KRISHNA ASSOCIATES LLC 601 S. MAIN ANN ARBOR MI 48104 Not reported 7346656606 Ras Anghan (734) 330-1028 10/21/2003 100 NAD83 FEET STATE OF MICHIGAN POINT Plant Entrance (Freight)
Address: City,State,Zip: Facility Type: Facility ID: Owner Name: Owner Address: Owner City: Owner City: Owner State: Owner Zip: Owner Contact: Owner Phone: Contact: Contact Phone: Date of Collection: Accuracy: Horizontal Datum: Accuracy Value Unit: Source: Point Line Area:	601 S MAIN ST ANN ARBOR 48104-2922 ACTIVE 00009879 KRISHNA ASSOCIATES LLC 601 S. MAIN ANN ARBOR MI 48104 Not reported 7346656606 Ras Anghan (734) 330-1028 10/21/2003 100 NAD83 FEET STATE OF MICHIGAN POINT Plant Entrance (Freight) GPS Code Meas. Standard Positioning Service SA Off
Address: City,State,Zip: Facility Type: Facility ID: Owner Name: Owner Address: Owner City: Owner State: Owner Zip: Owner Contact: Owner Phone: Contact Phone: Date of Collection: Accuracy: Horizontal Datum: Accuracy Value Unit: Source: Point Line Area: Desc Category: Method of Collection: District:	601 S MAIN ST ANN ARBOR 48104-2922 ACTIVE 00009879 KRISHNA ASSOCIATES LLC 601 S. MAIN ANN ARBOR MI 48104 Not reported 7346656606 Ras Anghan (734) 330-1028 10/21/2003 100 NAD83 FEET STATE OF MICHIGAN POINT Plant Entrance (Freight) GPS Code Meas. Standard Positioning Service SA Off Region 2 - Jackson District Office
Address: City,State,Zip: Facility Type: Facility ID: Owner Name: Owner Address: Owner City: Owner State: Owner Zip: Owner Contact: Owner Phone: Contact: Contact Phone: Date of Collection: Accuracy: Horizontal Datum: Accuracy Value Unit: Source: Point Line Area: Desc Category: Method of Collection: District: Tank ID:	601 S MAIN ST ANN ARBOR 48104-2922 ACTIVE 00009879 KRISHNA ASSOCIATES LLC 601 S. MAIN ANN ARBOR MI 48104 Not reported 7346656606 Ras Anghan (734) 330-1028 10/21/2003 100 NAD83 FEET STATE OF MICHIGAN POINT Plant Entrance (Freight) GPS Code Meas. Standard Positioning Service SA Off
Address: City,State,Zip: Facility Type: Facility ID: Owner Name: Owner Address: Owner City: Owner State: Owner Zip: Owner Contact: Owner Phone: Contact Phone: Date of Collection: Accuracy: Horizontal Datum: Accuracy Value Unit: Source: Point Line Area: Desc Category: Method of Collection: District: Tank ID: Capacity:	601 S MAIN ST ANN ARBOR 48104-2922 ACTIVE 00009879 KRISHNA ASSOCIATES LLC 601 S. MAIN ANN ARBOR MI 48104 Not reported 7346656606 Ras Anghan (734) 330-1028 10/21/2003 100 NAD83 FEET STATE OF MICHIGAN POINT Plant Entrance (Freight) GPS Code Meas. Standard Positioning Service SA Off Region 2 - Jackson District Office 3 3000
Address: City,State,Zip: Facility Type: Facility ID: Owner Name: Owner Address: Owner City: Owner State: Owner Zip: Owner Contact: Owner Phone: Contact Phone: Date of Collection: Accuracy: Horizontal Datum: Accuracy Value Unit: Source: Point Line Area: Desc Category: Method of Collection: District: Tank ID: Capacity: Tank Status:	601 S MAIN ST ANN ARBOR 48104-2922 ACTIVE 00009879 KRISHNA ASSOCIATES LLC 601 S. MAIN ANN ARBOR MI 48104 Not reported 7346656606 Ras Anghan (734) 330-1028 10/21/2003 100 NAD83 FEET STATE OF MICHIGAN POINT Plant Entrance (Freight) GPS Code Meas. Standard Positioning Service SA Off Region 2 - Jackson District Office 3 3000 Removed from Ground
Address: City,State,Zip: Facility Type: Facility ID: Owner Name: Owner Address: Owner City: Owner State: Owner Zip: Owner Contact: Owner Phone: Contact Phone: Date of Collection: Accuracy: Horizontal Datum: Accuracy Value Unit: Source: Point Line Area: Desc Category: Method of Collection: District: Tank ID: Capacity:	601 S MAIN ST ANN ARBOR 48104-2922 ACTIVE 00009879 KRISHNA ASSOCIATES LLC 601 S. MAIN ANN ARBOR MI 48104 Not reported 7346656606 Ras Anghan (734) 330-1028 10/21/2003 100 NAD83 FEET STATE OF MICHIGAN POINT Plant Entrance (Freight) GPS Code Meas. Standard Positioning Service SA Off Region 2 - Jackson District Office 3 3000

Database(s)

EDR ID Number EPA ID Number

KRISHN

SHNA ASSOCIATE LLC (Continued)			
Remove Date:	09/01/1996		
Tank Number:	Not reported		
Tank Details Compartments:	Not reported		
Tank Release Detection:	Not reported		
Pipe Release Detection:	Not reported		
Piping Material:	Not reported		
Piping Type:	Not reported		
Tank Construction:	Not reported		
Impressed Device:	Not reported		
Latitude:	42.27370		
Longitude:	-83.74888		
Name:	KRISHNA ASSOCIATE LLC		
Address:	601 S MAIN ST		
City,State,Zip:	ANN ARBOR 48104-2922		
Facility Type:	ACTIVE		
Facility ID:	00009879		
Owner Name:	KRISHNA ASSOCIATES LLC		
Owner Address:	601 S. MAIN		
Owner City:	ANN ARBOR		
Owner State:	MI		
Owner Zip:	48104		
Owner Contact: Owner Phone:	Not reported		
Contact:	7346656606 Ras Anghan		
Contact Phone:	(734) 330-1028		
Date of Collection:	10/21/2003		
Accuracy:	100		
Horizontal Datum:	NAD83		
Accuracy Value Unit:	FEET		
Source:	STATE OF MICHIGAN		
Point Line Area:	POINT		
Desc Category:	Plant Entrance (Freight)		
Method of Collection:	GPS Code Meas. Standard Positioning Service SA Off		
District:	Region 2 - Jackson District Office		
Tank ID:	2		
Capacity:	6000 Decement (mar Orecent)		
Tank Status:	Removed from Ground		
Substance: Install Date:	Gasoline 04/28/1960		
Remove Date:	09/01/1996		
Tank Number:	Not reported		
Tank Details Compartments:	Not reported		
Tank Release Detection:	Not reported		
Pipe Release Detection:	Not reported		
Piping Material:	Not reported		
Piping Type:	Not reported		
Tank Construction:	Not reported		
Impressed Device:	Not reported		
Latitude:	42.27370		
Longitude:	-83.74888		
Name:	KRISHNA ASSOCIATE LLC		
Address:	601 S MAIN ST		
City,State,Zip:	ANN ARBOR 48104-2922		
Facility Type:	ACTIVE		
Facility ID:	00009879		

Database(s)

EDR ID Number EPA ID Number

KRISHNA ASSOCIATE LLC (Continued)

Owner Name: Owner Address: Owner City: Owner State: Owner Zip: **Owner Contact:** Owner Phone: Contact: Contact Phone: Date of Collection: Accuracy: Horizontal Datum: Accuracy Value Unit: Source: Point Line Area: Desc Category: Method of Collection: District: Tank ID: Capacity: Tank Status: Substance: Install Date: Remove Date: Tank Number: Tank Details Compartments: Tank Release Detection: Pipe Release Detection: Piping Material: Piping Type: Tank Construction: Impressed Device: Latitude: Longitude:

BEA:

Name: Address: City,State,Zip: Secondary Address: BEA Number: District: Date Received: Submitter Name: Petition Determination: Petition Disclosure: Category: Determination 20107A: Reviewer: **Division Assigned:** Location ID: Submittal Type: Submittal Number: Approval Status: Workflow Status: Date Submitted: Date Completed:

KRISHNA ASSOCIATES LLC 601 S. MAIN ANN ARBOR MI 48104 Not reported 7346656606 Ras Anghan (734) 330-1028 10/21/2003 100 NAD83 FEET STATE OF MICHIGAN POINT Plant Entrance (Freight) GPS Code Meas. Standard Positioning Service SA Off Region 2 - Jackson District Office 1 6000 Removed from Ground Gasoline 04/28/1960 09/01/1996 Not reported 42.27370 -83.74888 **KRISHNA ASSOCIATE LLC** 601 S MAIN ST ANN ARBOR, MI 48104 Not reported Not reported Not reported 05/25/2005 Not reported Not reported Not reported Not reported Not reported Not reported

Not reported

B200500627JK

RRD Received

2005-05-26 14:26:53

Baseline Environmental Assessment

00009879

Submitted

Not reported

T91

MAP FINDINGS

Database(s)

EDR ID Number EPA ID Number

U004246126

KRISHNA ASSOCIATE LLC (Continued)

Township: Work Unit: Comments: Organization: Contact: Contact Type:

CLARK RETAIL ENTERPRISES INC

Not reported Jackson Not reported Krishna Associates LLC Raj Anghan Submitter Contact

INVENTORY	U00356
Financial Assurance	N/A
WDS	

61591

ANN ARBOR, MI 48104 Site 6 of 6 in cluster T		
Address: 601 S MAI	DR, MI 48104 ed	
FINANCIAL ASSURANCE 3: Name: Address: City,State,Zip: Facility ID: Exempt: Expiration Date: Bond Rating Tests: Commerical Insurance: Guarantee: Letter of Credit: Risk Retention Group: Self Insurance: State Funds: Surety Bond: Trust Funds: Year: WDS: Name: Address: City,State,Zip: Site Id: WMD Id: Site Specific Name: Mailing Address: Mailing County:	KRISHNA ASSOCIATE LLC 601 S MAIN ST ANN ARBOR, MI 48104-2922 00009879 No 12/23/2021 Not reported Not reported Not reported Not reported Not reported Not reported Not reported Not reported Not reported 2020 CLARK RETAIL ENTERPRISES INC 601 S MAIN ST ANN ARBOR, MI 48104 MID985620996 405952 CLARK # 2119 3003 BUTTERFIELD RD 60523 Not reported	
	Data Source: Part 213 Latitude: 42.2737 Longitude: -83.74889 FINANCIAL ASSURANCE 3: Name: Address: City,State,Zip: Facility ID: Exempt: Expiration Date: Bond Rating Tests: Commerical Insurance: Guarantee: Letter of Credit: Risk Retention Group: Self Insurance: State Funds: Surety Bond: Trust Funds: Year: WDS: Name: Address: City,State,Zip: Site Id: WMD Id: Site Specific Name: Mailing Address: Mailing City/State/Zip:	Data Source: Part 213 Latitude: 42.2737 Longitude: -83.74889 FINANCIAL ASSURANCE 3: Name: Name: 601 S MAIN ST City,State,Zip: ANN ARBOR, MI 48104-2922 Facility ID: 00009879 Exempt: No Expiration Date: 12/23/2021 Bond Rating Tests: Not reported Commerical Insurance: Not reported Guarantee: Not reported Letter of Credit: Not reported Self Insurance: Not reported Surety Bond: Not reported Surety Bond: Not reported Trust Funds: Not reported Year: 2020 WDS: Name: Name: CLARK RETAIL ENTERPRISES INC Address: 601 S MAIN ST City,State,Zip: ANN ARBOR, MI 48104 Site Id: MID985620996 WMD Id: 405952 Site Specific Name: CLARK # 2119 Mailing Address: 3003 BUTTERFIELD RD Mailing City/State/Zip: 60523 <

Database(s)

W92	ARMEN CLEANERS		SEMS	1006812544
SSW 1/4-1/2	603 S. ASHLEY STREET ANN ARBOR, MI 48103			MIN000508741
0.295 mi. 1556 ft.	Site 1 of 3 in cluster W			
Relative: Lower Actual: 821 ft.	SEMS: Site ID: EPA ID: Name: Address: Address: Address 2: City,State,Zip: Cong District: FIPS Code: Latitude: Longitude: FF: NPL: Non NPL Status: SEMS Detail: Region: Site ID: EPA ID: Site Name: NPL: FF: OU: Action Code: Action Name: SEQ: Start Date: Finish Date: Qual: Current Action Lead:	0508741 MIN000508741 ARMEN CLEANERS 603 S. ASHLEY STREET Not reported ANN ARBOR, MI 48103 15 26161 Not reported Not reported N Not on the NPL Removal Only Site (No Site Assessment Work Needed) 05 0508741 MIN000508741 ARMEN CLEANERS N N N 00 RV RMVL 1 2016-11-29 05:00:00 8/13/2018 C EPA Perf		
93 NNW 1/4-1/2 0.311 mi. 1642 ft. Relative: Lower Actual: 813 ft.	WCP INVESTMENTS PARTNE 117 N 1ST ST ANN ARBOR, MI 48104 LUST: Name: Address: City,State,Zip: Facility ID: Source: Owner Name: Owner Address: Owner City,St,Zip: Owner Contact: Owner Phone: Country: District: Site Name: Latitude: Longitude:	ERSHIP WCP INVESTMENTS PARTNERSHIP 117 N 1ST ST ANN ARBOR, MI 48104- 00035012 STATE OF MICHIGAN WcpInvestments Partnership Not reported UNKNOWN, MI Not reported UNKNOWN, MI Not reported USA Jackson Wcp Investments Partnership 42.28171 -83.75113	LUST UST	U000714759 N/A

Database(s)

EDR ID Number EPA ID Number

WCP INVESTMENTS PARTNERSHIP (Continued)

Date of Collection: 01/11/2001 Address Matching-House Number Method of Collection: Accuracy: 100 Accuracy Value Unit: FEET Horizontal Data: NAD83 POINT Point Line Area: Desc Category: Plant Entrance (Freight) Regulatory Program: Not reported **Risk Condition:** Not reported Project Manager: Not reported Senate District: Not reported House District: Not reported US Congressional District: Not reported Leak Number: C-3069-91 Release Date: 03/19/1991 Substance Released: Unknown **Release Status:** Closed Release Closed Date: 08/06/1993 UST: WCP INVESTMENTS PARTNERSHIP Name: Address: 117 N 1ST ST City,State,Zip: ANN ARBOR 48104-1354 Facility Type: CLOSED Facility ID: 00035012 **Owner Name:** WCP INVESTMENTS PARTNERSHIP Owner Address: 425 N MAIN ST Owner City: ANN ARBOR Owner State: MI 48104-1157 Owner Zip: **Owner Contact:** Not reported Owner Phone: 7346633213 Contact: THOMAS PORTER Contact Phone: (734) 663-3213 Date of Collection: 01/11/2001 Accuracy: 100 Horizontal Datum: NAD83 Accuracy Value Unit: FEET STATE OF MICHIGAN Source: Point Line Area: POINT Plant Entrance (Freight) Desc Category: Method of Collection: Address Matching-House Number District: Region 2 - Jackson District Office Tank ID: Capacity: 15000 Tank Status: Removed from Ground Substance: Other(UNK) Not reported Install Date: 07/06/1991 Remove Date: Tank Number: Not reported Not reported Tank Details Compartments: Tank Release Detection: Not reported Not reported Pipe Release Detection: Not reported **Piping Material:** Piping Type: Not reported Tank Construction: Not reported Impressed Device: Not reported

Map ID Direction		MAP FINDINGS		
Distance				EDR ID Number
Elevation	Site		Database(s)	EPA ID Number
	WCP INVESTMENTS PARTNEI	RSHIP (Continued)		U000714759
	Latitude:	42.28171		
	Longitude:	-83.75113		
94 NE 1/4-1/2 0.320 mi. 1689 ft.	ILLIS SERVICE 401 W HURON ST ANN ARBOR, MI 48103		LUST WDS	1000951246 N/A
Relative:	LUST:			
Higher	Name:	ILLIS SERVICE		
Actual:	Address:	401 W HURON ST ANN ARBOR, MI 48103-		
861 ft.	City,State,Zip: Facility ID:	50001678		
	Source:	STATE OF MICHIGAN		
	Owner Name:	NrtOwner		
	Owner Address: Owner City,St,Zip:	Not reported UNKNOWN, MI		
	Owner Contact:	Not reported		
	Owner Phone:	Not reported		
	Country: District:	USA Jackson		
	Site Name:	Illi's Service		
	Latitude:	42.28138		
	Longitude: Date of Collection:	-83.75292 01/11/2001		
	Method of Collection:	Address Matching-House Number		
	Accuracy:	100		
	Accuracy Value Unit: Horizontal Data:	FEET NAD83		
	Point Line Area:	POINT		
	Desc Category:	Plant Entrance (Freight)		
	Regulatory Program: Risk Condition:	Not reported		
	Project Manager:	Not reported Not reported		
	Senate District:	Not reported		
	House District: US Congressional District:	Not reported		
	-			
	Leak Number: Release Date:	C-0445-85 10/06/1988		
	Substance Released:	Not reported		
	Release Status:	Closed		
	Release Closed Date:	08/08/1994		
	WDS: Name:	ILLIS AUTO SERVICE		
	Address:	401 W HURON ST		
	City,State,Zip:	ANN ARBOR, MI 48103		
	Site Id: WMD Id:	MIG000020521 453032		
	Site Specific Name:	453032 ILLIS AUTO SERVICE		
	Mailing Address:	401 W HURON ST		
	Mailing City/State/Zip:	48103 MASHTENAW		
	Mailing County:	WASHTENAW		

Database(s)

95 South 1/4-1/2 0.322 mi. 1700 ft.	FINGERLE LUMBER CO 202 E MADISON ST ANN ARBOR, MI 48104		LUST UST INVENTORY	U000266241 N/A
Relative: Lower Actual: 820 ft.	LUST: Name: Address: City,State,Zip: Facility ID: Source: Owner Name: Owner Address: Owner Cottact: Owner Contact: Owner Phone: Country: District: Site Name: Latitude: Longitude: Date of Collection: Accuracy: Accuracy Value Unit: Horizontal Data: Point Line Area: Desc Category: Regulatory Program: Risk Condition: Project Manager: Senate District: House District: US Congressional District: Leak Number: Release Date: Substance Released: Release Status: Release Closed Date:	FINGERLE LUMBER CO 202 E MADISON ST ANN ARBOR, MI 48104- 00021201 STATE OF MICHIGAN NO ACCELA OWNER FOUND UNKNOWN UNKNOWN, MI 00000-0000 Not reported (616) 795-3364 USA Jackson Fingerle Lumber 42.27394 -83.74704 01/11/2001 Address Matching-House Number 100 FEET NAD83 POINT Plant Entrance (Freight) Not reported Not reported C-2746-90 12/19/1990 Not reported Closed 03/19/1997		
	UST: Name: Address: City,State,Zip: Facility Type: Facility ID: Owner Name: Owner Address: Owner City: Owner City: Owner Contact: Owner Zip: Owner Contact: Owner Phone: Contact Phone: Date of Collection: Accuracy: Horizontal Datum:	FINGERLE LUMBER CO 202 E MADISON ST ANN ARBOR 48104-2946 ACTIVE 00021201 FINGERLE LUMBER CO 617 SOUTH 5TH AVENUE ANN ARBOR MI 48104-2905 Not reported 7346635771 W S Buzz Argersinger (734) 663-0581 01/11/2001 100 NAD83		

Database(s)

EDR ID Number EPA ID Number

FINGERLE LUMBER CO (Continued)

Accuracy Value Unit: Source: POINT Point Line Area: Desc Category: Method of Collection: District: Tank ID: 2 Capacity: 3000 Tank Status: Substance: Diesel Install Date: Remove Date: Tank Number: Tank Details Compartments: Tank Release Detection: Pipe Release Detection: **Piping Material:** Piping Type: Tank Construction: Impressed Device: Latitude: Longitude: Name: Address: City,State,Zip: Facility Type: ACTIVE Facility ID: **Owner Name:** Owner Address: Owner City: **Owner State:** MI Owner Zip: **Owner Contact: Owner Phone:** Contact: Contact Phone: Date of Collection: Accuracy: 100 Horizontal Datum: NAD83 Accuracy Value Unit: FEET Source: Point Line Area: POINT Desc Category: Method of Collection: District: Tank ID: 1 Capacity: 1000 Tank Status: Substance: Diesel Install Date: Remove Date: Tank Number: Tank Details Compartments: Tank Release Detection: Pipe Release Detection: **Piping Material:**

FEET STATE OF MICHIGAN Plant Entrance (Freight) Address Matching-House Number Region 2 - Jackson District Office Currently In Use 12/21/1990 Not reported 42.27394 -83.74704 FINGERLE LUMBER CO 202 E MADISON ST ANN ARBOR 48104-2946 00021201 FINGERLE LUMBER CO 617 SOUTH 5TH AVENUE ANN ARBOR 48104-2905 Not reported 7346635771 W S Buzz Argersinger (734) 663-0581 01/11/2001 STATE OF MICHIGAN Plant Entrance (Freight) Address Matching-House Number Region 2 - Jackson District Office Removed from Ground 03/18/1967 12/19/1990 Not reported Not reported Not reported Not reported Not reported

Database(s)

EDR ID Number EPA ID Number

FINGERLE LUMBER	CO (Continued)			U00026624
Piping Type: Tank Constructi Impressed Devi Latitude: Longitude:	on: N ce: N 4	lot reported lot reported lot reported 2.27394 83.74704		
INVENTORY: Name: Address: City,State,Zip: Bea Number: Township: District: Data Source: Latitude: Longitude:	FINGERLE LUMBE 202 E MADISON ST ANN ARBOR, MI 48 Not reported Not reported Jackson Part 213 42.27394 -83.74705	Г		
615, 633, AND 637 S WASHTENAW (Cour			INVENTORY	S12225207 N/A
VASHTENAW (Cour Site 1 of 5 in cluster	nty), MI 48341		INVENTORY	
	nty), MI 48341	S. MAIN ST.	INVENTORY	
WASHTENAW (Cour Site 1 of 5 in cluster INVENTORY: Name: Address: City,State,Zip: Bea Number: Township: District: Data Source: Latitude:	Not reported 615, 633, AND 637 MI 48341 201601535JK Ann Arbor City Jackson BEA 42.27333 -83.74918	S. MAIN ST.	INVENTORY	
WASHTENAW (Cour Site 1 of 5 in cluster INVENTORY: Name: Address: City,State,Zip: Bea Number: Township: District: Data Source: Latitude: Longitude: JOF M ARGUS BLD 400 4TH ST	Not reported 615, 633, AND 637 MI 48341 201601535JK Ann Arbor City Jackson BEA 42.27333 -83.74918	S. MAIN ST.	LUST	N/A U00427520

X96

South

1/4-1/2 0.326

1720

Relative:	INVENTORY:	
Lower	Name:	Not reported
Actual:	Address:	615, 633, AND 637 S. MAIN ST.
822 ft.	City,State,Zip:	MI 48341
	Bea Number:	201601535JK
	Township:	Ann Arbor City
	District:	Jackson
	Data Source:	BEA
	Latitude:	42.27333
	Longitude:	-83.74918

Y97 West 1/4-1/2 0.334 mi. 1762 ft.	U OF M ARGUS BLDG 400 4TH ST ANN ARBOR, MI 48103 Site 1 of 5 in cluster Y	
Relative: Lower Actual: 825 ft.	LUST: Name: Address: City,State,Zip: Facility ID: Source: Owner Name: Owner Address: Owner City,St,Zip: Owner Contact: Owner Phone: Country: District: Site Name: Latitude: Longitude:	U OF M ARGUS BLDG 400 4TH ST ANN ARBOR, MI 48103- 50000735 STATE OF MICHIGAN NrtOwner Not reported UNKNOWN, MI Not reported USA Jackson U Of M Argus Bldg. 42.27787 -83.75504

TC6744442.11s Page 264

Database(s)

EDR ID Number EPA ID Number

U OF M ARGUS BLDG (Continued)

Date of Collection: Method of Collection: Accuracy: Accuracy Value Unit: Horizontal Data: Point Line Area: Desc Category: Regulatory Program: Risk Condition: Project Manager: Senate District: House District: US Congressional District:	
Leak Number: Release Date:	C-0290-90 02/14/1990
Substance Released:	Not reported
Release Status:	Open
Release Closed Date:	Not reported
UST:	
Name:	U OF M ARGUS BLDG 400 4TH ST
Address: City,State,Zip:	ANN ARBOR 48103-4816
Facility Type:	CLOSED
Facility ID:	50000735
Owner Name:	NRT OWNER
Owner Address:	UNKNOWN
Owner City:	UNKNOWN
Owner State:	MI
Owner Zip:	99999
Owner Contact:	Not reported
Owner Phone:	Not reported
Contact:	Not reported
Contact Phone:	Not reported
Date of Collection:	Not reported
Accuracy:	Not reported
Horizontal Datum:	Not reported
Accuracy Value Unit: Source:	Not reported Not reported
Point Line Area:	Not reported
Desc Category:	Not reported
Method of Collection:	Not reported
District:	Not reported
Tank ID:	1
Capacity:	Not reported
Tank Status:	Non-Registered Tank
Substance:	Not reported
Install Date:	Not reported
Remove Date:	Not reported
Tank Number:	Not reported
Tank Details Compartment Tank Release Detection:	s: Not reported Not reported
Pipe Release Detection:	Not reported
Piping Material:	Not reported
Piping Material: Piping Type:	Not reported
Tank Construction:	Not reported
Impressed Device:	Not reported

Database(s)

EDR ID Number EPA ID Number

U OF M ARGUS BLDG (Continued)

Latitude: Longitude:	Not reported Not reported
UST 2: Name: Address: City,State,Zip:	U OF M ARGUS BLDG 400 4TH ST ANN ARBOR, MI 48103-4816
Region:	Not reported

Address:	400 4 I H S I
City,State,Zip:	ANN ARBOR, MI 48103-4816
Region:	Not reported
Owner Name:	BANKRUPTCY
Owner Address:	Not Recorded
Owner City:	Not reported
Owner State:	Not reported
Owner Zip:	99999
Owner Phone:	Not reported
Record ID:	UTK-105925-15
Facility Status:	Not reported
Tank ID:	Not reported
Tank Status:	Non-Registered Tank
Tank Capacity:	Not reported
Tank Content:	Not reported
Install Date:	01/01/1900
Removal Date:	01/01/1900
Tank Release De	tect: Not reported
Pipe Release Det	ect: Not reported
Tank Piping Mate	rial: Not reported
Tank Constr. Mate	erial: Not reported

Y98 West 1/4-1/2 0.334 mi. 1762 ft.	U OF M ARGUS BUILDING 400 FOURTH ST ANN ARBOR, MI 48103 Site 2 of 5 in cluster Y		PA
Relative:	PART 201:		
Lower	Facility ID:	81000105	
Actual:	Facility Status:	See Leaking Underground Storage Tank Site Database	
825 ft.	Source:	Not reported	
	SAM Score:	37	
	SAM Score Date:	11/01/2006	
	Township:	02S	
	Range:	06E	
	Section:	29	
	Quarter:	Not reported	
	Quarter/Quarter:	Not reported	
	Pollutants:	Not reported	

PART 201 S109029760 N/A

Map ID Direction		MAP FINDINGS		
Distance Elevation	Site		Database(s)	EDR ID Number EPA ID Number
Y99	ARGUS II BLDG NOM		INVENTORY	S125715535

Y99 West 1/4-1/2 0.334 mi.	ARGUS II BLDG NOM 400 S FOURTH STREET ANN ARBOR, MI			S125715535 N/A
1762 ft. Relative: Lower Actual: 825 ft.	Site 3 of 5 in cluster INVENTORY: Name: Address: City,State,Zip: Bea Number: Township: District: Data Source: Latitude: Longitude:	ARGUS II BLDG NOM 400 S FOURTH STREET ANN ARBOR, MI Not reported Not reported Jackson Part 201 42.27779 -83.75541		
Y100 West 1/4-1/2 0.334 mi. 1762 ft.	400 4TH STREET - A 400 FOURTH ST ANN ARBOR, MI 48 Site 4 of 5 in cluster	103	INVENTORY	S122898488 N/A
Relative: Lower Actual: 825 ft.	INVENTORY: Name: Address: City,State,Zip: Bea Number: Township: District: Data Source: Latitude: Longitude:	400 4TH STREET - ARGUS II BUILDING 400 FOURTH ST ANN ARBOR, MI 48103 Not reported Ann Arbor City Jackson Part 201 42.27796 -83.75485		
Y101 West 1/4-1/2 0.334 mi. 1762 ft	U OF M ARGUS BLD 400 4TH ST ANN ARBOR, MI 48 Site 5 of 5 in cluster	103	INVENTORY	S100427038 N/A

400 4TH ST ANN ARBOR, MI 48103 Site 5 of 5 in cluster Y			
INVENTORY:			
Name:	U OF M ARGUS BLDG		
Address:	400 4TH ST		
City,State,Zip:	ANN ARBOR, MI 48103		
Bea Number:	Not reported		
Township:	Not reported		
District:	Jackson		
Data Source:	Part 213		
Latitude:	42.27788		
Longitude:	-83.75505		
	ANN ARBOR, MI 48 Site 5 of 5 in cluster INVENTORY: Name: Address: City,State,Zip: Bea Number: Township: District: Data Source: Latitude:		

Database(s)

W102 South 1/4-1/2 0.335 mi.	FOX TENT & AWNING COMPANY 618 S. MAIN STREET ANN ARBOR, MI 48103	INVENTORY S117977734 BEA N/A
1767 ft.	Site 2 of 3 in cluster W	
Relative: Lower Actual: 824 ft.	INVENTORY: Name: FOX TENT & AWNIN Address: 618 S. MAIN STREE City,State,Zip: ANN ARBOR, MI 48 Bea Number: Not reported Township: Ann Arbor City District: Jackson Data Source: Part 201 Latitude: 42.27332 Longitude: -83.74969	ET
	BEA: Name: Address: City,State,Zip: Secondary Address: BEA Number: District: Date Received: Submitter Name: Petition Determination: Petition Determina	FOX TENT & AWNING COMPANY 618 S. MAIN STREET ANN ARBOR, MI 48103 Not reported Not reported Submitted 2013:01:263JK RRD Received Submitted 2013:10:09 15:51:31 Not reported Ann Arbor City Jackson Category B1 Armen Cleaners Site (Site ID # 8100005) is located adjacent to the proporty to the SW. REVIEW CONCLUSION: BEA identifies a new concern, in whole or in part, and assessment of the available information indicates no imminent, ongoing or evident future significant risk exists. FURTHER ASSESSMENT, NOTIFICATION, AND/OR MITIGATION ACTION TO BE TAKEN: none No other information at this time. 618 South Main, LLC
	Contact: Contact Type:	Daniel Ketelaar Submitter Contact

Database(s)

W103 South 1/4-1/2 0.335 mi.	618 S. MAIN STREET WASHTENAW (County), MI 48104		INVENTORY	S114028349 N/A
1767 ft.	Site 3 of 3 in cluster W			
Relative: Lower Actual: 824 ft.	INVENTORY: Name: Not reported Address: 618 S. MAIN STREET City,State,Zip: MI 48104 Bea Number: 201301263JK Township: Ann Arbor City District: Jackson Data Source: BEA Latitude: 42.27332 Longitude: -83.74969			
104 SSE 1/4-1/2 0.337 mi. 1778 ft.	FINGERLE LUMBER CO 617 SOUTH FIFTH AVENUE ANN ARBOR CITY, MI 48104		AUL	S109846094 N/A
Relative: Lower Actual: 821 ft.	AUL: Name: Address: City,State,Zip: Status: Site Name: Property: Land Use Restriction Type: Program Type: Program Support Assigned User: Program Support Assigned Date: Legal Description Of Property: Based On The Deq Ref #: MDEQ Reference Number: Property Or Description Restricted Area: Lead Division: File Name Of Hyperlinked Legal Doc: Mapped Polygons Area In Acres: Mapped Polygons Area In Acres: Mapped Polygons Area In Square Miles: Date Data Entry Started: Date Data Entry Started: Date Data Entry Started: Individual Or Staff Assoc With The Mapping: Program Used To Map Restricted Features: Date Legal Paperwork Stamped/Filed/Register Of Deeds: Commercial I Land Use Restriction: Commercial I Land Use Restriction: Commercial I Land Use Restriction: Residential Land Use Restriction: Recreational Land Use Restriction: Recreational Land Use Restriction: Site Specific Restrictions: Site Specific Restrictions: Groundwater Consumption Restrictions: Groundwater Consumption Requirements:	FINGERLE LUMBER CO 617 SOUTH FIFTH AVENUE ANN ARBOR CITY, MI 48104 Recorded Not reported Fingerle Lumber Co RC Part 213 Nicholas Ekel 01/06/2011 Migrated 11121304550 RC-RRD-213-04-550 Migrated STD U:\\KERMIT\\11121304550.PD 1.26069999999999999 0.0019 03/18/2011 03/18/2011 Nicholas Ekel ArcINFO 9.3 & IcoMAP 4.2 02/26/1997 0 0 0 0 0 0 0 0 0 0 0 1 1	F	

Map ID Direction		MAP FINDINGS	
Distance			
Elevation	Site		Database(

EDR ID Number e(s) EPA ID Number

	FINGERLE LUMBER CO (Con	tinued)			S109846094
	Excavation And Soil Move Soil Movement Requireme There Is A Restriction On A Monitoring Well Protected, There Is An Exposure Barr There Is A Health And Safr There Is A Permanent Mar Comment: Map Comments:	nts: 0 All Construction: 0 No Tampering Or Removal: 0 ier In Place: 0 ety Plan: 0 ker On The Site: 0 Request received on	n 7/16/2004 : NOT mapped in KERMIT - Nick E		318 - LRUR is
X105 South 1/4-1/2 0.340 mi. 1795 ft.	FORMER CARWASH BUILDIN 633 S MAIN ST ANN ARBOR, MI 48104 Site 2 of 5 in cluster X	G (1000003)		LUST WDS	S111964650 N/A
Relative:	LUST:				
Lower	Name:	FORMER CARWASH BUILDING	G (1000003)		
Actual: 823 ft.	Address: City,State,Zip: Facility ID: Source: Owner Name: Owner Address: Owner City,St,Zip: Owner Contact: Owner Phone: Country: District: Site Name: Latitude: Longitude: Date of Collection: Method of Collection: Accuracy: Accuracy Value Unit: Horizontal Data: Point Line Area: Desc Category: Regulatory Program: Risk Condition: Project Manager: Senate District: House District: US Congressional District: Leak Number: Release Date: Substance Released: Release Status:	633 S MAIN ST ANN ARBOR, MI 48104- 00042713 Not reported NO ACCELA OWNER FOUND UNKNOWN UNKNOWN, MI 00000-0000 Not reported (616) 795-3364 USA Jackson Former Carwash Building (FAC10 42.27325 -83.74888 11/03/2020 Not reported Not reported No			
	Release Closed Date:	Open Not reported			
	WDS: Name: Address: City,State,Zip: Site Id:	DONS SOFT WASH 633 S MAIN ST ANN ARBOR, MI 48104 MIG000025887			

Map ID	
Direction	
Distance	
Elevation	Site

Database(s)

	FORMER CARWASH BUILDING (10000003) (Continued)				S111964650
	WMD Id: Site Specific Nam Mailing Address: Mailing City/State Mailing County:		450073 DONS SOFT WASH 633 S MAIN ST 48104 WASHTENAW		
X106 South 1/4-1/2 0.340 mi.	FORMER CARWASH 633 S MAIN ST ANN ARBOR, MI 4810		3	LUST INVENTORY	S121186195 N/A
1795 ft.	Site 3 of 5 in cluster X	ζ.			
Relative:	LUST:				
Lower	Name:		FORMER CARWASH BUILDING		
Actual:	Address:		633 S MAIN ST		
823 ft.	City,State,Zip:		ANN ARBOR, MI 48104		
	Facility ID:		1000003		
	Source:		Not reported		
	Owner Name:		Not reported		
	Owner Address:		Not reported		
	Owner City,St,Zip):	Not reported		
	Owner Contact: Owner Phone:		Not reported		
	Country:		Not reported Not reported		
	District:		Jackson		
	Site Name:		Former Carwash Building (FAC10000003)		
	Latitude:		42.27325		
	Longitude:		-83.74888		
	Date of Collection	n:	Not reported		
	Method of Collect	ion:	Not reported		
	Accuracy:		Not reported		
	Accuracy Value L	Jnit:	Not reported		
	Horizontal Data:		Not reported		
	Point Line Area:		Not reported		
	Desc Category: Regulatory Progra	am.	Not reported 213		
	Risk Condition:	ann.	Not reported		
	Project Manager:		Adelman, Mitch		
	Senate District:		Jeff Irwin		
	House District:		Yousef Rabhi		
	US Congressiona	I District:	Debbie Dingell		
			Not reported		
	Leak Number: Release Date:		Not reported		
	Substance Release	sad.	Not reported		
	Release Status:	300.	Open		
	Release Closed I	Date:	Not reported		
	INVENTORY:				
	Name:	FORME	R CARWASH BUILDING (10000003)		
	Address:	633 S M			
	City,State,Zip:		BOR, MI 48104		
	Bea Number:	Not repo			
	Township:	Not repo			
	District:	Jackson			
	Data Source:	Part 213			
	Latitude:	42.2732			
	Longitude:	-83.7488	8		

Database(s)

X107 South 1/4-1/2 0.350 mi.	637 S. MAIN STREET 637 S. MAIN STREET ANN ARBOR, MI 481	03	INVENTORY S122252078 BEA N/A
1849 ft.	Site 4 of 5 in cluster)	(
Relative: Lower Actual: 824 ft.	INVENTORY: Name: Address: City,State,Zip: Bea Number: Township: District: Data Source: Latitude: Longitude:	637 S. MAIN STREET 637 S. MAIN STREET ANN ARBOR, MI 48103 Not reported Ann Arbor City Jackson Part 201 42.27333 -83.74918	
	BEA: Name: Address: City,State,Zip: Secondary Addre BEA Number: District: Date Received: Submitter Name: Petition Determin Petition Disclosur Category: Determination 20 Reviewer: Division Assigned Location ID: Submittal Type: Submittal Type: Submittal Type: Submittal Numbe Approval Status: Workflow Status: Date Submitted: Date Completed: Township: Work Unit: Comments: Organization: Contact: Contact Type: Name: Address: City,State,Zip: Secondary Addre BEA Number: District: Date Received: Submitter Name:	eation: re: 107A: d: rr:	637 S. MAIN STREET 637 S. MAIN STREET ANN ARBOR, MI 48103 Not reported Not reported 9/22/2014 Not reported Not reported Not reported Not reported Not reported Not reported Not reported Not reported 81000607 Baseline Environmental Assessment B201401363JK RRD Received Submitted 2014-09-30 13:43:55 Not reported Ann Arbor City Jackson Category B1 Site ID # 81000607 REVIEW CONCLUSION: BEA identifies a new concern, in whole or in part, and assessment of the available information indicates no imminent, ongoing or evident future significant risk exists. FURTHER ASSESSMENT, NOTIFICATION, AND/OR MITIGATION ACTION TO BE TAKEN: Removal of possible UST No other information at this time. 637 Suth Main LLC William J. Stapleton Submitter Contact 637 S. MAIN STREET 637 NAIN STREET 637 NAIN STREET 637 S. MAIN STREET 637 NAIN STREET 637 NAIN STREET 637 NAIN STREET 637 NAIN STREET 637 NAIN STREET 637 NAIN STREET 637 S. MAIN STREET 637 NAIN STREET 637 S. MAIN STREET 637 NAIN STR

Database(s)

EDR ID Number EPA ID Number

S122252078

637 S. MAIN STREET (Continued)

Petition Determination: Petition Disclosure: Category: Determination 20107A: Reviewer: Division Assigned: Location ID: Submittal Type: Submittal Number: Approval Status: Workflow Status: Date Submitted: Date Completed: Township: Work Unit: Comments: Organization: Contact: Contact Type:

Not reported Not reported Not reported Not reported Not reported Not reported 81000607 **Baseline Environmental Assessment** B201601535JK **RRD** Received Submitted 2016-11-14 10:50:37 Not reported Ann Arbor City Jackson Not reported CCSHP Ann Arbor I, LLC James Harless Submitter Contact

X108

South637 SOUTH MAIN STREET1/4-1/2WASHTENAW (County), MI 48103

0.350 mi. 1849 ft.

Site 5 of 5 in cluster X

Relative:	INVENTORY:	
Lower	Name:	Not reported
Actual:	Address:	637 SOUTH MAIN STREET
824 ft.	City,State,Zip:	MI 48103
	Bea Number:	201401363JK
	Township:	Ann Arbor City
	District:	Jackson
	Data Source:	BEA
	Latitude:	42.27333
	Longitude:	-83.74918

INVENTORY S117324859 N/A

Z109

ENE 212 -216 S STATE ST 1/4-1/2 WASHTENAW (County), MI 48104

0.354 mi.

1869 ft. Site 1 of 5 in cluster Z

Relative: Higher Actual: 873 ft.	INVENTORY: Name: Address: City,State,Zip: Bea Number: Township: District:	Not reported 212 -216 S STATE ST MI 48104 200400592JK Ann Arbor City Jackson
	District: Data Source: Latitude: Longitude:	Jackson BEA Not reported Not reported

INVENTORY S114023810 N/A

Database(s)

Z110	212 -216 S STATE ST		BEA	S127499156
ENE	212 -216 S STATE ST			N/A
1/4-1/2 0.360 mi.	WASHTENAW (County), MI 4	8104		
1902 ft.	Site 2 of 5 in cluster Z			
Relative:	BEA:			
Higher	Name:	212 -216 S STATE ST		
Actual: 873 ft.	Address: City,State,Zip:	212 -216 S STATE ST MI 48104		
0/ J IL.	Secondary Address:	Not reported		
	BEA Number:	Not reported		
	District:	Not reported		
	Date Received: Submitter Name:	11/29/2004 Not reported		
	Petition Determination:	Not reported		
	Petition Disclosure:	Not reported		
	Category:	Not reported		
	Determination 20107A:	Not reported		
	Reviewer:	Not reported		
	Division Assigned: Location ID:	Not reported 81000716		
	Submittal Type:	Baseline Environmental Assessment		
	Submittal Number:	B200400592JK		
	Approval Status:	RRD Received		
	Workflow Status: Date Submitted:	Submitted		
	Date Completed:	2004-11-30 14:22:37 Not reported		
	Township:	Ann Arbor City		
	Work Unit:	Jackson		
	Comments:	Not reported		
	Organization: Contact:	H & K Campus Properties LLC Howard Frehsee		
	Contact Type:	Submitter Contact		
Z111	FORMER MAX GOLDMAN TR	UST PROPERTY	LUST	U002303288
ENE 1/4-1/2	212 S STATE ST		UST INVENTORY	N/A
0.360 mi.	ANN ARBOR, MI 48104		INVENTORT	
1902 ft.	Site 3 of 5 in cluster Z			
Relative:	LUST:			
Higher	Name:	FORMER MAX GOLDMAN TRUST PROPERTY		
Actual:	Address:	212 S STATE ST		
873 ft.	City,State,Zip: Facility ID:	ANN ARBOR, MI 48104- 00038476		
	Source:	STATE OF MICHIGAN		
	Owner Name:	H& K Campus Properties LLC		
	Owner Address:	Not reported		
	Owner City,St,Zip:	UNKNOWN, MI		
	Owner Contact: Owner Phone:	Not reported		
	Country:	Not reported USA		
	District:	Jackson		
	Site Name:	Former Max Goldman Trust Property		
	Latitude:	42.28000		
	Longitude:	-83.74105		
	Date of Collection: Method of Collection:	01/11/2001		
		Address Matching-House Number		
	Accuracy:	Address Matching-House Number 100		

Database(s)

EDR ID Number EPA ID Number

FORMER MAX GOLDMAN TRUST PROPERTY (Continued) Accuracy Value Unit: FEET Horizontal Data: NAD83 POINT Point Line Area: Plant Entrance (Freight) Desc Category: Regulatory Program: Not reported **Risk Condition:** Not reported Not reported Project Manager: Senate District: Not reported House District: Not reported US Congressional District: Not reported Leak Number: C-0197-15 Release Date: 11/23/2015 Substance Released: Other, Other, Unknown **Release Status:** Open Release Closed Date: Not reported C-0428-95 Leak Number: Release Date: 04/20/1995 Substance Released: Gasoline **Release Status:** Closed Release Closed Date: 08/04/1995 UST: FORMER MAX GOLDMAN TRUST PROPERTY Name: Address: 212 S STATE ST City,State,Zip: ANN ARBOR 48104-2006 CLOSED Facility Type: Facility ID: 00038476 H & K CAMPUS PROPERTIES LLC **Owner Name:** 3910 TELEGRAPH RD SUITE #201 **Owner Address:** Owner City: **BLOOMFIELD HILLS Owner State:** MI 48302 Owner Zip: **Owner Contact:** Not reported Owner Phone: 2482036923 Contact: Mr Howard Frehsee Contact Phone: (248) 390-2012 Date of Collection: 01/11/2001 Accuracy: 100 Horizontal Datum: NAD83 Accuracy Value Unit: FEET Source: STATE OF MICHIGAN Point Line Area: POINT Desc Category: Plant Entrance (Freight) Method of Collection: Address Matching-House Number Region 2 - Jackson District Office District: Tank ID: 9 500 Capacity: Tank Status: Removed from Ground Substance: Other(Dry Cleaning Solvent) Install Date: Not reported 11/23/2015 Remove Date: Not reported Tank Number: Tank Details Compartments: Not reported Tank Release Detection: Not reported Pipe Release Detection: Not reported **Piping Material:** Not reported

Not reported Not reported Database(s)

EDR ID Number EPA ID Number

FORMER MAX GOLDMAN TRUST PROPERTY (Continued)

Piping Type:

U002303288

Tank Construction: Impressed Device: Latitude: Longitude: Name: Address: City,State,Zip: Facility Type: Facility ID: **Owner Name:** Owner Address: Owner City: Owner State: Owner Zip: **Owner Contact:** Owner Phone: Contact: Contact Phone: Date of Collection: Accuracy: Horizontal Datum: Accuracy Value Unit: Source: Point Line Area: Desc Category: Method of Collection: District: Tank ID: Capacity: Tank Status: Substance: Install Date: Remove Date: Tank Number: Tank Details Compartments: Tank Release Detection: Pipe Release Detection: **Piping Material:** Piping Type: Tank Construction: Impressed Device: Latitude: Longitude: Name: Address: City,State,Zip: Facility Type: Facility ID: **Owner Name: Owner Address:** Owner City:

Owner State:

Owner Contact:

Owner Zip:

Not reported 42.28000 -83.74105 FORMER MAX GOLDMAN TRUST PROPERTY 212 S STATE ST ANN ARBOR 48104-2006 CLOSED 00038476 H & K CAMPUS PROPERTIES LLC 3910 TELEGRAPH RD SUITE #201 **BLOOMFIELD HILLS** MI 48302 Not reported 2482036923 Mr Howard Frehsee (248) 390-2012 01/11/2001 100 NAD83 FEET STATE OF MICHIGAN POINT Plant Entrance (Freight) Address Matching-House Number Region 2 - Jackson District Office 8 500 Removed from Ground Other(Dry Cleaning Solvent) Not reported 11/23/2015 Not reported 42.28000 -83.74105 FORMER MAX GOLDMAN TRUST PROPERTY 212 S STATE ST ANN ARBOR 48104-2006 CLOSED 00038476 H & K CAMPUS PROPERTIES LLC 3910 TELEGRAPH RD SUITE #201 **BLOOMFIELD HILLS** MI 48302 Not reported

Database(s)

EDR ID Number EPA ID Number

FORMER MAX GOLDMAN TRUST PROPERTY (Continued)

Owner Phone: Contact: Contact Phone: Date of Collection: Accuracy: Horizontal Datum: Accuracy Value Unit: Source: Point Line Area: Desc Category: Method of Collection: District: Tank ID: Capacity: Tank Status: Substance: Install Date: Remove Date: Tank Number: Tank Details Compartments: Tank Release Detection: Pipe Release Detection: **Piping Material:** Piping Type: Tank Construction: Impressed Device: Latitude: Longitude: Name: Address: City,State,Zip: Facility Type: Facility ID: Owner Name: Owner Address: Owner City: **Owner State:** Owner Zip: Owner Contact: Owner Phone: Contact: Contact Phone: Date of Collection: Accuracy: Horizontal Datum: Accuracy Value Unit: Source: Point Line Area: Desc Category: Method of Collection: District: Tank ID: Capacity: Tank Status: Substance: Install Date:

2482036923 Mr Howard Frehsee (248) 390-2012 01/11/2001 100 NAD83 FEET STATE OF MICHIGAN POINT Plant Entrance (Freight) Address Matching-House Number Region 2 - Jackson District Office 7 300 Removed from Ground Other(Dry Cleaning Solvent) Not reported 11/23/2015 Not reported 42.28000 -83.74105 FORMER MAX GOLDMAN TRUST PROPERTY 212 S STATE ST ANN ARBOR 48104-2006 CLOSED 00038476 H & K CAMPUS PROPERTIES LLC 3910 TELEGRAPH RD SUITE #201 **BLOOMFIELD HILLS** MI 48302 Not reported 2482036923 Mr Howard Frehsee (248) 390-2012 01/11/2001 100 NAD83 FEET STATE OF MICHIGAN POINT Plant Entrance (Freight) Address Matching-House Number Region 2 - Jackson District Office 6 300 Removed from Ground Other(Dry Cleaning Solvent)

Not reported

Database(s)

EDR ID Number EPA ID Number

FORMER MAX GOLDMAN TRUST PROPERTY (Continued)

MER MAX GOLDMAN TRUST PRO	PERIT (Continued)
Remove Date:	11/23/2015
Tank Number:	Not reported
Tank Details Compartments:	Not reported
Tank Release Detection:	Not reported
Pipe Release Detection:	Not reported
Piping Material:	Not reported
Piping Type:	Not reported
Tank Construction:	Not reported
Impressed Device:	Not reported
Latitude:	42.28000
Longitude:	-83.74105
Name:	FORMER MAX GOLDMAN TRUST PROPERTY
Address:	212 S STATE ST
City,State,Zip:	ANN ARBOR, MI 48104-2006
Facility Type:	Non-Registered Tank
Facility ID:	00038476
Owner Name:	H & K CAMPUS PROPERTIES LLC
Owner Address:	3910 TELEGRAPH RD SUITE #201
Owner City:	BLOOMFIELD HILLS
Owner State:	MI
Owner Zip:	48302
Owner Contact:	Not reported
Owner Phone:	2482036923
Contact:	Not reported
Contact Phone:	Not reported
Date of Collection:	Not reported
Accuracy:	Not reported
Horizontal Datum:	Not reported
Accuracy Value Unit:	Not reported
Source:	Not reported
Point Line Area:	Not reported
Desc Category:	Not reported
Method of Collection:	Not reported
District:	Not reported
Tank ID:	5
Capacity:	300
Tank Status:	Non-Registered Tank
Substance:	Other(Non Regulated substance)
Install Date:	Not reported
Remove Date:	Not reported
Tank Number:	UTK-120689-15
Tank Details Compartments:	Not reported
Tank Release Detection:	Not reported
Pipe Release Detection:	Other
Piping Material:	Unknown Not reported
Piping Type: Tank Construction:	Not reported
Impressed Device:	Other,Unknown Not reported
Latitude:	Not reported
Longitude:	Not reported
	norreponeu
Name:	FORMER MAX GOLDMAN TRUST PROPERTY
Address:	212 S STATE ST
City,State,Zip:	ANN ARBOR 48104-2006
Facility Type:	CLOSED
Facility ID:	00038476

Database(s)

EDR ID Number EPA ID Number

FORMER MAX GOLDMAN TRUST PROPERTY (Continued)

Owner Name: Owner Address: Owner City: Owner State: Owner Zip: **Owner Contact:** Owner Phone: Contact: Contact Phone: Date of Collection: Accuracy: Horizontal Datum: Accuracy Value Unit: Source: Point Line Area: Desc Category: Method of Collection: District: Tank ID: Capacity: Tank Status: Substance: Install Date: Remove Date: Tank Number: Tank Details Compartments: Tank Release Detection: Pipe Release Detection: Piping Material: Piping Type: Tank Construction: Impressed Device: Latitude: Longitude: Name: Address: City,State,Zip: Facility Type: Facility ID: **Owner Name:** Owner Address: Owner City: **Owner State:** Owner Zip: Owner Contact: Owner Phone: Contact: Contact Phone: Date of Collection: Accuracy: Horizontal Datum: Accuracy Value Unit: Source: Point Line Area: Desc Category:

Method of Collection:

H & K CAMPUS PROPERTIES LLC 3910 TELEGRAPH RD SUITE #201 **BLOOMFIELD HILLS** MI 48302 Not reported 2482036923 Mr Howard Frehsee (248) 390-2012 01/11/2001 100 NAD83 FEET STATE OF MICHIGAN POINT Plant Entrance (Freight) Address Matching-House Number Region 2 - Jackson District Office 4 1500 Closed in Ground Gasoline 01/01/1956 04/21/1995 Not reported 42.28000 -83.74105 FORMER MAX GOLDMAN TRUST PROPERTY 212 S STATE ST ANN ARBOR 48104-2006 CLOSED 00038476 H & K CAMPUS PROPERTIES LLC 3910 TELEGRAPH RD SUITE #201 **BLOOMFIELD HILLS** MI 48302 Not reported 2482036923 Mr Howard Frehsee (248) 390-2012 01/11/2001 100 NAD83 FEET STATE OF MICHIGAN POINT Plant Entrance (Freight) Address Matching-House Number

Database(s)

EDR ID Number EPA ID Number

FORMER MAX GOLDMAN TRUST PROPERTY (Continued)

District: Region 2 - Jackson District Office Tank ID: 3 Capacity: 1500 Tank Status: Closed in Ground Substance: Gasoline 01/01/1956 Install Date: 04/21/1995 Remove Date: Tank Number: Not reported Tank Details Compartments: Not reported Tank Release Detection: Not reported Pipe Release Detection: Not reported Not reported Piping Material: Not reported Piping Type: Tank Construction: Not reported Impressed Device: Not reported Latitude: 42.28000 Longitude: -83.74105 Name: FORMER MAX GOLDMAN TRUST PROPERTY 212 S STATE ST Address: City,State,Zip: ANN ARBOR 48104-2006 Facility Type: CLOSED Facility ID: 00038476 Owner Name: H & K CAMPUS PROPERTIES LLC Owner Address: 3910 TELEGRAPH RD SUITE #201 Owner City: **BLOOMFIELD HILLS Owner State:** MI Owner Zip: 48302 **Owner Contact:** Not reported 2482036923 Owner Phone: Mr Howard Frehsee Contact: Contact Phone: (248) 390-2012 Date of Collection: 01/11/2001 Accuracy 100 NAD83 Horizontal Datum: Accuracy Value Unit: FEET STATE OF MICHIGAN Source: Point Line Area: POINT Plant Entrance (Freight) Desc Category: Method of Collection: Address Matching-House Number District: Region 2 - Jackson District Office Tank ID: 2 1500 Capacity: Closed in Ground Tank Status: Gasoline Substance: Install Date: 01/01/1956 Remove Date: 04/21/1995 Tank Number: Not reported Tank Details Compartments: Not reported Not reported Tank Release Detection: Not reported Pipe Release Detection: **Piping Material:** Not reported Piping Type: Not reported Tank Construction: Not reported Impressed Device: Not reported Latitude: 42.28000 Longitude: -83.74105

EDR ID Number Database(s)

EPA ID Number

FORMER MAX GOLDMAN TRUST PROPERTY (Continued)

Name: Address: City,State,Zip: Facility Type: Facility ID: **Owner Name:** Owner Address: Owner Citv: Owner State: Owner Zip: **Owner Contact:** Owner Phone: Contact: Contact Phone: Date of Collection: Accuracy Horizontal Datum: Accuracy Value Unit: Source: Point Line Area: Desc Category: Method of Collection: District: Tank ID: Capacity: Tank Status: Substance: Install Date: Remove Date: Tank Number: Tank Details Compartments: Tank Release Detection: Pipe Release Detection: **Piping Material:** Piping Type: Tank Construction: Impressed Device: Latitude: Longitude: Name: Address: City,State,Zip: Facility Type: Facility ID: Owner Name: Owner Address:

Owner City:

Owner Zip:

Contact:

Accuracy: Horizontal Datum:

Owner State:

Owner Contact:

Contact Phone:

Date of Collection:

Owner Phone:

FORMER MAX GOLDMAN TRUST PROPERTY 212 S STATE ST ANN ARBOR 48104-2006 CLOSED 00038476 H & K CAMPUS PROPERTIES LLC 3910 TELEGRAPH RD SUITE #201 **BLOOMFIELD HILLS** MI 48302 Not reported 2482036923 Mr Howard Frehsee (248) 390-2012 01/11/2001 100 NAD83 FEET STATE OF MICHIGAN POINT Plant Entrance (Freight) Address Matching-House Number Region 2 - Jackson District Office 13 300 Removed from Ground Not reported 01/01/1916 11/23/2015 Not reported 42.28000 -83.74105 FORMER MAX GOLDMAN TRUST PROPERTY 212 S STATE ST ANN ARBOR 48104-2006 CLOSED 00038476 H & K CAMPUS PROPERTIES LLC 3910 TELEGRAPH RD SUITE #201 **BLOOMFIELD HILLS** MI 48302 Not reported 2482036923 Mr Howard Frehsee (248) 390-2012 01/11/2001 100 NAD83

Database(s)

EDR ID Number EPA ID Number

FORMER MAX GOLDMAN TRUST PROPERTY (Continued)

Accuracy Value Unit: Source: Point Line Area: Desc Category: Method of Collection: District: Tank ID: Capacity: Tank Status: Substance: Install Date: Remove Date: Tank Number: Tank Details Compartments: Tank Release Detection: Pipe Release Detection: **Piping Material:** Piping Type: Tank Construction: Impressed Device: Latitude: Longitude:

FEET STATE OF MICHIGAN POINT Plant Entrance (Freight) Address Matching-House Number Region 2 - Jackson District Office 12 500 Removed from Ground Other(Dry Cleaning Solvent) Not reported 11/23/2015 Not reported 42.28000 -83.74105

<u>Click this hyperlink</u> while viewing on your computer to access 3 additional MI_UST: record(s) in the EDR Site Report.

Name: Address: City,State,Zip: Facility Type: Facility ID: Owner Name: **Owner Address:** Owner City: Owner State: Owner Zip: Owner Contact: **Owner Phone:** Contact: Contact Phone: Date of Collection: Accuracy: Horizontal Datum: Accuracy Value Unit: Source: Point Line Area: Desc Category: Method of Collection: District: Tank ID: Capacity: Tank Status: Substance: Install Date: Remove Date: Tank Number: Tank Details Compartments:

FORMER MAX GOLDMAN TRUST PROPERTY 212 S STATE ST ANN ARBOR 48104-2006 CLOSED 00038476 H & K CAMPUS PROPERTIES LLC 3910 TELEGRAPH RD SUITE #201 **BLOOMFIELD HILLS** MI 48302 Not reported 2482036923 Mr Howard Frehsee (248) 390-2012 01/11/2001 100 NAD83 FEET STATE OF MICHIGAN POINT Plant Entrance (Freight) Address Matching-House Number Region 2 - Jackson District Office 11 500 Removed from Ground Other(Dry Cleaning Solvent) Not reported 11/23/2015 Not reported Not reported

Database(s)

EDR ID Number EPA ID Number

Tank Release Detection: Pipe Release Detection: Piping Material: Piping Type: Tank Construction: Impressed Device: Latitude: Longitude: Not reported Not reported Not reported Not reported Not reported 42.28000 -83.74105

INVENTORY:

IVENTORT.	
Name:	FORMER MAX GOLDMAN TRUST PROPERTY
Address:	212 S STATE ST
City,State,Zip:	ANN ARBOR, MI 48104
Bea Number:	Not reported
Township:	Not reported
District:	Jackson
Data Source:	Part 213
Latitude:	42.28001
Longitude:	-83.74106

Z112

ENE 212 -216 S STATE ST 1/4-1/2 ANN ARBOR CITY, MI 48104 0.360 mi. 1903 ft. Site 4 of 5 in cluster Z **Relative:** BEA: Higher Name: Address: Actual: City,State,Zip: 873 ft. Secondary Address: **BEA Number:** District: Date Received: Submitter Name: Petition Determination: Petition Disclosure: Category: Determination 20107A: Reviewer: **Division Assigned:** Location ID: Submittal Type:

Submittal Number:

Approval Status:

Workflow Status:

Date Submitted:

Date Completed:

Township: Work Unit:

Comments: Organization:

Contact Type:

Contact:

Not reported 212 -216 S STATE ST ANN ARBOR CITY, MI 48104 Not reported 592 Jackson 11/29/2004 H & K Campus Properties LLC No Request 0 Ν No Request massonp ERD Not reported Not reported

BEA S106676482 N/A

Database(s)

Z113 ENE 1/4-1/2 0.360 mi. 1903 ft.	H AND K CAMPUS PI 212-216 SOUTH STA ANN ARBOR, MI 481 Site 5 of 5 in cluster 2	TE STREET 04	INVENTORY PART 201	S110126794 N/A
Relative: Higher	INVENTORY: Name:	H AND K CAMPUS PROPERTIES		
Actual: 873 ft.	Address: City,State,Zip: Bea Number: Township: District: Data Source: Latitude: Longitude:	212-216 SOUTH STATE STREET ANN ARBOR, MI 48104 Not reported Ann Arbor City Jackson Part 201 42.27989 -83.7414		
	PART 201:			
	Facility ID: Facility Status: Source:	81000543 Evaluation conducted Not reported		
	SAM Score:	27		
	SAM Score Date Township:	: 05/25/2005 02S		
	Range: Section:	06E 29		
	Quarter:	Not reported		
	Quarter/Quarter: Pollutants:	Not reported Not reported		
AA114 SSW 1/4-1/2 0.361 mi.	ARMEN CLEANERS 630 S ASHLEY ANN ARBOR, MI 481	03	BROWNFIELDS PART 201 INVENTORY DRYCLEANERS	S108228925 N/A
1904 ft.	Site 1 of 2 in cluster	AA	WDS	
Relative: Lower	BROWNFIELDS: Facility ID:	Not reported		
Actual:	Region:	1		
828 ft.	Status: Properry Use:	Not reported Not reported		
	BEA: Ernie Id Number:	No		
		0100000		
	PART 201: Facility ID:	8100005		
	Facility Status:	Interim Response in progress		
	Source: SAM Score:	Not reported 48		
	SAM Score Date Township:	: 08/18/2004 02S		
	Range:	06E		
	Section: Quarter:	29 SW		
	Quarter/Quarter: Pollutants:			

Database(s)

RMEN CLEANERS	ARMEN CLE		S10
Address:	630 S ASHLE		
City,State,Zip:	ANN ARBOR		
Bea Number:	Not reported	, 101 40105	
Township:	Ann Arbor Ci	N	
District:	Jackson	y	
Data Source:	Part 201		
Latitude:	42.27379		
Longitude:	-83.75021		
DRYCLEANERS:			
Name:		ARMEN CLEANERS	
Address:		330 S. ASHLEY ST.	
City,State,Zip:		ANN ARBOR, MI	
fadd2:		Not reported	
Facility Status:		Dpen	
Establishment#:		3100025	
DCM #:			
DCM Type:		Perc	
Total lb:		50	
Inspector:	i	ohnyu	
Last Insp Date:	(08/25/2020	
Name:		ARMEN CLEANERS	
Address:		30 S. ASHLEY ST.	
City,State,Zip:		NN ARBOR, MI	
fadd2:		Not reported	
Facility Status:		Dpen	
Establishment#:		3100025	
DCM #:	-		
DCM Type: Total lb:		Petro 15	
Inspector:		ohnyu	
Last Insp Date:)8/25/2020	
Name:		ARMEN CLEANERS	
Address:		30 S. ASHLEY ST.	
City,State,Zip:		ANN ARBOR, MI 48103	
fadd2:		Not reported	
Facility Status:	(Closed	
Establishment#:	8	3100048	
DCM #:	1	Not reported	
DCM Type:		Commercial	
Total lb:	1	Not reported	
Inspector:		acklarsen	
Last Insp Date:	1	Not reported	
WDS:			
Name:	1	ARMEN CLEANERS	
Address:	6	30 S ASHLEY	
City,State,Zip:	/	ANN ARBOR, MI 48103	
Site Id:		/ID016708935	
WMD Id:	3	94498	
Site Specific Nan	ne: /	ARMEN CLEANERS	
Mailing Address:		30 S ASHLEY ST	
Mailing City/State	/Zin·	8103	

Map ID Direction Distance Elevation Site MAP FINDINGS

Database(s)

^	RMEN CLEANERS (Continue	a)	S108228925
	Mailing County:	WASHTENAW	
	RMEN'S CLEANERS 30 S ASHLEY	SEMS-ARCHIVE UST	1000206972 MID016708935
	NN ARBOR, MI 48103	RCRA NonGen / NLR	WID01070035.
s	ite 2 of 2 in cluster AA		
	SEMS Archive:	0500.440	
	Site ID:	0502410 MID046708025	
	EPA ID:	MID016708935	
	Name: Address:	ARMEN'S CLEANERS 630 S ASHLEY	
	Address 2:	Not reported	
	City,State,Zip:	ANN ARBOR, MI 48103	
	Cong District:	02	
	FIPS Code:	26161	
	FF:	N	
	NPL:	Not on the NPL	
	Non NPL Status:	NFRAP-Site does not qualify for the NPL based on existing information	n
	SEMS Archive Detail:	05	
	Region: Site ID:	05	
		0502410 MID016709035	
	EPA ID: Site Name:	MID016708935 ARMEN'S CLEANERS	
	NPL:	N	
	FF:	N	
	OU:	00	
	Action Code:	VS	
	Action Name:	ARCH SITE	
	SEQ:	1	
	Start Date:	Not reported	
	Finish Date:	1990-03-16 05:00:00	
	Qual:	Not reported	
	Current Action Lead:	EPA Perf In-Hse	
	Region:	05	
	Site ID:	0502410	
	EPA ID:	MID016708935	
	Site Name:	ARMEN'S CLEANERS	
	NPL:	Ν	
	FF:	Ν	
	OU:	00	
	Action Code:	SI	
	Action Name:	SI	
	SEQ:	1	
	Start Date:	Not reported	
	Finish Date:	1990-03-16 05:00:00	
	Qual:	Ν	
	Current Action Lead:	EPA Perf	
	Region:	05	
	Site ID:	0502410	
	EPA ID:	MID016708935	
	Site Name:	ARMEN'S CLEANERS	
	NPL:	Ν	
	FF:	Ν	

00

Database(s)

EDR ID Number EPA ID Number

ARMEN'S CLEANERS (Continued)

OU: Action Code: Action Name: SEQ: Start Date: Finish Date: Qual: Current Action Lead: Region: Site ID: EPA ID: Site Name: NPL: FF: OU: Action Code: Action Name: SEQ: Start Date: Finish Date: Qual: Current Action Lead:

UST:

Name: Address: City,State,Zip: Facility Type: Facility ID: **Owner Name:** Owner Address: Owner City: Owner State: Owner Zip: **Owner Contact:** Owner Phone: Contact: Contact Phone: Date of Collection: Accuracy: Horizontal Datum: Accuracy Value Unit: Source: Point Line Area: Desc Category: Method of Collection: District: Tank ID: Capacity: Tank Status: Substance: Install Date: Remove Date: Tank Number: Tank Details Compartments: ΡA ΡA 1 Not reported 1986-03-31 05:00:00 Н St Perf 05 0502410 MID016708935 ARMEN'S CLEANERS Ν Ν 00 DS DISCVRY 1 1985-12-31 06:00:00 1985-12-31 06:00:00 Not reported St Perf

ARMEN CLEANERS INC 630 S ASHLEY ST ANN ARBOR 48103-4908 CLOSED 00012850 ARMEN CLEANERS INC 630 S ASHLEY ST ANN ARBOR MI 48103-4908 Not reported 7346634131 FRED AMARSI (734) 663-4131 01/11/2001 100 NAD83 FEET STATE OF MICHIGAN POINT Plant Entrance (Freight) Address Matching-House Number Region 2 - Jackson District Office 1 1000 Temporarily Out of Use Hazardous Substance(FUEL OIL ONLY, CONSUMPTIVE USE) Not reported Not reported Not reported Not reported

1000206972

Database(s)

Tank Release Detection:	Not reported	
Pipe Release Detection:	Not reported	
Piping Material:	Not reported	
Piping Type:	Not reported	
Tank Construction:	Not reported	
Impressed Device:	Not reported	
Latitude:	42.27358	
Longitude:	-83.75020	
RCRA NonGen / NLR:		
Date Form Received by Agency:		20111229
Handler Name:	ARMEN CLEANERS	20111220
Handler Address:	ARMEN OLEANERO	630 S ASHLEY
		ANN ARBOR, MI 48103
Handler City,State,Zip: EPA ID:		-
		MID016708935
Contact Name:		FRED AMARSI
Contact Address:		Not reported
Contact City,State,Zip:		Not reported
Contact Telephone:		313-663-4131
Contact Fax:		Not reported
Contact Email:		Not reported
Contact Title:		Not reported
EPA Region:		05
Land Type:		Other
Federal Waste Generator Descr	ption:	Not a generator, verified
Non-Notifier:		Not reported
Biennial Report Cycle:		Not reported
Accessibility:		Not reported
Active Site Indicator:		Not reported
State District Owner:		Not reported
State District:		Not reported
Mailing Address:		630 S ASHLEY ST
Mailing City,State,Zip:		ANN ARBOR, MI 48103
Owner Name:		NO ACTIVE O/OP AS NOT GENERATING W
Owner Type:		Private
Operator Name:		NO ACTIVE O/OP AS NOT GENERATING W
Operator Type:		Private
Short-Term Generator Activity:		No
Importer Activity:		No
Mixed Waste Generator:		No
		No
Transporter Activity:		
Transfer Facility Activity:		No
Recycler Activity with Storage:		No
Small Quantity On-Site Burner E		No
Smelting Melting and Refining F	urnace Exemption:	No
Underground Injection Control:		No
Off-Site Waste Receipt:		No
Universal Waste Indicator:		No
Universal Waste Destination Fac	cility:	No
Federal Universal Waste:		No
Active Site Fed-Reg Treatment	Storage and Disposal Facility:	Not reported
Active Site Converter Treatment		Not reported
Active Site State-Reg Treatment	Storage and Disposal Facility:	Not reported
Active Site State-Reg Handler:		
Federal Facility Indicator:		Not reported
Hazardous Secondary Material I	ndicator:	NN

Database(s)

EDR ID Number EPA ID Number

ARMEN'S CLEANERS (Continued)

Hazardous Waste Summary: Waste Code: Waste Description:

D001 IGNITABLE WASTE

Handler - Owner Operator: Owner/Operator Indicator: Owner/Operator Name: Legal Status: Date Became Current: Date Ended Current: Owner/Operator Address: Owner/Operator City,State,Zip: Owner/Operator Telephone: Owner/Operator Telephone Ext: Owner/Operator Fax: Owner/Operator Email:

Owner/Operator Indicator: Owner/Operator Name: Operator FRED AMARSI Private 19861003 Not reported Not reported Not reported Not reported Not reported Not reported Not reported

Operator NO ACTIVE O/OP AS NOT GENERATING WASTE

1000206972

Database(s)

EDR ID Number EPA ID Number

1000206972

ARMEN'S CLEANERS (Continued)

Spent Lead Acid Battery Exporter:

Legal Status: Private 20090502 Date Became Current: Date Ended Current: Not reported Owner/Operator Address: Not reported Owner/Operator City,State,Zip: Not reported Owner/Operator Telephone: Not reported Not reported Owner/Operator Telephone Ext: Not reported Owner/Operator Fax: Owner/Operator Email: Not reported Owner/Operator Indicator: Owner Owner/Operator Name: NO ACTIVE O/OP AS NOT GENERATING WASTE Legal Status: Private Date Became Current: 20090502 Date Ended Current: Not reported Owner/Operator Address: Not reported Owner/Operator City,State,Zip: Not reported Owner/Operator Telephone: Not reported Owner/Operator Telephone Ext: Not reported Owner/Operator Fax: Not reported Owner/Operator Email: Not reported Owner/Operator Indicator: Owner Owner/Operator Name: FRED AMARSI Legal Status: Private Date Became Current: 19861003 Date Ended Current: Not reported Owner/Operator Address: Not reported Owner/Operator City,State,Zip: Not reported Owner/Operator Telephone: Not reported Owner/Operator Telephone Ext: Not reported Owner/Operator Fax: Not reported Owner/Operator Email: Not reported Historic Generators: Receive Date: 19861003 ARMEN CLEANERS Handler Name: Federal Waste Generator Description: Small Quantity Generator State District Owner: Not reported Large Quantity Handler of Universal Waste: No Recognized Trader Importer: No Recognized Trader Exporter: No Spent Lead Acid Battery Importer: No Spent Lead Acid Battery Exporter: No Current Record: No Non Storage Recycler Activity: Not reported Electronic Manifest Broker: Not reported Receive Date: 20111229 Handler Name: ARMEN CLEANERS Federal Waste Generator Description: Not a generator, verified State District Owner: Not reported Large Quantity Handler of Universal Waste: No Recognized Trader Importer: No Recognized Trader Exporter: No Spent Lead Acid Battery Importer: No

Database(s) EPA ID

	ARMEN'S CLEANERS (Contin	ued)				1000206972
	Current Record:		Yes			
	Non Storage Recycler Activ		Not reported			
	Electronic Manifest Broker:		Not reported			
	List of NAICS Codes and Des	criptions:				
	NAICS Code:	81232				
	NAICS Description:		ND LAUNDRY SERVIC	ES (EXCEPT C	COIN-OPE	RATED)
	Facility Has Received Notices	of Violations:	No Violationa Found			
	Violations:		No Violations Found			
	Evaluation Action Summary:					
	Evaluations:		No Evaluations Found			
AB116	UNIVERSITY FUEL MART				LUST	U003866613
North 1/4-1/2	300 N MAIN ST ANN ARBOR, MI 48104				UST BEA	N/A
0.362 mi.				Financial As		
1910 ft.	Site 1 of 2 in cluster AB				WDS	
Relative:	LUST:					
Lower	Name:	UNIVERSITY FUEL MART				
Actual:	Address:	300 N MAIN ST				
824 ft.	City,State,Zip: Facility ID:	ANN ARBOR, MI 48104- 00005725				
	Source:	STATE OF MICHIGAN				
	Owner Name:	BaydounAnn Arbor LLC				
	Owner Address:	Not reported				
	Owner City,St,Zip:	UNKNOWN, MI				
	Owner Contact:	Not reported				
	Owner Phone:	Not reported				
	Country:	USA				
	District:	Jackson				
	Site Name:	Amoco Station #5172				
	Latitude:	42.28339				
	Longitude:	-83.74827				
	Date of Collection:	01/11/2001				
	Method of Collection:	Address Matching-House N	lumber			
	Accuracy:	100				
	Accuracy Value Unit:	FEET				
	Horizontal Data:	NAD83				
	Point Line Area:	POINT				
	Desc Category:	Plant Entrance (Freight)				
	Regulatory Program:	Not reported				
	Risk Condition:	Not reported				
	Project Manager:	Not reported				
	Senate District:	Not reported				
	House District:	Not reported				
	US Congressional District:					
	Leak Number:	C-0372-92				
	Release Date:	03/03/1992				
	Substance Released:	Gasoline				
	Release Status:	Closed				
	Release Closed Date:	10/10/1996				

Database(s)

EDR ID Number EPA ID Number

UNIVERSITY FUEL MART (Continued)

UST: Name: Address: City,State,Zip: Facility Type: Facility ID: Owner Name: Owner Address: Owner City: Owner State: Owner Zip: **Owner Contact:** Owner Phone: Contact: Contact Phone: Date of Collection: Accuracy: Horizontal Datum: Accuracy Value Unit: Source: Point Line Area: Desc Category: Method of Collection: District: Tank ID: Capacity: Tank Status: Substance: Install Date: Remove Date: Tank Number: Tank Details Compartments: Tank Release Detection: Pipe Release Detection: Piping Material: Piping Type: Tank Construction: Impressed Device: Latitude: Longitude: Name: Address: City,State,Zip: Facility Type: Facility ID: **Owner Name: Owner Address:** Owner City: **Owner State:** Owner Zip: **Owner Contact:** Owner Phone: Contact: Contact Phone: Date of Collection:

Accuracy:

UNIVERSITY FUEL MART 300 N MAIN ST ANN ARBOR 48104-1134 ACTIVE 00005725 BAYDOUN ANN ARBOR LLC 300 N MAIN ST ANN ARBOR MI 48104 Not reported 7347478210 Bassam Beydoun (313) 641-8181 01/11/2001 100 NAD83 FEET STATE OF MICHIGAN POINT Plant Entrance (Freight) Address Matching-House Number Region 2 - Jackson District Office 6 6000 Currently In Use Gasoline 05/30/2003 Not reported 42.28339 -83.74827 UNIVERSITY FUEL MART 300 N MAIN ST ANN ARBOR 48104-1134 ACTIVE 00005725 **BAYDOUN ANN ARBOR LLC** 300 N MAIN ST ANN ARBOR MI 48104 Not reported 7347478210 Bassam Beydoun (313) 641-8181 01/11/2001 100

Database(s)

EDR ID Number EPA ID Number

UNIVERSITY FUEL MART (Continued)

Horizontal Datum: Accuracy Value Unit: Source: Point Line Area: Desc Category: Method of Collection: District: Tank ID: 5 Capacity: Tank Status: Substance: Install Date: Remove Date: Tank Number: Tank Details Compartments: Tank Release Detection: Pipe Release Detection: **Piping Material:** Piping Type: Tank Construction: Impressed Device: Latitude: Longitude: Name: Address: City,State,Zip: Facility Type: Facility ID: **Owner Name:** Owner Address: Owner City: **Owner State:** MI Owner Zip: **Owner Contact: Owner Phone:** Contact: Contact Phone: Date of Collection: Accuracy: Horizontal Datum: Accuracy Value Unit: Source: Point Line Area: Desc Category: Method of Collection: District: Tank ID: 4 Capacity: Tank Status: Substance: Install Date: Remove Date: Tank Number: Tank Details Compartments: Tank Release Detection: Pipe Release Detection:

NAD83 FEET STATE OF MICHIGAN POINT Plant Entrance (Freight) Address Matching-House Number Region 2 - Jackson District Office 12000 Currently In Use Gasoline 05/30/2003 Not reported 42.28339 -83.74827 UNIVERSITY FUEL MART 300 N MAIN ST ANN ARBOR 48104-1134 ACTIVE 00005725 **BAYDOUN ANN ARBOR LLC** 300 N MAIN ST ANN ARBOR 48104 Not reported 7347478210 Bassam Beydoun (313) 641-8181 01/11/2001 100 NAD83 FEET STATE OF MICHIGAN POINT Plant Entrance (Freight) Address Matching-House Number Region 2 - Jackson District Office 10000 Removed from Ground Gasoline 04/28/1970 05/23/2003 Not reported Not reported Not reported Not reported

Not reported Not reported Database(s)

EDR ID Number EPA ID Number

UNIVERSITY FUEL MART (Continued)

Piping Material:

Piping Type: Tank Construction: Impressed Device: Latitude: Longitude: Name: Address: City,State,Zip: Facility Type: Facility ID: Owner Name: Owner Address: Owner City: Owner State: Owner Zip: Owner Contact: Owner Phone: Contact: Contact Phone: Date of Collection: Accuracy: Horizontal Datum: Accuracy Value Unit: Source: Point Line Area: Desc Category: Method of Collection: District: Tank ID: Capacity: Tank Status: Substance: Install Date: Remove Date: Tank Number: Tank Details Compartments: Tank Release Detection: Pipe Release Detection: Piping Material: Piping Type: Tank Construction: Impressed Device: Latitude: Longitude: Name: Address: City,State,Zip: Facility Type: Facility ID: **Owner Name:** Owner Address: Owner City: **Owner State:** Owner Zip:

Not reported Yes 42.28339 -83.74827 UNIVERSITY FUEL MART 300 N MAIN ST ANN ARBOR 48104-1134 ACTIVE 00005725 BAYDOUN ANN ARBOR LLC 300 N MAIN ST ANN ARBOR MI 48104 Not reported 7347478210 Bassam Beydoun (313) 641-8181 01/11/2001 100 NAD83 FEET STATE OF MICHIGAN POINT Plant Entrance (Freight) Address Matching-House Number Region 2 - Jackson District Office 3 8000 Removed from Ground Gasoline 04/28/1984 05/24/2003 Not reported Yes 42.28339 -83.74827 UNIVERSITY FUEL MART 300 N MAIN ST ANN ARBOR 48104-1134 ACTIVE 00005725 **BAYDOUN ANN ARBOR LLC** 300 N MAIN ST ANN ARBOR MI 48104

Database(s)

EDR ID Number EPA ID Number

UNIVERSITY FUEL MART (Continued)

Owner Contact: Owner Phone: Contact: Contact Phone: Date of Collection: Accuracy Horizontal Datum: Accuracy Value Unit: Source: Point Line Area: Desc Category: Method of Collection: District: Tank ID: Capacity: Tank Status: Substance: Install Date: Remove Date: Tank Number: Tank Details Compartments: Tank Release Detection: Pipe Release Detection: **Piping Material:** Piping Type: Tank Construction: Impressed Device: Latitude: Longitude: Name: Address: City.State.Zip: Facility Type: Facility ID: Owner Name: Owner Address: Owner City: Owner State: Owner Zip: **Owner Contact:** Owner Phone: Contact: Contact Phone: Date of Collection: Accuracy: Horizontal Datum: Accuracy Value Unit: Source: Point Line Area: Desc Category: Method of Collection: District: Tank ID: Capacity: Tank Status: Substance:

Not reported 7347478210 Bassam Beydoun (313) 641-8181 01/11/2001 100 NAD83 FEET STATE OF MICHIGAN POINT Plant Entrance (Freight) Address Matching-House Number Region 2 - Jackson District Office 2 6000 Removed from Ground Gasoline 04/28/1962 05/24/2003 Not reported Yes 42.28339 -83.74827 UNIVERSITY FUEL MART 300 N MAIN ST ANN ARBOR 48104-1134 ACTIVE 00005725 BAYDOUN ANN ARBOR LLC 300 N MAIN ST ANN ARBOR MI 48104 Not reported 7347478210 Bassam Beydoun (313) 641-8181 01/11/2001 100 NAD83 FEET STATE OF MICHIGAN POINT Plant Entrance (Freight) Address Matching-House Number Region 2 - Jackson District Office 6000 Removed from Ground Gasoline

04/28/1958 11/01/1988

Not reported

Not reported 42.28339

-83.74827

Database(s)

EDR ID Number EPA ID Number

UNIVERSITY FUEL MART (Continued)

Install Date: Remove Date: Tank Number: Tank Details Compartments: Tank Release Detection: Pipe Release Detection: Piping Material: Piping Type: Tank Construction: Impressed Device: Latitude: Longitude:

BEA:

Name: Address: City,State,Zip: Secondary Address: **BEA Number:** District: Date Received: Submitter Name: Petition Determination: Petition Disclosure: Category: Determination 20107A: Reviewer: **Division Assigned:** Location ID: Submittal Type: Submittal Number: Approval Status: Workflow Status: Date Submitted: Date Completed: Township: Work Unit: Comments: Organization: Contact: Contact Type:

UNIVERSITY FUEL MART 300 N MAIN ST ANN ARBOR, MI 48104 Not reported Not reported Not reported 09/13/2002 Not reported 00005725 **Baseline Environmental Assessment** B200200397JK **RRD** Received Submitted 2004-01-31 07:29:04 Not reported Ann Arbor Jackson Not reported Armada Oil & Gas Company Inc Mr Allie Berry Submitter Contact

FINANCIAL ASSURANCE 3:

Name: Address: City,State,Zip: Facility ID: Exempt: Expiration Date: Bond Rating Tests: Commerical Insurance: Guarantee: Letter of Credit: Risk Retention Group: Self Insurance: State Funds:

UNIVERSITY FUEL MART 300 N MAIN ST ANN ARBOR, MI 48104-1134 00005725 No 03/05/2022 Not reported Not reported

CHECKED

Database(s)

EDR ID Number EPA ID Number

U003866613

Surety Bond:	
Trust Funds:	
Year:	

WDS:

DS:AMOCO OName:AMOCO OAddress:300 N MAIICity,State,Zip:ANN ARBCSite Id:MID985607WMD Id:404649Site Specific Name:AMOCO OMailing Address:P O BOX 3Mailing City/State/Zip:43635Mailing County:Not reporter

Not reported Not reported 2021

AMOCO OIL CO 300 N MAIN ST ANN ARBOR, MI 48104 MID985607571 404649 AMOCO OIL CO 5172 P O BOX 352917 43635 Not reported

AB117

AB117 North 1/4-1/2 0.362 mi. 1910 ft.	300 N MAIN ANN ARBOR CITY, MI Site 2 of 2 in cluster AB	
Relative: Lower	BEA: Name:	Not reported
Actual: 824 ft.	Address: City,State,Zip: Secondary Address: BEA Number: District: Date Received: Submitter Name: Petition Determination: Petition Disclosure: Category: Determination 20107A: Reviewer: Division Assigned: Location ID: Submittal Type: Submittal Type: Submittal Number: Approval Status: Workflow Status: Date Submitted: Date Completed: Township: Work Unit: Comments: Organization: Contact:	300 N MAIN ANN ARBOR CITY, MI Not reported 397 Jackson 09/13/2002 Armada Oil & Gas Company Inc No Request 0 S No Request massonp STD Not reported Not reported
	Contact Type:	Not reported

BEA S105768021

EA S10576802 N/A

Database(s)

AC118 NNW 1/4-1/2 0.369 mi.	NRT (10000227) 202 MILLER AVE ANN ARBOR, MI 48104		LUST INVENTORY	S123643429 N/A
1950 ft.	Site 1 of 4 in cluster AC			
1/4-1/2 0.369 mi.	ANN ARBOR, MI 48104 Site 1 of 4 in cluster AC LUST: Name: Address: City,State,Zip: Facility ID: Source: Owner Name: Owner Address: Owner Cottact: Owner Contact: Owner Contact: Owner Contact: Owner Phone: Country: District: Site Name: Latitude: Longitude: Date of Collection: Accuracy: Accuracy Value Unit: Horizontal Data: Point Line Area: Desc Category: Regulatory Program: Risk Condition: Project Manager: Senate District: House District: US Congressional District: Leak Number: Release Date: Substance Released: Release Status: Release Closed Date: INVENTORY: Name: NRT (10 Address: 202 MIL	C-0252-18 11/05/2018 Unknown Open Not reported Not reported Not reported Not reported Open Not reported Open Not reported		
	Township: Not repo			
	District: Jackson Data Source: Part 213			
	Latitude: Not repo	orted		
	Longitude: Not repo	orted		

Database(s)

North 110				
	MILLER MILLER SHTENAW (County), MI 48104		BEA	S127498474 N/A
0.373 mi. 1970 ft. Site	e 2 of 4 in cluster AC			
	BEA:			
Lower Actual:	Name: Address:	110 MILLER 110 MILLER		
817 ft.	City,State,Zip:	MI 48104		
	Secondary Address: BEA Number:	Not reported Not reported		
	District:	Not reported		
	Date Received:	01/04/2002		
	Submitter Name: Petition Determination:	Not reported Not reported		
	Petition Disclosure:	Not reported		
	Category:	Not reported		
	Determination 20107A:	Not reported		
	Reviewer:	Not reported		
	Division Assigned: Location ID:	Not reported 81000680		
	Submittal Type:	Baseline Environmental Assessment		
	Submittal Number:	P200200335JK		
	Approval Status:	RRD Received		
	Workflow Status:			
	Date Submitted: Date Completed:	2004-01-31 07:29:04 Not reported		
	Township:	Ann Arbor City		
	Work Unit:	Jackson		
	Comments:	CONTENT MANAGER		
	Organization:	Ann Arbor Real Estate Group LLC		
	Contact: Contact Type:	Mr Gerald Spears Submitter Contact		
-				0400004004
AC120 North 110	MILLER		BEA	S108084201 N/A
	N ARBOR CITY, MI			
0.373 mi.				
1970 ft. Site	e 3 of 4 in cluster AC			
	BEA:			
		Net see also		
Lower	Name:	Not reported		
Lower Actual:	Address:	110 MILLER		
Lower		•		
Lower Actual:	Address: City,State,Zip: Secondary Address: BEA Number:	110 MILLER ANN ARBOR CITY, MI Not reported 335		
Lower Actual:	Address: City,State,Zip: Secondary Address: BEA Number: District:	110 MILLER ANN ARBOR CITY, MI Not reported 335 Jackson		
Lower Actual:	Address: City,State,Zip: Secondary Address: BEA Number: District: Date Received:	110 MILLER ANN ARBOR CITY, MI Not reported 335 Jackson 01/04/2002		
Lower Actual:	Address: City,State,Zip: Secondary Address: BEA Number: District: Date Received: Submitter Name:	110 MILLER ANN ARBOR CITY, MI Not reported 335 Jackson 01/04/2002 Ann Arbor Real Estate Group LLC		
Lower Actual:	Address: City,State,Zip: Secondary Address: BEA Number: District: Date Received:	110 MILLER ANN ARBOR CITY, MI Not reported 335 Jackson 01/04/2002		
Lower Actual:	Address: City,State,Zip: Secondary Address: BEA Number: District: Date Received: Submitter Name: Petition Determination: Petition Disclosure: Category:	110 MILLER ANN ARBOR CITY, MI Not reported 335 Jackson 01/04/2002 Ann Arbor Real Estate Group LLC Affirmed 1 N		
Lower Actual:	Address: City,State,Zip: Secondary Address: BEA Number: District: Date Received: Submitter Name: Petition Determination: Petition Disclosure: Category: Determination 20107A:	110 MILLER ANN ARBOR CITY, MI Not reported 335 Jackson 01/04/2002 Ann Arbor Real Estate Group LLC Affirmed 1 N Affirmed		
Lower Actual:	Address: City,State,Zip: Secondary Address: BEA Number: District: Date Received: Submitter Name: Petition Determination: Petition Disclosure: Category: Determination 20107A: Reviewer:	110 MILLER ANN ARBOR CITY, MI Not reported 335 Jackson 01/04/2002 Ann Arbor Real Estate Group LLC Affirmed 1 N Affirmed katkov		
Lower Actual:	Address: City,State,Zip: Secondary Address: BEA Number: District: Date Received: Submitter Name: Petition Determination: Petition Disclosure: Category: Determination 20107A: Reviewer: Division Assigned:	110 MILLER ANN ARBOR CITY, MI Not reported 335 Jackson 01/04/2002 Ann Arbor Real Estate Group LLC Affirmed 1 N Affirmed katkov ERD		
Lower Actual:	Address: City,State,Zip: Secondary Address: BEA Number: District: Date Received: Submitter Name: Petition Determination: Petition Disclosure: Category: Determination 20107A: Reviewer:	110 MILLER ANN ARBOR CITY, MI Not reported 335 Jackson 01/04/2002 Ann Arbor Real Estate Group LLC Affirmed 1 N Affirmed katkov		
Lower Actual:	Address: City,State,Zip: Secondary Address: BEA Number: District: Date Received: Submitter Name: Petition Determination: Petition Disclosure: Category: Determination 20107A: Reviewer: Division Assigned: Location ID:	110 MILLER ANN ARBOR CITY, MI Not reported 335 Jackson 01/04/2002 Ann Arbor Real Estate Group LLC Affirmed 1 N Affirmed katkov ERD Not reported		

Map ID Direction		MAP FINDINGS		
Distance Elevation	Site		Database(s)	EDR ID Numbe EPA ID Numbe
	(Continued)			S108084201
	Workflow Status:	Not reported		
	Date Submitted:	Not reported		
	Date Completed:	Not reported		
	Township:	Not reported		
	Work Unit: Comments:	Not reported Not reported		
	Organization:	Not reported		
	Contact:	Not reported		
	Contact Type:	Not reported		
AC121 NW /4-1/2).373 mi.	206 210 MILLER AVENUE & 307 309 206 210 MILLER AVENUE ANN ARBOR, MI 48103	NORTH ASHLEY STREE	BEA	S127499119 N/A
972 ft.	Site 4 of 4 in cluster AC			
Relative:	BEA:			
.ower	Name:	206 210 MILLER AVENUE & 307 309 NORT	H ASHLEY STR	REET
ctual:	Address: City,State,Zip:	206 210 MILLER AVENUE ANN ARBOR, MI 48103		
11 ft.	Secondary Address:	Not reported		
	BEA Number:	Not reported		
	District:	Not reported		
	Date Received:	12/26/2017		
	Submitter Name:	Not reported		
	Petition Determination:	Not reported		
	Petition Disclosure:	Not reported		
	Category:	Not reported		
	Determination 20107A:	Not reported		
	Reviewer:	Not reported		
	Division Assigned:	Not reported		
	Location ID: Submittal Type:	81000711 Baseline Environmental Assessment		
	Submittal Number:	B201701614JK		
	Approval Status:	RRD Received		
	Workflow Status:	Submitted		
	Date Submitted:	2018-01-05 10:58:28		
	Date Completed:	Not reported		
	Township:	Not reported		
	Work Unit:	Jackson		
	Comments:	CONTENT MANAGER		
	Organization:	Huron Contracting, LLC		
	Contact:	Joseph Hunter		
	Contact Type:	Submitter Contact		
D122			BEA	S112241405

NNW 391 AND 401 MILLER ROAD 1/4-1/2 ANN ARBOR CITY, MI 48104 0.382 mi. 2015 ft.

Site 1 of 4 in cluster AD

Relative:

Relative: Lower	BEA: Name:	
Actual: 799 ft.	Address: City,State,Zip: Secondary Address:	

Not reported 391 AND 401 MILLER ROAD ANN ARBOR CITY, MI 48104 Not reported

N/A

Map ID Direction Distance Elevation Site

Database(s)

INVENTORY

EDR ID Number EPA ID Number

S112241405

(Continued)

BEA Number: District: Date Received: Submitter Name: Petition Determination: Petition Disclosure: Category: Determination 20107A: Reviewer: **Division Assigned:** Location ID: Submittal Type: Submittal Number: Approval Status: Workflow Status: Date Submitted: Date Completed: Township: Work Unit: Comments: Organization: Contact: Contact Type:

1191 Jackson 08/24/2012 **Trenton Corporation** No Request 0 Not reported No Request hisket RD Not reported Not reported

AD123 NNW

0.382 mi.

391 AND 401 MILLER ROAD

1/4-1/2 WASHTENAW (County), MI 48104

2015 ft. Site 2 of 4 in cluster AD

Relative: Lower	INVENTORY: Name:	Not reported
Actual: 799 ft.	Address: City,State,Zip: Bea Number: Township: District: Data Source: Latitude: Longitude:	391 AND 401 MILLER ROAD MI 48104 201201191JK Ann Arbor City Jackson BEA Not reported Not reported

AD124 391 AND 401 MILLER ROAD NNW 391 AND 401 MILLER ROAD 1/4-1/2 WASHTENAW (County), MI 48104

0.382 mi.					
2015 ft.	Site 3 of 4 in cluster AD				
Relative:	BEA:				
Lower	Name:	391 AND 401 MILLER ROAD			
Actual:	Address:	391 AND 401 MILLER ROAD			
799 ft.	City,State,Zip:	MI 48104			
	Secondary Address:	Not reported			
	BEA Number:	Not reported			
	District:	Not reported			
	Date Received:	08/24/2012			
	Submitter Name:	Not reported			

BEA S127499834 N/A

S114025915

N/A

Not reported Not reported

Not reported

Not reported

Not reported Not reported

B201201191JK

RRD Received

2012-08-28 10:29:32

Trenton Corporation

Christie L. Santiago

Submitter Contact

Baseline Environmental Assessment

Category B1 REVIEW CONCLUSION: BEA identifies a new concern, in whole

or in part, and assessment of the available information indicates no

imminent, ongoing or evident future significant risk exists.

81000776

Submitted

Jackson

Not reported

Ann Arbor City

Database(s)

EDR ID Number **EPA ID Number**

Petition Determination: Petition Disclosure: Category: Determination 20107A: Reviewer: **Division Assigned:** Location ID: Submittal Type: Submittal Number: Approval Status: Workflow Status: Date Submitted: Date Completed: Township: Work Unit: Comments:

Organization: Contact: Contact Type:

125 South

127 ADAMS AVE 1/4-1/2 ANN ARBOR CITY, MI 0.386 mi.

Relative: Lower Actual: 822 ft.

2040 ft.

BEA: Name: Address: City,State,Zip: Secondary Address: BEA Number: District: Date Received: Submitter Name: Petition Determination: Petition Disclosure: Category: Determination 20107A: Reviewer: **Division Assigned:** Location ID: Submittal Type: Submittal Number: Approval Status: Workflow Status: Date Submitted: Date Completed: Township: Work Unit: Comments: Organization: Contact: Contact Type:

Not reported 127 ADAMS AVE ANN ARBOR CITY, MI Not reported 752 Jackson 06/28/2006 **Global Ventures LLC** No Request 0 Ν No Request katkov ERD Not reported Not reported

S108084204 BEA

N/A

Database(s)

AE126 NNE 1/4-1/2 0.391 mi. 2067 ft.	DE LONG BBQ PIT 314 DETROIT ST ANN ARBOR, MI 48104 Site 1 of 2 in cluster AE		LUST UST AUL INVENTORY BEA	U003790732 N/A
Relative:			WDS	
Lower	LUST:			
Actual:	Name:			
833 ft.	Address: City,State,Zip:	314 DETROIT ST ANN ARBOR, MI 48104-		
	Facility ID:	00040666		
	Source:	STATE OF MICHIGAN		
	Owner Name:	MavCorporation		
	Owner Address:	Not reported		
	Owner City,St,Zip:	UNKNOWN, MI		
	Owner Contact:	Not reported		
	Owner Phone:	Not reported USA		
	Country: District:	Jackson		
	Site Name:	De Long Bbq Pit		
	Latitude:	42.28385		
	Longitude:	-83.74625		
	Date of Collection:	10/05/2004		
	Method of Collection:	Address Matching-House Number		
	Accuracy: Accuracy Value Unit:	100 FEET		
	Horizontal Data:	NAD83		
	Point Line Area:	POINT		
	Desc Category:	Plant Entrance (Freight)		
	Regulatory Program:	Not reported		
	Risk Condition:	Not reported		
	Project Manager:	Not reported		
	Senate District: House District:	Not reported		
	US Congressional District:	Not reported		
		Notreported		
	Leak Number:	C-0160-01		
	Release Date:	03/14/2001		
	Substance Released:	Other		
	Release Status:			
	Release Closed Date:	08/07/2001		
	UST:			
	Name:			
	Address: City,State,Zip:	314 DETROIT ST ANN ARBOR 48104-1116		
	Facility Type:	CLOSED		
	Facility ID:	00040666		
	Owner Name:	MAV CORPORATION		
	Owner Address:	484 DEER STREET		
	Owner City:	PLYMOUTH		
	Owner State:	MI		
	Owner Zip:	48170		
	Owner Contact:	Not reported		
	Owner Phone:	7349306700		
	Contact: Contact Phone:	ROB ALDRICH (734) 930-6700		
	Date of Collection:	(734) 930-6700 10/05/2004		
	Accuracy:	100		
	noouraoy.	100		

Database(s)

EDR ID Number EPA ID Number

DE LONG BBQ PIT (Continued)

Horizontal Datum: Accuracy Value Unit: Source: Point Line Area: Desc Category: Method of Collection: District: Tank ID: Capacity: Tank Status: Substance: Install Date: Remove Date: Tank Number: Tank Details Compartments: Tank Release Detection: Pipe Release Detection: **Piping Material:** Piping Type: Tank Construction: Impressed Device: Latitude: Longitude: Name: Address: City,State,Zip: Facility Type: Facility ID: **Owner Name:** Owner Address: Owner City: **Owner State:** Owner Zip: **Owner Contact:** Owner Phone: Contact: Contact Phone: Date of Collection: Accuracy: Horizontal Datum: Accuracy Value Unit: Source: Point Line Area: Desc Category: Method of Collection: District: Tank ID: Capacity: Tank Status: Substance: Install Date: Remove Date: Tank Number: Tank Details Compartments: Tank Release Detection: Pipe Release Detection:

NAD83 FEET STATE OF MICHIGAN POINT Plant Entrance (Freight) Address Matching-House Number Region 2 - Jackson District Office 4 1500 Closed in Ground Gasoline Not reported 06/16/2002 Not reported 42.28385 -83.74625 DE LONG BBQ PIT 314 DETROIT ST ANN ARBOR 48104-1116 CLOSED 00040666 MAV CORPORATION **484 DEER STREET** PLYMOUTH MI 48170 Not reported 7349306700 **ROB ALDRICH** (734) 930-6700 10/05/2004 100 NAD83 FEET STATE OF MICHIGAN POINT Plant Entrance (Freight) Address Matching-House Number Region 2 - Jackson District Office 3 10000 Removed from Ground Gasoline Not reported 05/21/2001 Not reported Not reported Not reported Not reported

Database(s)

EDR ID Number EPA ID Number

DE LONG BBQ PIT (Continued)

Piping Material: Not reported Not reported Piping Type: Tank Construction: Not reported Impressed Device: Not reported Latitude: Longitude: Name: Address: City,State,Zip: Facility Type: Facility ID: Owner Name: Owner Address: Owner City: Owner State: MI Owner Zip: Owner Contact: Owner Phone: Contact: Contact Phone: Date of Collection: Accuracy: 100 Horizontal Datum: Accuracy Value Unit: Source: Point Line Area: Desc Category: Method of Collection: District: Tank ID: 2 Capacity: Tank Status: Substance: Install Date: Remove Date: Tank Number: Tank Details Compartments: Tank Release Detection: Pipe Release Detection: Piping Material: Piping Type: Tank Construction: Impressed Device: Latitude: Longitude: Name: Address: City,State,Zip: Facility Type: Facility ID: **Owner Name:** Owner Address: Owner City: **Owner State:** MI Owner Zip:

42.28385 -83.74625 DE LONG BBQ PIT 314 DETROIT ST ANN ARBOR 48104-1116 CLOSED 00040666 MAV CORPORATION **484 DEER STREET** PLYMOUTH 48170 Not reported 7349306700 **ROB ALDRICH** (734) 930-6700 10/05/2004 NAD83 FEET STATE OF MICHIGAN POINT Plant Entrance (Freight) Address Matching-House Number Region 2 - Jackson District Office 1500 Removed from Ground Gasoline Not reported 05/21/2001 Not reported 42.28385 -83.74625 DE LONG BBQ PIT 314 DETROIT ST ANN ARBOR 48104-1116 CLOSED 00040666 MAV CORPORATION **484 DEER STREET** PLYMOUTH 48170

Not reported 7349306700

ROB ALDRICH

(734) 930-6700

STATE OF MICHIGAN

Plant Entrance (Freight)

Removed from Ground

Address Matching-House Number

Region 2 - Jackson District Office

10/05/2004

100 NAD83

FEET

POINT

1500

Gasoline

Not reported

Not reported

Not reported

Not reported Not reported

Not reported Not reported

Not reported

Not reported

42.28385

-83.74625

05/21/2001

Database(s)

EDR ID Number EPA ID Number

DE LONG BBQ PIT (Continued)

Owner Contact: Owner Phone: Contact: Contact Phone: Date of Collection: Accuracy Horizontal Datum: Accuracy Value Unit: Source: Point Line Area: Desc Category: Method of Collection: District: Tank ID: Capacity: Tank Status: Substance: Install Date: Remove Date: Tank Number: Tank Details Compartments: Tank Release Detection: Pipe Release Detection: **Piping Material:** Piping Type: Tank Construction: Impressed Device: Latitude: Longitude:

AUL:

Name: DELONG BBQ PIT Address: 314 DETROIT STREET ANN ARBOR CITY, MI 48104 City,State,Zip: Status: Recorded Site Name: Not reported Property: Delong BBQ Pit Land Use Restriction Type: NCA Part 213 Program Type: Program Support Assigned User: Nicholas Swartz Program Support Assigned Date: 05/15/2009 Legal Description Of Property: Not reported Based On The Deq Ref #: 12121304282 MDEQ Reference Number: NCA-RRD-213-04-282 Property Or Description Restricted Area: DeLong BBQ Pit Lead Division: STD File Name Of Hyperlinked Legal Doc: U:\\KERMIT\\12121304282.pdf Mapped Polygons Area In Acres: 5.38000000000001E-2 Mapped Polygons Area In Square Miles: 0.0001 Date Data Entry Started: 05/15/2009 Date Data Entry Finished: 05/15/2009 Individual Or Staff Assoc With The Mapping: Nicholas Swartz Program Used To Map Restricted Features: ArcInfo 9.3 and IcoMap 4.2 Date Legal Paperwork Stamped/Filed/Register Of Deeds: 07/23/2001 Commercial I Land Use Restriction: 0 Commercial li Land Use Restriction: 0 Commercial Iii Land Use Restriction: 1

Map ID Direction Distance Elevation Site

Database(s)

EDR ID Number EPA ID Number

U003790732

DE LONG BBQ PIT (Continued)

	,	
Commercial Iv La	and Use Restriction:	0
Industrial Land U	Jse Restriction:	0
Residential Land	Use Restriction:	0
Recreational Lar	nd Use Restriction:	0
Multiple Land-Us	se Restrictions:	0
Site Specific Res	strictions:	0
Groundwater Co	nsumption Restrictions:	0
Groundwater Co	ntact Restrictions:	0
Special Well Cor	nstruction Requirements:	0
Special Building	Restrictions:	0
Excavation And	Soil Movement Restrictions:	0
Soil Movement R	Requirements:	0
There Is A Restri	iction On All Construction:	0
Monitoring Well I	Protected, No Tampering Or Removal:	0
There Is An Expo	osure Barrier In Place:	0
There Is A Health	h And Safety Plan:	0
There Is A Perma	anent Marker On The Site:	0
Comment:	Request receive	ed on 7/16/2004. 6/26/08, C&E Section received corrected
	copies. 8/13/20	08, Linda scanned for plotting and linking.
Map Comments:	Property polygo	n is NOT mapped in KERMIT as of 10/09/2008. LUR is
	mapped in KER	MIT as of 20090515 - Nick Swartz
INVENTORY:		
Name:	DE LONG BBQ PIT	
Address:	314 DETROIT ST	
City,State,Zip:	ANN ARBOR, MI 48104	
Bea Number:	Not reported	
Township:	Not reported	
District:	Jackson	
Data Source:	Part 213	
Latitude:	42.28385	
Longitude:	-83.74625	
0		
BEA:		
Name:	Not reported	
Addrose:		

Address: City,State,Zip: Secondary Address: BEA Number: District: Date Received: Submitter Name: Petition Determination: Petition Disclosure: Category: Determination 20107A: Reviewer: Division Assigned: Location ID: Submittal Type: Submittal Number: Approval Status: Workflow Status: Date Submitted: Date Completed: Township:

314 DETROIT ST ANN ARBOR CITY, MI 48104 Not reported 279 Jackson 03/07/2001 MAV Development Company Denied 1 Ν No Request massonp STD Not reported Not reported

Not reported Not reported

Not reported

Not reported

Not reported

Not reported

Not reported Not reported

03/07/2001

Not reported Not reported

Not reported

Not reported

Not reported

Not reported

Not reported

P200100279JK

RRD Received

2004-01-31 07:29:04

MAV Development Company

Baseline Environmental Assessment

00040666

Submitted

Ann Arbor

Rob Adrich

Submitter Contact

Jackson Not reported

Not reported

DE LONG BBQ PIT

ANN ARBOR, MI 48104

314 DETROIT ST

Database(s)

EDR ID Number **EPA ID Number**

DE LONG BBQ PIT (Continued)

Work Unit:

Comments: Organization: Contact: Contact Type: Name: Address: City,State,Zip: Secondary Address: BEA Number: District: Date Received: Submitter Name: Petition Determination: Petition Disclosure: Category: Determination 20107A: Reviewer: **Division Assigned:** Location ID: Submittal Type: Submittal Number: Approval Status: Workflow Status: Date Submitted: Date Completed: Township: Work Unit: Comments: Organization: Contact: Contact Type:

WDS:

Name: Address: City,State,Zip: Site Id: WMD Id: Site Specific Name: Mailing Address: Mailing City/State/Zip: Mailing County:

M A V DEVELOPMENT CO 314 DETROIT ST ANN ARBOR, MI 48104 MIK219723194 463439 M A V DEVELOPMENT CO 314 DETROIT ST 48104 WASHTENAW

AE127

NNE **314 DETROIT ST** WASHTENAW (County), MI 48104 1/4-1/2 0.391 mi. 2067 ft. Site 2 of 2 in cluster AE INVENTORY: **Relative:** L Α 8

ower	Name:	Not reported
Actual:	Address:	314 DETROIT ST
33 ft.	City,State,Zip:	MI 48104
	Bea Number:	200100279JK
	Township:	Ann Arbor City

INVENTORY S114025155 N/A

Database(s)

EDR ID Number EPA ID Number

	(Continued)					S114025155
	District: Data Source: Latitude: Longitude:	Jackson BEA Not repor Not repor				
AD128 NNW 1/4-1/2 0.425 mi. 2246 ft.	BILL MUNCYS SERV 423 MILLER AVE ANN ARBOR, MI 481 Site 4 of 4 in cluster /	03		INVEN	LUST UST AUL ITORY WDS	U001148462 N/A
2246 ft. Relative: Lower Actual: 798 ft.	LUST: Name: Address: City,State,Zip: Facility ID: Source: Owner Name: Owner Address: Owner City,St,Zij Owner Contact: Owner Phone: Country: District: Site Name: Latitude: Longitude: Date of Collection Method of Collect Accuracy: Accuracy Value I Horizontal Data: Point Line Area: Desc Category: Regulatory Progr Risk Condition: Project Manager: Senate District: House District: US Congressiona Leak Number: Release Date: Substance Relea Release Status: Release Closed I UST: Name: Address: City,State,Zip: Facility Type: Facility Type: Facility Type:	p: n: ttion: Unit: ram: : al District: ased:	BILL MUNCYS SERVICE 423 MILLER AVE ANN ARBOR, MI 48103- 00037093 STATE OF MICHIGAN BillMuncys Serv Not reported UNKNOWN, MI Not reported USA Jackson Bill Muncys Service 42.28363 -83.75263 01/11/2001 Address Matching-House Number 100 FEET NAD83 POINT Plant Entrance (Freight) Not reported Not		WDS	
	Owner Name: Owner Address: Owner City: Owner State: Owner Zin:		BILL MUNCYS SERV 423 MILLER AVE ANN ARBOR MI 48103-3339			

48103-3339

Owner Zip:

Not reported 7349940873

WM E MUNCY

(734) 994-0873 01/11/2001

STATE OF MICHIGAN

Plant Entrance (Freight)

Closed in Ground

Address Matching-House Number

Region 2 - Jackson District Office

100

NAD83

FEET

POINT

Used Oil

Not reported 01/25/1999

Not reported

Not reported

Not reported

Not reported Not reported

Not reported

Not reported

Not reported 42.28363

-83.75263

1 500 Database(s)

EDR ID Number EPA ID Number

BILL MUNCYS SERVICE (Continued)

Owner Contact: Owner Phone: Contact: Contact Phone: Date of Collection: Accuracy: Horizontal Datum: Accuracy Value Unit: Source: Point Line Area: Desc Category: Method of Collection: District: Tank ID: Capacity: Tank Status: Substance: Install Date: Remove Date: Tank Number: Tank Details Compartments: Tank Release Detection: Pipe Release Detection: **Piping Material:** Piping Type: Tank Construction: Impressed Device: Latitude: Longitude:

AUL:

ι	JL:	
	Name:	BILL MUNCYS SERVICE
	Address:	423 MILLER AVENUE
	City,State,Zip:	ANN ARBOR CITY, MI 48103
	Status:	Recorded
	Site Name:	Not reported
	Property:	423 Miller Ave., Ann Arbor
	Land Use Restriction Type:	RC
	Program Type:	Part 213
	Program Support Assigned User:	Nicholas Swartz
	Program Support Assigned Date:	05/13/2009
	Legal Description Of Property:	Migrated
	Based On The Deq Ref #:	11121305057
	MDEQ Reference Number:	RC-RRD-213-05-057
	Property Or Description Restricted Area:	Bill Muncy's Service
	Lead Division:	STD
	File Name Of Hyperlinked Legal Doc:	U:\\KERMIT\\11121305057.pdf
	Mapped Polygons Area In Acres:	0.2177
	Mapped Polygons Area In Square Miles:	0.0003
	Date Data Entry Started:	05/13/2009
	Date Data Entry Finished:	05/13/2009
	Individual Or Staff Assoc With The Mapping:	Nicholas Swartz
	Program Used To Map Restricted Features:	ArcInfo 9.3 and IcoMap 4.2
	Date Legal Paperwork Stamped/Filed/Register Of Deeds:	11/10/1999
	Commercial I Land Use Restriction:	0
	Commercial li Land Use Restriction:	0
	Commercial lii Land Use Restriction:	0

Database(s)

EDR ID Number EPA ID Number

U001148462

BILL MUNCYS SERVICE (Continued)

Commercial Iv Land Use Restriction:		0
Industrial Land Use Restriction:		0
Residential Land Use Restriction:		0
Recreational Land Use Restriction:		0
Multiple Land-Use Restrictions:		0
Site Specific Restrictions:		1
Groundwater Consumption Restrictions		1
Groundwater Contact Restrictions:		0
Special Well Construction Requirements	3:	0
Special Building Restrictions:		0
Excavation And Soil Movement Restrict	ions:	1
Soil Movement Requirements:		0
There Is A Restriction On All Construction	on:	0
Monitoring Well Protected, No Tamperir	ig Or Removal:	0
There Is An Exposure Barrier In Place:		0
There Is A Health And Safety Plan:		1
There Is A Permanent Marker On The S	ite:	0
Comment:	Request received	d on 6/15/2005.
Map Comments:	Property polygon	is NOT mapped in KERMIT as of 10/10/2008. LUR is
	mapped in KERM	/IT as of 20090513 - Nick Swartz

INVENTORY:

Name:	BILL MUNCYS SERVICE
Address:	423 MILLER AVE
City,State,Zip:	ANN ARBOR, MI 48103
Bea Number:	Not reported
Township:	Not reported
District:	Jackson
Data Source:	Part 213
Latitude:	42.28363
Longitude:	-83.75264

WDS:

Name:	BILL MUNCY SERVICE
Address:	423 MILLER AVE
City,State,Zip:	ANN ARBOR, MI 48103
Site Id:	MIG000010499
WMD Id:	457070
Site Specific Name:	BILL MUNCY SERVICE
Mailing Address:	423 MILLER AVE
Mailing City/State/Zip:	48103
Mailing County:	WASHTENAW

129	BUHR BUILDING
South	200 HILL ST
1/4-1/2	ANN ARBOR, MI 48104
0.442 mi.	
2333 ft.	

LUST:

Relative:

Lower	Name:	BUHR BUILDING
Actual:	Address:	200 HILL ST
824 ft.	City,State,Zip:	ANN ARBOR, MI 48104-
	Facility ID:	00035710
	Source:	STATE OF MICHIGAN
	Owner Name:	TheRegents of the University of Michig
	Owner Address:	Not reported

LUST	U000715340
UST	N/A
INVENTORY	

Database(s)

EDR ID Number EPA ID Number

BUHR BUILDING (Continued)

UST:

Owner City, St, Zip: UNKNOWN, MI Not reported **Owner Contact:** Owner Phone: Not reported Country: USA District: Jackson U Of M Buhr Building Site Name: Latitude: 42.27155 Longitude: -83.74733 Date of Collection: 01/11/2001 Method of Collection: Address Matching-House Number Accuracy: 100 Accuracy Value Unit: FEET Horizontal Data: NAD83 Point Line Area: POINT Desc Category: Plant Entrance (Freight) Regulatory Program: Not reported **Risk Condition:** Not reported Project Manager: Not reported Senate District: Not reported House District: Not reported US Congressional District: Not reported Leak Number: C-1018-94 Release Date: 09/14/1994 Substance Released: Other Release Status: Open Release Closed Date: Not reported C-2623-91 Leak Number: 12/13/1991 Release Date: Substance Released: Unknown Release Status: Closed Release Closed Date: 08/23/1994 **BUHR BUILDING** Name: Address: 200 HILL ST City,State,Zip: ANN ARBOR 48104-3297 Facility Type: CLOSED Facility ID: 00035710 Owner Name: THE REGENTS OF THE UNIVERSITY OF MICHIGAN Owner Address: 1239 KIPKE DR OSEH DEPT Owner City: ANN ARBOR Owner State: MI Owner Zip: 48109 **Owner Contact:** Not reported Owner Phone: 7347635267 Contact: TERRANCE G ALEXANDER Contact Phone: (734) 936-1920 01/11/2001 Date of Collection: Accuracy: 100 Horizontal Datum: NAD83 Accuracy Value Unit: FEET STATE OF MICHIGAN Source: Point Line Area: POINT Desc Category: Plant Entrance (Freight) Method of Collection: Address Matching-House Number Region 2 - Jackson District Office District:

Database(s)

EDR ID Number EPA ID Number

BUHR BUILDING (Continued)

Tank ID: 2 2000 Capacity: Tank Status: Removed from Ground Substance: Used Oil Install Date: Not reported 09/14/1994 Remove Date: Not reported Tank Number: Tank Details Compartments: Not reported Tank Release Detection: Not reported Pipe Release Detection: Not reported Piping Material: Not reported Not reported Piping Type: Not reported Tank Construction: Impressed Device: Not reported 42.27155 Latitude: Longitude: -83.74733 **BUHR BUILDING** Name: Address: 200 HILL ST ANN ARBOR 48104-3297 City,State,Zip: Facility Type: CLOSED Facility ID: 00035710 Owner Name: THE REGENTS OF THE UNIVERSITY OF MICHIGAN Owner Address: 1239 KIPKE DR OSEH DEPT Owner City: ANN ARBOR **Owner State:** MI Owner Zip: 48109 **Owner Contact:** Not reported Owner Phone: 7347635267 TERRANCE G ALEXANDER Contact: (734) 936-1920 Contact Phone: 01/11/2001 Date of Collection: Accuracy: 100 Horizontal Datum: NAD83 Accuracy Value Unit: FEET STATE OF MICHIGAN Source: Point Line Area: POINT Desc Category: Plant Entrance (Freight) Method of Collection: Address Matching-House Number Region 2 - Jackson District Office District: Tank ID: 1 Capacity: 6000 Tank Status: Removed from Ground Other(HYDRAULIC/OIL) Substance: Not reported Install Date: 01/23/1992 Remove Date: Tank Number: Not reported Tank Details Compartments: Not reported Tank Release Detection: Not reported Pipe Release Detection: Not reported Not reported **Piping Material:** Piping Type: Not reported Tank Construction: Not reported Impressed Device: Not reported Latitude: 42.27155 Longitude: -83.74733

Database(s)

EDR ID Number EPA ID Number

BUHR BUILDING (Continued)

INVENTORY:

Name:	BUHR BUILDING
Address:	200 HILL ST
City,State,Zip:	ANN ARBOR, MI 48104
Bea Number:	Not reported
Township:	Not reported
District:	Jackson
Data Source:	Part 213
Latitude:	42.27155
Longitude:	-83.74734

130 North 1/4-1/2 0.464 mi. 2449 ft.	BEAKES STREET SERVICE ST 101 BEAKES ST ANN ARBOR, MI 48104	TATION	LUST UST	U00026612 N/A
Relative: Lower Actual: 812 ft.	LUST: Name: Address: City,State,Zip: Facility ID: Source: Owner Name: Owner Address: Owner Contact: Owner Contact: Owner Phone: Country: District: Site Name: Latitude: Longitude: Date of Collection: Method of Collection: Accuracy: Accuracy Value Unit: Horizontal Data: Point Line Area: Desc Category: Regulatory Program: Risk Condition: Project Manager: Senate District: House District: US Congressional District: Leak Number: Release Date: Substance Released: Release Status: Release Closed Date: UST: Name: Address: City,State,Zip: Facility Type:	BEAKES STREET SERVICE STATION 101 BEAKES ST ANN ARBOR, MI 48104- 00010245 STATE OF MICHIGAN Cityof Ann Arbor Not reported UNKNOWN, MI Not reported USA Jackson Beakes St 42.28506 -83.74831 01/11/2001 Address Matching-House Number 100 FEET NAD83 POINT Plant Entrance (Freight) Not reported Not reported Second BEAKES STREET SERVICE STATION 101 BEAKES ST ANN ARBOR 48104-1009 CLOSED		

U000715340

22

Database(s)

EDR ID Number EPA ID Number

BEAKES STREET SERVICE STATION (Continued)

Facility ID: Owner Name: Owner Address: Owner City: **Owner State:** Owner Zip: Owner Contact: Owner Phone: Contact: Contact Phone: Date of Collection: Accuracy: Horizontal Datum: Accuracy Value Unit: Source: Point Line Area: Desc Category: Method of Collection: District: Tank ID: Capacity: Tank Status: Substance: Install Date: Remove Date: Tank Number: Tank Details Compartments: Tank Release Detection: Pipe Release Detection: **Piping Material:** Piping Type: Tank Construction: Impressed Device: Latitude: Longitude: Name: Address: City,State,Zip: Facility Type: Facility ID: Owner Name: Owner Address: Owner City: **Owner State:** Owner Zip: **Owner Contact:** Owner Phone: Contact: Contact Phone: Date of Collection: Accuracy: Horizontal Datum: Accuracy Value Unit: Source:

Point Line Area:

Desc Category:

00010245 CITY OF ANN ARBOR PO BOX 8647 100 N FIFTH AVE ANN ARBOR MI 48107 Not reported 7347946000 DANIEL J. CULLEN (734) 994-6696 01/11/2001 100 NAD83 FEET STATE OF MICHIGAN POINT Plant Entrance (Freight) Address Matching-House Number Region 2 - Jackson District Office 5 2000 Removed from Ground Used Oil 04/11/1956 09/27/1989 Not reported 42.28506 -83.74831 BEAKES STREET SERVICE STATION 101 BEAKES ST ANN ARBOR 48104-1009 CLOSED 00010245 CITY OF ANN ARBOR PO BOX 8647 100 N FIFTH AVE ANN ARBOR MI 48107 Not reported 7347946000 DANIEL J. CULLEN (734) 994-6696 01/11/2001 100 NAD83 FEET STATE OF MICHIGAN POINT Plant Entrance (Freight)

Database(s)

EDR ID Number EPA ID Number

BEAKES STREET SERVICE STATION (Continued)

Method of Collection: Address Matching-House Number Region 2 - Jackson District Office District: Tank ID: 4 Capacity: 500 Removed from Ground Tank Status: Other(FUEL OIL) Substance: 04/11/1956 Install Date: 09/27/1989 Remove Date: Tank Number: Not reported Tank Details Compartments: Not reported Tank Release Detection: Not reported Not reported Pipe Release Detection: Not reported Piping Material: Piping Type: Not reported Tank Construction: Not reported Not reported Impressed Device: Latitude: 42.28506 -83.74831 Longitude: BEAKES STREET SERVICE STATION Name: Address: 101 BEAKES ST City,State,Zip: ANN ARBOR 48104-1009 Facility Type: CLOSED Facility ID: 00010245 CITY OF ANN ARBOR Owner Name: Owner Address: PO BOX 8647 100 N FIFTH AVE Owner City: ANN ARBOR **Owner State:** MI Owner Zip: 48107 **Owner Contact:** Not reported Owner Phone: 7347946000 Contact: DANIEL J. CULLEN Contact Phone: (734) 994-6696 Date of Collection: 01/11/2001 100 Accuracy: Horizontal Datum: NAD83 Accuracy Value Unit: FEET STATE OF MICHIGAN Source: Point Line Area: POINT Desc Category: Plant Entrance (Freight) Method of Collection: Address Matching-House Number District: Region 2 - Jackson District Office Tank ID: 3 3000 Capacity: Tank Status: Removed from Ground Substance: Gasoline Install Date: 04/11/1956 Remove Date: 09/27/1989 Tank Number: Not reported Tank Details Compartments: Not reported Tank Release Detection: Not reported Pipe Release Detection: Not reported Piping Material: Not reported Piping Type: Not reported Tank Construction: Not reported Impressed Device: Not reported Latitude: 42.28506

Database(s)

EDR ID Number EPA ID Number

BEAKES STREET SERVICE STATION (Continued)

Longitude: Name: Address: City,State,Zip: Facility Type: Facility ID: Owner Name: Owner Address: Owner City: **Owner State:** Owner Zip: **Owner Contact:** Owner Phone: Contact: Contact Phone: Date of Collection: Accuracy: Horizontal Datum: Accuracy Value Unit: Source: Point Line Area: Desc Category: Method of Collection: District: Tank ID: Capacity: Tank Status: Substance: Install Date: Remove Date: Tank Number: Tank Details Compartments: Tank Release Detection: Pipe Release Detection: Piping Material: Piping Type: Tank Construction: Impressed Device: Latitude: Longitude: Name: Address: City,State,Zip: Facility Type: Facility ID: **Owner Name:** Owner Address: Owner City: **Owner State:** Owner Zip: **Owner Contact:** Owner Phone:

Contact:

Contact Phone:

Date of Collection:

-83.74831 BEAKES STREET SERVICE STATION 101 BEAKES ST ANN ARBOR 48104-1009 CLOSED 00010245 CITY OF ANN ARBOR PO BOX 8647 100 N FIFTH AVE ANN ARBOR MI 48107 Not reported 7347946000 DANIEL J. CULLEN (734) 994-6696 01/11/2001 100 NAD83 FEET STATE OF MICHIGAN POINT Plant Entrance (Freight) Address Matching-House Number Region 2 - Jackson District Office 2 4000 Removed from Ground Gasoline 04/11/1956 09/27/1989 Not reported 42.28506 -83.74831 BEAKES STREET SERVICE STATION 101 BEAKES ST ANN ARBOR 48104-1009 CLOSED 00010245 CITY OF ANN ARBOR PO BOX 8647 100 N FIFTH AVE ANN ARBOR MI 48107 Not reported 7347946000 DANIEL J. CULLEN (734) 994-6696 01/11/2001

Database(s)

EDR ID Number **EPA ID Number**

BEAKES STREET SERVICE STATION (Continued)

Accuracy: Horizontal Datum: Accuracy Value Unit: Source: Point Line Area: Desc Category: Method of Collection: District: Tank ID: 1 Capacity: Tank Status: Substance: Install Date: Remove Date: Tank Number: Tank Details Compartments: Tank Release Detection: Pipe Release Detection: **Piping Material:** Piping Type: Tank Construction: Impressed Device: Latitude: Longitude:

100 NAD83 FEET STATE OF MICHIGAN POINT Plant Entrance (Freight) Address Matching-House Number Region 2 - Jackson District Office 2000 Removed from Ground Gasoline 04/11/1956 09/27/1989 Not reported 42.28506 -83.74831

U000266122

FUDS 1024900377 N/A

1/2-1 0.601 mi. 3174 ft.

131

East

Relative: Higher

Actual: 880 ft.

FUDS: EPA Region: Installation ID: Congressional District Number: Name: FUDS Number: City: State: County: Object ID: **USACE** Division: **USACE** District: Status: Current Owner: EMS Map Link: Eligibility: Has Projects: NPL Status: Property History:

UNIVERSITY OF MICHIGAN, ANN ARBOR

ANN ARBOR, MI

5 MI59799F835600 12 UNIVERSITY OF MICHIGAN, ANN ARBOR E05MI1171 ANN ARBOR MI WASHTENAW 7241 LRD Louisville District (LRL) Properties without projects Not reported https://fudsportal.usace.army.mil/ems/ems/inventory/map/map?id=57202 Ineligible No Not on the NPL The University of Michigan - Ann Arbor property is approximately 45 acres in size and is located on the campus of the University of Michigan in the City of Ann Arbor, Washtenaw County, Michigan. The property includes two buildings that may have been used for the World War I research, the Dana Building (Natural Resources & Environment, the former Medical Building) and the original part of the Chemistry Building (08). The property is located just south of the intersection of Fletcher Street and North University Avenue, and is geographically located at N 42" 16' 37.9", W 83" 44' 11.2"' within Section 28,

Direction Distance Elevation	Site	۹		Database(s)	EDR ID Number EPA ID Number
	UNIVERSITY OF MICI	HIGAN, ANN	ARBOR (Continued)		1024900377
			Township 2 South, Range 6 East.		
	Project Required Feature Descripti Latitude: Longitude:		No Not reported 42.277222219999999 -83.736388890000001		
AF132 NNE 1/2-1 0.666 mi. 3515 ft.	MICH CON BEAKES BEAKES & SUMMIT S ANN ARBOR, MI 481 Site 1 of 2 in cluster /	6TS 04		PART 201 INVENTORY BEA	S103086285 N/A
Relative:	PART 201:				
Actual: 790 ft.	FART 201: Facility ID: Facility Status: Source: SAM Score: SAM Score Date Township: Range: Section: Quarter: Quarter: Quarter: Quarter: Quarter: Pollutants: INVENTORY: Name: Address: City,State,Zip: Bea Number: Township: District: Data Source: Latitude: Longitude:	MICH CON BEAKES &		Toluene; Hg	
	BEA: Name: Address: City,State,Zip: Secondary Addre BEA Number: District: Date Received: Submitter Name: Petition Determin Petition Disclosu Category: Determination 20 Reviewer: Division Assigned Location ID: Submittal Type: Submittal Numbe Approval Status: Workflow Status:	nation: re: 1107A: d: er:	MICH CON BEAKES ST BEAKES & SUMMIT STS ANN ARBOR, MI 48104 Not reported Not reported 10/25/2000 Not reported Not reported Not reported Not reported Not reported Not reported Not reported Not reported 81000024 Baseline Environmental Assessment B200000264JK RRD Received Submitted		

2004-01-31 07:29:04

Database(s)

EDR ID Number EPA ID Number

MICH CON BEAKES ST (Continued)

Date Submitted:

Date Completed: Township: Work Unit: Comments: Organization: Contact: Contact Type: Name: Address: City,State,Zip: Secondary Address: **BEA Number:** District: Date Received: Submitter Name: Petition Determination: Petition Disclosure: Category: Determination 20107A: Reviewer: **Division Assigned:** Location ID: Submittal Type: Submittal Number: Approval Status: Workflow Status: Date Submitted: Date Completed: Township: Work Unit: Comments: Organization: Contact: Contact Type: Name: Address: City,State,Zip: Secondary Address: BEA Number: District: Date Received: Submitter Name: Petition Determination: Petition Disclosure: Category: Determination 20107A: Reviewer: **Division Assigned:** Location ID: Submittal Type: Submittal Number: Approval Status: Workflow Status: Date Submitted:

Not reported temptownship Jackson Not reported Michael Kessler Michael Kessler Submitter Contact MICH CON BEAKES ST **BEAKES & SUMMIT STS** ANN ARBOR, MI 48104 Not reported Not reported Not reported 10/25/2000 Not reported 81000024 **Baseline Environmental Assessment** B200000265JK **RRD** Received Submitted 2004-01-31 07:29:04 Not reported temptownship Jackson Not reported Mark Pfaff Mark Pfaff Submitter Contact MICH CON BEAKES ST **BEAKES & SUMMIT STS** ANN ARBOR, MI 48104 Not reported Not reported Not reported 07/17/1998 Not reported 81000024 **Baseline Environmental Assessment** B199800142JK **RRD** Received Submitted 2004-01-31 07:29:04

Database(s)

EDR ID Number EPA ID Number

MICH CON BEAKES ST (Continued)

Date Completed: Township: Work Unit: Comments: Organization: Contact: Contact Type:

Determination 20107A:

Reviewer: Division Assigned: Location ID: Submittal Type: Submittal Number: Approval Status: Workflow Status: Date Submitted: Date Completed: Township: Work Unit: Comments:

Organization: Contact: Contact Type:

Name: Address: City,State,Zip: Secondary Address: BEA Number: District: Date Received: Submitter Name: Petition Determination: Petition Disclosure: Category:

inued)		S1030862	85
	Not reported temptownship Jackson Not reported Xcess, Ltd. Tom Stachler Submitter Contact		
	MICH CON BEAKES ST BEAKES & SUMMIT STS ANN ARBOR, MI 48104 Not reported Not reported Submitted 201301272JK RRD Received Submitted 2013-11-18 11:38:41 Not reported temptownship Jackson Category B1 No Associated ID #s identified. REVIEW CONCL identifies a new concern, in whole or in part, and assessment available information indicates no imminent, ongoing or evider significant risk exists. FURTHER ASSESSMENT, NOTIFICAT MITIGATION ACTION TO BE TAKEN: none No other informa Bartlett Street Holdings, LLC Garnet Johnson Submitter Contact	of the nt future TON, AND/	OR

AF133 NNE 1/2-1 0.687 mi. 3627 ft.	CITY GAS WORKS BEAKES STREET ANN ARBOR, MI 48104 Site 2 of 2 in cluster AF	EDR MGP	1008408080 N/A
Relative: Lower	Manufactured Gas Plants:	Alternate Name: ANN ARBOR GAS CO. No additional information available	
Actual: 783 ft.			

Database(s)

EDR ID Number EPA ID Number

134 North 1/2-1	SHEFFIELD PHARMAC 912 N MAIN ST ANN ARBOR, MI 48104		3	PART 201 INVENTORY WDS	S103086312 N/A
0.773 mi. 4081 ft.					
Relative: Lower	PART 201:		04000004		
Actual:	Facility ID: Facility Status:		81000094 Interim Response in progress		
778 ft.	Source: SAM Score:		Not reported 28		
	SAM Score Date: Township:		06/18/2004 02S		
	Range:		06E		
	Section: Quarter:		20 SE		
	Quarter/Quarter:		SE		
	Pollutants:		Benzene; Ethylbenzene; Toluene; Xylenes		
	INVENTORY:				
		912 N MAIN	EEK DRAIN N ST		
	· · · ·	ANN ARBC Not reporte			
		temptownsł			
		Jackson Part 201			
		42.28917			
	Longitude: -	-83.74657			
	WDS:				
	Name: Address:		SHEFFIELD PHARMACEUTICALS 912 N MAIN ST		
	City,State,Zip:		ANN ARBOR, MI 48104		
	Site Id: WMD Id:		MIG000043698 426688		
	Site Specific Name	e:	SHEFFIELD PHARMACEUTICALS		
	Mailing Address: Mailing City/State/2	7in [.]	912 N MAIN ST 48104		
	Mailing County:	шр.	WASHTENAW		
135 North	ANN ARBOR BEARING 815 WILDT ST	6 & MFG C	0	PART 201 INVENTORY	S105768029 N/A
1/2-1	ANN ARBOR, MI 48103	3		BEA	N/A
0.778 mi. 4106 ft.				WDS	
Relative: Lower	PART 201: Facility ID:		81000560		
Actual:	Facility Status:		Evaluation conducted		
809 ft.	Source:		Not reported		
	SAM Score: SAM Score Date:		29 06/02/2005		
	Township:		02S		
	Range:		06E		
	Section:		20 Not reported		
	Quarter: Quarter/Quarter:		Not reported Not reported		
	Pollutants:		Not reported		

Database(s)

EDR ID Number EPA ID Number

ANN ARBOR BEARING & MFG CO (Continued)

INVENTORY:

)3

BEA:

Name: Address: City,State,Zip: Secondary Address: BEA Number: District: Date Received: Submitter Name: Petition Determination: Petition Disclosure: Category: Determination 20107A: Reviewer: **Division Assigned:** Location ID: Submittal Type: Submittal Number: Approval Status: Workflow Status: Date Submitted: Date Completed: Township: Work Unit: Comments: Organization: Contact: Contact Type: Name: Address: City,State,Zip: Secondary Address: BEA Number: District: Date Received: Submitter Name: Petition Determination: Petition Disclosure: Category: Determination 20107A: Reviewer: **Division Assigned:** Location ID: Submittal Type:

Not reported 815 WILDT ST ANN ARBOR CITY, MI 48103 Ann Arbor, MI 295 Jackson 06/07/2001 Wildt LLC Affirmed 1 Ν No Request lipinskl ERD Not reported 815 WILDT ST 815 WILDT ST. ANN ARBOR, MI 48103 Not reported Not reported Not reported 06/07/2001 Not reported 81000560

Baseline Environmental Assessment

Map ID Direction Distance Elevation Site MAP FINDINGS

Database(s)

EDR ID Number EPA ID Number

	ANN ARBOR BEARING & M	FG CO (Continued)	S105768029
	Submittal Number:	P200100295JK	
	Approval Status:	RRD Received	
	Workflow Status:	Submitted	
	Date Submitted:	2004-01-31 07:29:04	
	Date Completed:	Not reported	
	Township:	Ann Arbor City	
	Work Unit:	Jackson	
	Comments:	Not reported	
	Organization:	Wildt LLC	
	Contact:	Dennis Vessels	
	Contact Type:	Submitter Contact	
	WDS:		
	Name:	ANN ARBOR BEARING & MFG CO	
	Address:		
		815 WILDT ST	
	City,State,Zip:	ANN ARBOR, MI 48103	
	Site Id:	MIG000004678	
	WMD Id:		
	Site Specific Name:	ANN ARBOR BEARING & MFG CO	
	Mailing Address:	815 WILDT ST	
	Mailing City/State/Zip:	48103	
	Mailing County:	WASHTENAW	
			N/A
.793 mi. 186 ft.	ANN ARBOR, MI 48104		
.793 mi. 186 ft. Relative: .ower	ANN ARBOR, MI 48104 Manufactured Gas Plants:	Alternate Name:THE WASHTENAW GAS CO. The former MGP at this site pr utilizing both the coal carbonization and carburetted water gas methods and operated from approximately 1899 to the early 1940s	-
/2-1 0.793 mi. 186 ft. Relative: .ower Actual: 68 ft. 37	Manufactured Gas Plants:	utilizing both the coal carbonization and carburetted water gas methods and operated from approximately 1899 to the early 1940s BROWNFIELD	roduced gas S S10841736
.793 mi. 186 ft. eelative: ower actual: 68 ft. 37 INE /2-1 .796 mi.	Manufactured Gas Plants:	utilizing both the coal carbonization and carburetted water gas methods and operated from approximately 1899 to the early 1940s	roduced gas S S10841736 1 N/A Y
793 mi. 186 ft. elative: ower ctual: 68 ft. 37 NE (2-1 .796 mi. 202 ft. elative:	Manufactured Gas Plants: MICH CON BROADWAY ST 841 BROADWAY STREET ANN ARBOR, MI 48105 BROWNFIELDS:	utilizing both the coal carbonization and carburetted water gas methods and operated from approximately 1899 to the early 1940s BROWNFIELD PART 20 INVENTOR WD	roduced gas S S10841736 1 N/A Y
.793 mi. 186 ft. elative: ower actual: 68 ft. 37 INE /2-1 .796 mi. 202 ft. elative:	Manufactured Gas Plants: MICH CON BROADWAY ST 841 BROADWAY STREET ANN ARBOR, MI 48105 BROWNFIELDS: Facility ID:	utilizing both the coal carbonization and carburetted water gas methods and operated from approximately 1899 to the early 1940s BROWNFIELD PART 20 INVENTOR WD	roduced gas S S10841736 1 N/A Y
.793 mi. 186 ft. Relative: ower Actual: 68 ft. 37 INE /2-1 .796 mi. 202 ft. Relative: ower Actual:	Manufactured Gas Plants: MICH CON BROADWAY ST 841 BROADWAY STREET ANN ARBOR, MI 48105 BROWNFIELDS: Facility ID: Region:	utilizing both the coal carbonization and carburetted water gas methods and operated from approximately 1899 to the early 1940s BROWNFIELD PART 20 INVENTOR WD Not reported 1	roduced gas S S10841736 1 N/A Y
.793 mi. 186 ft. elative: ower .ctual: 68 ft. 37 INE /2-1 .796 mi. 202 ft. elative: ower .ctual:	Manufactured Gas Plants: MICH CON BROADWAY ST 841 BROADWAY STREET ANN ARBOR, MI 48105 BROWNFIELDS: Facility ID: Region: Status:	utilizing both the coal carbonization and carburetted water gas methods and operated from approximately 1899 to the early 1940s BROWNFIELD PART 20 INVENTOR WD Not reported 1 Not reported	roduced gas S S10841736 1 N/A Y
.793 mi. 186 ft. elative: ower .ctual: 68 ft. 37 INE /2-1 .796 mi. 202 ft. elative: ower .ctual:	Manufactured Gas Plants: MICH CON BROADWAY ST 841 BROADWAY STREET ANN ARBOR, MI 48105 BROWNFIELDS: Facility ID: Region: Status: Properry Use:	utilizing both the coal carbonization and carburetted water gas methods and operated from approximately 1899 to the early 1940s BROWNFIELD PART 20 INVENTOR WD Not reported 1 Not reported Not reported Not reported	roduced gas S S10841736 1 N/A Y
793 mi. 186 ft. elative: ower ctual: 68 ft. 37 NE (2-1 796 mi. 202 ft. elative: ower ctual:	Manufactured Gas Plants: MICH CON BROADWAY ST 841 BROADWAY STREET ANN ARBOR, MI 48105 BROWNFIELDS: Facility ID: Region: Status: Properry Use: BEA:	utilizing both the coal carbonization and carburetted water gas methods and operated from approximately 1899 to the early 1940s BROWNFIELD PART 20 INVENTOR WD Not reported 1 Not reported Not reported Not reported No	roduced gas S S10841736 1 N/A Y
793 mi. 186 ft. elative: ower ctual: 68 ft. 37 NE /2-1 .796 mi. 202 ft. elative: ower ctual:	Manufactured Gas Plants: MICH CON BROADWAY ST 841 BROADWAY STREET ANN ARBOR, MI 48105 BROWNFIELDS: Facility ID: Region: Status: Properry Use:	utilizing both the coal carbonization and carburetted water gas methods and operated from approximately 1899 to the early 1940s BROWNFIELD PART 20 INVENTOR WD Not reported 1 Not reported Not reported Not reported	roduced gas S S10841736 1 N/A Y
793 mi. 186 ft. elative: ower ctual: 68 ft. 37 NE /2-1 .796 mi. 202 ft. elative: ower ctual:	Manufactured Gas Plants: MICH CON BROADWAY ST 841 BROADWAY STREET ANN ARBOR, MI 48105 BROWNFIELDS: Facility ID: Region: Status: Properry Use: BEA: Ernie Id Number: PART 201:	utilizing both the coal carbonization and carburetted water gas methods and operated from approximately 1899 to the early 1940s BROWNFIELD PART 20 INVENTOR WD Not reported 1 Not reported Not reported No 81000025	roduced gas S S10841736 1 N/A Y
0.793 mi. 186 ft. Relative: .ower Actual: '68 ft.	Manufactured Gas Plants: MICH CON BROADWAY ST 841 BROADWAY STREET ANN ARBOR, MI 48105 BROWNFIELDS: Facility ID: Region: Status: Properry Use: BEA: Ernie Id Number:	utilizing both the coal carbonization and carburetted water gas methods and operated from approximately 1899 to the early 1940s BROWNFIELD PART 20 INVENTOR WD Not reported 1 Not reported Not reported Not reported No	roduced gas S S10841736 1 N/A Y
2.793 mi. 186 ft. Relative: .ower Actual: 68 ft. 37 INE /2-1 2.796 mi. .202 ft. Relative: .ower Actual:	Manufactured Gas Plants: MICH CON BROADWAY ST 841 BROADWAY STREET ANN ARBOR, MI 48105 BROWNFIELDS: Facility ID: Region: Status: Properry Use: BEA: Ernie Id Number: PART 201:	utilizing both the coal carbonization and carburetted water gas methods and operated from approximately 1899 to the early 1940s BROWNFIELD PART 20 INVENTOR WD Not reported 1 Not reported Not reported No 81000025 81000025 Interim Response in progress	roduced gas S S10841736 1 N/A Y
.793 mi. 186 ft. Relative: ower Actual: 68 ft. 37 INE /2-1 .796 mi. 202 ft. Relative: ower Actual:	Manufactured Gas Plants: MICH CON BROADWAY ST 841 BROADWAY STREET ANN ARBOR, MI 48105 BROWNFIELDS: Facility ID: Region: Status: Properry Use: BEA: Ernie Id Number: PART 201: Facility ID:	utilizing both the coal carbonization and carburetted water gas methods and operated from approximately 1899 to the early 1940s BROWNFIELD PART 20 INVENTOR WD Not reported 1 Not reported Not reported No 81000025 81000025	roduced gas S S10841736 1 N/A Y
.793 mi. 186 ft. elative: ower .ctual: 68 ft. 37 INE /2-1 .796 mi. 202 ft. elative: ower .ctual:	Manufactured Gas Plants: MICH CON BROADWAY ST 841 BROADWAY STREET ANN ARBOR, MI 48105 BROWNFIELDS: Facility ID: Region: Status: Properry Use: BEA: Ernie Id Number: PART 201: Facility ID: Facility ID: Facility ID: Facility Status:	utilizing both the coal carbonization and carburetted water gas methods and operated from approximately 1899 to the early 1940s BROWNFIELD PART 20 INVENTOR WD Not reported 1 Not reported Not reported No 81000025 81000025 Interim Response in progress	roduced gas S S10841736 1 N/A Y
793 mi. 186 ft. elative: ower ctual: 68 ft. 37 NE /2-1 .796 mi. 202 ft. elative: ower ctual:	Manufactured Gas Plants: MICH CON BROADWAY ST 841 BROADWAY STREET ANN ARBOR, MI 48105 BROWNFIELDS: Facility ID: Region: Status: Properry Use: BEA: Ernie Id Number: PART 201: Facility ID: Facility ID: Facility ID: Facility Status: Source:	utilizing both the coal carbonization and carburetted water gas methods and operated from approximately 1899 to the early 1940s BROWNFIELD PART 20 INVENTOR WD Not reported 1 Not reported Not reported No 81000025 81000025 81000025 Petroleum & Coal Products	roduced gas S S10841736 1 N/A Y
793 mi. 186 ft. elative: ower ctual: 68 ft. 37 NE (2-1 796 mi. 202 ft. elative: ower ctual:	Manufactured Gas Plants: MICH CON BROADWAY ST 841 BROADWAY STREET ANN ARBOR, MI 48105 BROWNFIELDS: Facility ID: Region: Status: Properry Use: BEA: Ernie Id Number: PART 201: Facility ID: Facility ID: Facility ID: Facility Status: Source: SAM Score:	utilizing both the coal carbonization and carburetted water gas methods and operated from approximately 1899 to the early 1940s BROWNFIELD PART 20 INVENTOR WD Not reported 1 Not reported Not reported No 81000025 81000025 81000025 Nterim Response in progress Petroleum & Coal Products 44	roduced gas S S10841736 1 N/A Y

Database(s)

EDR ID Number EPA ID Number

	MICH CON BROADWA		S108417361	
	Section: Quarter: Quarter/Quarter: Pollutants:	20 SW SE As; CN; Pb; Ni; Zn; Phthalates		
	Address: City,State,Zip: Bea Number: Township: District: Data Source:	MICH CON BROADWAY ST 841 BROADWAY STREET ANN ARBOR, MI 48105 Not reported Ann Arbor City Jackson Part 201 42.28798 -83.74367		
	WDS: Name: Address: City,State,Zip: Site Id: WMD Id: Site Specific Name Mailing Address: Mailing City/State/ Mailing County:	841 BROADWAY ST		
138 West 1/2-1 0.812 mi. 4290 ft.	MONTGOMERY PUMP 432 MONTGOMERY A' ANN ARBOR, MI 4810	/E	LUST UST DEL PART 201 WDS	U000266410 N/A
Relative: Higher Actual: 847 ft.	LUST: Name: Address: City,State,Zip: Facility ID: Source: Owner Name: Owner Address: Owner Address: Owner Cottact: Owner Contact: Owner Phone: Country: District: Site Name: Latitude: Longitude: Date of Collection: Method	Not reported Not reported USA Jackson Ann Arbor, Montgomery Pumping St 42.27864 -83.76463 01/11/2001 on: Address Matching-House Number 100 nit: FEET NAD83 POINT Plant Entrance (Freight)		

Database(s)

EDR ID Number **EPA ID Number**

MONTGOMERY PUMPING STATION (Continued)

Risk Condition: Project Manager: Senate District: House District: US Congressional District: Leak Number:	Not reported Not reported Not reported Not reported C-2234-91
Release Date: Substance Released: Release Status: Release Closed Date:	10/11/1991 Unknown Closed 08/20/1992
LIST	
UST: Name: Address: City,State,Zip: Facility Type: Facility ID: Owner Name: Owner Address: Owner City: Owner City: Owner Contact: Owner Zip: Owner Contact: Owner Phone: Contact Phone: Date of Collection: Accuracy: Horizontal Datum: Accuracy Value Unit: Source: Point Line Area: Desc Category: Method of Collection: District: Tank ID: Capacity: Tank Status: Substance: Install Date: Remove Date: Tank Number: Tank Number: Tank Release Detection: Pipe Release Detection: Piping Material: Piping Type: Tank Construction: Impressed Device: Latitude:	Not reported Not reported Not reported Not reported Not reported Not reported
Latitude: Longitude:	42.27864 -83.76463

U000266410

DEL_PART201:

Facility ID:

Status:

81000314 Delisted - no longer meets criteria specified in rules

District:

MAP FINDINGS

Database(s)

EDR ID Number EPA ID Number

	MONTGOMERY PUMP	PING STATION	(Continu	ed)		U000266410
	WDS: Name: Address: City,State,Zip: Site Id: WMD Id: Site Specific Nam Mailing Address: Mailing City/State Mailing County:	4: A M 44 he: C 4: /Zip: 4{	32 MONTG NN ARBOF 11G0000290 48371 ITY OF AN	IN ARBOR GOMERY AVE		
139 NE 1/2-1 0.977 mi. 5159 ft.	BROADWAY COIN LA 1120 BROADWAY ANN ARBOR, MI 481(BROWNFIELDS PART 201 INVENTORY BEA	N/A
Relative: Lower Actual: 774 ft.	BROWNFIELDS: Facility ID: Region: Status: Properry Use: BEA: Ernie Id Number:		Not repor 1 Not repor Not repor No 81000497	ted ted		
	PART 201: Facility ID: Facility Status: Source: SAM Score: SAM Score Date: Township: Range: Section: Quarter: Quarter: Quarter: Pollutants:	E N 39 07 02 20 5 5	ot reported 9 7/02/2004 2S 6E			
	INVENTORY: Name: Address: City,State,Zip: Bea Number: Township: District: Data Source: Latitude: Longitude:	BROADWAY (1120 BROAD) ANN ARBOR, Not reported Jackson Part 201 42.29019 -83.73704	NAY	NDRY		
	BEA: Name: Address: City,State,Zip: Secondary Addre BEA Number: District:			BROADWAY COIN LAUNDRY 1120 BROADWAY ANN ARBOR, MI 48105 Not reported Not reported Not reported		

Not reported

Database(s)

EDR ID Number EPA ID Number

BROADWAY COIN LAUNDRY (Continued)

Date Received: Submitter Name: Petition Determination: Petition Disclosure: Category: Determination 20107A: Reviewer: **Division Assigned:** Location ID: Submittal Type: Submittal Number: Approval Status: Workflow Status: Date Submitted: Date Completed: Township: Work Unit: Comments: Organization: Contact: Contact Type: Name: Address: City,State,Zip: Secondary Address: **BEA Number:** District: Date Received: Submitter Name: Petition Determination: Petition Disclosure: Category: Determination 20107A: Reviewer: **Division Assigned:** Location ID: Submittal Type: Submittal Number: Approval Status: Workflow Status: Date Submitted: Date Completed: Township: Work Unit: Comments: Organization: Contact: Contact Type: Name:

Address: City,State,Zip: Secondary Address: BEA Number: District: Date Received: 08/03/2018 Not reported 81000497 **Baseline Environmental Assessment** B201801673JK **RRD** Received Submitted 2018-08-07 15:23:47 Not reported Not reported Jackson Not reported Moningside Capital Investors LLC Jeffery R. Lanier Submitter Contact **BROADWAY COIN LAUNDRY** 1120 BROADWAY ANN ARBOR, MI 48105 Not reported Not reported Not reported 08/03/2018 Not reported 81000497 **Baseline Environmental Assessment** B201801670JK **RRD** Received Submitted 2018-08-07 14:52:33 Not reported Not reported Jackson Not reported Morningside Lower Town Holdings LLC Jeffery R.Lanier Submitter Contact BROADWAY COIN LAUNDRY

1120 BROADWAY ANN ARBOR, MI 48105 Not reported Not reported Not reported 08/03/2018

Database(s)

EDR ID Number EPA ID Number

BROADWAY COIN LAUNDRY (Continued)

Submitter Name: Petition Determination: Petition Disclosure: Category: Determination 20107A: Reviewer: **Division Assigned:** Location ID: Submittal Type: Submittal Number: Approval Status: Workflow Status: Date Submitted: Date Completed: Township: Work Unit: Comments: Organization: Contact: Contact Type: Name: Address: City,State,Zip: Secondary Address: **BEA Number:** District: Date Received: Submitter Name: Petition Determination: Petition Disclosure: Category: Determination 20107A: Reviewer: **Division Assigned:** Location ID: Submittal Type: Submittal Number: **Approval Status:** Workflow Status: Date Submitted: Date Completed: Township: Work Unit: Comments: Organization: Contact: Contact Type: Name: Address:

City,State,Zip: Secondary Address: BEA Number: District: Date Received: Submitter Name: Not reported 81000497 **Baseline Environmental Assessment** B201801672JK **RRD** Received Submitted 2018-08-07 15:18:47 Not reported Not reported Jackson Not reported Morningside Broadway LLC Jeffrey R. Lanier Submitter Contact BROADWAY COIN LAUNDRY 1120 BROADWAY ANN ARBOR, MI 48105 Not reported Not reported Not reported 08/03/2018 Not reported 81000497 **Baseline Environmental Assessment** B201801671JK **RRD** Received Submitted 2018-08-07 15:12:09 Not reported Not reported Jackson Not reported Morningside Builders LLC Jeffery R. Lanier Submitter Contact **BROADWAY COIN LAUNDRY** 1120 BROADWAY ANN ARBOR, MI 48105

1120 BROADWAY ANN ARBOR, MI 48105 Not reported Not reported 09/07/2018 Not reported

Database(s)

EDR ID Number EPA ID Number

BROADWAY COIN LAUNDRY (Continued)

Petition Determination: Petition Disclosure: Category: Determination 20107A: Reviewer: **Division Assigned:** Location ID: Submittal Type: Submittal Number: Approval Status: Workflow Status: Date Submitted: Date Completed: Township: Work Unit: Comments: Organization: Contact: Contact Type: Name: Address: City,State,Zip: Secondary Address: **BEA Number:** District: Date Received: Submitter Name: Petition Determination: Petition Disclosure: Category: Determination 20107A: Reviewer: **Division Assigned:** Location ID: Submittal Type: Submittal Number: **Approval Status:** Workflow Status: Date Submitted: Date Completed: Township: Work Unit: Comments: Organization: Contact: Contact Type: Name: Address: City,State,Zip: Secondary Address: **BEA Number:** District: Date Received:

Submitter Name: Petition Determination: Not reported Not reported Not reported Not reported Not reported Not reported . 81000497 **Baseline Environmental Assessment** B201801682JK **RRD** Received Submitted 2018-09-14 10:38:25 Not reported Not reported Jackson Not reported CIP 14 Morningside Broadway Holdings LLC Jeffrey Lanier Submitter Contact **BROADWAY COIN LAUNDRY** 1120 BROADWAY ANN ARBOR, MI 48105 Not reported Not reported Not reported 09/07/2018 Not reported 81000497 **Baseline Environmental Assessment** B201801683JK **RRD** Received Submitted 2018-09-14 10:47:07 Not reported Not reported Jackson Not reported Morningside 1200 Investors LLC Jeffrey Lanier Submitter Contact **BROADWAY COIN LAUNDRY** 1120 BROADWAY ANN ARBOR, MI 48105 Not reported Not reported Not reported

> 03/24/2017 Not reported

> Not reported

Database(s)

EDR ID Number EPA ID Number

BROADWAY COIN LAUNDRY (Continued)

Petition Disclosure: Category: Determination 20107A: Reviewer: **Division Assigned:** Location ID: Submittal Type: Submittal Number: Approval Status: Workflow Status: Date Submitted: Date Completed: Township: Work Unit: Comments: Organization: Contact: Contact Type: Name: Address: City,State,Zip: Secondary Address: **BEA Number:** District: Date Received: Submitter Name: Petition Determination: Petition Disclosure: Category: Determination 20107A: Reviewer: **Division Assigned:** Location ID: Submittal Type: Submittal Number: Approval Status: Workflow Status: Date Submitted: Date Completed: Township: Work Unit: Comments: Organization:

Contact: Contact Type:

Name: Address: City,State,Zip: Secondary Address: BEA Number: District: Date Received: Not reported Not reported Not reported Not reported Not reported 81000497 **Baseline Environmental Assessment** B201701564JK **RRD** Received Submitted 2017-03-01 13:58:12 Not reported Not reported Jackson Not reported Morningside Lower Town, LLC Jeffrey Lainer Submitter Contact **BROADWAY COIN LAUNDRY** 1120 BROADWAY ANN ARBOR, MI 48105 Not reported Not reported Not reported 11/26/2003 Not reported 81000497 **Baseline Environmental Assessment** P200300507JK **RRD** Received Submitted 2004-01-31 07:29:04 Not reported Not reported Jackson 11/26/03: Accepted w/o check; fee rules expired. 12/9/03: Sent letter requesting changes to due care plan and minor comments on BEA. 12/9/03: Requested changes to due care plan & additional info received. Lowertown Development Group LLC Thomas Eckhardt Submitter Contact BROADWAY COIN LAUNDRY 1120 BROADWAY

ANN ARBOR, MI 48105 Not reported Not reported Not reported 10/21/2003

Database(s)

EDR ID Number EPA ID Number

BROADWAY COIN LAUNDRY (Continued)

Submitter Name: Petition Determination: Petition Disclosure: Category: Determination 20107A: Reviewer: **Division Assigned:** Location ID: Submittal Type: Submittal Number: Approval Status: Workflow Status: Date Submitted: Date Completed: Township: Work Unit: Comments: Organization: Contact: Contact Type: Name: Address: City,State,Zip: Secondary Address: **BEA Number:** District: Date Received: Submitter Name: Petition Determination: Petition Disclosure: Category: Determination 20107A: Reviewer: **Division Assigned:** Location ID: Submittal Type: Submittal Number: Approval Status: Workflow Status: Date Submitted: Date Completed: Township: Work Unit: Comments:

Organization: Contact: Contact Type:

Name: Address: City,State,Zip: Not reported 81000497 **Baseline Environmental Assessment** B200300497JK **RRD** Received Submitted 2004-01-31 07:29:04 Not reported Not reported Jackson 10/22/03 - BEA assigned to Cheryl English, RRD-213 01/23/04 - BEA re-assigned to Peter Masson, RRD-201 01/02/17 - BEA re-assigned to Terry Hiske, RRD-213 (Filed w/FACID# 0-0040309) Japanese Auto Lowertown Development Group LLC Thomas Eckhardt Submitter Contact **BROADWAY COIN LAUNDRY** 1120 BROADWAY ANN ARBOR, MI 48105 Not reported Not reported Not reported 05/27/2005 Not reported 81000497 **Baseline Environmental Assessment** P200500624JK **RRD** Received Submitted 2005-05-16 16:10:25 Not reported Not reported Jackson 5/12/05 - BEA originally submitted as Category N; should have been Category D. 5/27/05 - BEA resubmitted correctly as Category D. Later that same day, the Sec 20107a was rec'd. for determination also. Additional information requested for Due Care Plan, awaiting that data Lower Town Development Group LLC Thomas Eckhardt Submitter Contact

BROADWAY COIN LAUNDRY 1120 BROADWAY ANN ARBOR, MI 48105

Database(s)

EDR ID Number EPA ID Number

BROADWAY COIN LAUNDRY (Continued)

Secondary Address: BEA Number: District: Date Received: Submitter Name: Petition Determination: Petition Disclosure: Category: Determination 20107A: Reviewer: **Division Assigned:** Location ID: Submittal Type: Submittal Number: Approval Status: Workflow Status: Date Submitted: Date Completed: Township: Work Unit: Comments: Organization: Contact: Contact Type: Name: Address: City.State.Zip: Secondary Address: BEA Number: District: Date Received: Submitter Name: Petition Determination: Petition Disclosure: Category: Determination 20107A: Reviewer: **Division Assigned:** Location ID: Submittal Type: Submittal Number: Approval Status: Workflow Status: Date Submitted: Date Completed: Township: Work Unit: Comments: Organization: Contact:

Name: Address: City,State,Zip:

Contact Type:

Not reported Not reported Not reported 08/04/2005 Not reported 81000497 **Baseline Environmental Assessment** P200500641JK **RRD** Received Submitted 2005-08-08 08:55:11 Not reported Not reported Jackson Not reported Lower Town Development Group LLC Thomas Eckhardt Submitter Contact **BROADWAY COIN LAUNDRY** 1120 BROADWAY ANN ARBOR, MI 48105 Not reported Not reported Not reported 06/30/2006 Not reported . 81000497 **Baseline Environmental Assessment** P200600753JK **RRD** Received Submitted 2006-06-30 12:10:37 Not reported Not reported Jackson 7/24/06 - Additional BEA info and revised affidavits rec'd; ok to approve. Lower Town Development Group LLC Thomas Eckhardt Submitter Contact

BROADWAY COIN LAUNDRY 1120 BROADWAY ANN ARBOR, MI 48105

Database(s)

EDR ID Number EPA ID Number

BROADWAY COIN LAUNDRY (Continued)

Secondary Address: BEA Number: District: Date Received: Submitter Name: Petition Determination: Petition Disclosure: Category: Determination 20107A: Reviewer: **Division Assigned:** Location ID: Submittal Type: Submittal Number: Approval Status: Workflow Status: Date Submitted: Date Completed: Township: Work Unit: Comments: Organization: Contact: Contact Type:

Not reported Not reported Not reported 01/31/2008 Not reported 81000497 **Baseline Environmental Assessment** P200800866JK **RRD** Received Submitted 2008-01-31 15:34:09 Not reported Not reported Jackson Not reported Lower Town Project LLC Thomas Eckhardt Submitter Contact

Count: 3 records.

ORPHAN SUMMARY

City	EDR ID	Site Name	Site Address	Zip	Database(s)
ANN ARBOR ANN ARBOR WASHTENAW COUNTY	1003871798	STAEBLER ROAD GW CONTAM UNIVERSITY OF MICHIGAN LANDFILL #1 210 WEST STADIUM BLVD. & 1336 S. M	N. STAEBLER RD & JACKSON RD WASHINGTON HEIGHTS 210 WEST STADIUM BLVD. & 1336	48104	PART 201 SEMS-ARCHIVE INVENTORY, BEA

To maintain currency of the following federal and state databases, EDR contacts the appropriate governmental agency on a monthly or quarterly basis, as required.

Number of Days to Update: Provides confirmation that EDR is reporting records that have been updated within 90 days from the date the government agency made the information available to the public.

STANDARD ENVIRONMENTAL RECORDS

Federal NPL site list

NPL: National Priority List

National Priorities List (Superfund). The NPL is a subset of CERCLIS and identifies over 1,200 sites for priority cleanup under the Superfund Program. NPL sites may encompass relatively large areas. As such, EDR provides polygon coverage for over 1,000 NPL site boundaries produced by EPA's Environmental Photographic Interpretation Center (EPIC) and regional EPA offices.

Date of Government Version: 07/29/2021 Date Data Arrived at EDR: 08/04/2021 Date Made Active in Reports: 08/31/2021 Number of Days to Update: 27 Source: EPA Telephone: N/A Last EDR Contact: 11/05/2021 Next Scheduled EDR Contact: 01/10/2022 Data Release Frequency: Quarterly

NPL Site Boundaries

Sources:

EPA's Environmental Photographic Interpretation Center (EPIC) Telephone: 202-564-7333

EPA Region 1 Telephone 617-918-1143

EPA Region 3 Telephone 215-814-5418

EPA Region 4 Telephone 404-562-8033

EPA Region 5 Telephone 312-886-6686

EPA Region 10 Telephone 206-553-8665 EPA Region 6 Telephone: 214-655-6659

EPA Region 7 Telephone: 913-551-7247

EPA Region 8 Telephone: 303-312-6774

EPA Region 9 Telephone: 415-947-4246

Proposed NPL: Proposed National Priority List Sites

A site that has been proposed for listing on the National Priorities List through the issuance of a proposed rule in the Federal Register. EPA then accepts public comments on the site, responds to the comments, and places on the NPL those sites that continue to meet the requirements for listing.

Date of Government Version: 07/29/2021 Date Data Arrived at EDR: 08/04/2021 Date Made Active in Reports: 08/31/2021 Number of Days to Update: 27 Source: EPA Telephone: N/A Last EDR Contact: 11/05/2021 Next Scheduled EDR Contact: 01/10/2022 Data Release Frequency: Quarterly

NPL LIENS: Federal Superfund Liens

Federal Superfund Liens. Under the authority granted the USEPA by CERCLA of 1980, the USEPA has the authority to file liens against real property in order to recover remedial action expenditures or when the property owner received notification of potential liability. USEPA compiles a listing of filed notices of Superfund Liens.

Date of Government Version: 10/15/1991 Date Data Arrived at EDR: 02/02/1994 Date Made Active in Reports: 03/30/1994 Number of Days to Update: 56 Source: EPA Telephone: 202-564-4267 Last EDR Contact: 08/15/2011 Next Scheduled EDR Contact: 11/28/2011 Data Release Frequency: No Update Planned

Federal Delisted NPL site list

Delisted NPL: National Priority List Deletions

The National Oil and Hazardous Substances Pollution Contingency Plan (NCP) establishes the criteria that the EPA uses to delete sites from the NPL. In accordance with 40 CFR 300.425.(e), sites may be deleted from the NPL where no further response is appropriate.

Date of Government Version: 07/29/2021 Date Data Arrived at EDR: 08/04/2021 Date Made Active in Reports: 08/31/2021 Number of Days to Update: 27 Source: EPA Telephone: N/A Last EDR Contact: 11/05/2021 Next Scheduled EDR Contact: 01/10/2022 Data Release Frequency: Quarterly

Federal CERCLIS list

FEDERAL FACILITY: Federal Facility Site Information listing

A listing of National Priority List (NPL) and Base Realignment and Closure (BRAC) sites found in the Comprehensive Environmental Response, Compensation and Liability Information System (CERCLIS) Database where EPA Federal Facilities Restoration and Reuse Office is involved in cleanup activities.

Date of Government Version: 05/25/2021 Date Data Arrived at EDR: 06/24/2021 Date Made Active in Reports: 09/20/2021 Number of Days to Update: 88 Source: Environmental Protection Agency Telephone: 703-603-8704 Last EDR Contact: 10/01/2021 Next Scheduled EDR Contact: 01/10/2022 Data Release Frequency: Varies

SEMS: Superfund Enterprise Management System

SEMS (Superfund Enterprise Management System) tracks hazardous waste sites, potentially hazardous waste sites, and remedial activities performed in support of EPA's Superfund Program across the United States. The list was formerly know as CERCLIS, renamed to SEMS by the EPA in 2015. The list contains data on potentially hazardous waste sites that have been reported to the USEPA by states, municipalities, private companies and private persons, pursuant to Section 103 of the Comprehensive Environmental Response, Compensation, and Liability Act (CERCLA). This dataset also contains sites which are either proposed to or on the National Priorities List (NPL) and the sites which are in the screening and assessment phase for possible inclusion on the NPL.

Date of Government Version: 07/29/2021 Date Data Arrived at EDR: 08/04/2021 Date Made Active in Reports: 08/31/2021 Number of Days to Update: 27 Source: EPA Telephone: 800-424-9346 Last EDR Contact: 11/05/2021 Next Scheduled EDR Contact: 01/24/2022 Data Release Frequency: Quarterly

Federal CERCLIS NFRAP site list

SEMS-ARCHIVE: Superfund Enterprise Management System Archive

SEMS-ARCHIVE (Superfund Enterprise Management System Archive) tracks sites that have no further interest under the Federal Superfund Program based on available information. The list was formerly known as the CERCLIS-NFRAP, renamed to SEMS ARCHIVE by the EPA in 2015. EPA may perform a minimal level of assessment work at a site while it is archived if site conditions change and/or new information becomes available. Archived sites have been removed and archived from the inventory of SEMS sites. Archived status indicates that, to the best of EPA's knowledge, assessment at a site has been completed and that EPA has determined no further steps will be taken to list the site on the National Priorities List (NPL), unless information indicates this decision was not appropriate or other considerations require a recommendation for listing at a later time. The decision does not necessarily mean that there is no hazard associated with a given site; it only means that. based upon available information, the location is not judged to be potential NPL site.

Date of Government Version: 07/29/2021 Date Data Arrived at EDR: 08/04/2021 Date Made Active in Reports: 08/31/2021 Number of Days to Update: 27 Source: EPA Telephone: 800-424-9346 Last EDR Contact: 11/05/2021 Next Scheduled EDR Contact: 01/24/2022 Data Release Frequency: Quarterly

Federal RCRA CORRACTS facilities list

CORRACTS: Corrective Action Report

CORRACTS identifies hazardous waste handlers with RCRA corrective action activity.

Date of Government Version: 09/13/2021	Source: EPA
Date Data Arrived at EDR: 09/15/2021	Telephone: 800-424-9346
Date Made Active in Reports: 10/12/2021	Last EDR Contact: 09/15/2021
Number of Days to Update: 27	Next Scheduled EDR Contact: 01/03/2022
	Data Release Frequency: Quarterly

Federal RCRA non-CORRACTS TSD facilities list

RCRA-TSDF: RCRA - Treatment, Storage and Disposal

RCRAInfo is EPA's comprehensive information system, providing access to data supporting the Resource Conservation and Recovery Act (RCRA) of 1976 and the Hazardous and Solid Waste Amendments (HSWA) of 1984. The database includes selective information on sites which generate, transport, store, treat and/or dispose of hazardous waste as defined by the Resource Conservation and Recovery Act (RCRA). Transporters are individuals or entities that move hazardous waste from the generator offsite to a facility that can recycle, treat, store, or dispose of the waste. TSDFs treat, store, or dispose of the waste.

Date of Government Version: 09/13/2021 Date Data Arrived at EDR: 09/15/2021 Date Made Active in Reports: 10/12/2021 Number of Days to Update: 27 Source: Environmental Protection Agency Telephone: 312-886-6186 Last EDR Contact: 09/15/2021 Next Scheduled EDR Contact: 01/03/2022 Data Release Frequency: Quarterly

Federal RCRA generators list

RCRA-LQG: RCRA - Large Quantity Generators

RCRAInfo is EPA's comprehensive information system, providing access to data supporting the Resource Conservation and Recovery Act (RCRA) of 1976 and the Hazardous and Solid Waste Amendments (HSWA) of 1984. The database includes selective information on sites which generate, transport, store, treat and/or dispose of hazardous waste as defined by the Resource Conservation and Recovery Act (RCRA). Large quantity generators (LQGs) generate over 1,000 kilograms (kg) of hazardous waste, or over 1 kg of acutely hazardous waste per month.

Date of Government Version: 09/13/2021 Date Data Arrived at EDR: 09/15/2021 Date Made Active in Reports: 10/12/2021 Number of Days to Update: 27 Source: Environmental Protection Agency Telephone: 312-886-6186 Last EDR Contact: 09/15/2021 Next Scheduled EDR Contact: 01/03/2022 Data Release Frequency: Quarterly

RCRA-SQG: RCRA - Small Quantity Generators

RCRAInfo is EPA's comprehensive information system, providing access to data supporting the Resource Conservation and Recovery Act (RCRA) of 1976 and the Hazardous and Solid Waste Amendments (HSWA) of 1984. The database includes selective information on sites which generate, transport, store, treat and/or dispose of hazardous waste as defined by the Resource Conservation and Recovery Act (RCRA). Small quantity generators (SQGs) generate between 100 kg and 1,000 kg of hazardous waste per month.

Date of Government Version: 09/13/2021 Date Data Arrived at EDR: 09/15/2021 Date Made Active in Reports: 10/12/2021 Number of Days to Update: 27 Source: Environmental Protection Agency Telephone: 312-886-6186 Last EDR Contact: 09/15/2021 Next Scheduled EDR Contact: 01/03/2022 Data Release Frequency: Quarterly

RCRA-VSQG: RCRA - Very Small Quantity Generators (Formerly Conditionally Exempt Small Quantity Generators) RCRAInfo is EPA's comprehensive information system, providing access to data supporting the Resource Conservation and Recovery Act (RCRA) of 1976 and the Hazardous and Solid Waste Amendments (HSWA) of 1984. The database includes selective information on sites which generate, transport, store, treat and/or dispose of hazardous waste as defined by the Resource Conservation and Recovery Act (RCRA). Very small quantity generators (VSQGs) generate less than 100 kg of hazardous waste, or less than 1 kg of acutely hazardous waste per month.

Date of Government Version: 09/13/2021 Date Data Arrived at EDR: 09/15/2021 Date Made Active in Reports: 10/12/2021 Number of Days to Update: 27 Source: Environmental Protection Agency Telephone: 312-886-6186 Last EDR Contact: 09/15/2021 Next Scheduled EDR Contact: 01/03/2022 Data Release Frequency: Quarterly

Federal institutional controls / engineering controls registries

LUCIS: Land Use Control Information System

LUCIS contains records of land use control information pertaining to the former Navy Base Realignment and Closure properties.

Date of Government Version: 07/12/2021Source: Department of the NavyDate Data Arrived at EDR: 08/06/2021Telephone: 843-820-7326Date Made Active in Reports: 10/22/2021Last EDR Contact: 11/08/2021Number of Days to Update: 77Next Scheduled EDR Contact: 02/21/2022Data Release Frequency: Varies

US ENG CONTROLS: Engineering Controls Sites List

A listing of sites with engineering controls in place. Engineering controls include various forms of caps, building foundations, liners, and treatment methods to create pathway elimination for regulated substances to enter environmental media or effect human health.

Date of Government Version: 05/17/2021	Source: Environmental Protection Agency
Date Data Arrived at EDR: 05/21/2021	Telephone: 703-603-0695
Date Made Active in Reports: 08/11/2021	Last EDR Contact: 08/23/2021
Number of Days to Update: 82	Next Scheduled EDR Contact: 12/06/2021
	Data Release Frequency: Varies

US INST CONTROLS: Institutional Controls Sites List

A listing of sites with institutional controls in place. Institutional controls include administrative measures, such as groundwater use restrictions, construction restrictions, property use restrictions, and post remediation care requirements intended to prevent exposure to contaminants remaining on site. Deed restrictions are generally required as part of the institutional controls.

Date of Government Version: 05/17/2021 Date Data Arrived at EDR: 05/21/2021 Date Made Active in Reports: 08/11/2021 Number of Days to Update: 82 Source: Environmental Protection Agency Telephone: 703-603-0695 Last EDR Contact: 08/23/2021 Next Scheduled EDR Contact: 12/06/2021 Data Release Frequency: Varies

Federal ERNS list

ERNS: Emergency Response Notification System

Emergency Response Notification System. ERNS records and stores information on reported releases of oil and hazardous substances.

Date of Government Version: 06/14/2021Source: National Response Center, United States Coast GuardDate Data Arrived at EDR: 06/17/2021Telephone: 202-267-2180Date Made Active in Reports: 08/17/2021Last EDR Contact: 09/21/2021Number of Days to Update: 61Next Scheduled EDR Contact: 01/03/2022Data Release Frequency: Quarterly

State- and tribal - equivalent CERCLIS

SHWS: This state does not maintain a SHWS list. See the Federal CERCLIS list and Federal NPL list. This state does not maintain a SHWS list. See the Federal CERCLIS list and Federal NPL list.

Date of Government Version: N/ASource: Department of Environment, Great Lakes, and EnergyDate Data Arrived at EDR: 10/31/2013Telephone: 517-284-5103Date Made Active in Reports: 11/20/2013Last EDR Contact: 10/18/2021Number of Days to Update: 20Next Scheduled EDR Contact: 01/31/2022Data Release Frequency: No Update Planned

State and tribal landfill and/or solid waste disposal site lists

SWF/LF: Solid Waste Facilities Database

Solid Waste Facilities/Landfill Sites. SWF/LF type records typically contain an inventory of solid waste disposal facilities or landfills in a particular state. Depending on the state, these may be active or inactive facilities or open dumps that failed to meet RCRA Subtitle D Section 4004 criteria for solid waste landfills or disposal sites.

Date of Government Version: 06/21/2021 Date Data Arrived at EDR: 06/21/2021 Date Made Active in Reports: 09/14/2021 Number of Days to Update: 85 Source: Department of Environment, Great Lakes, and Energy Telephone: 517-335-4035 Last EDR Contact: 09/21/2021 Next Scheduled EDR Contact: 01/03/2022 Data Release Frequency: Semi-Annually

State and tribal leaking storage tank lists

LUST: Leaking Underground Storage Tank Sites

Leaking Underground Storage Tank Incident Reports. LUST records contain an inventory of reported leaking underground storage tank incidents. Not all states maintain these records, and the information stored varies by state.

Date of Government Version: 08/03/2021	Source: Department of Environment, Great Lakes, and Energy
Date Data Arrived at EDR: 08/04/2021	Telephone: 517-373-9837
Date Made Active in Reports: 10/28/2021	Last EDR Contact: 11/08/2021
Number of Days to Update: 85	Next Scheduled EDR Contact: 02/21/2022
	Data Release Frequency: Annually

INDIAN LUST R8: Leaking Underground Storage Tanks on Indian Land

LUSTs on Indian land in Colorado, Montana, North Dakota, South Dakota, Utah and Wyoming.

Date of Government Version: 05/27/2021	Source: EPA Region 8
Date Data Arrived at EDR: 06/11/2021	Telephone: 303-312-6271
Date Made Active in Reports: 09/07/2021	Last EDR Contact: 10/22/2021
Number of Days to Update: 88	Next Scheduled EDR Contact: 01/31/2022
	Data Release Frequency: Varies

INDIAN LUST R9: Leaking Underground Storage Tanks on Indian Land LUSTs on Indian land in Arizona, California, New Mexico and Nevada

Date of Government Version: 05/27/2021 Date Data Arrived at EDR: 06/11/2021 Date Made Active in Reports: 09/07/2021 Number of Days to Update: 88	Source: Environmental Protection Agency Telephone: 415-972-3372 Last EDR Contact: 10/22/2021 Next Scheduled EDR Contact: 01/31/2022 Data Release Frequency: Varies	
INDIAN LUST R10: Leaking Underground Storage LUSTs on Indian land in Alaska, Idaho, Orego		
Date of Government Version: 04/27/2021 Date Data Arrived at EDR: 06/11/2021 Date Made Active in Reports: 09/07/2021 Number of Days to Update: 88	Source: EPA Region 10 Telephone: 206-553-2857 Last EDR Contact: 10/22/2021 Next Scheduled EDR Contact: 01/31/2022 Data Release Frequency: Varies	
INDIAN LUST R6: Leaking Underground Storage Tanks on Indian Land LUSTs on Indian land in New Mexico and Oklahoma.		
Date of Government Version: 05/17/2021 Date Data Arrived at EDR: 06/11/2021 Date Made Active in Reports: 09/07/2021 Number of Days to Update: 88	Source: EPA Region 6 Telephone: 214-665-6597 Last EDR Contact: 10/22/2021 Next Scheduled EDR Contact: 01/31/2022 Data Release Frequency: Varies	
INDIAN LUST R7: Leaking Underground Storage T LUSTs on Indian land in Iowa, Kansas, and Ne		
Date of Government Version: 06/01/2021 Date Data Arrived at EDR: 06/11/2021 Date Made Active in Reports: 09/07/2021 Number of Days to Update: 88	Source: EPA Region 7 Telephone: 913-551-7003 Last EDR Contact: 10/22/2021 Next Scheduled EDR Contact: 01/31/2022 Data Release Frequency: Varies	
INDIAN LUST R1: Leaking Underground Storage T A listing of leaking underground storage tank lo		
Date of Government Version: 04/28/2021 Date Data Arrived at EDR: 06/11/2021 Date Made Active in Reports: 09/07/2021 Number of Days to Update: 88	Source: EPA Region 1 Telephone: 617-918-1313 Last EDR Contact: 10/22/2021 Next Scheduled EDR Contact: 01/31/2022 Data Release Frequency: Varies	
INDIAN LUST R5: Leaking Underground Storage Tanks on Indian Land Leaking underground storage tanks located on Indian Land in Michigan, Minnesota and Wisconsin.		
Date of Government Version: 04/06/2021 Date Data Arrived at EDR: 06/11/2021 Date Made Active in Reports: 09/07/2021 Number of Days to Update: 88	Source: EPA, Region 5 Telephone: 312-886-7439 Last EDR Contact: 10/22/2021 Next Scheduled EDR Contact: 01/31/2022 Data Release Frequency: Varies	
INDIAN LUST R4: Leaking Underground Storage Tanks on Indian Land LUSTs on Indian land in Florida, Mississippi and North Carolina.		
Date of Government Version: 05/28/2021 Date Data Arrived at EDR: 06/22/2021 Date Made Active in Reports: 09/20/2021 Number of Days to Update: 90	Source: EPA Region 4 Telephone: 404-562-8677 Last EDR Contact: 10/22/2021 Next Scheduled EDR Contact: 01/31/2022 Data Release Frequency: Varies	

State and tribal registered storage tank lists

FEMA UST: Underground Storage Tank Listing A listing of all FEMA owned underground store	age tanks.
Date of Government Version: 01/29/2021 Date Data Arrived at EDR: 02/17/2021 Date Made Active in Reports: 03/22/2021 Number of Days to Update: 33	Source: FEMA Telephone: 202-646-5797 Last EDR Contact: 11/01/2021 Next Scheduled EDR Contact: 01/17/2022 Data Release Frequency: Varies
UST 2: Underground Storage Tank Listing A listing of underground storage tank site location	tions that have unknown owner information.
Date of Government Version: 07/21/2021 Date Data Arrived at EDR: 07/26/2021 Date Made Active in Reports: 10/20/2021 Number of Days to Update: 86	Source: Department of Licensing & Regulatory Affairs Telephone: 517-373-1820 Last EDR Contact: 10/22/2021 Next Scheduled EDR Contact: 01/24/2022 Data Release Frequency: Varies
	's are regulated under Subtitle I of the Resource Conservation and Recovery tate department responsible for administering the UST program. Available
Date of Government Version: 04/26/2021 Date Data Arrived at EDR: 05/11/2021 Date Made Active in Reports: 07/29/2021 Number of Days to Update: 79	Source: Department of Licensing & Regulatory Affairs Telephone: 517-373-1820 Last EDR Contact: 11/01/2021 Next Scheduled EDR Contact: 02/21/2022 Data Release Frequency: Annually
AST: Aboveground Tanks Registered Aboveground Storage Tanks.	
Date of Government Version: 08/06/2021 Date Data Arrived at EDR: 08/12/2021 Date Made Active in Reports: 11/03/2021 Number of Days to Update: 83	Source: Department of Licensing & Regulatory Affairs Telephone: 517-373-1820 Last EDR Contact: 11/08/2021 Next Scheduled EDR Contact: 02/21/2022 Data Release Frequency: No Update Planned
	ndian Land database provides information about underground storage tanks on Indian rgia, Kentucky, Mississippi, North Carolina, South Carolina, Tennessee
Date of Government Version: 05/28/2021 Date Data Arrived at EDR: 06/22/2021 Date Made Active in Reports: 09/20/2021 Number of Days to Update: 90	Source: EPA Region 4 Telephone: 404-562-9424 Last EDR Contact: 10/22/2021 Next Scheduled EDR Contact: 01/31/2022 Data Release Frequency: Varies

INDIAN UST R6: Underground Storage Tanks on Indian Land

The Indian Underground Storage Tank (UST) database provides information about underground storage tanks on Indian land in EPA Region 6 (Louisiana, Arkansas, Oklahoma, New Mexico, Texas and 65 Tribes).

Date of Government Version: 05/17/2021	
Date Data Arrived at EDR: 06/11/2021	
Date Made Active in Reports: 09/07/2021	
Number of Days to Update: 88	

Source: EPA Region 6 Telephone: 214-665-7591 Last EDR Contact: 10/22/2021 Next Scheduled EDR Contact: 01/31/2022 Data Release Frequency: Varies

INDIAN UST R1: Underground Storage Tanks on Indian Land

The Indian Underground Storage Tank (UST) database provides information about underground storage tanks on Indian land in EPA Region 1 (Connecticut, Maine, Massachusetts, New Hampshire, Rhode Island, Vermont and ten Tribal Nations).

Date of Government Version: 04/28/2021	Source: EPA, Region 1
Date Data Arrived at EDR: 06/11/2021	Telephone: 617-918-1313
Date Made Active in Reports: 09/07/2021	Last EDR Contact: 10/22/2021
Number of Days to Update: 88	Next Scheduled EDR Contact: 01/31/2022
	Data Release Frequency: Varies

INDIAN UST R10: Underground Storage Tanks on Indian Land

The Indian Underground Storage Tank (UST) database provides information about underground storage tanks on Indian land in EPA Region 10 (Alaska, Idaho, Oregon, Washington, and Tribal Nations).

Date of Government Version: 04/27/2021	Source: EPA Region 10
Date Data Arrived at EDR: 06/11/2021	Telephone: 206-553-2857
Date Made Active in Reports: 09/07/2021	Last EDR Contact: 10/22/2021
Number of Days to Update: 88	Next Scheduled EDR Contact: 01/31/2022
	Data Release Frequency: Varies

INDIAN UST R5: Underground Storage Tanks on Indian Land

The Indian Underground Storage Tank (UST) database provides information about underground storage tanks on Indian land in EPA Region 5 (Michigan, Minnesota and Wisconsin and Tribal Nations).

Date of Government Version: 04/06/2021	Source: EPA Region 5
Date Data Arrived at EDR: 06/11/2021	Telephone: 312-886-6136
Date Made Active in Reports: 09/07/2021	Last EDR Contact: 10/22/2021
Number of Days to Update: 88	Next Scheduled EDR Contact: 01/31/2022
	Data Release Frequency: Varies

INDIAN UST R7: Underground Storage Tanks on Indian Land

The Indian Underground Storage Tank (UST) database provides information about underground storage tanks on Indian land in EPA Region 7 (Iowa, Kansas, Missouri, Nebraska, and 9 Tribal Nations).

Date of Government Version: 06/01/2021 Date Data Arrived at EDR: 06/11/2021 Date Made Active in Reports: 09/07/2021 Number of Days to Update: 88 Source: EPA Region 7 Telephone: 913-551-7003 Last EDR Contact: 10/22/2021 Next Scheduled EDR Contact: 01/31/2022 Data Release Frequency: Varies

INDIAN UST R8: Underground Storage Tanks on Indian Land

The Indian Underground Storage Tank (UST) database provides information about underground storage tanks on Indian land in EPA Region 8 (Colorado, Montana, North Dakota, South Dakota, Utah, Wyoming and 27 Tribal Nations).

Date of Government Version: 05/27/2021 Date Data Arrived at EDR: 06/11/2021 Date Made Active in Reports: 09/07/2021 Number of Days to Update: 88 Source: EPA Region 8 Telephone: 303-312-6137 Last EDR Contact: 10/22/2021 Next Scheduled EDR Contact: 01/31/2022 Data Release Frequency: Varies

INDIAN UST R9: Underground Storage Tanks on Indian Land

The Indian Underground Storage Tank (UST) database provides information about underground storage tanks on Indian land in EPA Region 9 (Arizona, California, Hawaii, Nevada, the Pacific Islands, and Tribal Nations).

Date of Government Version: 05/27/2021 Date Data Arrived at EDR: 06/11/2021 Date Made Active in Reports: 09/07/2021 Number of Days to Update: 88 Source: EPA Region 9 Telephone: 415-972-3368 Last EDR Contact: 10/22/2021 Next Scheduled EDR Contact: 01/31/2022 Data Release Frequency: Varies

State and tribal institutional control / engineering control registries

AUL: Engineering and Institutional Controls A listing of sites with institutional and/or engineering controls in place.

Source: Department of Environment, Great Lakes, and Energy
Telephone: 517-373-4828
Last EDR Contact: 08/17/2021
Next Scheduled EDR Contact: 12/06/2021
Data Release Frequency: Quarterly

State and tribal voluntary cleanup sites

INDIAN VCP R7: Voluntary Cleanup Priority Lisitng

A listing of voluntary cleanup priority sites located on Indian Land located in Region 7.

Date of Government Version: 03/20/2008	Source: EPA, Region 7
Date Data Arrived at EDR: 04/22/2008	Telephone: 913-551-7365
Date Made Active in Reports: 05/19/2008	Last EDR Contact: 07/08/2021
Number of Days to Update: 27	Next Scheduled EDR Contact: 07/20/2009
	Data Release Frequency: Varies

INDIAN VCP R1: Voluntary Cleanup Priority Listing

A listing of voluntary cleanup priority sites located on Indian Land located in Region 1.

Date of Government Version: 07/27/2015	Source: EPA, Region 1
Date Data Arrived at EDR: 09/29/2015	Telephone: 617-918-1102
Date Made Active in Reports: 02/18/2016	Last EDR Contact: 09/15/2021
Number of Days to Update: 142	Next Scheduled EDR Contact: 01/03/2022
	Data Release Frequency: Varies

State and tribal Brownfields sites

BROWNFIELDS: Brownfields and USTfield Site Database

All state funded Part 201 and 213 sites, as well as LUST sites that have been redeveloped by private entities using the BEA process. Be aware that this is not a list of all of the potential brownfield sites in Michigan.

Date of Government Version: 01/15/2016 Date Data Arrived at EDR: 02/02/2016 Date Made Active in Reports: 04/04/2016 Number of Days to Update: 62 Source: Department of Environment, Great Lakes, and Energy Telephone: 517-373-4805 Last EDR Contact: 10/18/2021 Next Scheduled EDR Contact: 01/31/2022 Data Release Frequency: Varies

BROWNFIELDS 2: Brownfields Building and Land Site Locations

A listing of brownfield building and land site locations. The listing is a collaborative effort of Michigan Economic Development Corporation, Michigan Economic Developers Association, Detrot Edison, Detroit Area Commercial Board of Realtors

Date of Government Version: 07/19/2021 Date Data Arrived at EDR: 07/20/2021 Date Made Active in Reports: 10/08/2021 Number of Days to Update: 80 Source: Economic Development Corporation Telephone: 888-522-0103 Last EDR Contact: 10/18/2021 Next Scheduled EDR Contact: 01/31/2022 Data Release Frequency: Varies

ADDITIONAL ENVIRONMENTAL RECORDS

Local Brownfield lists

US BROWNFIELDS: A Listing of Brownfields Sites

Brownfields are real property, the expansion, redevelopment, or reuse of which may be complicated by the presence or potential presence of a hazardous substance, pollutant, or contaminant. Cleaning up and reinvesting in these properties takes development pressures off of undeveloped, open land, and both improves and protects the environment. Assessment, Cleanup and Redevelopment Exchange System (ACRES) stores information reported by EPA Brownfields grant recipients on brownfields properties assessed or cleaned up with grant funding as well as information on Targeted Brownfields Assessments performed by EPA Regions. A listing of ACRES Brownfield sites is obtained from Cleanups in My Community. Cleanups in My Community provides information on Brownfields properties for which information is reported back to EPA, as well as areas served by Brownfields grant programs.

Date of Government Version: 06/10/2021 Date Data Arrived at EDR: 06/10/2021 Date Made Active in Reports: 08/17/2021 Number of Days to Update: 68 Source: Environmental Protection Agency Telephone: 202-566-2777 Last EDR Contact: 09/14/2021 Next Scheduled EDR Contact: 12/27/2021 Data Release Frequency: Semi-Annually

Local Lists of Landfill / Solid Waste Disposal Sites

HIST LF: Inactive Solid Waste Facilities

The database contains historical information and is no longer updated.

The database contains historical information and is no longer updated.	
Date of Government Version: 03/01/1997 Date Data Arrived at EDR: 02/28/2003 Date Made Active in Reports: 03/06/2003 Number of Days to Update: 6	Source: Department of Environment, Great Lakes, and Energy Telephone: 517-335-4034 Last EDR Contact: 02/28/2003 Next Scheduled EDR Contact: N/A Data Release Frequency: No Update Planned
SWRCY: Recycling Facilities A listing of recycling center locations.	
Date of Government Version: 06/08/2021 Date Data Arrived at EDR: 06/09/2021 Date Made Active in Reports: 09/01/2021 Number of Days to Update: 84	Source: Department of Environment, Great Lakes, and Energy Telephone: 517-241-5719 Last EDR Contact: 09/15/2021 Next Scheduled EDR Contact: 01/03/2022 Data Release Frequency: Varies
INDIAN ODI: Report on the Status of Open Dumps Location of open dumps on Indian land.	s on Indian Lands
Date of Government Version: 12/31/1998 Date Data Arrived at EDR: 12/03/2007 Date Made Active in Reports: 01/24/2008 Number of Days to Update: 52	Source: Environmental Protection Agency Telephone: 703-308-8245 Last EDR Contact: 10/22/2021 Next Scheduled EDR Contact: 02/07/2022 Data Release Frequency: Varies
DEBRIS REGION 9: Torres Martinez Reservation Illegal Dump Site Locations A listing of illegal dump sites location on the Torres Martinez Indian Reservation located in eastern Riverside County and northern Imperial County, California.	
Date of Government Version: 01/12/2009 Date Data Arrived at EDR: 05/07/2009 Date Made Active in Reports: 09/21/2009 Number of Days to Update: 137	Source: EPA, Region 9 Telephone: 415-947-4219 Last EDR Contact: 10/14/2021 Next Scheduled EDR Contact: 01/31/2022 Data Release Frequency: No Update Planned
ODI: Open Dump Inventory An open dump is defined as a disposal facility that does not comply with one or more of the Part 257 or Part 258 Subtitle D Criteria.	
Date of Government Version: 06/30/1985 Date Data Arrived at EDR: 08/09/2004 Date Made Active in Reports: 09/17/2004 Number of Days to Update: 39	Source: Environmental Protection Agency Telephone: 800-424-9346 Last EDR Contact: 06/09/2004 Next Scheduled EDR Contact: N/A Data Release Frequency: No Update Planned
IHS OPEN DUMPS: Open Dumps on Indian Land A listing of all open dumps located on Indian	Land in the United States.
Date of Government Version: 04/01/2014 Date Data Arrived at EDR: 08/06/2014 Date Made Active in Reports: 01/29/2015 Number of Days to Update: 176	Source: Department of Health & Human Serivces, Indian Health Service Telephone: 301-443-1452 Last EDR Contact: 10/28/2021 Next Scheduled EDR Contact: 02/07/2022 Data Release Frequency: Varies

Local Lists of Hazardous waste / Contaminated Sites

US HIST CDL: National Clandestine Laboratory Register

A listing of clandestine drug lab locations that have been removed from the DEAs National Clandestine Laboratory Register.

Date of Government Version: 05/18/2021 Date Data Arrived at EDR: 05/18/2021 Date Made Active in Reports: 08/03/2021 Number of Days to Update: 77 Source: Drug Enforcement Administration Telephone: 202-307-1000 Last EDR Contact: 08/17/2021 Next Scheduled EDR Contact: 12/06/2021 Data Release Frequency: No Update Planned

PART 201: Part 201 Site List

A Part 201 Listed site is a location that has been evaluated and scored by the DEQ using the Part 201 scoring model. The location is or includes a "facility" as defined by Part 201, where there has been a release of a hazardous substance(s) in excess of the Part 201 residential criteria, and/or where corrective actions have not been completed under Part 201 to meet the applicable cleanup criteria for unrestricted residential use. The Part 201 List does not include all of the sites of contamination that are subject to regulation under Part 201 because owners are not required to inform the DEQ about the sites and can pursue cleanup independently. Sites of environmental contamination that are not known to DEQ are not on the list, nor are sites with releases that resulted in low environmental impact.

Date of Government Version: 10/01/2013 Date Data Arrived at EDR: 10/03/2014 Date Made Active in Reports: 10/03/2014 Number of Days to Update: 0 Source: Department of Environment, Great Lakes, and Energy Telephone: 517-284-5103 Last EDR Contact: 07/22/2019 Next Scheduled EDR Contact: 11/04/2019 Data Release Frequency: No Update Planned

INVENTORY: Inventory of Facilities

The Inventory of Facilities has three data sources: Facilities under Part 201, Environmental Remediation, of the Natural Resources and Environmental Protection Act, 1994 PA 451, as amended (NREPA) identified through state funded or private party response activities (Projects); Facilities under Part 213, Leaking Underground Storage Tanks of the NREPA; and Facilities identified through submittals of Baseline Environmental Assessments (BEA) submitted pursuant to Part 201 or Part 213 of the NREPA. The Part 201 Projects Inventory does not include all of the facilities that are subject to regulation under Part 201 because owners are not required to inform the Department of Environmental Quality (DEQ) about the facilities and can pursue cleanup independently. Facilities that are not known to DEQ are not on the Inventory, nor are locations with releases that resulted in low environmental impact. Part 213 facilities listed here may have more than one release; a list of releases for which corrective actions have been completed and list of releases for which corrective action has not been completed is located on the Leaking Underground Storage Tanks Site Search webpage. The DEQ may or may not have reviewed and concurred with the conclusion that the corrective actions described in a closure report meets criteria. A BEA is a document that new or prospective property owners/operations disclose to the DEQ identifying the property as a facility pursuant to Part 201 and Part 213. The Inventory of BEA Facilities overlaps in part with the Part 201 Projects facilities and Part 213 facilities. There may be more than one BEA for each facility.

Date of Government Version: 01/20/2021 Date Data Arrived at EDR: 01/20/2021 Date Made Active in Reports: 04/14/2021 Number of Days to Update: 84 Source: Department of Environment, Great Lakes, and Energy Telephone: 517-284-5136 Last EDR Contact: 10/19/2021 Next Scheduled EDR Contact: 01/31/2022 Data Release Frequency: Quarterly

CDL: Clandestine Drug Lab Listing A listing of clandestine drug lab locations.

> Date of Government Version: 01/04/2021 Date Data Arrived at EDR: 03/02/2021 Date Made Active in Reports: 05/20/2021 Number of Days to Update: 79

Source: Department of Community Health Telephone: 517-373-3740 Last EDR Contact: 10/18/2021 Next Scheduled EDR Contact: 01/31/2022 Data Release Frequency: No Update Planned

DEL PART 201: Delisted List of Contaminated Sites

A deleted site has been removed from the Part 201 List because information known to the DEQ at the time of the evaluation does not support inclusion on the Part 201 List. This designation is often applied to sites where changes in cleanup criteria resulted in a determination that the site no longer exceeds any applicable cleanup criterion. A delisted site has been removed from the Part 201 List because response actions have reduced the levels of contaminants to concentrations which meet or are below the criteria for unrestricted residential use.

Date of Government Version: 08/01/2013 Date Data Arrived at EDR: 08/01/2013 Date Made Active in Reports: 09/11/2013 Number of Days to Update: 41 Source: Department of Environment, Great Lakes, and Energy Telephone: 517-373-9541 Last EDR Contact: 07/22/2019 Next Scheduled EDR Contact: 11/04/2019 Data Release Frequency: Varies

US CDL: Clandestine Drug Labs

A listing of clandestine drug lab locations. The U.S. Department of Justice ("the Department") provides this web site as a public service. It contains addresses of some locations where law enforcement agencies reported they found chemicals or other items that indicated the presence of either clandestine drug laboratories or dumpsites. In most cases, the source of the entries is not the Department, and the Department has not verified the entry and does not guarantee its accuracy. Members of the public must verify the accuracy of all entries by, for example, contacting local law enforcement and local health departments.

Date of Government Version: 05/18/2021 Date Data Arrived at EDR: 05/18/2021 Date Made Active in Reports: 08/03/2021 Number of Days to Update: 77 Source: Drug Enforcement Administration Telephone: 202-307-1000 Last EDR Contact: 08/17/2021 Next Scheduled EDR Contact: 12/06/2021 Data Release Frequency: Quarterly

PFAS: PFAS Contaminated Sites Listing

PFAS have been widely used in numerous industrial and residential applications since the 1950a??s. Their stability and unique chemical properties produce waterproof, stain resistant, and nonstick qualities in products. They are found in some firefighting foams and a wide range of consumer products such as carpet treatments, non-stick cookware, water-resistant fabrics, food packaging materials, and personal care products.

Date of Government Version: 08/05/2021 Date Data Arrived at EDR: 08/10/2021 Date Made Active in Reports: 11/05/2021 Number of Days to Update: 87 Source: Department of Environment, Great Lakes & Energy Telephone: 517-284-9278 Last EDR Contact: 08/10/2021 Next Scheduled EDR Contact: 11/22/2021 Data Release Frequency: Varies

Local Land Records

LIENS: Lien List

An Environmental Lien is a charge, security, or encumbrance upon title to a property to secure the payment of a cost, damage, debt, obligation, or duty arising out of response actions, cleanup, or other remediation of hazardous substances or petroleum products upon a property, including (but not limited to) liens imposed pursuant to CERCLA 42 USC * 9607(1) and similar state or local laws. In other words: a lien placed upon a property's title due to an environmental condition

Date of Government Version: 10/11/2019 Date Data Arrived at EDR: 10/17/2019 Date Made Active in Reports: 12/11/2019 Number of Days to Update: 55 Source: Department of Environment, Great Lakes, and Energy Telephone: 517-241-7603 Last EDR Contact: 10/08/2021 Next Scheduled EDR Contact: 01/24/2022 Data Release Frequency: Varies

LIENS 2: CERCLA Lien Information

A Federal CERCLA ('Superfund') lien can exist by operation of law at any site or property at which EPA has spent Superfund monies. These monies are spent to investigate and address releases and threatened releases of contamination. CERCLIS provides information as to the identity of these sites and properties.

Date of Government Version: 07/29/2021 Date Data Arrived at EDR: 08/04/2021 Date Made Active in Reports: 08/31/2021 Number of Days to Update: 27 Source: Environmental Protection Agency Telephone: 202-564-6023 Last EDR Contact: 11/05/2021 Next Scheduled EDR Contact: 01/10/2022 Data Release Frequency: Semi-Annually

Records of Emergency Release Reports

HMIRS: Hazardous Materials Information Reporting System

Hazardous Materials Incident Report System. HMIRS contains hazardous material spill incidents reported to DOT.

Date of Government Version: 09/12/2021	Source: U.S. Department of Transportation
Date Data Arrived at EDR: 09/13/2021	Telephone: 202-366-4555
Date Made Active in Reports: 09/28/2021	Last EDR Contact: 09/13/2021
Number of Days to Update: 15	Next Scheduled EDR Contact: 01/03/2022
	Data Release Frequency: Quarterly

PEAS: Pollution Emergency Alerting System

Environmental pollution emergencies reported to the Department of Environmental Quality such as tanker accidents, pipeline breaks, and release of reportable quantities of hazardous substances.

Source: Department of Environment, Great Lakes, and Energy
Telephone: 517-373-8427
Last EDR Contact: 11/05/2021
Next Scheduled EDR Contact: 01/31/2022
Data Release Frequency: Quarterly

Other Ascertainable Records

RCRA NonGen / NLR: RCRA - Non Generators / No Longer Regulated

RCRAInfo is EPA's comprehensive information system, providing access to data supporting the Resource Conservation and Recovery Act (RCRA) of 1976 and the Hazardous and Solid Waste Amendments (HSWA) of 1984. The database includes selective information on sites which generate, transport, store, treat and/or dispose of hazardous waste as defined by the Resource Conservation and Recovery Act (RCRA). Non-Generators do not presently generate hazardous waste.

Date of Government Version: 09/13/2021 Date Data Arrived at EDR: 09/15/2021 Date Made Active in Reports: 10/12/2021 Number of Days to Update: 27 Source: Environmental Protection Agency Telephone: 312-886-6186 Last EDR Contact: 09/15/2021 Next Scheduled EDR Contact: 01/03/2022 Data Release Frequency: Quarterly

FUDS: Formerly Used Defense Sites

The listing includes locations of Formerly Used Defense Sites properties where the US Army Corps of Engineers is actively working or will take necessary cleanup actions.

Source: U.S. Army Corps of Engineers
Telephone: 202-528-4285
Last EDR Contact: 08/17/2021
Next Scheduled EDR Contact: 11/29/2021
Data Release Frequency: Varies

DOD: Department of Defense Sites

This data set consists of federally owned or administered lands, administered by the Department of Defense, that have any area equal to or greater than 640 acres of the United States, Puerto Rico, and the U.S. Virgin Islands.

Date of Government Version: 12/31/2005 Date Data Arrived at EDR: 11/10/2006 Date Made Active in Reports: 01/11/2007 Number of Days to Update: 62 Source: USGS Telephone: 888-275-8747 Last EDR Contact: 10/15/2021 Next Scheduled EDR Contact: 01/24/2022 Data Release Frequency: Semi-Annually

FEDLAND: Federal and Indian Lands

Federally and Indian administrated lands of the United States. Lands included are administrated by: Army Corps of Engineers, Bureau of Reclamation, National Wild and Scenic River, National Wildlife Refuge, Public Domain Land, Wilderness, Wilderness Study Area, Wildlife Management Area, Bureau of Indian Affairs, Bureau of Land Management, Department of Justice, Forest Service, Fish and Wildlife Service, National Park Service.

Date of Government Version: 04/02/2018 Date Data Arrived at EDR: 04/11/2018	Source: U.S. Geological Survey Telephone: 888-275-8747
Date Made Active in Reports: 11/06/2019	Last EDR Contact: 10/05/2021
l l	
Number of Days to Update: 574	Next Scheduled EDR Contact: 01/17/2022
	Data Release Frequency: N/A
SCRD DRYCLEANERS: State Coalition for Remediation of Drycleaners Listing The State Coalition for Remediation of Drycleaners was established in 1998, with support from the U.S. EPA Office of Superfund Remediation and Technology Innovation. It is comprised of representatives of states with established	

of Superfund Remediation and Technology Innovation. It is comprised of representatives of states with established drycleaner remediation programs. Currently the member states are Alabama, Connecticut, Florida, Illinois, Kansas, Minnesota, Missouri, North Carolina, Oregon, South Carolina, Tennessee, Texas, and Wisconsin.

Date of Government Version: 01/01/2017 Date Data Arrived at EDR: 02/03/2017 Date Made Active in Reports: 04/07/2017 Number of Days to Update: 63 Source: Environmental Protection Agency Telephone: 615-532-8599 Last EDR Contact: 11/08/2021 Next Scheduled EDR Contact: 02/21/2022 Data Release Frequency: Varies

US FIN ASSUR: Financial Assurance Information

All owners and operators of facilities that treat, store, or dispose of hazardous waste are required to provide proof that they will have sufficient funds to pay for the clean up, closure, and post-closure care of their facilities.

Date of Government Version: 09/13/2021 Date Data Arrived at EDR: 09/15/2021 Date Made Active in Reports: 09/28/2021 Number of Days to Update: 13 Source: Environmental Protection Agency Telephone: 202-566-1917 Last EDR Contact: 09/15/2021 Next Scheduled EDR Contact: 01/03/2022 Data Release Frequency: Quarterly

EPA WATCH LIST: EPA WATCH LIST

EPA maintains a "Watch List" to facilitate dialogue between EPA, state and local environmental agencies on enforcement matters relating to facilities with alleged violations identified as either significant or high priority. Being on the Watch List does not mean that the facility has actually violated the law only that an investigation by EPA or a state or local environmental agency has led those organizations to allege that an unproven violation has in fact occurred. Being on the Watch List does not represent a higher level of concern regarding the alleged violations that were detected, but instead indicates cases requiring additional dialogue between EPA, state and local agencies - primarily because of the length of time the alleged violation has gone unaddressed or unresolved.

Date of Government Version: 08/30/2013 Date Data Arrived at EDR: 03/21/2014 Date Made Active in Reports: 06/17/2014 Number of Days to Update: 88 Source: Environmental Protection Agency Telephone: 617-520-3000 Last EDR Contact: 11/01/2021 Next Scheduled EDR Contact: 02/14/2022 Data Release Frequency: Quarterly

2020 COR ACTION: 2020 Corrective Action Program List

The EPA has set ambitious goals for the RCRA Corrective Action program by creating the 2020 Corrective Action Universe. This RCRA cleanup baseline includes facilities expected to need corrective action. The 2020 universe contains a wide variety of sites. Some properties are heavily contaminated while others were contaminated but have since been cleaned up. Still others have not been fully investigated yet, and may require little or no remediation. Inclusion in the 2020 Universe does not necessarily imply failure on the part of a facility to meet its RCRA obligations.

Date of Government Version: 09/30/2017 Date Data Arrived at EDR: 05/08/2018 Date Made Active in Reports: 07/20/2018 Number of Days to Update: 73 Source: Environmental Protection Agency Telephone: 703-308-4044 Last EDR Contact: 11/05/2021 Next Scheduled EDR Contact: 02/14/2022 Data Release Frequency: Varies

TSCA: Toxic Substances Control Act

Toxic Substances Control Act. TSCA identifies manufacturers and importers of chemical substances included on the TSCA Chemical Substance Inventory list. It includes data on the production volume of these substances by plant site.

Date of Government Version: 12/31/2016 Date Data Arrived at EDR: 06/17/2020 Date Made Active in Reports: 09/10/2020 Number of Days to Update: 85 Source: EPA Telephone: 202-260-5521 Last EDR Contact: 09/17/2021 Next Scheduled EDR Contact: 12/27/2021 Data Release Frequency: Every 4 Years

TRIS: Toxic Chemical Release Inventory System

Toxic Release Inventory System. TRIS identifies facilities which release toxic chemicals to the air, water and land in reportable quantities under SARA Title III Section 313.

Date of Government Version: 12/31/2018 Date Data Arrived at EDR: 08/14/2020 Date Made Active in Reports: 11/04/2020 Number of Days to Update: 82 Source: EPA Telephone: 202-566-0250 Last EDR Contact: 08/17/2021 Next Scheduled EDR Contact: 11/29/2021 Data Release Frequency: Annually

SSTS: Section 7 Tracking Systems

Section 7 of the Federal Insecticide, Fungicide and Rodenticide Act, as amended (92 Stat. 829) requires all registered pesticide-producing establishments to submit a report to the Environmental Protection Agency by March 1st each year. Each establishment must report the types and amounts of pesticides, active ingredients and devices being produced, and those having been produced and sold or distributed in the past year.

Date of Government Version: 07/19/2021 Date Data Arrived at EDR: 07/19/2021 Date Made Active in Reports: 10/12/2021 Number of Days to Update: 85 Source: EPA Telephone: 202-564-4203 Last EDR Contact: 10/20/2021 Next Scheduled EDR Contact: 01/31/2022 Data Release Frequency: Annually

ROD: Records Of Decision

Record of Decision. ROD documents mandate a permanent remedy at an NPL (Superfund) site containing technical and health information to aid in the cleanup.

Date of Government Version: 07/29/2021 Date Data Arrived at EDR: 08/04/2021 Date Made Active in Reports: 08/31/2021 Number of Days to Update: 27 Source: EPA Telephone: 703-416-0223 Last EDR Contact: 11/05/2021 Next Scheduled EDR Contact: 12/13/2021 Data Release Frequency: Annually

RMP: Risk Management Plans

When Congress passed the Clean Air Act Amendments of 1990, it required EPA to publish regulations and guidance for chemical accident prevention at facilities using extremely hazardous substances. The Risk Management Program Rule (RMP Rule) was written to implement Section 112(r) of these amendments. The rule, which built upon existing industry codes and standards, requires companies of all sizes that use certain flammable and toxic substances to develop a Risk Management Program, which includes a(n): Hazard assessment that details the potential effects of an accidental release, an accident history of the last five years, and an evaluation of worst-case and alternative accidental releases; Prevention program that includes safety precautions and maintenance, monitoring, and employee training measures; and Emergency response program that spells out emergency health care, employee training measures and procedures for informing the public and response agencies (e.g the fire department) should an accident occur.

Date of Government Version: 05/07/2021 Date Data Arrived at EDR: 05/13/2021 Date Made Active in Reports: 08/03/2021 Number of Days to Update: 82 Source: Environmental Protection Agency Telephone: 202-564-8600 Last EDR Contact: 10/18/2021 Next Scheduled EDR Contact: 01/31/2022 Data Release Frequency: Varies

RAATS: RCRA Administrative Action Tracking System

RCRA Administration Action Tracking System. RAATS contains records based on enforcement actions issued under RCRA pertaining to major violators and includes administrative and civil actions brought by the EPA. For administration actions after September 30, 1995, data entry in the RAATS database was discontinued. EPA will retain a copy of the database for historical records. It was necessary to terminate RAATS because a decrease in agency resources made it impossible to continue to update the information contained in the database.

Date of Government Version: 04/17/1995 Date Data Arrived at EDR: 07/03/1995 Date Made Active in Reports: 08/07/1995 Number of Days to Update: 35 Source: EPA Telephone: 202-564-4104 Last EDR Contact: 06/02/2008 Next Scheduled EDR Contact: 09/01/2008 Data Release Frequency: No Update Planned

PRP: Potentially Responsible Parties

A listing of verified Potentially Responsible Parties

Date of Government Version: 12/30/2020	Source: EPA
Date Data Arrived at EDR: 01/14/2021	Telephone: 202-564-6023
Date Made Active in Reports: 03/05/2021	Last EDR Contact: 11/05/2021
Number of Days to Update: 50	Next Scheduled EDR Contact: 02/14/2022
	Data Release Frequency: Quarterly

PADS: PCB Activity Database System

PCB Activity Database. PADS Identifies generators, transporters, commercial storers and/or brokers and disposers of PCB's who are required to notify the EPA of such activities.

Date of Government Version: 11/19/2020	Source: EPA
Date Data Arrived at EDR: 01/08/2021	Telephone: 202-566-0500
Date Made Active in Reports: 03/22/2021	Last EDR Contact: 10/08/2021
Number of Days to Update: 73	Next Scheduled EDR Contact: 01/17/2022
	Data Release Frequency: Annually

ICIS: Integrated Compliance Information System

The Integrated Compliance Information System (ICIS) supports the information needs of the national enforcement and compliance program as well as the unique needs of the National Pollutant Discharge Elimination System (NPDES) program.

Date of Government Version: 11/18/2016 Date Data Arrived at EDR: 11/23/2016 Date Made Active in Reports: 02/10/2017 Number of Days to Update: 79 Source: Environmental Protection Agency Telephone: 202-564-2501 Last EDR Contact: 09/30/2021 Next Scheduled EDR Contact: 01/17/2022 Data Release Frequency: Quarterly

FTTS: FIFRA/ TSCA Tracking System - FIFRA (Federal Insecticide, Fungicide, & Rodenticide Act)/TSCA (Toxic Substances Control Act) FTTS tracks administrative cases and pesticide enforcement actions and compliance activities related to FIFRA, TSCA and EPCRA (Emergency Planning and Community Right-to-Know Act). To maintain currency, EDR contacts the Agency on a quarterly basis.

Date of Government Version: 04/09/2009	Source: EPA/Office of Prevention, Pesticides and Toxic Substances
Date Data Arrived at EDR: 04/16/2009	Telephone: 202-566-1667
Date Made Active in Reports: 05/11/2009	Last EDR Contact: 08/18/2017
Number of Days to Update: 25	Next Scheduled EDR Contact: 12/04/2017
	Data Release Frequency: No Update Planned

FTTS INSP: FIFRA/ TSCA Tracking System - FIFRA (Federal Insecticide, Fungicide, & Rodenticide Act)/TSCA (Toxic Substances Control Act) A listing of FIFRA/TSCA Tracking System (FTTS) inspections and enforcements.

Date of Government Version: 04/09/2009	Source: EPA
Date Data Arrived at EDR: 04/16/2009	Telephone: 202-566-1667
Date Made Active in Reports: 05/11/2009	Last EDR Contact: 08/18/2017
Number of Days to Update: 25	Next Scheduled EDR Contact: 12/04/2017
	Data Release Frequency: No Update Planned

MLTS: Material Licensing Tracking System

MLTS is maintained by the Nuclear Regulatory Commission and contains a list of approximately 8,100 sites which possess or use radioactive materials and which are subject to NRC licensing requirements. To maintain currency, EDR contacts the Agency on a quarterly basis.

Date of Government Version: 03/08/2021	Source: Nuclear Regulatory Commission
Date Data Arrived at EDR: 03/11/2021	Telephone: 301-415-7169
Date Made Active in Reports: 05/11/2021	Last EDR Contact: 10/18/2021
Number of Days to Update: 61	Next Scheduled EDR Contact: 01/31/2022
	Data Release Frequency: Quarterly

COAL ASH DOE: Steam-Electric Plant Operation Data

A listing of power plants that store ash in surface ponds.

Date of Government Version: 12/31/2019	Source: Department of Energy
Date Data Arrived at EDR: 12/01/2020	Telephone: 202-586-8719
Date Made Active in Reports: 02/09/2021	Last EDR Contact: 09/03/2021
Number of Days to Update: 70	Next Scheduled EDR Contact: 12/13/2021
	Data Release Frequency: Varies

COAL ASH EPA: Coal Combustion Residues Surface Impoundments List

A listing of coal combustion residues surface impoundments with high hazard potential ratings.

Date of Government Version: 01/12/2017
Date Data Arrived at EDR: 03/05/2019
Date Made Active in Reports: 11/11/2019
Number of Days to Update: 251

Source: Environmental Protection Agency Telephone: N/A Last EDR Contact: 08/31/2021 Next Scheduled EDR Contact: 12/13/2021 Data Release Frequency: Varies

PCB TRANSFORMER: PCB Transformer Registration Database

The database of PCB transformer registrations that includes all PCB registration submittals.

Date of Government Version: 09/13/2019	Source: Environmental Protection Agency
Date Data Arrived at EDR: 11/06/2019	Telephone: 202-566-0517
Date Made Active in Reports: 02/10/2020	Last EDR Contact: 11/05/2021
Number of Days to Update: 96	Next Scheduled EDR Contact: 02/14/2022
	Data Release Frequency: Varies

RADINFO: Radiation Information Database

The Radiation Information Database (RADINFO) contains information about facilities that are regulated by U.S. Environmental Protection Agency (EPA) regulations for radiation and radioactivity.

Date of Government Version: 07/01/2019 Date Data Arrived at EDR: 07/01/2019 Date Made Active in Reports: 09/23/2019 Number of Days to Update: 84 Source: Environmental Protection Agency Telephone: 202-343-9775 Last EDR Contact: 09/27/2021 Next Scheduled EDR Contact: 01/10/2022 Data Release Frequency: Quarterly

HIST FTTS: FIFRA/TSCA Tracking System Administrative Case Listing

A complete administrative case listing from the FIFRA/TSCA Tracking System (FTTS) for all ten EPA regions. The information was obtained from the National Compliance Database (NCDB). NCDB supports the implementation of FIFRA (Federal Insecticide, Fungicide, and Rodenticide Act) and TSCA (Toxic Substances Control Act). Some EPA regions are now closing out records. Because of that, and the fact that some EPA regions are not providing EPA Headquarters with updated records, it was decided to create a HIST FTTS database. It included records that may not be included in the newer FTTS database updates. This database is no longer updated.

Date of Government Version: 10/19/2006 Date Data Arrived at EDR: 03/01/2007 Date Made Active in Reports: 04/10/2007 Number of Days to Update: 40

Source: Environmental Protection Agency Telephone: 202-564-2501 Last EDR Contact: 12/17/2007 Next Scheduled EDR Contact: 03/17/2008 Data Release Frequency: No Update Planned

HIST FTTS INSP: FIFRA/TSCA Tracking System Inspection & Enforcement Case Listing

A complete inspection and enforcement case listing from the FIFRA/TSCA Tracking System (FTTS) for all ten EPA regions. The information was obtained from the National Compliance Database (NCDB). NCDB supports the implementation of FIFRA (Federal Insecticide, Fungicide, and Rodenticide Act) and TSCA (Toxic Substances Control Act). Some EPA regions are now closing out records. Because of that, and the fact that some EPA regions are not providing EPA Headquarters with updated records, it was decided to create a HIST FTTS database. It included records that may not be included in the newer FTTS database updates. This database is no longer updated.

Date of Government Version: 10/19/2006 Date Data Arrived at EDR: 03/01/2007 Date Made Active in Reports: 04/10/2007 Number of Days to Update: 40 Source: Environmental Protection Agency Telephone: 202-564-2501 Last EDR Contact: 12/17/2008 Next Scheduled EDR Contact: 03/17/2008 Data Release Frequency: No Update Planned

DOT OPS: Incident and Accident Data

Department of Transporation, Office of Pipeline Safety Incident and Accident data.

Date of Government Version: 01/02/2020	Source: Department of Transporation, Office of Pipeline Safety
Date Data Arrived at EDR: 01/28/2020	Telephone: 202-366-4595
Date Made Active in Reports: 04/17/2020	Last EDR Contact: 10/26/2021
Number of Days to Update: 80	Next Scheduled EDR Contact: 02/07/2022
	Data Release Frequency: Quarterly

CONSENT: Superfund (CERCLA) Consent Decrees

Major legal settlements that establish responsibility and standards for cleanup at NPL (Superfund) sites. Released periodically by United States District Courts after settlement by parties to litigation matters.

Date of Government Version: 06/30/2021 Date Data Arrived at EDR: 07/14/2021 Date Made Active in Reports: 07/16/2021 Number of Days to Update: 2 Source: Department of Justice, Consent Decree Library Telephone: Varies Last EDR Contact: 09/30/2021 Next Scheduled EDR Contact: 01/17/2022 Data Release Frequency: Varies

BRS: Biennial Reporting System

The Biennial Reporting System is a national system administered by the EPA that collects data on the generation and management of hazardous waste. BRS captures detailed data from two groups: Large Quantity Generators (LQG) and Treatment, Storage, and Disposal Facilities.

Date of Government Version: 12/31/2017 Date Data Arrived at EDR: 06/22/2020 Date Made Active in Reports: 11/20/2020 Number of Days to Update: 151 Source: EPA/NTIS Telephone: 800-424-9346 Last EDR Contact: 09/15/2021 Next Scheduled EDR Contact: 01/03/2022 Data Release Frequency: Biennially

INDIAN RESERV: Indian Reservations

This map layer portrays Indian administered lands of the United States that have any area equal to or greater than 640 acres.

Date of Government Version: 12/31/2014	Source: USGS
Date Data Arrived at EDR: 07/14/2015	Telephone: 202-208-3710
Date Made Active in Reports: 01/10/2017	Last EDR Contact: 10/05/2021
Number of Days to Update: 546	Next Scheduled EDR Contact: 01/17/2022
	Data Release Frequency: Semi-Annually

FUSRAP: Formerly Utilized Sites Remedial Action Program

DOE established the Formerly Utilized Sites Remedial Action Program (FUSRAP) in 1974 to remediate sites where radioactive contamination remained from Manhattan Project and early U.S. Atomic Energy Commission (AEC) operations.

Date of Government Version: 07/26/2021 Date Data Arrived at EDR: 07/27/2021 Date Made Active in Reports: 10/22/2021 Number of Days to Update: 87 Source: Department of Energy Telephone: 202-586-3559 Last EDR Contact: 11/01/2021 Next Scheduled EDR Contact: 02/14/2022 Data Release Frequency: Varies

UMTRA: Uranium Mill Tailings Sites

Uranium ore was mined by private companies for federal government use in national defense programs. When the mills shut down, large piles of the sand-like material (mill tailings) remain after uranium has been extracted from the ore. Levels of human exposure to radioactive materials from the piles are low; however, in some cases tailings were used as construction materials before the potential health hazards of the tailings were recognized.

Date of Government Version: 08/30/2019 Date Data Arrived at EDR: 11/15/2019 Date Made Active in Reports: 01/28/2020 Number of Days to Update: 74 Source: Department of Energy Telephone: 505-845-0011 Last EDR Contact: 08/12/2021 Next Scheduled EDR Contact: 11/29/2021 Data Release Frequency: Varies

LEAD SMELTER 1: Lead Smelter Sites

A listing of former lead smelter site locations.

Date of Government Version: 07/29/2021SouDate Data Arrived at EDR: 08/04/2021TeleDate Made Active in Reports: 08/31/2021LastNumber of Days to Update: 27Nex

Source: Environmental Protection Agency Telephone: 703-603-8787 Last EDR Contact: 11/05/2021 Next Scheduled EDR Contact: 01/10/2022 Data Release Frequency: Varies

LEAD SMELTER 2: Lead Smelter Sites

A list of several hundred sites in the U.S. where secondary lead smelting was done from 1931and 1964. These sites may pose a threat to public health through ingestion or inhalation of contaminated soil or dust

Date of Government Version: 04/05/2001 Date Data Arrived at EDR: 10/27/2010 Date Made Active in Reports: 12/02/2010 Number of Days to Update: 36 Source: American Journal of Public Health Telephone: 703-305-6451 Last EDR Contact: 12/02/2009 Next Scheduled EDR Contact: N/A Data Release Frequency: No Update Planned

US AIRS (AFS): Aerometric Information Retrieval System Facility Subsystem (AFS)

The database is a sub-system of Aerometric Information Retrieval System (AIRS). AFS contains compliance data on air pollution point sources regulated by the U.S. EPA and/or state and local air regulatory agencies. This information comes from source reports by various stationary sources of air pollution, such as electric power plants, steel mills, factories, and universities, and provides information about the air pollutants they produce. Action, air program, air program pollutant, and general level plant data. It is used to track emissions and compliance data from industrial plants.

Date of Government Version: 10/12/2016 Date Data Arrived at EDR: 10/26/2016 Date Made Active in Reports: 02/03/2017 Number of Days to Update: 100	Source: EPA Telephone: 202-564-2496 Last EDR Contact: 09/26/2017 Next Scheduled EDR Contact: 01/08/2018 Data Release Frequency: Annually	
US AIRS MINOR: Air Facility System Data A listing of minor source facilities.		
Date of Government Version: 10/12/2016 Date Data Arrived at EDR: 10/26/2016 Date Made Active in Reports: 02/03/2017 Number of Days to Update: 100	Source: EPA Telephone: 202-564-2496 Last EDR Contact: 09/26/2017 Next Scheduled EDR Contact: 01/08/2018 Data Release Frequency: Annually	
MINES VIOLATIONS: MSHA Violation Assessmer Mines violation and assessment information.	it Data Department of Labor, Mine Safety & Health Administration.	
Date of Government Version: 06/30/2021 Date Data Arrived at EDR: 07/01/2021 Date Made Active in Reports: 09/28/2021 Number of Days to Update: 89	Source: DOL, Mine Safety & Health Admi Telephone: 202-693-9424 Last EDR Contact: 09/09/2021 Next Scheduled EDR Contact: 12/13/2021 Data Release Frequency: Quarterly	
US MINES: Mines Master Index File Contains all mine identification numbers issued for mines active or opened since 1971. The data also includes violation information.		
Date of Government Version: 05/03/2021 Date Data Arrived at EDR: 05/25/2021 Date Made Active in Reports: 08/11/2021 Number of Days to Update: 78	Source: Department of Labor, Mine Safety and Health Administration Telephone: 303-231-5959 Last EDR Contact: 08/24/2021 Next Scheduled EDR Contact: 12/06/2021 Data Release Frequency: Semi-Annually	
US MINES 2: Ferrous and Nonferrous Metal Mines Database Listing This map layer includes ferrous (ferrous metal mines are facilities that extract ferrous metals, such as iron ore or molybdenum) and nonferrous (Nonferrous metal mines are facilities that extract nonferrous metals, such as gold, silver, copper, zinc, and lead) metal mines in the United States.		
Date of Government Version: 05/06/2020 Date Data Arrived at EDR: 05/27/2020 Date Made Active in Reports: 08/13/2020 Number of Days to Update: 78	Source: USGS Telephone: 703-648-7709 Last EDR Contact: 08/26/2021 Next Scheduled EDR Contact: 12/06/2021 Data Release Frequency: Varies	
US MINES 3: Active Mines & Mineral Plants Database Listing Active Mines and Mineral Processing Plant operations for commodities monitored by the Minerals Information Team of the USGS.		
Date of Government Version: 04/14/2011 Date Data Arrived at EDR: 06/08/2011 Date Made Active in Reports: 09/13/2011 Number of Days to Update: 97	Source: USGS Telephone: 703-648-7709 Last EDR Contact: 08/26/2021 Next Scheduled EDR Contact: 12/06/2021 Data Release Frequency: Varies	
ABANDONED MINES: Abandoned Mines An inventory of land and water impacted by past mining (primarily coal mining) is maintained by OSMRE to provide information needed to implement the Surface Mining Control and Reclamation Act of 1977 (SMCRA). The inventory contains information on the location, type, and extent of AML impacts, as well as, information on the cost associated with the reclamation of those problems. The inventory is based upon field surveys by State, Tribal, and OSMRE program officials. It is dynamic to the extent that it is modified as new problems are identified and existing problems are reclaimed.		

Date of Government Version: 06/15/2021 Date Data Arrived at EDR: 06/16/2021 Date Made Active in Reports: 08/17/2021 Number of Days to Update: 62 Source: Department of Interior Telephone: 202-208-2609 Last EDR Contact: 09/14/2021 Next Scheduled EDR Contact: 12/20/2021 Data Release Frequency: Quarterly

FINDS: Facility Index System/Facility Registry System

Facility Index System. FINDS contains both facility information and 'pointers' to other sources that contain more detail. EDR includes the following FINDS databases in this report: PCS (Permit Compliance System), AIRS (Aerometric Information Retrieval System), DOCKET (Enforcement Docket used to manage and track information on civil judicial enforcement cases for all environmental statutes), FURS (Federal Underground Injection Control), C-DOCKET (Criminal Docket System used to track criminal enforcement actions for all environmental statutes), FFIS (Federal Facilities Information System), STATE (State Environmental Laws and Statutes), and PADS (PCB Activity Data System).

Date of Government Version: 05/05/2021SDate Data Arrived at EDR: 05/18/2021TDate Made Active in Reports: 08/17/2021LNumber of Days to Update: 91N

Source: EPA Telephone: (312) 353-2000 Last EDR Contact: 08/31/2021 Next Scheduled EDR Contact: 12/13/2021 Data Release Frequency: Quarterly

DOCKET HWC: Hazardous Waste Compliance Docket Listing

A complete list of the Federal Agency Hazardous Waste Compliance Docket Facilities.

Source: Environmental Protection Agency
Telephone: 202-564-0527
Last EDR Contact: 08/26/2021
Next Scheduled EDR Contact: 12/06/2021
Data Release Frequency: Varies

UXO: Unexploded Ordnance Sites

A listing of unexploded ordnance site locations

Date of Government Version: 12/31/2018SDate Data Arrived at EDR: 07/02/2020Date Made Active in Reports: 09/17/2020Number of Days to Update: 77I

Source: Department of Defense Telephone: 703-704-1564 Last EDR Contact: 10/07/2021 Next Scheduled EDR Contact: 01/24/2022 Data Release Frequency: Varies

ECHO: Enforcement & Compliance History Information

ECHO provides integrated compliance and enforcement information for about 800,000 regulated facilities nationwide.

Date of Government Version: 06/26/2021 Date Data Arrived at EDR: 07/01/2021 Date Made Active in Reports: 09/28/2021 Number of Days to Update: 89 Source: Environmental Protection Agency Telephone: 202-564-2280 Last EDR Contact: 10/05/2021 Next Scheduled EDR Contact: 01/17/2022 Data Release Frequency: Quarterly

FUELS PROGRAM: EPA Fuels Program Registered Listing

This listing includes facilities that are registered under the Part 80 (Code of Federal Regulations) EPA Fuels Programs. All companies now are required to submit new and updated registrations.

Date of Government Version: 08/13/2021 Date Data Arrived at EDR: 08/13/2021 Date Made Active in Reports: 10/22/2021 Number of Days to Update: 70 Source: EPA Telephone: 800-385-6164 Last EDR Contact: 08/13/2021 Next Scheduled EDR Contact: 11/29/2021 Data Release Frequency: Quarterly

AIRS: Permit and Emissions Inventory Data Permit and emissions inventory data.

Date of Government Version: 06/14/2021 Date Data Arrived at EDR: 06/15/2021 Date Made Active in Reports: 09/09/2021 Number of Days to Update: 86	Source: Department of Environment, Great Lakes, and Energy Telephone: 517-373-7074 Last EDR Contact: 09/09/2021 Next Scheduled EDR Contact: 12/27/2021 Data Release Frequency: Annually	
ASBESTOS: Asbestos Notification Listing Asbestos		
Date of Government Version: 09/30/2021 Date Data Arrived at EDR: 10/12/2021 Date Made Active in Reports: 10/28/2021 Number of Days to Update: 16	Source: Department of Licensing & Regulatory Affairs Telephone: 517-284-7699 Last EDR Contact: 11/08/2021 Next Scheduled EDR Contact: 02/07/2022 Data Release Frequency: Quarterly	
BEA: Baseline Environmental Assessment Database A BEA is a document that new or prospective property owners/operations disclose to the DEQ identifying the property as a facility pursuant to Part 201 and Part 213. The Inventory of BEA Facilities overlaps in part with the Part 201 Projects facilities and Part 213 facilities. There may be more than one BEA for each facility.		
Date of Government Version: 05/11/2021 Date Data Arrived at EDR: 05/13/2021 Date Made Active in Reports: 08/10/2021 Number of Days to Update: 89	Source: Department of Environment, Great Lakes, and Energy Telephone: 517-373-9541 Last EDR Contact: 11/08/2021 Next Scheduled EDR Contact: 02/21/2022 Data Release Frequency: No Update Planned	
COAL ASH: Coal Ash Disposal Sites Coal fired power plants in Southeast Michigan	that have coal ash handling on site.	
Date of Government Version: 04/01/2021 Date Data Arrived at EDR: 04/06/2021 Date Made Active in Reports: 06/24/2021 Number of Days to Update: 79	Source: Department of Environment, Great Lakes, and Energy Telephone: 586-753-3754 Last EDR Contact: 09/24/2021 Next Scheduled EDR Contact: 01/10/2022 Data Release Frequency: Varies	
DRYCLEANERS: Drycleaning Establishments A listing of drycleaning facilities in Michigan.		
Date of Government Version: 01/07/2021 Date Data Arrived at EDR: 01/13/2021 Date Made Active in Reports: 04/01/2021 Number of Days to Update: 78	Source: Department of Environment, Great Lakes, and Energy Telephone: 517-335-4586 Last EDR Contact: 10/15/2021 Next Scheduled EDR Contact: 01/24/2022 Data Release Frequency: Quarterly	
Financial Assurance 1: Financial Assurance Information Listing Financial assurance information.		
Date of Government Version: 06/29/2021 Date Data Arrived at EDR: 06/30/2021 Date Made Active in Reports: 09/23/2021 Number of Days to Update: 85	Source: Department of Environment, Great Lakes, and Energy Telephone: 517-335-6610 Last EDR Contact: 09/24/2021 Next Scheduled EDR Contact: 01/10/2022 Data Release Frequency: Semi-Annually	
FINANCIAL ASSURANCE 3: Financial Assurance I Financial assurance information for undergrou	0	
Date of Government Version: 07/16/2021 Date Data Arrived at EDR: 07/29/2021 Date Made Active in Reports: 10/21/2021 Number of Days to Update: 84	Source: Department of Licensing & Regulatory Affairs Telephone: 517-335-7279 Last EDR Contact: 10/11/2021 Next Scheduled EDR Contact: 01/10/2022 Data Release Frequency: Varies	

Financial Assurance 2: Financial Assurance Information Listing A listing of financial assurance information for solid waste facilities. Financial assurance is intended to ensure that resources are available to pay for the cost of closure, post-closure care, and corrective measures if the owner or operator of a regulated facility is unable or unwilling to pay.		
Date of Government Version: 06/17/2021 Date Data Arrived at EDR: 06/17/2021 Date Made Active in Reports: 06/22/2021 Number of Days to Update: 5	Source: Department of Environment, Great Lakes, and Energy Telephone: 517-335-4034 Last EDR Contact: 09/15/2021 Next Scheduled EDR Contact: 01/03/2022 Data Release Frequency: Varies	
LEAD CERT: Lead Safe Housing Registry A listing of Michigan properties included in the	e Lead Safe Housing Registry.	
Date of Government Version: 03/25/2020 Date Data Arrived at EDR: 03/25/2020 Date Made Active in Reports: 06/15/2020 Number of Days to Update: 82	Source: Department of Community Health Telephone: 517-335-9699 Last EDR Contact: 08/25/2021 Next Scheduled EDR Contact: 12/13/2021 Data Release Frequency: Quarterly	
NPDES: List of Active NPDES Permits General information regarding NPDES (National Pollutant Discharge Elimination System) permits and NPDES Storm Water permits.		
Date of Government Version: 10/22/2020 Date Data Arrived at EDR: 12/23/2020 Date Made Active in Reports: 03/16/2021 Number of Days to Update: 83	Source: Department of Environment, Great Lakes, and Energy Telephone: 517-241-1300 Last EDR Contact: 10/01/2021 Next Scheduled EDR Contact: 01/10/2022 Data Release Frequency: Varies	
	s. The UIC Program is responsible for regulating the construction, wells that place fluids underground for storage or disposal.	
Date of Government Version: 07/14/2021 Date Data Arrived at EDR: 07/19/2021 Date Made Active in Reports: 09/03/2021 Number of Days to Update: 46	Source: Department of Environment, Great Lakes, and Energy Telephone: 517-241-1515 Last EDR Contact: 10/18/2021 Next Scheduled EDR Contact: 01/31/2022 Data Release Frequency: Quarterly	
WDS: Waste Data System The Waste Data System (WDS) tracks activition Waste, and Liquid Industrial Waste programs.	es at facilities regulated by the Solid Waste, Scrap Tire, Hazardous	
Date of Government Version: 03/30/2021 Date Data Arrived at EDR: 03/31/2021 Date Made Active in Reports: 06/22/2021 Number of Days to Update: 83	Source: Department of Environment, Great Lakes, and Energy Telephone: 517-284-6562 Last EDR Contact: 08/11/2021 Next Scheduled EDR Contact: 11/29/2021 Data Release Frequency: Varies	
MINES MRDS: Mineral Resources Data System Mineral Resources Data System		
Date of Government Version: 04/06/2018 Date Data Arrived at EDR: 10/21/2019 Date Made Active in Reports: 10/24/2019 Number of Days to Update: 3	Source: USGS Telephone: 703-648-6533 Last EDR Contact: 08/26/2021 Next Scheduled EDR Contact: 12/06/2021 Data Release Frequency: Varies	

Data Release Frequency: Varies

Telephone: 202-564-2497

Last EDR Contact: 09/30/2021

Next Scheduled EDR Contact: 01/17/2022 Data Release Frequency: Varies

Source: EPA

PCS ENF: Enforcement data No description is available for this data

Date of Government Version: 12/31/2014 Date Data Arrived at EDR: 02/05/2015 Date Made Active in Reports: 03/06/2015 Number of Days to Update: 29

PCS INACTIVE: Listing of Inactive PCS Permits

An inactive permit is a facility that has shut down or is no longer discharging.

Date of Government Version: 11/05/2014	Source: EPA
Date Data Arrived at EDR: 01/06/2015	Telephone: 202-564-2496
Date Made Active in Reports: 05/06/2015	Last EDR Contact: 09/30/2021
Number of Days to Update: 120	Next Scheduled EDR Contact: 01/17/2022
	Data Release Frequency: Semi-Annually

PCS: Permit Compliance System

PCS is a computerized management information system that contains data on National Pollutant Discharge Elimination System (NPDES) permit holding facilities. PCS tracks the permit, compliance, and enforcement status of NPDES facilities

Date of Government Version: 07/14/2011 Date Data Arrived at EDR: 08/05/2011 Date Made Active in Reports: 09/29/2011 Number of Days to Update: 55

Source: EPA, Office of Water Telephone: 202-564-2496 Last EDR Contact: 09/30/2021 Next Scheduled EDR Contact: 01/17/2022 Data Release Frequency: Semi-Annually

EDR HIGH RISK HISTORICAL RECORDS

EDR Exclusive Records

EDR MGP: EDR Proprietary Manufactured Gas Plants

The EDR Proprietary Manufactured Gas Plant Database includes records of coal gas plants (manufactured gas plants) compiled by EDR's researchers. Manufactured gas sites were used in the United States from the 1800's to 1950's to produce a gas that could be distributed and used as fuel. These plants used whale oil, rosin, coal, or a mixture of coal, oil, and water that also produced a significant amount of waste. Many of the byproducts of the gas production, such as coal tar (oily waste containing volatile and non-volatile chemicals), sludges, oils and other compounds are potentially hazardous to human health and the environment. The byproduct from this process was frequently disposed of directly at the plant site and can remain or spread slowly, serving as a continuous source of soil and groundwater contamination.

Date of Government Version: N/A Date Data Arrived at EDR: N/A Date Made Active in Reports: N/A Number of Days to Update: N/A

Source: EDR, Inc. Telephone: N/A Last EDR Contact: N/A Next Scheduled EDR Contact: N/A Data Release Frequency: No Update Planned

EDR Hist Auto: EDR Exclusive Historical Auto Stations

EDR has searched selected national collections of business directories and has collected listings of potential gas station/filling station/service station sites that were available to EDR researchers. EDR's review was limited to those categories of sources that might, in EDR's opinion, include gas station/filling station/service station establishments. The categories reviewed included, but were not limited to gas, gas station, gasoline station, filling station, auto, automobile repair, auto service station, service station, etc. This database falls within a category of information EDR classifies as "High Risk Historical Records", or HRHR. EDR's HRHR effort presents unique and sometimes proprietary data about past sites and operations that typically create environmental concerns, but may not show up in current government records searches.

Date of Government Version: N/A Date Data Arrived at EDR: N/A Date Made Active in Reports: N/A Number of Days to Update: N/A

Source: EDR, Inc. Telephone: N/A Last EDR Contact: N/A Next Scheduled EDR Contact: N/A Data Release Frequency: Varies

EDR Hist Cleaner: EDR Exclusive Historical Cleaners

EDR has searched selected national collections of business directories and has collected listings of potential dry cleaner sites that were available to EDR researchers. EDR's review was limited to those categories of sources that might, in EDR's opinion, include dry cleaning establishments. The categories reviewed included, but were not limited to dry cleaners, cleaners, laundry, laundromat, cleaning/laundry, wash & dry etc. This database falls within a category of information EDR classifies as "High Risk Historical Records", or HRHR. EDR's HRHR effort presents unique and sometimes proprietary data about past sites and operations that typically create environmental concerns, but may not show up in current government records searches.

Date of Government Version: N/A Date Data Arrived at EDR: N/A Date Made Active in Reports: N/A Number of Days to Update: N/A Source: EDR, Inc. Telephone: N/A Last EDR Contact: N/A Next Scheduled EDR Contact: N/A Data Release Frequency: Varies

EDR RECOVERED GOVERNMENT ARCHIVES

Exclusive Recovered Govt. Archives

RGA PART 201: Recovered Government Archive State Hazardous Waste Facilities List The EDR Recovered Government Archive State Hazardous Waste database provides a list of SHWS incidents derived from historical databases and includes many records that no longer appear in current government lists. Compiled from Records formerly available from the Department of Environmental Quality in Michigan.

Date of Government Version: N/A	Source: Department of Environment, Great Lakes, and Energy
Date Data Arrived at EDR: 07/01/2013	Telephone: N/A
Date Made Active in Reports: 12/24/2013	Last EDR Contact: 06/01/2012
Number of Days to Update: 176	Next Scheduled EDR Contact: N/A
	Data Release Frequency: Varies

RGA LF: Recovered Government Archive Solid Waste Facilities List

The EDR Recovered Government Archive Landfill database provides a list of landfills derived from historical databases and includes many records that no longer appear in current government lists. Compiled from Records formerly available from the Department of Environmental Quality in Michigan.

Date of Government Version: N/A	Source: Department of Environment, Great Lakes, and Energy
Date Data Arrived at EDR: 07/01/2013	Telephone: N/A
Date Made Active in Reports: 01/13/2014	Last EDR Contact: 06/01/2012
Number of Days to Update: 196	Next Scheduled EDR Contact: N/A
	Data Release Frequency: Varies

RGA LUST: Recovered Government Archive Leaking Underground Storage Tank The EDR Recovered Government Archive Leaking Underground Storage Tank database provides a list of LUST incidents derived from historical databases and includes many records that no longer appear in current government lists. Compiled from Records formerly available from the Department of Environmental Quality in Michigan.

Date of Government Version: N/A Date Data Arrived at EDR: 07/01/2013 Date Made Active in Reports: 12/24/2013 Number of Days to Update: 176 Source: Department of Environment, Great Lakes, and Energy Telephone: N/A Last EDR Contact: 06/01/2012 Next Scheduled EDR Contact: N/A Data Release Frequency: Varies

OTHER DATABASE(S)

Depending on the geographic area covered by this report, the data provided in these specialty databases may or may not be complete. For example, the existence of wetlands information data in a specific report does not mean that all wetlands in the area covered by the report are included. Moreover, the absence of any reported wetlands information does not necessarily mean that wetlands do not exist in the area covered by the report.

Facility and manifest data. Manifest is a docut transporters to a tsd facility.	ument that lists and tracks hazardous waste from the generator through
Date of Government Version: 07/23/2021 Date Data Arrived at EDR: 08/10/2021 Date Made Active in Reports: 11/08/2021 Number of Days to Update: 90	Source: Department of Energy & Environmental Protection Telephone: 860-424-3375 Last EDR Contact: 08/10/2021 Next Scheduled EDR Contact: 11/22/2021 Data Release Frequency: No Update Planned
NJ MANIFEST: Manifest Information Hazardous waste manifest information.	
Date of Government Version: 12/31/2018 Date Data Arrived at EDR: 04/10/2019 Date Made Active in Reports: 05/16/2019 Number of Days to Update: 36	Source: Department of Environmental Protection Telephone: N/A Last EDR Contact: 10/05/2021 Next Scheduled EDR Contact: 01/17/2022 Data Release Frequency: Annually
NY MANIFEST: Facility and Manifest Data Manifest is a document that lists and tracks h facility.	nazardous waste from the generator through transporters to a TSD
Date of Government Version: 01/01/2019 Date Data Arrived at EDR: 04/29/2020 Date Made Active in Reports: 07/10/2020 Number of Days to Update: 72	Source: Department of Environmental Conservation Telephone: 518-402-8651 Last EDR Contact: 10/29/2021 Next Scheduled EDR Contact: 02/07/2022 Data Release Frequency: Quarterly
PA MANIFEST: Manifest Information Hazardous waste manifest information.	
Date of Government Version: 06/30/2018 Date Data Arrived at EDR: 07/19/2019 Date Made Active in Reports: 09/10/2019 Number of Days to Update: 53	Source: Department of Environmental Protection Telephone: 717-783-8990 Last EDR Contact: 10/07/2021 Next Scheduled EDR Contact: 01/24/2022 Data Release Frequency: Annually
RI MANIFEST: Manifest information Hazardous waste manifest information	
Date of Government Version: 12/31/2019 Date Data Arrived at EDR: 02/11/2021 Date Made Active in Reports: 02/24/2021 Number of Days to Update: 13	Source: Department of Environmental Management Telephone: 401-222-2797 Last EDR Contact: 08/11/2021 Next Scheduled EDR Contact: 11/29/2021 Data Release Frequency: Annually
WI MANIFEST: Manifest Information Hazardous waste manifest information.	
Date of Government Version: 05/31/2018 Date Data Arrived at EDR: 06/19/2019 Date Made Active in Reports: 09/03/2019 Number of Days to Update: 76	Source: Department of Natural Resources Telephone: N/A Last EDR Contact: 09/01/2021 Next Scheduled EDR Contact: 12/20/2021 Data Release Frequency: Annually
Oil/Gas Pipelines Source: Endeavor Business Media Petroleum Bundle (Crude Oil, Refined Products	, Petrochemicals, Gas Liquids (LPG/NGL), and Specialty

Gases (Miscellaneous)) N = Natural Gas Bundle (Natural Gas, Gas Liquids (LPG/NGL), and Specialty Gases (Miscellaneous)). This map includes information copyrighted by Endeavor Business Media. This information is provided on a best effort basis and Endeavor Business Media does not guarantee its accuracy nor warrant its fitness for any particular purpose. Such information has been reprinted with the permission of Endeavor Business Media.

Electric Power Transmission Line Data

Source: Endeavor Business Media

This map includes information copyrighted by Endeavor Business Media. This information is provided on a best effort basis and Endeavor Business Media does not guarantee its accuracy nor warrant its fitness for any particular purpose. Such information has been reprinted with the permission of Endeavor Business Media.

Sensitive Receptors: There are individuals deemed sensitive receptors due to their fragile immune systems and special sensitivity to environmental discharges. These sensitive receptors typically include the elderly, the sick, and children. While the location of all sensitive receptors cannot be determined, EDR indicates those buildings and facilities - schools, daycares, hospitals, medical centers, and nursing homes - where individuals who are sensitive receptors are likely to be located.

AHA Hospitals:

Source: American Hospital Association, Inc.

Telephone: 312-280-5991

The database includes a listing of hospitals based on the American Hospital Association's annual survey of hospitals.

Medical Centers: Provider of Services Listing

Source: Centers for Medicare & Medicaid Services

Telephone: 410-786-3000

A listing of hospitals with Medicare provider number, produced by Centers of Medicare & Medicaid Services,

a federal agency within the U.S. Department of Health and Human Services.

Nursing Homes

Source: National Institutes of Health

Telephone: 301-594-6248

Information on Medicare and Medicaid certified nursing homes in the United States.

Public Schools

Source: National Center for Education Statistics

Telephone: 202-502-7300

The National Center for Education Statistics' primary database on elementary

and secondary public education in the United States. It is a comprehensive, annual, national statistical database of all public elementary and secondary schools and school districts, which contains data that are

comparable across all states.

Private Schools

Source: National Center for Education Statistics Telephone: 202-502-7300

The National Center for Education Statistics' primary database on private school locations in the United States.

Daycare Centers: Day Care Centers, Group & Family Homes

Source: Bureau of REgulatory Services Telephone: 517-373-8300

Flood Zone Data: This data was obtained from the Federal Emergency Management Agency (FEMA). It depicts 100-year and 500-year flood zones as defined by FEMA. It includes the National Flood Hazard Layer (NFHL) which incorporates Flood Insurance Rate Map (FIRM) data and Q3 data from FEMA in areas not covered by NFHL.

Source: FEMA Telephone: 877-336-2627 Date of Government Version: 2003, 2015

NWI: National Wetlands Inventory. This data, available in select counties across the country, was obtained by EDR in 2002, 2005 and 2010 from the U.S. Fish and Wildlife Service.

State Wetlands Data: Wetlands Inventory Source: Department of Natural Resources Telephone: 517-241-2254

Current USGS 7.5 Minute Topographic Map Source: U.S. Geological Survey

STREET AND ADDRESS INFORMATION

© 2015 TomTom North America, Inc. All rights reserved. This material is proprietary and the subject of copyright protection and other intellectual property rights owned by or licensed to Tele Atlas North America, Inc. The use of this material is subject to the terms of a license agreement. You will be held liable for any unauthorized copying or disclosure of this material.

GEOCHECK ®- PHYSICAL SETTING SOURCE ADDENDUM

TARGET PROPERTY ADDRESS

353 S MAIN 353 S MAIN ANN ARBOR, MI 48104

TARGET PROPERTY COORDINATES

Latitude (North):	42.278115 - 42° 16' 41.21"
Longitude (West):	83.748302 - 83° 44' 53.89"
Universal Tranverse Mercator:	Zone 17
UTM X (Meters):	273371.3
UTM Y (Meters):	4684100.0
Elevation:	840 ft. above sea level

USGS TOPOGRAPHIC MAP

Target Property Map:	14468119 ANN ARBOR EAST, MI
Version Date:	2019
Northwest Map:	14468121 ANN ARBOR WEST, MI
Version Date:	2019

EDR's GeoCheck Physical Setting Source Addendum is provided to assist the environmental professional in forming an opinion about the impact of potential contaminant migration.

Assessment of the impact of contaminant migration generally has two principle investigative components:

- Groundwater flow direction, and
 Groundwater flow velocity.

Groundwater flow direction may be impacted by surface topography, hydrology, hydrogeology, characteristics of the soil, and nearby wells. Groundwater flow velocity is generally impacted by the nature of the geologic strata.

GROUNDWATER FLOW DIRECTION INFORMATION

Groundwater flow direction for a particular site is best determined by a qualified environmental professional using site-specific well data. If such data is not reasonably ascertainable, it may be necessary to rely on other sources of information, such as surface topographic information, hydrologic information, hydrogeologic data collected on nearby properties, and regional groundwater flow information (from deep aquifers).

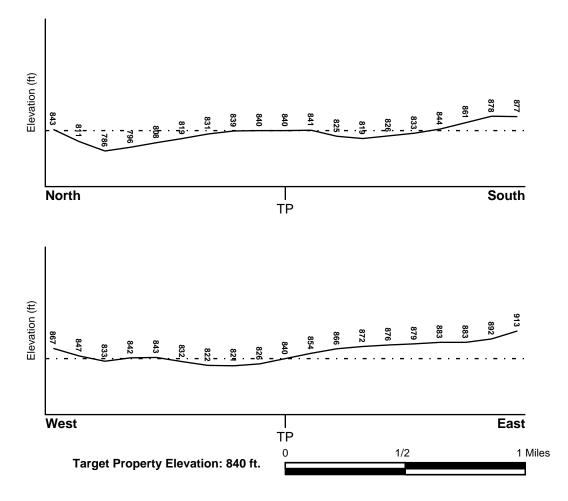
TOPOGRAPHIC INFORMATION

Surface topography may be indicative of the direction of surficial groundwater flow. This information can be used to assist the environmental professional in forming an opinion about the impact of nearby contaminated properties or, should contamination exist on the target property, what downgradient sites might be impacted.

TARGET PROPERTY TOPOGRAPHY

General Topographic Gradient: General WSW

SURROUNDING TOPOGRAPHY: ELEVATION PROFILES



Source: Topography has been determined from the USGS 7.5' Digital Elevation Model and should be evaluated on a relative (not an absolute) basis. Relative elevation information between sites of close proximity should be field verified.

HYDROLOGIC INFORMATION

Surface water can act as a hydrologic barrier to groundwater flow. Such hydrologic information can be used to assist the environmental professional in forming an opinion about the impact of nearby contaminated properties or, should contamination exist on the target property, what downgradient sites might be impacted.

Refer to the Physical Setting Source Map following this summary for hydrologic information (major waterways and bodies of water).

FEMA FLOOD ZONE

Flood Plain Panel at Target Property	FEMA Source Type
26161C0263E	FEMA FIRM Flood data
Additional Panels in search area:	FEMA Source Type
26161C0261E 26161C0242E 26161C0244E	FEMA FIRM Flood data FEMA FIRM Flood data FEMA FIRM Flood data
NATIONAL WETLAND INVENTORY	
NWI Quad at Target Property ANN ARBOR EAST	NWI Electronic <u>Data Coverage</u> YES - refer to the Overview Map and Detail Map

HYDROGEOLOGIC INFORMATION

Hydrogeologic information obtained by installation of wells on a specific site can often be an indicator of groundwater flow direction in the immediate area. Such hydrogeologic information can be used to assist the environmental professional in forming an opinion about the impact of nearby contaminated properties or, should contamination exist on the target property, what downgradient sites might be impacted.

Site-Specific Hydrogeological Data*:		
Search Radius:	1.25 miles	
Status:	Not found	

AQUIFLOW®

Search Radius: 1.000 Mile.

EDR has developed the AQUIFLOW Information System to provide data on the general direction of groundwater flow at specific points. EDR has reviewed reports submitted by environmental professionals to regulatory authorities at select sites and has extracted the date of the report, groundwater flow direction as determined hydrogeologically, and the depth to water table.

LOCATION	GENERAL DIRECTION
FROM TP	GROUNDWATER FLOW
0 - 1/8 Mile SSW	ENE
1/4 - 1/2 Mile NW	NNW
1/4 - 1/2 Mile NW	Ν
1/2 - 1 Mile SE	NNW
1/2 - 1 Mile NNE	ENE
1/2 - 1 Mile South	NE
	FROM TP 0 - 1/8 Mile SSW 1/4 - 1/2 Mile NW 1/4 - 1/2 Mile NW 1/2 - 1 Mile SE 1/2 - 1 Mile NNE

	LOCATION	GENERAL DIRECTION
MAP ID	FROM TP	GROUNDWATER FLOW
11	1/2 - 1 Mile North	Not Reported
14	1/2 - 1 Mile South	VARIES
1G	1/2 - 1 Mile North	Not Reported
2G	1/2 - 1 Mile NNE	ENE
3G	1/4 - 1/2 Mile NW	Ν
4G	1/4 - 1/2 Mile NW	NNW
5G	0 - 1/8 Mile SSW	ENE
6G	1/2 - 1 Mile SE	NNW
7G	1/2 - 1 Mile South	NE
8G	1/2 - 1 Mile South	VARIES

For additional site information, refer to Physical Setting Source Map Findings.

GROUNDWATER FLOW VELOCITY INFORMATION

Groundwater flow velocity information for a particular site is best determined by a qualified environmental professional using site specific geologic and soil strata data. If such data are not reasonably ascertainable, it may be necessary to rely on other sources of information, including geologic age identification, rock stratigraphic unit and soil characteristics data collected on nearby properties and regional soil information. In general, contaminant plumes move more quickly through sandy-gravelly types of soils than silty-clayey types of soils.

GEOLOGIC INFORMATION IN GENERAL AREA OF TARGET PROPERTY

Geologic information can be used by the environmental professional in forming an opinion about the relative speed at which contaminant migration may be occurring.

ROCK STRATIGRAPHIC UNIT

GEOLOGIC AGE IDENTIFICATION

Era:	Paleozoic	Category:	Stratified Sequence
System:	Mississippian		
Series:	Osagean and Kinderhookian Series		
Code:	M1 (decoded above as Era, System & S	Series)	

Geologic Age and Rock Stratigraphic Unit Source: P.G. Schruben, R.E. Arndt and W.J. Bawiec, Geology of the Conterminous U.S. at 1:2,500,000 Scale - a digital representation of the 1974 P.B. King and H.M. Beikman Map, USGS Digital Data Series DDS - 11 (1994).

DOMINANT SOIL COMPOSITION IN GENERAL AREA OF TARGET PROPERTY

The U.S. Department of Agriculture's (USDA) Soil Conservation Service (SCS) leads the National Cooperative Soil Survey (NCSS) and is responsible for collecting, storing, maintaining and distributing soil survey information for privately owned lands in the United States. A soil map in a soil survey is a representation of soil patterns in a landscape. Soil maps for STATSGO are compiled by generalizing more detailed (SSURGO) soil survey maps. The following information is based on Soil Conservation Service STATSGO data.

Soil Component Name:	BOYER	
Soil Surface Texture:	sandy loam	
Hydrologic Group:	Class B - Moderate infiltration rates. Deep and moderately deep, moderately well and well drained soils with moderately coarse textures.	
Soil Drainage Class:	Well drained. Soils have intermediate water holding capacity. Depth to water table is more than 6 feet.	
Hydric Status: Soil does not meet the requirements for a hydric soil.		
Corrosion Potential - Uncoated Steel: LOW		

Depth to Bedrock Min:	> 60 inches
-----------------------	-------------

Depth to Bedrock Max: > 60 inches

	Soil Layer Information						
	Bou	Indary		Classif	fication		
Layer	Upper	Lower	Soil Texture Class	AASHTO Group	Unified Soil	Permeability Rate (in/hr)	Soil Reaction (pH)
1	0 inches	7 inches	sandy loam	Granular materials (35 pct. or less passing No. 200), Silty, or Clayey Gravel and Sand.	COARSE-GRAINED SOILS, Sands, Sands with fines, Silty Sand.	Max: 6.00 Min: 2.00	Max: 7.30 Min: 5.60
2	7 inches	18 inches	loamy sand	Granular materials (35 pct. or less passing No. 200), Silty, or Clayey Gravel and Sand.	COARSE-GRAINED SOILS, Sands, Sands with fines, Silty Sand.	Max: 6.00 Min: 2.00	Max: 7.30 Min: 5.60
3	18 inches	34 inches	sandy loam	Granular materials (35 pct. or less passing No. 200), Silty, or Clayey Gravel and Sand.	COARSE-GRAINED SOILS, Sands, Sands with fines, Clayey sand.	Max: 6.00 Min: 2.00	Max: 7.80 Min: 5.60
4	34 inches	60 inches	gravelly - sand	Granular materials (35 pct. or less passing No. 200), Stone Fragments, Gravel and Sand.	COARSE-GRAINED SOILS, Sands, Clean Sands, Poorly graded sand.	Max: 20.00 Min: 20.00	Max: 8.40 Min: 7.40

OTHER SOIL TYPES IN AREA

Based on Soil Conservation Service STATSGO data, the following additional subordinant soil types may appear within the general area of target property.

Soil Surface Textures:	loamy sand muck loam
Surficial Soil Types:	loamy sand muck loam
Shallow Soil Types:	silty clay loam sandy loam clay loam
Deeper Soil Types:	sand sand and gravel stratified clay loam loam

coarse sand muck

LOCAL / REGIONAL WATER AGENCY RECORDS

EDR Local/Regional Water Agency records provide water well information to assist the environmental professional in assessing sources that may impact ground water flow direction, and in forming an opinion about the impact of contaminant migration on nearby drinking water wells.

WELL SEARCH DISTANCE INFORMATION

DATABASE	SEARCH DISTANCE (miles)
Federal USGS	1.000
Federal FRDS PWS	Nearest PWS within 1 mile
State Database	1.000

FEDERAL USGS WELL INFORMATION

		LOCATION
MAP ID	WELL ID	FROM TP
No Wells Found		

FEDERAL FRDS PUBLIC WATER SUPPLY SYSTEM INFORMATION

MAP ID	WELL ID	LOCATION FROM TP
6	MI0003940	1/4 - 1/2 Mile NNE

Note: PWS System location is not always the same as well location.

STATE DATABASE WELL INFORMATION

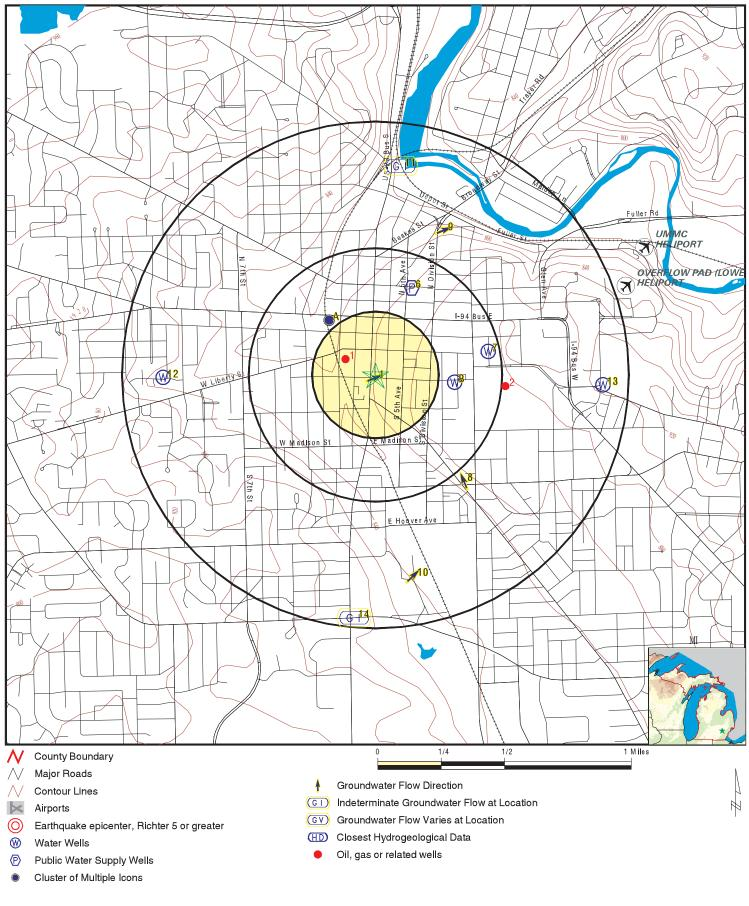
MAP ID	WELL ID	LOCATION FROM TP
B4	MI4000000341993	1/4 - 1/2 Mile East
B5	MI400000341992	1/4 - 1/2 Mile East
7	MI400000340453	1/4 - 1/2 Mile ENE
12	MI400000328645	1/2 - 1 Mile West
13	MI400000338139	1/2 - 1 Mile East

OTHER STATE DATABASE INFORMATION

STATE OIL/GAS WELL INFORMATION

MAP ID	WELL ID	LOCATION FROM TP
1	MIOG12000089860	1/8 - 1/4 Mile WNW
2	MIOG12000089959	1/2 - 1 Mile East

PHYSICAL SETTING SOURCE MAP - 6744442.11s



ADDRESS: 353 S Main CONTACT: Julie Pratt Ann Arbor MI 48104 INQUIRY #: 6744442.11s LAT/LONG: 42.278115 / 83.748302 DATE: November 10, 2021 4:16 pm	Ann Arbor MI 48104 INQUIRY #: 6744442.11s	LLC
--	---	-----

Map ID Direction Distance Elevation					Database	EDR ID Number
1 SSW 0 - 1/8 Mile Higher	Deepest Wa	er Flow: Water Table Depth: ater Table Depth: ater Table Depth:	810318 ENE 20 112 Not Reported 12/1991		AQUIFLOW	39436
A2 NW 1/4 - 1/2 Mile Lower	Deepest Wa	er Flow: Water Table Depth: ater Table Depth: ater Table Depth:	810148 NNW Not Reported Not Reported 6 04/23/1996		AQUIFLOW	45873
A3 NW 1/4 - 1/2 Mile Lower	Deepest Wa	er Flow: Water Table Depth: ater Table Depth: ater Table Depth:	810075 N 6.16 6.90 Not Reported 04/1990		AQUIFLOW	63226
B4 East 1/4 - 1/2 Mile Higher					MI WELLS	MI400000341993
Well ID: Owner: Well Type: Well Status: Well Supply Driller ID: Other Metho Casing Type Case Diame Screen Star Static Water Test Drawdo Test Water I Well Grouter	Serial #: od Info: e: eter (in): t Depth: · Level: own Depth: Flow Rate:	81000020948 MAYNARD HOU: Heat Pump Return Active Not Reported 81-2014 Not Reported PVC Plastic 8 44 66 0 0 Y	SE ASSOCIATES LLC n	Permit #: Well Depth: Other Type Info: Other Status Info: Well #: Drill Method: Construction Date: Other Casing Info: Casing Depth (ft): Screen End Depth: Flowing: Test Hours: Test Method: Elevation:	2014 00306 95 Not Reporte Not Reporte Rotary 2014-07-11 Not Reporte 44 96 N 0 Air 0	ed ed ed 00:00:00
B5 East 1/4 - 1/2 Mile Higher					MI WELLS	MI400000341992
Well ID: Owner: Well Type: Well Status: Well Supply Driller ID: Other Metho Casing Type	Serial #: od Info:	81000020947 MAYNARD HOU: Heat Pump Supp Active Not Reported 81-2014 Not Reported PVC Plastic	SE ASSOCIATES LLC ly	Permit #: Well Depth: Other Type Info: Other Status Info: Well #: Drill Method: Construction Date: Other Casing Info:	2014 00307 171 Not Reporte Not Reporte Rotary 2014-07-11 Not Reporte	ed ed ed 00:00:00

Casing Depth (ft):

Flowing:

Test Hours:

Screen End Depth:

156

171

Ν

1

Case Diameter (in): Screen Start Depth: Static Water Level: Test Drawdown Depth: Test Water Flow Rate: Well Grouted:

8

156

68

78

Test Drawdown Depth: Test Water Flow Rate: Well Grouted:	78 200 Y	Test Hours: Test Method: Elevation:	1 Air O
6 NNE 1/4 - 1/2 Mile Higher		F	RDS PWS MI0003940
Epa region:	05	State:	МІ
Pwsid:	MI0003940	Pwsname:	LOCH ALPINE SANITARY AUTHORITY
Cityserved:	Not Reported	Stateserved:	MI
Zipserved:	Not Reported	Fipscounty:	26161
Status:	Active	Retpopsrvd:	1608
Pwssvcconn:	536	Psource longname:	Groundwater
Pwstype:	CWS	Owner:	Local_Govt
Contact:	CLARK, SPAULDING	Contactorgname:	CLARK, SPAULDING
Contactphone:	Not Reported	Contactaddress1:	827 North Zeeb Road
Contactaddress2:	Not Reported	Contactcity:	ANN ARBOR
Contactstate:	MI	Contactzip:	48103
Pwsactivitycode:	A	·	
Pwsid:	MI0003940	Facid:	8249
Facname:	IRON REMOVAL PLANT	Factype:	Treatment_plant
Facactivitycode:	A	Trtobjective:	iron removal
Trtprocess:	filtration, pressure sand	Factypecode:	ТР
Pwsid:	MI0003940	Facid:	8249
Facname:	IRON REMOVAL PLANT	Factype:	Treatment_plant
Facactivitycode:	A	Trtobjective:	disinfection
Trtprocess:	hypochlorination, pre	Factypecode:	ТР
Pwsid:	MI0003940	Facid:	8249
Facname:	IRON REMOVAL PLANT	Factype:	Treatment_plant
Facactivitycode:	A	Trtobjective:	manganese removal
Trtprocess:	filtration, greensand	Factypecode:	ТР
PWS ID:	MI0003940	PWS name:	LOCH ALPINE SANITARY AUTHORITY
Address:	4530 WEST HURON RIVER DRI		
Care of:	LOCH ALPINE SANITARY AUTH		
City:	ANN ARBOR	State:	MI
Zip:	48103	Owner:	LOCH ALPINE SANITARY AUTHORITY
Source code:	Ground water	Population:	1233
PWS ID:	MI0003940	PWS type:	Not Reported
PWS name:	Not Reported	PWS address:	Not Reported
PWS city:	Not Reported	PWS state:	Not Reported
PWS zip:	Not Reported	County:	WASHTENAW
Source:	Ground water	Treatment Objective:	CORROSION CONTROL
Process:	INHIBITOR, POLYPHOSPHATE	Population:	1233
County:	WASHTENAW	Source:	Ground water
Treatment Objective:	DISINFECTION	Process:	HYPOCHLORINATION, POST
Population:	1233		
PWS ID:	MI0003940	Activity status:	Active
Date system activated:	Not Reported	Date system deactivated:	Not Reported

Retail population: System address:	00001071 LOCH ALPINE SANITARY A	System name: UTHORITY	LOCH ALPINE SANITARY AUTHORITY
System address: System city: System zip:	4530 WEST HURON RIVER ANN ARBOR 48103	DRIVE System state:	МІ
Population served:	1,001 - 2,500 Persons	Treatment:	Treated
Latitude:	421659	Longitude:	0834444

7 ENE 1/4 - 1/2 Mile Higher

MI WELLS

MI400000340453

Well ID: Owner: Well Status Well Status Well Supply Driller ID: Other Meth Casing Typ Case Diam Screen Sta Static Wate Test Drawd Test Water Well Groute	/ Serial #: od Info: e: eter (in): rt Depth: er Level: lown Depth: Flow Rate:	81000019069 THE BELL TOWE Irrigation Active Not Reported 81-2014 Not Reported PVC Plastic 8 162 66 172 200 Y	ER HOTEL	Permit #: Well Depth: Other Type Info: Other Status Info: Well #: Drill Method: Construction Date: Other Casing Info: Casing Depth (ft): Screen End Depth: Flowing: Test Hours: Test Method: Elevation:	2010 00118 172 Not Reporte Not Reporte Rotary 2010-06-26 Not Reporte 152 172 N 2 Air 0	ed ed ed 00:00:00
8 SE 1/2 - 1 Mile Higher	Deepest Wa	er Flow: Water Table Depth: ater Table Depth: ater Table Depth:	810427 NNW Not Reported Not Reported 25.3 09/24/1996		AQUIFLOW	39435
9 NNE 1/2 - 1 Mile Lower	Deepest Wa	er Flow: Water Table Depth: ater Table Depth: ater Table Depth:	810292 ENE Not Reported Not Reported 7 01/10/1992		AQUIFLOW	39428
10 South 1/2 - 1 Mile Higher	Deepest Wa	er Flow: Water Table Depth: ater Table Depth: ater Table Depth:	810159 NE Not Reported Not Reported 7 09/30/1996		AQUIFLOW	45907

Map ID Direction Distance Elevation					Database	EDR ID Number
11 North 1/2 - 1 Mile Lower	Deepest Wa	er Flow: Water Table Depth: ater Table Depth: ater Table Depth:	Not Reported Not Reported Not Reported Not Reported 3.5 12/17/1991		AQUIFLOW	45843
12 West 1/2 - 1 Mile Higher					MI WELLS	MI400000328645
Well ID: Owner: Well Type: Well Status: Well Supply Driller ID: Other Metho Casing Type Case Diame Screen Start Static Water Test Drawdo Test Water F Well Grouted	Serial #: od Info: e: teter (in): t Depth: Devel: own Depth: Flow Rate:	8100005043 CITY OF ANN AF Type I Public Active 220 Not Reported Unknown 28 Not Reported 999.99 0 1250 Y	RBOR	Permit #: Well Depth: Other Type Info: Other Status Info: Well #: Drill Method: Construction Date: Other Casing Info: Casing Depth (ft): Screen End Depth: Flowing: Test Hours: Test Hours: Test Method: Elevation:	Not Reporte 173 Not Reporte ANN ARBO Unknown 1962-01-01 Not Reporte 132 Not Reporte N 0 Unknown 850	ed ed R WELL #1 MONTGOMERY 00:00:00 ed
13 East 1/2 - 1 Mile Higher					MI WELLS	MI400000338139
Well ID: Owner: Well Type: Well Status: Well Supply Driller ID: Other Metho Casing Type Case Diame Screen Start Static Water Test Drawdo Test Water F Well Grouted	Serial #: od Info: e: teter (in): t Depth: Level: own Depth: Flow Rate:	81000017416 FOREST HILLS (Irrigation Active Not Reported 81-2215 Not Reported PVC Plastic 5 181 110 0 30 Y	CEMETERY	Permit #: Well Depth: Other Type Info: Other Status Info: Well #: Drill Method: Construction Date: Other Casing Info: Casing Depth (ft): Screen End Depth: Flowing: Test Hours: Test Method: Elevation:	WEL2006-0 192 Not Reporte Not Reporte Rotary 2006-09-06 Not Reporte 181 191 N 4 Air 0	ed ed ed 00:00:00
14 South 1/2 - 1 Mile Higher	Deepest Wa	er Flow: Water Table Depth: ater Table Depth: ater Table Depth:	810343 VARIES 3 7 Not Reported 03/18/1997		AQUIFLOW	63203

Map ID Direction Distance Elevation			Database	EDR ID Number
1G North 1/2 - 1 Mile Lower	Site ID: Groundwater Flow: Shallowest Water Table Depth: Deepest Water Table Depth: Average Water Table Depth: Date:	Not Reported Not Reported Not Reported Not Reported 3.5 12/17/1991	AQUIFLOW	45843
2G NNE 1/2 - 1 Mile Lower	Site ID: Groundwater Flow: Shallowest Water Table Depth: Deepest Water Table Depth: Average Water Table Depth: Date:	810292 ENE Not Reported Not Reported 7 01/10/1992	AQUIFLOW	39428
3G NW 1/4 - 1/2 Mile Lower	Site ID: Groundwater Flow: Shallowest Water Table Depth: Deepest Water Table Depth: Average Water Table Depth: Date:	810075 N 6.16 6.90 Not Reported 04/1990	AQUIFLOW	63226
4G NW 1/4 - 1/2 Mile Lower	Site ID: Groundwater Flow: Shallowest Water Table Depth: Deepest Water Table Depth: Average Water Table Depth: Date:	810148 NNW Not Reported Not Reported 6 04/23/1996	AQUIFLOW	45873
5G SSW 0 - 1/8 Mile Lower	Site ID: Groundwater Flow: Shallowest Water Table Depth: Deepest Water Table Depth: Average Water Table Depth: Date:	810318 ENE 20 112 Not Reported 12/1991	AQUIFLOW	39436
6G SE 1/2 - 1 Mile Lower	Site ID: Groundwater Flow: Shallowest Water Table Depth: Deepest Water Table Depth: Average Water Table Depth: Date:	810427 NNW Not Reported Not Reported 25.3 09/24/1996	AQUIFLOW	39435
7G South 1/2 - 1 Mile Lower	Site ID: Groundwater Flow: Shallowest Water Table Depth: Deepest Water Table Depth: Average Water Table Depth: Date:	810159 NE Not Reported Not Reported 7 09/30/1996	AQUIFLOW	45907

			Database	EDR ID Number
roundwater Flow: hallowest Water Table Depth: eepest Water Table Depth: verage Water Table Depth:	7 Not Reported		AQUIFLOW	63203
r h e	oundwater Flow: allowest Water Table Depth: eepest Water Table Depth:	oundwater Flow:VARIEShallowest Water Table Depth:3hepest Water Table Depth:7herage Water Table Depth:Not Reported	oundwater Flow: VARIES hallowest Water Table Depth: 3 pepest Water Table Depth: 7 rerage Water Table Depth: Not Reported	te ID: 810343 oundwater Flow: VARIES AQUIFLOW hallowest Water Table Depth: 3 beepest Water Table Depth: 7 rerage Water Table Depth: Not Reported

Map ID Direction Distance

Database

EDR ID Number

1 WNW 1/8 - 1/4 Mile

API Well #: Completion: Well Status: Slant: True Vertical Depth: Formation Tops: **Production Formation:** Lease Name: Operator #: Company Name: Surface Owner: Federally Owned Land: Plug Date:

21161611317000 0 **Plugging Approved** V 0 Not Reported Not Reported Ann Arbor Courthouse 2222 Unknown Not Reported 0 Not Reported

OIL_GAS MIOG12000089860

- Permit #: Well Type: Bore Type: Total Depth Drilled: Deepest Formation: Field Name: Production Unit #: Well #:
- State Owned Land: Permit Date: H2S Concentration:

NP02291 Not Reported Mineral (Non-Confidential) 770 TRAVERSE GROUP Not Reported Not Reported 1

0 Not Reported 0

2 Ēast 1/2 - 1 Mile

API Well #: Completion: Well Status: Slant: True Vertical Depth: Formation Tops: Production Formation: Lease Name: Operator #: Company Name: Surface Owner: Federally Owned Land: Plug Date:

21161612317000 0 **Plugging Approved** V 0 Not Reported Not Reported Ann Arbor Campus Well 2222 Unknown Not Reported 0 Not Reported

Permit #: Well Type: Bore Type: Total Depth Drilled: **Deepest Formation:** Field Name: Production Unit #: Well #:

Not Reported Not Reported 1

OIL_GAS

State Owned Land: Permit Date: H2S Concentration: 0 MIOG12000089959

NP21909 Not Reported Mineral (Non-Confidential) 1326 Not Reported

0 Not Reported

AREA RADON INFORMATION

State Database: MI Radon

Radon Test Results

Zipcode	Test Date	LT Sign	Result
48104	4/28/1997		1.5
48104	8/20/1996		1.5
48104	8/17/1996		1.5
48104	2/9/2006		1.6
48104	4/27/2001		1.6
48104	11/1/1999		18.4
48104	2/9/2009		2.1
48104	11/2/2009		2.1
48104	10/29/2009		2.1
48104	4/1/1998		2.0
48104	4/4/2009		4.5
48104	10/5/1998		4.4
48104	3/25/1996		4.4
48104	2/7/2006		4.3
48104	4/24/2008		4.3
48104	11/1/1999		4.2
48104	1/24/2009		4.2
48104	11/19/2001		4.0
48104	8/12/2003		4.4
48104	6/11/2001		4.3
48104	10/17/1995		4.1
48104	4/14/1997		4.1
48104	11/13/1995		4.1
48104	10/5/1998		4.1
48104	6/7/2008		4.0
48104	4/2/1999		4.0
48104	4/6/1999		4.6
48104	2/13/2006		4.4
48104	8/30/2007		4.4
48104	7/1/2002		4.1
48104	8/25/1994		4.6
48104	8/27/2009		4.6
48104	1/15/1999		4.5
48104	11/17/1997		4.5
48104	6/16/2003		4.2
48104	3/13/2004		4.2
48104	5/7/2005		4.5
48104	3/27/1999		4.3
48104	11/23/1998		4.3
48104	8/6/2003		4.3
48104	2/9/2009		4.1
48104	2/16/2007		4.5
48104	10/29/2007		4.5
48104	4/27/2000		4.5
48104	1/20/2005		1.9
48104	4/20/2006		1.9
48104			1.0
10104			

40404	3/7/2006	1.9
48104	12/11/1996	1.9
48104	5/26/1998	1.9 1.9
48104 48104	3/1/1999 1/25/2003	1.9
48104	3/29/2003	1.9
48104	11/9/2002	1.9
48104	1/25/2002	1.9
48104	2/9/2007	1.0
48104	2/13/2006	1.9
48104	3/13/2007	1.9
48104	6/28/2000	1.9
48104	1/17/2009	1.9
48104	2/11/2009	1.9
48104	5/9/2005	1.8
48104	3/27/2006	1.8
48104	4/5/1995	1.7
48104	2/6/1996	1.7
48104	10/23/1995	1.7
48104	2/10/2003	1.7
48104	2/10/2007	1.7
48104	2/10/2006	1.7
48104	9/25/2001	1.6
48104	4/21/2003	1.6
48104	10/30/2002	1.6
48104	3/23/2006	1.5
48104	2/10/2006	1.5
48104	2/21/2006	1.5
48104	2/10/2006	1.5
48104	2/6/2006	1.5
48104	5/7/2009	1.5
48104	2/28/1995	1.5
48104	4/5/2003	1.5
48104	4/19/2003	1.4
48104	4/22/2003	1.4
48104	3/20/2009	1.5
48104	4/2/2009	1.5
48104	11/19/2001	1.4
48104	4/14/1997	1.4
48104	2/15/1999	1.4
48104	1/15/1997	1.4
48104	4/27/2000	1.4
48104 48104	5/29/1999 12/29/2006	1.4
	3/9/2006	1.4 1.4
48104 48104	3/6/2006	1.4
48104	3/17/2008	1.4
48104	12/2/2006	1.4
48104	2/17/2006	1.3
48104	3/28/2006	1.3
48104	2/13/2006	1.3
48104	11/13/2007	1.3
48104	11/13/2007	1.3
48104	4/18/1997	1.3
48104	2/16/1999	1.3
48104	1/24/2002	1.3
48104	······································	

	2/28/2005		1.3
48104	2/23/2009		1.3
48104	6/26/1997		1.2
48104	2/24/2003		1.2
48104	3/15/2001		1.2
48104	9/25/2001		1.2
48104	3/4/1997		1.1
48104	6/30/2004		1.1
48104	9/25/2001		1.1
48104	3/15/2001		1.1
48104	9/22/2000		1.1
48104	4/27/2001		1.1
48104	3/20/2004 4/15/1997		1.1
48104			1.0
48104	9/19/2009		1.1
48104	1/23/2007 2/13/2006		1.0
48104 48104	7/27/2006		1.0
	10/25/2007		1.0 1.0
48104			
48104	4/10/2006	<	0.3
48104 48104	2/14/2008 11/24/1997	<	0.3 0.3
48104	12/23/1995	<	0.3
48104	12/23/1995	<	0.3
48104	2/13/2006	<	0.3
48104	2/13/2006	<	0.3
48104	2/13/2006	<	0.3
48104	2/13/2006	< <	0.3
48104	1/12/2004	<	0.3
48104	3/11/1996	<	0.3
48104	1/18/2007	<	0.3
48104	3/11/2003	<	0.3
48104	4/5/1995		0.5
48104	12/23/1995		0.3
48104	1/11/2002	<	0.4
48104	1/25/2002	<	0.3
48104	3/20/2006	<	0.3
48104	3/30/2002	<	0.3
48104	7/7/1997	<	0.3
48104	8/11/1997	~	0.3
48104	12/23/1995		0.8
48104	12/23/1995		0.8
48104	4/8/1997		0.8
48104	1/24/2009		1.0
48104	9/19/2009		1.0
48104	5/19/1997		0.9
48104	1/20/2003		0.7
48104	9/25/2001		0.8
48104	7/26/2005		0.8
48104	12/5/1997		0.9
48104	11/4/2005		0.7
48104	2/7/2004		0.8
48104	2/6/2006		0.7
48104	11/4/2005		0.6
48104	3/3/2006		0.8
48104	3/31/2007		0.7
48104			-

	4/00/0005	
48104	1/29/2005 9/15/2006	0.9 0.8
48104	11/21/2007	0.8
48104	8/5/2004	0.9
48104	1/22/2005	0.9
48104	7/27/2006	0.9
48104	2/17/2006	0.9
48104	6/25/2007	0.8
48104	2/17/1995	0.6
48104	6/1/1999	0.8
48104	5/8/2006	0.9
48104	9/19/2009	0.6
48104	9/21/2009	0.6
48104	4/2/2009	0.7
48104	9/12/2009	0.6
48104	4/2/2009	0.8
48104	4/22/1995	0.9
48104	8/19/1996	0.5
48104	12/23/1995	0.5
48104	8/22/1996	0.7
48104	4/14/1997	0.7
48104	3/11/1996	0.6
48104	8/29/2001	0.6
48104	4/4/2009	0.9
48104	4/13/2006	2.9
48104	5/13/2008	2.9
48104	2/12/2001	2.8
48104	10/16/2000	2.8
48104	12/4/1998	2.6
48104	1/12/2009	2.6
48104	6/2/1999	2.9
48104	3/20/2006	2.5
48104	2/13/2006	2.5
48104	1/17/1996	2.5
48104	1/25/2002	2.5
48104	4/24/2006	2.5
48104	2/9/2007	2.5
48104 48104	4/22/1995 11/9/2009	2.5
48104 48104	9/25/2009	2.5 2.5
48104	5/4/2004	2.5
48104	9/13/2004	2.4
48104	2/27/2007	2.4
48104	12/13/2005	2.4
48104	5/11/2006	2.4
48104	4/28/2007	2.4
48104	1/29/2008	2.4
48104	2/6/1995	2.4
48104	2/10/2006	2.2
48104	11/2/2009	2.4
48104	9/16/1999	2.3
48104	5/31/1999	2.3
48104	2/4/2008	2.2
48104	2/10/2001	2.2
48104	5/17/1999	2.2
48104	5/19/1997	2.2
48104		

	2/8/1999		2.2
48104	3/25/1999		2.2
48104	1/31/2002		2.3
48104	11/1/2001		2.3
48104	3/26/2004		2.3 2.2
48104	3/24/1999		2.2
48104 48104	2/5/2009 1/13/2004		2.2
48104	1/7/2002		2.3
48104	4/13/1998		2.2
48104	2/13/2006		2.3
48104	7/15/2004		2.2
48104	3/11/2006		3.0
48104	5/1/2006		3.0
48104	2/13/2006		3.0
48104	2/22/2007		3.0
48104	2/12/2009		2.9
48104	1/30/2009		2.9
48104	2/14/2002		2.7
48104	12/16/1998		2.8
48104	9/13/2001		2.8
48104	2/5/2003		2.7
48104	11/9/2009		3.0
48104	2/21/2009		3.0
48104	2/8/2006		2.7
48104	4/3/2006		2.7
48104	2/13/2006		2.6
48104	5/15/2006		2.6
48104	3/7/1996		2.9
48104	3/5/2008		2.6
48104	5/22/2004		2.9
48104	5/20/2002		2.9
48104	6/20/2006		2.8
48104 48104	1/15/2000 11/4/2005		2.7 2.9
48104	5/22/2009		2.9
48104	1/23/2009		2.0
48104	1/23/2009		2.7
48104	7/23/2009		2.7
48104	3/6/2009		2.7
48104	4/13/2006		3.8
48104	10/27/1994		3.6
48104	1/12/2000		3.6
48104	4/4/2001		3.6
48104	3/21/2009		3.6
48104	4/13/2009		3.6
48104	2/6/2009		3.6
48104	3/16/2009		3.6
48104	5/26/2003		3.5
48104	2/7/2005		3.5
48104	1/23/2009		3.5
48104	8/3/2009		3.5
48104	2/1/2006		3.5
48104	3/22/2001		3.5
48104	2/22/2000	<	0.3
48104	3/30/2009		3.4
48104			

10101	8/3/2009		3.4
48104	9/3/1996		3.2
48104	9/25/2001		3.2
48104	10/4/2003 5/22/2006		3.2
48104 48104	5/22/2006		3.2
48104 48104	3/2/2007		3.1 3.1
48104	5/22/1999		3.1
48104	1/5/2009		3.4
48104	6/2/2003		3.3
48104	1/15/2003		3.3
48104	10/21/2008		3.2
48104	5/14/1999	<	0.3
48104	3/6/2006		3.3
48104	3/25/2006		3.3
48104	3/7/2006		3.3
48104	9/23/1999		3.2
48104	6/29/1999		3.2
48104	4/16/1997		3.0
48104	2/26/1996		3.0
48104	1/23/2009		3.2
48104	6/12/2009		3.2
48104	7/5/2003		3.0
48104	3/7/2007		3.3
48104	1/7/2008		3.3
48104	4/30/2007		3.3
48104	9/19/2009	<	0.3
48104	6/30/1997		3.9
48104	6/7/1996		3.7
48104	3/15/1999		3.7
48104	3/6/2003		3.1
48104	11/13/2004		3.9
48104	1/28/2003		3.7
48104	7/12/2004		3.7
48104	1/24/2004		3.7
48104	12/28/2009	<	0.3
48104	2/6/2006		3.9
48104 48104	3/30/2006		3.7
48104	5/11/1999 1/21/2005		3.3 3.1
48104	12/14/1998		3.8
48104	1/23/2008		3.4
48104	2/13/1995		3.4
48104	1/18/1999		3.6
48104	6/2/2003		3.6
48104	2/12/2009		3.3
48104	3/2/2009	<	0.3
48104	2/9/2009		7.7
48104	5/1/2009		7.3
48104	3/25/2009		7.3
48104	5/31/1997		7.2
48104	1/18/2006		7.2
48104	5/12/1999		6.6
48104	2/3/2007		7.5
48104	6/29/1999		7.2
48104	3/25/1997		7.1
48104			

10101	12/9/2009	6.8
48104	8/27/1997	6.5
48104	2/2/2006	6.5
48104 48104	3/13/2006 4/28/1997	6.5 6.4
48104	2/9/2007	6.4 6.4
48104	5/2/2002	6.3
48104	3/17/2008	6.3
48104	2/6/2009	6.3
48104	1/29/2010	6.3
48104	11/24/2003	6.2
48104	1/28/2005	6.2
48104	6/27/2005	6.2
48104	7/18/2001	6.2
48104	4/6/1999	6.2
48104	2/5/2009	6.2
48104	1/27/2009	6.2
48104	10/21/1996	6.1
48104	10/2/2001	6.1
48104	5/31/2003	6.1
48104	6/3/2006	6.1
48104	1/19/2008	6.1
48104	4/25/1997	6.0
48104	3/15/2005	5.2
48104	1/11/2006	5.2
48104	9/21/2007	5.2
48104	11/4/2005	4.6
48104	4/13/2004	4.6
48104	1/23/2006	4.6
48104	5/28/2001	6.0
48104	5/7/1999	6.0 5.0
48104 48104	2/7/2009 2/13/2006	5.6 5.5
48104	1/30/2009	5.2 5.2
48104	2/9/2009	5.2
48104	11/13/2001	5.9
48104	6/9/2007	5.5
48104	4/23/2007	5.5
48104	2/13/1995	5.5
48104	3/18/1996	5.1
48104	10/20/2000	4.8
48104	4/7/2009	4.8
48104	6/23/1995	4.7
48104	1/11/2003	4.7
48104	5/18/2007	5.9
48104	1/31/2009	5.9
48104	2/15/1999	5.4
48104	3/20/2006	5.1
48104	2/14/2006	4.7
48104	11/27/2006	4.7
48104	10/10/1997	5.8
48104	12/10/2001	5.8
48104	10/2/2001	5.8
48104	2/7/2003	5.8
48104	6/18/2003	5.8
48104	2/18/2005	5.8
48104		

10101	1/30/2006	5.4
48104	5/18/2007	5.4
48104	2/15/2008	5.4
48104	9/21/2007	5.4 5.1
48104 48104	6/11/2009 11/9/2001	
48104 48104	9/25/1998	5.0 4.8
48104	3/29/2007	4.0 5.8
48104	3/31/2008	5.8
48104	2/26/2009	5.8
48104	7/21/2001	5.4
48104	8/14/2009	5.4
48104	2/13/2006	5.0
48104	1/26/2009	4.7
48104	2/27/2006	5.7
48104	5/19/2003	5.3
48104	2/13/2006	5.3
48104	5/8/2006	5.3
48104	1/17/1995	5.0
48104	2/12/2009	5.0
48104	3/17/2000	5.7
48104	1/4/2008	5.3
48104	2/22/1997	4.9
48104	9/21/2007	4.8
48104	11/20/2000	4.8
48104	5/19/1997	5.6
48104	4/7/1997	5.6
48104	10/29/2001	5.6
48104	6/9/1997	5.2
48104	3/24/2007	7.9
48104	10/11/2008	7.5
48104	10/6/1999	7.5
48104	1/12/2009	7.1
48104	2/8/1999	7.0
48104	11/11/1996	6.7
48104	2/14/2008	6.7
48104	6/19/1997	7.8
48104	6/9/1997	7.8
48104	9/25/2001	7.8
48104	9/16/2005	7.4
48104	4/27/1999	7.0
48104	10/20/2000 12/21/2009	6.7 6.7
48104	4/29/2004	6.6
48104	10/2/2001	7.3
48104 48104	2/23/2002	7.3 6.9
48104	10/2/2001	6.9
48104	11/8/2001	2.0
48104	1/25/2002	2.0
48104	5/16/2000	44.9
48104	11/4/2005	23.4
48104	4/25/2006	23.4
48104	3/16/2009	22.9
48104	5/21/2001	22.8
48104	3/16/2009	22.8
48104	10/31/2000	16.9
48104		

	3/20/1995	16.5
48104	2/10/2006	16.4
48104	3/6/2006	15.9
48104	10/30/1999	14.1
48104	5/14/1999	14.1
48104	9/23/2008	13.8
48104	2/17/2009 5/2/1994	13.8 14.7
48104 48104	11/5/2001	14.7
48104	2/10/2003	14.4
48104	4/14/2008	13.0
48104	9/23/2008	12.9
48104	9/2/1997	12.5
48104	7/31/2009	12.7
48104	2/11/1999	12.6
48104	7/21/2001	12.6
48104	2/10/2003	12.5
48104	11/17/2000	9.0
48104	11/11/1996	8.9
48104	6/13/2009	12.3
48104	8/3/2007	12.2
48104	11/2/2000	12.2
48104	2/10/2003	10.9
48104	8/25/1994	10.1
48104	5/24/1999	8.1
48104	4/15/1999	8.1
48104	1/24/2009	8.1
48104	11/27/2009	8.1
48104	3/9/2007	8.0
48104	2/12/2003	10.8
48104	7/10/2004	10.8
48104	10/30/1997	9.9
48104	12/4/2009	8.8
48104	3/15/2003	11.6
48104	11/7/2002	10.7
48104	4/20/2009	10.7
48104	1/12/1998	10.6
48104	7/20/2002	10.6
48104	3/20/2006	10.6
48104	4/22/2000	10.6
48104	11/13/2006	9.8
48104	4/20/2009	9.8
48104	12/5/2009	8.5
48104	8/16/1997	8.4
48104 48104	10/27/2001 2/7/2003	8.4 11.5
48104	10/17/2007	11.5
48104	12/8/2003	11.5
48104	10/13/2004	10.5
48104	5/14/1999	10.5
48104	3/13/2009	10.5
48104	11/18/2000	10.5
48104	5/22/1998	8.3
48104	7/19/2006	11.3
48104	12/8/2003	11.2
48104	2/10/2003	10.3
48104		

AREA RADON INFORMATION

	11/13/2004	10.3
48104	5/14/1999	9.6
48104	11/9/2009	9.5
48104	1/12/2009	9.5 8.7
48104	3/29/2003	2.1
		2.1
48104	1/15/2004	2.1 2.0
48104	7/21/2004	-
48104	11/12/1999	9.4
48104	1/12/2009	9.4
48104	2/2/2006	2.1
48104	2/8/2006	2.0
48104	2/6/2009	9.3
48104	2/10/2003	9.1
48104	3/30/2000	8.3
48104	9/28/2000	9.1
48104	1/19/2010	9.1
48104	10/22/2004	9.0
48104	1/31/2005	9.0
48104	11/23/2007	2.1
48104	5/18/1995	2.0
48104	10/21/1994	2.0
48104	5/10/2005	40.9
48104	5/26/2000	40.3
48104	10/25/2006	34.8
48104	4/12/2006	21.5
48104	4/3/2004	20.7
48104	10/30/1999	20.7
48104	10/21/2000	20.6
48104	3/6/2006	20.5
48104	11/26/1994	2.1
48104	3/7/1995	2.1
48104	7/28/1998	31.3
48104	1/27/2009	2.1
48104	2/24/2009	2.0
48104	8/29/2002	27.7
48104	4/6/2009	27.4
48104	4/6/2009	26.3

Federal EPA Radon Zone for WASHTENAW County: 1

Note: Zone 1 indoor average level > 4 pCi/L.

: Zone 2 indoor average level >= 2 pCi/L and <= 4 pCi/L.

: Zone 3 indoor average level < 2 pCi/L.

Federal Area Radon Information for Zip Code: 48104

Number of sites tested: 10

Area	Average Activity	% <4 pCi/L	% 4-20 pCi/L	% >20 pCi/L
Living Area - 1st Floor	3.133 pCi/L	67%	33%	0%
Living Area - 2nd Floor	Not Reported	Not Reported	Not Reported	Not Reported
Basement	8.500 pCi/L	30%	60%	10%

TOPOGRAPHIC INFORMATION

USGS 7.5' Digital Elevation Model (DEM)

Source: United States Geologic Survey

EDR acquired the USGS 7.5' Digital Elevation Model in 2002 and updated it in 2006. The 7.5 minute DEM corresponds to the USGS 1:24,000- and 1:25,000-scale topographic quadrangle maps. The DEM provides elevation data with consistent elevation units and projection.

Current USGS 7.5 Minute Topographic Map Source: U.S. Geological Survey

HYDROLOGIC INFORMATION

Flood Zone Data: This data was obtained from the Federal Emergency Management Agency (FEMA). It depicts 100-year and 500-year flood zones as defined by FEMA. It includes the National Flood Hazard Layer (NFHL) which incorporates Flood Insurance Rate Map (FIRM) data and Q3 data from FEMA in areas not covered by NFHL.

Source: FEMA Telephone: 877-336-2627 Date of Government Version: 2003, 2015

NWI: National Wetlands Inventory. This data, available in select counties across the country, was obtained by EDR in 2002, 2005 and 2010 from the U.S. Fish and Wildlife Service.

State Wetlands Data: Wetlands Inventory

Source: Department of Natural Resources Telephone: 517-241-2254

HYDROGEOLOGIC INFORMATION

AQUIFLOW^R Information System

Source: EDR proprietary database of groundwater flow information

EDR has developed the AQUIFLOW Information System (AIS) to provide data on the general direction of groundwater flow at specific points. EDR has reviewed reports submitted to regulatory authorities at select sites and has extracted the date of the report, hydrogeologically determined groundwater flow direction and depth to water table information.

GEOLOGIC INFORMATION

Geologic Age and Rock Stratigraphic Unit

Source: P.G. Schruben, R.E. Arndt and W.J. Bawiec, Geology of the Conterminous U.S. at 1:2,500,000 Scale - A digital representation of the 1974 P.B. King and H.M. Beikman Map, USGS Digital Data Series DDS - 11 (1994).

STATSGO: State Soil Geographic Database

Source: Department of Agriculture, Natural Resources Conservation Service (NRCS) The U.S. Department of Agriculture's (USDA) Natural Resources Conservation Service (NRCS) leads the national Conservation Soil Survey (NCSS) and is responsible for collecting, storing, maintaining and distributing soil survey information for privately owned lands in the United States. A soil map in a soil survey is a representation of soil patterns in a landscape. Soil maps for STATSGO are compiled by generalizing more detailed (SSURGO) soil survey maps.

SSURGO: Soil Survey Geographic Database

Source: Department of Agriculture, Natural Resources Conservation Service (NRCS) Telephone: 800-672-5559

SSURGO is the most detailed level of mapping done by the Natural Resources Conservation Service, mapping scales generally range from 1:12,000 to 1:63,360. Field mapping methods using national standards are used to construct the soil maps in the Soil Survey Geographic (SSURGO) database. SSURGO digitizing duplicates the original soil survey maps. This level of mapping is designed for use by landowners, townships and county natural resource planning and management.

PHYSICAL SETTING SOURCE RECORDS SEARCHED

LOCAL / REGIONAL WATER AGENCY RECORDS

FEDERAL WATER WELLS

PWS: Public Water Systems

Source: EPA/Office of Drinking Water

Telephone: 202-564-3750

Public Water System data from the Federal Reporting Data System. A PWS is any water system which provides water to at least 25 people for at least 60 days annually. PWSs provide water from wells, rivers and other sources.

PWS ENF: Public Water Systems Violation and Enforcement Data

Source: EPA/Office of Drinking Water

Telephone: 202-564-3750

Violation and Enforcement data for Public Water Systems from the Safe Drinking Water Information System (SDWIS) after August 1995. Prior to August 1995, the data came from the Federal Reporting Data System (FRDS).

USGS Water Wells: USGS National Water Inventory System (NWIS) This database contains descriptive information on sites where the USGS collects or has collected data on surface water and/or groundwater. The groundwater data includes information on wells, springs, and other sources of groundwater.

STATE RECORDS

Water Well Data

Source: Department of Environmental Quality

Telephone: 517-335-9218 The data in this file was obtained from Wellogic, the Michigan Department of Environmental Quality Statewide Groundwater Database (SGWD). Wellogic contains approximately 425,000 water well records found within the State of Michigan, and although it represents the best available data, it cannot be considered a complete database of all the wells or well records in existence. Locations of verified municipal and private water well sites compiled from Michigan Department of Public Health, Water Well and Pump Records. Available in the following MI counties: Calhoun, Eaton,

Genesee, Ingham, Jackson, Kalamazoo, Kent, Midland, Muskegon, Oakland, Ottawaw, Saginaw, St. Clair, Washtenaw.

OTHER STATE DATABASE INFORMATION

Michigan Oil and Gas Wells Source: Department of Environmental Quality Telephone: 517-241-1528 Locations of oil and gas wells are compiled from permit records on file at the Geological Survey Division (GSD), Michigan Department of Natural Resources.

RADON

State Database: MI Radon Source: Department of Environmental Quality Telephone: 517-335-9551 Radon Test Results

Michigan Radon Test Results

Source: Department of Environmental Quality Telephone: 517-335-8037 These results are from test kits distributed by the local health departments and used by Michigan residents. There is no way of knowing whether the devices were used properly, whether there are duplicates (or repeat verification) test (i.e., more than one sample per home), etc.

Area Radon Information

Source: USGS

Telephone: 703-356-4020

The National Radon Database has been developed by the U.S. Environmental Protection Agency

(USEPA) and is a compilation of the EPA/State Residential Radon Survey and the National Residential Radon Survey. The study covers the years 1986 - 1992. Where necessary data has been supplemented by information collected at private sources such as universities and research institutions.

PHYSICAL SETTING SOURCE RECORDS SEARCHED

EPA Radon Zones Source: EPA Telephone: 703-356-4020 Sections 307 & 309 of IRAA directed EPA to list and identify areas of U.S. with the potential for elevated indoor radon levels.

OTHER

Airport Landing Facilities: Private and public use landing facilities Source: Federal Aviation Administration, 800-457-6656

Epicenters: World earthquake epicenters, Richter 5 or greater Source: Department of Commerce, National Oceanic and Atmospheric Administration

Earthquake Fault Lines: The fault lines displayed on EDR's Topographic map are digitized quaternary faultlines, prepared in 1975 by the United State Geological Survey

STREET AND ADDRESS INFORMATION

© 2015 TomTom North America, Inc. All rights reserved. This material is proprietary and the subject of copyright protection and other intellectual property rights owned by or licensed to Tele Atlas North America, Inc. The use of this material is subject to the terms of a license agreement. You will be held liable for any unauthorized copying or disclosure of this material.

SECTION 10.6

MSHDA User Disclosure Statement Correspondence with Regulatory Agencies Title Documentation and Legal Description

353 S MAIN ST Ann Arbor, MI 48104 (Property Address)

Parcel Number: 09-09-29-406-001

Falcel Nullibel. 03-03-23-400-001		
	Property Owner: CITY OF ANN ARBOR	
	Summary Information > Assessed Value: \$0 Taxable Value: \$0	
Item 1 of 1 1 Image / 0 Sketches		

Parcel is Vacant

Owner and Taxpayer In	formation			
Owner	CITY OF ANN ARBOR Surface Lot DDA * PO BOX 8647 Ann Arbor, MI 48107	Taxpayer	SEE OWNER INFORMATION	
eneral Information fo	r Tax Year 2021			
Property Class	095 Exempt City of AA	Unit	09 CIY OF ANN ARBOR	
chool District	ANN ARBOR PUBLIC SCHOOLS	Assessed Value	\$0	
/lap #		Taxable Value	\$0	
Jser Num Idx	3	State Equalized Value	\$0	
Jser Alpha 1	No Data to Display	Date of Last Name Change	06/06/2007	
Jser Alpha 3	No Data to Display	Notes	Not Available	
listorical District	No	Census Block Group	No Data to Display	
Jser Alpha 2	No Data to Display	Exemption	No Data to Display	
Principal Residence Ex	emption Information			
Homestead Date	No Data to Display			
Principal Residence Exemp	otion		June 1st	Final
2021			0.0000 %	0.0000 %

Year	MBOR Assessed	Final SEV	Final Taxable
2020	\$0	\$0	\$0

Land Information

			Total Frontage: 66.00 ft		Average Depth: 124.00 ft
Lot 1	66.00 ft			124.00 ft	
Lot(s)			Frontage		Depth
Lot Dimensions/C	Comments	No Data to Display	Neighborhood Enterprise Zone	e No	
ECF Neighborhoo	d	099 exempt	Mortgage Code	No Data to Display	
			Date	1 5	
Renaissance Zone	2	No	Renaissance Zone Expiration	No Data to Display	
Land Value		\$0	Land Improvements	\$0	
Zoning Code		D1	Total Acres	0.188	

Legal Description

LOT 8 EXC BEG PT E L LOT 8 2.84 FT S OF NE COR TH N 2.84 FT TH W ON N L SD LOT TO NW COR TH S ON W L 3.65 FT TH NE TO POB B3S R4E ORIGINAL PLAT OF ANN ARBOR

Land Division Act Information

Date of Last Split/Combine	No Data to Display	Number of Splits Left	Not Available
Date Form Filed	No Data to Display	Unallocated Div.s of Parent	0
Date Created	01/01/0001	Unallocated Div.s Transferred	0
Acreage of Parent	0.00	Rights Were Transferred	No
Split Number	0	Courtesy Split	No
Parent Parcel	No Data to Display		

Sale History							
Sale Date	Sale Price	Instrument	Grantor	Grantee	Terms of Sale	Liber/Page	Comments
No sales history	found.						

**Disclaimer: BS&A Software provides BS&A Online as a way for municipalities to display information online and is not responsible for the content or accuracy of the data herein. This data is provided for reference only and WITHOUT WARRANTY of any kind, expressed or inferred. Please contact your local municipality if you believe there are errors in the data.

Copyright © 2021 BS&A Software, Inc.

Image/Sketch for Parcel: 09-09-29-406-001



**Disclaimer: BS&A Software provides BS&A Online as a way for municipalities to display information online and is not responsible for the content or accuracy of the data herein. This data is provided for reference only and WITHOUT WARRANTY of any kind, expressed or inferred. Please contact your local municipality if you believe there are errors in the data.

Copyright © 2021 BS&A Software, Inc.



CITY OF ANN ARBOR, MICHIGAN

301 E. Huron Street, P.O. Box 8647, Ann Arbor, Michigan 48107-8647 Phone (734)794-6140 Fax (734)994-8296 www.a2gov.org

City Clerk

November 23, 2021

Julie Pratt c/o 51819 Eva Drive Macomb, MI 48042 Via Email: jpratt@environmentalconsultingsolutions.com

Subject: Freedom of Information Act Request received November 16, 2021 6846 Pratt

Dear Julie Pratt:

I am responding to your attached request under the Michigan Freedom of Information Act received on November 16, 2021. Your request is granted in part and denied in part. Your request is denied to the extent that some records do not exist. If all or a portion of the requested public records are publicly available on a City internet site, the City is required to inform you and, where practicable, include a specific internet address. For this request, the following public records can be found at the following City internet address(es):

https://etrakit.a2gov.org/etrakit3/Search/permit.aspx

If public records you requested are available on a City internet site, but you still would like the City to send you a printed or electronic copy of the records, the labor and material costs for duplication or publication of those records will be added to the fee for the request in accordance with the City's FOIA Procedures and Guidelines. The fringe benefit multiplier for these costs is permitted to exceed 50% of the hourly wage, reflecting actual costs.

If you receive written notice that all or a portion of your request has been denied, then under Sec. 10 of the Freedom of Information Act (FOIA) and Sec. 16 of the City's FOIA Procedures and Guidelines you may, at your option, either 1) submit to the City Administrator, within 180 days of the date of this response, a written appeal that specifically states the word "appeal" and identifies the reason(s) for reversal of the denial; or 2) commence a civil action in the Washtenaw County Circuit Court to compel the City's disclosure of the record. If, after judicial review, the circuit court determines that the City has not complied with the Act and orders disclosure of all or a portion of a public record, you may be awarded reasonable attorney's fees and damages as specified under the FOIA.

The City's FOIA Procedures and Guidelines and Written Public Summary are available online at www.a2gov.org/FOIA.

If you have any questions concerning this response, please contact me at 734-794-6140.

Sincerely,

Jacqueline Beaudry

City Clerk


FOIA Request - 6846 - Pratt

Historic Assessing records (i.e. record cards) Building Dpt records (i.e. Plans/permits) Fire Dpt records pertaining to environmental concerns (i.e haz materials storage, spills, releases, etc.)

Requesting the above information for the following two addresses: 121 E. Catherine and 353 S. Main. ECS is working on a Phase I ESA with the City of Ann Arbor.

Printed on 11/23/2021 Jurisdiction: CIY OF ANN ARBOR Parcel Number: 09-09-29-406-001 County: Washtenaw Grantor Grantee Sale Sale Inst. Terms of Sale Liber Verified Prcnt. Price Date & Page Trans. Type By Class: Exempt City of AA Zoning: D1 (*) Building Permit(s) Property Address Date Number Status 353 S MAIN ST School: ANN ARBOR PUBLIC SCHOOLS PLUMBING 12/05/2012 PLUM12-1743 Closed P.R.E. 0% Permit Prior to Conversion 12/01/1992 0040874 Closed Owner's Name/Address Map #: CITY OF ANN ARBOR 2022 Est TCV 0 Surface Lot DDA Improved X Vacant Land Value Estimates for Land Table 0200.200 CBD COMMERCIAL * PO BOX 8647 Ann Arbor MI 48107 Public * Factors * Value Improvements Description Frontage Depth Front Depth Rate %Adj. Reason CBD PRIME FF 66.00 124.00 1.0000 0.9675 12000 100 766,232 Dirt Road Tax Description 66 Actual Front Feet, 0.19 Total Acres 766,232 Total Est. Land Value = Gravel Road LOT 8 EXC BEG PT E L LOT 8 2.84 FT S OF Paved Road Work Description for Permit PLUM12-1743, Issued 12/05/2012: Install backflow NE COR TH N 2.84 FT TH W ON N L SD LOT TO Storm Sewer preventers in front of 353 S Main St NW COR TH S ON W L 3.65 FT TH NE TO POB Sidewalk Work Description for Permit 0040874, Issued 12/01/1992: TICKET BOOTH B3S R4E ORIGINAL PLAT OF ANN ARBOR Water ENTRANCEGATE Comments/Influences Sewer Electric Gas Curb Street Lights Standard Utilities Underground Utils. Topography of Site Level Rolling Low Hiah Landscaped Swamp Wooded Pond Waterfront Ravine Wetland Year Land Building Assessed Board of Tribunal/ Taxable Flood Plain Review Value Value Value Other Value 2022 EXEMPT Who When What. EXEMPT EXEMPT EXEMPT 2021 EXEMPT EXEMPT EXEMPT EXEMPT The Equalizer. Copyright (c) 1999 - 2009. 2020 0 0 0 0 Licensed To: City of Ann Arbor, County of 2019 0 0 0 0 Washtenaw, Michigan

*** Information herein deemed reliable but not guaranteed***



ABSOLUTE TITLE. INC.

2875 W. Liberty Rd. Ann Arbor, MI 48103 ph. (734) 662-1050/fax (734) 662-3608

INVOICE

Date: October 28, 2021

To: Ann Arbor Housing Commission

Attn: Barbara DuFour

Re: City of Ann Arbor 353 S. Main St.

Title Search

File No.: 91352

\$300.00

INVOICE

Date: October 28, 2021

File No.: 91352

To: Ann Arbor Housing Commission

Attn: Barbara DuFour

Re: City of Ann Arbor 353 S. Main St.

Title Search

\$300.00

TITLE SEARCH ISSUED BY ABSOLUTE TITLE, INC.

File No.: 91352

Address reference: 353 S. Main St. Ann Arbor, MI 48104

SCHEDULE A

- 1. Effective Date: October 4, 2021 at 5:00 P.M.
- 2. Policy or Policies to be issued: 2006 ALTA Owner's Policy

Amount NONE

Proposed Insured: NONE

3. The estate or interest in the land described or referred to in the Search and covered herein is FEE SIMPLE and is at the effective date hereof vested in:

City of Ann Arbor, a Michigan municipal corporation

4. The land referred to in this Search is situated in the City of Ann Arbor, Washtenaw County, Michigan, and is described as follows:

Lot 8, Block 3 South of Huron Street, Range 4 East, Original Plat of the Village (now City) of Ann Arbor, as recorded in Transcripts, Pages 152 and 153, Washtenaw County Records, excepting therefrom the following: Beginning at a point in the East line of Lot 8, which is 2.84 feet South of the Northeast corner of said lot; thence North on said East lot line 2.84 feet to the Northeast corner of said lot; thence West on the North boundary line of said lot to the Northwest corner thereof; thence South on the West boundary line thereof 3.65 feet; thence Northeasterly to the Place of Beginning, being a part of Lot 8, Block 3 South, Range 4 East, Original Plat of the Village (now City) of Ann Arbor, as recorded in Transcripts, Pages 152 and 153, Washtenaw County Records.

Due to the limited nature of the search, liability for inaccuracies or errors in the search is limited to refund of the search fee actually paid.

Absolute Title, Inc.

allula By:

Authorized Signatory Phone (734)662-1050 Fax (734)662-3608

Absolute Title, Inc. File No.: 91352

SCHEDULE B - SECTION I

REQUIREMENTS

The following are the requirements to be complied with:

- 1. Record deed from City of Ann Arbor, a Michigan municipal corporation to party to be insured.
- 2. Submit resolution of Ann Arbor City Council authorizing said conveyance.
- 2020 winter taxes exempt.
 2021 summer taxes exempt.
 All previous years taxes paid.
 Special Assessments: None.
 Tax I.D. No. 09-09-29-406-001
 Requirements: None.

Absolute Title, Inc. File No.: 91352

SCHEDULE B - SECTION II

EXCEPTIONS

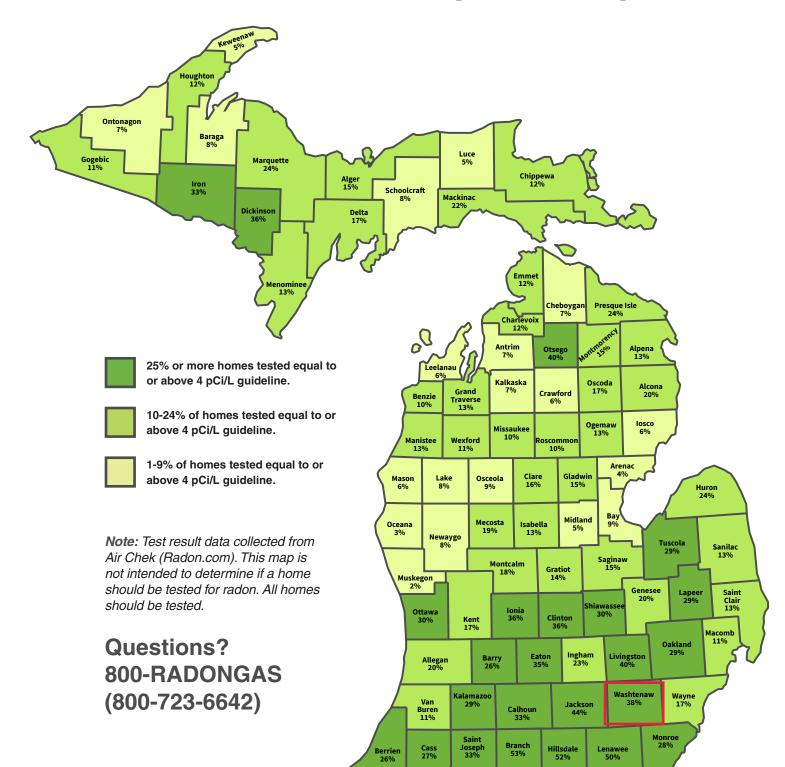
Schedule B of the policy or policies to be issued will contain exceptions to the following matters unless the same are disposed of to the satisfaction of the Company.

- 1. Standard exceptions set forth on the inside back cover.
- 2. Defects, liens, encumbrances, adverse claims or other matters, if any, created, first appearing in the public records or attaching subsequent to the effective date hereof but prior to the date the proposed Insured acquires for value of record the estate or interest or mortgage thereon covered by this Commitment.
- 3. Liens for any tax and/or assessment which become due and payable on or after the effective date of this Commitment.

SECTION 10.7

Non-Scope Items: EGLE Radon Map FEMA FIRMette/ALTA Survey Wetlands Map NPMS Map Noise Analysis ASTs/USTs

Percentage of Elevated Radon Test Results by County



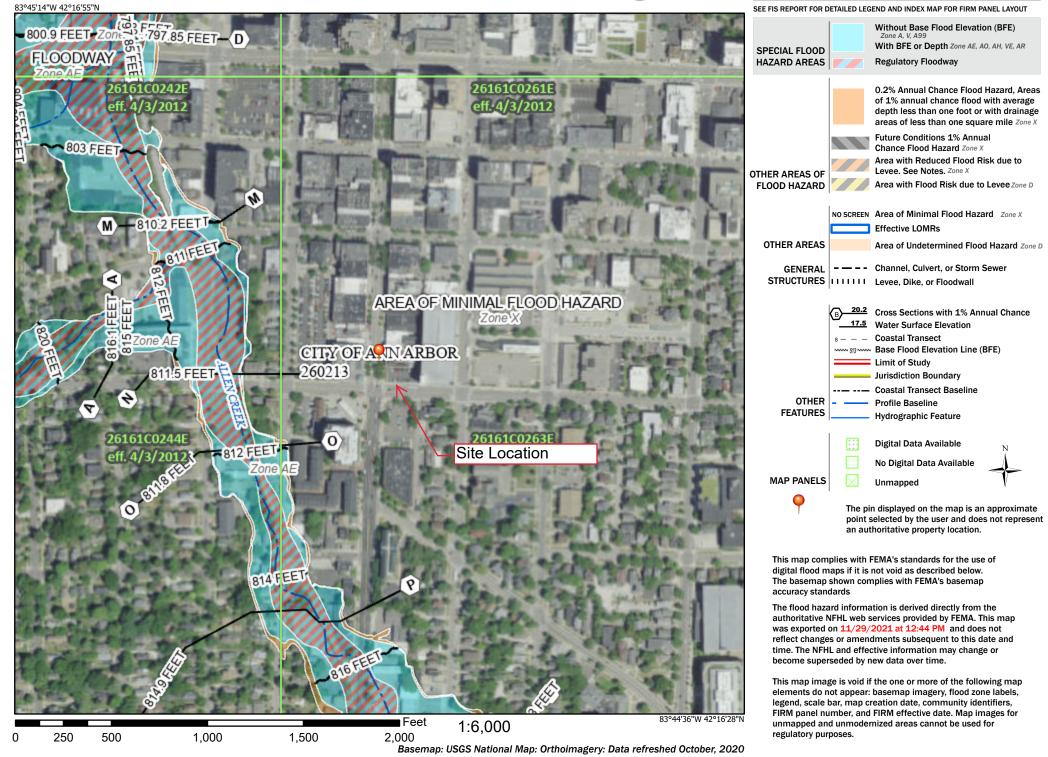


800-662-9278 | Michigan.gov/radon

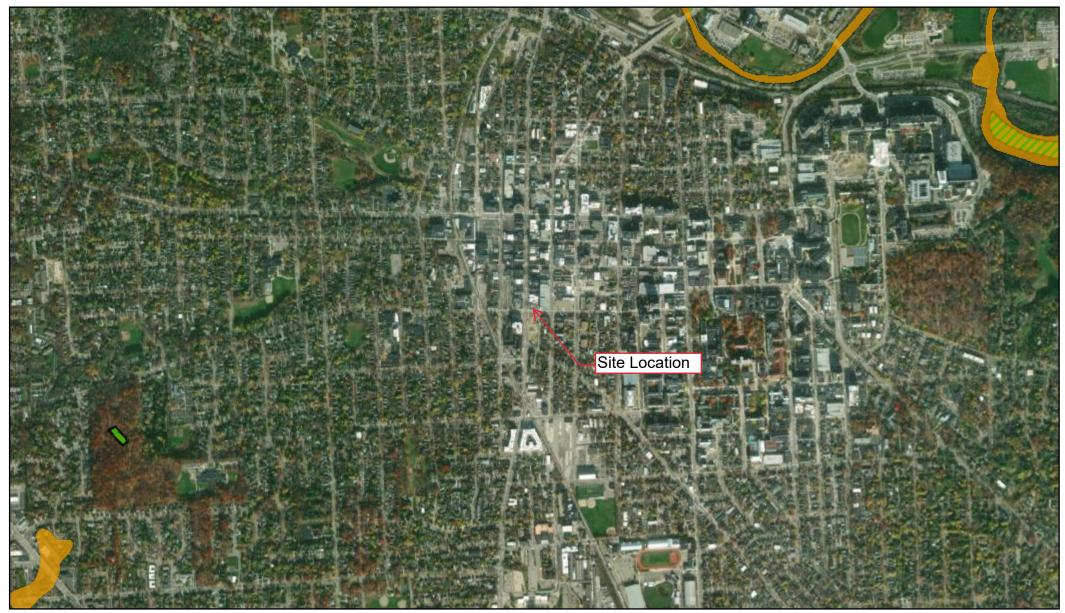
National Flood Hazard Layer FIRMette



Legend



Wetlands Map Viewer




November 29, 2021

Part 303 Final Wetlands Inventory

Wetlands as identified on NWI and MIRIS maps

Soil areas which include wetland soils

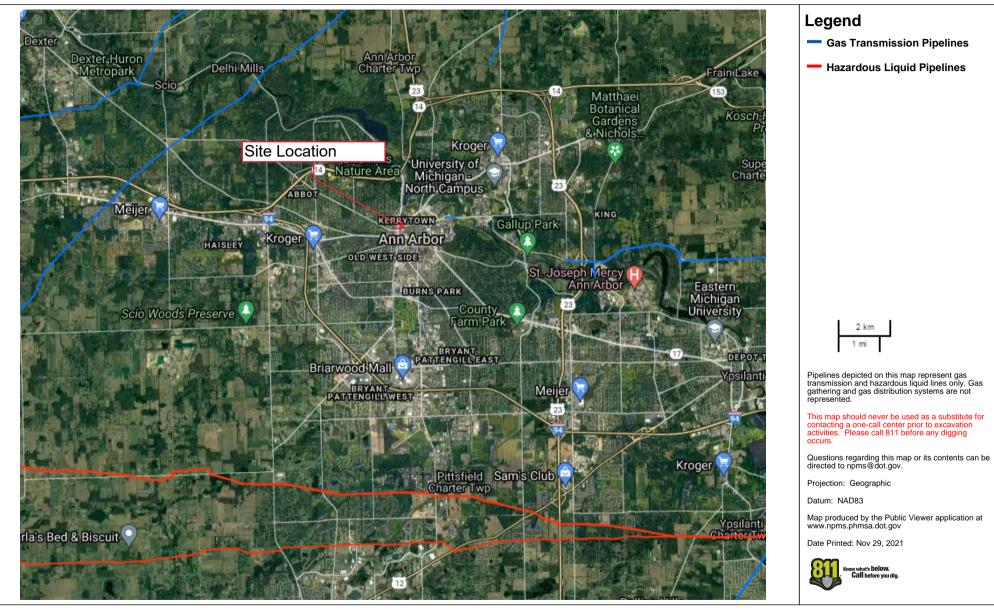
Wetlands as identified on NWI and MIRIS maps and soil areas which include wetland soils



Source: Esri, Maxar, GeoEye, Earthstar Geographics, CNES/Airbus DS, USDA, USGS, AeroGRID, IGN, and the GIS User Community, Sources: Esri, HERE, Garmin, USGS, Intermap, INCREMENT P, NRCan, Esri Japan, METI, Esri China (Hong Kong), Esri Korea, Esri (Thailand), NGCC, (c) OpenStreetMap



NATIONAL PIPELINE MAPPING SYSTEM



Home (/) > Programs (/programs/) > Environmental Review (/programs/environmental-review/) > UNL Calculator

DNL Calculator

The Day/Night Noise Level Calculator is an electronic assessment tool that calculates the Day/Night Noise Level (DNL) from roadway and railway traffic. For more information on using the DNL calculator, view the Day/Night Noise Level Calculator Electronic Assessment Tool Overview (/programs/environmental-review/daynight-noise-level-electronic-assessment-tool/).

Guidelines

- To display the Road and/or Rail DNL calculator(s), click on the "Add Road Source" and/or "Add Rail Source" button(s) below.
- All Road and Rail input values must be positive non-decimal numbers.
- All Road and/or Rail DNL value(s) must be calculated separately before calculating the Site DNL.
- All checkboxes that apply must be checked for vehicles and trains in the tables' headers.
- **Note #1:** Tooltips, containing field specific information, have been added in this tool and may be accessed by hovering over all the respective data fields (site identification, roadway and railway assessment, DNL calculation results, roadway and railway input variables) with the mouse.
- Note #2: DNL Calculator assumes roadway data is always entered.

DNL Calculator

Site ID	353 South Main - southwest corner
Record Date	11/29/2021
User's Name	ECS

Road # 1 Name:	S Main Street

Road #1							
Vehicle Type	Cars 🗹	Medium Trucks 🗹	Heavy Trucks 🗹				
Effective Distance	55	55	55				
Distance to Stop Sign							
Average Speed	25	25	25				
Average Daily Trips (ADT)	13719	596	596				
Night Fraction of ADT	15	15	15				
Road Gradient (%)			2				
Vehicle DNL	62	58	71				
Calculate Road #1 DNL	72	Reset					

Road # 2 Name:	Williams Street		
Road #2			
Vehicle Type	Cars 🗹	Medium Trucks 🗹	Heavy Trucks 🗹
Effective Distance	30	30	30
Distance to Stop Sign			

Average Speed	25	25	25
Average Daily Trips (ADT)	8130	353	353
Night Fraction of ADT	15	15	15
Road Gradient (%)			2
Vehicle DNL	63	60	73
Calculate Road #2 DNL	74	Reset	

Add Road Source Add Rail Source

Airport Noise Level	
Loud Impulse Sounds?	⊖Yes ⊖No
Combined DNL for all Road and Rail sources	76
Combined DNL including Airport	N/A
Site DNL with Loud Impulse Sound	

Calculate Reset

Mitigation Options

If your site DNL is in Excess of 65 decibels, your options are:

- No Action Alternative: Cancel the project at this location
- Other Reasonable Alternatives: Choose an alternate site
- Mitigation
 - Contact your Field or Regional Environmental Officer (/programs/environmental-review/hudenvironmental-staff-contacts/)
 - Increase mitigation in the building walls (only effective if no outdoor, noise sensitive areas)
 - Reconfigure the site plan to increase the distance between the noise source and noise-sensitive uses
 - Incorporate natural or man-made barriers. See The Noise Guidebook (/resource/313/hud-noiseguidebook/)
 - Construct noise barrier. See the Barrier Performance Module (/programs/environmentalreview/bpm-calculator/)

Tools and Guidance

Day/Night Noise Level Assessment Tool User Guide (/resource/3822/day-night-noise-level-assessment-tooluser-guide/)

Day/Night Noise Level Assessment Tool Flowcharts (/resource/3823/day-night-noise-level-assessment-tool-flowcharts/)

3553 S Main Street parking lot 10-Year Traffic Count Projections

	Source/ Count	Total Traffic	Breakdown	Projected										
Street	Date	Count	Traffic Count	Increase	yr1	yr2	yr3	yr4	yr5	yr6	yr7	yr8	yr9	yr10
Main Street	SEMCOG/2016	13500	12420	1.00%	12544.2	12669.642	12796.33842	12924.3018	13053.54	13184.08	13315.92	13449.08	13583.57	13719.41
Main Street			540	1.00%	545.4	550.854	556.36254	561.926165	567.5454	573.2209	578.9531	584.7426	590.59	596.4959
William	SEMCOG/2016	8000	7360	1.00%	7433.6	7507.936	7583.01536	7658.84551	7735.434	7812.788	7890.916	7969.825	8049.524	8130.019
William			320	1.00%	323.2	326.432	329.69632	332.993283	336.3232	339.6864	343.0833	346.5141	349.9793	353.4791

Sources: Southeast Michigan Council of Governments (SEMCOG)

Traffic count is based on two-way counts, using the most recent count available

Truck breakdown percentages in an urban environmental assumes 92% auto, 4% medium truck and 4% heavy truck

10-year projected for traffic growth assumed 1% increase per year for each vehicle type

SEMCOG SOUTHEAST M	ICHIGAN COUNCIL OF GOVERNMENTS	Traffic Volume
+ - Q I	AADT: 13.500 Read Name Main St S Coonly Westmean Cyrr MA Type Default Larse 3	Utery to Utery to U
ii 29 William St.	Potted Speed 25 mph Owner: City Length: 0.113 mi SEUCCIDI: 1962 Note: Speed Imit data is based on information we obtained from various agencies and can vary from actual posted speeds.	
		AADT 1 - 5,000 5,001 - 10,000 10,001 - 20,000 20,001 - 40,000 >= 40,001 Leafel SblC06, 0 DenShetHate combuter, 0 CARD

SEM	COG SOUTHEAST MICH	GAN COUNCIL OF GOVERNMENTS			Traffic Volume	
+ - 9	Unity Se	Liberty St-	4.beny št	Uberty Se-	Liberty	÷
William St	William Sc.	County W Community Year MA Posted Sp Overs CL Length 0. SEMCOG SEMCOG Note: Spe obtained f	ne: William St E Vashtenaw by: Ann Arbor ault osed: 25 mph ity 064 mi	*	and the second se	
		÷		Wilds	1973 	AADT 1 - 5,000 5,001 - 10,000 10,001 - 20,000 20,001 - 40,000 >= 40,001

U. S. DOT CROSSING INVENTORY FORM

DEPARTMENT OF TRANSPORTATION

FEDERAL RAILROAD ADMINISTRATION

Instructions for the initial reporting of the following types of new or previously unreported crossings: For public highway-rail grade crossings, complete the entire inventory Form. For private highway-rail grade crossings, complete the Header, Parts I and II, and the Submission Information section. For public pathway grade crossings (including pedestrian station grade crossings), complete the Header, Parts I and II, and the Submission Information section. For Private pathway grade crossings, complete the Header, Parts I and II, and the Submission Information section. For grade-separated highway-rail or pathway crossings (including pedestrian station crossings), complete the Header, Part I, and the Submission Information section. For changes to existing data, complete the Header, Part I Items 1-3, and the Submission Information section, in addition to the updated data fields. Note: For private crossings only, Part I Item 20 and Part III Item 2.K. are required unless otherwise noted. An asterisk * denotes an optional field. A. Revision Date B. Reporting Agency C. Reason for Update (Select only one) D. DOT Crossing																
A. Revision Date		B. Report	00				•	•		,	_		_		D. DOT Crossing	
(<i>MM/DD/YYYY</i>) 02 / 22 / 2019		🗷 Railroa	d	🗆 Transi	t 🛛 🗷 Cha Data	nge in	Cross			Closed		No Train affic	Zone Up		Inventory Number	
		🗆 State		🗆 Other		a Crossing Re-Open 🗌 Date Change (☐ Change in Primary Operating RR	y 🗆	Admin.	20110 00	uate	000223R	
Part I: Location and Classification Information																
1. Primary Operating Ann Arbor Railroad		d					State ICHIG/	AN				County ASHTENA	W			
4. City / Municipality	/				Road Name	e & Block	k Numt	ber			6. H	lighway Ty	pe & No.			
□ Near ANN AR	BOR								* (Bloc	k Number)	CC	DUNTY				
Near ANN ARBOR (Street/Road Name) * (Block Number) COUNTY 7. Do Other Railroads Operate a Separate Track at Crossing? Yes Xes No If Yes, Specify RR If Yes, Specify RR If Yes, Specify RR If Yes, Specify RR												es 🗷 No				
9. Railroad Division o	U	n	10). Railroad S			ict		11. Bra	nch or Line Name			12. RR Mi	lepost 0045		
□ None great la	akes		_	-	MAINLINE				□ Non	-	<u> </u>		(prefix)	· · · · · ·	, , , ,, ,	
13. Line Segment *		Stat		t RR Timeta * BOR	DIE	15. Pa		к (<i>і</i> т АА	applicat	ole)			ng Owner (if AA	арріі	cable)	
17. Crossing Type	18. Cro	ossing Purp		19. Crossir	g Position		Public		ess	21. Type of Train				2	2. Average Passenger	
_	🗷 High	,		🗷 At Grad			Private (Cross	sing)	🗷 Freight		□ Transit			rain Count Per Day	
Public Private		hway, Ped. tion, Ped.		RR Under						Intercity Passer Commuter	nger		Shared Use Transit Less Than One Per E Tourist/Other Number Per Day 0			
23. Type of Land Use							10						l/Other			
Open Space	🗆 Farm		Reside		🗷 Commer		🗆 In			Institutional		Recreatio	onal	RR	Yard	
24. Is there an Adjac	ent Cros	sing with a	Separ	ate Numbe	?		25. Qu	iet Z	one (FF	RA provided)						
🗆 Yes 🗷 No 🛛 If	Yes, Prov	vide Crossi	ng Nur	nber			🖪 No		24 Hr	Partial Chic	ago Ex	cused	Date Esta	ablish	ed	
26. HSR Corridor ID		27.	Latitud	e in decima	l degrees			28.	Longitud	le in decimal degre	es		2	9. Lat,	/Long Source	
	🕱 N/A	(14/6	- COA ct	d: nn.nnnn	42.27	7939		11110	COA ctd	-nnn.nnnnnnn) ⁻⁸	3.7513	39		Actu	al 🛛 Estimated	
30.A. Railroad Use	*	(000	5564 510					1000		State Use *						
30.B. Railroad Use	*								31.B. S	itate Use *						
30.C. Railroad Use	*								31.C. S	itate Use *						
30.D. Railroad Use	*								31.D. S	State Use *						
32.A. Narrative (Rai										Narrative (State Use	·					
33. Emergency Notifi	ication T	elephone	No. (po	sted)	34. Railro	ad Conta	act (Te	eleph	ione No.,)	35.	State Con	tact (Telep	hone I	No.)	
888-778-3237			_		419-726	-4181					51	7-335-259	92			
			-		P	Part II:	Railr	oad	d Infor	rmation						
1. Estimated Number																
1.A. Total Day Thru T (6 AM to 6 PM)	Trains		B. Tota <i>PM to</i>	l Night Thru	Trains	1.C. Tota	al Switc	hing	Trains	1.D. Total Trans	it Train	IS	1.E. Check One Move			
1		1	1 101 10			0				0					is per week? <u>10</u>	
2. Year of Train Coun	t Data (Y	(YYY)			Speed of Tr										·	
2019					A. Maximun					0 1ph) From_5	to	10				
4. Type and Count of	Tracks			J.			ige ove			<i>ipiŋ</i> 110in <u>-</u>	10					
	Siding 0		Yard	0	_ Transit	0		Indu	_{istry_0_}							
5. Train Detection (M			tion Do	tection [AFO 🗆 P	тс 🗆		d Ot	hor 🗆	None						
6. Is Track Signaled?	<u> </u>					.A. Even				NULE			7.B. Ren	note H	lealth Monitoring	
🗆 Yes 🔟 No			- 4			🗆 Yes		No					🗆 Ye	es 🛛	No	

A. Revision Date (<i>N</i> 02/22/2019	MM/DD)/YYYY)					PAGE 2 D. Crossing Inventory Number (7 char.) 000223R)		
01,11,1010	ighway	or Pa	athway	Traffic	Contro	l Dev	vice Info										
1. Are there	2. Ty	pes of Pas	sive Tra	ffic Con	trol D	Devices as	sociate	ed with the	e Crossing	:							
Signs or Signals?	2.A. (Crossbuck		2.B. ST	OP Si	gns (R1-1)	2.0	C. YIELD Si	gns <i>(R1-2)</i>	2.D. A	Advanc	e Warning S	igns (Check al	l that appl	ly; include	e co	unt) 🗌 None
🖬 Yes 🛛 No	Assei 2	mblies <i>(co</i>		<i>(count)</i> D)	$\begin{array}{c} (count) \\ 0 \\ \hline \qquad \qquad$							Image: W10-3 2 □ W10-11 □ W10-4 □ W10-12				
2.E. Low Ground Cl (W10-5)	earance	e Sign	2.F. Pa	vement	: Marl	kings				annelizati /Medians	on		2.H. EXEMP (R15-3)	2.H. EXEMPT Sign 2.I. ENS Sign (<i>I-13</i>)			n (I-13)
Yes (count)		🗷 Stop	Lines		□Dyi	namic	Envelope		pproaches		Median	□ Yes		Yes		
🗆 No			🗷 RR X	0 /		🗆 No	one		🗆 One	Approach		None 🖪 No 🗆					
2.J. Other MUTCD S	-			es 🗆 I						vate Cross ^f private)	sing	2.L. LED Er	nhanced Signs	(List types	5)		
Specify Type R15			Cour	nt <u>2</u>					_	_							
Specify Type Specify Type			Cour	nt nt					□ Yes	🗆 No							
3. Types of Train A							g (spec	ify count o	of each de	vice for a	ll that i	apply)					
3.A. Gate Arms	1	Gate Confi			Giuu			ed (or Brid			in circae (Mounted Flas	hing Lights	5	3.	E. Total Count of
(count)						Structure	•	,		0 0		(count of r	nasts)_2			Fla	ashing Light Pairs
			🗆 Full (,		Over Tra	offic Lar	ne <u>0</u>	□।	ncandesc	ent	🔳 Incande					
Roadway <u>0</u> Pedestrian <u>0</u>		-	Resistar		es	Not Ove	r Traffi	c Lane <u>0</u>	□।	ED		💵 Back Lig	shts Included	🗆 Side Include	0	4	
3.F. Installation Dat	te of Cu	urrent			3.G	i. Wayside	Horn					3.H. I	Highway Traffi	c Signals C	Controllin	g	3.I. Bells
Active Warning Dev	vices: (I	MM/YYYY))						0000	,		Cross	ing			0	(count)
/		XI	Not Requ	ired			stalled	on <i>(MM/</i>)	(/		- 🗆 Ye	s 🗷 No				2
3.J. Non-Train Active Warning 3.K. Other Flashing Lights or Warning Devices																	
□ Flagging/Flagman □Manually Operated Signals □ Watchman □ Floodlighting ☑ None Count 1 Specify type SIDELITE												E					
4.A. Does nearby H	'	4.B. Hwy 1		gnal	4.C	. Hwy Traf	ffic Sigr	nal Preemp	otion	•	•	affic Pre-Sig	nals	•			ng Devices
Intersection have		Interconne		امعد						🗆 Yes	XN	0		•	Il that ap		
Traffic Signals?		Not Int For Training				Simultaneous Storage Distar					Distan	ice *			-		Recording ence Detection
🗆 Yes 🖪 No		For Wa				Advance Stop Line Dista											
						P	Part I	V: Phys	ical Cha	aracteri	istics	;					
1. Traffic Lanes Cro	ssing Ra			-				Roadway/F	Pathway	3. Do	oes Tra	ick Run Dow	n a Street?		•		ated? (Street
Number of Lanes	2		Two-				Paved		🗆 No			Voc 🕅	No	5	lights within approx. 50 feet from nearest rail) □ Yes		
5. Crossing Surface						ed) Insta				/		Wi	dth *		,		
🗌 1 Timber 🛛 🗷	2 Aspł	nalt 🗆	3 Aspha	It and T	Timbe	er 🗌 4	Concre	ete 🗆 5	5 Concrete	e and Rub	ber	6 Rubbe	er 🗌 7 Me	tal	0		
8 Unconsolidate				_ 10 C	Other	(specify)								-			
6. Intersecting Roa	dway w	vithin 500	feet?						7. Smallest Crossing Angle				8. Is Co	8. Is Commercial Power Available? *			
Yes No	If Yes,	Approxim	ate Dista	ince <i>(fe</i>	et) <u>7</u>				□ 0° - :		30° –		60° - 90°		🖬 Yes	;	□ No
						Pai	rt V:	Public H	lighwa	y Intori	matio	on					
1. Highway System				2.	. Func			ion of Roa		•			sing on State I	Highway	4. H 30		way Speed Limit
🗌 (01) Inters	tate Hi	ghway Sys	tem		1 (1) 1	∟ Interstate	」(U) ŀ	Rural 🔳 ((1) Urban ∃ (5) Maje		or	System?	🗶 No				ed Statutory
□ (02) Other					• •		eways a	and Expres					Referencing S	vstem (LR			
🛛 (03) Feder					• •			rterial	. ,		or	6. LRS Mi	5	, ,		<i>.</i>	
(08) Non-F						Minor Arte] (7) Loca gularly Us				ieposi	10	Emorgo	2011	Sonvicos Pouto
7. Annual Average Year 2010 AA	Dally I DT 00			07	nated	d Percent	_ %	9. Re	• •			iber per Day	, 9	_ IO.	-		Services Route
Subm	ission	n Inform	nation	- This	s info	ormation	n is us	ed for a	dministr	ative pu	irpose	es and is i	not availabl	e on the	public	we	bsite.
																_	
Submitted by						Organiz	zation						Phone		D	ate	
Public reporting bu	rden fo	or this info	rmation	collecti	on is			erage 30 m	inutes per	response	e, inclu	ding the tim	e for reviewin	ng instructi	ions, sear	rchiı	ng existing data
sources, gathering		-				-	-	-									
agency may not con displays a currently			-														
other aspect of this														-	-		
Washington, DC 20			-				_										
FORM FRA F 63	180.7	1 (Rev.	08/03	3/201	6)			OMB	approv	al expir	res 1	1/30/202	22				Page 2 OF 2

U. S. DOT CROSSING INVENTORY FORM




Imagery ©2021 Maxar Technologies, U.S. Geological Survey, USDA Farm Service Agency, Map data ©2021 Google 100 ft 📖



353 S Main St

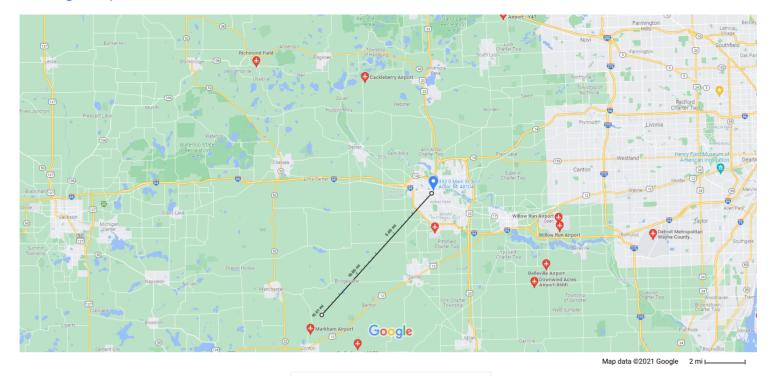
Ann Arbor, MI 48104



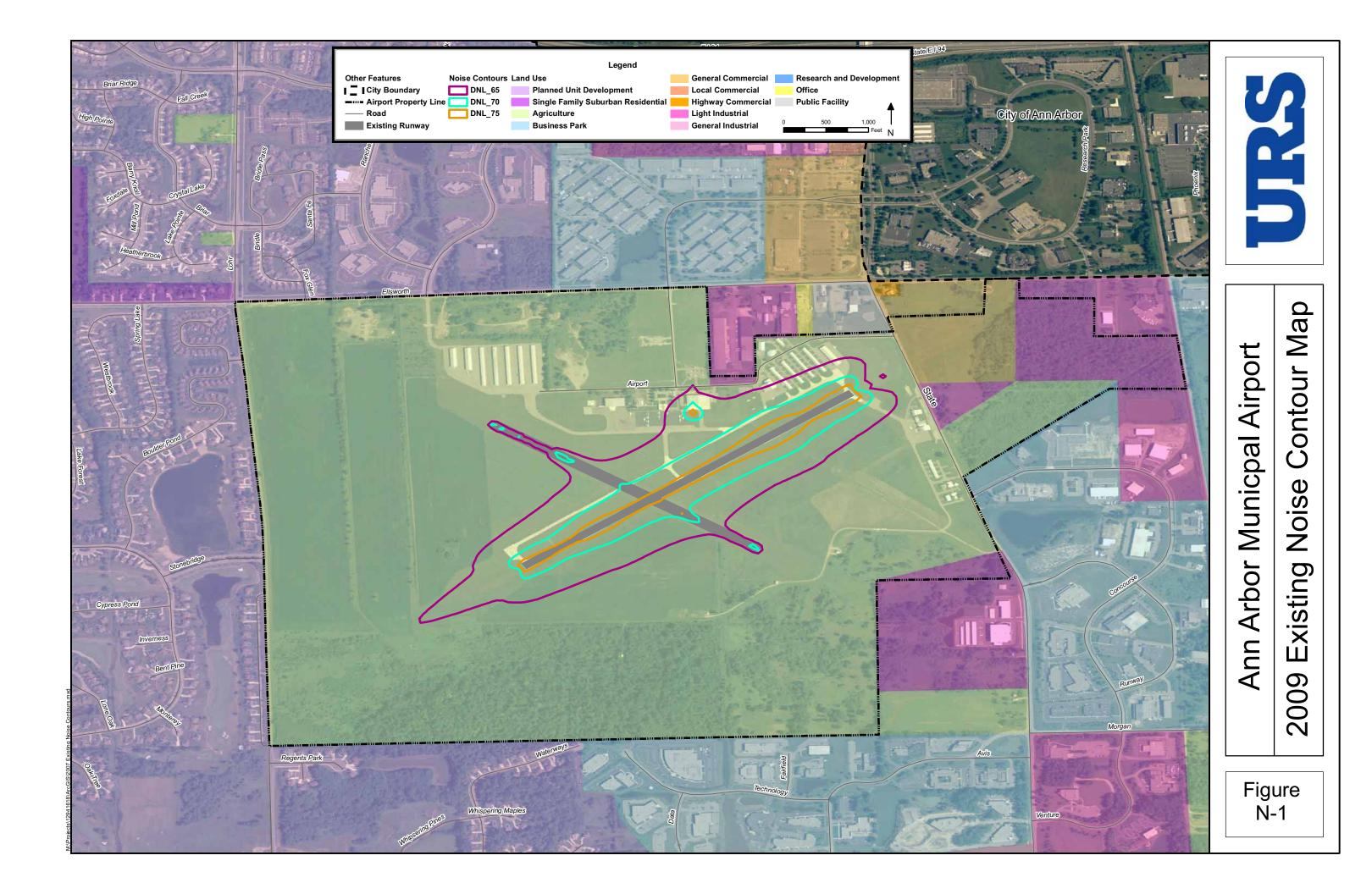
Photos

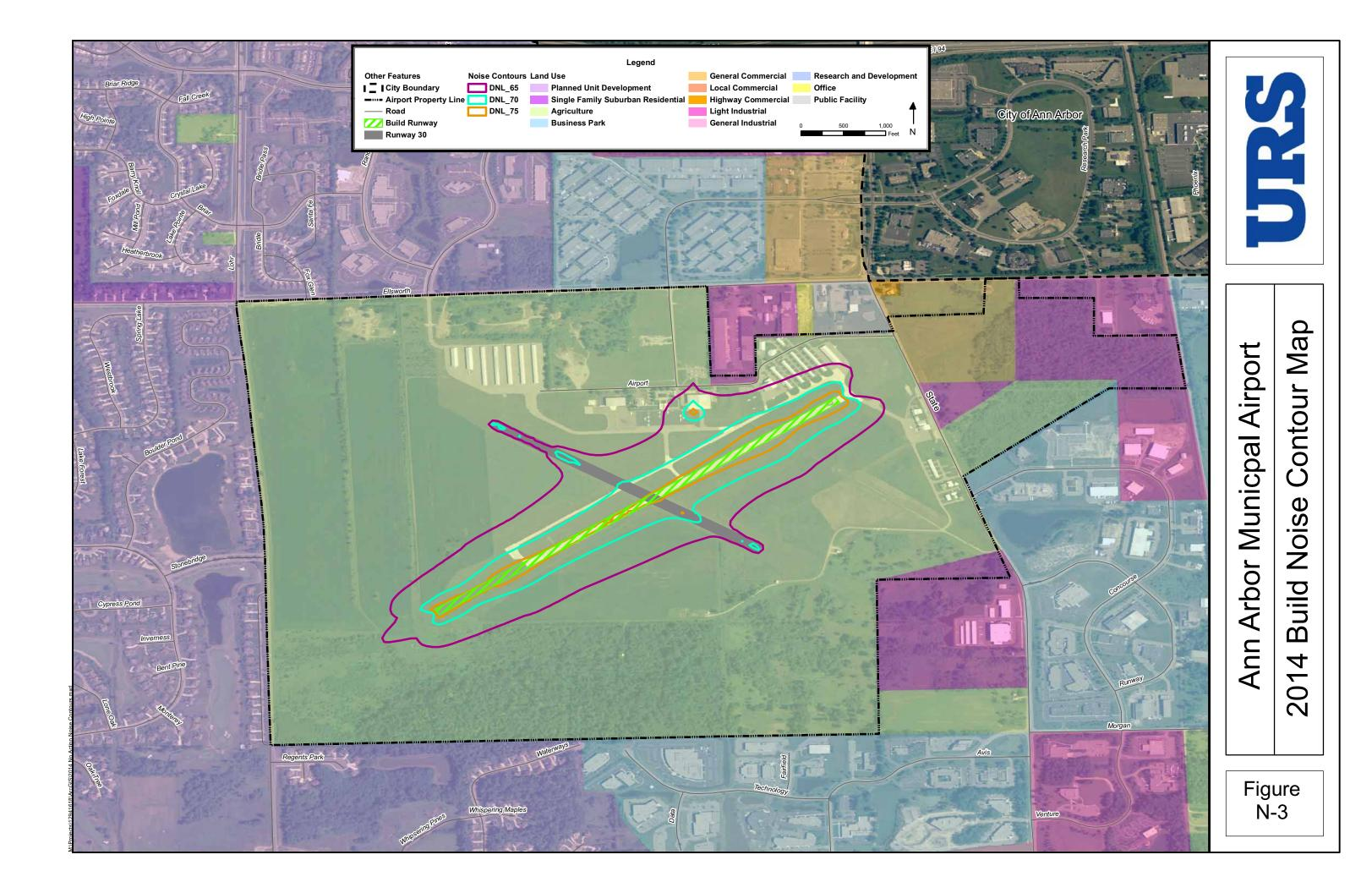
Measure distance Total distance: 609.64 ft (185.82 m)

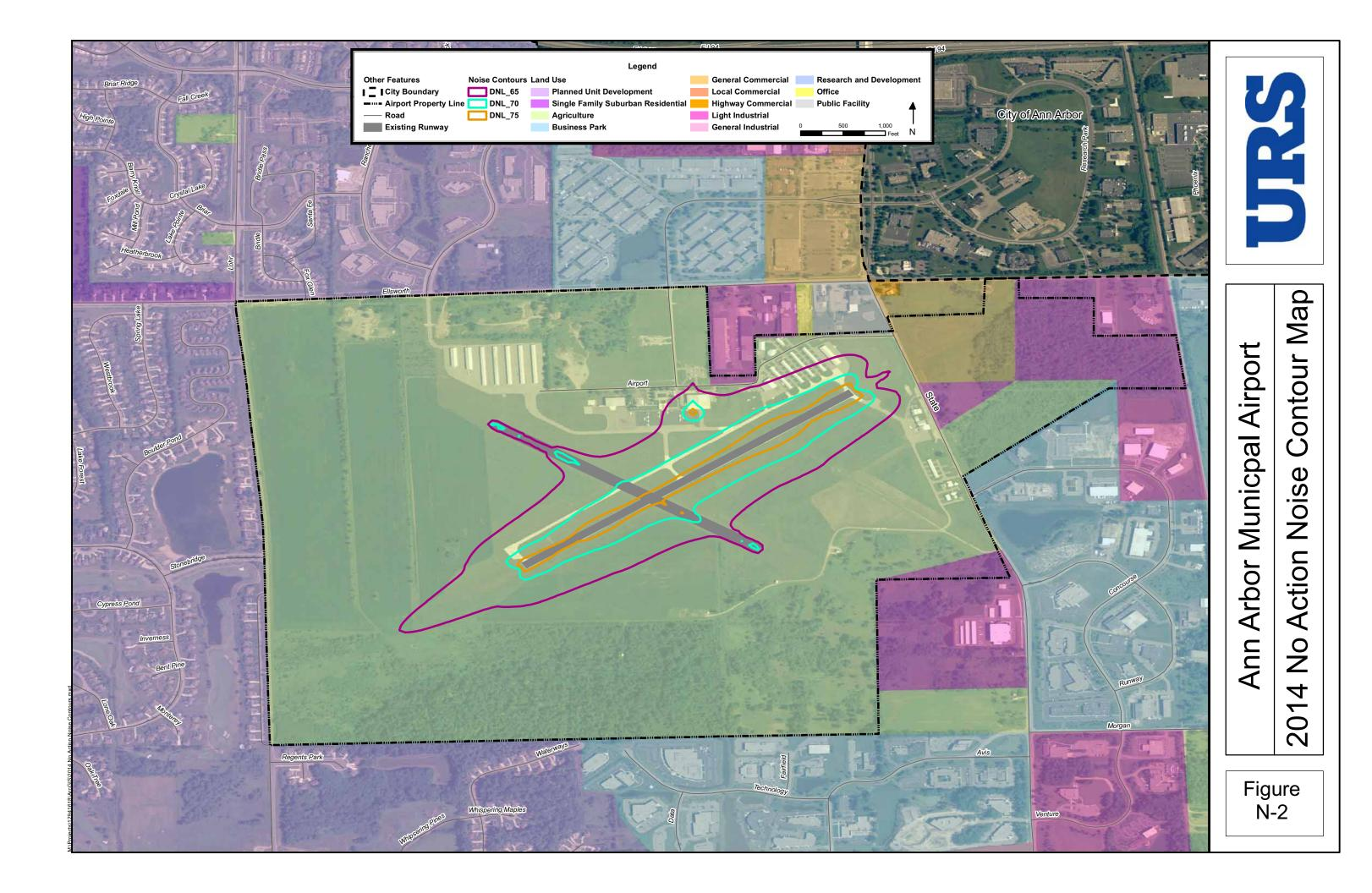
Google Maps airport



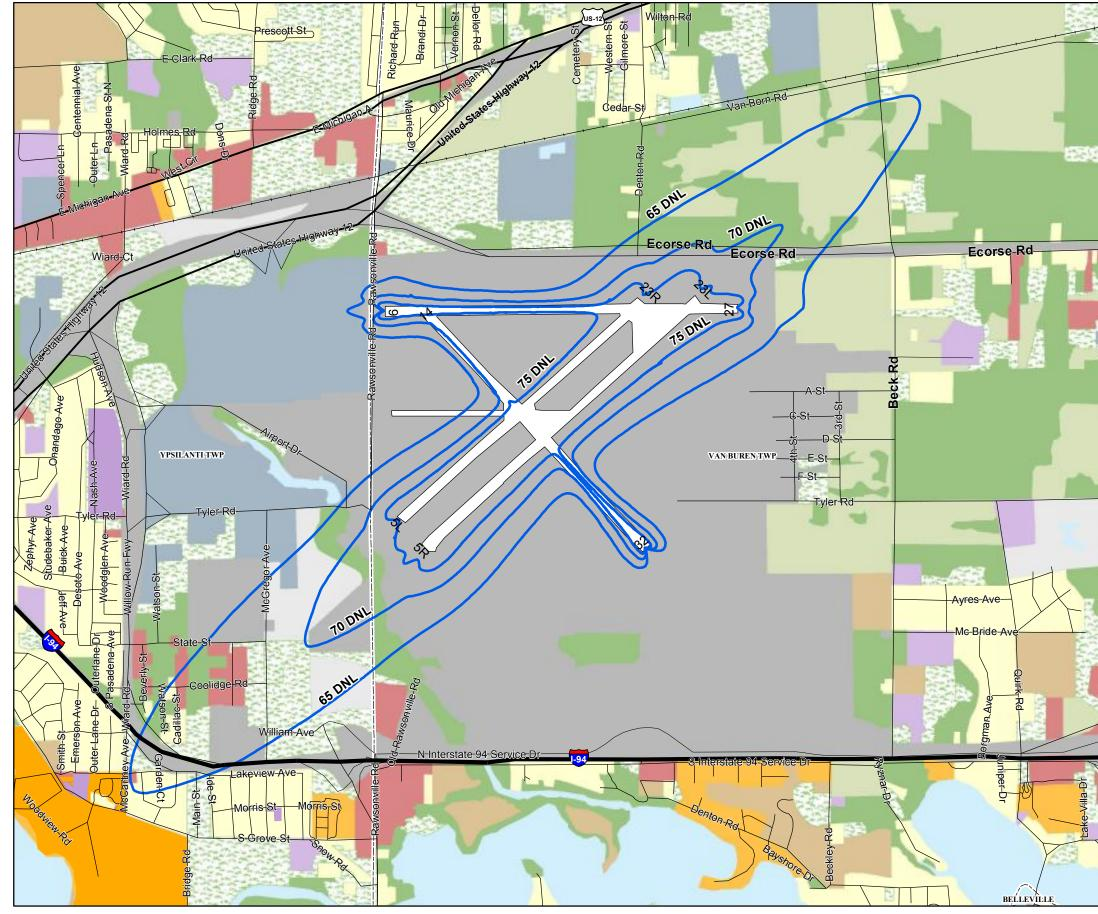
Measure distance Total distance: 15.01 mi (24.15 km)







>>> The Barnard Dunkelberg & Company Team




SOURCE: Southeast Michigan Council of Governments (SEMCOG), November, 2006.

Figure S1

Existing 2012 DNL Contours Noise Exposure Map

Land Use Legend



The 65 DNL contour contains approximately 1439 acres, 45 residential structures and 110 people.

The 70 DNL contour contains approximately 638 acres, no residential structures and no people.

The 75 DNL contour contains approximately 297 acres, no residential structures and no people.

Planning jurisdictions are shown on the map.


Noise measurement sites and flight tracks are depicted on the Noise Measurement Sites and Flight Tracks Maps.

Residential land use, as defined by FAR Part 150, is an incompatible use without proper sound attenuation within the 65 DNL or greater contour.

The Noise Exposure Maps and accompanying documentation for the Noise Exposure Map for Willow Run Airport, submitted in accordance with FAR Part 150 with the best available information, are hereby certified as true and complete to the best of my knowledge and belief.

In addition, it is hereby certified that the airport operator has afforded adequate opportunity for the active and direct participation of the States, public agencies and planning agencies in the areas surrounding the airport, aeronautical users of the airport, the airport operator, and the general public to submit their views, data, and comments on the formulation and adequacy of that program. The airport operator has also provided notice and the opportunity for a public hearing.

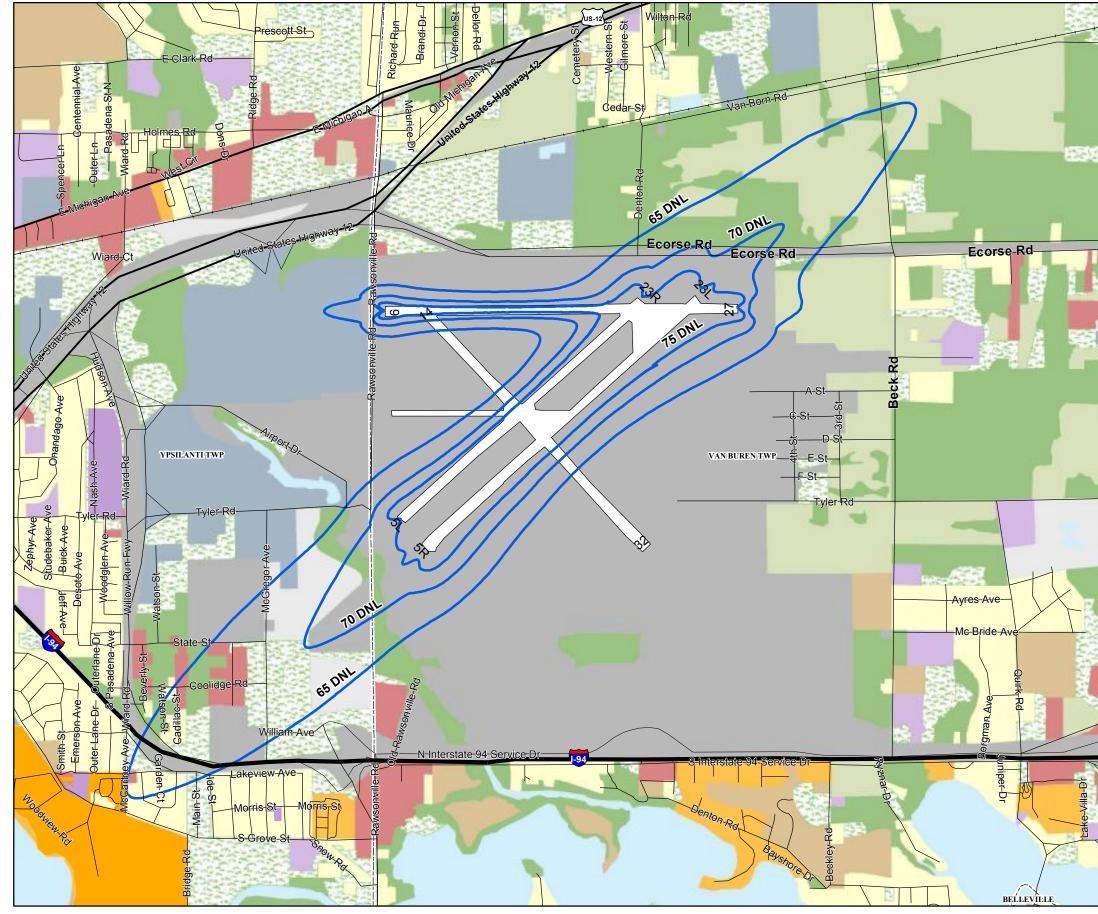
Date



Signed



>>> The Barnard Dunkelberg & Company Team




SOURCE: Southeast Michigan Council of Governments (SEMCOG), November, 2006.

Figure S2

Future 2018 DNL Contours Noise Exposure Map

Land Use Legend



The 65 DNL contour contains approximately 1287 acres, 50 residential structures and 122 people.

The 70 DNL contour contains approximately 525 acres, no residential structures and no people.

The 75 DNL contour contains approximately 277 acres, no residential structures and no people.

Planning jurisdictions are shown on the map.

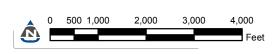
Noise measurement sites and flight tracks are depicted on the Noise Measurement Sites and Flight Tracks Maps.

Residential land use, as defined by FAR Part 150, is an incompatible use without proper sound attenuation within the 65 DNL or greater contour.

The Noise Exposure Maps and accompanying documentation for the Noise Exposure Map for Willow Run Airport, submitted in accordance with FAR Part 150 with the best available information, are hereby certified as true and complete to the best of my knowledge and belief.

In addition, it is hereby certified that the airport operator has afforded adequate opportunity for the active and direct participation of the States, public agencies and planning agencies in the areas surrounding the airport, aeronautical users of the airport, the airport operator, and the general public to submit their views, data, and comments on the formulation and adequacy of that program. The airport operator has also provided notice and the opportunity for a public hearing.

Signed_



FAR Part 150 Supplemental Report Willow Run Airport (YIP)

Date

EXECUTIVE SUMMARY

 Facility Id: 00011355

 MODERN CAR WASH
 318 W LIBERTY ST

 Database: UST, Date of Government Version: 04/26/2021

 Tank Status: Removed from Ground

 Facility Type: CLOSED

 Facility Id: 00016297

WNW 1/8 - 1/4 (0.199 mi.) M55 186

AST: The Aboveground Storage Tank database contains registered ASTs. The data come from the Department of Natural Resources' Michigan AST database.

A review of the AST list, as provided by EDR, and dated 08/06/2021 has revealed that there are 4 AST sites within approximately 1 mile of the target property.

Equal/Higher Elevation	Address	Direction / Distance	Map ID	Page
BIOMEDICAL SCIENCE R Facility Id: 91084538 Tank Status: Currently In Use	117 ZINA PITCHER PL	ENE 1/2 - 1 (0.780 mi.)	138	325
CITY OF ANN ARBOR MO Facility Id: 91081537 Tank Status: Currently In Use	432 MONTGOMERY AVE	W 1/2 - 1 (0.812 mi.)	AH141	327
Lower Elevation	Address	Direction / Distance	Map ID	Page
ANN ARBOR DPW Facility Id: 93084015 Removed/Closed Date: 02/01/2014 Tank Status: Removed from Premises	721 N MAIN ST	N 1/2 - 1 (0.679 mi.)	AG133	321
CITY OF ANN ARBOR Facility Id: 91081031 Removed/Closed Date: 09/17/2009 Tank Status: Removed from Premises	721 N MAIN ST	N 1/2 - 1 (0.679 mi.)	AG134	322

State and tribal institutional control / engineering control registries

AUL: A listing of sites with institutional and/or engineering controls in place.

A review of the AUL list, as provided by EDR, and dated 05/21/2021 has revealed that there are 3 AUL sites within approximately 0.5 miles of the target property.

Lower Elevation	Address	Direction / Distance	Map ID	Page
FINGERLE LUMBER CO Facility ID: 00021201	617 SOUTH FIFTH AVEN	SSE 1/4 - 1/2 (0.337 mi.)	104	268
<i>DE LONG BBQ PIT</i> Facility ID: 00040666	314 DETROIT ST	NNE 1/4 - 1/2 (0.391 mi.)	AE127	303
BILL MUNCYS SERVICE Facility ID: 00037093	423 MILLER AVE	NNW 1/4 - 1/2 (0.425 mi.)	AD128	308

MAP FINDINGS SUMMARY

Database	Search Distance (Miles)	Target Property	< 1/8	1/8 - 1/4	1/4 - 1/2	1/2 - 1	> 1	Total Plotted
INDIAN LUST	0.500		0	0	0	NR	NR	0
Lists of state and triba	l registered sto	orage tanks						
FEMA UST UST	0.250 0.250		0 2	0 10	NR NR	NR NR	NR NR	0 12
AST	1.000		0	0	0	4	NR	4
INDIAN UST State and tribal institut control / engineering c		25	0	0	NR	NR	NR	0
AUL	0.500		0	0	3	NR	NR	3
Lists of state and triba	l voluntary clea	anup sites						
INDIAN VCP	0.500		0	0	0	NR	NR	0
Lists of state and triba	l brownfield si	tes						
BROWNFIELDS	0.500		0	0	2	NR	NR	2
ADDITIONAL ENVIRONME	ENTAL RECORD	<u>s</u>						
Local Brownfield lists								
US BROWNFIELDS	0.500		0	4	0	NR	NR	4
Local Lists of Landfill / Waste Disposal Sites	/ Solid							
HIST LF SWRCY INDIAN ODI DEBRIS REGION 9 ODI IHS OPEN DUMPS	0.500 0.500 0.500 0.500 0.500 0.500		0 0 0 0 0	0 0 0 0 0 0	0 0 0 0 0 0	NR NR NR NR NR NR	NR NR NR NR NR	0 0 0 0 0
Local Lists of Hazardo Contaminated Sites	us waste /							
US HIST CDL INVENTORY PART 201 CDL DEL PART 201 US CDL PFAS	0.001 0.500 1.000 0.001 1.000 0.001 0.500		0 7 1 0 0 0 0	NR 11 0 NR 0 NR 0	NR 29 4 NR 0 NR 0	NR NR 5 NR 1 NR NR	NR NR NR NR NR NR	0 47 10 0 1 0 0
Local Land Records								
LIENS LIENS 2	0.001 0.001		0 0	NR NR	NR NR	NR NR	NR NR	0 0
Records of Emergency	/ Release Repo	orts						
HMIRS SPILLS	0.001 0.001		0 0	NR NR	NR NR	NR NR	NR NR	0 0
Other Ascertainable Re	ecords							
RCRA NonGen / NLR	0.250		3	13	NR	NR	NR	16

MAP FINDINGS

Database(s)

EDR ID Number EPA ID Number

MICH CON BEAKES ST (Continued)

Address: **BEAKES & SUMMIT STS** ANN ARBOR, MI 48104 City,State,Zip: Secondary Address: Not reported BEA Number: Not reported District: Not reported 11/14/2013 Date Received: Not reported Submitter Name: Not reported Petition Determination: Petition Disclosure: Not reported Category: Not reported Not reported Determination 20107A: Not reported Reviewer: Not reported **Division Assigned:** Location ID: 81000024 Submittal Type: **Baseline Environmental Assessment** Submittal Number: B201301272JK Approval Status: **RRD** Received Workflow Status: Submitted Date Submitted: 2013-11-18 11:38:41 Date Completed: Not reported Township: temptownship Work Unit: Jackson Comments: Category B1 No Associated ID #s identified. REVIEW CONCLUSION: BEA identifies a new concern, in whole or in part, and assessment of the available information indicates no imminent, ongoing or evident future significant risk exists. FURTHER ASSESSMENT, NOTIFICATION, AND/OR MITIGATION ACTION TO BE TAKEN: none No other information at this time. Organization: Bartlett Street Holdings, LLC Contact: Garnet Johnson Contact Type: Submitter Contact

AG133 North	ANN ARBOR DPW 721 N MAIN ST		AST	A100512534 N/A
1/2-1	ANN ARBOR, MI 48104			
0.679 mi. 3585 ft.	Site 1 of 2 in cluster AG			
Relative:	AST:			
Lower	Name:	ANN ARBOR DPW		
Actual:	Address:	721 N MAIN ST		
784 ft.	City:	ANN ARBOR		
	Zip:	48104-1030		
	Facility ID:	93084015		
	Owner Name:	DTE ENERGY LLC		
	Owner Address:	ONE ENERGY PLAZA 655 GO		
	Owner City,St,Zip:	DETROIT, MI 48226		
	District:	1		
	Date of Collection:	04/24/2002		
	Accuracy:	10 METERS		
	Source:	STATE OF MICHIGAN		
	Point Line Area:	POINT		
	Description Category:	Plant Entrance (Freight)		
	Method of Collection:	GPS Code Meas. Standard Positioning Service SA Off		
	Horizontal Datum:	NAD83		
	Latitude:	42.2884100		
	Longitude:	-83.748930		
	Tank Id:	ATK-117665-15		

S103086285

Map ID Direction Distance Elevation Site

MAP FINDINGS

Database(s)

EDR ID Number EPA ID Number

	ANN ARBOR DPW (Continued)		A100512534
	Tank Status: Capacity (in gallons): Installation Date: Substance Stored: Removed/Closed Date:	Removed from Premises 18000 01/01/2000 CNG 02/01/2014		
	Tank Id: Tank Status: Capacity (in gallons): Installation Date: Substance Stored: Removed/Closed Date:	ATK-117664-15 Removed from Premises 18000 01/01/2000 CNG 02/01/2014		
AG134 Iorth /2-1 .679 mi.	CITY OF ANN ARBOR 721 N MAIN ST ANN ARBOR, MI 48104		AST	A100512247 N/A
585 ft.	Site 2 of 2 in cluster AG			
Relative: ower Actual: 84 ft.	AST: Name: Address: City: Zip: Facility ID: Owner Name: Owner Address: Owner City,St,Zip: District: Date of Collection: Accuracy: Source: Point Line Area: Description Category: Method of Collection: Horizontal Datum: Latitude: Longitude: Tank Id: Tank Status: Capacity (in gallons): Installation Date: Substance Stored: Removed/Closed Date:	CITY OF ANN ARBOR 721 N MAIN ST ANN ARBOR 48104-1030 91081031 CITY OF ANN ARBOR 4251 STONE SCHOOL RD ANN ARBOR, MI 48107 1 10/21/2003 100 FEET STATE OF MICHIGAN POINT Plant Entrance (Freight) GPS Code Meas. Standard Positioning Service SA Off NAD83 42.2880880 -83.748458 ATK-076953-15 Removed from Premises 12000 Not reported FL/CL 09/17/2009		
	Tank Id: Tank Status: Capacity (in gallons): Installation Date: Substance Stored: Removed/Closed Date:	ATK-023052-15 Removed from Premises 20000 Not reported FL/CL 09/17/2009		

MAP FINDINGS

Database(s)

EDR ID Number **EPA ID Number**

ANN ARBOR BEARING & MFG CO (Continued)

815 WILDT ST Name: 815 WILDT ST. Address: City,State,Zip: ANN ARBOR, MI 48103 Secondary Address: Not reported **BEA Number:** Not reported Not reported District: Date Received: 06/07/2001 Not reported Submitter Name: Petition Determination: Not reported Petition Disclosure: Not reported Not reported Category: Determination 20107A: Not reported Reviewer: Not reported Division Assigned: Not reported 81000560 Location ID: **Baseline Environmental Assessment** Submittal Type: Submittal Number: P200100295JK Approval Status: **RRD** Received Workflow Status: Submitted 2004-01-31 07:29:04 Date Submitted: Date Completed: Not reported Township: Ann Arbor City Work Unit: Jackson Comments: Not reported Wildt LLC Organization: Contact: **Dennis Vessels** Contact Type: Submitter Contact 815 WILDT ST ANN ARBOR, MI 48103 MIG000004678 458532

WDS: Name: Address: City,State,Zip: Site Id: WMD Id: Site Specific Name: Mailing Address: Mailing City/State/Zip: Mailing County:

ANN ARBOR BEARING & MFG CO ANN ARBOR BEARING & MFG CO 815 WILDT ST 48103 WASHTENAW

Relative: AST:		
Higher Name: BIOMEDICAL SCIENCE RESEARCH BLDG		
Actual: Address: 117 ZINA PITCHER PL		
881 ft. City: ANN ARBOR		
Zip: 48109-2200		
Facility ID: 91084538		
Owner Name: OCCUPATIONAL SAFETY & ENVIRONMENTAL HEAL	ТН	
Owner Address: 1239 KIPKE DR		
Owner City,St,Zip: ANN ARBOR, MI 48109-1010		
District: 1		
Date of Collection: 07/07/2005		
Accuracy: 15 METERS		

S105768029

Map ID	
Direction	
Distance	
Elevation	Site

MAP FINDINGS

Database(s)

EDR ID Number EPA ID Number

	BIOMEDICAL SCIENCE RES	SEARCH BLDG (Continued)		A100280010
	Source: Point Line Area: Description Category: Method of Collection: Horizontal Datum: Latitude: Longitude:	STATE OF MICHIGAN POINT Plant Entrance (Freight) GPS Code Meas. Standard Positioning Service SA Off NAD83 42.2826380 -83.734875		
	Tank Id: Tank Status: Capacity (in gallons): Installation Date: Substance Stored: Removed/Closed Date:	ATK-121185-15 Currently In Use 10000 Not reported Diesel Not reported		
	Tank Id: Tank Status: Capacity (in gallons): Installation Date: Substance Stored: Removed/Closed Date:	ATK-121186-15 Currently In Use 10000 Not reported Diesel Not reported		
)	THE ANN ARBOR GAS CO		EDR MGP	1008408081
1)3 mi.	BROADWAY STREET ANN ARBOR, MI 48104			N/A
-1 93 mi. 86 ft. ative: wer :ual:	BROADWAY STREET ANN ARBOR, MI 48104	Alternate Name:THE WASHTENAW GAS CO. The former Mo utilizing both the coal carbonization and carburetted water gas operated from approximately 1899 to the early 1940s		-
E -1 93 mi. 86 ft. 84 tive: wer tual: 9 ft. 9 E -1 96 mi. 92 ft.	BROADWAY STREET ANN ARBOR, MI 48104 Manufactured Gas Plants: MICH CON BROADWAY ST 841 BROADWAY STREET ANN ARBOR, MI 48105	utilizing both the coal carbonization and carburetted water gas operated from approximately 1899 to the early 1940s		-
1 93 mi. 6 ft. ative: /er ual: ft. 5 1 96 mi.	BROADWAY STREET ANN ARBOR, MI 48104 Manufactured Gas Plants: MICH CON BROADWAY ST 841 BROADWAY STREET ANN ARBOR, MI 48105	utilizing both the coal carbonization and carburetted water gas operated from approximately 1899 to the early 1940s	BROWNFIELDS PART 201 INVENTORY	uced gas S108417361

MICH CON BROADWAY ST (Continued)

MAP FINDINGS

Database(s)

EDR ID Number EPA ID Number

S108417361

	Quarter: Quarter/Quarter: Pollutants:	SW SE As; CN; Pb; Ni; Zn; Phthalates	
	INVENTORY: Name: Address: City,State,Zip: Bea Number: Township: District: Data Source: Latitude: Longitude:	MICH CON BROADWAY ST 841 BROADWAY STREET ANN ARBOR, MI 48105 Not reported Ann Arbor City Jackson Part 201 42.28798 -83.74367	
	WDS: Name: Address: City,State,Zip: Site Id: WMD Id: Site Specific Nan Mailing Address: Mailing City/State Mailing County:	841 BROADWAY ST	
AH141 West 1/2-1 0.812 mi. 4290 ft.	CITY OF ANN ARBOR 432 MONTGOMERY A ANN ARBOR, MI 481 Site 1 of 2 in cluster A	13	AST A100171815 N/A
Relative: Higher	AST: Name:	CITY OF ANN ARBOR MONTGOMERY PUMP	
Actual: 847 ft.	Address: City: Zip: Facility ID: Owner Name: Owner Address: Owner City,St,Zip District: Date of Collection Accuracy: Source: Point Line Area: Description Cates Method of Collec Horizontal Daturn Latitude: Longitude:	432 MONTGOMERY AVE ANN ARBOR 48103-4117 91081537 CITY OF ANN ARBOR WATER TREATMENT 919 SUNSET RD : ANN ARBOR, MI 48103-2924 1 : 10/21/2003 100 FEET STATE OF MICHIGAN POINT ory: Plant Entrance (Freight) ion: GPS Code Meas. Standard Positioning Service SA C NAD83 42.2782820 -83.767319	Dff
	Tank Id: Tank Status: Capacity (in gallo Installation Date:	ATK-052881-15 Currently In Use ns): 2000 03/23/1992	

MAP FINDINGS

Direction Distance Elevation	Site		 Database(s)	EDR ID Numbe EPA ID Numbe
	CITY OF ANN ARBOR MONTG	OMERY PUMP (Continued)		A100171815
	Removed/Closed Date:	Not reported		
	Tank Id: Tank Status: Capacity (in gallons): Installation Date: Substance Stored: Removed/Closed Date:	ATK-042245-15 Currently In Use 2000 03/23/1992 Diesel Not reported		
AH142 West //2-1 0.812 mi.	MONTGOMERY PUMPING STA 432 MONTGOMERY AVE ANN ARBOR, MI 48103	TION	LUST UST DEL PART 201 WDS	U000266410 N/A
4290 ft.	Site 2 of 2 in cluster AH		1120	
Relative: Higher Actual: 347 ft.	LUST: Name: Address: City,State,Zip: Facility ID: Source: Owner Name: Owner Address: Owner Cottact: Owner Contact: Owner Contact: Owner Phone: Country: District: Site Name: Latitude: Longitude: Date of Collection: Method of Collection: Accuracy: Accuracy Value Unit: Horizontal Data: Date Associated	MONTGOMERY PUMPING STATION 432 MONTGOMERY AVE ANN ARBOR, MI 48103- 00010243 STATE OF MICHIGAN Cityof Ann Arbor Not reported UNKNOWN, MI Not reported USA Jackson Ann Arbor, Montgomery Pumping St 42.27864 -83.76463 01/11/2001 Address Matching-House Number 100 FEET NAD83 DOINT		
	Point Line Area: Desc Category: Regulatory Program: Risk Condition: Project Manager: Senate District: House District: US Congressional District: Leak Number: Release Date: Substance Released: Release Status: Release Status: Release Closed Date: UST: Name: Address: City,State,Zip: Facility Type:	POINT Plant Entrance (Freight) Not reported Not reported Not reported Not reported Not reported C-2234-91 10/11/1991 Unknown Closed 08/20/1992 MONTGOMERY PUMPING STATION 432 MONTGOMERY AVE ANN ARBOR 48103-4117 CLOSED		

Home (/) > Programs (/programs/) > Environmental Review (/programs/environmental-review/) > ASD Calculator

Acceptable Separation Distance (ASD) Electronic Assessment Tool

The Environmental Planning Division (EPD) has developed an electronic-based assessment tool that calculates the Acceptable Separation Distance (ASD) from stationary hazards. The ASD is the distance from above ground stationary containerized hazards of an explosive or fire prone nature, to where a HUD assisted project can be located. The ASD is consistent with the Department's standards of blast overpressure (0.5 psi-buildings) and thermal radiation (450 BTU/ft² - hr - people and 10,000 BTU/ft² - hr - buildings). Calculation of the ASD is the first step to assess site suitability for proposed HUD-assisted projects near stationary hazards. Additional guidance on ASDs is available in the Department's guidebook "Siting of HUD-Assisted Projects Near Hazardous Facilities" and the regulation 24 CFR Part 51, Subpart C, Sitting of HUD-Assisted Projects Near Hazardous Operations Handling Conventional Fuels or Chemicals of an Explosive or Flammable Nature.

Note: Tool tips, containing field specific information, have been added in this tool and may be accessed by hovering over the ASD result fields with the mouse.

Acceptable Separation Distance Assessment Tool

Is the container above ground?	Yes: 🗹 No: 🗌
Is the container under pressure?	Yes: 🗆 No: 🗹
Does the container hold a cryogenic liquified gas?	Yes: No:
Is the container diked?	Yes: 🗆 No: 🗹
What is the volume (gal) of the container?	4000
What is the Diked Area Length (ft)?	
What is the Diked Area Width (ft)?	
Calculate Acceptable Separation Distance	
Diked Area (sqft)	
ASD for Blast Over Pressure (ASDBOP)	
ASD for Thermal Radiation for People (ASDPPU)	492.74
ASD for Thermal Radiation for Buildings (ASDBPU)	95.44
ASD for Thermal Radiation for People (ASDPNPD)	
ASD for Thermal Radiation for Buildings (ASDBNPD)	

For mitigation options, please click on the following link: Mitigation Options (/resource/3846/acceptable-separation-distance-asd-hazard-mitigation-options/)

Providing Feedback & Corrections

After using the ASD Assessment Tool following the directions in this User Guide, users are encouraged to provide feedback on how the ASD Assessment Tool may be improved. Users are also encouraged to send comments or corrections for the improvement of the tool.

Please send comments or other input using the **Contact Us (https://www.hudexchange.info/contact-us/)** form.

Related Information

- ASD User Guide (/resource/3839/acceptable-separation-distance-asd-assessment-tool-user-guide/)
- ASD Flow Chart (/resource/3840/acceptable-separation-distance-asd-flowchart/)

Home (/) > Programs (/programs/) > Environmental Review (/programs/environmental-review/) > ASD Calculator

Acceptable Separation Distance (ASD) Electronic Assessment Tool

The Environmental Planning Division (EPD) has developed an electronic-based assessment tool that calculates the Acceptable Separation Distance (ASD) from stationary hazards. The ASD is the distance from above ground stationary containerized hazards of an explosive or fire prone nature, to where a HUD assisted project can be located. The ASD is consistent with the Department's standards of blast overpressure (0.5 psi-buildings) and thermal radiation (450 BTU/ft² - hr - people and 10,000 BTU/ft² - hr - buildings). Calculation of the ASD is the first step to assess site suitability for proposed HUD-assisted projects near stationary hazards. Additional guidance on ASDs is available in the Department's guidebook "Siting of HUD-Assisted Projects Near Hazardous Facilities" and the regulation 24 CFR Part 51, Subpart C, Sitting of HUD-Assisted Projects Near Hazardous Operations Handling Conventional Fuels or Chemicals of an Explosive or Flammable Nature.

Note: Tool tips, containing field specific information, have been added in this tool and may be accessed by hovering over the ASD result fields with the mouse.

Acceptable Separation Distance Assessment Tool

Is the container above ground?	Yes: 🗹 No: 🗌
Is the container under pressure?	Yes: 🗆 No: 🗹
Does the container hold a cryogenic liquified gas?	Yes: No:
Is the container diked?	Yes: 🗆 No: 🗹
What is the volume (gal) of the container?	20000
What is the Diked Area Length (ft)?	
What is the Diked Area Width (ft)?	
Calculate Acceptable Separation Distance	
Diked Area (sqft)	
ASD for Blast Over Pressure (ASDBOP)	
ASD for Thermal Radiation for People (ASDPPU)	963.41
ASD for Thermal Radiation for Buildings (ASDBPU)	200.85
ASD for Thermal Radiation for People (ASDPNPD)	
ASD for Thermal Radiation for Buildings (ASDBNPD)	

For mitigation options, please click on the following link: Mitigation Options (/resource/3846/acceptable-separation-distance-asd-hazard-mitigation-options/)

Providing Feedback & Corrections

After using the ASD Assessment Tool following the directions in this User Guide, users are encouraged to provide feedback on how the ASD Assessment Tool may be improved. Users are also encouraged to send comments or corrections for the improvement of the tool.

Please send comments or other input using the **Contact Us (https://www.hudexchange.info/contact-us/)** form.

Related Information

- ASD User Guide (/resource/3839/acceptable-separation-distance-asd-assessment-tool-user-guide/)
- ASD Flow Chart (/resource/3840/acceptable-separation-distance-asd-flowchart/)

SECTION 10.8

Environmental Professional Profiles



PROFESSIONAL BACKGROUND

Mr. Foerg is a Certified Professional Geologist with over 30 years in the environmental industry. Responsibilities focus on client service, project management and technical problem solving. Clients encompassed major oil companies, national retailers, automotive, developers, housing commissions, municipalities, attorneys, public school districts, charter schools and private companies.

EDUCATION

B.S., Geology, Wayne State University, 1984

CERTIFICATIONS

Certified Professional Geologist (CPG), American Institute of Professional Geologists (AIPG), #9977 Certified Professional Geologist (CPG), State of Kentucky, #1958 Registered Professional Geologist (RPG), State of Indiana, #1428 Certified Underground Storage Tank Professional (CP), State of Michigan, #613 Certified Lead Inspector/Risk Assessor, State of Michigan, MDCH, #P-04659 Accredited Asbestos Inspector, State of Michigan, LARA, #A40959

PROFESSIONAL EDUCATION COURSES

Sampling Strategies and Statistics Training for Part 201 Cleanup Criteria, Michigan Department of Environmental Quality (MDEQ)
Risk Based Corrective Action, Foster Wheeler
40-Hour HAZWOPER Initial Health and Safety Training
8-Hour HAZWOPER Supervisor Health and Safety Training
8-Hour HAZWOPER Health and Safety Refresher
Management & Unions Serving Together (MUST) Safety Training Certified

PROFESSIONAL EXPERIENCE

LANDFILL EXPERIENCE

City of Auburn Hills, Landfill Monitoring Oversight — Project Manager for the City of Auburn Hills during ongoing monitoring of the Oakland Heights Landfill for nearly 15 years. Duties include management of oversight monitoring, communication with the landfill monitoring contractor, the landfill consultant, and the City of Auburn Hills. Responsible for review and preparation of summary reports summarizing of quarterly and annual sampling events and presenting the information to the City of Auburn Hills Council during regular public city council meetings.

Wayne Co. Environmental Health Dept., Solid Waste Division — Primary responsibilities involved enforcement of solid waste and hazardous waste regulations. Performed periodic inspections of landfills and other solid waste facilities to enforce compliance with construction, operation and monitoring regulations. Responded to citizen complaints and reports of illegal dumping. Other responsibilities included participating in landfill license application review, and State of Michigan landfill groundwater monitoring program.

Former Southfield Downs/Landfill Brownfield Redevelopment — Performed due diligence and remediation services for the Brownfield redevelopment of a 50 acre mobile home park (Southfield Downs) that had been constructed over a former unregulated landfill. The redevelopment was performed by a leading national residential home builder. Due diligence and site characterization activities were complicated by access issues associated with the operating mobile home park. This project also involved a comprehensive hazardous material survey, the removal and closure of two underground storage tanks and the abandonment of three water supply wells. Remediation activities included asbestos abatement, hazardous material removal (miscellaneous paints, cleaners, fuel containers, refrigerant containing devices etc.), removal of over 50 fuel oil ASTs and sampling/characterization/disposal of eight electrical transformers. In addition, over 45,000 tons of waste materials were removed from 17 separate disposal cells and over 500,000 gallons of water entrained within the waste was removed. The redevelopment involved the construction of residential condominiums and for-sale homes.

DUE DILIGENCE

Environmental Due Diligence, National Automotive Dealership Program— Lead technical resource and client contact for Big 3 automotive manufacturer national dealership program. Managed National Dealership Program which involved expeditious evaluation (Phase I and II ESAs and environmental compliance surveys) of environmental due diligence issues at dealerships throughout the US. Also acted as project manager for numerous commercial and industrial investigation/remediation projects throughout the country.

Preliminary Site Investigations, Ohio Department of Transportation – Provided pre-construction investigation services for ODOT on I-75 interchange improvement project in northeastern Ohio. The investigations involved evaluation of potential environmental concerns that could affect proposed construction activities and subsurface evaluation of soils along proposed interchange improvement areas for the purpose of determining soil and groundwater handling procedures during construction. Activities included assessment of properties suspected of environmental impact along the corridor, selection of target areas for subsurface investigation and locating soil borings, collection of soil and groundwater samples in target areas and a comprehensive report of the results, including recommendations of soil and groundwater handling.

Property Transactions, Environmental Due Diligence — Provided due diligence and property consulting for national housing developer. Projects ranged in size from 40 to 150 acres and included both brownfield and greenfield sites. Services included environmental assessments, remediation, geotechnical studies, groundwater monitoring, UST removals/closures, construction testing, predemolition hazardous material surveys and abatement, demolition oversight and various engineering tasks.

Multi-Site Property Transactions, Environmental Due Diligence — Provided expedited due diligence and property consulting for an entity seeking to purchase a portfolio of high end sea food restaurants located in the eastern US from Michigan to Florida. The due diligence had to be completed within a six week timeframe. Activities included Phase Is at each of the sites and Phase IIs at approximately half of the sites. Significant challenges included a short (six weeks) due diligence period and access issues associated with assessing luxury establishments.

Site Acquisition, Environmental Due Diligence — Provided Phase I and Phase II ESAs on multiple brownfield sites for urban school district in southeast Michigan. District is located in an area that has been developed since the late 1800's and several of the properties were formerly utilized for industrial purposes. Duties included Phase I ESAs, soil and groundwater sampling, Baseline Environmental Assessments/Due Care Plans, remediation and UST removal/closures.

NEPA – Mr. Foerg's experience includes gathering data and preparing National Environmental Protection Act (NEPA) statutory compliance reports for compliance with HUD funded projects (24 CFR Part 58).

LUST/UST

Multisite Project Management, Michigan — Certified UST professional, senior technical review and program manager for more than 350 retail petroleum facilities owned and operated by three major oil companies. Responsibilities included client communication, technical report review and signoff as Certified UST professional. Project work included UST removals, initial abatement measures, site assessments, site investigations, corrective actions, and remediation.

Risk Based Site Closures, Michigan — Involved with the implementation of RBCA for commercial, industrial, municipal and educational clients to include risk assessment, exposure pathway determination, reporting, and closure. Supervised closures of more than 60 sites under RBCA. Attended MDEQ and ASTM training courses on RBCA.

REMEDIATION/BROWNFIELDS

UAW-GM Center for Human Resources, Detroit, Michigan - Designed and implemented remedial investigation of former industrial property on the banks of the Detroit River and negotiated MDEQ approved limited closure. Implemented and managed full time environmental health and safety monitoring program during the redevelopment of property into the UAW-GM Center for Human Resources. Program length exceeded two years and involved full time staff member monitoring of environmental conditions, rapid response to discovery of environmental issues, and a fugitive dustmonitoring network.

Roosevelt Refinery, Mount Pleasant, Michigan - Co-authored an Interim Remedial Action Plan for the former Roosevelt (Total) refinery located in Mt. Pleasant, Michigan. The site had been ranked as the second highest scoring Act 307 (Pre Act 451) site in Michigan. The IRAP involved a combination of deed restrictions, bioremediation, soil vapor extraction, excavation, engineered exposure barriers, sediment dredging and sheet pile barriers. **Former Herman Gardens Public Housing Development, Detroit, Michigan** - Designed and implemented HUD Environmental Assessment and Construction Readiness Assessment for the former Herman Gardens Public Housing Development in Detroit, Michigan. The project site encompasses 139 acres and was demolished in the 1990s. The redevelopment of the site is considered the largest and most significant public housing project in the City. Project included focused geophysical, geotechnical and environmental characterization, Brownfield Support, MDEQ negotiations, remedial cost estimates and MSHDA financing support.

ASBESTOS/LEAD BASED PAINT

Detroit Housing Commission - Professional Services Contract for Industrial Hygiene and Environmental Services - Services consisted primarily of expedited Agency-Wide Asbestos Surveys and Lead Based Paint Inspections/Risk Assessments on numerous multi-family (typically high rise buildings) developments and hundreds of scattered single family homes throughout Detroit. Subsequent to the abatement of identified regulated asbestos containing materials and/or lead based paint hazards, clearance testing was performed.

Confidential Redevelopment of 125 Unit Apartment Building in Detroit, Michigan – The building, located in the New Center area was originally constructed in the early 1900's and had been vacant for approximately 10 years. Due Diligence activities included Phase I and Phase II ESAs in accordance with MSHDA and HUD requirements. Asbestos and lead based paint activities included a comprehensive pre-renovation asbestos survey in accordance with NESHAP and a lead based paint inspection based on HUD's random statistical protocol. The work was complicated by the poor condition of the building's interior components and because it was determined that the building had actually been constructed in 2 separate phases.

Miscellaneous Residential, Commercial, Industrial and Educational Projects in Michigan and Ohio- Managed numerous asbestos and lead based paint projects for various clients in Michigan and Ohio. Projects were often associated with other due diligence activities and included one or more of the following services: asbestos surveys in accordance with NESHAP and or AHERA protocols; preparation of Operation and Maintenance or AHERA Management plans; lead based paint inspections and risk assessments in accordance with Michigan, Ohio, HUD and/or MSHDA protocols; development of abatement specifications; contractor procurement; abatement oversight/air sampling; and, clearance sampling.

PROFESSIONAL AFFILIATIONS

American Institute of Professional Geologists – Former Officer MDEQ UST Stakeholders Workgroup – AIPG Representative MDEQ Landfill Redevelopment Guidance Peer Review Committee MDEQ Groundwater Evaluation Guidance Peer Review Committee



Julie Anna Pratt Senior Project Professional

environmental consulting solutions 523 W. Sunnybrook Drive, Royal Oak, Michigan 48073

PROFESSIONAL BACKGROUND

Ms. Pratt is a Certified Industrial Storm Water operator and also has over 25 years of professional experience in the environmental consulting industry. As a Senior Project Professional, Ms. Pratt is responsible for coordinating and managing environmental contamination and compliance projects for industrial, commercial, residential, and municipal clients. **EDUCATION**

B.S., 1993, Biochemistry – Michigan State University, East Lansing, Michigan

PROFESSIONAL EDUCATION COURSES

ASTM Certification in RBCA Applied at Petroleum Release Sites 40-Hour HAZWOPER Initial Health and Safety Training 8-Hour HAZWOPER Health and Safety Refresher

PROFESSIONAL EXPERIENCE

Ms. Pratt has particular expertise in Phase I and Phase II Environmental Site Assessments, environmental site investigations, due diligence, Baseline Environmental Assessments, and Risk-Based Corrective Action (RBCA) analyses. Ms. Pratt also has experience in a variety of regulatory compliance areas, including pollution prevention, storm water plans, landfill compliance, and liquid industrial waste.

DUE DILIGENCE

Landowners, potential purchasers and financial institutions have relied on Ms. Pratt's guidance to ensure timely and trouble-free property transactions. Provided key assistance in property transactions, saving time, money, and unnecessary actions by demonstrating a thorough knowledge and understanding of due diligence requirements and applicable regulations.

Phase I Environmental Site Assessments— Ms. Pratt has performed or managed more than 250 Phase I Environmental Site Assessments (ESA) for sites ranging from vacant lots and agricultural property to major industrial and commercial facilities. Phase I ESA's were conducted in accordance with the All Appropriate Inquiry (AII) standard compliant with 40 CFR 312 and ASTM Standards as well as MSHDA, SBA and financial institution requirements.

Phase II Environmental Site Assessments—On projects with recognized environmental conditions (RECs), Phase II ESA's were completed expeditiously, consisting of a scope of work that would be considered reasonable and sufficient to identify the presence, nature and extent of a release as it impacts the Property.

Baseline Environmental Assessments – Ms Pratt has been involved with the completion of numerous Baseline Environmental Assessments (BEA's) at qualifying sites to provide liability protection from pre-existing contamination.

Due Care Compliance —Ms. Pratt's expertise includes Due Care considerations as outlined in Part 201 of PA 451, as amended, including Section 7a Due Care Compliance Analysis and Due Care Plan development. She has worked with property owners/developers and financial lending institutions to ensure immediate and long term due care obligations are met.

NEPA – Ms. Pratt's experience includes gathering data and preparing National Environmental Protection Act (NEPA) statutory compliance reports for compliance with HUD funded projects (24 CFR Part 58).

LUST/UST/REMEDIATION/BROWNFIELDS

Provided project assistance, regulatory reporting and remedial management of subsurface contamination in accordance with Part 213 and/or Part 201 guidelines. Managed or assisted on more than 250 sites of subsurface contamination involving the release of regulated and non-regulated petroleum products and solvents. Involved site characterization, soil and groundwater sample collection and analysis for vertical and horizontal delineation, RBCA analyses, feasibility analyses, corrective action plans, and periodic reporting to the Michigan Department of Environmental Quality (MDEQ). Has conducted aggressive free product recovery, groundwater pump-and-treat, remedial excavation and bioremediation at several sites. Also performed detailed subsurface potential receptor/migration pathway/exposure pathway evaluations in accordance with the MDEQ RBCA process.

Conducted second-opinion reviews on behalf of attorneys and insurance companies for numerous Part 201 and Part 213 facilities.

LANDFILL EXPERIENCE

Provided general environmental landfill compliance services, including a review of landfill operations, permits and agreements, meeting with key Landfill personnel, and performing site reconnaissance to evaluate environmental compliance, operations and daily activities. Included oversight of hydrogeologic monitoring, leachate control/management, methane management, storm water/surface water management and community nuisance elements.

COMPLIANCE/PERMITTING

Conducted evaluations of several bulk oil facilities to determine compliance with state and federal regulations associated with oil pollution prevention and spillage of oil and polluting materials. The pollution prevention activities included identification of non-compliance with state and federal regulations associated with oil pollution prevention and spillage of oil and polluting materials. Compliance was accomplished by developing and implementing alternative containment and diversionary structures to prevent the threat of a spill or release outside of the containment areas.

Assisted large-scale construction company with innovative waste hauling permitting and compliance. Generation of liquid industrial waste permits, applications, laboratory analysis, and disposal associated with concrete slurry during road construction. Also assisted with Storm Water Pollution Prevention Plan for portable concrete batch plant during airport runway construction.

SECTION 10.9

MSHDA Reliance Letter

SECTION 10.10

Professional Liability Insurance Certificates Signed Proposal

1					ווס				DATE	(MM/DD/YYYY)
1	CORD CERI		IC.	ATE OF LIA	BIL		JUKA		10)/28/2021
E	HIS CERTIFICATE IS ISSUED AS A N ERTIFICATE DOES NOT AFFIRMATIN EELOW. THIS CERTIFICATE OF INSU EEPRESENTATIVE OR PRODUCER, AN	URA	Y OR	NEGATIVELY AMEND, DOES NOT CONSTITUT	EXTEN	D OR ALT	ER THE CO	VERAGE AFFORDED	ТЕ НО ЗҮ ТН	LDER. THIS E POLICIES
li t	MPORTANT: If the certificate holder is he terms and conditions of the policy, ertificate holder in lieu of such endors	s an certa	ADD ain p	ITIONAL INSURED, the policies may require an en	policy(i dorsen	es) must be nent. A stat	endorsed. ement on thi	If SUBROGATION IS W s certificate does not c	AIVED	, subject to ights to the
_	DUCER	cinc	114(3).		CONTAC	Michael	Obrzut			
Ma	irtin Insurance Agency Inc. 7 Main Street -Rear	NAIME: PHONE FAX PHONE 248.651.7272 FAX (A/G, No, Ext): 248.651.7272 (A/G, No): E-MAIL E-MAIL E-MAIL								
	chester, Michigan 48307				ADDRESS: INSURER(S) AFFORDING COVERAGE NAIC #					
		INSURER A : Auto Owners				NAIC #				
INS	JRED	INSURER B : Liberty Mutual Company								
	Environmental Consulting Sol	с	INSURER C : Westchester Insurance Company							
	523 West Sunnybrook	INSURER D :								
	Royal Oak, MI 48073									
CC	VERAGES CER	TIEIC	ATE	NUMBER:	INSURER F : REVISION NUMBER:					
_	HIS IS TO CERTIFY THAT THE POLICIES	_	_	Contraction in a statement of the statem	E BEEN	ISSUED TO			HE POI	ICY PERIOD
	NDICATED. NOTWITHSTANDING ANY REU ERTIFICATE MAY BE ISSUED OR MAY F EXCLUSIONS AND CONDITIONS OF SUCH F	QUIR	AIN,	NT, TERM OR CONDITION (THE INSURANCE AFFORDE	OF ANY	CONTRACT	OR OTHER D	OCUMENT WITH RESPE	CT TO	WHICH THIS
INSF			SUBR WVD	POLICY NUMBER		POLICY EFF (MM/DD/YYYY)	POLICY EXP (MM/DD/YYYY)	LIMI	TS	
	GENERAL LIABILITY	INSK				1		EACH OCCURRENCE	s	2,000,000
	X COMMERCIAL GENERAL LIABILITY							DAMAGE TO RENTED PREMISES (Ea occurrence)	s	50,000
		x						MED EXP (Any one person)	s	10,000
A	General Liability		43-218154-01		C	09/14/2021	09/14/2022	PERSONAL & ADV INJURY	s	1,000,000
								GENERAL AGGREGATE	s	4,000,000
	GEN'L AGGREGATE LIMIT APPLIES PER:							PRODUCTS - COMP/OP AGG	ŝ	4,000,000
								\$		
		x	43-218154-01				09/14/2022	COMBINED SINGLE LIMIT	s	2,000,000
	ANY AUTO				(09/14/2021		(Ea accident) BODILY INJURY (Per person)	S	
A	ALL OWNED SCHEDULED			43-218154-01				BODILY INJURY (Per accident		
A	X HIRED AUTOS X AUTOS HIRED AUTOS X AUTOS	~		40-210104-01				PROPERTY DAMAGE	S	
	HIRED AUTOS	-	-				(Per accident)	s		
									-	1,000,000
		x		50-877972-00		09/14/2022	09/14/2022	EACH OCCURRENCE	\$	1,000,000
A	EXCESS LIAB CLAIMS-MADE			50-677972-00	F. 8	00114/2022	03/14/2022	AGGREGATE	\$	
-	DED RETENTION \$							WC STATU- OTH	\$	
	AND EMPLOYERS' LIABILITY Y/N		WC0634S546902-014					TORY LIMITS ER		500,000
В		N/A			04/23/2021	04/23/2021	04/23/2022	E.L. EACH ACCIDENT	\$	500,000
	(Mandatory in NH)							E.L. DISEASE - EA EMPLOYE		
	DÉSÉRIPTION OF OPERATIONS below					E.L. DISEASE - POLICY LIMIT		\$	500,000	
C Environmental Consultants Professional & Pollution Libability				G71182186001		09/30/2021	09/30/2022	\$5,000,000 Each Occurrence \$5,000,000 Aggregate		
		.ES (4	Attach .	ACORD 101, Additional Remarks 5			s required)			
CE	CERTIFICATE HOLDER CANCELLATION									

Michigan State Housing Development Authority 735 E Michigan Ave.	SHOULD ANY OF THE ABOVE DESCRIBED POLICIES BE CANCELLED BEFORE THE EXPIRATION DATE THEREOF, NOTICE WILL BE DELIVERED IN ACCORDANCE WITH THE POLICY PROVISIONS.
Lansing, MI 48912	AUTHORIZED REPRESENTATIVE

ACORD 25 (2010/05)

© 1988-2010 ACORD CORPORATION. All rights reserved.

The ACORD name and logo are registered marks of ACORD



October 28, 2021

Jennifer Hall Executive Director Ann Arbor Housing Commission 2000 S. Industrial, Ann Arbor MI 48104

Re: Proposal for Phase I Environmental Site Assessment 353 South Main Ann Arbor, MI 48104 ECS Proposal 1770p

Dear Ms. Hall,

Environmental Consulting Solutions, LLC (ECS) is pleased to provide this proposal to conduct a Phase I Environmental Site Assessment (ESA) of the referenced property.

ECS will complete a Phase I ESA for the subject property and provide a written report summarizing the work performed, results, and conclusions. The Phase I ESA will be performed in general accordance with the All Appropriate Inquiry (AAI) rules and ASTM E 1527-13 Standard for Phase I ESAs.

It is our understanding that MSHDA funding is involved with the Project. Therefore, the scope of work will also include the non-scope services typically done as part of a MSHDA Phase I (i.e., lead, asbestos, noise, wetlands, etc.) as summarized in the April 2021 MSHDA-Rental Development Division Environmental Review Requirements. Please note, the proposed scope of services does not include lead based paint or asbestos sampling.

ECS will complete the proposed services within 30 days from the date the contract is awarded. Adherence to this deadline is also contingent upon timely receipt of the requested information and access to the property. The proposed cost for the Phase I ESA is **\$**

ECS will provide the report and attachments in electronic format. Should paper copies be required, additional fees may apply. All work will be performed and reviewed by personnel that meet the EPA definition of Environmental Professional.

Please note that a title search is not included in the proposed scope of work. If required (i.e. when other historical references do not provide ECS with sufficient knowledge of past site occupancies and uses to render a supportable determination regarding the environmental condition of the site), a 50-year title search can be provided on a cost plus 10 percent basis.

To prepare a complete and thorough report, we request that you provide the following:

- A knowledgeable site contact;
- A legal description and/or site plan of the property; and,
- Access to the property.

ECS's General Conditions are attached and made part of this proposal. Payment terms are net 30 days. Client agrees to pay a finance charge of one and one-half percent (1-1/2%) per month on past due accounts.

If this proposal meets with your approval, please sign in the space provided below and return a copy to us.

Thank you for the opportunity to provide this proposal. If you have any questions, please contact me at 248-763-3639.

Sincerely, ENVIRONMENTAL CONSULTING SOLUTIONS, LLC

wh T. For

Andrew J. Foerg, CPG President

Enclosure

Environmental Consulting Solutions, LLC

Standard Terms and Conditions

Payment Terms Environmental Consulting Solutions, LLC (ECS) shall submit monthly invoices for services performed and Client shall pay the full invoice amount within 30 calendar days of the invoice date. ECS shall be entitled to a 1.5% per month administrative charge in the event of payment delay. Client payment to ECS is not contingent on arrangement of project financing. Invoice payment delayed beyond 60 calendar days shall give ECS the right to suspend services until payments are current. Non-payment beyond 70 calendar days shall be just cause for termination by ECS.

Standard of Care For all services performed hereunder, ECS will strive to conduct services under this agreement in a manner consistent with that level of care and skill ordinarily exercised by members of ECS's profession currently practicing in the same locality under similar conditions where such services are performed. The standard of care shall exclusively be judged as of the time the services are rendered and not according to later standards. ECS MAKES NO OTHER WARRANTY, GUARANTEE, OR CERTIFICATION, EXPRESSED OR IMPLIED, WITH RESPECT TO ANY SERVICES PERFORMED. ECS SHALL NOT BE LIABLE FOR ANY CLAIM, DAMAGE, COST OR EXPENSE, INCLUDING ATTORNEY FEES, OR OTHER LIABILITY OR LOSS NOT CAUSED BY THE NEGLIGENCE OR WILLFUL MISCONDUCT OF ECS.

Additional Services Client and ECS acknowledge that additional services may be necessary for the Project to address issues that may not be known at Project initiation or that may be required to address circumstances that were not foreseen. In that event, ECS shall notify Client of the need for additional services and Client shall pay for such additional services in an amount and manner as the parties may subsequently agree.

Reliance by Third Parties: Any written documents, including but not limited to data, reports, findings, summaries or recommendations, prepared by ECS for Client in the course of performing the services under this Agreement may not be relied upon by any person or entity other than Client without ECS's prior written consent. Client releases ECS from liability and agrees to defend, indemnify, protect and hold harmless ECS from any and all claims, liabilities, damages, or expenses arising, in whole or in part, from such unauthorized distribution.

Compensation In consideration of the services performed by ECS, Client shall pay ECS in the manner set forth in the ECS proposal. The parties acknowledge that terms of compensation are based on an orderly and continuous progress of the Project. Compensation shall be equitably adjusted for delays or extensions of time beyond the control of ECS. Where total project compensation has been separately identified for various Tasks/Work Orders, ECS may adjust the amounts allocated between Tasks or Work Orders as the work progresses so long as the total compensation amount for the project is not exceeded.

Ownership of Documents ECS's reports, boring logs, maps, field data, drawings, test results, and other similar documents are instruments of professional service, not products and shall remain the property of ECS.

Confidentiality ECS agrees that it shall consider all work performed for Client, and all results of that work, including, but not limited to, any reports or test results, as well as any and all information provided to ECS in connection with this Agreement ("confidential information") as confidential to Client, to be shared only with Client, and Client's legal counsel. Notwithstanding the above, ECS may comply with all legally-binding judicial orders or governmental directives and federal, state, and local laws, rules, regulations and ordinances which mandates reports to appropriate public agencies of ECS's knowledge of, or findings, which indicate an existing danger to the public health, safety and environment; provided, however, that if ECS determines that it is required to disclose confidential information, it shall notify Client, in writing, or by facsimile, prior to disclosure.

Disclosure Of Hazardous Chemicals: To the extent in Client's possession and as required by federal, state and local regulations to be possessed by client, Client shall provide ECS with a list of hazardous chemicals in the work place to which employees or subcontractors of ECS may be exposed while executing the services governed by this Agreement.

Hazardous Materials: Client understands and acknowledges that ECS and its subcontractors have played no role in the generation, disposal, creation or any release or threat of release of a substance, waste, compound or material, hazardous or non-hazardous, which may exist at the site. Nothing contained within this Agreement shall be construed or interpreted as requiring ECS to assume the status of generator, transporter, or disposal facility nor as one who stores or treats as those terms appear within Resource Conservation and Recovery Act ("RCRA") or within any Federal, State, or Local statue or regulation governing the generation, transportation, treatment, storage and disposal of pollutants. Client assumes full responsibility for compliance with the provisions of RCRA and any other Federal, State or local statute or regulation governing the handling, treatment, storage and disposal of pollutants.

Consequential Damages Neither Client nor ECS shall be liable to the other for any consequential damages regardless of the nature or fault.

Access to Site: Client will arrange and provide access to each site upon which it will be necessary for ECS to perform its work. In the event work is required on any site not owned by Client, Client represents and warrants to ECS that Client has obtained all necessary permission and authority, in writing, for ECS to enter upon the site and conduct its work. Client shall, upon request, provide ECS with evidence of such permission as well as acceptance of the other terms and conditions set forth by Client(s) and tenant(s), if applicable, of such site(s) in a form acceptable to ECS. Any work performed by ECS with respect to obtaining permission to enter upon and do work on the lands of others, as well as any work performed by ECS pursuant to this Agreement, shall be deemed as being done on behalf of Client and Client agrees to assume all such risks. ECS shall take reasonable measures and precautions to minimize damage to each site and any improvements located thereon as the result of its work and the use of its equipment.

Cost Estimates or Opinions ECS may prepare cost estimates or opinions for the Project based on historical information that represents the judgment of a qualified professional. Client and ECS acknowledge that actual costs may vary from the cost estimates or opinions prepared and that ECS offers no guarantee related to the Project cost.

Client's Duty to Notify Client shall be responsible for correctly designating the location of all property lines of the project site and all subsurface installations, such as pipes, tanks, cable, electrical lines, telephone line and utilities within the project site unless otherwise agreed in writing.

Responsibility for Third Parties ECS is not responsible for the completion or quality of work that is dependent upon or performed by Client or third parties not under the direct control of ECS, nor is ECS responsible for their acts or omissions or for any damages resulting there from.

Information from Other Parties Client and ECS acknowledge that ECS will rely on information furnished by other parties in performing its services under the Project. ECS shall not be liable for any damages that may be incurred by Client in the use of third party information.

Limitations of Procedures, Equipment and Tests/Assumption of Risk: Information obtained from inspections, analysis and testing of sample materials shall be accurately reported on boring logs. Such information is considered evidence with respect to the detection, quantification and identification of pollutants, but any inference or conclusion based thereon is necessarily an opinion based upon engineering judgment and shall not be construed as a representation of fact. Groundwater levels and composition may vary due to seasonal and climatological changes and extrinsic conditions and, unless samples and testing are conducted over an extended period of time, pollutants may or may not be found to exist at a specific time of inspection. Client understands that, due to intervening causes such as natural groundwater flows or human intervention, such sampling and analysis may indicate the presence of contamination. There is a risk that sampling techniques may themselves result in contamination of certain subsurface areas such as when a probe or boring device moves through a contaminated area linking it to an aquifer or other hydrous body not previously contaminated and capable of transporting pollutants. BECAUSE THE RISKS SET FORTH IN THIS SECTION ARE UNAVOIDABLE AND BECAUSE THE SAMPLING TECHNIQUES TO BE EMPLOYED ARE A NECESSARY ASPECT OF ECS'S WORK ON CLIENT'S BEHALF, CLIENT AGREES TO ASSUME THESE RISKS, except those caused by ECS's negligence or willful misconduct. The discovery of certain pollutants may make it necessary for ECS to take immediate measures to protect human health and safety. ECS shall notify Client as soon as reasonably possible should such pollutants be suspected or discovered. Client agrees to reimburse ECS for the reasonable cost of implementing such measures under the circumstances.

Modifications to Documents Neither Client nor any other person may change or modify ECS's documents without ECS's written authorization. Client releases ECS from liability and agrees to defend, indemnify, protect, and hold harmless ECS from any and all claims, liability, damages, or expenses arising, in whole or in part, from such unauthorized changes or modifications.

Limitation of Liability In recognition of the relative risks and benefits of the project to both Client and ECS, Client agrees to the fullest extent permitted by law, to limit the liability of ECS for any and all damages or claim expenses arising out of this agreement, from any and all causes, to \$50,000 or the fee realized by ECS for the Project, whichever is greater.

Indemnification ECS agrees, to the fullest extent permitted by law, to indemnify and hold Client harmless from any damage, liability or cost to the extent caused by ECS's negligent acts, errors or omissions in the performance of professional services under this Agreement and those of his or her subconsultants or anyone for whom ECS is legally liable. Client agrees, to the fullest extent permitted by law, to indemnify and hold ECS harmless from any damage, liability or cost to the extent caused by Client's negligent acts, errors or omissions and those of his or her contractors, subcontractors or consultants or anyone for whom Client is legally liable, and arising from the project that is the subject of this Agreement. Neither party is obligated to indemnify the other in any manner whatsoever for the other's own negligence. IN NO EVENT SHALL EITHER PARTY BE LIABLE FOR ANY SPECIAL, PUNITIVE OR CONSEQUENTIAL DAMAGES, LOST PROFITS OR ANY INDIRECT DAMAGES, HOWEVER CAUSED AND ON ANY THEORY OF LIABILITY WHETHER BASED ON BREACH OF CONTRACT, BREACH OF WARRANTY OR TORT (INCLUDING NEGLIGENCE).

Independent Consultant ECS shall serve as an independent consultant for services provided under this agreement. ECS shall retain control over the means and methods used in performing their services and may retain subconsultants to perform certain services as determined by ECS.

Governing Law This Agreement shall be governed by and construed in accordance with the laws of the State of Michigan.

Lien Rights ECS may file a lien against Client's property in the event that Client does not make payment within the time prescribed in this agreement. Client agrees that services by ECS are considered property improvements and Client waives the right to any legal defense to the contrary.

Dispute Resolution Client agrees that if any dispute arising out of or relating to this agreement, or its breach, is not settled through direct discussions, then before initiating litigation, the parties will endeavor for 30-days following written notice by either the client or ECS to the other of a dispute or breach, to settle the dispute by mediation with the assistance of a neutral mediator.

Safety ECS shall be responsible solely for the safety precautions or programs of its employees and no other party.

Sample Custody All samples shall remain the property of the Client, and Client shall be responsible for and promptly pay for the removal and lawful disposal of samples, cuttings, and hazardous materials, unless otherwise agreed in writing.

Notification Client solely shall be responsible for notifying all appropriate municipal, regional, state, or federal agencies and prospective buyers of the existence of any hazardous or dangerous material located on or in the project site, or discovered during the performance of this agreement, as may be required by such agencies, unless otherwise agreed in writing.

Client's Responsibility ECS's professional services, including, but not limited to, reports, findings, summaries or recommendations represent professional opinions only. Client is obligated to review, evaluate and independently decide on a course of action.

Work Delays In the event ECS's work is interrupted due to delays other than delays caused by ECS, ECS may be compensated equitably (based on ECS's current fee schedule of charges) for the additional labor or other charges associated with maintaining its work force for Client's benefit during the delay or at the option of the Client, for charges incurred by ECS for demobilization and subsequent remobilization.

Termination Client or ECS may terminate services on the Project upon seven (7) calendar days written notice in the event of substantial failure by the other party to fulfill its obligations of the terms hereunder. ECS shall submit an invoice for services performed up to the effective date of termination and Client shall pay ECS all outstanding invoices within fourteen (14) calendar days. The limitation of liability and indemnity obligation of this agreement shall be binding notwithstanding any termination of this agreement.

Jurisdiction Except for actions, such as for enforcement of Mechanic's liens, which are required by statute to be brought in a specific venue, in the event that litigation is instituted under the terms of this agreement, the same is to be brought and tried in the judicial jurisdiction of the State of Michigan. Client waives the right to have the suit brought, or tried in, or removed to, any other State and in all cases this agreement shall be governed by Michigan law.

Assignment Neither party shall assign its rights, interests or obligations under the Project without the express written consent of the other party.

Entire Agreement: This Agreement contains the entire understanding between the parties. Client acknowledges that no representations, warranties, undertakings or promises have been made other than those contained in this Agreement. The terms of this agreement will prevail over any different or additional terms in Clients purchase order or other forms unless agreed in writing by ECS. Any modifications to this agreement shall be in writing and signed by an authorized representative of both parties. In the event any provision of this agreement is held invalid or unenforceable, the other provisions will remain in full force and effect, and binding upon the parties.

Severability: In the event that any provision of this Agreement shall be deemed invalid or unenforceable, the other provisions shall remain in full force and effect and binding upon the parties.

Survival All provisions of these terms that allocate responsibility or liability between the Client and ECS shall survive the completion or termination of services for the Project.

Third Party Claims Client will compensate ECS for services performed in defense of any third party claim unless the claim resulted from the negligent act, error or omission of ECS.

Waiver of Rights The failure of either party to enforce any provision of these terms and conditions shall not constitute a waiver of such provision nor diminish the right of either party to the remedies of such provision.