Michigan SHPO Architectural Properties Identification FormProperty Overview and Location



Street Address							
Oliger Addiess	213 North Ingalls Stree	et					
City/Township, State, Zip Code							
County	Washtenaw County						
Assessor's Parcel #	09-09-28-207-007						
Latitude/Longitude (to the 6th de	ecimal point) Lat:42.28	2833169 Long: -83.7440440					
Ownership Private		Public-State Public-Federal Multiple					
Property Type	(Ins	sert primary photograph below.)					
Building ⊠ select sub-type bel Commercial □	low Structure						
Residential 🖂	Object						
Industrial	,						
Other							
Architectural Information							
Construction Date 1896							
	n Anne						
Building Form Rectili							
	s-gable						
	alt shingle						
	oard siding						
	tone block						
	and vinyl						
	over-one, six-over-six,						
	nent, glass block						
Outbuildings Yes	No ⊠						
Number/Type:							
Eligibility							
Individually Criterion A	Criterion B	Criterion C Criterion D					
Eligible	Citterion B	Citterion C Citterion D					
Criteria Considerations:	a. □ b. □ c. □						
Component of Contributing t		Historic District					
_ · _ · ·		Name: Old Fourth					
I A HISTORIC CUSTRICT Y	to a dietrict						
a Historic district	to a district						
District	to a district [Ward					
District Not Eligible	to a district						
District Not Eligible Area(s) of Significance							
District Not Eligible Area(s) of Significance Period(s) of Significance	1824-1944	Ward					
District Not Eligible Area(s) of Significance Period(s) of Significance Integrity – Does the property po	1824-1944 ossess integrity in all or so	ome of the 7 aspects?					
District Not Eligible Area(s) of Significance Period(s) of Significance Integrity – Does the property po	1824-1944 bssess integrity in all or so Materials	ome of the 7 aspects? nship Setting Feeling Association					
District Not Eligible Area(s) of Significance Period(s) of Significance Integrity – Does the property portion Location Design Design Design Design Design Design Design Design Design Design Desi	1824-1944 ossess integrity in all or so	ome of the 7 aspects? nship Setting Feeling Association					
District Not Eligible □ Area(s) of Significance Period(s) of Significance Integrity – Does the property portion □ Location □ Design □	1824-1944 bssess integrity in all or so Materials	ome of the 7 aspects? nship Setting Feeling Association					
District Not Eligible Area(s) of Significance Period(s) of Significance Integrity – Does the property portion Location Design General Integrity: Historic Name	1824-1944 bssess integrity in all or so Materials	ome of the 7 aspects? nship Setting Feeling Association					
District Not Eligible Area(s) of Significance Period(s) of Significance Integrity – Does the property portion Location Design General Integrity: Historic Name	1824-1944 Dessess integrity in all or so Materials Workman Intact Altered	ome of the 7 aspects? nship Setting Feeling Association					
District Not Eligible Area(s) of Significance Period(s) of Significance Integrity – Does the property portion Design General Integrity: Historic Name Current/Common Name Historic/Original Owner	1824-1944 Dessess integrity in all or so Materials Workman Intact Altered	ome of the 7 aspects? nship Setting Feeling Association Date(s):					
District Not Eligible Area(s) of Significance Period(s) of Significance Integrity – Does the property portion Location Design General Integrity: Historic Name Current/Common Name Historic/Original Owner Historic Building Use	1824-1944 Dessess integrity in all or so Materials Workmar Intact Altered 213 North Ingalls Street Domestic/Single Dwelling	ome of the 7 aspects? nship Setting Association Date(s):					
District Not Eligible Area(s) of Significance Period(s) of Significance Integrity – Does the property portion Cocation Design General Integrity: Historic Name Current/Common Name Historic/Original Owner Historic Building Use Current Building Use	1824-1944 Dissess integrity in all or so Materials Workmar Intact Altered 213 North Ingalls Street	ome of the 7 aspects? nship Setting Association Date(s):					
District Not Eligible Area(s) of Significance Period(s) of Significance Integrity – Does the property portion Cocation Design General Integrity: Historic Name Current/Common Name Historic/Original Owner Historic Building Use Current Building Use Architect/Engineer/Designer	1824-1944 Dessess integrity in all or so Materials Workmar Intact Altered 213 North Ingalls Street Domestic/Single Dwelling	ome of the 7 aspects? nship Setting Feeling Association Date(s):					
District Not Eligible Area(s) of Significance Period(s) of Significance Integrity – Does the property portocation Design General Integrity: Historic Name Current/Common Name Historic/Original Owner Historic Building Use Current Building Use	1824-1944 Dessess integrity in all or so Materials Workmar Intact Altered 213 North Ingalls Street Domestic/Single Dwelling	ome of the 7 aspects? nship Setting Feeling Association Date(s):					
District Not Eligible Area(s) of Significance Period(s) of Significance Integrity – Does the property por Location Design General Integrity: Historic Name Current/Common Name Historic/Original Owner Historic Building Use Current Building Use Architect/Engineer/Designer Builder/Contractor	1824-1944 Dessess integrity in all or so Materials Workman Intact Materials Street 213 North Ingalls Street Domestic/Single Dwelling Domestic/Multiple Dwelling	ome of the 7 aspects? nship ☑ Setting ☑ Feeling ☑ Association ☑ ☐ Moved ☐ Date(s):					
District Not Eligible Area(s) of Significance Period(s) of Significance Integrity – Does the property portion Cocation Design General Integrity: Historic Name Current/Common Name Historic/Original Owner Historic Building Use Current Building Use Architect/Engineer/Designer	1824-1944 Dessess integrity in all or so Materials Workmar Intact Materials Street 213 North Ingalls Street Domestic/Single Dwelling Domestic/Multiple Dwelling	ome of the 7 aspects? nship Setting Association Date(s):					
District Not Eligible Area(s) of Significance Period(s) of Significance Integrity – Does the property por Location Design General Integrity: Historic Name Current/Common Name Historic/Original Owner Historic Building Use Current Building Use Architect/Engineer/Designer Builder/Contractor	1824-1944 Dessess integrity in all or so Materials Workman Intact Materials Street 213 North Ingalls Street Domestic/Single Dwelling Domestic/Multiple Dwelling	ome of the 7 aspects? nship ☑ Setting ☑ Feeling ☑ Association ☑ ☐ Moved ☐ Date(s):					
District Not Eligible Area(s) of Significance Period(s) of Significance Integrity – Does the property portocation Design General Integrity: Historic Name Current/Common Name Historic/Original Owner Historic Building Use Current Building Use Architect/Engineer/Designer Builder/Contractor Survey Date 11/14/2023	1824-1944 Dessess integrity in all or so Materials Workman Intact Materials Street 213 North Ingalls Street Domestic/Single Dwelling Domestic/Multiple Dwelling	ome of the 7 aspects? nship ☑ Setting ☑ Feeling ☑ Association ☑ ☐ Moved ☐ Date(s): □ ng					

Provide a detailed description of the property, including all character defining features and any accessory resources.

The two-and-a-half-story, Queen Anne-style duplex at 213-215 North Ingalls Street is located on the west side of the street between Catherine Street to the north and East Ann Street to the south. The building rests on a stone foundation and is clad in light gray weatherboard siding. A white band runs around the house just above the second-story windows. The dwelling is rectangular in form and has a front-gable roof with significant cross gables. The northern cross gable extends outward at the width of a single door, which provides for a secondary entrance to the building for the second dwelling unit. A brick chimney is located at the roof's peak behind the cross gables. The entrance to 213 North Ingalls is located at the south end of the front/east façade and contains a single-leaf slab door with three small, stepped windows. It is accessed via a modest concrete block entry porch under a shed roof supported by two narrow metal poles. The entrance to 215 North Ingalls is recessed from the front façade and contains a single-leaf door with an oval stained-glass window. It is sheltered by a hipped roof supported by turned wood posts. This porch also features a spindlework frieze. The front façade contains one-over-one, double-hung windows in both the first and second floors. A louvered vent is located near the roof peak and is surrounded by decorative wood shingles painted a brick red color. The north elevation contains single six-over-six, double-hung windows. The gable peak of the north cross gable contains a small, square, fixed window surrounded by decorative red wood shingles. The rear elevation contains first- and second-story doorways which are accessed by a porch. There are at least two single windows and a series of three windows in this elevation. The south elevation contains four single double-hung windows and a series of three double-hung windows. The window in the peak of the cross gable on this elevation is also surrounded by decorative red wood shingles.

History of the Resource

Provide information on previous owners, land use, construction and alteration dates in a narrative format. <u>This is required</u> for all intensive level surveys and designation and recommended for other identification efforts.

The house was built around 1896 for George Vandawarker, a clerk at a dry goods store, who lived there with his wife Dora, their daughter, and a servant. By 1908, the building was serving as a boarding house for the University of Michigan's Sigma Phi Epsilon fraternity. In 1920, Milton J. Vreeland, a machinist at American Broach and Machine Company, resided at 213 North Ingalls with his wife Flora D. Widow Jane B. Goodale owned 213 in 1930. Her daughter Sarah J., a student, lived with her. In 1940, George D. Shaw, a storeroom employee at the Michigan League, owned 213 with his wife Patricia A. They rented space to Lorraine Hebert, a nurse at Mercywood Sanitarium. In 1940, 215 North Ingalls was owned by Fern L. Sweeney, an assistant supervisor.

Statement of Significance/Recommendation of Eligibility

Provide a detailed explanation of the property's eligibility for the National Register, including an evaluation under at least one of the four criteria, discussion of the seven aspects of integrity, and recommendations about eligibility. <u>This is required for all properties</u>.

This house is recommended for inclusion as a contributing resource to National Register-eligible Old Fourth Ward Historic District under Criterion C due to its high degree of integrity in terms of location, design, setting, materials, workmanship, feeling, and association.

References

List references used to research and evaluate the individual property.

City of Ann Arbor

2024 Historic Preservation Archive - Historic Architecture Survey for North Ingalls Street.

Electronic document, https://www.a2gov.org/departments/planning/historic-

preservation/Pages/Archive-Lookup.aspx.

Mills, Glen V.

Glen V. Mills' Ann Arbor and Ypsilanti Directory (Ann Arbor, Michigan: Glen V. Mills, Publisher). https://aadl.org/directory-1896-aa_ypsi-glen_v_mills.

R. L. Polk & Co.

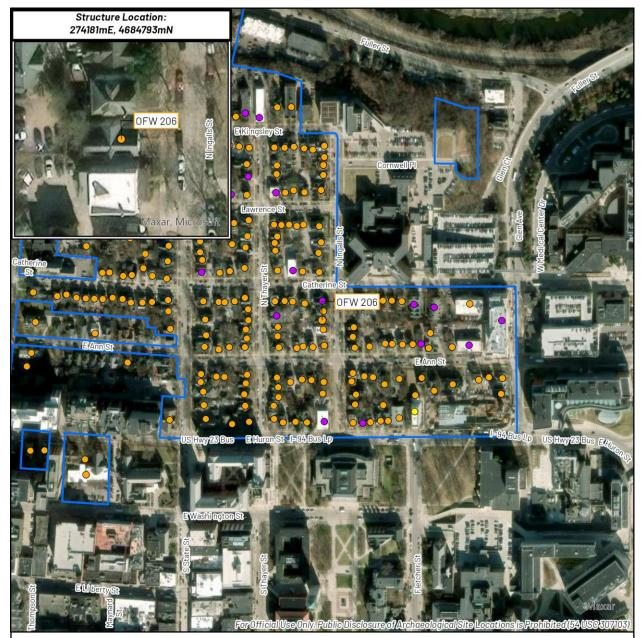
- 1920 R.L. Polk & Co.'s Ann Arbor, Ypsilanti and Washtenaw County Directory (Detroit, Michigan: R.L. Polk & Company, Publishers). https://aadl.org/directory-1920-aa_ypsi_washtenaw-polk.
- 1930 Polk's Ann Arbor City Directory Including Ypsilanti (Detroit, Michigan: R.L. Polk & Company, Publishers). https://aadl.org/directory-1930-aa_ypsi-polk.
- Polk's Ann Arbor City Directory Including Ypsilanti (Detroit, Michigan: R.L. Polk & Company, Publishers). https://aadl.org/directory-1940-aa_ypsi-polk.

Sanborn Map Company

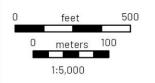
1908 Insurance Map from Ann Arbor, Washtenaw County, Michigan. New York, NY: Sanborn Map Company.

United States Census Bureau

1900 Twelfth Census of the United States: Schedule No. 1—Population. www.Ancestry.com.









Structure Location within Historic District



Project Location

USGS 7.5' Quadrangle:

Ann Arbor East (1983)

213 N Ingalls St City of Ann Arbor Washtenaw County, MI UTM Zone 17N, NAD 83



Old Fourth Ward Historic District

- Recommended Contributing to an Eligible District
- Recommended Individually Eligible/Eligible District
 - Recommended Non-
- contributing to an Eligible District

Michigan SHPO Architectural Properties Identification Form Property Overview and Location



					STATE HISTORIC PRESERVATION OFFICE				
Street Address		21	7 North Ingalls Stree	t					
City/Township, State, 2	Zip Code								
County	•	Washtenaw County							
Assessor's Parcel #		_	09-09-28-207-008						
Latitude/Longitude (to	the 6th de			335060	Long: -83.7440440				
	X			Public-State	Public-Federal Multiple				
Property Type				ert primary photogra					
Building Select sub	-type he	014	Structure	IDS/Webs					
Commercial	rype bei	OVV	Structure						
Residential 🛛		-	Object						
Industrial									
Other									
_		L							
Architectural Informat									
Construction Date	1910								
Architectural Style			oursquare						
Building Form	Rectil	inear							
Roof Form	Hip	. 14 . 1 .	1 .						
Roof Materials	Aspha								
Exterior Wall Materials			and shingle	T					
Farm dation Materials	siding		-1						
Foundation Materials Window Materials	Uncou		stone						
	Wood		Vor one one over one						
Window Type	casen		ver-one, one-over-one,						
Outbuildings	Yes		□ No ⊠						
Number/Type:	163								
Eligibility									
	erion A		Criterion B	Criterion C	Criterion D				
Eligible									
Criteria Considerations			a. <u> </u>] d. 🗌 e. 📗 f	. 🔲 g. 🔲				
	tributing 1	to a	Non-contributing	Historic District					
	ict 🖂		to a district	Name: Old Fourth					
District				Ward					
Not Eligible									
Area(s) of Significance		4004	4044						
Period(s) of Significant			-1944	mo of the 7 consets	2				
Integrity – Does the pr									
Location Design			Materials ☒ Workmanship ☒ Setting ☒ Feeling ☒ Association ☒ htact ☒ Altered ☐ Moved ☐ Date(s):						
Historic Name		Intact			ed Date(s):				
Current/Common Nam	10	217 1	North Ingolla Stroat						
Historic/Original Owne		Z1/ I	North Ingalls Street						
Historic Building Use		Dom	ectic/Single Dwelling						
Current Building Use			estic/Single Dwelling estic/Multiple Dwellin						
Architect/Engineer/Des		וווטם	estic/iviulupie Dwellin	19					
Builder/Contractor	signer								
Survey Date 11/14	/2023		Recorded By La	ura DeMatteo	Agency Report #				
23.10, 24.0 11/14/	_0_0			Domatio	i rigorioj riopolicii				

Provide a detailed description of the property, including all character defining features and any accessory resources.

The two-and-a-half-story, American Foursquare-style duplex at 217-219 North Ingalls Street is located on the west side of the street between Catherine Street to the north and East Ann Street to the south. The dwelling is clad in light blue-painted weatherboard on the first floor and light blue painted wood shake shingles on the second floor. It is rectangular in form, rests on a stone foundation, and has a hipped roof with hipped dormers on the north, east, and south roof slopes. An exterior brick chimney with a stone base rises along the south elevation. The dwelling has a full-width, single-story front porch that features a shallow hipped roof and balustrades with slender turned spindles. The porch roof is supported by four Tuscan columns. The off-center front entrance contains a single-leaf slab door. The front/east façade contains three single nine-over-one, double-hung windows as well as a tripartite window containing three, nine-over-one windows, the outer windows being narrower. The north elevation contains single nine-over-one windows and a casement window. A metal emergency egress staircase is located on this elevation. The south elevation contains five small, square windows, two single double-hung windows, and a pair of double-hung windows. It also features two side entrances, the one at ground level containing a half-light vinyl paneled door and one slightly higher containing a vinyl paneled door with a fanlight. The latter doorway is accessed via a concrete staircase with a metal railing. All three dormers contain paired windows.

History of the Resource

Provide information on previous owners, land use, construction and alteration dates in a narrative format. <u>This is required</u> for all intensive level surveys and designation and recommended for other identification efforts.

The earliest recorded occupants of the house were R. Bishop Canfield, an otolaryngology professor and practitioner and his wife Leila in 1910, who were renters. In 1913, Ray K. Holland, an electrical engineer at G.S. Williams and his wife Elexis lived there. Dr. Mack Marshall was listed at this address in 1920. In 1940, the house was owned by Elmer N. Durfee and his wife Kathryn K. They rented space to four university students.

Statement of Significance/Recommendation of Eligibility

Provide a detailed explanation of the property's eligibility for the National Register, including an evaluation under at least one of the four criteria, discussion of the seven aspects of integrity, and recommendations about eligibility. <u>This is required for all properties</u>.

This house is recommended for inclusion as a contributing resource to National Register-eligible Old Fourth Ward Historic District under Criterion C due to its high degree of integrity in terms of location, design, setting, materials, workmanship, feeling, and association.

References

List references used to research and evaluate the individual property.

City of Ann Arbor

2024 Historic Preservation Archive - Historic Architecture Survey for North Ingalls Street. Electronic document, https://www.a2gov.org/departments/planning/historic-preservation/Pages/Archive-Lookup.aspx.

R. L. Polk & Co.

- 1910 R. L. Polk & Co's. 1910, Ann Arbor, Ypsilanti and Washtenaw County Directory (Detroit, Michigan: R.L. Polk & Company, Publishers). https://aadl.org/directory-1910-aa_ypsi_washtenaw-polk.
- Ann Arbor, Ypsilanti and Washtenaw County Directory (Detroit, Michigan: R.L. Polk & Company, Publishers). https://aadl.org/directory-1913-aa_polk.

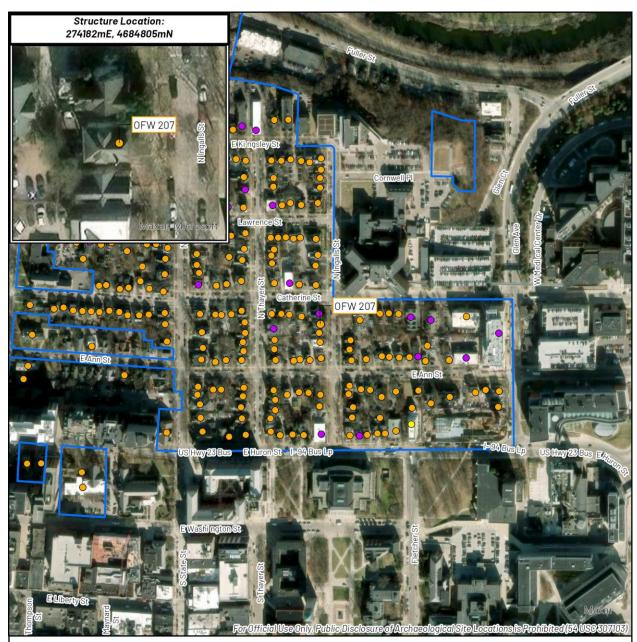
- 1920 R.L. Polk & Co.'s Ann Arbor, Ypsilanti and Washtenaw County Directory (Detroit, Michigan: R.L. Polk & Company, Publishers). https://aadl.org/directory-1920-aa_ypsi_washtenaw-polk.
- 1940 Polk's Ann Arbor City Directory Including Ypsilanti (Detroit, Michigan: R.L. Polk & Company, Publishers). https://aadl.org/directory-1940-aa_ypsi-polk.

Sanborn Map Company


- 1908 Insurance Map from Ann Arbor, Washtenaw County, Michigan. New York, NY: Sanborn Map Company.
- 1916 Insurance Map from Ann Arbor, Washtenaw County, Michigan. New York, NY: Sanborn Map Company.

United States Census Bureau

1910 Thirteenth Census of the United States: 1910—Population. www.Ancestry.com.









Structure Location within Historic District



Project Location

USGS 7.5' Quadrangle: Ann Arbor East (1983)

217 N Ingalls St

City of Ann Arbor Washtenaw County, MI UTM Zone 17N, NAD 83



Old Fourth Ward Historic District

- Recommended Contributing to an Eligible District
- Recommended Individually Eligible/Eligible District
 - Recommended Non-
- contributing to an Eligible District

Michigan SHPO Architectural Properties Identification Form Property Overview and Location



	PRESERVATION OFFICE
Street Address	220 North Ingalls Street
City/Township, State, Zip Code	
County	Washtenaw County
Assessor's Parcel #	09-09-28-213-014
Latitude/Longitude (to the 6th de	lecimal point) Lat:42.2831430 Long: -83.7423019
Ownership Private X	Public-Local Public-State Public-Federal Multiple
Property Type	(Insert primary photograph below.)
Building Select sub-type bel	elow Structure
Commercial	
Residential 🗵	Object
Industrial	
Other	
Architectural Information	
Construction Date 1929	
Architectural Style Tudor	r Revival
Building Form T-sha	ape
<u> </u>	s-gable
Roof Materials Slate	
	, cut stone
Foundation Materials Concr	
Window Materials Wood	
	over-four, diamond-
	bay, casement
Outbuildings Yes	□ No □
Number/Type:	
Eligibility	
Individually Criterion A Eligible	☐ Criterion B ☐ Criterion C ☐ Criterion D ☐
Criteria Considerations:	a.
Component of Contributing t	
a Historic district	to a district Name: Old Fourth
District	Ward
Not Eligible	
Area(s) of Significance	4004 4044
	1824-1944
	ossess integrity in all or some of the 7 aspects?
	Materials Workmanship Setting Feeling Association Association Materials Note: 1
<u> </u>	Intact ☑ Altered ☐ Moved ☑ Date(s): 1950
	Phi Rho Sigma Fraternity
	220 North Ingalls Street
Historic/Original Owner	
	Domestic/Multiple Dwelling
	Domestic/Multiple Dwelling
5 5	Myron Pugh
Builder/Contractor	
Survey Date 11/14/2023	Recorded By Holly Baker Agency Report #
·	
For SHPO Use Only SHPO	O Concurrence?: Y / N Date:
Form date: 6/25/2019	,

Provide a detailed description of the property, including all character defining features and any accessory resources.

The two-and-a-half-story, Tudor Revival-style fraternity house at 220 North Ingalls Street is located at the southeast corner of Catherine and North Ingalls Streets, It has an Liplan, a concrete foundation, cut stone walls. and a slate-clad cross-gable roof. The center of the north-south section of the roof is flat. A brick and stone chimney pierces this flat section near the south end of the building. The upper halves of the north cross-gable and east end of the south elevation are clad with half-timbered brick with wooden quatrefoil designs below the windows. The flattened-arch front entrance contains a single-leaf, wood panel door with a small window. On either side of the door is a group of three, four-over-four windows. A large, hipped-roof bay window with five diamondlight sashes each is located at either end of the first floor of the front façade. The second story contains four groups of four, four-over-four windows. The peak of the cross gable contains a diamond-light window. The front roof slope features three evenly-spaced shed dormers containing groups of three, four-over-four, double-hung windows. The first story of the south elevation contains a set of double-leaf doors and a group of three, four-overfour, double-hung windows. There are two pairs of four-over-four, double-hung windows in the second story. The western gable contains a single diamond-light window, and the eastern gable contains a pair of diamond-light windows. The rear/eastern portion of this elevation projects slightly beyond the front/western portion. There is a one-story, shed-roofed wing at the north end of the rear elevation which contains a rear entrance. Windows in this elevation are largely paired four-over-four, double-hung. There are two shed dormers on the rear roof slope, one appearing to contain two window bays and the other containing five window bays. The first story of the north elevation (the north side of the cross gable) contains two pairs of four-over-four, double-hung windows; the easternmost bay is largely covered over. The second story contains two pairs of the same type of windows with a slab door between. This door is accessed by a metal staircase. There are two shed dormers on the north roof slope, each containing a group of four, four-over-four, double-hung windows. The door and window bays in the stone sections are surrounded by brick.

History of the Resource

Provide information on previous owners, land use, construction and alteration dates in a narrative format. <u>This is required</u> for all intensive level surveys and designation and recommended for other identification efforts.

Phi Rho Sigma, a medical fraternity, was organized at the home of Roy Bishop Canfield in 1897. It has always been located near hospitals and other medical buildings of the university. The fraternity occupied various buildings on Cornwell and Huron Streets until it was able to purchase the Stevens property at the northeast corner of Catherine and Ingalls Streets. The fraternity moved into the building in 1911 after remodelling it. Enough money had been saved by 1929 to build a new house. The fraternity hired architect Myron E. Pugh to design their new home in the English Tudor style. In 1949, the directors of St. Joseph Mercy Hospital notified the fraternity that it desired the land for a hospital expansion. The chapter agreed to relocate. The following year, the house was lifted off its foundation and moved intact across Catherine Street to rest on a new foundation at 220 North Ingalls. In 1975, women began to be admitted to the formerly all-male fraternity, resulting in the transition from a medical fraternity to a medical society. The building continues to be occupied by the co-ed society.

Statement of Significance/Recommendation of Eligibility

Provide a detailed explanation of the property's eligibility for the National Register, including an evaluation under at least one of the four criteria, discussion of the seven aspects of integrity, and recommendations about eligibility. <u>This is required for all properties</u>.

This building is recommended for inclusion as a contributing resource to National Register-eligible Old Fourth Ward Historic District under Criterion C due to its high degree of integrity in terms of design, setting, materials, workmanship, feeling, and association.

References

List references used to research and evaluate the individual property.

Ann Arbor District Library

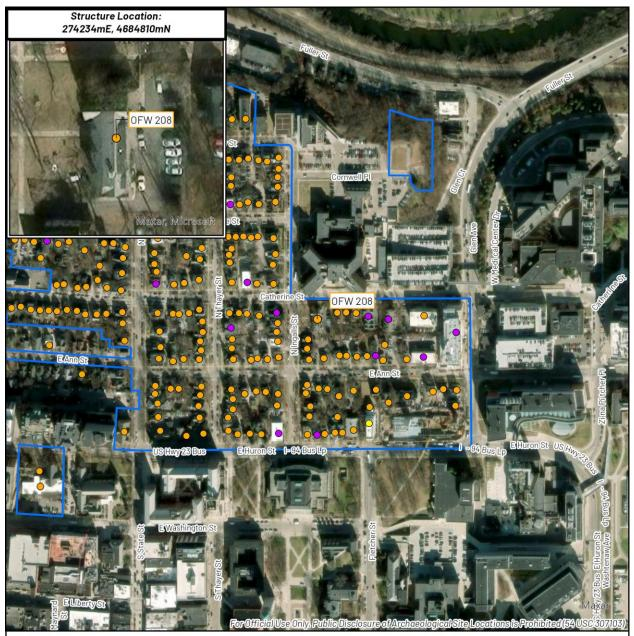
1992 "Phi Rho Sigma Fraternity, 1929." Electronic document, https://aadl.org/node/236253, accessed June 27, 2024.

City of Ann Arbor

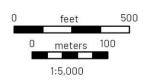
2024 Historic Preservation Archive - Historic Architecture Survey for North Ingalls Street.

Electronic document, https://www.a2gov.org/departments/planning/historic-

preservation/Pages/Archive-Lookup.aspx.









Structure Location within Historic District



Project Location

USGS 7.5' Quadrangle:

Ann Arbor East (1983)

220 N Ingalls St City of Ann Arbor Washtenaw County, MI UTM Zone 17N, NAD 83



Old Fourth Ward Historic District

- Recommended Contributing to an Eligible District
- Recommended Individually Eligible/Eligible District
 - Recommended Non-
- contributing to an Eligible District



Figure 1. Southwest corner of house, looking northeast

Michigan SHPO Architectural Properties Identification FormProperty Overview and Location



								PR	STATE HIS ESERVATIO	
Street Address			22	21 North Ingalls S	treet					
City/Township,	State, Zij	o Code		ty of Ann Arbor, I		gan, 48104				
County	,			ashtenaw County		,				
Assessor's Par	cel#			0-09-28-207-009						
Latitude/Longit		e 6 th c			2.283	31520	Lone	g: -83.742	1860	
	rivate 🗵			ublic-Local		ublic-State		lic-Federa		Multiple
Property Type			•		(Inse	rt primary photogra	aph be	elow.)		
Building Se Commercia Residential	al 🗌	ype be	elow	low Structure Object Object						
Industrial [Other [40.5				
Architectural In	formatio	n			1			ONE	WAY	A REPORT OF THE PROPERTY OF TH
Construction Da	ate	1898								UI 3
Architectural St			n Anı	ne				In succession of the last of t		
Building Form	, -	Irreg								
Roof Form			s-gab	le						
Roof Materials			alt sh							
Exterior Wall M	laterials	Vinyl	, boar	d and batten, bed siding				The second second		
Foundation Ma	terials		tone l							
Window Materia			, woo							
Window Type		One-	over-	one, two-over-one						
0 4 11 11			<u>gonal,</u>	fixed, glass block	K					
Outbuildings		Yes	Ш	□ No ⊠						
Number/Ty	pe:									
Eligibility							1	_	_	
Individually Eligible	Criteri	on A		Criterion B		Criterion C	Crite	rion D		
Criteria Conside	erations:			a. 🗌 b. 🗌	с. 🗌	d. 🗌 e. 🗌 f	: <u> </u>	g. 🗌		
Component of a Historic	Contri		to a	Non-contributir to a district ⊠	ng	Historic District Name: Old Fourth	1			
District	0.104.10			10 0 0 0 0 0 0 0		Ward				
Not Eligible 🗵										
Area(s) of Sign	ificance									
Period(s) of Sig)	1824	l-1944						
					r son	ne of the 7 aspects	?			
Location 🖂	Design			erials Work				Feeling	Ass	ociation
General Integri		_	Intac		ered 🛭		ed 🔲		Date(s):	
Historic Name	-			lorth Ingalls prior					. , ,	
Current/Commo	on Name			North Ingalls Stre						
Historic/Origina				<u> </u>						
Historic Buildin			Dom	estic/Single Dwe	lling					
Current Buildin				merce/Trade/Pro		onal				
Architect/Engin		ner								
Builder/Contract										
Survey Date	11/14/2	023		Recorded By	Lau	ra DeMatteo		Agency	Report #	

For SHPO Use Only SHPO Concurrence?: Y/N Date:

Form date: 6/25/2019

Provide a detailed description of the property, including all character defining features and any accessory resources.

221 North Ingalls is a significantly-altered, two-and-a-half-story, Queen Anne-style house located at the southwest corner of North Ingalls and Catherine Streets. The building rests on a cut stone block foundation, is clad in light blue vinyl siding, and has a side-gable roof bisected by a large front-facing gable with a sweeping curve. There is also a rear gable with a hipped roof that is perpendicular to and intersects the side-gable roof of the dwelling's central block. There is a brick chimney extending from the peak of this rear gable. The roof is clad in asphalt shingles. While the building historically had a one-story, frame porch that wrapped around its northeastern corner, there are now two entrances. The entrance located in the east façade provides access to the dentist's office and is sheltered by a steeply sloping eave of the gable that faces North Ingalls Street. A frame lattice decorates the upper section of the entryway. The entrance within the north façade leads to the residential unit within the building and is located beneath a front-gabled lattice structure. A small octagonal window is located to the left of the residential entrance. All other first floor windows are one-over-one, double-hung sash. There is a mixture of window designs in the second floor, including two-over-one, double-hung sash; one-over-one, double-hung sash; square windows; and a slender 16-light fixed window. While a garage was historically located in the rear (western) section of the building, this has since been converted for use by the dentist's office and features a second-floor wooden deck topped by a trellis similar in design to the one that leads to the north façade's residential entrance.

History of the Resource

Provide information on previous owners, land use, construction and alteration dates in a narrative format. This is required for all intensive level surveys and designation and recommended for other identification efforts.

The earliest recorded inhabitant of the dwelling was T.D. Parks, who lived there as early as 1898. By 1910, the property was owned and inhabited by Horatio N. Chute, a high school physics teacher, and his wife Lucretia. He continued to be associated with this address in 1920. The house was described as vacant in 1930. In 1940, the house was occupied by nurse Harriette Simon, nurse Johanna Hirwas, Dorothy Kingston, a staff nurse at St. Joseph's Mercy Hospital, Lucille R. Kuhl, operator at the Co-ed Beauty Shop, and Roy G. Suddarth, assistant engineer at the university, and his wife Marjorie N. It currently functions as a mixed-use building with a dentist's office on the first floor and a residential unit on the upper floor.

Statement of Significance/Recommendation of Eligibility

Provide a detailed explanation of the property's eligibility for the National Register, including an evaluation under at least one of the four criteria, discussion of the seven aspects of integrity, and recommendations about eligibility. This is required for all properties.

Due to significant alterations, the house lacks integrity and is not recommended for inclusion as a contributing resource to the National Register-eligible Old Fourth Ward Historic District.

References

List references used to research and evaluate the individual property.

City of Ann Arbor

Historic Preservation Archive - Historic Architecture Survey for North Ingalls Street. Electronic document, https://www.a2gov.org/departments/planning/historic-

preservation/Pages/Archive-Lookup.aspx.

Mills, Glen V.

1897 Glen V. Mills Ann Arbor and Ypsilanti Directory (Ann Arbor, Michigan: Glen

V. Mills, Publisher). https://aadl.org/directory-1897-aa_ypsi-glen_v_mills.

1898 Glen V. Mills' Ann Arbor City Directory (Ann Arbor, Michigan: Glen V. Mills, Publisher). https://aadl.org/directory-1898-aa-glen_v_mills.

R. L. Polk & Co.

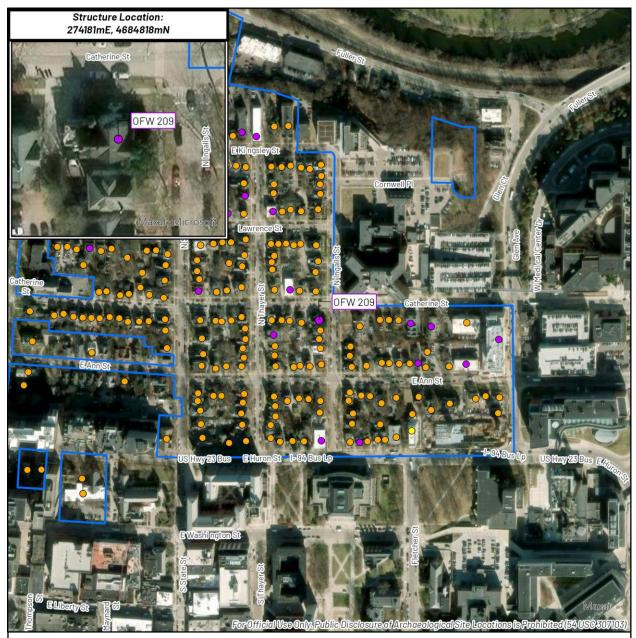
- 1920 R.L. Polk & Co.'s Ann Arbor, Ypsilanti and Washtenaw County Directory (Detroit, Michigan: R.L. Polk & Company, Publishers). https://aadl.org/directory-1920-aa_ypsi_washtenaw-polk.
- 1930 Polk's Ann Arbor City Directory Including Ypsilanti (Detroit, Michigan: R.L. Polk & Company, Publishers). https://aadl.org/directory-1930-aa_ypsi-polk.
- Polk's Ann Arbor City Directory Including Ypsilanti (Detroit, Michigan: R.L. Polk & Company, Publishers). https://aadl.org/directory-1940-aa_ypsi-polk.

Sanborn Map Company

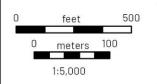
- 1908 Insurance Map from Ann Arbor, Washtenaw County, Michigan. New York, NY: Sanborn Map Company.
- 1916 Insurance Map from Ann Arbor, Washtenaw County, Michigan. New York, NY: Sanborn Map Company.

United States Census Bureau

1910 Thirteenth Census of the United States: 1910—Population. www.Ancestry.com.









Structure Location within Historic District



Project Location

USGS 7.5' Quadrangle: Ann Arbor East (1983)

221 N Ingalls St

221 N Ingalls St City of Ann Arbor Washtenaw County, MI UTM Zone 17N, NAD 83



Old Fourth Ward Historic District

- Recommended Contributing to an Eligible District
- Recommended Individually Eligible/Eligible District
 - Recommended Non-
- contributing to an Eligible District

Michigan SHPO Architectural Properties Identification Form Property Overview and Location



					PRESERVATION OFFICE
Street Address	-		1 North Ingalls Street		
City/Township, Sta	ate, Zip Cod		ty of Ann Arbor, Michi	gan, 48104	
County			ashtenaw County		
Assessor's Parcel			9-09-28-204-007		
Latitude/Longitude					Long: -83.7419629
Ownership Priva	ate 🛚	Pι	ublic-Local 🗌 P	ublic-State	Public-Federal Multiple
Property Type			(Inse	ert primary photogra	aph below.)
Building Select sub-type below Commercial Residential Industrial Cother Commercial Cother Control Select Sub-type below			Structure Object		
Architectural Infor	mation				
Construction Date	1896	3			
Architectural Style	Late	Victor	ian Eclectic		
Building Form	L-sh	ape			
Roof Form		s-gab	le		
Roof Materials	Aspl	nalt sh	ingle		
Exterior Wall Mate		l sidin			W.
Foundation Materi	als Cut		block, uncoursed	A STATE OF THE PARTY OF THE PAR	
Window Materials	Viny	l, woo	d, and metal		
Window Type	One	-over-	one, fixed, awning		
Outbuildings	Yes		No 🛛		
Number/Type:					
Eligibility					
Individually Eligible	Criterion A		Criterion B	Criterion C	Criterion D
Criteria Considera	tions:		a.	d. 🗌 e. 🔲 f	f g
	Contributing	to a	Non-contributing	Historic District	
	district 🖂		to a district	Name: Old Fourth Ward	1
Not Eligible					
Area(s) of Significa	ance				
Period(s) of Significant		1824	l-1944		
			ss integrity in all or sor	me of the 7 aspects	?
	esign 🛛		erials Workman		
General Integrity:	coigii 🖂	Intac			red Date(s):
Historic Name			- I / ittored [1010	<u> </u>
Current/Common	Name	301	North Ingalls Street		
Historic/Original O		- 501	. total ingalio olioot		
Historic Building U		Dom	estic/Single Dwelling		
Current Building U			estic/Multiple Dwelling	n	
Architect/Engineer		2011	iosto, matupio Dwollin	a	
Builder/Contractor					
		I			
Survey Date 11	1/14/2023		Recorded By Lau	ıra DeMatteo	Agency Report #
	. = : = :				1 9: -7 ··

Provide a detailed description of the property, including all character defining features and any accessory resources.

The two-and-a-half-story, Late Victorian Eclectic-style multi-family dwelling at 301 North Ingalls Street is located at the northwest corner of Catherine and North Ingalls Streets. It is irregular in form, rests on a stone foundation, is clad in tan vinyl siding, has an off-center front entrance, and is covered by a side-gable roof bisected by a large, slightly offset, perpendicular rear gable. The eastern end of the rear cross gable crosses over the roof ridge of the front, side-gable section giving the appearance of a triangular dormer. The roof is clad in asphalt shingles. A brick chimney is located near the peak of the northern slope of the rear roof. The dwelling has a one-story, partial-width front porch with a shed roof supported by three square wooden posts. The front/east façade contains a one-overone, double-hung sash window to the right of the entrance, two "cottage" windows with large lower panes and decorative transoms above (one each in the first and second floors), and a small, rectangular window in the second floor and within the front-gable "dormer." Some of the windows are flanked by ornamental louvered shutters. The north elevation contains single one-over-one, double-hung sash windows in the first and second stories, and there are two small, single-pane, rectangular windows within the pedimented gable peak. The rear elevation contains single one-over-one windows, as well as a first-story entrance. The south elevation contains single and triple one-over-one windows in the first and second stories and two small, single-pane, rectangular windows within the pedimented gable peak.

History of the Resource

Provide information on previous owners, land use, construction and alteration dates in a narrative format. <u>This is required</u> for all intensive level surveys and designation and recommended for other identification efforts.

As of the 1900 census, the house was rented by Jabez Montgomery, an instructor in botany, chemistry, and astronomy, who lived in the dwelling with his wife E. Lucy, their son, and a lodger. The Montgomery family lived in the house until 1911. In 1920, dentist Fred W. Dodsley resided in this house with his wife Grace L. Henry B. Dodsley, likely their son, and his wife Katie also lived there. The house was owned by Walter K. Winters, who worked in a university lab, and his wife Phila in 1930. Student, and likely their son, Lawrence R. Winters lived with them. Widow Fanny A. Johnson rented part of the house. Winters, now a janitor at the university, still owned the house in 1940. He lived there with Ellen M. Winters. They rented part of the house to two university students.

Statement of Significance/Recommendation of Eligibility

Provide a detailed explanation of the property's eligibility for the National Register, including an evaluation under at least one of the four criteria, discussion of the seven aspects of integrity, and recommendations about eligibility. <u>This is required for all properties</u>.

This house is recommended for inclusion as a contributing resource to National Register-eligible Old Fourth Ward Historic District under Criterion C due to its high degree of integrity in terms of location, design, workmanship, feeling, and association.

References

List references used to research and evaluate the individual property.

Ancestry

1911 Polk's Ann Arbor, Ypsilanti and Washtenaw County Directory (Detroit, Michigan: R.L. Polk & Company, Publishers). Ancestry.com.

City of Ann Arbor

2024 Historic Preservation Archive - Historic Architecture Survey for North Ingalls Street.

Electronic document, https://www.a2gov.org/departments/planning/historic-

preservation/Pages/Archive-Lookup.aspx.

Mills, Glen V.

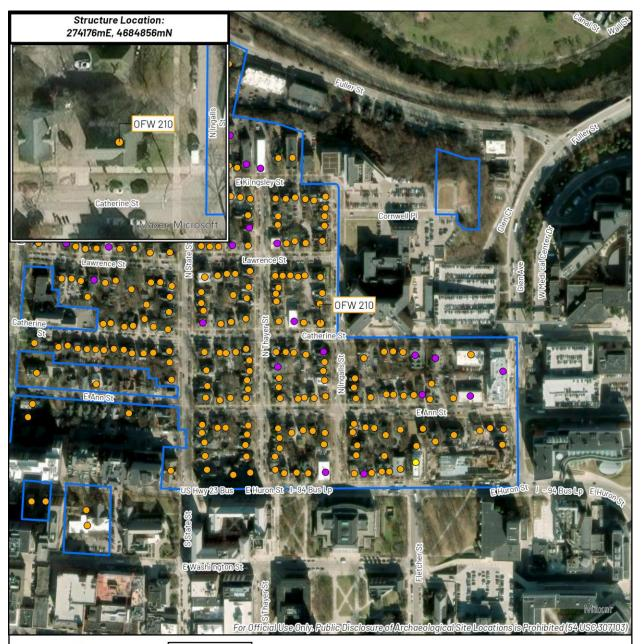
- 1895 Glen V. Mills' Ann Arbor and Ypsilanti City Directory (Ann Arbor, Michigan: Glen V. Mills, Publisher). https://aadl.org/directory-1895-aa_ypsi-glen_v_mills.
- 1896 Glen V. Mills' Ann Arbor and Ypsilanti Directory (Ann Arbor, Michigan: Glen V. Mills, Publisher). https://aadl.org/directory-1896-aa_ypsi-glen_v_mills.

R. L. Polk & Co.

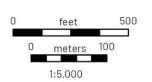
- 1920 R.L. Polk & Co.'s Ann Arbor, Ypsilanti and Washtenaw County Directory (Detroit, Michigan: R.L. Polk & Company, Publishers). https://aadl.org/directory-1920-aa_ypsi_washtenaw-polk.
- Polk's Ann Arbor City Directory Including Ypsilanti (Detroit, Michigan: R.L. Polk & Company, Publishers). https://aadl.org/directory-1930-aa_ypsi-polk.
- 1940 Polk's Ann Arbor City Directory Including Ypsilanti (Detroit, Michigan: R.L. Polk & Company, Publishers). https://aadl.org/directory-1940-aa_ypsi-polk.

Sanborn Map Company

1908 Insurance Map from Ann Arbor, Washtenaw County, Michigan. New York, NY: Sanborn Map Company.









Structure Location within Historic District



Project Location

USGS 7.5' Quadrangle:

Ann Arbor East (1983)

301 N Ingalls St City of Ann Arbor Washtenaw County, MI UTM Zone 17N, NAD 83



Old Fourth Ward Historic District

- Recommended Contributing to an Eligible District
- Recommended Individually Eligible/Eligible District
 - Recommended Non-
- contributing to an Eligible District

Michigan SHPO Architectural Properties Identification Form Property Overview and Location



	PRESERVATION OFFICE						
Street Address	309 North Ingalls Street						
City/Township, State, Zip Code	e City of Ann Arbor, Michigan, 48104						
County	Washtenaw County						
Assessor's Parcel # 09-09-28-204-015							
Latitude/Longitude (to the 6th d							
Ownership Private 🛛	Public-Local Public-State Public-Federal Multiple						
Property Type	(Insert primary photograph below.)						
Building select sub-type be Commercial Residential Industrial Other	elow Structure Object Object						
Architectural Information							
Construction Date ca. 18	895						
	rican Foursquare						
,	ilinear						
Roof Form Hip							
	nalt shingle						
	board siding						
	pursed stone						
	l, wood						
	-over-one, fixed						
Outbuildings Yes	No						
Number/Type: 1-Ga							
Eligibility							
Individually Criterion A	Criterion B Criterion C Criterion D						
Eligible							
Criteria Considerations:	a b c d e f g						
Component of Contributing							
a Historic district	to a district Name: Old Fourth						
District	Ward						
Not Eligible							
Area(s) of Significance							
Period(s) of Significance	1824-1944						
	possess integrity in all or some of the 7 aspects?						
Location 🛛 Design 🖾	Materials ☑ Workmanship ☑ Setting □ Feeling ☑ Association ☑						
General Integrity:	Intact ⊠ Altered □ Moved □ Date(s):						
Historic Name	19 Ingalls Street North						
Current/Common Name	309 North Ingalls Street						
Historic/Original Owner							
Historic Building Use	Domestic/Single Dwelling						
Current Building Use	Domestic/Multiple Dwelling						
Architect/Engineer/Designer	1 - 3						
Builder/Contractor							
Survey Date 11/15/2023							
Survey Date 11/13/2023	Recorded By C. Gasparek Agency Report #						

Date:

SHPO Concurrence?: Y / N

Provide a detailed description of the property, including all character defining features and any accessory resources.

The two-and-a-half-story, American Foursquare-style multi-family dwelling at 309 North Ingalls Street is located on the west side of the street between Lawrence Street to the north and Catherine Street to the south. It has a rectangular plan, rests on a stone foundation with a basement, and is covered by a hipped roof clad with asphalt shingles. The building is clad in horizontal wood clapboard siding. There is a large, shallow, hipped-roof cross gable at the west end of the north elevation and a one-story, hipped-roof bay window on the south elevation. A large hipped dormer is located on the front and rear roof slopes, and two small hipped dormers are located on the south roof slope. An interior brick chimney is located on the south roof slope towards the rear of the building. The building features a full-width, one-story front porch with Tuscan columns and turned balusters. The off-center front entrance contains a single-leaf wood panel door. The roof of the porch has been converted to a second-story patio with a contemporary metal railing and a single-leaf, multi-light entry door. A secondary egress is located in the first floor of the north elevation. There is a second-story porch on the rear elevation. Windows in the building are primarily single one-over-one, single-hung vinyls, with additional single-light fixed windows, and a group of three windows adjacent to the front entrance.

A one-story, two-bay garage with a flat or shed roof is located behind the dwelling at the rear of the lot. It is clad in wood siding.

History of the Resource

Provide information on previous owners, land use, construction and alteration dates in a narrative format. <u>This is required</u> for all intensive level surveys and designation and recommended for other identification efforts.

This building first appeared on the 1908 Sanborn map with a smaller footprint than what is extant today. A rear two-story building is also visible in the 1908 map in the same location of the existing one-story garage. By 1916, the building had roughly the same footprint. The 1916 map also indicates that the rear building was a two-story garage. The building and its garage appear unchanged on the 1925 Sanborn. The building first appeared in the 1895 directory under the address 19 Ingalls Street North. Ann W. Pack and Sarah Vosmus, both widows, resided in the building. By 1900, the address had been changed to 309 North Ingalls Street. Mrs. Pack resided at the house until her death in 1916. By 1917, Charles J. Kintner, a patent attorney, and his wife Viola resided there. Charles lived in the building until his death in 1921. Viola continued to reside in the building until her death in 1930. By 1945, John M. Jenkins, his wife Helen, and a roomer, Mrs. Anne Coller, were living there. In 1960, Alex M. Waldron, a physician, and his wife Jane were living in the house. The Waldron's were still living at the property in 1975.

The current garage was constructed between 1925 and 1947.

Statement of Significance/Recommendation of Eligibility

Provide a detailed explanation of the property's eligibility for the National Register, including an evaluation under at least one of the four criteria, discussion of the seven aspects of integrity, and recommendations about eligibility. <u>This is required for all properties</u>.

This house is recommended for inclusion as a contributing resource to National Register-eligible Old Fourth Ward Historic District under Criterion C due to its high degree of integrity in terms of location, design, materials, workmanship, feeling, and association.

The garage is recommended for inclusion as a contributing resource to National Register-eligible Old Fourth Ward Historic District under Criterion C due to its integrity of location, design, materials, workmanship, setting, feeling, and association.

References

List references used to research and evaluate the individual property.

City of Ann Arbor

2024 Historic Preservation Archive - Historic Architecture Survey for North Ingalls Street. Electronic document, https://www.a2gov.org/departments/planning/historic-preservation/Pages/Archive-Lookup.aspx.

Mills, Glen V.

- Glen V. Mills' Ann Arbor and Ypsilanti City Directory (Ann Arbor, Michigan: Glen V. Mills, Publisher). https://aadl.org/directory-1895-aa_ypsi-glen_v_mills.
- 1900 Glen V. Mills' Ann Arbor City Directory (Ann Arbor, Michigan: Glen V. Mills, Publisher). https://aadl.org/directory-1900-aa-glen v mills.

NETROnline

2024 Historic Aerial from 1955. Electronic document, https://www.historicaerials.com/viewer, accessed June 28, 2024.

R. L. Polk & Co.

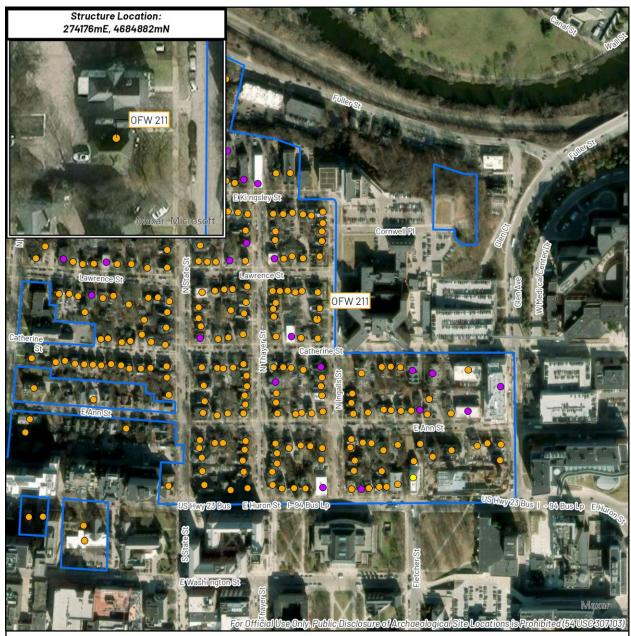
- 1915 Polk's Ann Arbor City Directory (Detroit, Michigan: R.L. Polk & Company, Publishers). https://aadl.org/directory-1915-aa_polk.
- 1917 Polk's Ann Arbor City Directory (Detroit, Michigan: R.L. Polk & Company, Publishers). https://aadl.org/directory-1917-aa_polk.
- Polk's Ann Arbor City Directory Including Ypsilanti (Detroit, Michigan: R.L. Polk & Company, Publishers). https://aadl.org/directory-1930-aa_ypsi-polk.
- Polk's Ann Arbor City Directory (Detroit, Michigan: R.L. Polk & Company, Publishers). https://aadl.org/directory-1945-aa-polk.
- 1960 Polk's Ann Arbor City Directory (Detroit, Michigan: R.L. Polk & Company, Publishers). https://aadl.org/directory-1960-aa-polk.
- 1975 Ann Arbor City Directory (Detroit, Michigan: R.L. Polk & Company, Publishers). https://aadl.org/directory-1975-aa-polk.

Sanborn Map Company

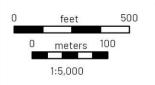
- 1899 Insurance Map from Ann Arbor, Washtenaw County, Michigan. New York, NY: Sanborn Map Company.
- 1908 Insurance Map from Ann Arbor, Washtenaw County, Michigan. New York, NY: Sanborn Map Company.
- 1916 Insurance Map from Ann Arbor, Washtenaw County, Michigan. New York, NY: Sanborn Map Company.
- 1925 Insurance Map from Ann Arbor, Washtenaw County, Michigan. New York, NY: Sanborn Map Company.

United States Census Bureau

- 1920 Fourteenth Census of the United States: 1920 Population Schedule. www.Ancestry.com.
- 1930 Fifteenth Census of the United States: 1930 Population Schedule. www.Ancestry.com.
- 1940 Sixteenth Census of the United States: 1940 Population Schedule. www.Ancestry.com.
- 1950 1950 Census of Population and Housing. www.Ancestry.com.









Structure Location within Historic District



Project Location

USGS 7.5' Quadrangle:

Ann Arbor East (1983)

309 N Ingalls St City of Ann Arbor Washtenaw County, MI UTM Zone 17N, NAD 83



Old Fourth Ward Historic District

- Recommended Contributing to an Eligible District
- Recommended Individually Eligible/Eligible District
 - Recommended Non-
- contributing to an Eligible District



Figure 1. Garage located to the rear/west of the house, looking southwest

Michigan SHPO Architectural Properties Identification Form Property Overview and Location



														SERVATI	ON OFFICE
Street Address			31	1 Nort	h Ingall	s Stree	et								
City/Township, State, Zip Code City of Ann Arbor, Mich							4810)4							
County Washtenaw County															
Assessor's Parcel # 09-09-28-204-008															
Latitude/Longitud	de (to th	e 6 th d	ecima	al point	t) La	at:42.2	83213	30			Lor	ng: -8	3.7416	439	
Ownership Priv	vate 🗵]	Pι	ıblic-Lo	ocal [Public	c-Stat	ie 🗌		Pul	olic-F	ederal		Multiple
Property Type						(Ins	sert pi	rimar	y phoi	togra	ph b	elow.,)		
Building 🛭 sele Commercial		ype be	low	Struct	ture [
Residential			-	Objec	+ 🗆										
Industrial	_			Objec	и 🗀										
Other	J														
Architectural Info	ormatio	n						X X .			1				
Construction Dat		ca. 19	900				N. Carlotte								114
Architectural Sty			Victor	ian				F.V.							
Building Form	-	Irregu							T q				154		
Roof Form			s-gabl	е											
Roof Materials			alt shi											ų ilių ir ili	The state of the
Exterior Wall Ma	terials		siding												
Foundation Mate	rials		tone b											-	
Window Material		Wood												120	
Window Type	_			ne, si	x-over-c	one,									
1				er-one, box, fixed with											
		trans													
Outbuildings		Yes			No 🛚										
Number/Typ	e:														
Eligibility															
Individually Eligible	Criteri	on A		Crite	rion B		Cri	terior	n C		Crite	erion	D [
Criteria Consider	rations.			а. Г] b. Г	7 c. [а	П	е. Г	☐ f	П	g. [1		
Component of	Contri	hutina	to a		-contrib				Distri		<u>. L </u>	9. ∟			
a Historic	district		.o u	to a district					Old Fo						
District							Wa								
Not Eligible															
Area(s) of Signifi															
Period(s) of Sign				-1944											
Integrity – Does		erty p									?				
	Design		Mate	rials		orkma				ting		Fee			sociation
General Integrity	:		Intact			Altered				Mov	ed 🗌			Date(s):	
Historic Name					ngalls S		befor	e 192	20)						
Current/Commor			311 I	North I	ngalls S	Street									
Historic/Original															
Historic Building					Single D										
					/lultiple	Dwellir	ng								
Architect/Engine															
Builder/Contracto	or														
Survey Date	11/15/2	023		Reco	rded By	' M	eredit	h Mc	Culley	/		Ag	ency R	Report #	

Provide a detailed description of the property, including all character defining features and any accessory resources.

Located on the west side of North Ingalls Street between Lawrence Street to the north and Catherine Street to the south, the two-and-a-half-story, Late Victorian-style house at 311 North Ingalls Street rests on a stone foundation, is clad in vinyl siding, has an off-center front entrance, and is covered by an asphalt-clad cross-gable roof. The roof at the front of the house is front-gable, while it is hipped at the rear. Within the front gable is a shallow projection containing a pair of Victorian-style, 16-over-one windows. Pedimented cross-gables project from the north and south elevations. The corners of the first story of the north cross-gable are canted. An exterior brick chimney rises along the north elevation, and an interior brick chimney pierces the north roof slope. A two-story, flat-roofed, partial-width front porch with square columns has replaced the original one-story porch. Windows are paired, six-over-one, double-hung, wood sash and single, one-over-one, double-hung, wood sash. A shallow bay window projects from the south elevation of the cross-gable. There is a two-story, flat-roofed addition on the rear elevation.

History of the Resource

Provide information on previous owners, land use, construction and alteration dates in a narrative format. <u>This is required</u> for all intensive level surveys and designation and recommended for other identification efforts.

This house was built around 1900. That year, the house was rented by night watchman A. Quinten Turner, his wife Etta, and their two daughters. By 1908, Walter H. Jackson was residing in the house. Kenneth Tuttle, his wife Lulia, their son, and his aunt rented the house in 1910. In 1920, the house was owned by a Morton T. Cushen (a U.S. Government purchase department supervisor), who lived there with his wife Anna R. Shanessy, their two sons, and a roomer. The house continued to be owned by Martin T. Shanesey, a railroad inspector, in 1930; he lived there with his son and a servant. The latter spelling of the owner's name is likely more accurate, as it would match his wife's last name in the 1920 census. In 1940, the house was rented by Cicely Maynard, his daughter, and a lodger, and also by Julius C. Palmer, a university engineering professor, and his wife Sarah G.

The original front porch was replaced after 1916. Between 1916 and 1925, a garage was constructed to the rear of the house. It is no longer extant.

Statement of Significance/Recommendation of Eligibility

Provide a detailed explanation of the property's eligibility for the National Register, including an evaluation under at least one of the four criteria, discussion of the seven aspects of integrity, and recommendations about eligibility. <u>This is required for all properties</u>.

This house is recommended for inclusion as a contributing resource to National Register-eligible Old Fourth Ward Historic District under Criterion C due to its integrity of location.

References

List references used to research and evaluate the individual property.

R. L. Polk & Co.

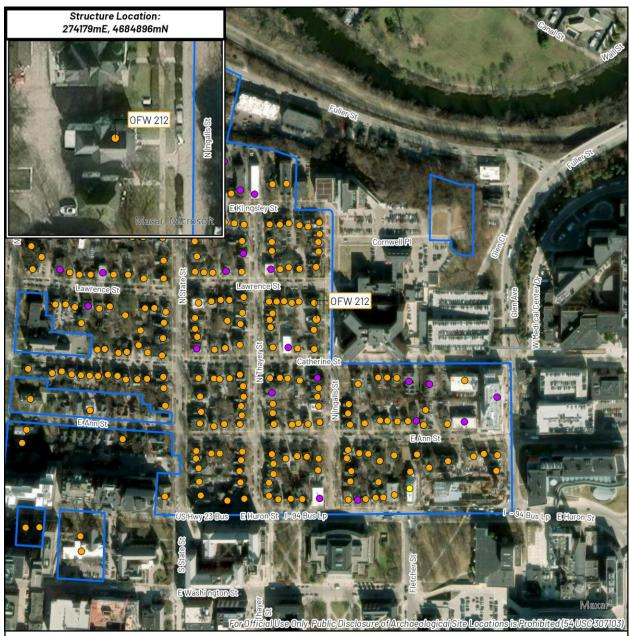
1908 R. L. Polk & Co.'s Directory of Ann Arbor, Ypsilanti and Washtenaw County (Detroit, Michigan: R.L. Polk & Company, Publishers). https://aadl.org/directory-1908-aa ypsi washtenaw-polk.

Sanborn Map Company


1899 Insurance Map from Ann Arbor, Washtenaw County, Michigan. New York, NY: Sanborn Map Company.

1908 Insurance Map from Ann Arbor, Washtenaw County, Michigan. New York, NY: Sanborn Map

	Company.
United Stat 1900	tes Census Bureau Twelfth Census of the United States: Schedule No. 1—Population. www.Ancestry.com.
1910	Thirteenth Census of the United States: 1910—Population. www.Ancestry.com.
1920	Fourteenth Census of the United States: 1920 Population Schedule. www.Ancestry.com.
1930	Fifteenth Census of the United States: 1930 Population Schedule. www.Ancestry.com.
1940	Sixteenth Census of the United States: 1940 Population Schedule. www.Ancestry.com.









Structure Location within Historic District



Project Location

USGS 7.5' Quadrangle: Ann Arbor East (1983)

311 N Ingalls St

311 N Ingalls St City of Ann Arbor Washtenaw County, MI UTM Zone 17N, NAD 83



Old Fourth Ward Historic District

- Recommended Contributing to an Eligible District
- Recommended Individually Eligible/Eligible District
- Recommended Non-
- contributing to an Eligible District

Michigan SHPO Architectural Properties Identification Form Property Overview and Location



			STATE HISTORIC PRESERVATION OFFICE
Street Address	321 North Ingalls Str	eet	
City/Township, State, Zip Cod			
County	Washtenaw County	- <u>J</u> .,	
Assessor's Parcel #	09-09-28-204-009		
Latitude/Longitude (to the 6 th		2833869	Long: -83.741619
Ownership Private	Public-Local	Public-State	Public-Federal Multiple
Property Type		nsert primary photogra	
			pir 5010 w.)
Building Select sub-type b	pelow Structure		
Commercial _			
Residential 🖂	Object 🗌		
Industrial ☐ Other ☐			
Architectural Information			988
Construction Date 188	9		
Architectural Style Que	een Anne		
Building Form Irre	gular		
	ss-gable		
	halt shingle		
Exterior Wall Materials Brid		THE REAL PROPERTY.	
Foundation Materials Cut	stone block		
Window Materials Met	al and wood		/_
Window Type One	e-over-one, fixed with		
	som, leaded-glass, six-		
ligh	t, casement, round and		
seg	mental arch		
Outbuildings Yes	i □ No ⊠		
Number/Type:			
Eligibility			
Individually Criterion A	Criterion B	Criterion C	Criterion D
Eligible	_		_
Criteria Considerations:	a. 🗌 b. 🔲 c.	☐ d. ☐ e. ☐ f.	g
Component of Contributin	g to a Non-contributing	Historic District	
a Historic district		Name: Old Fourth	
District		Ward	
Not Eligible			
Area(s) of Significance			
Period(s) of Significance	1824-1944		
Integrity – Does the property	•	some of the 7 aspects	?
Location Design	Materials 🛛 Workm		Feeling 🛛 Association 🖂
General Integrity:	Intact \(\sum \) Altere	<u> </u>	
Historic Name			
Current/Common Name	321 North Ingalls Stree	•	
Historic/Original Owner	Reuben Kempf		
Historic Building Use	Domestic/Single Dwellin	าต	
Current Building Use	Health Care/Medical Bu		
Architect/Engineer/Designer	. Ioaiiii Garo, Modioal De		
Builder/Contractor			
Danasi, Contractor			
Survey Date 11/15/2023	Recorded Rv I	Holly Baker	Agency Report #
Survey Date 11/15/2023	Recorded By	Holly Baker	Agency Report #

Provide a detailed description of the property, including all character defining features and any accessory resources.

The two-and-a-half-story, Queen Anne-style building at 321 North Ingalls Street is located at the southwest corner of North Ingalls and Lawrence Streets. It has an irregular plan, a stone foundation, painted brick walls, and a cross-gable roof clad with patterned asphalt shingles. A front-gable cross gable extends from the front/east, north, and south elevations of the main hipped-roof section. A large hipped-roof cross-gable is located on the rear elevation of the main section, and a smaller hipped-roof cross-gable extends from the south end of the rear elevation of the latter cross-gable. A shed dormer is located on the south roof slope of the rear/westernmost cross-gable. An interior brick chimney is located on the south roof slope of the front gable near where it meets the hipped roof. Another interior brick chimney pierces the south roof slope of the large rear cross gable. A two-story front-porch is located within the southeast corner of the building. It has a mansard roof on the lower level, and the upper level is covered by the main roof. The bottom level features turned wood posts, a decorative frieze, and eave brackets. A front-gable pediment containing fish scale shingles and a decorative panel is located over the stairs. The off-center front entrance contains double-leaf, wood panel doors with a transom above.

The first story of the front façade contains a large, square, plate-glass window flanked by one-over-one windows. These three windows all have stained-glass transoms above. Above these windows in the second story is a tripartite window with a semicircular stained-glass window above. An arched decoration is located over this window. The front gable contains a series three small, multi-light windows surrounded by stucco and halftimbering. A two-and-a-half-story, octagonal tower with a conical roof is located at the northeast corner of the building. Its first and second stories contain one-over-one windows with small stained-glass windows above. Above these windows are four red crosses, one on each facet. The half-story contains round-top, one-over-one windows. Just east of the tower is a two-story inset porch. An arch in the first-story provides access to a side entrance. The upper level is covered by the main roof and features turned wood posts connected by lattices and a wood arch, a decorative balustrade with a geometric pattern, and brackets. The north elevation largely contains single one-over-one windows in the first and second stories, with the exception of a plate glass window just east of the arch. The three first-story windows have stained-glass transoms. The north gable contains a pair of six-light wood sash windows surrounded by stucco and half-timbering. Within the northwest corner of the building is a small, square, one-story section with one-over-one windows in its north and west elevations. A three-level staircase winds its way up the rear elevation to provide access to the hipped dormer in the half-story. The south elevation contains single two-over-two windows in the first and second stories. The cross gable features a series of three windows which light a stairwell and which are stepped at the bottom. The first window is single-pane stained-glass; the second two are one-over-one, the upper panes being stained-glass. Above each of these windows is a small stained-glass transom. Above these windows is a large, semicircular, multi-light window with a brick arch above. Within the gable peak are paired six-light wood sash windows surrounded by stucco and halftimbering. A white-painted stone lintel or band is located above most of the first- and second-story windows in the front façade and north elevation. A thin, white-painted stone band runs around the house below the second-story windows. Between the foundation and the first-story windows on the front façade and most of the north elevation is a thick, white-painted stone band.

History of the Resource

Provide information on previous owners, land use, construction and alteration dates in a narrative format. <u>This is required</u> for all intensive level surveys and designation and recommended for other identification efforts.

The house was constructed in 1889 for the family of Reuben and Susanna Kempf. Reuben was a banker who, in 1883, established the Farmers and Mechanics Bank on the southeast corner of Main and Huron Streets. Reuben served as president of the bank through his death in 1912. In 1918, Susanna sold the house to Albert and Katherine Basso. Albert was the proprietor of A. Basso & Co., a fruit wholesaler located on Detroit Street. In the mid-1940s, the Bassos sold the house to Edythe Hagerman for use as her husband Dr. George Hagerman's office. At the time, St. Joseph's Hospital was located on the opposite side of Ingalls Street (now part of the University of Michigan). Around 1970, George and Edythe began living at the house as well. Edythe lived there into the early 1990s when a neighbor purchased the house and renovated it. It is now the office of McNamara Orthodontics.

Statement of Significance/Recommendation of Eligibility

Provide a detailed explanation of the property's eligibility for the National Register, including an evaluation under at least one of the four criteria, discussion of the seven aspects of integrity, and recommendations about eligibility. <u>This is required for all properties</u>.

This building is recommended for inclusion as a contributing resource to National Register-eligible Old Fourth Ward Historic District under Criterion C due to its high degree of integrity in terms of location, materials, design, workmanship, feeling, and association.

References

List references used to research and evaluate the individual property.

Ancestry.com

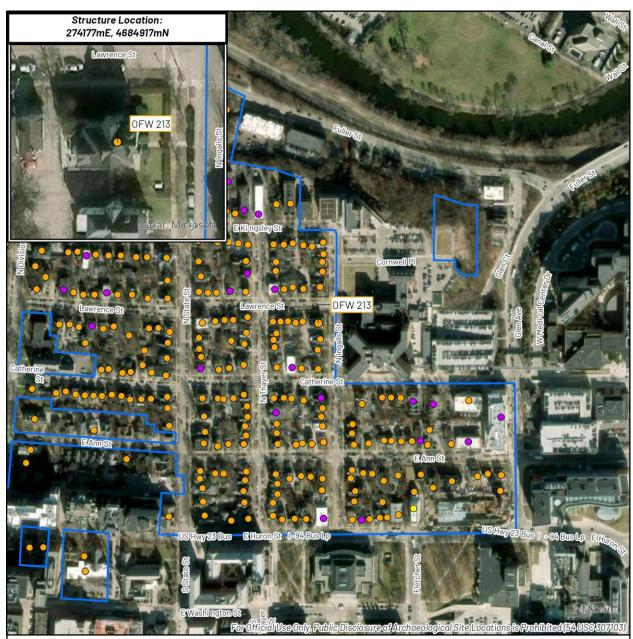
1912 Reuben Kemff. Michigan, U.S., Death Records, 1867-1952. www.ancestry.com/discoveryui-content/view/1695717:1561, accessed May 2024.

Ann Arbor District Library

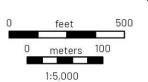
1992 "Reuben Kempf House, 1889." Electronic document, https://aadl.org/node/236252, accessed May 2024.

R. L. Polk & Co.

- 1920 R.L. Polk & Co.'s Ann Arbor, Ypsilanti and Washtenaw County Directory (Detroit, Michigan: R.L. Polk & Company, Publishers). https://aadl.org/directory-1920-aa_ypsi_washtenaw-polk.
- 1943 Polk's Ann Arbor City Directory (Detroit, Michigan: R.L. Polk & Company, Publishers). https://aadl.org/directory-1943-aa-polk.
- 1949 Polk's Ann Arbor City Directory (Detroit, Michigan: R.L. Polk & Company, Publishers). https://aadl.org/directory-1949-aa-polk.
- 1971 Polk's Ann Arbor City Directory Directory (Detroit, Michigan: R.L. Polk & Company, Publishers). https://aadl.org/directory-1971-aa-polk.









Structure Location within Historic District



Project Location

USGS 7.5' Quadrangle: Ann Arbor East (1983)

321 N Ingalls St

321 N Ingalls St City of Ann Arbor Washtenaw County, MI UTM Zone 17N, NAD 83



Old Fourth Ward Historic District

- Recommended Contributing to an Eligible District
- Recommended Individually Eligible/Eligible District
 - Recommended Non-
- contributing to an Eligible District



Figure 1. Northeast corner of house, looking southwest



Figure 2. Northwest corner of house, looking southeast

Michigan SHPO Architectural Properties Identification FormProperty Overview and Location



					IKESEKYA	TON OTTICE		
Street Address		407 North In	galls Stree	t				
City/Township, State, Z	Zip Code	City of Ann Arbor, Michigan, 48104						
County		Washtenaw	County					
Assessor's Parcel #		09-09-28-20	3-001					
Latitude/Longitude (to t	the 6 th de	cimal point)	Lat:42.28	331260	Long: -83.741495			
Ownership Private	\boxtimes	Public-Local	□ F	Public-State	Public-Federal	Multiple		
Property Type			(Ins	ert primary photogr	aph below.)			
Building Select sub	-type belo	w Structure		V.				
Commercial								
Residential_X		Object						
Industrial				100				
Other				TY I				
Architectural Informati	ion							
Construction Date	1928							
Architectural Style		Revival						
Building Form	T-shap							
Roof Form	Cross-	<u> </u>						
Roof Materials	Asphal	t shingle		A VALUE OF THE PARTY OF THE PAR				
Exterior Wall Materials	,							
Foundation Materials	Unkno	wn			and a			
Window Materials	Metal							
Window Type	Casem	ent, one-over-	one					
Outbuildings	Yes	No	\boxtimes					
Number/Type:								
Eligibility								
Individually Crite	rion A	Criterion	В	Criterion C	Criterion D			
Eligible								
Criteria Considerations			o. 🔲 🛚 c. 🖸] d.	f. 🔲 g. 🗌			
	ributing to			Historic District				
	ict 🖂	to a distr	rict	Name: Old Fourth	1			
District				Ward				
Not Eligible								
Area(s) of Significance								
Period(s) of Significance		1824-1944						
Integrity – Does the pro	•		in all or so	me of the 7 aspects	5?			
Location Design		Materials 🛛	Workman			ssociation 🛛		
General Integrity:		ntact 🛛	Altered		/ed ☐ Date(s)			
Historic Name				· · · · · · · · · · · · · · · · · · ·				
Current/Common Nam	e 4	107 North Inga	lls Street					
Historic/Original Owner								
Historic Building Use		Domestic/Multi	ple Dwellin	ıg				
Current Building Use		Domestic/Multi						
Architect/Engineer/Des			-	_				
Builder/Contractor								
•								
Survey Date 11/15/	2023	Recorded	Ву Ме	eredith McCulley	Agency Report	#		
· · · · · · · · · · · · · · · · · · ·			- 1	•		•		
For SHPO Use Only	SHPO	Concurrence?	?: Y/N	Date:				
Form date: 6/25/2019								

Provide a detailed description of the property, including all character defining features and any accessory resources.

Located at the northwest corner of North Ingalls and Lawrence Streets, the two-and-a-half-story fraternity house at 407 North Ingalls Street has brick exterior walls, concrete windowsills and window surrounds, and an asphalt-clad cross-gable roof. There is brick diapering within the east gable and faux half timbering on the upper one-and-a-half-stories near the northwest corner of the building. A brick exterior chimney rises along the south elevation, and a brick interior chimney pierces the north roof slope. There are two gable dormers on each of the west and east roof slopes and another on the north roof slope. They are clad with wood shakes. There is a parapet on the east and south gables. The new main entrance is located in the east elevation. It contains a half-light door sheltered by an awning and accessed via concrete steps. On the north elevation is a small, one-story, flat-roofed section, the roof of which serves as a landing for a wooden staircase leading up to the second story. There is a metal staircase leading up to the third story of the south elevation. The building contains single, paired, and ribbons of metal casement windows (some with four-light transoms above) and one-over-one sash windows. A former series of four windows in the first story of the front/east facade has been partially infilled with the new main entrance and with brick. Within the southeast corner of the building is a one-story, shed-roofed addition with an entrance in its south elevation.

History of the Resource

Provide information on previous owners, land use, construction and alteration dates in a narrative format. <u>This is required</u> for all intensive level surveys and designation and recommended for other identification efforts.

Constructed in 1928, this building replaced a wood frame building which stood until at least 1925. It was home to Theta Kappa Psi in 1930 and Alpha Epsilon Phi in 1940. The building served as The International Muslim House in the 1970s and 1980s. Between 1979 and the present, the main entrance was relocated from the south elevation (near the southeast corner) to the east elevation, and an open patio within the southeast corner was turned into a one-story addition. The building currently serves as a fraternity house for Beta Upsilon Chi (BYX).

Statement of Significance/Recommendation of Eligibility

Provide a detailed explanation of the property's eligibility for the National Register, including an evaluation under at least one of the four criteria, discussion of the seven aspects of integrity, and recommendations about eligibility. <u>This is required</u> for all properties.

This building is recommended for inclusion as a contributing resource to National Register-eligible Old Fourth Ward Historic District under Criterion C due to its high degree of integrity in terms of location, materials, design, workmanship, setting, feeling, and association.

References

List references used to research and evaluate the individual property.

Ann Arbor District Library

- 1974 "Director Dr. Osman Ahmed Prays at Muslim House, 407 N. Ingalls St, January 1974." Electronic document, https://aadl.org/N018_0609_006.
- 1979 "Historic Fraternity House, 407 N Ingalls, April 1979." Electronic document, https://aadl.org/N139 0035 028.
- 1984 "Ann Arbor mosque opens with prayers." From *Ann Arbor News*, July 1, 1984. Electronic document, https://aadl.org/aa news 19840701 pa5-ann arbor mosque opens with prayers.

BS&A Online

2024 BS&A Online Source for Municipal Data. Electronic document,

https://www.bsaonline.com/Home/WelcomePage.

City of Ann Arbor

2024 Historic Preservation Archive - A2 HDC Archive for 407 N Ingalls.

Electronic document, https://www.a2gov.org/departments/planning/historic-preservation/Pages/Archive Leakup geny

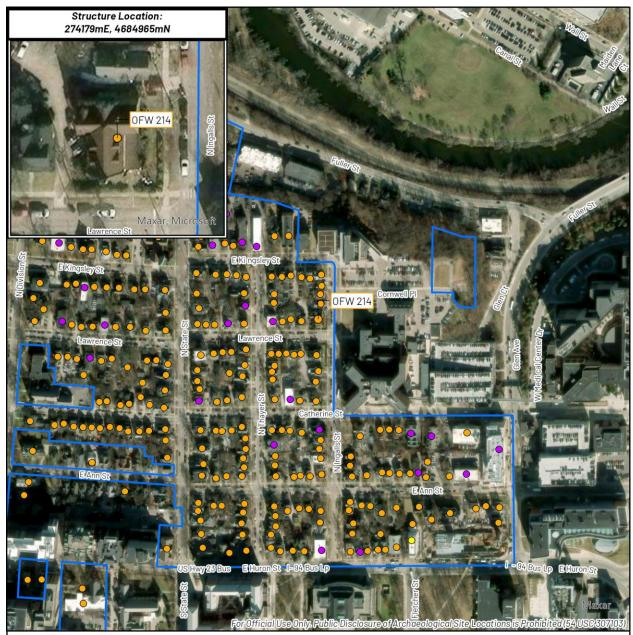
preservation/Pages/Archive-Lookup.aspx.

Sanborn Map Company


1908 Insurance Map from Ann Arbor, Washtenaw County, Michigan. New York, NY: Sanborn Map Company.

1916 Insurance Map from Ann Arbor, Washtenaw County, Michigan. New York, NY: Sanborn Map Company.

1925 Insurance Map from Ann Arbor, Washtenaw County, Michigan. New York, NY: Sanborn Map Company.









Structure Location within Historic District



Project Location

USGS 7.5' Quadrangle: Ann Arbor East (1983)

407 N Ingalls St City of Ann Arbor Washtenaw County, MI UTM Zone 17N, NAD 83



Old Fourth Ward Historic District

- Recommended Contributing to an Eligible District
- Recommended Individually Eligible/Eligible District
- Recommended Non-
- contributing to an Eligible District



Figure 1. Southeast corner of house, looking northwest



Figure 2. Southwest corner of house, looking northeast

Michigan SHPO Architectural Properties Identification FormProperty Overview and Location



					STATE HISTORIC PRESERVATION OFFICE					
Street Address	41	1 North Ingalls Street								
City/Township, State, Zip Cod		City of Ann Arbor, Michigan, 48104								
County		Washtenaw County								
Assessor's Parcel #		09-09-28-203-002								
Latitude/Longitude (to the 6th										
Ownership Private 🛛		blic-Local		ublic-State	Public-Federal Multiple					
Property Type			(Inse	ert primary photogra						
Building ⊠ select sub-type b	elow	Structure								
Commercial										
Residential 🛛		Object		K W						
Industrial		-		WAY Y						
Other										
Architectural Information										
Construction Date ca. 1										
,	ek Revi	val								
<u> </u>	tilinear									
	t-gable			- 000 - 000						
	nalt shi			- HOS						
		and T1-11								
sidir										
	je coat	ed								
Window Materials Woo										
Window Type One bloc		one, bay, glass								
Outbuildings Yes		No 🛛								
Number/Type:										
Eligibility										
Individually Criterion A		Criterion B		Criterion C	Criterion D					
Eligible										
Criteria Considerations:			С.	d. ☐ e. ☐ f Historic District	. 📋 g. 📋					
Component of Contributing a Historic district	j to a	Non-contributing to a district	ıg	Name: Old Fourth						
District district		io a district		Ward						
Not Eligible				vvaiu						
Area(s) of Significance										
Period(s) of Significance	1824	-1944								
		ssess integrity in all or some of the 7 aspects?								
Location \(\sum \) Design \(\sum \)		Materials ⊠ Workmanship ⊠ Setting □ Feeling ⊠ Association ⊠								
General Integrity:		Intact ☐ Altered ☑ Moved ☐ Date(s):								
Historic Name		- 1		1						
Current/Common Name	411 1	411 North Ingalls Street								
Historic/Original Owner		.								
Historic Building Use	Dom	estic/Single Dwe	lling							
Current Building Use		estic/Multiple Dw		g						
Architect/Engineer/Designer		•								
Builder/Contractor										
Currey Data 44/45/0000	- I	Departs d Dy	14-	radith MaCullau	Aganay Danast #					
Survey Date 11/15/2023		Recorded By	ivie	redith McCulley	Agency Report #					

For SHPO Use Only SHPO Concurrence?: Y/N Date:

Provide a detailed description of the property, including all character defining features and any accessory resources.

Located on the west side of North Ingalls Street between East Kingsley Street to the north and Lawrence Street to the south, the one-and-a-half-story, Greek Revival-style house at 411 North Ingalls Street rests on a parged foundation, is clad in wood siding, and is covered by an asphalt-clad front-gable roof. The smaller western/rear section of the house is slightly lower than the larger eastern/front section. There is a long, one-story, hipped-roof section at the west end of the north elevation and a small, one-story, flat-roofed section at the west end of the south elevation. A wide, white-painted frieze band runs around the house below the cornice. There are two gable wall dormers on the south elevation and one on the north elevation. They do not appear to be original, as they cut entirely through the frieze, and the windows extend above the roof slope. An interior brick chimney pierces the center of the roof ridge. The original front porch has been replaced with a small wooden deck. The off-center front entrance contains a paneled half-light door. It is flanked by fluted wood trim. On either side of the trim is vertical wood siding. There is a wooden staircase on the south elevation which accesses the second story. Its landing rests on the roof of the small wing. Connected via stairs to the east side of this landing is a wooden balcony. The westernmost dormer on that elevation contains a door which accesses this balcony. The building contains single one-over-one wood sash windows. They have simple wooden surrounds with low pointed hoods. The south end of the front façade features a three-sided, hipped-roof bay with four windows.

History of the Resource

Provide information on previous owners, land use, construction and alteration dates in a narrative format. <u>This is required</u> for all intensive level surveys and designation and recommended for other identification efforts.

This house was built prior to 1898, but its earlier address number is unknown. In 1898, J.A. Sickley resided at this house and rented a room to William H. Hess, assistant in organic chemistry at the university. The house was listed in the 1899 city directory as vacant. In 1900, Gilbert Rhodes (a bookkeeper), his wife Clara G., and their daughter rented the house. Jamie E. Mann lived in the house in 1908. In 1910, the house was rented by Jamie A. Mann (a commercial traveler in the book industry), his wife Clara, and their two sons and a daughter. The house was rented by John W. Comstock (a dry goods traveling salesman), his wife Latona A., their daughter and two sons, and his son-in-law in 1920. In 1930, the house was rented by Elizabeth Donahue, her daughter (a nursing school teacher), and a roomer (a hospital nurse). The house was home to four young couples in 1940, including the owners, Fred C. Ulrick (a bookstore owner) and his wife Helen C. (a bookstore bookkeeper). The remaining couples, who rented, included Clarence Markham (a printing company secretary) and his wife Florence, Charles Osborn (an advertising salesman) and his wife Cornelia, and Ralph Erlewine (a University of Michigan research assistant), his wife Phyllis, and a lodger.

Statement of Significance/Recommendation of Eligibility

Provide a detailed explanation of the property's eligibility for the National Register, including an evaluation under at least one of the four criteria, discussion of the seven aspects of integrity, and recommendations about eligibility. <u>This is required for all properties.</u>

This building is recommended for inclusion as a contributing resource to National Register-eligible Old Fourth Ward Historic District under Criterion C due to its high degree of integrity in terms of location, materials, design, workmanship, feeling, and association.

References

List references used to research and evaluate the individual property.

Mills. Glen V.

1898 Glen V. Mills' Ann Arbor City Directory (Ann Arbor, Michigan: Glen V. Mills, Publisher). https://aadl.org/directory-1898-aa-glen_v_mills.

1899 Glen V. Mills' Ann Arbor City Directory (Ann Arbor, Michigan: Glen V. Mills, Publisher). https://aadl.org/directory-1899-aa_ypsi-glen_v_mills.
 R. L. Polk & Co.

1908 R. L. Polk & Co.'s Directory of Ann Arbor, Ypsilanti and Washtenaw County (Detroit, Michigan: R.L. Polk & Company, Publishers). https://aadl.org/directory-1908-aa ypsi washtenaw-polk.

Sanborn Map Company

1899 Insurance Map from Ann Arbor, Washtenaw County, Michigan. New York, NY: Sanborn Map Company.

1908 Insurance Map from Ann Arbor, Washtenaw County, Michigan. New York, NY: Sanborn Map Company.

United States Census Bureau

1900 Twelfth Census of the United States: Schedule No. 1—Population. www.Ancestry.com.

1910 Thirteenth Census of the United States: 1910—Population. www.Ancestry.com.


1920 Fourteenth Census of the United States: 1920 Population Schedule. www.Ancestry.com.

1930 Fifteenth Census of the United States: 1930 Population Schedule. www.Ancestry.com.

1940 Sixteenth Census of the United States: 1940 Population Schedule. www.Ancestry.com.









Structure Location within Historic District



Project Location

USGS 7.5' Quadrangle: Ann Arbor East (1983)

411 N Ingalls St City of Ann Arbor Washtenaw County, MI UTM Zone 17N, NAD 83



Old Fourth Ward Historic District

- Recommended Contributing to an Eligible District
- Recommended Individually Eligible/Eligible District
- Recommended Non-
- contributing to an Eligible District

Michigan SHPO Architectural Properties Identification Form Property Overview and Location



					PRESERVATION OFFICE					
Street Address		4	15 North Ingalls Street							
City/Township, Sta	ate, Zip Co	de C	City of Ann Arbor, Michigan, 48104							
County		W	Washtenaw County							
Assessor's Parcel	#	09	09-09-28-203-003							
Latitude/Longitude	e (to the 6th	decim	al point) Lat:42.283	1880	Long: -83.7404219					
Ownership Priva	ate 🛚	Р	ublic-Local	ublic-State	Public-Federal Multiple					
Property Type			(Inse	rt primary photogra	ph below.)					
Building Selec		below	Structure	all the	San Welling and					
Commercial C			Object 🗆							
Residential D	7		Object	All A						
Other					ARODROPOS MILITARIOS SERVICIONES DE LA CONTRACTOR DE LA C					
Architectural Info	rmation									
Construction Date		1853								
Architectural Style			Revival	INTEGER III						
Building Form		ctilinea								
Roof Form	Hip		1							
Roof Materials		ohalt sh	pingle							
Exterior Wall Mate			d siding							
Foundation Mater		t stone			The same of the sa					
Window Materials		od, vin								
Window Type			one, bay							
Outbuildings	Ye		No 🖂							
Number/Type		<u> </u>	INO 🖂							
Eligibility	•									
,	Criterion A		Criterion B	Criterion C	Criterion D					
Eligible										
Criteria Considera			a. <u> </u>	d e f.	g					
	Contributir		Non-contributing	Historic District						
	district \boxtimes]	to a district	Name: Old Fourth						
District				Ward						
Not Eligible										
Area(s) of Signific	ance									
Period(s) of Signif	icance	182	4-1944							
Integrity - Does th	ne property	posses	ss integrity in all or som	ne of the 7 aspects?						
Location D	esign 🖂	Mate	erials 🛛 Workmans	hip 🛛 Setting	☐ Feeling ☒ Association ☒					
General Integrity:		Intac	ct 🛛 Altered 🗆	Move	ed 🖂 Date(s): c.1908					
5 7			Efner-Grant House							
Current/Common	Name	415	North Ingalls Street							
Historic/Original C)wner	Geo	George W. Efner							
Historic Building L	Jse		nestic/Single Dwelling							
Current Building L		_	nestic/Multiple Dwelling							
Architect/Enginee			. J							
Builder/Contractor										
		•								
Survey Date 1	1/15/2023		Recorded By Holly	y Baker	Agency Report #					
					<u> </u>					

Provide a detailed description of the property, including all character defining features and any accessory resources.

The two-story, Classical Revival-style multi-family dwelling at 415 North Ingalls Street is located on the west side of the street opposite the end of Cornwell Place. The rectangular, wood-frame house has a cut stone foundation, wood siding, corner pilasters, a plain entablature, and a low-pitched hipped roof with overhanging eaves. The full-width, one-story front porch is covered by a mansard roof supported by turned wood posts which are connected by geometric balusters. The porch also features an elaborately carved frieze. These features are repeated in the small, second-floor porch above the main entrance which is accessed by a half-light paneled door. The wooden porch steps also have geometric-pattern railings. The first and second stories of the front façade have a window-window-door-window configuration. The Classical Revival entrance contains a single-leaf, half-light, wood panel door flanked by sidelights. The building generally contains single one-over-one, double-hung wood sash windows. There is a one-story cutaway bay window on the north elevation and a second-story deck on the rear elevation.

History of the Resource

Provide information on previous owners, land use, construction and alteration dates in a narrative format. <u>This is required</u> for all intensive level surveys and designation and recommended for other identification efforts.

This house cannot be documented on this site before 1910, although its style indicates that it was built in the 1850s, the porch being added as much as 30 years after that. It was likely moved from the corner of North Ingalls and East Kingsley Streets ca. 1908. A house of the same distinctive shape stood nearby on the north side of Kingsley at the head of Ingalls as early as 1853. The first city directory listing for this address is in 1910 for widow Martha Wilder who moved back and forth between this house and 820 Kingsley on the next corner. By 1926, Miss Lula Donegan was listed as living here, and she was still living in this home as of 1982.

Statement of Significance/Recommendation of Eligibility

Provide a detailed explanation of the property's eligibility for the National Register, including an evaluation under at least one of the four criteria, discussion of the seven aspects of integrity, and recommendations about eligibility. <u>This is required for all properties</u>.

This building is recommended for inclusion as a contributing resource to National Register-eligible Old Fourth Ward Historic District under Criterion C due to its high degree of integrity in terms of materials, design, workmanship, feeling, and association.

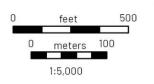
References

List references used to research and evaluate the individual property.

Ann Arbor Historic District Commission
1982 Old Fourth Ward Historic District. p. 71. September 1982.









Structure Location within Historic District



Project Location

USGS 7.5' Quadrangle: Ann Arbor East (1983)

415 N Ingalls St City of Ann Arbor Washtenaw County, MI UTM Zone 17N, NAD 83



Old Fourth Ward Historic District

- Recommended Contributing to an Eligible District
- Recommended Individually Eligible/Eligible District
 - Recommended Non-
- contributing to an Eligible District

Michigan SHPO Architectural Properties Identification FormProperty Overview and Location



						TE HISTORIC VATION OFFICE				
Street Address		419 North Ingalls Street								
City/Township, State, Zi	o Code	City of Ann Arbor, Michigan, 48104								
County		Washtenaw County								
Assessor's Parcel #		09-09-28-203-004								
Latitude/Longitude (to the	e 6 th dec	imal point) Lat	:42.28	34750	Long: -83.739540					
Ownership Private		Public-Local	P	ublic-State	Public-Federal	Multiple				
Property Type			(Inse	ert primary photogra	ph below.)					
Building Select sub-t	ype belov									
Residential ⊠ Industrial □ Other □		Object								
Architectural Information	n				THE REPORT OF THE PARTY OF THE	100				
Construction Date	1910									
Architectural Style	Dutch C					KS B				
Building Form	Rectiline									
Roof Form		el with lower cross								
D (M ())	gambre									
Roof Materials	Asphalt									
Exterior Wall Materials	Vinyl sic				Vinceton (B)					
Foundation Materials Window Materials	Wood	ursed stone								
Window Materials Window Type		ver-one, fixed with								
vvindow Type	transom	om, casement								
Outbuildings	Yes [□ No ⊠								
Number/Type:										
Eligibility										
Individually Criteri Eligible	on A	Criterion B		Criterion C	Criterion D					
Criteria Considerations:		a. 🗌 b. 🗌	с. 🗌] d. 🗌 e. 🗌 f.	g					
	buting to			Historic District						
a Historic distric	t 🖂	to a district		Name: Old Fourth						
District				Ward						
Not Eligible										
Area(s) of Significance										
Period(s) of Significance		1824-1944								
		ossess integrity in all or some of the 7 aspects? Materials								
Location Design		Materials ☐ Workmanship ☐ Setting ☐ Feeling ☐ Association								
General Integrity:	In	Intact □ Altered □ Moved □ Date(s):								
Historic Name										
Current/Common Name	4	19 North Ingalls Street								
Historic/Original Owner			11!							
Historic Building Use		omestic/Single Dw								
Current Building Use		omestic/Multiple D	weilin	y						
Architect/Engineer/Designeer/Contractor	grief									
Dulluel/Contractor										
Survey Date 11/15/2	023	Recorded By	Me	redith McCulley	Agency Repo	ort #				

For SHPO Use Only SHPO Concurrence?: Y/N Date:

Form date: 6/25/2019

Provide a detailed description of the property, including all character defining features and any accessory resources.

Located on the west side of North Ingalls Street between East Kingsley Street to the north and Lawrence Street to the south, the two-story, Dutch Colonial-style multi-family dwelling at 419 North Ingalls Street rests on an uncoursed stone foundation, is clad in vinyl siding, has an off-center front entrance, and is covered by an asphalt cross-gable roof. The pent roof at the base of the front gable is clad with wood shingles. Each of the house's four gables faces each of the cardinal directions. A brick interior chimney pierces the south end of the east roof slope. The full-width, inset front porch is supported by Tuscan columns and accessed via wooden steps. The porch also features a simple wooden balustrade. The house largely contains single and triple one-over-one, double-hung wood sash windows but also contains some single-pane fixed windows. A one-and-one-half story cutaway bay is located on the north elevation. It has a small, square, fixed-pane window on its east elevation and a double-hung sash window on its north elevation.

History of the Resource

Provide information on previous owners, land use, construction and alteration dates in a narrative format. <u>This is required</u> for all intensive level surveys and designation and recommended for other identification efforts.

This house was built between 1908 and 1910. In 1910, the house was rented by Rickes A. Steketee, Elcie H., their daughter, and his mother-in-law. By 1920, it was being rented by Susan L. Welton and her two sons and a daughter. In 1930, the house was owned by Lillian Twining, who lived there with her daughter and her sister. In 1940, Charles Hadley, a University of Michigan engineering research assistant, and his wife Patricia were renting the house.

Statement of Significance/Recommendation of Eligibility

Provide a detailed explanation of the property's eligibility for the National Register, including an evaluation under at least one of the four criteria, discussion of the seven aspects of integrity, and recommendations about eligibility. <u>This is required for all properties</u>.

This house is recommended for inclusion as a contributing resource to National Register-eligible Old Fourth Ward Historic District under Criterion C due to its high degree of integrity in terms of location, design, workmanship, feeling, and association.

References

List references used to research and evaluate the individual property.

R. L. Polk & Co.

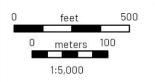
1908 R. L. Polk & Co.'s Directory of Ann Arbor, Ypsilanti and Washtenaw County (Detroit, Michigan: R.L. Polk & Company, Publishers). https://aadl.org/directory-1908-aa_ypsi_washtenaw-polk.

United States Census Bureau

- 1910 Thirteenth Census of the United States: 1910—Population. www.Ancestry.com.
- 1920 Fourteenth Census of the United States: 1920 Population Schedule. www.Ancestry.com.
- 1930 Fifteenth Census of the United States: 1930 Population Schedule. www.Ancestry.com.
- 1940 Sixteenth Census of the United States: 1940 Population Schedule. www.Ancestry.com.









Structure Location within Historic District



Project Location

USGS 7.5' Quadrangle: Ann Arbor East (1983)

419 N Ingalls St City of Ann Arbor Washtenaw County, MI UTM Zone 17N, NAD 83



Old Fourth Ward Historic District

- Recommended Contributing to an Eligible District
- Recommended Individually Eligible/Eligible District
- Recommended Non-
- contributing to an Eligible District

Michigan SHPO Architectural Properties Identification Form Property Overview and Location



								PRI	ESERVATI	ON OFFICE
Street Address				4-326 East						
City/Township, S	tate, Zi	o Code	Cit	y of Ann Arl	bor, Mich	igan, 48104				
County				ashtenaw C						
Assessor's Parce	el#			-09-29-116-						
Latitude/Longitud		e 6 th de			Lat:42.28	341790	Lor	ıg: -83.739	1070	
Ownership Priv				blic-Local		Public-State		olic-Federa		Multiple
Property Type					(Ins	ert primary photogra	aph b	elow.)		
Building Select sub-type below Commercial Residential Industrial Other S Architectural Information Construction Date 1846				Structure Object						
Architectural Styl	е	Greek		ival				a PS		
Building Form		Rectili						1		
Roof Form		Front-Q								
Roof Materials		Aspha	lt shi	ngle		NAME OF				
Exterior Wall Ma	terials	Brick,	clapl	oard siding						
Foundation Mate	rials	Brick					103250			
Window Material	S	Vinyl, v	wood	4						
Window Type	<u> </u>			ne, two-over	-one,					
Outbuildings			$\overline{\boxtimes}$	No	\neg					
Number/Type	٥.	1-Gara		110						
Eligibility	.	1-Gaia	ige							
Individually Eligible	Criteri	on A		Criterion E	3 🗆	Criterion C	Crite	erion D		
Criteria Consider	ations:			a. 🔲 b.	П с. Г	d. e. 1	f. 🗍	g. 🗌		
Component of		buting to	o a	Non-contr		Historic District	·· <u> </u>	<u> </u>		
a Historic	district			to a distric		Name: Old Fourth	า			
District					_	Ward	-			
Not Eligible										
Area(s) of Signifi	cance									
Period(s) of Sign		, /	1824	-1944						
					all or so	me of the 7 aspects	?			
	Design				Workmar			Feeling	⊠ As	sociation 🛛
General Integrity			ntact		Altered		/ed 🗌	, , coming	Date(s):	
Historic Name						ol; 20 East North St			Dato(o).	
Current/Commor	Namo			326 East Kir			11001			
				ge of Ann Ar		ICCL				
Historic/Original										
Historic Building				ation/Schoo		. 🛥				
Current Building			omر	estic/Multipl	e Dwellin	ıg				
Architect/Engine		gner								
Builder/Contracto	or									
Survey Date	11/13/20	023		Recorded E	Ву На	ylee Glasel		Agency	Report #	

Provide a detailed description of the property, including all character defining features and any accessory resources.

324-326 East Kingsley Street is a two-story, Greek Revival-style duplex located on the south side of East Kingsley Street between Detroit Street to the west and North Division Street to the east. The rectangular building has a brick foundation, brick walls, and an asphalt-clad front-gable roof with cornice returns. The Craftsman-style front porch has a shed roof supported by square, tapered columns which rest on stuccoed half-walls. Over the steps is a gable peak which contains vertical red-painted wood slats. The porch is accessed via concrete stairs with metal railings. A low, central wall divides the porch deck in half and separates the entrances to the units. The two front entrances contain single-leaf, wood panel doors covered by storm doors. On either side of the doors is a pair of six-over-one, double-hung vinyl sash windows. In the second story are two evenly-spaced pairs of windows having the same style as those in the first story. The east and west (side) elevations contain single two-over-one wood sash windows, and there is a one-story cutaway bay window with a hipped roof at the center of both elevations. The windows and doors have simple, low-arched, wood surrounds, and the windows have stone sills.

To the rear/south of the duplex is a one-story, rectangular, wood-frame garage with horizontal wood siding and a low-pitched, asphalt-clad hipped roof. In the front/north façade are two sets of double-leaf garage doors consisting of diagonal wood slats.

History of the Resource

Provide information on previous owners, land use, construction and alteration dates in a narrative format. <u>This is required</u> for all intensive level surveys and designation and recommended for other identification efforts.

This building was constructed in 1846 as the first public school for the North District in the Upper Village. Prior to that time, children in the North District and elsewhere in the growing community were educated at private schools. The building also served as a community meeting space. In 1848, the Washtenaw County Agricultural Society was organized there. By 1869, the student population was large enough to necessitate a new building. The second school was constructed on Division Street and was known as the Fourth Ward School and later the Elisha Jones School. This school was demolished in the 1920s and replaced with the current Community High School.

After the 1846 school closed, the building was purchased by St. Thomas Catholic Parish and used as their first parochial school. After a larger school was constructed for the parish, the building was sold to John Pfisterer in 1886 and converted to a house. John owned a clothing store on West Liberty Street and resided nearby. In 1888/9, six men lived at the former school, three of whom were painters with O.O. Sorg. It is possible that they rented the house from John, though it may have been owned by George Knoll, one of the painters, who lived there from at least 1888/9 through 1895. The next owner appears to be Ernest Jaeger who lived there through 1910. By 1915, it was owned by Joseph Pasterino. It is likely around this time that the house was converted to a duplex and became 324 and 326 East Kingsley Street. The Pasterino family lived at 326 East Kingsley Street through 1940, while 324 East Kingsley Street was occupied by the Finch family in the 1920s and 1930s, and then by the Stevens family in the 1940s and 1950s.

The garage was built at the southwest corner of the lot between 1908 and 1916.

Statement of Significance/Recommendation of Eligibility

Provide a detailed explanation of the property's eligibility for the National Register, including an evaluation under at least one of the four criteria, discussion of the seven aspects of integrity, and recommendations about eligibility. <u>This is required</u> for all properties.

This building is recommended for inclusion as a contributing resource to National Register-eligible Old Fourth Ward Historic District under Criterion C due to its high degree of integrity in terms of location, design, materials, workmanship, setting, feeling, and association.

The garage is recommended for inclusion as a contributing resource to National Register-eligible Old Fourth Ward Historic District under Criterion C due to its integrity in terms of location, design, materials, workmanship, setting, feeling, and association.

References

List references used to research and evaluate the individual property.

Ann Arbor District Library

1992 "North District Public School, 1846." Electronic document, https://aadl.org/node/236200, accessed May 2024.

Mills, Glen V.

Glen V. Mills' Ann Arbor and Ypsilanti City Directory (Ann Arbor, Michigan: Glen V. Mills, Publisher). https://aadl.org/directory-1895-aa_ypsi-glen_v_mills.

R. L. Polk & Co.

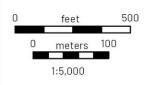
- Ann Arbor, Ypsilanti and Washtenaw County Directory (Detroit, Michigan: R.L. Polk & Company, Publishers). https://aadl.org/directory-1888_1889-aa_ypsi_washtenaw-polk.
- 1910 R. L. Polk & Co's. 1910, Ann Arbor, Ypsilanti and Washtenaw County Directory (Detroit, Michigan: R.L. Polk & Company, Publishers). https://aadl.org/directory-1910-aa ypsi washtenaw-polk.
- Polk's Ann Arbor City Directory (Detroit, Michigan: R.L. Polk & Company, Publishers). https://aadl.org/directory-1915-aa_polk.
- Polk's Ann Arbor City Directory (Detroit, Michigan: R.L. Polk & Company, Publishers). https://aadl.org/directory-1925-aa_polk.
- Polk's Ann Arbor City Directory Including Ypsilanti (Detroit, Michigan: R.L. Polk & Company, Publishers). https://aadl.org/directory-1935-aa ypsi-polk.
- Polk's Ann Arbor City Directory Including Ypsilanti (Detroit, Michigan: R.L. Polk & Company, Publishers). https://aadl.org/directory-1940-aa_ypsi-polk.
- Polk's Ann Arbor City Directory (Detroit, Michigan: R.L. Polk & Company, Publishers). https://aadl.org/directory-1955-aa-polk.

Sanborn Map Company

- 1908 Insurance Map from Ann Arbor, Washtenaw County, Michigan. New York, NY: Sanborn Map Company.
- 1916 Insurance Map from Ann Arbor, Washtenaw County, Michigan. New York, NY: Sanborn Map Company.









Structure Location within Historic District



Project Location

USGS 7.5' Quadrangle: Ann Arbor East (1983)

324-326 E Kingsley St City of Ann Arbor Washtenaw County, MI UTM Zone 17N, NAD 83

Old Fourth Ward Historic District

- Recommended Contributing to an Eligible District
 - Recommended Non-
- contributing to an Eligible District



Figure 1. Carriage house located to the rear/south of the duplex, looking south

Michigan SHPO Architectural Properties Identification Form Property Overview and Location



								PRES	EKVALI	ON OFFICE		
Street Address		33	0 East Kin	gsley Stre	et							
City/Township, S	tate, Zip Code	Ci	City of Ann Arbor, Michigan, 48104									
County		W	Washtenaw County									
Assessor's Parce	el#	09	09-09-29-116-025									
Latitude/Longitud	de (to the 6th d	ecima										
	/ate ⊠		ublic-Local		Public-State			olic-Federal		Multiple		
Property Type		•		(Ins	sert primary p	hotogra	aph be	elow.)				
Building Selection Commercial Residential Industrial Other Architectural Info Construction Dat Architectural Styl Building Form Roof Form Roof Materials Exterior Wall Materials	prmation e 1911 e Verna Recti Front Ceran terials Stucc	aculai linear -gabl mic T	e									
Foundation Mate	rials Brick									Page 1		
Window Material												
Window Type			er-one, one-over-one,									
Williadw Typo	awnir											
Outbuildings	Yes	\boxtimes	No									
Number/Type			1110									
Eligibility												
Individually Eligible	Criterion A		Criterion	В	Criterion C		Crite	erion D				
Criteria Consider	ations:		a. D	. C. C	. d.	e. 🗍 f	. 🗆	g. 🗌				
Component of	Contributing	to a	Non-conf		Historic Di							
a Historic	district 🖂		to a distr		Name: Old)					
District	_			_	Ward							
Not Eligible												
	20020											
Area(s) of Signific		400	1 4044									
Period(s) of Sign			1-1944									
Integrity – Does t								F	7 .			
	Design 🖂		erials 🔯 🛭	Workman		Setting		Feeling 🗵		sociation 🛚		
General Integrity		Intac	t 🖂	Altered		Mov	ed 🗌	0	oate(s):			
Historic Name												
Current/Common		330	East Kings	ley Street								
Historic/Original												
Historic Building			estic/Single									
Current Building		Dom	estic/Single	e Dwelling]							
Architect/Engine	er/Designer											
Builder/Contracto												
Survey Date	11/13/2023		Recorded	By Ha	aylee Glasel			Agency Re	eport #	:		
, <u>_</u>				<u>, , ,</u>	<u>,</u>			<u>, </u>	1	L.		
For SHPO Use C	nly SHP	O Coi	ncurrence?	: Y/N		Date:						
Form date: 6/25/2019				, , ,								

Provide a detailed description of the property, including all character defining features and any accessory resources.

The vernacular house at 330 East Kingsley is on the south side of the street between North Division and Detroit Streets. It is a one and three-quarter story wood frame house covered with stucco. The front-gable roof with lower cross gables is covered in tile. The primary north façade features an incised wood frame front porch supported by four square posts and two pilasters. Between the posts are closed, straight-pointed arches. The bottom of the porch, the stairs, and the cheek wall are made of concrete. On the east side of the front facade is a grouping of two doors and on the west are two double-hung six-over-one windows. All are encased in white trim topped with crown molding and separated by mullions. In the center of the second-floor gable is a grouping of two double hung six-over-one windows separated by a mullion and encased with white trim and topped with crown molding. Above that is a rectangular gable vent surrounded by white trim. Windows on the other facades are mixture of sizes with most being one-over-one in construction. There is a ground-level entrance on the east façade with two-panel door topped by a six-pane window. A two-story, vinyl-clad addition was added to the rear of the house in 1993 obscuring the original rear gable.

A two-bay garage sits at the back of the lot at the end of a driveway shared with 334 E. Kingsley to the east. The garage has a hipped roof covered in asphalt shingles and is sheathed in wooden clapboard. Each bay is covered by double-leaf doors with three panels on the lower two-thirds topped by a six-pane window in the upper third. The garage appears on the 1925 Sanborn map.

History of the Resource

Provide information on previous owners, land use, construction and alteration dates in a narrative format. <u>This is required for all intensive level surveys and designation and recommended for other identification efforts</u>.

The house was occupied by William R. Meech as of 1915 and went through a succession of occupants until 1930 when acquired by Rocco Disderide, who resided there until 1951, at a minimum.

Statement of Significance/Recommendation of Eligibility

Provide a detailed explanation of the property's eligibility for the National Register, including an evaluation under at least one of the four criteria, discussion of the seven aspects of integrity, and recommendations about eligibility. <u>This is required</u> for all properties.

This house is recommended for inclusion as a contributing resource to National Register-eligible Old Fourth Ward Historic District under Criterion C due to its high degree of integrity in terms of location, design, materials, workmanship, setting, feeling, and association.

The garage is recommended for inclusion as a contributing resource to National Register-eligible Old Fourth Ward Historic District under Criterion C due to its integrity in terms of location, design, materials, workmanship, setting, feeling, and association.

References

List references used to research and evaluate the individual property.

Ann Arbor Building Department

1993 A2 Build Projects 330 E Kingsley

R.L. Polk & Co.

Polk's Ann Arbor City Directory (Detroit, Michigan: R.L. Polk & Company, Publishers). https://aadl.org/directory-1915-aa_polk.

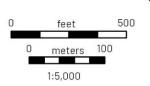
1920 Polk's Ann Arbor, Ypsilanti and Washtenaw County Directory (Detroit, Michigan: R.L. Polk &

	Company, Publishers). https://aadl.org/directory-1920-aa_ypsi_washtenaw-polk.
1930	Polk's Ann Arbor City Directory (Detroit, Michigan: R.L. Polk & Company, Publishers). https://aadl.org/directory-1930-aa_polk.
1940	R.L. Polk & Co.'s Ann Arbor, Ypsilanti and Washtenaw County Directory (Detroit, Michiga

- 1940 R.L. Polk & Co.'s Ann Arbor, Ypsilanti and Washtenaw County Directory (Detroit, Michigan: R.L. Polk & Company, Publishers). https://aadl.org/directory-1940-aa_ypsi_washtenaw-polk.
- 1951-52 Polk's Ann Arbor City Directory (Detroit, Michigan: R.L. Polk & Company, Publishers). https://aadl.org/directory-1951_1952-aa-polk.









Structure Location within Historic District



Project Location

USGS 7.5' Quadrangle: Ann Arbor East (1983)

330 E Kingsley St City of Ann Arbor Washtenaw County, MI UTM Zone 17N, NAD 83 Old Fourth Ward Historic
District

- Recommended Contributing to an Eligible District
- Recommended Noncontributing to an Eligible District



Figure 1. Garage at rear of parcel, looking south

Michigan SHPO Architectural Properties Identification Form Property Overview and Location



01 1 1 1 1		1	4						De la		
Street Address		331 East Kingsley Street									
City/Township, S	tate, ∠ip Coc										
County	1.11		ashtenaw C								
Assessor's Parce			09-09-29-118-002 ecimal point) Lat:42.2837790 Long: -83.739576								
Latitude/Longitud				Lat:42.			_		ng: -83.73957	bi	
Ownership Priv	vate ⊠	Pι	ıblic-Local	<u> Ш</u>	Publi	ic-State	<u> Ц</u>	Pul	olic-Federal		Multiple
Property Type				(1	nsert p	orimary pł	notogra	ph b	elow.)		
Building Sele Commercial Residential Industrial Other		elow	Structure Object								
Architectural Info	ormation						No.				
Construction Dat	e 190°						The state of the s		23/6/2020/2010		4.10
Architectural Styl	e Que	en Anı	ne					-			
Building Form	Irreg	ular			L	(4)		H (1)	od V		
Roof Form		le on h	nip					115		* 1	
Roof Materials	Aspl	nalt sh	ingle								
Exterior Wall Ma	terials Clap	board				2000年		and a second			
Foundation Mate	rials Bric	(
Window Material	s Viny					To the same	Transition .			The said	
Window Type			over-one, fixed with								
	trans	som	·								
Outbuildings	Yes		□ No ⊠								
Number/Type	e:										
Eligibility											
Individually Eligible	Criterion A		Criterion I	3 [] Cı	riterion C		Crite	erion D		
Criteria Consider	ations:		a.	П с.	<u>. </u>	d. П е.	☐ f		g. 🗌		
Component of	Contributing	to a	Non-contr			storic Dis			g		
a Historic	district	, u	to a distric			ame: Old					
District						ard	- 2 111				
Not Eligible											
Area(s) of Signifi	cance	1									
Period(s) of Sign		182/	l-1944								
Integrity – Does				all or	some i	of the 7 a	enecte	?			
	Design 🛛			Workm			Setting	<u>:</u>	Feeling 🛚	Δοσ	sociation 🛚
General Integrity		Intac		Altere				ed \square		ate(s):	
Historic Name	<u> </u>	iiilab	· KZ	Aitele	~		IVIOV	о <u>ч </u>	Da	<i>ι</i> ιυ(3).	
Current/Commor	Name	331	East Kingsle	N Street	t						
Historic/Original		551	Last Milysit	Jy Oliet	υι						
Historic Building		Dom	Domestic/Single Dwelling								
Current Building		Domestic/Single Dwelling Domestic/Single Dwelling									
Architect/Engine		ווטכו	ostio/onlyle	NA CIIII	''9						
Builder/Contracto		 									
Dulluel/Contracti	<i>)</i> 1	I									
Survey Date	11/14/2023		Recorded	Ву	Haylee	Glasel			Agency Re	port #	
For SHPO Use C	nlv SHF	O Coi	ncurrence?:	Y / N		Ιr	Date:				

Form date: 6/25/2019

Provide a detailed description of the property, including all character defining features and any accessory resources.

331 Kingsley sits on the north side of the street between North Division and Detroit Streets. It is a two story wood frame residence in the Queen Anne style. The floor plan is irregular and was modified in the 1980s while keeping the integrity of the façade. It has a gable on hip roof with a rear, front gable roof wing which is covered in asphalt shingles. The pediment of the top gable is ornamented with a sunburst pattern, and the lower one has a zig-zag pattern. The exterior is clad in a purple-painted horizontal wood siding. The facade has a wood recessed porch. The porch has a hipped roof and is supported by five turned columns painted with blues, reds, and oranges between a wood balustrade. The facade contains cottage windows and one-over-one double hung windows. There is a brick chimney at the center of the ridgeline towards the north of the roof.

History of the Resource

Provide information on previous owners, land use, construction and alteration dates in a narrative format. <u>This is required for all intensive level surveys and designation and recommended for other identification efforts.</u>

John Hosmer resdied in the house until about 1910, when Christian Wichtermann and his family took up residence. The Wichterman family was still there in 1940. Plans were drawn up and submitted in 1983 for the addition and modification to the back of the primary structure, connecting the house to the garage, and adding a living space over the garage.

Statement of Significance/Recommendation of Eligibility

Provide a detailed explanation of the property's eligibility for the National Register, including an evaluation under at least one of the four criteria, discussion of the seven aspects of integrity, and recommendations about eligibility. <u>This is required</u> for all properties.

The dwelling is recommended for inclusion as a contributing resource to National Register-eligible Old Fourth Ward Historic District under Criterion C due to its high degree of integrity in terms of location, design, materials, setting, workmanship, feeling, and association.

References

List references used to research and evaluate the individual property.

Ann Arbor Building Department

1983 A2 Build Projects 331 E Kingsley.

Mills. Glen V.

1904 Glen V. Mills' Directory of the City of Ann Arbor (Ann Arbor, Michigan: The Glen V. Mills' Directory Co., Publisher). https://aadl.org/directory-1904-aa-glen_v_mills.

R.L. Polk & Co.

1910 R. L. Polk & Co's. 1910, Ann Arbor, Ypsilanti and Washtenaw County Directory (Detroit, Michigan: R.L. Polk & Company, Publishers). https://aadl.org/directory-1910-aa_ypsi_washtenaw-polk.

United States Census Bureau

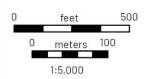
1910 Thirteenth Census of the United States: 1910—Population. www.Ancestry.com.

1920 Fourteenth Census of the United States: 1920 Population Schedule. www.Ancestry.com.

1930 Fifteenth Census of the United States: 1930 Population Schedule. www.Ancestry.com.









Structure Location within Historic District



Above Ground Resource: OFW 220

USGS 7.5' Quadrangle: Ann Arbor East (1983)

 \mathbf{y}

331 E Kingsley St City of Ann Arbor Washtenaw County, MI UTM Zone 17N, NAD 83 Old Fourth Ward Historic
District

- Recommended Contributing to an Eligible District
 - Recommended Non-
- contributing to an Eligible District