

NATURALAREA PRESERVATION

Protecting and restoring Ann Arbor's natural areas and fostering an environmental ethic among its citizens

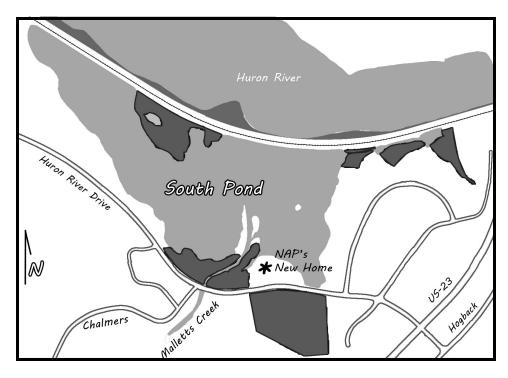
Volume 19, Number 1 Spring 2014

South Pond—Prairie, Pond, Marsh...Home

David Borneman

South Pond Nature Area holds some interesting stories – in terms of changes to the landscape, as well as NAP's relationship with the often overlooked habitat that exists there. In this issue of NAP News, we have combined the Park Focus article with the Coordinator's Corner, to take a closer look at South Pond's past, present and future.

May 24, 1819 - A survey team working for the U.S. Surveyor General begins crisscrossing the



After decades of serving as a retention pond to protect the Huron River from sediment and nutrients, South Pond is turning into a marsh.

land that will eventually become Ann Arbor Township, setting up a grid of 36 square mile "sections." The mission since 1796 had been to survey all the land in the Northwest Territory (northwest of the Ohio River) recently acquired from the Native Americans. As they trudged along, they made note of when they encountered trails, streams, rivers, prairies, or other landmarks. On that particu-

lar day in late May, perhaps on a bright sunny morning with the trees full of spring migrants and beautiful bird songs, the surveyors were marching north between sections 35 and 36 in the far southeast corner of Ann Arbor Township, plotting the mile-long border. The challenge for the survey team that day was to delineate a one-mile stretch of the north-south section line, as it crossed

CONTINUED ON PAGE 2

IN THIS ISSUE:

Park Focus: South Pond Page 1

Stewardship Calendar Pages 4-5

NAPpenings and Staff Updates Pages 7

16th Annual Garlic Mustard Weed-Out Day Page 8







A unit of the City of Ann Arbor Community Services Area, Parks and Recreation Services.

The mission of Natural Area Preservation is to protect and restore Ann Arbor's natural areas and to foster an environmental ethic among its citizens.

1831 Traver Road Ann Arbor, MI 48105 Phone: 734.794.6627 Fax: 734.997.1072 Email: NAP@a2gov.org Website: a2gov.org/NAP facebook.com/ann.arbor.NAP twitter.com/a2NAP

Manager:

David Borneman
Stewardship Specialist:

Becky Gajewski Inventory Staff:

> Dea Armstrong, Ornithologist Patrick Terry, Herpetologist

Volunteer and Outreach

Coordinator:

Tina Roselle

Outreach Assistants:

Dana Novak

Jessica Ruthenberg, Intern

Laura Mueller

Molly Notarianni

Quentin Turner

Renée Hytinen

Yousef Rabhi

Conservation Workers:

Ashley Craig Brandon Besteman Kegan Schildberg

Kevin Erdmann

Kristen Schotts, Intern

Robb Johnston

Natural Area Preservation is funded by the voter-approved 2013-2018 Park Maintenance & Capital Improvements Millage. the Huron River. That meant taking the line right up to the very edge of the riverbank, and then picking it up again on the far shore. At a distance of 30.50 chains (2013 feet) north of what would later become the corner of Hogback and Clark Roads, the surveyor entered this note into his log book, "Enter prairie." Continuing north another 31.77 chains (2097 feet) he then noted, "Set post on Huron," meaning that they had hit the edge of the river and placed a post there to mark the spot. This is the first known description of this particular piece of ground on the south bank of the Huron River; it was a "prairie" four-tenths of a mile wide. Today, we refer to this same patch of ground as "South Pond."

	AND THE RESIDENCE OF THE PROPERTY OF THE PROPE
, c+.:	
	Jour 2 South Ronge & Bast
Nom	Between Section 354 36
4.74	N.O 18 in dian
30.50	Extu Pravie
40.00	Set 1/2 mile Post - 1.0.20 S1 6.59 x 10.16 N
5800	loun 20 8 .
62,27	Set Post on Neile Housen
65.271	Set post on Naide Youran
68.50	Left Prance
g ,	7436 M.O. 2/3
•	otes from the 1819 survey of Ann Arbor lowing the extent of the prairie that
would be Sou	th Pond.

Clearly much has changed in the past 195 years. When the Dixboro Dam was built at the start of the 20th century, it flooded this "prairie," which may have actually been closer to either a "wet prairie" or a "sedge meadow" or a "fen" ecosystem. But it certainly wasn't a pond. "South Pond" was created by damming the river, the rising waters backing up through culverts under the railroad tracks next to the Gallup Bike Trail.

This flooded the mouth of Mallett's Creek, which drains the entire southwestern part of Ann Arbor, carrying sediment and nutrients from as far away as Briarwood Mall. Decades later, when US-23 was built and detoured around this wide, flooded part of the river, the construction rerouted Swift Run Drain so that it too emptied into South Pond, dumping its load of sediment and nutrients

Gone are many of the duck species that once dove for their food. Here now are the wading birds that hunt in the shallow waters.

into the impoundment. The "prairie" noted in 1819 had now become a full-fledged "retention pond," protecting the river from the direct hit of all the sediment and nutrients collected from these two urban watersheds, but concentrating those negative impacts instead into South Pond.

Rising above these low-lying parts of the South Pond region are several lovely little knolls often called "oak knobs." The glacial meltwater 12,000 years ago washed away the tiny clay particles from these high spots, creating sandy soils where oaks thrive, along with other things like blueberries, little bluestem grass, and other prairie grasses and wildflowers that need open, sunny, well-drained soils. The best remaining example of these sandy oak knobs in the immediate area is on the north shore of South Pond. next to the railroad tracks. Unfortunately, this location on the "wrong side of the tracks" (and the fence!) isolates this little woodland from the many park users who use the Gallup Bike Trail. It is, however, reachable by canoe from the south shore of South Pond, along Huron River Drive, where another small oak knob exists.

Birds at South Pond



Well over 100 species are known to use the small pond area south of the river during migration and breeding season. The site is reliable for Caspian Tern in the late summer and early fall. The most common shorebirds-Greater and Lesser Yellowlegs, Spotted and Solitary Sandpiper-can be seen on the sand bar that forms near the Chalmers Creek mouth. Double-crested Cormorant is often seen here as well. The site is also dependable for herons, Great Blue, Green and the stately Great Egret. More recently, Blackcrowned Night Herons have been found by patient birdwatchers who scan the shrubs along the edges.

This former "prairieturned-pond" is undergoing yet another significant change: after decades of serving as a retention pond to protect the Huron River from sediment and nutrients. South Pond is turning into a marsh. Gone are many of the duck species that once dove for their food. Here now are the wading birds that hunt in the shallow waters. Whether this is good or bad depends on one's fondness for ducks versus wading birds. It is what it is. If there is one lesson nature teaches us. it is that things are always changing. that's an important lesson to remember, lest we find ourselves clinging strongly to how things used to be.

The next change at

South Pond will be exciting for us at NAP: it is about to become our new home. At 3875 East Huron River Drive, on the southern oak knob, a lovely house was built in 1938, nestled amongst

Plants at South Pond

Former NAP Botanist, Bev Walters, looks back at NAP's significant finds at South Pond.

SOUTH POND OAK KNOB

I first learned about South Pond North from volunteer Joan Doman back in 1994. She was working on a plant list for the site and had found some interesting species. We met up at the oak knob along the railroad tracks on



the north shore of South Pond and beat our way through the interior, which was very overgrown with dogwood and honeysuckle. I wasn't very optimistic at first, but when we emerged into the open area by the railroad tracks I thought the area held more promise. In addition to wild lupine (Lupinus perennis) and hoary puccoon (Lithospermum ca-

nascens), big-bluestem and Indian grass were present. I subsequently learned that some rare plants were known from the area [(Leiberg's panic grass (Dichanthelium leibergii) and white gentian (Gentiana alba)]. With intensive invasive shrub removal and prescribed fire, the shrubby forest was transformed into an open savanna with a small prairie thriving along the railroad tracks. This is one site I always enjoy revisiting because I often find prairie or savanna species emerging that weren't there during our original surveys.

SOUTH POND WETLAND

While first walking the site I noticed the central portion of the wetland was infested with purple loosestrife, but some areas of high-quality vegetation were hanging on, including a large population of the rare hairy-fruited sedge (Carex trichocarpa). One day I recall finding myself face to face with a large Michigan lily (Lilium



michiganense) in full bloom. The American highbush-cranberry (Viburnum trilobum) growing in the wetlands was unexpected because it is much less common locally than the European highbush-cranberry (Viburnum opulus). Upland areas are home to some uncommon plants too - the yellow-pimpernel (Taenidia integerrima) and the round-leaved ragwort (Packera obovata).



VOLUNTEER STEWARDSHIP CALENDAR SPRING 2014

Volunteers assist NAP in all aspects of our work. Community involvement is vital to the success of NAP's conservation and education efforts. Please join us for one of these events!

For all of our **Stewardship Workdays**, please wear long pants and closed-toe shoes. Workdays are **free** and suitable for all ages. Minors must be accompanied by a guardian or have a signed release form. Contact NAP for release forms. Tools, snacks, and know-how provided.

MARCH

Sunday, March 2 Salamander Survey Kick-off Training Leslie Science & Nature Center 1831 Traver Road Noon to 2 p.m.

If you have some ID experience and are willing to get muddy, please help us monitor salamander population and the health of their habitats. Survey three to six times during early spring for a few hours. Register by Feb. 28.

Sunday, March 2 Frog and Toad Survey Kick-off Meeting Leslie Science & Nature Center 1831 Traver Road 3 to 5:30 p.m.

Join us to help monitor frog populations. Survey three to six times from early spring through June. No previous experience required. Family-friendly. Register by Feb. 28.



Tuesday, March 11 Stewards' Circle: Native Plant Propagation Bruegger's Bagels—709 N University Ave 7:30 to 8:30 a.m.

Join the Stewardship Network for a monthly informal discussion with volunteer and professional land stewards, and others interested in nature. Free and open to anyone. This month's topic: native plant propagation.

Saturday, March 15 Photo Monitoring Kick-off Leslie Science & Nature Center 1831 Traver Road 10 to 11:30 a.m.

Volunteer to take photos at specific locations each season to record and track the progress of restoration work. You must have your own digital camera. Join us at this informational meeting. Register by March 14.

Saturday, March 15 Workday Leader Training Leslie Science & Nature Center 1831 Traver Road Noon to 5:30 p.m.

For volunteers interested in leading and/or co-leading NAP volunteer stewardship workdays. An interest and background in ecology (and plant ID) is strongly desired, but not required. A commitment to preserving the environment, while fostering community and engaging the public are necessary. Dress for indoor and outdoor activities at this training. Minimum age of 18. Register by March 14.

APRIL

Saturday, April 5 Scarlett Mitchell Nature Area Workday 9 a.m. to noon

Help remove invasive plants and spread woodchips. Meet in the Scarlett Middle School parking lot off Lorraine Street.

Saturday, April 5 Dolph Nature Area Workday 9 a.m. to noon

Help cut back invasive shrubs and pull garlic mustard. Meet at the parking lot on the east side of Wagner Road, between Liberty and Jackson

Sunday, April 6 Black Pond Woods Workday 9 a.m. to noon

Join us to cut back invasive shrubs and pull garlic mustard. Meet us at the Leslie Science & Nature Center parking lot (1831 Traver Road).



Tuesday, April 8 Stewards' Circle: Political Action Bruegger's Bagels—709 N University Ave 7:30 to 8:30 a.m.

Join the Stewardship Network for a monthly informal discussion with volunteer and professional land stewards, and others interested in nature. Free and open to anyone. This month's topic: political action.

Thursday, April 10 Breeding Bird Survey Kick-Off Leslie Science & Nature Center 1831 Traver Road 7 to 8:30 p.m.

Some experience in bird ID necessary. Sign up for your favorite park and pick up materials for our annual survey. Please register by April 9.

Saturday, April 12 Stapp Nature Area Workday 9 a.m. to noon

Help remove garlic mustard, trim overgrowth, and spread woodchips. Meet in the parking lot of the Traverwood library in the section nearest the park.

Saturday, April 12 Onder Nature Area Workday 1 to 4 p.m.

Help remove invasive plants. Meet us at the park entrance on Brookside Drive off of Pontiac Trail.

Sunday, April 13 Turtle Steward Training Leslie Science & Nature Center 1831 Traver Road 2:30 to 5:30 p.m.

We'll cover ID, nest monitoring, and reporting observations. Dress for indoor and outdoor activities at this training. Register by April 11.

Saturday, April 19 Wurster Park Earth Day Workday 9 a.m. to noon

Help combat garlic mustard, and spread woodchips. Meet at the cul-de-sac of Edgewood Place off of West Davis Avenue.

Saturday, April 26 Arbor Day Workdays

Dolph Nature Area 9 a.m. to noon

Meet at the parking lot on the east side of Wagner Road, between Liberty and Jackson.

Mary Beth Doyle Nature Area 9 a.m. to noon

Meet at the end of Verle Avenue, west off of Platt Road between Packard and Ellsworth.

Barton Nature Area 1 to 4 p.m.

Meet at the Barton Dam parking lot at the corner of Huron River Drive and Bird Road.

Sunday, April 27 Earth Day Festival Leslie Science & Nature Center 1831 Traver Road Noon to 4 p.m.

A free, family-friendly event featuring displays from local organi-

zations; animal exhibits; handson activities; live entertainment; and green building features. All ages welcome. For more information, visit www.a2gov.org/green.

MAY



Thursday, May 8 Nature Hike: Barton Nature Area 7 to 8:30 p.m.

Join NAP and the Ann Arbor District Library for a nature walk in Barton Nature Area. Meet in the parking lot off of Huron Drive just north of the intersection with Bird Road.

Saturday, May 10 Barton Nature Area Workday 9 a.m. to noon

Help hand-pull invasive plants. Meet at the Barton Dam parking lot at the corner of Huron River Drive and Bird Road.

Saturday, May 10 Greenview Nature Area Workday 9 a.m. to noon

Help maintain trails and remove invasive plants. Meet on Greenview Drive, in front of the Project Grow gardens, across from Barnard Road.

Saturday, May 10 Black Pond Woods Workday 1 to 4 p.m.

Lend a hand removing invasive plants. Meet us at the Leslie Science & Nature Center parking lot, 1831 Traver Road.



Tuesday, May 13 Stewards' Circle: Funding Land Preservation Bruegger's Bagels-709 N University Ave 7:30 to 8:30 a.m.

Join the Stewardship Network's Huron Arbor cluster for a

monthly informal discussion with volunteer and professional land stewards, plus others interested in nature. Free and open to anyone interested. This month's topic: funding land preservation.

Friday, May 16 Bird Walk: Gallup Park 6 to 8 p.m.

Free for all ages and family-friendly! Bring binoculars if you have them, but they are not necessary. Meet at the paddleboat dock in Gallup near the canoe livery.

Saturday, May 17 Furstenberg Native Garden Workday Noon to 3 p.m.

Help us weed and preserve this native garden. Meet in the parking lot off Fuller Road, across from Huron High School.

Saturday, May 17 Adopt-a-Park Kick-Off and Downtown Blooms Day Various locations 9 a.m. to noon

Help beautify Ann Arbor at your neighborhood park or downtown! For Adopt-a-Park Kick-off information call 734.794.6627 or email Adopt-a-Park@a2gov.org. For Downtown Blooms information call GIVE 365 at 734.794.6445 or email volunteer@a2gov.org.

Sunday, May 18 Bluffs Nature Area Workday Noon to 3 p.m.

Help remove spring invasive plants. Meet at the entrance off of Sunset.

Saturday, May 31 Bird Walk: Wheeler Service Center 7:30 to 9:30 a.m.

Look for birds at the old landfill site – a great bird-watching spot! Free, and family-friendly. Bring binoculars if you have them, but they are not necessary. Come prepared to walk in tall grasses. Meet in the small parking lot to the right, off the main entrance to the Material Recovery Facility off of Platt Road just south of Ellsworth.

Continuing Changes at South Pond

CONTINUED FROM PAGE 3

the large white oak trees. This year NAP, Adopt-A-Park, and GIVE 365 will relocate our offices to this house. From the large back windows overlooking South Pond, one can see across the water toward Gallup Park to the north, and the sister oak knob isolated by the railroad. Birders can enjoy over 100 species of birds that have been recorded there by NAP volunteers over the years, including many herons, egrets, night-herons, and shorebirds.

After 19 years at the Leslie Science and Nature Center, it's time for a new home. With the growth of programming at LSNC over the years, they desperately need the office and storage space currently occupied by NAP. We have enjoyed a wonderful partnership with LSNC these many years. Many good friendships have been made. Much collaboration and synergy were enjoyed. And I personally have treasured my close kinship with the majestic walnut tree that has graced my view out the window every single morning. A big part of me wishes that NAP could stay here at LSNC. It's been a good home for us for nearly two decades. But nothing stays the same. Things are always changing. South Pond is now our new home, or will be later this spring, as soon as all the renovations are completed. There will be new opportunities with our new home, and new challenges. We will figure out how to deal with them, and relish the newness that comes with any change.

We don't yet have a move-in date for our new home, as the 76-year-old building needs a few updates before NAP can set up shop. Once these renovations are made, we hope to officially invite our volunteers to an Open House to celebrate the start of the next chapter in the story of NAP. Watch this space!

Herps at South Pond




As EARLY AS MARCH, male chorus frogs and spring peepers can be heard calling from the marshes as they search for mates and, soon after, their larva can be found in the shallows. Other species' choruses can be heard later in the year such as the low-melodic trill of the gray tree frog and the low-pitch bass of the American bullfrog. Eastern American toads and green frogs also make their homes in this landscape.



THE MICHIGAN STATE REPTILE, the painted turtle, is regularly observed basking and snapping turtles are occasionally seen searching for places to nest. Perhaps the most remarkable species observed in this area is the queen snake. Queen snakes are a light brown to beautiful steel gray with light-yellow bellies. Three darks stripes extend down its sides and back, and four dark stripes extend down its belly. These stripes aptly give this species the name Regina septemvittata, meaning "queen with seven stripes".

Get Punches for Prizes!

This year when you volunteer with NAP, make sure to get your card punched! Collect three punches (at three different kinds of activities) to win a prize at the Annual Volunteer Appreciation Potluck. The more punches you collect (for different kinds of activities) the bigger the prizes! Try some new activities, all listed on the back of the card. Cards will be available at all NAP events (don't worry if you forget your card—you can collect punches on more than one card).



Volunteer opportunities are listed on our website: http://www.a2gov.org/NAP, on our Facebook page: http://facebook.com/ann.arbor.NAP and in the newsletter. For more information contact NAP at 734.794.6627 or NAP@a2gov.org.

NAPpenings

Welcome, new Park Stewards!

Brooks Curtis $Sunset\ Brooks\ Nature\ Area$

Brian Derstine Cedar Bend Nature Area

Tim Furbacher Bluffs Nature Area

Curtis Vincze Huron Hills Golf Course

Jim Vincze Huron Hills Golf Course

Jeff Vornhagen Leslie Woods Nature Area

Thank you!

Many thanks to the groups who volunteered with NAP recently. We could not make such a difference without you! Dicken Elementary School Emerson School EMU Bio 226 EMU Vision EMU Wetlands Bio 413/513 UM Econ 108 UM Triangle Fraternity



STAFF UPDATES

WELCOME...



PATRICK TERRY Herpetologist

Since my time as an Eagle Scout in Alaska I have been devoted to conservation. I am a graduate student at Eastern Michigan University,

where I am researching the origin of Michigan's redeared slider turtle. I am excited for my future work with Ann Arbor's amphibians and reptiles.



BRANDON BESTEMAN Field Crew

I grew up in the Grand Rapids area and graduated from Cornerstone University with a BS in Environmental Biology. For the past year and a half I

worked in North Carolina for The Nature Conservancy. I am glad to be back in Michigan and to have the opportunity to work for NAP.



KEVIN ERDMANN Field Crew

I am a graduate of the University of Michigan with a BA in environmental studies. Since graduation I have worked for the Huron-Clinton Metropolitan

Authority and the Matthaei Botanical Gardens. I am excited for the opportunity to gain more ecological restoration experience in Ann Arbor's beautiful natural areas.

FAREWELL...



DAVID MIFSUD Herpetologist

A lot has changed since I started here almost 14 years ago and I am proud of what we accomplished. My company, Herpetological Resource Man-

agement, has grown to be a significant contributor to Michigan herp conservation, limiting the time I can spend with NAP. It has been an honor and privilege being the City's herpetologist. I'm excited to pass the torch over to Patrick, a dedicated and passionate individual. I look forward to continuing to support NAP in a consulting role.



ANAT BELASEN Field Biologist

I have truly enjoyed working to monitor and protect our local herpetofauna. I have begun a PhD in Ecology and Evolutionary Biology at the University

of Michigan, in which I am studying amphibians in the Atlantic Forest of Brazil. I hope to remain involved with NAP, and plan to continue to do my part to educate the public about the important roles herps play in ecosystems and broader conservation.



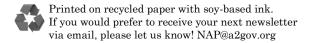
PENELOPE RICHARDSON-BRISTOL Workday Coordinator

My time at NAP was far too short and I already miss my position as the Workday Coor-

dinator! I enjoyed working with and learning from all of the staff and dedicated volunteers. While I am not currently living in Ann Arbor, I still plan to come back to volunteer whenever I get a chance.

Natural Area Preservation

City of Ann Arbor 1831 Traver Road Ann Arbor, MI 48105 Return Service Requested PRSRT STD U.S. POSTAGE PAID ANN ARBOR, MI PERMIT NO. 178









SATURDAY, MAY 3, 2014, 10 A.M TO 1 P.M.

Garlic Mustard Weed-Out Day (GMWOD) is an annual celebration in which volunteers hand-pull invasive garlic mustard in natural areas all around Ann Arbor! Garlic mustard is an aggressive invasive plant which can quickly crowd out native foliage and decrease species diversity in the woods. Identifying and pulling garlic mustard is fun and easy for all ages, so this is a great volunteer opportunity for families!

GARLIC MUSTARD WEED-OUT DAY 2014 PARTICIPATING PARKS:

ARGO NATURE AREA - Meet in the Argo Canoe Livery parking lot near the entrance to the woods. 1055 Longshore Drive.

BIRD HILLS NATURE AREA - Meet at the Bird Road entrance, west of Huron River Drive (additional parking at the Barton Nature Area Dam entrance).

CEDAR BEND NATURE AREA - Meet us at the Island Park parking lot, at the end of Island Drive, just northeast (and across the river from) Fuller Rd and Maiden Lane.

HANNAH NATURE AREA - Meet at the west end of Bath Street, west of 7th (between Miller and Huron).

HURON PARKWAY NATURE AREA - Meet in front of 3470 Woodland Road off of East Huron River Drive.

MILLER NATURE AREA - Meet at the Arborview Boulevard entrance, just east of Wildwood Avenue.

LESLIE WOODS - Meet at the north end of Upland Drive, just north of Plymouth Road.