

# Michigan SHPO Architectural Properties Identification Form

Property Overview and Location

Street Address	411 North State	411 North State Street				
City/Township, State, Zip Code	City of Ann Arbo	City of Ann Arbor, Michigan, 48104				
County	Washtenaw Cou	unty				
Assessor's Parcel #	09-09-29-103-0	11				
Latitude/Longitude (to the 6 <sup>th</sup> dec	cimal point)	Lat:42.2829660	Long: -8	3.744540		
Ownership Private	Public-Local	Public-State	Public-Federal	Multiple		

# **Property Type**

	Structure
Commercial	
Residential 🖂	Object
Industrial	
Other 🗌	

### **Architectural Information**

Construction Date	1892-1898		
Architectural Style	Queen Anne		
Building Form	T-shape		
Roof Form	Cross-gable		
Roof Materials	Asphalt shingle		
Exterior Wall Materials	Aluminum siding		
Foundation Materials	Cut stone block		
Window Materials	Wood		
Window Type	Bay, four-over-four, one-over-		
	one		
Outbuildings	Yes 🛛 🛛 No 🗌		
Number/Type:	1-Garage/Barn		



(Insert primary photograph below.)

# Eligibility

Individually Elig	ible	Criterior	riterion A		on B	Criterion	C Cr	iterion D		
	Criteria Considerations:		a. 🗌	b. 🗌 c. 🗌	] d. 🗌 e.	fg. [				
Component of a	а	Contribu	iting to	Non-c	ontributing	Historic [	District Name:			
Historic District		a district	: 🖾	to a di	strict	Old Four	th Ward			
Not Eligible										
Area(s) of Sign	ificanc	e								
Period(s) of Sig	nificar	nce	1824-1	944						
Integrity – Does the property possess into			ntegrity i	in all or son	ne of the 7	aspects?				
Location	Desi	gn 🖂	Materia	als 🗌	Workman	ship 🛛	Setting 🖂	Feeling 🖂	Association	$\boxtimes$
General Integri	ty:		Intact		Altered Moved		] Date(s):			
Historic Name										
Current/Commo	Current/Common Name 411 No			orth Stat	e Street					
Historic/Origina	l Own	er								
Historic Building			Domes	tic/Sing	le Dwelling					
Current Building Use Domes			tic/Multi	ple Dwellin	g					
Architect/Engineer/Designer										
Builder/Contractor										
Survey Date	te 11/15/2023 R		ecorded	By Mer	edith McCu	ulley	Agency Repo	ort #		

For SHPO Use Only SHPO Concurrence?: Y / N Date:

Form date: 6/25/2019

Provide a detailed description of the property, including all character defining features and any accessory resources.

Located on the west side of North State Street, the two-and-a-half-story, late Queen Anne-style multiple dwelling at 411 North State Street has a cruciform plan, an asymmetrical facade, a coursed stone foundation, aluminum siding, and an asphalt cross-gable roof. The central rear wing is lower and narrower than the central front wing. An interior brick chimney pierces the eastern roof ridge, a brick exterior end chimney rises along the north elevation, and a brick interior end chimney pierces the roof ridge near the south end of the house. The partial-width front porch features a hipped roof supported by square wood posts that rest on concrete and uncoursed stone half walls. The off-center front entrance contains a paneled door. A wooden staircase rises along the south elevation, providing access to a second-story deck within the southwest corner and also to a door in the half-story of the south gable. A small patio with a concrete deck and uncoursed stone foundation is located on the south elevation. The house generally contains single and paired four-over-four wood sash windows. Within the front gable is a pair of one-over-onesash windows. There are also two single-pane windows in the north elevation. A one-story, hip-roofed bay window projects from the south half of the front facade. Between 1899 and 1908, a two-story semi-heaxagonal projection was added to the north elevation, and a one-story semi-hexagonal projection was added to the north elevation, and a one-story semi-hexagonal projection was added to the north elevation by brick piers. There is a small, one-story addition within the northwest corner of the house.

A , parge coated 1900 frame, one-and-one-half story, front-gabled outbuilding stands in the northwest corner of the parcel. It is clad with wooden weatherboard siding and has two double-leaf wooden doors with strap hinges. Above the south door is a small wooden door also with strap hinges. A four-pane window lights the gable peak.

#### **History of the Resource**

Provide information on previous owners, land use, construction and alteration dates in a narrative format. <u>This is required</u> for all intensive level surveys and designation and recommended for other identification efforts.

This house was built between 1892 and 1898. That year, an A. Kearney lived in the house. The 1900 census shows an Ambrose Kearney (a groceryman) owning the house and living there with his wife Mary, his stepdaughter and stepson, and a servant. Ambrose Kearney continued to reside in the house in 1908. In 1910, his widow Mary owned the house and lived there with her three grandchildren and a servant. Abraham Beltz owned the house in 1920, living there with his wife Lena, their son, and four roomers. In 1930, William Doll (a laborer/contractor) owned the house, living there with his wife Anna and their four sons. They rented space in the house to four other families. These included Richard Gimm (a mechanic), his wife Helen, and their son; Frank Yedeley (a plumber) and his wife Florance; Robert Funkhauser, his wife Maud, and their daughter; and William Thompson (in the laundry industry), his wife Mary, and their son and daughter. William Doll, now an interior decorator, continued to live at the house along with various lodgers into the late 1940s.

#### Statement of Significance/Recommendation of Eligibility

Provide a detailed explanation of the property's eligibility for the National Register, including an evaluation under at least one of the four criteria, discussion of the seven aspects of integrity, and recommendations about eligibility. <u>This is required for all properties</u>.

This dwelling is recommended for inclusion as a contributing resource to the National Register-eligible Old Fourth Ward Historic District under Criterion C due to its high degree of integrity in terms of location, design, workmanship, setting, feeling, and association.

The garage is recommended as a contributing resource to the National Register-eligible Old Fourth Ward Historic District due to its integrity of location, design, materials, workmanship, setting, feeling and association.

#### References

List references used to research and evaluate the individual property.

Mills, Glen V.

1898 Glen V. Mills' Ann Arbor City Directory (Ann Arbor, Michigan: Glen V. Mills, Publisher). https://aadl.org/directory-1898-aa-glen\_v\_mills.

R. L. Polk & Co.

- 1908 R. L. Polk & Co.'s Directory of Ann Arbor, Ypsilanti and Washtenaw County (Detroit, Michigan: R.L. Polk & Company, Publishers). https://aadl.org/directory-1908-aa\_ypsi\_washtenaw-polk.
- 1947 Polk's Ann Arbor City Directory 1947 (Detroit, Michigan: R.L. Polk & Company, Publishers). https://aadl.org/directory-1947-aa-polk.

Sanborn Map Company

- 1892 Insurance Map from Ann Arbor, Washtenaw County, Michigan. New York, NY: Sanborn Map Company.
- 1899 Insurance Map from Ann Arbor, Washtenaw County, Michigan. New York, NY: Sanborn Map Company.

United States Census Bureau

- 1900 Twelfth Census of the United States: Schedule No. 1—Population. www.Ancestry.com.
- 1910 Thirteenth Census of the United States: 1910 Population Schedule. www.Ancestry.com.
- 1920 Fourteenth Census of the United States: 1920 Population Schedule. www.Ancestry.com.

1930 Fifteenth Census of the United States: 1930 Population Schedule. www.Ancestry.com.

1940 Sixteenth Census of the United States: 1940 Population Schedule. www.Ancestry.com.





Street Address	418 North State Street				
City/Township, State, Zip Code	City of Ann Arbor, Michigan, 48104				
County	Washtenaw (	County			
Assessor's Parcel #	09-09-28-202-012				
Latitude/Longitude (to the 6 <sup>th</sup> dec	cimal point)	Lat:42.	2829649	Long: -83.7444129	
Ownership Private	Public-Local		Public-State	Public-Federal	Multiple

(Insert primary photograph below.)

# Property Type

Building 🛛 select sub-type below	Structure
Commercial	
Residential 🖂	Object
Industrial 🗌	
Other	

# **Architectural Information**

Construction Date	ca. 1855		
Architectural Style	Greek Revival		
Building Form	Rectilinear		
Roof Form	Hip		
Roof Materials	Asphalt shingle		
Exterior Wall Materials	Stucco, aluminum siding		
Foundation Materials	Parge coated		
Window Materials	Wood		
Window Type	One-over-one		
Outbuildings	Yes 🛛 No 🗌		
Number/Type:	1-Garage		
Window Type Outbuildings	One-over-one Yes 🛛 No 🗌		



# Eligibility

Individually Eligible	Criterion A	Criterio	on B	Criterion C	Criterion D	]	
Criteria Considera	ations:	a. 🗆	b. 🗌 c. 🗌 d	I.			
Component of a Historic District	Contributing district	to a Non-co	ontributing strict	Historic District Na Old Fourth Ward	ame:		
Not Eligible 🗌							
Area(s) of Signific	cance						
Period(s) of Signi	ficance	1824-1944	24-1944				
Integrity – Does t	he property po			e of the 7 aspects?			
Location 🛛 Design 🖾 Mate		Materials	Workman	ship 🛛 Setting	Feeling	$\boxtimes$ Association $\boxtimes$	
General Integrity:		Intact 🖂	Altered	Mov	ed 🗌	Date(s):	
Historic Name		30 North Stat	e Street				
Current/Common	Name	418 North Sta	ate Street				
Historic/Original Owner Newt		Newton A. Pr	Newton A. Prudden				
Historic Building Use Dome		Domestic/Single Dwelling					
Current Building Use Dome		Domestic/Sin	gle Dwelling				
Architect/Engineer/Designer							
Builder/Contracto	r						
a Historic District Not Eligible Area(s) of Signific Period(s) of Signi Integrity – Does t Location General Integrity: Historic Name Current/Common Historic/Original C Historic Building I Current Building I Architect/Enginee	district cance ficance he property po Design Name Dwner Jse Jse er/Designer	to a dis 1824-1944 Dissess integrity Materials Intact 30 North Stat 418 North Stat Newton A. Pr Domestic/Sin	y in all or som Workmans Altered [ e Street ate Street udden gle Dwelling	e of the 7 aspects? ship ⊠ Setting			

Survey Date	11/14/2023	Recorded By	Meredith McCulley	Agency Report #	

For SHPO Use Only	SHPO Concurrence?: Y / N	Date:

Form date: 6/25/2019

Provide a detailed description of the property, including all character defining features and any accessory resources.

Located on the east side of North State Street, between Lawrence and East Kingsley Streets, the two-story, Greek Revival-style single dwelling has an asymmetrical façade, a stuccoed brick foundation, stuccoed brick walls, a wide architrave, and a low-pitched asphalt hipped roof. A brick interior chimney pierces the north roof slope. On the rear/east elevation is a two-story wing clad with siding. The off-center front entrance features a paneled wood door surrounded by sidelights and a transom. It is accessed via concrete steps and a wooden stoop. The remainder of the façade/west elevation contains evenly spaced one-over-one wood sash windows—two north of the entrance and three on the second story. A side entrance in the south elevation contains a half-light paneled door. The cellar access is located on the north elevation. The house generally contains single one-over-one wood sash windows.

A post-1925 one-story, concrete block garage stands east of the house. It has a flat roof and at least three, wooden, double-leaf doors that are large enough to accommodate a small vehicle.

#### History of the Resource

Provide information on previous owners, land use, construction and alteration dates in a narrative format. <u>This is required</u> for all intensive level surveys and designation and recommended for other identification efforts.

The Newton A. Prudden house is one of a small group of stuccoed Greek Revival houses built in this neighborhood in the 1840s and 1850s. The house dates to the mid-1850s and was constructed of adobe brick like its neighbor at 602 Lawrence Street. As such, it is one of only two known examples of adobe houses in Ann Arbor proper. It originally had a gable roof that was altered into the present hipped shape after the Civil War.

In 1860, this house is listed as the home of Newton A. Prudden, fruit dealer, apiarist, and manufacturer of water filters. In the 1880s, after Prudden's death, his nephew Newton F. Prudden took over the business and lived in the house with his aunt, renting out part of the house to a series of tenants. In 1893, he traded the house for a farm in Chelsea.

Teamster Erastus White rented the house in the mid to late 1890s followed by the family of foreman William Leonard in 1900, the family of widow Rose E. Maier in 1902, and UofM janitor John Staebler and his wife Carrie in 1908. Succeeding tenants changed every few years until 1926 when widow Helen Tracy and her daughter Frances, a nurse, moved in. Like most of the other houses on this block, this house was converted to a boarding house in the 20th century. The house was divided into three apartments by 1940 and appears to continue as a rental property today.

Local author Louis W. Doll purchased the house in 1938 from the Home Owners Loan Corporation, an agency that handled the property of banks that failed during the Depression. Doll renovated the house repurposing beams from the original roof, removing a deteriorated side addition, and replacing the entry with a "colonial" door that was featured on the cover of House Beautiful in September 1937.

#### Statement of Significance/Recommendation of Eligibility

Provide a detailed explanation of the property's eligibility for the National Register, including an evaluation under at least one of the four criteria, discussion of the seven aspects of integrity, and recommendations about eligibility. <u>This is required for all properties</u>.

This dwelling is recommended for inclusion as a contributing resource to National Register-eligible Old Fourth Ward Historic District under Criterion C due to its high degree of integrity in terms of location, design, materials, workmanship, setting, feeling, and association.

The simple garage retains integrity but is recommended as a non-contributing resource to the National Registereligible Old Fourth Ward Historic District due to its boxy, flat-roofed form, which contrasts strongly with the hipped and gabled structures that characterize the district.

#### References

List references used to research and evaluate the individual property.

Ann Arbor District Library "Newton A. Prudden House, 1854." Electronic document, https://aadl.org/node/236305. 2024 Ann Arbor Historic District Commission 1982 Old Fourth Ward Historic District. September 1982. Mills, Glen V. Glen V. Mills Ann Arbor and Ypsilanti Directory (Ann Arbor, Michigan: Glen V. Mills, Publisher). 1895 https://aadl.org/directory-1895-aa\_ypsi-glen\_v\_mills. 1899 Glen V. Mills' Ann Arbor and Ypsilanti City Directory (Ann Arbor, Michigan: Glen V. Mills, Publisher). https://aadl.org/directory-1899-aa\_ypsi-glen\_v\_mills. 1900 Glen V. Mills' Ann Arbor City Directory (Ann Arbor, Michigan: Glen V. Mills, Publisher). https://aadl.org/directory-1900-aa-glen\_v\_mills. 1902 Glen V. Mills' Ann Arbor City Directory (Ann Arbor, Michigan: Glen V. Mills, Publisher). https://aadl.org/directory-1902-aa-glen v mills. R. L. Polk & Co. 1908 R. L. Polk & Co.'s Directory of Ann Arbor, Ypsilanti and Washtenaw County (Detroit, Michigan: R.L. Polk & Company, Publishers). https://aadl.org/directory-1908-aa\_ypsi\_washtenaw-polk. 1945 Polk's Ann Arbor City Directory 1945 (Detroit, Michigan: R.L. Polk & Company, Publishers). https://aadl.org/directory-1945-aa-polk. The Wendell Directory Company 1883-84 The Washtenaw County Directory (Ann Arbor, Michigan: The Wendell Directory Company, Publisher). https://aadl.org/directory-1883 1884-aa ypsi washtenaw-wendell.

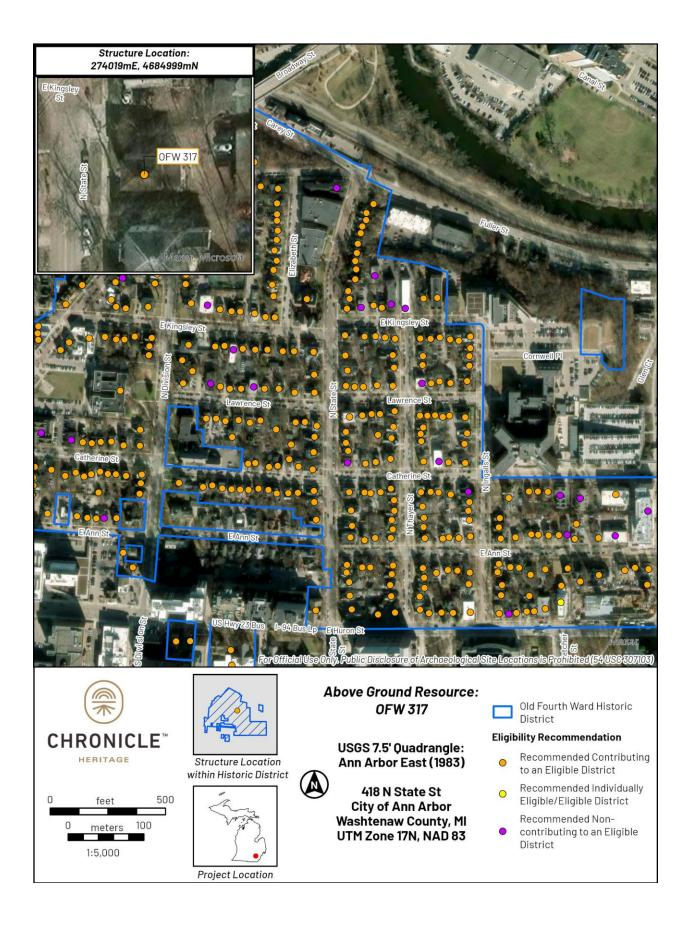




Figure 1. Garage, looking east




Street Address	419 North State S	Street			
City/Township, State, Zip Code	City of Ann Arbor, Michigan, 48104				
County	Washtenaw Cour	nty			
Assessor's Parcel #	09-09-29-103-012				
Latitude/Longitude (to the 6th dec	imal point) Lat	:42.2829509	Long: -83.7442460		
Ownership Private	Public-Local	Public-State	Public-Federal	Multiple	

# Property Type

Building Select sub-type below Commercial	Structure
Residential 🗵	Object
Industrial	· _
Other 🗌	

# **Architectural Information**

Construction Date	1892-1898			
Architectural Style	Queen Anne			
Building Form	Irregular			
Roof Form	Cross-gable			
Roof Materials	Asphalt shingle			
Exterior Wall Materials	Aluminum siding			
Foundation Materials	Uncoursed stone, parge			
	coated			
Window Materials	Wood			
Window Type	One-over-one, bay, box,			
	awning			
Outbuildings	Yes 🛛 🛛 No 🗌			
Number/Type:	1-Garage			



# Eligibility

Individually Eligible	Criterion A		Criterion B	] Criterion	C 🗌 Cri	terion D	]	
Criteria Considerations:		a. 🗌 b. 🗌 c.	🗌 d. 🗌 e. 🗌	] f. 🗌 g. 🗌				
Component of a Historic District	Contributing to a district ⊠		Non-contributing to a district	g Historic Old Four	District Name: th Ward			
Not Eligible								
Area(s) of Signi	ficance							
Period(s) of Sig	nificance	1824	-1944					
Integrity – Does	the property p	ossess	s integrity in all or	some of the 7	aspects?			
Location	Design 🛛	Mate	rials 🗌 🛛 Work	manship 🛛	Setting	Feeling	$\bowtie$	Association 🛛
General Integrity: Intact		: 🗌 🛛 🛛 Alte	ered 🛛	Moved		Date(s	):	
Historic Name								
Current/Commo	on Name	4191	North State Street	t				
Historic/Origina	Owner							
Historic Building Use Domestic/Multiple Dwelli			elling					
Current Building Use Domestic/Multiple Dwelling			elling					
Architect/Engineer/Designer								
Builder/Contractor								
Survev Date	11/13/2023		Recorded By	Meredith McC	ullev	Agency F	Report #	

Provide a detailed description of the property, including all character defining features and any accessory resources.

Located at the southwest corner of North State and East Kingsley Streets, the two-and-a-half-story, Queen Annestyle multiple dwelling at 419 North State Street features a stone foundation, aluminum siding, cornice returns, and an asphalt cross-gable roof. The main body of the house is side-gabled. A front-gabled wing projects from the north end of the front/east façade, and a larger front-gabled wing extends from the rear elevation. Just north of the rear wing is a two-story turret with a conical roof which was added between 1899 and 1908. To the west of the rear wing and turret is a large addition which rests on a concrete foundation. It was built between 1916 and 1925. A one-story, three-sided, hipped-roof projection extends from the south end of the front/east façade. Within the southwest corner of the house is a brick interior chimney. The main entrance is located in the east elevation. It contains a wooden door with a plate glass window. The aluminum siding around the main entrance has recently been replaced with wood siding; the front porch has also been recently replaced. The one-story porch has a hipped roof supported by wooden Tuscan columns. Attached to the south end of the porch is a shed roof which covers the basement access. Located beneath the turret, in the north elevation, is a recessed side entrance accessed via a set of wide, wooden steps. It contains the same style of door as the main entrance. At the eastern end of the north elevation is a metal staircase that serves as a fire escape. The house generally contains single and paired one-over-one wood sash windows. A window within the north gable of the main body of the house (which serves as a fire escape) has been replaced with a vinyl sash window. A gabled wall dormer is located on the east and south elevations.

South of the house is a post-1925 one-story garage that faces east. The garage has a flat roof disguised by an asphalt shingle pent roof parapet. Four wooden garage doors, each with a ribbon of lights at the top, spans the façade.

#### **History of the Resource**

Provide information on previous owners, land use, construction and alteration dates in a narrative format. <u>This is required</u> for all intensive level surveys and designation and recommended for other identification efforts.

Located in an area called Bower's Addition on the 1892 Sanborn map, this house first appears on the 1899 Sanborn. It was built between 1892 and 1898. That year, an M.P. Davidson resided in the house. A 1908 city directory listed Mrs. Catherine Bush, Mrs. Jennie Fredericks (a dressmaker), and Ellen Morse at this address. In 1910, Ellen Morse owned the house, and Mary Hughes (saleswoman at a wallpaper store), Scharlott Bird (an author), Jennie Frederick (a dressmaker), David Shaborz (a house carpenter), and Gertrude Deusing (plain sewing) and her daughter rented space in the house. The following year, Ellen Morse donated the house to the Sisters of Mercy for the first St. Joseph's Hospital. It served as St. Joseph's Sanitarium until 1914, when the hospital was relocated to a new facility on Ingalls Street.

The 1915 city directory lists the house as vacant but by 1917, it was occupied by the family of Joseph Freeman, as well as roomer Joseph Snay. In the 1920s, it operated as the Anna Bostford Bach Home with Mrs. Grace E. Bauer serving as matron. By 1930, the house was known as the Russell Apartments and included eight units. The following people rented space in the house in 1930: Edith Wallace (a hospital nurse) and her nephew, Gerald W. Fox (a university instructor) and his wife Margaret, Newton S. Bement (sp?) (a university teacher) and his wife Mildred, Jeanette Young (a public school teacher), Grace M. Eager (a public school teacher), Eunice Wissman (a public school teacher) and a roomer named Mary Shekell (a public school teacher), Oscar Carlson (a university instructor) and his wife Eleanor, Frank O. Epley (a grocery store clerk) and his wife Kathleen and their daughter and son, and Richard Wuerfel (apartment caretaker). By 1940, the apartment building was renamed as Waterman Apartments, and occupied by five young couples: Wayne Hybarger (a men's clothing clerk) and his wife Frances (a private hospital nurse); Edwin H. Spencer (a newspaper reporter) and his wife Pauline K.; Louis Osborn (a city water department clerk) and his wife Angella (a private hospital nurse); Francis Steward (refrigerator sales and service) and his wife Virginia; and Richard Heusel (a cigar store clerk) and his wife Sarabess. James Dalley, the caretaker of the building, and his wife Elizabeth lived in an apartment in the basement. The house remains a rental property today.

#### Statement of Significance/Recommendation of Eligibility

Provide a detailed explanation of the property's eligibility for the National Register, including an evaluation under at least one of the four criteria, discussion of the seven aspects of integrity, and recommendations about eligibility. <u>This is required for all properties</u>.

This dwelling is recommended for inclusion as a contributing resource to National Register-eligible Old Fourth Ward Historic District under Criterion C due to its high degree of integrity in terms of location, design, workmanship, setting, feeling, and association.

The garage retains integrity but is recommended as a non-contributing resource to the National Register-eligible Old Fourth Ward Historic District due to its boxy form and asphalt shingle parapet, which contrasts strongly with the hipped and gabled structures that characterize the district.

#### References

List references used to research and evaluate the individual property.

- Ann Arbor District Library
- 2024 "Ellen Morse House." Electronic document, https://aadl.org/aafounders\_co-op.

Mills, Glen V.

1898 Glen V. Mills' Ann Arbor City Directory (Ann Arbor, Michigan: Glen V. Mills, Publisher). https://aadl.org/directory-1898-aa-glen\_v\_mills.

#### R. L. Polk & Co.

- 1908 R. L. Polk & Co.'s Directory of Ann Arbor, Ypsilanti and Washtenaw County (Detroit, Michigan: R.L. Polk & Company, Publishers). https://aadl.org/directory-1908-aa\_ypsi\_washtenaw-polk.
- 1915 Polk's Ann Arbor City Directory (Detroit, Michigan: R.L. Polk & Company, Publishers). https://aadl.org/directory-1915-aa\_polk.
- 1917 Polk's Ann Arbor City Directory (Detroit, Michigan: R.L. Polk & Company, Publishers). https://aadl.org/directory-1917-aa\_polk.
- 1920 R.L. Polk & Co.'s Ann Arbor, Ypsilanti and Washtenaw County Directory (Detroit, Michigan: R.L. Polk & Company, Publishers). https://aadl.org/directory-1920-aa\_ypsi\_washtenaw-polk.
- 1925 Polk's Ann Arbor City Directory 1925 (Detroit, Michigan: R.L. Polk & Company, Publishers). https://aadl.org/directory-1925-aa\_polk.
- 1930 Polk's Ann Arbor City Directory Including Ypsilanti (Detroit, Michigan: R.L. Polk & Company, Publishers). https://aadl.org/directory-1930-aa\_ypsi-polk.
- 1940 Polk's Ann Arbor City Directory 1940 Including Ypsilanti (Detroit, Michigan: R.L. Polk & Company, Publishers). https://aadl.org/directory-1940-aa\_ypsi-polk.

#### Sanborn Map Company

- 1892 Insurance Map from Ann Arbor, Washtenaw County, Michigan. New York, NY: Sanborn Map Company.
- 1899 Insurance Map from Ann Arbor, Washtenaw County, Michigan. New York, NY: Sanborn Map Company.

#### United States Census Bureau

- 1910 Thirteenth Census of the United States: Schedule No. 1—Population. www.Ancestry.com.
- 1930 Fifteenth Census of the United States: 1920 Population Schedule. www.Ancestry.com.
- 1940 Sixteenth Census of the United States: 1920 Population Schedule. www.Ancestry.com.





Figure 1. Garage, looking west



Street Address	424 North State Street				
City/Township, State, Zip Code	City of Ann Arbor, Michigan, 48104				
County	Washtenaw County				
Assessor's Parcel # 09-09-28-202-011					
Latitude/Longitude (to the 6 <sup>th</sup> dec	cimal point) Lat:42.2840160 Long: -83.7415840				
Ownership Private	Public-Local Public-State Public-Federal Multiple				

# **Property Type**

Building 🛛 select sub-type below Commercial 🗌	Structure
Residential 🖂	Object
Industrial	· _
Other 🗌	

# **Architectural Information**

Construction Date	ca. 1895				
Architectural Style	Vernacular				
Building Form	Rectilinear				
Roof Form	Front-gable				
Roof Materials	Asphalt shingle				
Exterior Wall Materials	Asbestos				
Foundation Materials	Parge coated				
Window Materials	Wood, vinyl				
Window Type	One-over-one, six-over-six,				
	four-over-four, casement				
Outbuildings	Yes 🗌 🛛 No 🖂				
Number/Type:	NA				



# Eligibility

Individually Eligible	Criterion A		Criterion B	Criterion C	terion D		
Criteria Considerations:							
				d. 📋 e. 🔄 f. 🔄 g. 📋			
Component of	Contributing	to a	Non-contributing	Historic District Name:			
a Historic	district 🛛		to a district	Old Fourth Ward			
District							
Not Eligible							
Area(s) of Signif	icance						
Period(s) of Sigr		1824	-1944				
Integrity – Does	the property p	ossess	s integrity in all or som	e of the 7 aspects?			
Location	Design 🛛	Mate	rials 🗌 🛛 Workman	ship 🛛 🛛 Setting 🖾	Feeling 🛛 Association 🖂		
General Integrity	/:	Intact	Altered [	Moved 🗌	Date(s):		
Historic Name							
Current/Commo	n Name	424	North State Street				
Historic/Original	Owner						
Historic Building Use Domestic/Single Dwelling			estic/Single Dwelling				
Current Building	Use	Dom	estic/Multiple Dwelling	]			
Architect/Engine	eer/Designer						
Builder/Contractor							
Survey Date	11/13/2023		Recorded By Mer	edith McCulley	Agency Report #		

For SHPO Use Only	SHPO Concurrence?: Y / N	Date:
Form date: 6/25/2010		

Provide a detailed description of the property, including all character defining features and any accessory resources.

Located on the southeast corner of North State and East Kingsley Streets, this two-and-a-half-story, vernacularstyle multiple dwelling rests on a parged foundation, is clad with wavy asbestos siding, features cornice returns, and has an asphalt shingle front-gable roof. The smaller east end of the house sits slightly lower than the larger west end. A brick interior chimney pierces the roof ridge near the center of the house. The one-story, partial-width front porch has a hipped roof supported by battered columns which rest on half walls. It is accessed via a concrete staircase. The off-center front entrance contains a paneled wood door with two pointed-arch windows. At the rear of the house is a one-story section with a flat roof. It is accessed by a wooden staircase on the south elevation as well as a second-story door in the east elevation. A wooden staircase on the east elevation leads up to the halfstory of that elevation. The exterior cellar access is located on the north elevation. The house contains single oneover-one and six-over-six vinyl sash windows and single and paired four-over-four wood sash windows with simple wooden surrounds. There are single-pane windows within the front and rear gables.

#### History of the Resource

Provide information on previous owners, land use, construction and alteration dates in a narrative format. <u>This is required</u> for all intensive level surveys and designation and recommended for other identification efforts.

This house was built between 1892 and 1898. In 1898, a W. Caspary (or Caspari) lived in the house. It was first depicted on an 1899 Sanborn map. The 1900 census shows that William Caspary, a baker, owned the house. He lived there with his wife Catherine C. and their three daughters, Catherine R., Cecilia, and Frances, and son William P. It is uncertain when William passed away, but following 1902, his name no longer appears in city directories or census records. Despite this, Catherine C. is not listed as a widow in censuses until 1930. Catherine C. lived at the house with her daughters until her death in 1932. Afterward, her daughters continued to live there. Both Catherine R. and Cecilia died in the early 1940s and in 1945, the house was occupied by Frances, William, and a few lodgers. Frances passed away in 1947 and William continued to live at the house into the 1950s.

#### Statement of Significance/Recommendation of Eligibility

Provide a detailed explanation of the property's eligibility for the National Register, including an evaluation under at least one of the four criteria, discussion of the seven aspects of integrity, and recommendations about eligibility. <u>This is required</u> for all properties.

This dwelling is recommended for inclusion as a contributing resource to National Register-eligible Old Fourth Ward Historic District under Criterion C due to its high degree of integrity in terms of location, design, workmanship, setting, feeling, and association.

#### References

List references used to research and evaluate the individual property.

Ancestry.com

1947 Frances E Caspari. Michigan, U.S., Death Records, 1867-1952. Electronic document, https://www.ancestry.com/discoveryui-content/view/1835721:60872.

Mills, Glen V.

- 1898 Glen V. Mills' Ann Arbor City Directory (Ann Arbor, Michigan: Glen V. Mills, Publisher). https://aadl.org/directory-1898-aa-glen\_v\_mills.
- 1902 Glen V. Mills' Ann Arbor City Directory (Ann Arbor, Michigan: Glen V. Mills, Publisher). https://aadl.org/directory-1902-aa-glen\_v\_mills.

1904 The Glen V. Mills Directory of the City of Ann Arbor (Ann Arbor, Michigan: Glen V. Mills, Publisher).

https://aadl.org/directory-1904-aa-glen\_v\_mills.

Newspapers.com

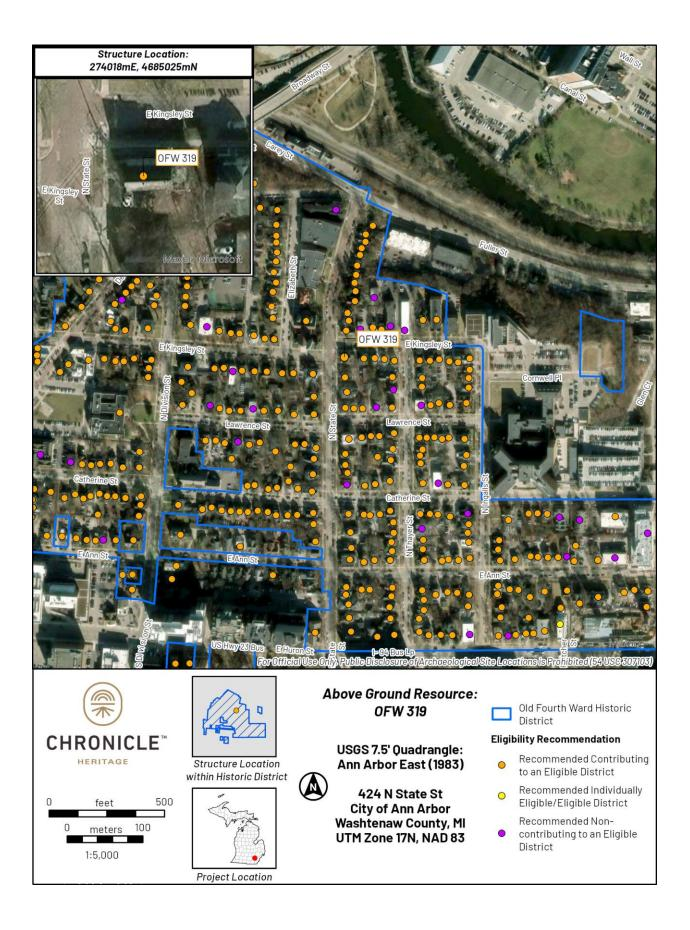
- 1944 "Miss Catherine Caspari Requiem Will be Friday." *The Ypsilanti Daily Press*. Thu, Mar 02, 1944. Electronic document, https://www.newspapers.com/article/the-ypsilanti-daily-press-obituary-forc/151980808.
- R. L. Polk & Co.
  - 1910 R. L. Polk & Co.'s 1910 Ann Arbor, Ypsilanti and Washtenaw County Directory (Detroit, Michigan: R.L. Polk & Company, Publishers). https://aadl.org/directory-1910-aa\_ypsi\_washtenaw-polk.
  - 1920 R.L. Polk & Co.'s Ann Arbor, Ypsilanti and Washtenaw County Directory (Detroit, Michigan: R.L. Polk & Company, Publishers). https://aadl.org/directory-1920-aa\_ypsi\_washtenaw-polk.
  - 1930 Polk's Ann Arbor City Directory Including Ypsilanti (Detroit, Michigan: R.L. Polk & Company, Publishers). https://aadl.org/directory-1930-aa\_ypsi-polk.
  - 1940 Polk's Ann Arbor City Directory 1940 Including Ypsilanti (Detroit, Michigan: R.L. Polk & Company, Publishers). https://aadl.org/directory-1940-aa\_ypsi-polk.
  - 1945 Polk's Ann Arbor City Directory 1945 (Detroit, Michigan: R.L. Polk & Company, Publishers). https://aadl.org/directory-1945-aa-polk.
  - 1951-52 Polk's Ann Arbor City Directory 1951-52 (Detroit, Michigan: R.L. Polk & Company, Publishers). https://aadl.org/directory-1951\_1952-aa-polk.

### Sanborn Map Company

- 1892 Insurance Map from Ann Arbor, Washtenaw County, Michigan. New York, NY: Sanborn Map Company.
- 1899 Insurance Map from Ann Arbor, Washtenaw County, Michigan. New York, NY: Sanborn Map Company.

United States Census Bureau

- 1900 Twelfth Census of the United States: Schedule No. 1—Population. www.Ancestry.com.
- 1910 Thirteenth Census of the United States: Schedule No. 1—Population. www.Ancestry.com.
- 1920 Fourteenth Census of the United States: 1920 Population Schedule. www.Ancestry.com.
- 1930 Fifteenth Census of the United States: 1920 Population Schedule. www.Ancestry.com.





Street Address	502 North State Street				
City/Township, State, Zip Code	City of Ann Arbor, Michigan, 48104				
County	Washtenaw County				
Assessor's Parcel # 09-09-28-200-067					
Latitude/Longitude (to the 6 <sup>th</sup> dec	cimal point) Lat:42.2836679 Long: -83.7428330				
Ownership Private	Public-Local Public-State Public-Federal Multiple				

(Insert primary photograph below.)

## **Property Type**

Building ⊠ select sub-type below Commercial □	Structure
Residential 🖂	Object
Industrial	
Other 🗌	

## **Architectural Information**

Construction Date	ca. 1895				
Architectural Style	Late Queen Anne				
Building Form	Irregular				
Roof Form	Front-gable				
Roof Materials	Asphalt shingle				
Exterior Wall Materials	Vinyl siding				
Foundation Materials	Cut stone block				
Window Materials	Wood				
Window Type	Box, one-over-one				
Outbuildings	Yes 🗌 🛛 No 🖂				
Number/Type:	NA				



# Eligibility

Individually	Criterion A		Criterion B	Criteri	on C 🗌	Crite	erion D			
Eligible										
Criteria Considerations:			a. 🗌 b. 🗌 c.	🗌 d. 🗌 e.	🗌 f. 🗌 g					
Component of	Contributing	to a	Non-contributir	ng Histori	Historic District Name:					
a Historic	district 🖂		to a district	Old Fo	Old Fourth Ward					
District										
Not Eligible										
Area(s) of Signi	ficance									
Period(s) of Sig	nificance	1824	-1944							
Integrity – Does	the property p	ossess	s integrity in all or	r some of the	7 aspects?	)				
Location 🛛 🛛 Design 🖾 🛛 Mater			rials 🗌 🛛 Work	(manship 🛛	Setting	$\boxtimes$	Feeling [	🛛 🛛 A	ssociation 🛛	
General Integrity: Intact		Alte	ered 🖂	Mov	/ed 🗌		Date(s)			
Historic Name										
Current/Commo	on Name	502	North State Stree	et						
Historic/Origina	Owner									
Historic Building Use Domestic/Single Dwelling			lling							
Current Building Use Domestic/Multiple Dwelli			relling							
Architect/Engineer/Designer										
Builder/Contractor										
Survey Date	11/13/2023		Recorded By	Meredith Mo	Culley		Agency Re	eport #		

For SHPO Use Only	SHPO Concurrence?: Y / N	Date:

Form date: 6/25/2019

Provide a detailed description of the property, including all character defining features and any accessory resources.

Located at the northeast corner of North State and East Kingsley Streets, the two-story, late Queen Anne-style multiple dwelling at 502 North State Street rests on a coursed stone foundation, is clad in vinyl siding, and is covered by an asphalt front-gable roof. The house consists of two sections. The rear/east section is slightly offset to the south from the front/east section. A brick interior chimney pierces the roof ridge of the rear section. The replacement front porch has a cinderblock foundation, a concrete deck covered with red tiles, and a metal railing and staircase. The off-center front entrance contains a wooden replacement door with a stained-glass window. In the west elevation of the rear section of the house is a side entrance which contains a paneled door. It is sheltered by a small porch with square wooden columns, decorative brackets, and a dentil frieze. Near the northwest corner on the north elevation is a recently constructed cellar access shelter with a shed roof supported by square wooden posts. Also on the north elevation, a metal staircase leads up to a wooden landing on the second story, which provides access to a doorway containing a wooden half-light door. A one-story section projects from the south end of the front/west façade. It features a hipped roof and decorative brackets. The house largely contains single one-over-one wood sash windows, but there is also a vinyl sliding window in the north elevation.

#### **History of the Resource**

Provide information on previous owners, land use, construction and alteration dates in a narrative format. <u>This is required</u> for all intensive level surveys and designation and recommended for other identification efforts.

The house first appears on an 1899 Sanborn map, indicating that it was likely built between publication of the 1892 and 1898 Sanborns. That year, a J. T. Sullivan lived in the house. Jeremiah T. Sullivan, a retired farmer, owned the house in 1900. He lived there with his wife Mary, their three daughters, and a lodger. Mrs. Mary Sullivan and her daughter Margaret A. Sullivan, a nurse, lived there in 1908. In 1910, the house was owned by Mary F. Sullivan, who lived there with her two daughters. Mary Sullivan continued to own the house in 1920, living there with one of her daughters. The house was rented by five separate households in 1930: John J. Miller (a decorator) and his wife Mirtle; Georg H. Scott (a store clerk) and his wife Agnes; Warren Paddock (an oil station attendant) and his wife Margaret; Joseph C. Scialdo and his wife Carmella (a beauty shop operator); and Libbie Lemin (a university instructor). Six households rented the house in 1940: Joe A. Acree (a tavern cook), his wife Iris (a hospital salad girl), and their daughter; Carlton Houghtalin (a dairyman), his wife Martha, and their son; John Ebough and his wife Mary; Edgar C. Smith (beer garden bartender) and his wife Jewell; Grace Wilkins (a University hospital ward helper); and Wallace Waite (clerical department), his wife Lillian (a hotel waitress), and their son. The house was rented by four different people in 1945: Wm. H.Godden, Jean Jant, and Mickey McLain, none of whom listed professions in the city directory, and Mrs. Alice Williams, a salad maker at the Lawyers Club; two of the six apartments were vacant in 1945.

#### Statement of Significance/Recommendation of Eligibility

Provide a detailed explanation of the property's eligibility for the National Register, including an evaluation under at least one of the four criteria, discussion of the seven aspects of integrity, and recommendations about eligibility. <u>This is required for all properties</u>.

The dwelling is recommended for inclusion as a contributing resource to National Register-eligible Old Fourth Ward Historic District under Criterion C due to its high degree of integrity in terms of location, design, workmanship, setting, feeling, and association.

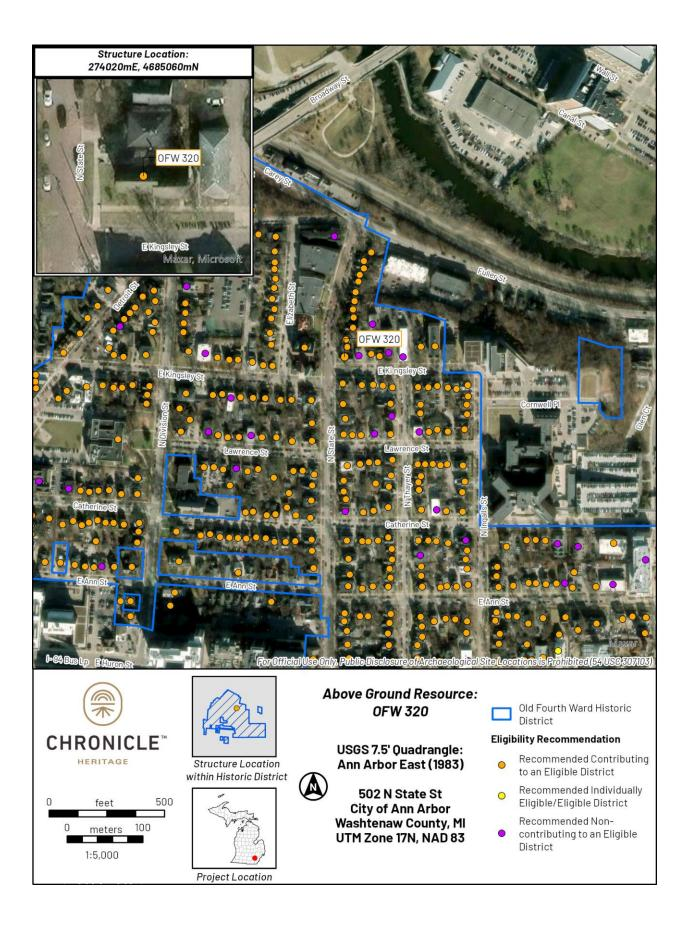
#### References

List references used to research and evaluate the individual property.

Mills, Glen V.

1898 Glen V. Mills' Ann Arbor City Directory (Ann Arbor, Michigan: Glen V. Mills, Publisher). https://aadl.org/directory-1898-aa-glen\_v\_mills.

R. L. Polk 1908	& Co. R. L. Polk & Co.'s Directory of Ann Arbor, Ypsilanti and Washtenaw County (Detroit, Michigan: R.L. Polk & Company, Publishers). https://aadl.org/directory-1908-aa_ypsi_washtenaw-polk.
1945	Polk's Ann Arbor City Directory 1945 (Detroit, Michigan: R.L. Polk & Company, Publishers). https://aadl.org/directory-1945-aa-polk.
Sanborn	
1892	lap Company Insurance Map from Ann Arbor, Washtenaw County, Michigan. New York, NY: Sanborn Map Company.
1899	Insurance Map from Ann Arbor, Washtenaw County, Michigan. New York, NY: Sanborn Map Company.
United Sta	tes Census Bureau
1900	Twelfth Census of the United States: Schedule No. 1—Population. www.Ancestry.com.
1910	Thirteenth Census of the United States: Schedule No. 1—Population. www.Ancestry.com.
1920	Fourteenth Census of the United States: 1920 Population Schedule. www.Ancestry.com.
1930	Fifteenth Census of the United States: 1920 Population Schedule. www.Ancestry.com.
1940	Sixteenth Census of the United States: 1920 Population Schedule. www.Ancestry.com.





Street Address	506 North State Street					
City/Township, State, Zip Code	City of Ann Arbor, Michigan, 48104					
County	Washtenaw County					
Assessor's Parcel #	09-09-28-200-066					
Latitude/Longitude (to the 6 <sup>th</sup> dec	mal point) Lat:42	2.283642	Long: -83.7426839			
Ownership Private	Public-Local	Public-State	Public-Federal	Multiple		

(Insert primary photograph below.)

## **Property Type**

Building ⊠ select sub-type below Commercial □	Structure
Residential 🖂	Object
Industrial 🗌	-
Other 🗌	

## **Architectural Information**

Construction Date	1866			
Architectural Style	Italianate			
Building Form	Rectilinear			
Roof Form	Hip			
Roof Materials	Asphalt shingle			
Exterior Wall Materials	Clapboard siding			
Foundation Materials	Parge coated			
Window Materials	Wood			
Window Type	Six-over-six, box, casement			
Outbuildings	Yes 🗌 🛛 No 🖂			
Number/Type:	NA			



## Eligibility

Individually	Criterion A		Criterion B		Criterion		Crit	erion D	1		
Individually					Cillenon		Crite		J		
Eligible											
Criteria Conside	-		a. 🗌 b. 🗌 c			f. ∐ g.	_				
Component of	Contributing	to a	Non-contributi		Historic District Name:						
a Historic	district 🖂		to a district		Old Fourth Ward						
District											
Not Eligible											
	<u> </u>	1									
Area(s) of Signi											
Period(s) of Sig	nificance	1824	-1944								
Integrity – Does	the property p	ossess	s integrity in all c	or som	e of the 7	aspects?					
Location	Design 🛛	Mate	erials 🛛 🛛 Wor	kman	ship 🛛	Setting	$\boxtimes$	Feeling	A	ssociation 🛛	
General Integrit	y:	Intact	t 🗌 🛛 Altered 🗌 🔹 Moved 🖂 🔹 Date(s): ca. 193		ca. 1930						
Historic Name											
Current/Commo	on Name	506	506 North State Street								
Historic/Origina	l Owner	Luthe	er Dodge								
Historic Building Use Dome		Domestic/Single Dwelling									
Current Building Use Dome		Domestic/Single Dwelling									
Architect/Engineer/Designer											
Builder/Contractor											
Survey Date	ey Date 11/13/2023		Recorded By	Mere	edith McCu	illey		Agency R	leport #		

SHPO Concurrence?: Y / N For SHPO Use Only Date:

Form date: 6/25/2019

Provide a detailed description of the property, including all character defining features and any accessory resources.

Located on the east side of North State Street, just north of East Kingsley Street, the two-story, Italianate-style single dwelling has an asymmetrical façade, a concrete block foundation, clapboard siding, corner pilasters, a wide frieze band, broad eaves with paired brackets, and an asphalt shingled low-pitched hipped roof. A brick exterior chimney rises along the south elevation, and an interior brick chimney pierces the north roof slope. At the east end of the south elevation is a squared, two-story bay window with a hipped roof and broad eaves. The details of the hip-roofed front porch match those of the house through its square posts that mimic the corner pilasters, a simple wooden balustrade, a wide frieze band, and broad eaves supported by paired brackets. It is accessed via wooden steps. The off-center front entrance contains a multi-light wooden door and a paneled wooden door surrounded by sidelights and a transom. A side entrance in the north elevation has been infilled. The side entrance in the south elevation contains a half-light paneled wood door. The house generally contains single six-over-six wood sash windows with simple wood surrounds, although there is a wood casement window in the south elevation.

#### History of the Resource

Provide information on previous owners, land use, construction and alteration dates in a narrative format. <u>This is required</u> for all intensive level surveys and designation and recommended for other identification efforts.

The house originally stood at the southeast corner of State and Lawrence Streets and had the address 24 North State Street, now 322 North State Street. Prior to the 1930 construction of Duncan Manor Apartments, the house was divided in two and the front half moved to its current location. At its original location, it was listed as the home of United States Assistant Assessor Luther Dodge in 1868. By 1872, it was the home of Ernest J. Knowlton, inventor and manufacturer of the universal bath. His widow Roxanna lived at the house until 1902, after which the tenants changed every few years. Jay Chandler is listed at the address in 1908 and in 1920, professor Walter Colby and his widowed mother Sarah moved in. In 1931, 506 North State Street was listed in the city directory for the first time with painter Roman Gillen, his wife Edith, an operator at Michigan Bell Telephone Co., and their children occupying the house. In 1933 and 1934, the house was home to John and Valeda Ojibway and their children. In 1935, the house was rented by bookkeeper Ludwig Schneider and his wife Pauline who lived at the house through 1943. Around 1945, the house was purchased by Ruth Dunn, widow who worked as a nurse at St. Joseph's Mercy Hospital. She lived at the house into the 1950s occassionally taking in lodgers.

#### Statement of Significance/Recommendation of Eligibility

Provide a detailed explanation of the property's eligibility for the National Register, including an evaluation under at least one of the four criteria, discussion of the seven aspects of integrity, and recommendations about eligibility. <u>This is required</u> for all properties.

This dwelling is recommended for inclusion as a contributing resource to National Register-eligible Old Fourth Ward Historic District under Criterion C due to its high degree of integrity in terms of design, materials, workmanship, setting, feeling, and association.

#### References

List references used to research and evaluate the individual property.

Ann Arbor Historic District Commission

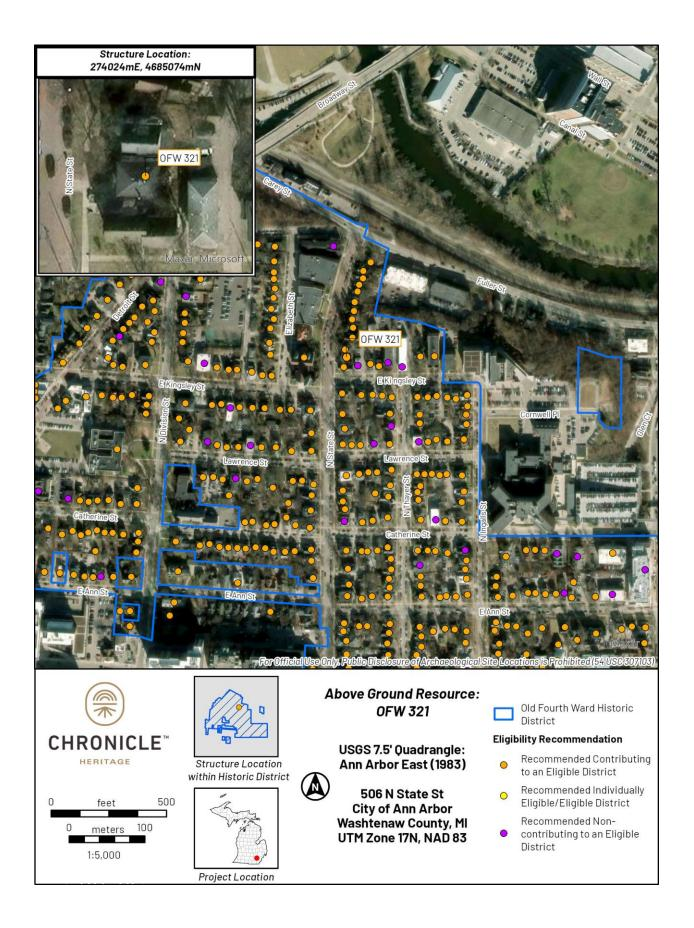
1982 Old Fourth Ward Historic District. September 1982.

Mills, Glen V.

1902 Glen V. Mills' Ann Arbor City Directory (Ann Arbor, Michigan: Glen V. Mills, Publisher). https://aadl.org/directory-1902-aa-glen\_v\_mills.

R. L. Polk & Co.

1908	R. L. Polk & Co.'s Directory of Ann Arbor, Ypsilanti and Washtenaw County (Detroit, Michigan: R.L. Polk & Company, Publishers). https://aadl.org/directory-1908-aa_ypsi_washtenaw-polk.						
1920	R.L. Polk & Co.'s Ann Arbor, Ypsilanti and Washtenaw County Directory (Detroit, Michigan: R.L. Polk & Company, Publishers). https://aadl.org/directory-1920-aa_ypsi_washtenaw-polk.						
1931	Polk's Ann Arbor City Directory 1931 Including Ypsilanti (Detroit, Michigan: R.L. Polk & Company, Publishers). https://aadl.org/directory-1931-aa_ypsi-polk.						
1932	Polk's Ann Arbor City Directory 1932 Including Ypsilanti (Detroit, Michigan: R.L. Polk & Company, Publishers). https://aadl.org/directory-1932-aa_ypsi-polk.						
1933	Polk's Ann Arbor City Directory 1933 Including Ypsilanti (Detroit, Michigan: R.L. Polk & Company, Publishers). https://aadl.org/directory-1933-aa_ypsi-polk.						
1934	Polk's Ann Arbor City Directory 1934 Including Ypsilanti (Detroit, Michigan: R.L. Polk & Company, Publishers). https://aadl.org/directory-1934-aa_ypsi-polk.						
1935	Polk's Ann Arbor City Directory 1935 Including Ypsilanti (Detroit, Michigan: R.L. Polk & Company, Publishers). https://aadl.org/directory-1935-aa_ypsi-polk.						
1943	Polk's Ann Arbor City Directory 1943 (Detroit, Michigan: R.L. Polk & Company, Publishers). https://aadl.org/directory-1943-aa-polk.						
1945	Polk's Ann Arbor City Directory 1945 (Detroit, Michigan: R.L. Polk & Company, Publishers). https://aadl.org/directory-1945-aa-polk.						
1955	Polk's Ann Arbor City Directory 1955 (Detroit, Michigan: R.L. Polk & Company, Publishers). https://aadl.org/directory-1955-aa_polk.						
United Stat	es Census Bureau						
1940	Sixteenth Census of the United States: 1920 Population Schedule. www.Ancestry.com.						
The Wendell Directory Company							
	4 The Washtenaw County Directory (Ann Arbor, Michigan: The Wendell Directory Company,						
	Publisher). https://aadl.org/directory-1883_1884-aa_ypsi_washtenaw-wendell.						





Street Address	510 North State Street					
City/Township, State, Zip Code	City of Ann Arbor, Michigan, 48104					
County	Washtenaw County					
Assessor's Parcel #	09-09-28-200-065					
Latitude/Longitude (to the 6 <sup>th</sup> dec	cimal point) Lat:42.2834549 Long: -83.7425709					
Ownership Private	Public-Local   Public-State   Public-Federal   Multiple					

(Insert primary photograph below.)

## **Property Type**

Building 🛛 select sub-type below Commercial 🗌	Structure
Residential 🖂	Object
Industrial	· _
Other 🗌	

## **Architectural Information**

Construction Date	1928			
Architectural Style	Queen Anne			
Building Form	Rectilinear			
Roof Form	Front-gable			
Roof Materials	Asphalt shingle			
Exterior Wall Materials	Aluminum siding			
Foundation Materials	Rock face concrete block			
Window Materials	Vinyl			
Window Type	One-over-one			
Outbuildings	Yes 🗌 🛛 No 🖂			
Number/Type:	NA			



# Eligibility

Individually.	Criterion A		Critorion D		Critorion		Crite		1		
Individually			Criterion B		Criterion		Crite	erion D	]		
Eligible											
Criteria Conside			a. 🗌 b. 🔄 c.			f. ∐ g.	_	1			
Component of	Contributing	to a	Non-contributi	ng	Historic [	District Na	ame:				
a Historic	district 🖂		to a district		Old Four	th Ward					
District											
Not Eligible											
Area(s) of Signi	ficanco	1									
		4004	4044								
Period(s) of Sig			-1944								
Integrity – Does	the property p	ossess	s integrity in all o	r som	e of the 7	aspects?					
Location	Design 🛛	Mate	erials 🛛   Workmanship 🖾   Setting 🖾   Feeling 🖾   Association 🖾								
General Integrit	y:	Intact	ct ⊠ Altered □ Moved □ Date(s):				):				
Historic Name											
Current/Commo	on Name	510	510 North State Street								
Historic/Origina	l Owner										
Historic Building	g Use	Dom	Domestic/Single Dwelling								
Current Building Use Dome		Domestic/Multiple Dwelling									
Architect/Engineer/Designer		•									
Builder/Contractor											
Survey Date	Date 11/13/2023		Recorded By	Emil	y Ford			Agency R	eport #		

For SHPO Use Only	SHPO Concurrence?: Y / N	Date:
		Date.

Provide a detailed description of the property, including all character defining features and any accessory resources.

510 N. State Street is a single-family Queen Anne style residence converted into apartments constructed between 1926 and 1928 with a rectangular plan. A frame building with weatherboard siding, it has a front gable roof clad in asphalt shingles with eave returns on each gable end. The structure's primary (east) elevation features a porch with a shed roof and supported by wooden Doric columns and a square wood balustrades with perforated wood panels. The main entry is enclosed with a wood panel door and wood-frame screen door located on the north side of the elevation. Flanking the entry on the south side is a grouping of three single-hung vinyl windows with 1/1 configuration, the side windows smaller than the larger central window. Single and paired windows are evenly spaced above the porch. The side elevations of the structure feature a shed dormer on both north and south elevations, a brick chimney at the center of the south elevation, and a separate bay windows on the first and second floors of the north elevation. The foundation of the structure is obscured by decorative wood lattice.

#### **History of the Resource**

Provide information on previous owners, land use, construction and alteration dates in a narrative format. <u>This is required</u> for all intensive level surveys and designation and recommended for other identification efforts.

The house was likely constructed between 1926 and 1929, based on directory listings and Sanborn maps. It was first listed in the 1929 city directory with Erving Bernard, the office manager at E. S. Barnard and Notary Public; Beatrice Bair, the operator of Campus Beauty Shop; and Mabel Turney, a widow, living at the house. Richard H. and Florence T. Coven lived at the house in 1930. By 1940, it was occupied by Kurt and Ella Sandberg, Kenneth and Helen Ellis, Mary Treadwell, and Nellie Osborne. In 1945, three households occupied the residence: Machine operator Elton C. Fields and wife Sybil, clerk Glenn B. Scott and wife Florence, and Mrs. Johanna Huller, herself a clerk, and her son Jerald, a student.

#### Statement of Significance/Recommendation of Eligibility

Provide a detailed explanation of the property's eligibility for the National Register, including an evaluation under at least one of the four criteria, discussion of the seven aspects of integrity, and recommendations about eligibility. <u>This is required for all properties</u>.

This dwelling is recommended for inclusion as a contributing resource to National Register-eligible Old Fourth Ward Historic District under Criterion C due to its high degree of integrity in terms of location, design, materials, workmanship, setting, and feeling.

#### References

List references used to research and evaluate the individual property.

#### R. L. Polk & Co.

- 1929 Polk's Ann Arbor City Directory 1929 (Detroit, Michigan: R.L. Polk & Company, Publishers). https://aadl.org/directory-1929-aa\_ypsi-polk.
- 1930 Polk's Ann Arbor City Directory Including Ypsilanti (Detroit, Michigan: R.L. Polk & Company, Publishers). https://aadl.org/directory-1930-aa\_ypsi-polk.
- 1940 Polk's Ann Arbor City Directory 1940 Including Ypsilanti (Detroit, Michigan: R.L. Polk & Company, Publishers). https://aadl.org/directory-1940-aa\_ypsi-polk.
- 1945 Polk's Ann Arbor City Directory 1945 (Detroit, Michigan: R.L. Polk & Company, Publishers). https://aadl.org/directory-1945-aa-polk.





Street Address	reet Address 514 North Sta				
City/Township, State, Zip Code	City of Ann A	rbor, Mi	chigan, 48104		
County Washte		County			
Assessor's Parcel # 09-09-28-200					
Latitude/Longitude (to the 6 <sup>th</sup> decimal point)		Lat:42.	283659	Long: -83.7424740	
Ownership Private	Public-Local		Public-State	Public-Federal	Multiple

(Insert primary photograph below.)

## **Property Type**

Building Select sub-type below Commercial	Structure
Residential 🖂	Object
Industrial	· _
Other 🗌	

## **Architectural Information**

Construction Date	1891
Architectural Style	Queen Anne
Building Form	Irregular
Roof Form	Cross-gable
Roof Materials	Asphalt shingle
Exterior Wall Materials	Vinyl siding
Foundation Materials	Cut stone block
Window Materials	Wood
Window Type	Box, one-over-one
Outbuildings	Yes 🗌 🛛 No 🖂
Number/Type:	NA



# Eligibility

Individually	Criterion A		Criterion B	Criterio		iterion D	
Eligible	Onteriori74						
Criteria Considerations:		a. 🗌 b. 🗌 c. [		fg			
Component of	Contributing	to a	Non-contributing	g Historic	District Name	:	
a Historic	district 🖂		to a district	•	urth Ward		
District							
Not Eligible							
Area(s) of Signit	ficance						
Period(s) of Sig	nificance	1824	-1944				
Integrity – Does	the property p	ossess	s integrity in all or	some of the 7	7 aspects?		
Location	Design 🛛	Mate	rials 🗌 🛛 Workı	manship 🛛	Setting	Feeling	Association
General Integrity: Intact		Alte	ered 🖂	Moved [		Date(s):	
Historic Name							
Current/Commo	n Name	514 I	North State Street	t			
Historic/Original	Owner	Mich	ael Seery				
Historic Building Use Dome		Domestic/Single Dwelling					
Current Building Use Dome		Domestic/Single Dwelling					
Architect/Engineer/Designer							
Builder/Contractor							
Survey Date	11/13/2023		Recorded By	Meredith McC	Culley	Agency Re	eport #

For SHPO Use Only SHPO Concurrence?: Y / N Date:

Provide a detailed description of the property, including all character defining features and any accessory resources.

Located on the east side of North State Street, just north of East Kingsley Street, the two-and-a-half-story, Queen Anne-style single dwelling at 514 North State Street has a coursed cut stone foundation, narrow aluminum siding, and an asphalt cross-gable roof. The house consists of four sections, all of which are front-gabled: the main body (at the west end), a large two-and-a-half-story wing on the east elevation of the main body, a small wing at the northeast corner of the east wing, and a one-story attached garage at the east end. An interior brick chimney pierces the roof ridge of the main body of the house. A shallow, two-and-a-half-story, front-gable wing projects from the south half of the façade. It contains a shallow, two-story bay with large windows. Each story of the bay has a shallow roof clad in wood shingles. There is also a shallow wing on the north and south elevations. A gable projects from the north roof slope of the large east wing. The front porch, which wraps around the northwest corner, features square wood posts and a simple wood balustrade. A small gable is located on the west slope of its shed roof. The off-center front entrance contains wooden double-leaf doors with arched windows. There is a second-story balcony on the east elevation of the large east wing. A second-story deck is located on the north elevation of the small wing. The house largely contains single and paired one-over-one wood sash windows. There is a fixed, triangular window within most of the gable peaks, and there are fixed windows in the large eastern wing between its roof and the roofline of the main body.

#### **History of the Resource**

Provide information on previous owners, land use, construction and alteration dates in a narrative format. <u>This is required</u> for all intensive level surveys and designation and recommended for other identification efforts.

The house was built for Register of Deeds Michael Seery and his wife Rose in 1891. Until the late 1890s, it had the address 36 North State Street. Following Michael's death, Rose continued to live at the house through at least 1910. Long-term tenants Thomas and Lovina Russell lived at the house with her from around 1905 through 1910. Seery's son William, who grew up in the house, also became Register of Deeds, and his grandson Clarence became Deputy Register. The next occupants to live at the house for a prolonged period of time were Frank and Janet Lemble, who purchased the house in the mid-1920s and lived there with their family through the mid-1930s. Frank was the owner of the City Produce Company. In the 1940s, the house was occupied by the family of Martin and Alice O'Neil and Aaron and Lucile Strong.

#### Statement of Significance/Recommendation of Eligibility

Provide a detailed explanation of the property's eligibility for the National Register, including an evaluation under at least one of the four criteria, discussion of the seven aspects of integrity, and recommendations about eligibility. <u>This is required</u> for all properties.

This dwelling is recommended for inclusion as a contributing resource to National Register-eligible Old Fourth Ward Historic District under Criterion C due to its high degree of integrity in terms of location, design, workmanship, setting, feeling, and association.

#### References

List references used to research and evaluate the individual property.

Ann Arbor Historic District Commission

1982 Old Fourth Ward Historic District. September 1982.

Mills, Glen V.

- 1895 Glen V. Mills Ann Arbor and Ypsilanti Directory (Ann Arbor, Michigan: Glen V. Mills, Publisher). https://aadl.org/directory-1895-aa\_ypsi-glen\_v\_mills.
- 1905 The Glen V. Mills Directory of the City of Ann Arbor (Ann Arbor, Michigan: The Glen V. Mills'

Directory Co., Publisher). https://aadl.org/directory-1905-aa\_ypsi-glen\_v\_mills. R. L. Polk & Co. R. L. Polk & Co.'s 1910 Ann Arbor, Ypsilanti and Washtenaw County Directory (Detroit, Michigan: R.L. 1910 Polk & Company, Publishers). https://aadl.org/directory-1910-aa\_ypsi\_washtenaw-polk. Polk's Ann Arbor City Directory (Detroit, Michigan: R.L. Polk & Company, Publishers). 1925 https://aadl.org/directory-1925-aa\_polk. Polk's Ann Arbor City Directory 1935 Including Ypsilanti (Detroit, Michigan: R.L. Polk & Company, 1935 Publishers). https://aadl.org/directory-1935-aa\_ypsi-polk. 1941 Polk's Ann Arbor City Directory 1941 Including Ypsilanti (Detroit, Michigan: R.L. Polk & Company, Publishers). https://aadl.org/directory-1941-aa\_ypsi-polk. Polk's Ann Arbor City Directory 1942 Including Ypsilanti (Detroit, Michigan: R.L. Polk & Company, 1942 Publishers). https://aadl.org/directory-1942-aa\_ypsi-polk. Polk's Ann Arbor City Directory 1945 (Detroit, Michigan: R.L. Polk & Company, Publishers). 1945 https://aadl.org/directory-1945-aa-polk.





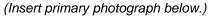
Street Address	515 North State Street
City/Township, State, Zip Code	City of Ann Arbor, Michigan, 48104
County	Washtenaw County
Assessor's Parcel #	09-09-29-100-003
Latitude/Longitude (to the 6 <sup>th</sup> dec	cimal point) Lat:42.2851229 Long: -83.7414440
Ownership Private	Public-Local   Public-State   Public-Federal   Multiple

## **Property Type**

Building ⊠ select sub-type below Commercial □	Structure
Residential	Object
Industrial 🗌	-
Other 🖂	

### **Architectural Information**

Construction Date	1899
Architectural Style	Romanesque Revival
Building Form	T-shape
Roof Form	Cross-gable
Roof Materials	Ceramic Tile
Exterior Wall Materials	Cut stone block, brick
Foundation Materials	Cut stone block
Window Materials	Wood, metal
Window Type	Arched and roseate stained
	glass, fixed, one-over-one,
	plate glass
Outbuildings	Yes 🛛 🛛 No 🗌
Number/Type:	Religious Building Complex





# Eligibility

Individually	Criterion A		Criterion B	Criterion C	Criterion D
Eligible					
Criteria Conside	erations:		a. 🗌 b. 🗌 c.	] d. 🗌 e. 🗌 f. 🗌 g.	
Component of	Contributing	to a	Non-contributin	Historic District Na	me:
a Historic	district 🛛		to a district	Old Fourth Ward	
District					
Not Eligible					
	C	1			
Area(s) of Signi					
Period(s) of Sig	nificance	1824	-1944		
Integrity – Does	the property p	ossess	s integrity in all or	ome of the 7 aspects?	
Location	Design 🛛	Mate	rials 🛛 🛛 Worki	anship 🛛 Setting	Feeling Association
General Integrit	General Integrity: Intact		Alte	ed 🗌 🛛 Move	ed Date(s):
Historic Name					
Current/Commo	on Name	5151	North State Street		
Historic/Origina	l Owner				
Historic Building Use Relig		Religion/Religious Facility			
Current Building Use Religi		Religion/Religious Facility			
Architect/Engineer/Designer					
Builder/Contractor					
Survey Date	11/13/2023		Recorded By	mily Ford/lan Tomashik	Agency Report #

, = = = =		, igeney i tepett "

For SHPO Use Only	SHPO Concurrence?: Y / N	Date:

Provide a detailed description of the property, including all character defining features and any accessory resources.

St. Thomas the Apostle Catholic Church and School complex is comprised of St. Thomas the Apostle Church (515 North State Street), rectory (520 Elizabeth Street), and school (530-40 Elizabeth Street). The complex spans nearly the entire block bounded by Kingsley, State, Elizabeth, and High Streets.

St. Thomas the Apostle church is a three-story, Romanesque Revival-story building with an irregular plan. It is constructed of granite fieldstone and Bailey bluestone. The church features a cross-gable tile roof with two tall square towers with pyramidal standing-seam copper roofs and two smaller round towers with conical standing-seam copper roofs. The front (south) gable contains a large stained-glass rose window above three wooden entry doors flanked by marble pillars and topped with arches that feature inset quatrefoil windows. Additional rose windows lights the east and west side gables and arched stained-glass windows light the side elevations and apse (north).

#### History of the Resource

Provide information on previous owners, land use, construction and alteration dates in a narrative format. <u>This is required</u> for all intensive level surveys and designation and recommended for other identification efforts.

St. Thomas the Apostle Church is the home of an Irish Catholic congregation that dates to the 1830s. The earliest structure associated with St. Thomas Parish on this property was the St. Thomas Parochial School which was constructed in 1886 and demolished in 1929. The present St. Thomas the Apostle Church replaced an earlier church on East Kingsley Street. Construction of the church and school is closely associated with the tenure of Father Edward Kelly who came to the parish in 1891. The present-day church building was constructed from 1897-1899 and was designed by the Detroit firm of Spire and Rohns, who also designed the Michigan Central Railroad Station and Tappan Hill, both located on University of Michigan campus. It was constructed by the Koch Brothers.

#### Statement of Significance/Recommendation of Eligibility

Provide a detailed explanation of the property's eligibility for the National Register, including an evaluation under at least one of the four criteria, discussion of the seven aspects of integrity, and recommendations about eligibility. <u>This is required</u> for all properties.

This religious complex is recommended for inclusion as a contributing resource to National Register-eligible Old Fourth Ward Historic District under Criterion C due to its high degree of integrity in terms of location, design, materials, workmanship, setting, feeling, and association.

#### References

List references used to research and evaluate the individual property.

128.
)28.

Company.

1892	Insurance Map from Ann Arbor, Washtenaw County, Michigan. New York, NY: Sanborn Map Company.
1899	Insurance Map from Ann Arbor, Washtenaw County, Michigan. New York, NY: Sanborn Map Company.
1908	Insurance Map from Ann Arbor, Washtenaw County, Michigan. New York, NY: Sanborn Map Company.
1916	Insurance Map from Ann Arbor, Washtenaw County, Michigan. New York, NY: Sanborn Map Company.
1925	Insurance Map from Ann Arbor, Washtenaw County, Michigan. New York, NY: Sanborn Map Company.
St. Thoma 1985	s the Apostle Church, Robert A. Bowman "150 Years of Faith: A Sesquicentennial Celebration." (Ann Arbor, Michigan: St. Thomas the Apostle Church).






Figure 1. St. Thomas the Apostle Catholic Church, looking northwest



Figure 2. St. Thomas the Apostle Catholic Church Rectory, looking northwest



Figure 3. St. Thomas the Apostle Catholic Church Rectory, looking northeast



Figure 4. St. Thomas the Apostle Catholic Church, 1929 school, looking southwest



Figure 5. St. Thomas the Apostle Catholic Church, 1929 school, looking southeast



Figure 6. St. Thomas the Apostle Catholic Church, ca. 1960 school addition, looking northwest



Figure 7. St. Thomas the Apostle Catholic Church, ca. 1960 school addition, looking southeast



Street Address	516 North State Street						
City/Township, State, Zip Code	City of Ann Arbor, Michigan, 48104						
County	Washtenaw County						
Assessor's Parcel # 09-09-28-200-062							
Latitude/Longitude (to the 6th dec	cimal point) Lat:42.283631 Long: -83.7422930						
Ownership Private	Public-Local Public-State Public-Federal Multiple						

## **Property Type**

Building 🛛 select sub-type below Commercial 🗌	Structure
Residential 🖂	Object
Industrial	· _
Other 🗌	

## **Architectural Information**

Construction Date	1921			
Architectural Style	Bungalow/Craftsman			
Building Form	Rectilinear			
Roof Form	Front-gable			
Roof Materials	Asphalt shingle			
Exterior Wall Materials	Clapboard sidinig			
Foundation Materials	Parge coated			
Window Materials	Vinyl, Wood			
Window Type	One-over-one, casement,			
	awning			
Outbuildings	Yes 🗌 🛛 No 🖂			
Number/Type:	NA			



## Eligibility

Individually Eligible	Criterion A		Criterion B		Criterion C		Crite	rion D	]		
Criteria Conside	rations:		a. 🗌 b. 🗌 c.	П d.	□ e. □ f.	. 🗌 g.					
Component of	Contributing	to a	Non-contributir	<u> </u>	Historic Dis	U	me:				
a Historic	district 🖂		to a district	•	Old Fourth Ward						
District											
Not Eligible											
Area(s) of Signif	icance										
Period(s) of Sig	nificance	1824	-1944								
Integrity – Does	the property p	ossess	integrity in all or	some	of the 7 as	pects?					
	Design 🛛	Mate	rials 🛛 🛛 Work	mansh	nip 🖂 🛛 S	Setting	$\boxtimes$	Feeling	$\square$	Association 🛛	
General Integrity	/:	Intact	Intact Altered Moved Date(s):				):				
Historic Name											
Current/Commo	n Name	516 N	North State Stree	et							
Historic/Original	Owner										
Historic Building Use Domestic/Multiple D				elling							
Current Building Use Dom			Domestic/Multiple Dwelling								
Architect/Engineer/Designer											
Builder/Contract	or										
										-	_
Survey Date	11/13/2023		Recorded By	Emily	Ford			Agency F	Report #		

For SHPO Use Only	SHPO Concurrence?: Y / N	Date:
Form data: 6/25/2010		

Provide a detailed description of the property, including all character defining features and any accessory resources.

516 N. State Street is a two-story duplex located on the east side of the street across from St. Thomas the Apostle Catholic Church. The Craftsman-style dwelling features a front-gable roof with a front-gable portico, weatherboard siding, a cement foundation, and vinyl single-hung windows with one-over-one configuration. The roof is clad in asphalt shingles. Architectural details include wood shakes cladding the second floor, projecting triple casement window surrounded by wood shakes, both on the primary (eastern) elevation of the structure. The roof has exposed, notched rafter tails and simple triangular brackets. The gable portico features short square columns supported by tall bases clad in weatherboard and connected with picket balustrade with simple, circular perforations. The portico overhangs two main entry doors, both wood paneled with 6 lights at their uppermost quarter. A red brick chimney is situated at center of the south side elevation.

### History of the Resource

Provide information on previous owners, land use, construction and alteration dates in a narrative format. <u>This is required</u> for all intensive level surveys and designation and recommended for other identification efforts.

The dwelling at 516 N. State Street was built around 1921 by and for contractor Thomas Lombardi, his brother Samuel Frank Lombardi, and their respective families. Thomas Lombardi was a second generation builder-contractor. The family lived in the house for almost thirty years, during which time all but Thomas either passed away or married and moved away. Around 1960, Thomas remarried a person named Lillian and they moved to 504 Fountain Street.

### Statement of Significance/Recommendation of Eligibility

Provide a detailed explanation of the property's eligibility for the National Register, including an evaluation under at least one of the four criteria, discussion of the seven aspects of integrity, and recommendations about eligibility. <u>This is required</u> for all properties.

This dwelling is recommended for inclusion as a contributing resource to National Register-eligible Old Fourth Ward Historic District under Criterion C due to its high degree of integrity in terms of location, design, materials, workmanship, setting, feeling, and association.

#### References

List references used to research and evaluate the individual property.

Ann Arbor Historic District Commission

1982 Old Fourth Ward Historic District. September 1982.

- R. L. Polk & Co.
  - 1921 R.L. Polk & Co.'s Ann Arbor Directory 1921 (Detroit, Michigan: R.L. Polk & Company, Publishers). https://aadl.org/directory-1921-aa\_polk.
  - 1958 Polk's Ann Arbor City Directory 1958 (Detroit, Michigan: R.L. Polk & Company, Publishers). https://aadl.org/directory-1958-aa\_polk.

Sanborn Map Company

- 1916 Insurance Map from Ann Arbor, Washtenaw County, Michigan. New York, NY: Sanborn Map Company.
- 1925 Insurance Map from Ann Arbor, Washtenaw County, Michigan. New York, NY: Sanborn Map Company.






Street Address	518 North State Street						
City/Township, State, Zip Code	City of Ann Arbor, Michigan, 48104						
County	Washtenaw County						
Assessor's Parcel # 09-09-28-200-061							
Latitude/Longitude (to the 6 <sup>th</sup> dec	cimal point) Lat:42.2836610 Long: -83.7421250						
Ownership Private	Public-Local Public-State Public-Federal Multiple						

## **Property Type**

Building 🖾 select sub-type below Commercial 🗌	Structure
Residential 🛛 Industrial 🔲 Other 🗔	Object

## **Architectural Information**

Construction Date	1922			
Architectural Style	Bungalow/Craftsman			
Building Form	Rectilinear			
Roof Form	Side-gable			
Roof Materials	Asphalt shingle			
Exterior Wall Materials	Shingle siding			
Foundation Materials	Unknown			
Window Materials	Wood			
Window Type	One-over-one, multi-light			
	casement, fixed			
Outbuildings	Yes 🛛 🛛 No 🗌			
Number/Type:	1-Garage			



## Eligibility

Individually	Criterion A		Criterion B	] [	Criterion C		Crite	erion D	]		
Eligible											
Criteria Conside	rations:		a. 🗌 b. 🗌 c.	🗌 d.	🗌 e. 🗌	f. 🗌 g.					
Component of	Contributing	to a	Non-contributin	g	Historic District Name:						
a Historic	district 🛛		to a district		Old Fourth Ward						
District											
Not Eligible											
Area(s) of Signif	icance										
Period(s) of Sig	nificance	1824	-1944								
Integrity – Does	the property p	ossess	s integrity in all or	some	of the 7 a	spects?					
Location	Design 🛛	Mate	rials 🛛 🛛 Work	mansh	hip 🛛	Setting	$\boxtimes$	Feeling	A	ssociation 🛛	
General Integrity	/:	Intact	Alte	ered 🗌	]	Mov	ed 🗌		Date(s)		
Historic Name		522	North State Stree	t							
Current/Commo	n Name	5181	North State Stree	t							
Historic/Original	Owner										
Historic Building	Use	Dom	estic/Single Dwel	lling							
Current Building Use Dom			Domestic/Single Dwelling								
Architect/Engineer/Designer											
Builder/Contractor											
Survey Date	11/13/2023		Recorded By	Emily	Ford			Agency R	Report #		]

For SHPO Use Only	SHPO Concurrence?: Y / N	Date:
Earm data: 6/25/2010		

l

Provide a detailed description of the property, including all character defining features and any accessory resources.

This one and one-half story Craftsman style dwelling is situated on the east side of North State Street facing St. Thomas the Apostle Catholic Church and features a stone foundation and wood shingle siding. The dwelling has a side gable roof clad in asphalt shingles and prominently features a wide shed dormer with two triple casement windows, each window featuring intersecting geometric muntins typical of the Craftsman style. A red brick chimney punctuates the center of the gable's peak. The dormer is located on the structure's primary (west) façade. The side gable extends on this façade as well to form a porch which frames the main entry, a paneled wood door with geometric window, which is situated to the north side of the elevation and flanked on the other side by a triple casement window with geometric panes. The porch is supported by square wood columns and square wood balustrade. The side elevations of the dwelling feature fixed and single-hung vinyl windows spaced evenly. The rear (east) elevation of the dwelling feature an additional shallow shed dormer which forms a half-story and shades two small, square casement windows, as well as a small shed porch which features square posts and balustrade and shades a rear entry door.

A garage stands at the far east end of the parcel. It has a front-gabled roof and is clad with wood shingle siding. It has an opening on the façade that is large enough for a single car.

### History of the Resource

Provide information on previous owners, land use, construction and alteration dates in a narrative format. <u>This is required</u> for all intensive level surveys and designation and recommended for other identification efforts.

The dwelling appears on the 1925 Sanborn as 522 N. State Street in its present location and plan, as well as the garage. Directories indicate first occupant of the building was Hilton Freeland, a metallurgist at Hoover Steel Ball Company, and his wife Jessie in 1922. In 1924, widow Mrs. Anna M. Harkins (1889-1976), a widow, took residence in the house and remained with her family for more than thirty years. Among her children were Leo, who became a book keeper at a bank; Leona, who became a nurse; Helen, who worked at University of Michigan until she married Wendell B. Forsythe, a salesman at the campus bootery. Anna worked as a laboratory assistant and, later, a nurse. The family lived in the house until the late 1950s.

### Statement of Significance/Recommendation of Eligibility

Provide a detailed explanation of the property's eligibility for the National Register, including an evaluation under at least one of the four criteria, discussion of the seven aspects of integrity, and recommendations about eligibility. <u>This is required</u> for all properties.

This dwelling is recommended for inclusion as a contributing resource to National Register-eligible Old Fourth Ward Historic District under Criterion C due to its high degree of integrity in terms of location, design, materials, workmanship, setting, and feeling.

The garage retains integrity of location, design, materials, workmanship, setting, feeling, and association and is recommended for inclustion as a contributing resource to National Register-eligible Old Fourth Ward Historic District.

### References

List references used to research and evaluate the individual property.

Ann Arbor Historic District Commission 1982 Old Fourth Ward Historic District. September 1982.

R. L. Polk & Co.

1922 Polk's Ann Arbor, Ypsilanti and Washtenaw County Directory (Detroit, Michigan: R.L. Polk &

	Company, Publishers). https://aadl.org/directory-1922-aa_ypsi_washtenaw-polk.
1924	Polk's Ann Arbor, Ypsilanti and Washtenaw County Directory (Detroit, Michigan: R.L. Polk & Company, Publishers). https://aadl.org/directory-1922-aa_ypsi_washtenaw-polk.
1932	Polk's Ann Arbor City Directory 1932 Including Ypsilanti (Detroit, Michigan: R.L. Polk & Company, Publishers). https://aadl.org/directory-1932-aa_ypsi-polk.
1934	Polk's Ann Arbor City Directory 1934 Including Ypsilanti (Detroit, Michigan: R.L. Polk & Company, Publishers). https://aadl.org/directory-1934-aa_ypsi-polk.
1941	Polk's Ann Arbor City Directory 1941 Including Ypsilanti (Detroit, Michigan: R.L. Polk & Company, Publishers). https://aadl.org/directory-1941-aa_ypsi-polk.
1945	Polk's Ann Arbor City Directory 1945 (Detroit, Michigan: R.L. Polk & Company, Publishers). https://aadl.org/directory-1945-aa-polk.
1951-	52 Polk's Ann Arbor City Directory 1951-52 (Detroit, Michigan: R.L. Polk & Company, Publishers). https://aadl.org/directory-1951_1952-aa-polk.
1955	Polk's Ann Arbor City Directory 1955 (Detroit, Michigan: R.L. Polk & Company, Publishers). https://aadl.org/directory-1955-aa_polk.
	Map Company
1916	Insurance Map from Ann Arbor, Washtenaw County, Michigan. New York, NY: Sanborn Map Company.
1925	Insurance Map from Ann Arbor, Washtenaw County, Michigan. New York, NY: Sanborn Map Company.





Figure 1. Detail of garage to the right of the driveway



Street Address	520 North Sta	20 North State Street						
City/Township, State, Zip Code	City of Ann A	City of Ann Arbor, Michigan, 48104						
County	Washtenaw County							
Assessor's Parcel #	Assessor's Parcel # 09-09-28-200-060							
Latitude/Longitude (to the 6th dec	cimal point)	Lat:42.						
Ownership Private	Public-Local		Public-State	Public-Federal	Multiple			

(Insert primary photograph below.)

## **Property Type**

Building 🛛 select sub-type below Commercial 🗌	Structure
Residential 🗵	Object
Industrial	· _
Other 🗌	

## **Architectural Information**

Construction Date	1932			
Architectural Style	Tudor Revival			
Building Form	Rectilinear			
Roof Form	Side-gable			
Roof Materials	Asphalt shingle			
Exterior Wall Materials	Brick, stucco			
Foundation Materials	Unknown			
Window Materials	Wood, Metal			
Window Type	Multilight-over-one, awning,			
	casement			
Outbuildings	Yes 🛛 🛛 No 🗌			
Number/Type:	1-Garage			



## Eligibility

Individually Eligible	Criterion A		Criterion B	Criterion	C 🗌 Cri	terion D		
Criteria Conside	rations:		a. 🗌 b. 🗌 c. [		] f. 🗌 g. 🗌			
Component of a Historic District			Non-contributing to a district		District Name:			
Not Eligible								
Area(s) of Signif	icance							
Period(s) of Sig	nificance	1824	-1944					
Integrity – Does	the property p	ossess	integrity in all or	some of the 7	aspects?			
Location 🛛 Design 🖾 Materials 🖾 Workmanship 🖾 Setting 🖾			Feeling 🖂	Association				
General Integrity	/:	Intact	ntact 🛛 Altered 🗌 Moved 🗌 Date(s):			ite(s):		
Historic Name								
Current/Commo	n Name	5201	520 North State Street					
Historic/Original	Owner							
Historic Building Use Dom		Dom	Domestic/Single Dwelling					
Current Building Use Dom		Domestic/Single Dwelling						
Architect/Engineer/Designer								
Builder/Contractor								
Survey Date	11/13/2023		Recorded By	Emily Ford		Agency Repo	rt #	

For SHPO Use Only	SHPO Concurrence?: Y / N	Date:
Form data: 6/25/2010		

Provide a detailed description of the property, including all character defining features and any accessory resources.

This one-and-a-half story single-family dwelling is situated on the east side of North State Street facing St. Thomas the Apostle Catholic Church and was constructed around 1932. The Tudor Revival house with a roughly rectangular plan has a side-gable roof clad in asphalt shingles and punctuated with a brick chimney situated off-center on the east side. The structure has a brick foundation and its exterior walls are primarily clad in brick veneer. The main (west) elevation features two steep gables that project from the elevation: the north gable features a half-timbered design and arched, louvered vent, and sits above three windows with 4/4, metal-frame, single-hung sashes. The south gable shelters a porch with a low arch framing the primary entry. The south elevation features the south gable end of the roof, which is clad in weatherboard siding while the first story is clad in brick veneer with a soldier course punctuating floor level. Windows on this elevation include single and paired, metal frame, single-hung sashes with one-over-one and four-over-four configuration. The rear of the dwelling also features a gable projection.

A garage stands at the southeast corner of the parcel and faces west. It is one-and-one half stories and its large front gable is finished with half timbers. A wide garage door spans the façade.

#### History of the Resource

Provide information on previous owners, land use, construction and alteration dates in a narrative format. <u>This is required</u> for all intensive level surveys and designation and recommended for other identification efforts.

This structure does not appear on the 1925 Sanborn, and directories indicate it was constructed around 1932 with the first occupant being Dean E. Hobart, assistant professor at University of Michigan, and his wife Arletta E. Hobart. The house served as a rental through the 1950s, primarily for students, with no single occupant remaining more than one or two years.

### Statement of Significance/Recommendation of Eligibility

Provide a detailed explanation of the property's eligibility for the National Register, including an evaluation under at least one of the four criteria, discussion of the seven aspects of integrity, and recommendations about eligibility. <u>This is required</u> for all properties.

This dwelling is recommended for inclusion as a contributing resource to National Register-eligible Old Fourth Ward Historic District under Criterion C due to its high degree of integrity in terms of location, design, materials, workmanship, setting, feeling, and association.

The garage retains integrity of location, design, materials, workmanship, setting, feeling, and association and is recommended for inclustion as a contributing resource to National Register-eligible Old Fourth Ward Historic District.

#### References

List references used to research and evaluate the individual property.

R. L. Polk & Co.

- 1932 Polk's Ann Arbor City Directory 1932 Including Ypsilanti (Detroit, Michigan: R.L. Polk & Company, Publishers). https://aadl.org/directory-1932-aa\_ypsi-polk.
- 1935 Polk's Ann Arbor City Directory 1935 Including Ypsilanti (Detroit, Michigan: R.L. Polk & Company, Publishers). https://aadl.org/directory-1935-aa\_ypsi-polk.
- 1942 Polk's Ann Arbor City Directory 1942 Including Ypsilanti (Detroit, Michigan: R.L. Polk & Company, Publishers). https://aadl.org/directory-1942-aa\_ypsi-polk.

1945	Polk's Ann Arbor City Directory 1945 (Detroit, Michigan: R.L. Polk & Company, Publishers).
	https://aadl.org/directory-1945-aa-polk.

Sanborn Map Company 1925 Insurance Map from Ann Arbor, Washtenaw County, Michigan. New York, NY: Sanborn Map Company.





Figure 1. Detail of garage to the left of the driveway



Street Address	528 North Sta	528 North State Street				
City/Township, State, Zip Code	City of Ann A	City of Ann Arbor, Michigan, 48104				
County	Washtenaw County					
Assessor's Parcel #	09-09-28-200-059					
Latitude/Longitude (to the 6 <sup>th</sup> decimal point)			2836530	Long: -83	.741560	
Ownership Private	Public-Local		Public-State	Public-Fe	deral 🗌	Multiple

## Property Type

Building 🛛 select sub-type below Commercial 🗌	Structure
Residential 🗵	Object
Industrial 🗌	
Other 🗌	

## **Architectural Information**

Construction Date	1915		
Architectural Style	Vernacular		
Building Form	Rectilinear		
Roof Form	Cross-gable		
Roof Materials	Asphalt shingle		
Exterior Wall Materials	Clapboard siding		
Foundation Materials	Parge coated		
Window Materials	Wood		
Window Type	One-over-one, four-over-one,		
	six-over-one, twelve-over-		
	one, round arch, fixed		
Outbuildings	Yes 🛛 🛛 No 🗌		
Number/Type:	1-Garage		



Individually Eligible	Criterion A		Criterion B	Criterion	C 🗌 Cri	terion D		
Criteria Conside	erations:		a. 🗌 b. 🗌 c. [	d. 🔄 e. 🗌	f. 🗌 g. 🗌			
Component of a Historic District	f Contributing to a district		Non-contributing to a district	g Historic D Old Fourt	istrict Name: h Ward			
Not Eligible								
Area(s) of Signi	ficance							
Period(s) of Sig	nificance	1824	-1944					
Integrity – Does	the property p	osses	s integrity in all or s	some of the 7 a	aspects?			
Location 🛛 Design 🖾 Materials 🖾 Workmanship 🖾 Setting 🗌 Feeling 🖾 Association 🖾				Association				
General Integrity:		Intac	t 🖂 🛛 🛛 Alter	red 🗌	Moved [	] [	Date(s):	
Historic Name								
Current/Commo	on Name	528	528 North State Street					
Historic/Origina	Owner							
Historic Building Use Dom		Domestic/Single Dwelling						
Current Building Use Dom		Domestic/Single Dwelling						
Architect/Engineer/Designer								
Builder/Contractor								
Survey Date	11/13/2023		Recorded By E	Emily Ford		Agency Rep	oort #	

For SHPO Use Only SHPO Concurrence?: Y / N Date:	
--	--

Provide a detailed description of the property, including all character defining features and any accessory resources.

The one-and-a-half story Vernacular dwelling at 528 N. State Street is situated on the east side of the street across from St. Thomas the Apostle church and school. The vernacular-style frame building has a cross-gable roof clad in asphalt shingle and punctuated by a brick chimney projecting from the northern gable peak. The dwelling has a concrete foundation and is clad in weatherboard siding. The primary elevation of the dwelling features a shed porch approached by five masonry stairs and supported by three wood Doric columns with square masonry-and-stucco bases. The primary entry is in-line with the stairs at the north end of the elevation and is enclosed by a wood panel door with six lights and an aluminum screen door. Opposite the entry on the south side of the elevation is a large vinyl window, single hung with twelve-over-one configuration. Above the shed porch are two vinyl one-over-one windows. A fixed lunette window is situated directly below the gable apex. The side elevations of the dwelling feature single hung vinyl windows with six-over-one and eight-over-one configuration, as well as a four panel wood side door at ground level on the north elevation.

According to the 1925 Sanborn map, an auto garage stood along the south parcel line, east of the house. Street View Imagery from November 2020 shows a small, flat-roofed, stuccoed garage with a single-car garage opening.

#### History of the Resource

Provide information on previous owners, land use, construction and alteration dates in a narrative format. <u>This is required</u> for all intensive level surveys and designation and recommended for other identification efforts.

The vernacular dwelling at 528 N. State St. was built in 1915 and was for the next decade occupied by several professionals including student Eugene B. Houseman (1916) architect John G. White (1918) and the family of dentist D.E. Standish (1923). From 1926 to 1942, the house was occupied by Sarah McCourt (1873-1942), who lived with uncles and siblings prior to taking residence at the house. She appears never to have married.

### Statement of Significance/Recommendation of Eligibility

Provide a detailed explanation of the property's eligibility for the National Register, including an evaluation under at least one of the four criteria, discussion of the seven aspects of integrity, and recommendations about eligibility. <u>This is required</u> for all properties.

This dwelling and garage are recommended for inclusion as a contributing resource to National Register-eligible Old Fourth Ward Historic District under Criterion C due to its high degree of integrity in terms of location, design, materials, workmanship, feeling, and association.

#### References

List references used to research and evaluate the individual property.

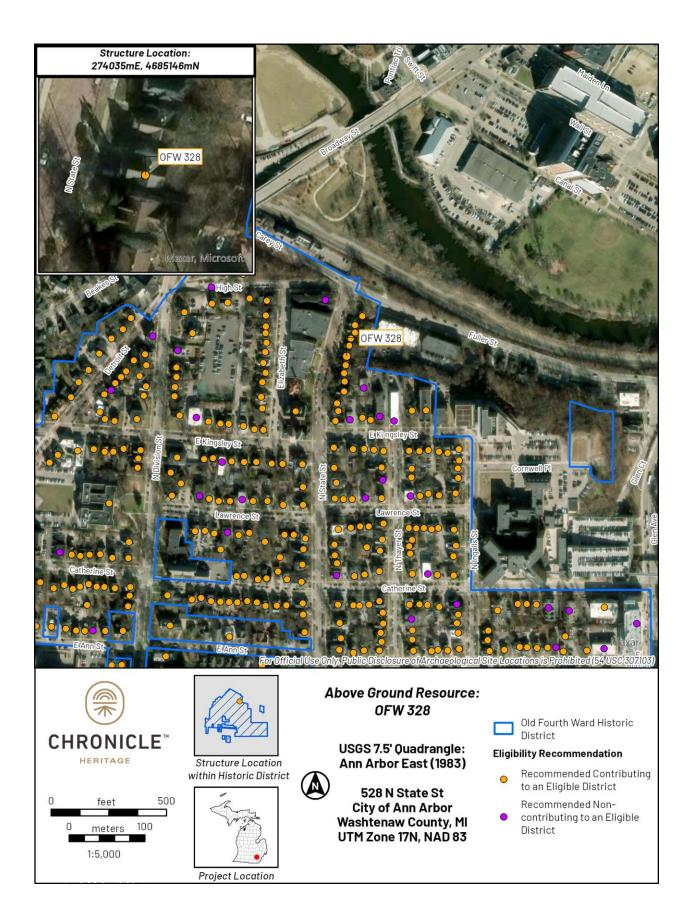
#### Google

2020 "Street View, Nov. 2020." Google.com.

R. L. Polk & Co.

- 1915 Polk's Ann Arbor City Directory (Detroit, Michigan: R.L. Polk & Company, Publishers). https://aadl.org/directory-1915-aa\_polk.
- 1916 Polk's Ann Arbor, Ypsilanti and Washtenaw County Directory 1916 (Detroit, Michigan: R.L. Polk & Company, Publishers). https://aadl.org/directory-1916-aa\_ypsi\_washtenaw-polk.
- 1918 R.L. Polk & Co.'s Ann Arbor, Ypsilanti and Washtenaw County Directory (Detroit, Michigan: R.L. Polk & Company, Publishers). https://aadl.org/directory-1918-aa\_ypsi\_washtenaw-polk.

1923	Polk's Ann Arbor City Directory (Detroit, Michigan: R.L. Polk & Company, Publishers). https://aadl.org/directory-1923-aa_polk.
1924	Polk's Ann Arbor, Ypsilanti and Washtenaw County Directory (Detroit, Michigan: R.L. Polk & Company, Publishers). https://aadl.org/directory-1922-aa_ypsi_washtenaw-polk.
1932	Polk's Ann Arbor City Directory 1932 Including Ypsilanti (Detroit, Michigan: R.L. Polk & Company, Publishers). https://aadl.org/directory-1932-aa_ypsi-polk.
1934	Polk's Ann Arbor City Directory 1934 Including Ypsilanti (Detroit, Michigan: R.L. Polk & Company, Publishers). https://aadl.org/directory-1934-aa_ypsi-polk.
1941	Polk's Ann Arbor City Directory 1941 Including Ypsilanti (Detroit, Michigan: R.L. Polk & Company, Publishers). https://aadl.org/directory-1941-aa_ypsi-polk.
1945	Polk's Ann Arbor City Directory 1945 (Detroit, Michigan: R.L. Polk & Company, Publishers). https://aadl.org/directory-1945-aa-polk.
Sanborn M	lap Company
1916	Insurance Map from Ann Arbor, Washtenaw County, Michigan. New York, NY: Sanborn Map Company.
1925	Insurance Map from Ann Arbor, Washtenaw County, Michigan. New York, NY: Sanborn Map Company.





Street Address	530 North Sta	530 North State Street				
City/Township, State, Zip Code	City of Ann A	City of Ann Arbor, Michigan, 48104				
County	Washtenaw County					
Assessor's Parcel #	09-09-28-200-058					
Latitude/Longitude (to the 6 <sup>th</sup> dec	Lat:42.	2836580	Long: -83.7414109			
Ownership Private	Public-Local		Public-State	Public-Federal	Multiple	

(Insert primary photograph below.)

## **Property Type**

Building 🛛 select sub-type below	Structure
Commercial 🗌	
Residential 🛛	Object
Industrial 🗌	-
Other 🗌	

## **Architectural Information**

Construction Date	1909		
Architectural Style	Dutch Colonial		
Building Form	Rectilinear		
Roof Form	Cross-gambrel		
Roof Materials	Asphalt shingle		
Exterior Wall Materials	Asbestos siding		
Foundation Materials	Rock face concrete block		
Window Materials	Wood		
Window Type	One-over-one, fixed		
Outbuildings	Yes 🛛 🛛 No 🗌		
Number/Type:	1-Garage		



		_				
Individually	Criterion A		Criterion B	Criterion C		
Eligible						
Criteria Conside	erations:		a. 🗌 b. 🗌 c. [	🗌 d. 🗌 e. 🗌 f. 🗌 g. 🗌		
Component of	Contributing	to a	Non-contributing	g Historic District Name:		
a Historic	district 🖂		to a district	Old Fourth Ward		
District			_			
Not Eligible						
<b>.</b>		1				
Area(s) of Signi	ficance					
Period(s) of Sig	nificance	1824	-1944			
Integrity – Does	the property p	ossess	s integrity in all or	some of the 7 aspects?		
Location	Design 🛛	Mate	erials 🗌 🛛 Workr	manship 🛛 Setting 🗌 Feeling 🖾 Association 🖾		
		Intact	tact 🛛 Altered 🗌 Moved 🗌 Date(s):			
Historic Name						
Current/Common Name 530		530 I	530 North State Street			
Historic/Original Owner						
U		Domestic/Single Dwelling				
Current Building Use Dome		Domestic/Single Dwelling				
Architect/Engineer/Designer						
Builder/Contractor						
Survey Date	11/13/2023		Recorded By I	Emily Ford Agency Report #		

For SHPO Use Only	SHPO Concurrence?: Y / N	Date:
Form data: 6/25/2010		

Provide a detailed description of the property, including all character defining features and any accessory resources.

This one-and-a-half story Dutch Colonial dwelling was constructed in 1909 and is situated on the east side of North State Street facing St. Thomas the Apostle church and school. The dwelling features a cross-gambrel roof with eave returns clad in asphalt shingles and featuring a brick chimney situated atop the gambrel's peak on the far north side. The dwelling has a mortared fieldstone foundation and is clad in asbestos siding. The primary (west) façade of the dwelling features a hip porch supported by tapered columns clad in asbestos tile. The porch is approached by stairs situated parallel to the porch with a stuccoed side wall and metal hand rail. The main entry is situated beneath the porch overhang and is comprised of a wood paneled door on the north side of the elevation. Opposite the entry on the south side of the elevation is a large single hung metal window with 1/1 configuration. Two single-hung metal frame windows with 1/1 configuration are evenly spaced above the porch roof. A square wooden louvered vent is situated directly beneath the roof peak. The north elevation of the dwelling features a four paneled side door and fixed metal frame windows. The south elevation of the dwelling features four single-hung metal frame windows with 1/1 configuration evenly spaced across the first and upper story.

According to the county parcel record, a 400 square-foot outbuilding is present on the parcel. The outbuilding is visible on the 1947 aerial photo ith a flat or low-pitched roof. Though the structure was only partially visible from the right-of-way during the current survey, it appears to have a low-pitch gabled roof and wood siding.

#### History of the Resource

Provide information on previous owners, land use, construction and alteration dates in a narrative format. <u>This is required</u> for all intensive level surveys and designation and recommended for other identification efforts.

This dwelling was built in 1909 with its first residents being finisher Frank Bristol and his wife Fannie. In 1915, post office worker Willard L. Burris and his wife Mary purchased the dwelling and lived there for 45 years until Mary Burris died in 1959. In the 1920s, their children Carlotta, Dorothy, and Richard lived with them.

### Statement of Significance/Recommendation of Eligibility

Provide a detailed explanation of the property's eligibility for the National Register, including an evaluation under at least one of the four criteria, discussion of the seven aspects of integrity, and recommendations about eligibility. <u>This is required for all properties</u>.

This dwelling and outbuilding are recommended for inclusion as a contributing resource to National Registereligible Old Fourth Ward Historic District under Criterion C due to its high degree of integrity in terms of location, design, workmanship, feeling, and association.

#### References

List references used to research and evaluate the individual property.

Ancestry.com

1959 "Mary Gertrude Burris." U.S. Find a Grave Index, 1600s-Current. Electronic document, https://www.ancestry.com/discoveryui-content/view/29858234:60525.

**BS&A** Online

2024 "530 N STATE ST." BS&A Online Source for Municipal Data. Electronic document, https://www.bsaonline.com/Home/WelcomePage.

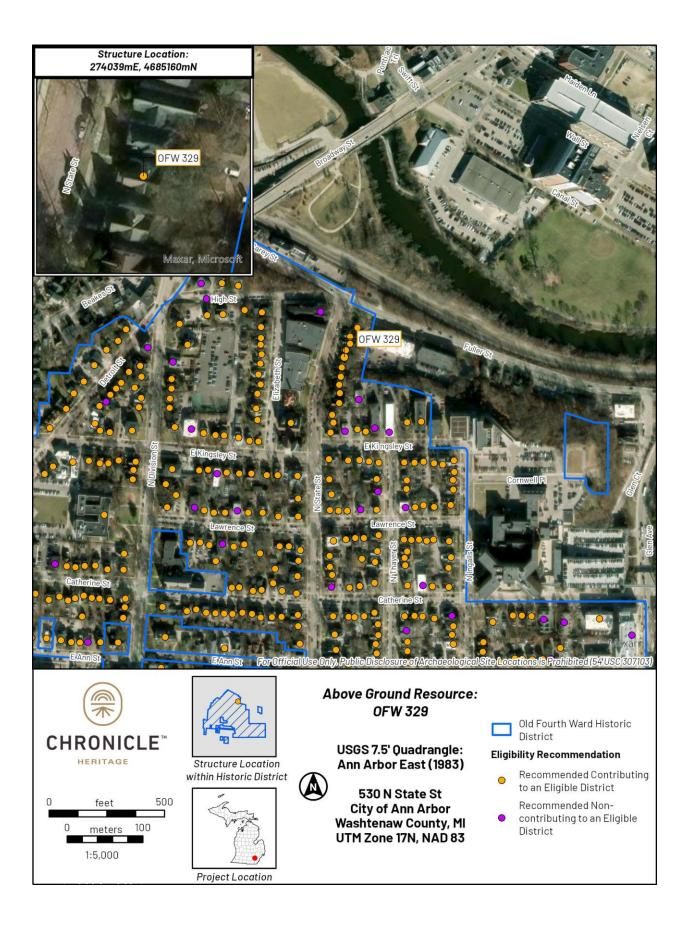
R. L. Polk & Co.

1910 R. L. Polk & Co.'s 1910 Ann Arbor, Ypsilanti and Washtenaw County Directory (Detroit, Michigan: R.L. Polk & Company, Publishers). https://aadl.org/directory-1910-aa\_ypsi\_washtenaw-polk.

- 1915 Polk's Ann Arbor City Directory (Detroit, Michigan: R.L. Polk & Company, Publishers). https://aadl.org/directory-1915-aa\_polk.
- 1930 Polk's Ann Arbor City Directory Including Ypsilanti (Detroit, Michigan: R.L. Polk & Company, Publishers). https://aadl.org/directory-1930-aa\_ypsi-polk.

United States Census Bureau

1920 Fourteenth Census of the United States: 1920 Population Schedule. www.Ancestry.com.





Street Address	534 North State Street				
City/Township, State, Zip Code	City of Ann Arbor, Michigan, 48104				
County	Washtenaw County				
Assessor's Parcel #	09-09-28-200-057				
Latitude/Longitude (to the 6 <sup>th</sup> dec	cimal point) Lat:42.283617 Long: -83.7412240				
Ownership Private	Public-Local Public-State Public-Federal Multiple				

(Insert primary photograph below.)

## **Property Type**

Building 🛛 select sub-type below	Structure
Commercial 🗌	
Residential 🛛	Object
Industrial 🗌	-
Other 🗌	

## **Architectural Information**

Construction Date	1908		
Architectural Style	Craftsman		
Building Form	Rectilinear		
Roof Form	Hip		
Roof Materials	Asphalt shingle		
Exterior Wall Materials	Vinyl and shingle siding		
Foundation Materials	Rock face concrete block		
Window Materials	Vinyl		
Window Type	One-over-one		
Outbuildings	Yes 🛛 🛛 No 🗌		
Number/Type:	1-Garage		



Individually	Criterion A		Criterion B		Criterion C	Crite	erion D	
Eligible								
Criteria Conside			a. 🔄 b. 🔄 c.	<u> </u>		g	T	
Component of	Contributing	to a	Non-contributir	ng	Historic District Name:			
a Historic	district 🖂		to a district		Old Fourth Ward			
District								
Not Eligible 🗌								
Area(s) of Signif	icance							
Period(s) of Sigi	nificance	1824	1824-1944					
Integrity – Does	the property p	ossess	s integrity in all or	some	e of the 7 aspe	ects?		
Location	Design 🛛	Mate	rials 🛛 🛛 Work	mans	ship 🛛 🛛 Se	tting 🗌	Feeling 🛛	Association
		Intact	tact 🛛 Altered 🗌 Moved 🗌 Date(s):			(s):		
Historic Name								
Current/Commo	n Name	534 I	534 North State Street					
Historic/Original Owner								
<u> </u>		Dom	Domestic/Single Dwelling					
Ŭ		Dom	Domestic/Single Dwelling					
Architect/Engineer/Designer		_						
Builder/Contractor								
Survey Date	11/13/2023		Recorded By	Mere	edith McCulley		Agency Report	#

For SHPO Use Only	SHPO Concurrence?: Y / N	Date:
Form date: 6/25/2019		

Provide a detailed description of the property, including all character defining features and any accessory resources.

Located on the east side of North State Street, the one-and-a-half-story, Craftsman-style dwelling rests on a rusticated concrete block foundation, is clad in wood siding, and is covered by an asphalt shingle hipped roof. On top of the hipped roof is a narrower, central, hipped-roof section, which terminates in a hipped dormer on the front and rear slopes of the roof. A hipped wall dormer is centrally located on the south roof slope. The dormers are clad in wood shingles. The one-story, partial-width front porch has a concrete deck and a hipped roof supported by battered, stuccoed columns that rest on a stuccoed half-wall. Concrete steps access the porch. The off-center entrance contains a wooden half-light door. The house features single and paired one-over-one vinyl sash windows.

A ca. 1920 garage stands in the northeast corner of the parcel. It is present on the 1947 aerial photo but could not be observed from the right-of-way. The parcel's property record indicates that it has a 216 square foot footprint and is clad with siding.

### History of the Resource

Provide information on previous owners, land use, construction and alteration dates in a narrative format. <u>This is required</u> for all intensive level surveys and designation and recommended for other identification efforts.

This house was likely built in 1908, as it was not listed in the 1908 Polk directory and was labeled with an A instead of an address number on that year's Sanborn map. In 1910, the house was rented by Willard Burris (a post office clerk), his wife Mary G., and their two daughters. The Burris family purchased and moved into the house next door (530 North State Street) in 1915. A garage was built behind the house between 1916 and 1925. In 1920, the house was rented by Norman Terry (a plasterer) and his wife Laura. Laura (a laundry checker) owned the house in 1930. In 1940, a widow named Jennie Shanklin (a hospital secretary) owned the house and lived there with her two daughters.

### Statement of Significance/Recommendation of Eligibility

Provide a detailed explanation of the property's eligibility for the National Register, including an evaluation under at least one of the four criteria, discussion of the seven aspects of integrity, and recommendations about eligibility. <u>This is required for all properties</u>.

The house is recommended for inclusion as a contributing resource to National Register-eligible Old Fourth Ward Historic District under Criterion C due to its high degree of integrity in terms of location, design, materials, workmanship, association, and feeling.

Though the garage was not visible from the right-of-way, its apparent date of construction and appearance on the 1947 aerial photo make it eligible as a contributing resource to the National Register-eligible Old Fourth Ward Historic District.

#### References

List references used to research and evaluate the individual property.

**BS&A** Online

2024 "534 N STATE ST." BS&A Online Source for Municipal Data. Electronic document, https://www.bsaonline.com/Home/WelcomePage.

#### R. L. Polk & Co.

1915 Polk's Ann Arbor City Directory (Detroit, Michigan: R.L. Polk & Company, Publishers). https://aadl.org/directory-1915-aa\_polk.

Ма	MapWashtenaw				
	2024	Washtenaw County. Electronic document, https://gisappsecure.ewashtenaw.org/mapwashtenaw.			
Sa	Sanborn Map Company				
	1908	Insurance Map from Ann Arbor, Washtenaw County, Michigan. New York, NY: Sanborn Map Company.			
	1916	Insurance Map from Ann Arbor, Washtenaw County, Michigan. New York, NY: Sanborn Map Company.			
	1925	Insurance Map from Ann Arbor, Washtenaw County, Michigan. New York, NY: Sanborn Map Company.			
Un	ited Stat	tes Census Bureau			
	1910	Thirteenth Census of the United States: Schedule No. 1—Population. www.Ancestry.com.			
	1920	Fourteenth Census of the United States: 1920 Population Schedule. www.Ancestry.com.			
	1930	Fifteenth Census of the United States: 1930 Population Schedule. www.Ancestry.com.			
	1940	Sixteenth Census of the United States: 1940 Population Schedule. www.Ancestry.com.			





Street Address	538 North State	538 North State Street				
City/Township, State, Zip Code	ip Code City of Ann Arbor, Michigan, 48104					
County Washtenaw County						
Assessor's Parcel # 09-09-28-200-056						
Latitude/Longitude (to the 6 <sup>th</sup> dec	imal point)	_at:42.2834879	Long: -83.741249			
Ownership Private	Public-Local	Public-State	Public-Federal	Multiple		

(Insert primary photograph below.)

## **Property Type**

Building 🛛 select sub-type below	Structure
Commercial 🗌	
Residential 🛛	Object
Industrial 🗌	-
Other	

## **Architectural Information**

Construction Date	1902				
Architectural Style	Vernacular				
Building Form	T-shape				
Roof Form	Cross-gable				
Roof Materials	Asphalt shingle				
Exterior Wall Materials	Stucco, asbestos siding				
Foundation Materials	Smooth face oncrete block				
Window Materials	Wood				
Window Type	One-over-one				
Outbuildings	Yes 🗌 🛛 No 🖂				
Number/Type:	NA				



Individually	Criterion A		Criterion B	Criterion	Criterion C			
Eligible								
Criteria Conside	erations:		a. 🗌 b. 🗌 c. 🛛	🗌 d. 🗌 e. 🗌	f. 🗌 g. 🗌			
Component of	Contributing	to a	Non-contributing	g Historic D	Historic District Name:			
a Historic	district 🖂		to a district	Old Fourt	Old Fourth Ward			
District								
Not Eligible								
<u> </u>		1						
Area(s) of Signi								
Period(s) of Sig	nificance	1824	824-1944					
Integrity – Does	the property p	ossess	s integrity in all or s	some of the 7 a	spects?			
Location	Design 🛛	Mate	erials 🗌 🛛 Workn	nanship 🛛	Setting	Feeling 🛛	Association	
General Integrity: Intac			ntact 🛛 Altered 🗌 Moved 🗌 Date(s):				s):	
Historic Name								
Current/Common Name 538 North S			North State Street					
Historic/Origina	Historic/Original Owner							
Historic Building Use Domestic/Secondary Structure								
¥			Domestic/Multiple Dwelling					
Architect/Engineer/Designer								
Builder/Contractor								
Survey Date 11/13/2023			Recorded By L	_illian Hutzell		Agency Report #	<b>#</b>	

For SHPO Use Only	SHPO Concurrence?: Y / N	Date:
Form data: 6/25/2010		

Provide a detailed description of the property, including all character defining features and any accessory resources.

The vernacular-style single family residence located at 538 North State Street is on the east side of North State Street between High Street to the north and East Kingsley Street to the south. It is a two-story, wood-frame house with a T-shaped footprint. The dwelling is covered in a cross-gable roof, clad in asphalt shingles. A brick chimney rests on the ridge of the front gable, near the gable intersection. The dwelling rests on a concrete block foundation. The house is clad in stucco and asbestos siding. The original one-story entrance porch, which rests between the two interesting gable ends of the house, has been enclosed and clad in asbestos siding. The west elevation has a single entrance within the central section of the elevation. This entrance is a single door, atop a stone entrance stoop reached by three stairs with aluminum railings. The west elevation features One-over-one vinyl-framed windows. The north elevation features One-over-one wood-framed windows. The south elevation features one-over-one wood-framed windows and a single, uncovered door.

### **History of the Resource**

Provide information on previous owners, land use, construction and alteration dates in a narrative format. <u>This is required</u> for all intensive level surveys and designation and recommended for other identification efforts.

This dwelling was built in 1902. According to the 1902 Ann Arbor City Directory, William A. Seery, was the first resident at 538 North State Street. Seery was a Deputy Register for the City of Ann Arbor. Seery lived with his wife, Emma E. Seery. By 1920, dentist Delmer E. Standish purchased the property. He resided there until 1926 when he moved and his son, fireman Fred Standish and daughter-in-law Mary took residence there. Fred and Mary Standish lived at the residence until 1940, when it became a rental.

### Statement of Significance/Recommendation of Eligibility

Provide a detailed explanation of the property's eligibility for the National Register, including an evaluation under at least one of the four criteria, discussion of the seven aspects of integrity, and recommendations about eligibility. <u>This is required</u> for all properties.

The house is recommended for inclusion as a contributing resource to National Register-eligible Old Fourth Ward Historic District under Criterion C due to its high degree of integrity in terms of location, design, workmanship, association, and feeling.

### References

List references used to research and evaluate the individual property.

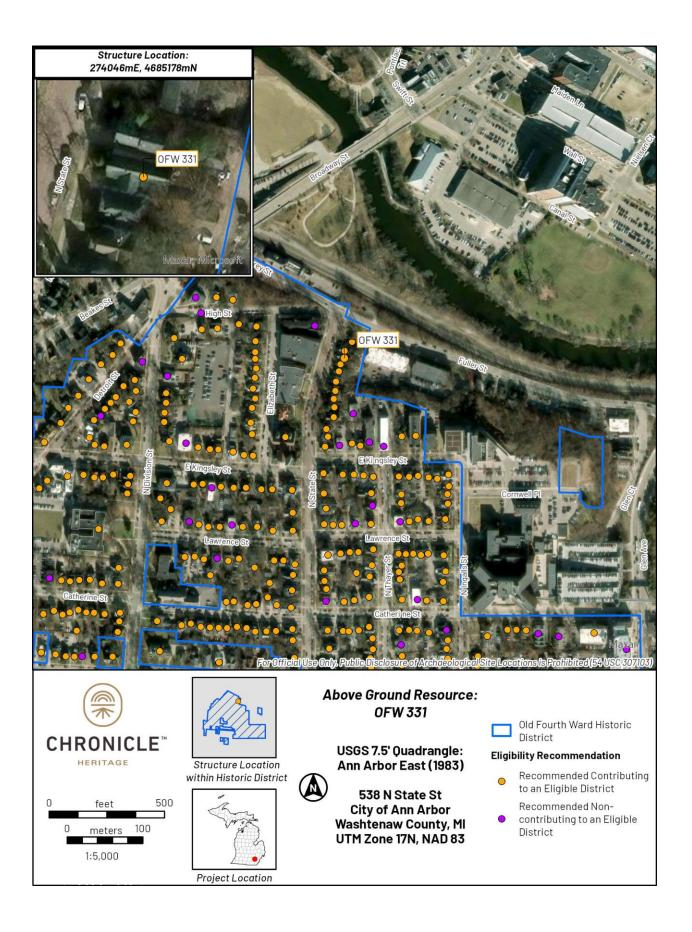
Mills, Glen V.

1902 Glen V. Mills' Ann Arbor City Directory (Ann Arbor, Michigan: Glen V. Mills, Publisher). https://aadl.org/directory-1902-aa-glen\_v\_mills.

R. L. Polk & Co.

- 1923 Polk's Ann Arbor City Directory (Detroit, Michigan: R.L. Polk & Company, Publishers). https://aadl.org/directory-1923-aa\_polk.
- 1924 Polk's Ann Arbor, Ypsilanti and Washtenaw County Directory (Detroit, Michigan: R.L. Polk & Company, Publishers). https://aadl.org/directory-1922-aa\_ypsi\_washtenaw-polk.
- 1932 Polk's Ann Arbor City Directory 1932 Including Ypsilanti (Detroit, Michigan: R.L. Polk & Company, Publishers). https://aadl.org/directory-1932-aa\_ypsi-polk.
- 1934 Polk's Ann Arbor City Directory 1934 Including Ypsilanti (Detroit, Michigan: R.L. Polk & Company, Publishers). https://aadl.org/directory-1934-aa\_ypsi-polk.

1941	Polk's Ann Arbor City Directory 1941 Including Ypsilanti (Detroit, Michigan: R.L. Polk & Company, Publishers). https://aadl.org/directory-1941-aa_ypsi-polk.
1945	Polk's Ann Arbor City Directory 1945 (Detroit, Michigan: R.L. Polk & Company, Publishers). https://aadl.org/directory-1945-aa-polk.
Sanborn M	lap Company
1899	Insurance Map from Ann Arbor, Washtenaw County, Michigan. New York, NY: Sanborn Map Company.
1908	Insurance Map from Ann Arbor, Washtenaw County, Michigan. New York, NY: Sanborn Map Company.





Street Address	540 North State Street
City/Township, State, Zip Code	City of Ann Arbor, Michigan, 48104
County	Washtenaw County
Assessor's Parcel #	09-09-28-200-055
Latitude/Longitude (to the 6 <sup>th</sup> dec	cimal point) Lat:42.2833060 Long: -83.7412580
Ownership Private	Public-Local Public-State Public-Federal Multiple

(Insert primary photograph below.)

## **Property Type**

Building 🖾 select sub-type below Commercial 🗌	Structure
Residential 🖂	Object
Industrial	· _
Other 🗌	

## **Architectural Information**

Construction Date	1880					
Architectural Style	Vernacular					
Building Form	Rectilinear					
Roof Form	Front-gable					
Roof Materials	Asphalt shingle					
Exterior Wall Materials	Clapboard and scalloped					
	shingle siding					
Foundation Materials	Parge coated					
Window Materials	Wood with aluminum storm					
	covers					
Window Type	Four-over-one					
Outbuildings	Yes 🛛 🛛 No 🗌					
Number/Type:	1-Garage					



## Eligibility

Individually Eligible	Criterion A		Criterion B		Criterion C	] Cr	iterion D		
Criteria Considerations:		a. □ b. □ c.	Пd	. 🗌 e. 🗌 f. [					
Component of a Historic District	Contributing to a district		Non-contributin to a district		Historic Distri Old Fourth W	ct Name	:		
Not Eligible									
Area(s) of Signi	ficance								
Period(s) of Sig	nificance	1824	-1944						
Integrity – Does	the property p	ossess	s integrity in all o	r som	e of the 7 aspe	cts?			
Location	Design 🛛	Mate	rials 🛛 🛛 Worl	kmans	ship 🛛 🛛 Set	tting 🗌	Feeling	$\square$ A	ssociation 🛛
General Integrit	y:	Intact	ntact 🛛 Altered 🗌 Moved 🗌 Date(s):						
Historic Name 46 N			State prior to 18	98					
Current/Common Name 540 North S			North State Stree	et					
Historic/Origina	Historic/Original Owner								
Historic Building Use Dome			Domestic/Single Dwelling						
Current Building Use Dome			Domestic/Single Dwelling						
Architect/Engineer/Designer									
Builder/Contractor									
Survey Date 11/13/2023			Recorded By	Lillia	n Hutzell		Agency F	Report #	

For SHPO Use Only SHPO Concurrence?: Y / N Date:

Provide a detailed description of the property, including all character defining features and any accessory resources.

The vernacular-style single family residence located at 540 North State Street is on the east side of North State Street between High Street to the north and East Kingsley Street to the south. It is a two- story, wood-frame house with a rectangular-shaped footprint. The dwelling is covered in a front-gable roof, clad in asphalt shingles. A brick chimney rests on the roof ridge. The dwelling rests on a stone and concrete block foundation. The house is clad in horizontal wood siding and wood shingle siding within the gables. The west elevation has a single door entrance on the south side of the elevation. This entrance is a single door, atop a wood stoop reached by five stairs with wood railings. The west elevation features four-over-one wood-framed windows with aluminum storm windows. The south elevation features four-over-one wood-framed windows with aluminum storm windows. The south elevation features four-over-one wood-framed windows with aluminum storm windows. The south elevation features four-over-one wood frame porch.

A single-story garage building is present at the far rear (east) boundary of the parcel. Only partially visible from Fuller Street, the building is clad in clapboard with a front-gable roof clad in asphalt shingle. A central one-overone wooden-sash window is present at the east elevation. It is visible in the 1947 aerial photo.

### History of the Resource

Provide information on previous owners, land use, construction and alteration dates in a narrative format. <u>This is required</u> for all intensive level surveys and designation and recommended for other identification efforts.

The dwelling is visible on the 1880 Panoramic view of the city of Ann Arbor, Washtenaw County, Michigan as well as the 1888 Sanborn Fire Insurance Map of Ann Arbor, Washtenaw County, Michigan. The original address for this property was 46 North State Street. The address was changed to 540 North State Street in 1898. The earliest Ann Arbor City Directory that features this property is the 1883-1884 directory. In 1883, George W. Leonard, a telegraph operator, and his wife, Mrs. Addie Leonard, lived at 46 North State Street. In the early twentieth century the house was occupied by Louis Lindemann and his wife Dora. Lindemann died between 1920 and 1926, with Mrs. Dora Lindemann remaining in the house until the late 1940s.

### Statement of Significance/Recommendation of Eligibility

Provide a detailed explanation of the property's eligibility for the National Register, including an evaluation under at least one of the four criteria, discussion of the seven aspects of integrity, and recommendations about eligibility. <u>This is required</u> for all properties.

The house is recommended for inclusion as a contributing resource to National Register-eligible Old Fourth Ward Historic District under Criterion C due to its high degree of integrity in terms of location, design, materials, workmanship, association, and feeling.

Though only partially visible, the garage appears to retain integrity of location, design, materials, association, and feeling. It is recommended for inclusion as a contributing resource to the National Register-eligible Old Fourth Ward Historic District.

#### References

List references used to research and evaluate the individual property.

R. L. Polk & Co.

1923 Polk's Ann Arbor City Directory (Detroit, Michigan: R.L. Polk & Company, Publishers). https://aadl.org/directory-1923-aa\_polk.

1924 Polk's Ann Arbor, Ypsilanti and Washtenaw County Directory (Detroit, Michigan: R.L. Polk & Company, Publishers). https://aadl.org/directory-1922-aa\_ypsi\_washtenaw-polk.

1932	Polk's Ann Arbor City Directory 1932 Including Ypsilanti (Detroit, Michigan: R.L. Polk & Company, Publishers). https://aadl.org/directory-1932-aa_ypsi-polk.				
1934	Polk's Ann Arbor City Directory 1934 Including Ypsilanti (Detroit, Michigan: R.L. Polk & Company, Publishers). https://aadl.org/directory-1934-aa_ypsi-polk.				
1941	Polk's Ann Arbor City Directory 1941 Including Ypsilanti (Detroit, Michigan: R.L. Polk & Company, Publishers). https://aadl.org/directory-1941-aa_ypsi-polk.				
1945	Polk's Ann Arbor City Directory 1945 (Detroit, Michigan: R.L. Polk & Company, Publishers). https://aadl.org/directory-1945-aa-polk.				
Ruger, A. 1880	Panoramic View of the City of Ann Arbor, Washtenaw Co., Michigan 1880 (Madison, Wisconsin: J.J. Stoner).				
Sanborn M 1888	ap Company Insurance Map from Ann Arbor, Washtenaw County, Michigan. New York, NY: Sanborn Map Company.				
	The Wendell Directory Company 1883-84 The Washtenaw County Directory (Ann Arbor, Michigan: The Wendell Directory Company, Publisher). https://aadl.org/directory-1883_1884-aa_ypsi_washtenaw-wendell.				

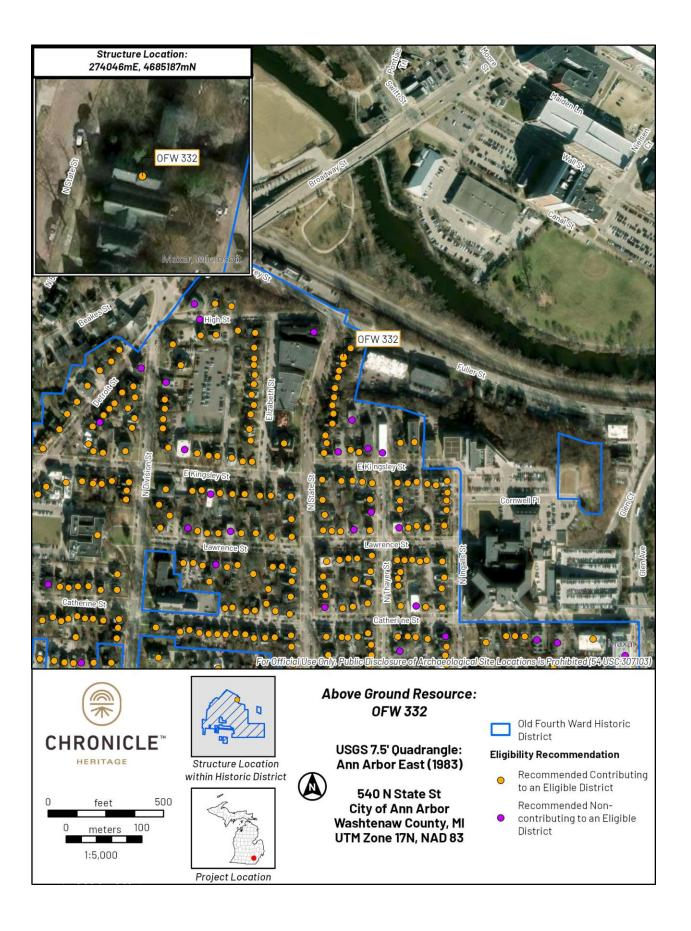




Figure 1. View of the rear of the garage at 540 N. State Street, taken from the alley



Street Address	544 North State Street	
City/Township, State, Zip Code	City of Ann Arbor, Michigan, 48104	
County	Washtenaw County	
Assessor's Parcel #	09-09-28-200-054	
Latitude/Longitude (to the 6 <sup>th</sup> dec	cimal point) Lat:42.282857 Long: -83.7390560	
Ownership Private	Public-Local Public-State Public-Federal Multip	le 🗌

(Insert primary photograph below.)

## Property Type

Building 🖾 select sub-type below	Structure
Commercial 🗌	
Residential 🖂	Object
Industrial 🗌	-
Other 🗌	

## **Architectural Information**

Construction Date	1888			
Architectural Style	Vernacular			
Building Form	Rectilinear			
Roof Form	Side-gable			
Roof Materials	Asphalt shingle			
Exterior Wall Materials	Clapboard siding			
Foundation Materials	Brick, parge coated			
Window Materials	Wood with aluminum storm			
	covers			
Window Type	One-over-one			
Outbuildings	Yes 🗌 🛛 No 🖂			
Number/Type:	NA			



								•		
Individually Criterion A		Criterion B	Criterio	n C 📋	Crite	erion D 📘				
Eligible										
Criteria Conside	rations:		a. 🗌 b. 🗌 c.	🗌 d. 🗌 e. [	_ f g.					
Component of Contributing to a		Non-contributin	g Historic	District Na	ame:					
a Historic	district 🖂		to a district	Old Fou	urth Ward					
District										
Not Eligible										
		1								
Area(s) of Signif										
Period(s) of Significance		1824	-1944							
Integrity – Does	the property p	ossess	integrity in all or	some of the 7	7 aspects?					
Location 🛛 Design 🖂		Mate	rials 🛛 🛛 Work	manship 🛛	Setting		Feeling		Association	
General Integrity:		Intact	Alte	ered 🗌	Mov	′ed 🗌		Date(s	s):	
Historic Name		48 N	48 N State prior to 1898							
Current/Common Name		544 1	North State Stree	t						
Historic/Original Owner										
Historic Building Use		Dom	estic/Single Dwel	lling						
Current Building Use		Domestic/Single Dwelling								
Architect/Engineer/Designer										
Builder/Contractor										
Survey Date	11/13/2023		Recorded By	Lillian Hutzell			Agency R	eport #		
<b>_</b>										

	For SHPO Use Only	SHPO Concurrence?: Y / N	Date:
--	-------------------	--------------------------	-------

Provide a detailed description of the property, including all character defining features and any accessory resources.

The vernacular-style single family residence located at 544 North State Street is on the east side of North State Street between High Street to the north and East Kingsley Street to the south. It is a two- story, wood-frame house with a rectangular-shaped footprint. The dwelling is covered in a side-gable roof, clad in asphalt shingles. The dwelling rests on a brick foundation. The house is clad in horizontal wood siding. The west elevation has a single door entrance on the south side of the elevation. This entrance is a single door is covered in a half-width entrance porch. The porch is covered in a hipped roof, supported by wood pillars with wood railings. The west elevation features One-over-one wood-framed windows with aluminum storm windows.

### History of the Resource

Provide information on previous owners, land use, construction and alteration dates in a narrative format. <u>This is required</u> for all intensive level surveys and designation and recommended for other identification efforts.

This dwelling was built ca. 1888. This dwelling is visible on the 1888 Sanborn Fire Insurance Map of Ann Arbor, Washtenaw County, Michigan. The original address for this property was 48 North State Street. The address was changed to 544 North State Street in 1898. The earliest Ann Arbor City Directory that features this property is the 1888-89 directory. In 1888, Michael Clark, a policeman, and Bridget Clark, a widow, lived at 48 North State Street. A member of the Clark family lived at this residence until 1898. This dwelling is not extant on the 1880 Panoramic view of the city of Ann Arbor, Washtenaw County, Michigan. The dwelling was occupied primarily by renters through the 1920s. In the early 1930s it was purchased by widow Mary A. Hellner, who lived there and boarded guests through the early 1940s. In 1945, her daughter Chrysantha Hellner lived at the house while also boarding guests.

## Statement of Significance/Recommendation of Eligibility

Provide a detailed explanation of the property's eligibility for the National Register, including an evaluation under at least one of the four criteria, discussion of the seven aspects of integrity, and recommendations about eligibility. <u>This is required for all properties</u>.

The house is recommended for inclusion as a contributing resource to National Register-eligible Old Fourth Ward Historic District under Criterion C due to its high degree of integrity in terms of location, design, materials, workmanship, association, and feeling.

### References

List references used to research and evaluate the individual property.

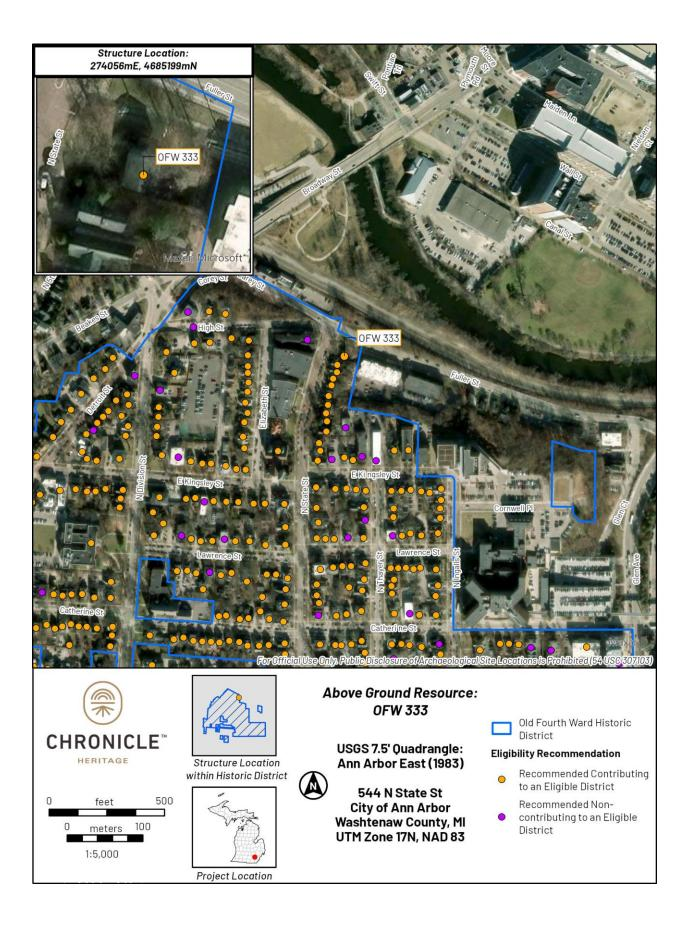
Mills, Glen V.

1898 Glen V. Mills' Ann Arbor City Directory (Ann Arbor, Michigan: Glen V. Mills, Publisher). https://aadl.org/directory-1898-aa-glen\_v\_mills.

R. L. Polk & Co.

- 1888-89 Ann Arbor, Ypsilanti and Washtenaw County Directory (Detroit, Michigan: R.L. Polk & Company, Publishers). https://aadl.org/directory-1888\_1889-aa\_ypsi\_washtenaw-polk.
- 1923 Polk's Ann Arbor City Directory (Detroit, Michigan: R.L. Polk & Company, Publishers). https://aadl.org/directory-1923-aa\_polk.
- 1924 Polk's Ann Arbor, Ypsilanti and Washtenaw County Directory (Detroit, Michigan: R.L. Polk & Company, Publishers). https://aadl.org/directory-1922-aa\_ypsi\_washtenaw-polk.

1932	Polk's Ann Arbor City Directory 1932 Including Ypsilanti (Detroit, Michigan: R.L. Polk & Company, Publishers). https://aadl.org/directory-1932-aa_ypsi-polk.					
1024	Delle's App Arbor City Directory 4024 Including Vacilanti (Detroit Michigan) D.L. Delle & Company					
1934	Polk's Ann Arbor City Directory 1934 Including Ypsilanti (Detroit, Michigan: R.L. Polk & Company, Publishers). https://aadl.org/directory-1934-aa_ypsi-polk.					
1941	Polk's Ann Arbor City Directory 1941 Including Ypsilanti (Detroit, Michigan: R.L. Polk & Company,					
	Publishers). https://aadl.org/directory-1941-aa_ypsi-polk.					
1945	Polk's Ann Arbor City Directory 1945 (Detroit, Michigan: R.L. Polk & Company, Publishers).					
	https://aadl.org/directory-1945-aa-polk.					
Ruger, A.						
1880	Panoramic View of the City of Ann Arbor, Washtenaw Co., Michigan 1880 (Madison, Wisconsin: J.J.					
	Stoner).					
Sanborn M	Sanborn Map Company					
1888	Insurance Map from Ann Arbor, Washtenaw County, Michigan. New York, NY: Sanborn Map Company.					





Street Address	545 North State Street	
City/Township, State, Zip Code	City of Ann Arbor, Michigan, 48104	
County	Washtenaw County	
Assessor's Parcel #	09-09-28-201-001	
Latitude/Longitude (to the 6 <sup>th</sup> dec	cimal point) Lat:42.2828650 Long: -83.739238	
Ownership Private	Public-Local Public-State Public-Federal	Multiple

(Insert primary photograph below.)

## Property Type

Building 🛛 select sub-type below	Structure
Commercial 🗌	
Residential 🖂	Object
Industrial 🗌	
Other 🗌	

## **Architectural Information**

Construction Date	1965		
Architectural Style	Modern Movement		
Building Form	Irregular		
Roof Form	Complex		
Roof Materials	Asphalt shingle		
Exterior Wall Materials	Brick, shingle siding		
Foundation Materials	Concrete		
Window Materials	Vinyl, metal		
Window Type	Fixed, sliding		
Outbuildings	Yes 🗌 🛛 No 🖂		
Number/Type:	NA		



Agency Report #

## Eligibility

Individually Criterion A		Crite	terion B	Criterion C	Criterion D	]	
Eligible							
Criteria Considera	ations:	a. [	🗌 b. 🗌 c. 🗌 d	. 🗌 e. 🗌 f. 🗌 g	J. 🗌		
Component of Contributing to		to a Non	n-contributing	Historic District N	lame:		
a Historic	district	to a	a district 🖂	Old Fourth Ward			
District							
Not Eligible 🖂							
Area(s) of Signific	cance						
Period(s) of Significance		1824-1944	1824-1944				
Integrity – Does the property pos		ossess integ	grity in all or some	e of the 7 aspects	?		
Location 🛛 🛛	Design 🛛	Materials	Workmans	ship 🛛 🛛 Setting	j 🖾 🛛 Feeling	Association	
General Integrity:		Intact 🗌	Altered D	🛛 🛛 Mo	ved 🗌	Date(s):	
Historic Name							
Current/Common Name		545 North	State Street				
Historic/Original Owner							
		Domestic/Multiple Dwelling					
Current Building Use Dor		Domestic/I	Multiple Dwelling				
Architect/Engineer/Designer							
Builder/Contractor							

For SHPO Use Only	SHPO Concurrence?: Y / N	Date:

Lillian Hutzell

Recorded By

11/13/2023

Survey Date

Provide a detailed description of the property, including all character defining features and any accessory resources.

The modern-style apartment building located at 545-554 East Kingsley Street is on the west side of North State Street between High Street to the north and East Kingsley Street to the south. It is a three-story, wood-frame building with an irregular footprint. The building is covered in a broken shed roof, clad in asphalt panel roofing materials. The building rests on a poured concrete foundation. The building is clad in modern wood shingles siding, brick veneer siding, and poured concrete. The primary entrance is located in the center section of the east elevation. The primary entrance is located within a two-story, wood and poured concrete staircase with wood railings and covered in flat roof. The north elevation features multiple stacks of apartment porches, across the elevations features triple vinyl sliding windows. The east and west elevations feature two-bay covered garage entrances.

### **History of the Resource**

Provide information on previous owners, land use, construction and alteration dates in a narrative format. <u>This is required</u> for all intensive level surveys and designation and recommended for other identification efforts.

This apartment building was built in 1965. This apartment building first appeared in the Ann Arbor City Directory in 1966, named 545 Apartments.

## Statement of Significance/Recommendation of Eligibility

Provide a detailed explanation of the property's eligibility for the National Register, including an evaluation under at least one of the four criteria, discussion of the seven aspects of integrity, and recommendations about eligibility. <u>This is required</u> for all properties.

Though the building retains integrity, it is recommended as a non-contributing resource to the Old Fourth Ward Historic District due to being constructed outside of the district's period of significance.

### References


List references used to research and evaluate the individual property.

**NETROnline** 

2024 Historical Aerials from 1963, 1964, and 1973. Electronic document, https://www.historicaerials.com/viewer.

R. L. Polk & Co.

1966 Polk's Ann Arbor (Washtenaw County, Mich.) City Directory 1966 (Detroit, Michigan: R.L. Polk & Company Publishers, 1966). Electronic document, https://aadl.org/directory-1966-aa-polk.





Street Address	106 North Thayer Street (801 East Huron Street)
City/Township, State, Zip Code	City of Ann Arbor, Michigan, 48104
County	Washtenaw County
Assessor's Parcel #	09-09-28-209-001
Latitude/Longitude (to the 6 <sup>th</sup> dec	cimal point) Lat:42.282916 Long: -83.7364019
Ownership Private	Public-Local Public-State Public-Federal Multiple

## Property Type

Building Select sub-type below	Structure
Residential	Object
Industrial	
Other 🔄	

## **Architectural Information**

Construction Date	1890		
Architectural Style	Vernacular		
Building Form	Irregular		
Roof Form	Cross-gable		
Roof Materials	Asphalt shingle		
Exterior Wall Materials	Clapboard siding		
Foundation Materials	Parge coated		
Window Materials	Wood		
Window Type	Six-over-six, one-over-one,		
	awning		
Outbuildings	Yes 🗌 🛛 No 🖂		
Number/Type:	NA		



				_			1				
Individually	Criterion A		Criterion B		Criterion C		Crite	erion D 🗌			
Eligible											
Criteria Consider	ations:	;	a. 🗌 b. 🗌 c.	🗌 d.	. 🗌 e. 🗌	f. 🗌 g.					
Component of	Contributing to a		Non-contributir	ng	Historic District Name:						
a Historic	district 🖂	1	to a district	-	Old Fourth	h Ward					
District			_								
Not Eligible											
		1									
Area(s) of Signifi											
Period(s) of Significance 1824		1824-1	1944								
Integrity – Does the property posses			ntegrity in all or	r some	e of the 7 a	spects?					
Location 🛛 Design 🖾 Mate		Materia	als 🛛 🛛 Work	kmans	ship 🛛	Setting	$\boxtimes$	Feeling	🛛 🛛 A	ssociation 🛛	
General Integrity: Intact		Intact 🛛	Alt Alt	ered 🗌		Mov	ed 🗌		Date(s)	:	
Historic Name 81 E		81 Eas	st Huron Street	prior t	to 1899						
Current/Common Name 106 I		106 No	106 North Thayer Street/801 East Huron Street								
Historic/Original Owner											
Historic Building Use Dom		Domes	stic								
Current Building Use Dom		Domes	Domestic/Multiple Dwelling								
Architect/Engineer/Designer											
Builder/Contractor											
Survey Date	11/14/2023	R	ecorded By	Mega	an Funk			Agency R	eport #		
											-

	For SHPO Use Only	SHPO Concurrence?: Y / N	Date:
--	-------------------	--------------------------	-------

Provide a detailed description of the property, including all character defining features and any accessory resources.

The vernacular-style house stands on the northeast corner of the intersection of the two streets and has entrances on both its south and west elevations. It is a two-and-one-half story, wood-frame house with an irregular footprint created by ca. 1900 additions on the north and east. The house has a concrete foundation, wooden siding, and cross-gabled asphalt shingle roof with modest eaves. The primary entrance is on the south elevation (East Huron Street) and consists of a small gabled porch with paired square columns, iron railings, a concrete deck, and concrete steps. The gable is finished with simple half-timbering. The entry door has a grid of six lights and is surrounded by sidelights and a transom. East of the porch is a paired, six-over-six wooden sash window. The second story is lit by an individual and a paired window with six-over-six wooden sashes and the gable is lit by a one-over-one sash window. A large gable projects slightly from the west elevation (North Thayer Street) and is lit by individual and paired windows like those on the façade. The north addition repeats the scale and form of the south (front) half of the house, making the west elevation appear symmetrical, except for the placement of windows and a screened porch that is set in the crook of the west gable and addition. The porch resembles the front porch. The east addition has a shallow-pitched roof and is accessed by a stoop and entry door on its south elevation. A large, centrally placed, brick chimney rises from the east slope of the roof.

### **History of the Resource**

Provide information on previous owners, land use, construction and alteration dates in a narrative format. <u>This is required</u> for all intensive level surveys and designation and recommended for other identification efforts.

The house was constructed around 1890 as 81 East Huron Street and was soon occupied by the McAllaster family, including James L. P. and Caroline and their children Clinton, Edward, and Emma. Over the next ten years, members of the family moved in and out, including their son Ralph, who worked at the Ann Arbor Water Company and later as an editor at the Ann Arbor Democrat. Various tenants lived at the house as well. By 1905, the house appears to have been converted to a boarding house. At the time, it was occupied by the family of Samuel Walton, a traveling salesman, and a few tenants. It was also expanded around this time with additions on the south, north, and east. In 1910, some of the same tenants, including Fannie Green and Ellen Burch, both widows, lived at the house with Eva Covert, the keeper of the house, and five of her relatives. By 1930, it was known as the Huron Apartments and had seven apartments. It continued to operate as such into the 1960s.

## Statement of Significance/Recommendation of Eligibility

Provide a detailed explanation of the property's eligibility for the National Register, including an evaluation under at least one of the four criteria, discussion of the seven aspects of integrity, and recommendations about eligibility. <u>This is required for all properties</u>.

The house is recommended for inclusion as a contributing resource to the National Register-eligible Old Fourth Ward Historic District under Criterion C due to its integrity of location, design, setting, materials, workmanship, feeling, and association.

### References

List references used to research and evaluate the individual property.

Mills, Glen V.

1895 Glen V. Mills Ann Arbor and Ypsilanti Directory (Ann Arbor, Michigan: Glen V. Mills, Publisher). https://aadl.org/directory-1895-aa\_ypsi-glen\_v\_mills.

- 1900 Glen V. Mills' Ann Arbor City Directory (Ann Arbor, Michigan: Glen V. Mills, Publisher). https://aadl.org/directory-1900-aa-glen\_v\_mills.
- 1905 The Glen V. Mills Directory of the City of Ann Arbor (Ann Arbor, Michigan: The Glen V. Mills'

Directory Co., Publisher). https://aadl.org/directory-1905-aa\_ypsi-glen\_v\_mills.

- R. L. Polk & Co. 1890-91 Ann Arbor City Directory (Detroit, Michigan: R.L. Polk & Company, Publishers). https://aadl.org/directory-1890\_1891-aa-polk.
  - 1910 R. L. Polk & Co.'s 1910 Ann Arbor, Ypsilanti and Washtenaw County Directory (Detroit, Michigan: R.L. Polk & Company, Publishers). https://aadl.org/directory-1910-aa\_ypsi\_washtenaw-polk.
  - 1930 Polk's Ann Arbor City Directory Including Ypsilanti (Detroit, Michigan: R.L. Polk & Company, Publishers). https://aadl.org/directory-1930-aa\_ypsi-polk.
  - 1965 Polk's Ann Arbor (Washtenaw County, Mich.) City Directory 1965 (Detroit, Michigan: R.L. Polk & Company Publishers, 1965). Electronic document, https://aadl.org/directory-1965-aa-polk.

Sanborn Map Company

- 1899 Insurance Map from Ann Arbor, Washtenaw County, Michigan. New York, NY: Sanborn Map Company.
- 1908 Insurance Map from Ann Arbor, Washtenaw County, Michigan. New York, NY: Sanborn Map Company.

United States Census Bureau

1910 Thirteenth Census of the United States: Schedule No. 1—Population. www.Ancestry.com.

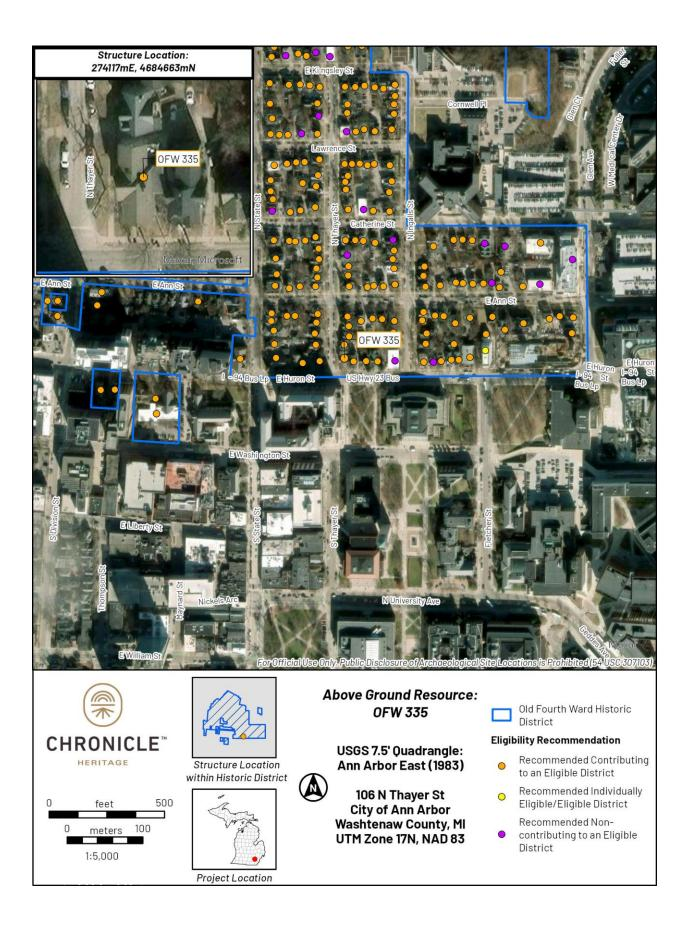




Figure 1. West/Thayer Street elevation, looking southeast



Street Address	109 North Thayer Street
City/Township, State, Zip Code	City of Ann Arbor, Michigan, 48104
County	Washtenaw County
Assessor's Parcel #	09-09-28-208-002
Latitude/Longitude (to the 6th dec	cimal point) Lat:42.282052 Long: -83.7360570
Ownership Private	Public-Local   Public-State   Public-Federal   Multiple

## Property Type

Building Select sub-type below Commercial	Structure
Residential 🗵	Object
Industrial 🗌 Other 🕅	

## **Architectural Information**

Construction Date	1897		
Architectural Style	Queen Anne		
Building Form	Rectilinear		
Roof Form	Side-gable		
Roof Materials	Asphalt shingle		
Exterior Wall Materials	Synthetics:Vinyl		
Foundation Materials	Cut stone block		
Window Materials	Wood		
Window Type	One-over-one, round arch,		
	fixed		
Outbuildings	Yes 🗌 🛛 No 🖂		
Number/Type:	NA		



								-		
Individually	Criterion A		Criterion B	Criterion	Criterion C Criterion D		]			
Eligible										
Criteria Considerations:			a. 🗌 b. 🗌 c. [	🗌 d. 🗌 e. 🗌	] f. 🗌 g.					
Component of	Contributing to a		Non-contributing	g Historic I	District Na	ame:				
a Historic	district 🛛		to a district	Old Four	th Ward					
District										
Not Eligible										
		1								
Area(s) of Signif										
Period(s) of Sigr	nificance	1824	-1944							
Integrity – Does the property posses			integrity in all or	some of the 7	aspects?					
Location 🛛 Design 🖾 Mate		rials 🗌 🛛 Workı	manship 🛛	Setting	$\boxtimes$	Feeling	$\boxtimes$	Association 🛛		
General Integrity	General Integrity: Intac		Alte	ered 🗌	Mov	ed 🗌		Date(s	s):	
Historic Name										
Current/Common Name 109 I		North Thayer Stre	et							
Historic/Original Owner										
Historic Building Use Dome			estic/Single Dwell	ling						
Current Building Use Dome			estic/Multiple Dwe	elling						
Architect/Engine	er/Designer	er l								
Builder/Contractor										
Survey Date	11/14/2023		Recorded By Meg		gan Funk		Agency Report #			

For SHPO Use Only	SHPO Concurrence?: Y / N	Date:

Provide a detailed description of the property, including all character defining features and any accessory resources.

The Queen Anne-style residence at 109 North Thayer Street is on the west side of the road between East Huron Street to the south and East Ann Street to the north. It is a two-and-one-half story, wood-frame house with a roughly rectangular footprint, a cut stone foundation, vinyl siding, and a side-gabled asphalt shingle roof. An interior chimney rises near the juncture of the side-gabled roof and a rear-gabled wing. The asymmetrical façade is composed of a slightly projecting gable on the north and a one-story, gable-roofed porch on the south. The porch projects forward of the gabled section and shelters an entry door with a large center light. The porch is supported by turned posts and finished with a simple post-and-rail balustrade. The gabled section is lit by a large, one-overone wooden sash window on each story and a half-moon window in the gable. The front gable and side gables are all finished with wooden shingles in a fish scale pattern. Above the porch is a smaller one-over-one wooden sash window. Additional one-over-one wooden sash window on the north elevation. A pre-1975, two-story, flat-roofed addition is offset from the northwest corner of the house and a staircase rises along the south elevation to a third-story apartment.

## History of the Resource

Provide information on previous owners, land use, construction and alteration dates in a narrative format. <u>This is required</u> for all intensive level surveys and designation and recommended for other identification efforts.

The house was constructed around 1897 and soon occupied by Ida Bond, her daughters Cecile and Maud, and two other individuals, Franklin Ohlinger and Edwin Roedder. Roedder was a German instructor at UofM. In 1900, it was rented to George Dibble, a teacher, and his wife, Sarah, who managed the house as a boarding house. The Dibbles lived there with their sons Arthur and Ralph, and three lodgers, all of whom were students. Sarah and Ralph lived at the house through 1910, George having passed away in 1902. From the mid-1910s through 1920, the house was occupied by Ernest DeBarr, who was a cabinetmaker, his wife Alma, daughters Marjorie and Metta, and at least one tenant. By 1925, the house was owned by William and Addie Morrison. William was a carpenter, and it appears that they operated the house as an apartment building. In 1930, the house was listed in the city directory as "Coras Apartment" and had four rentals. Addie remained the owner of the house through the 1950s.

## Statement of Significance/Recommendation of Eligibility

Provide a detailed explanation of the property's eligibility for the National Register, including an evaluation under at least one of the four criteria, discussion of the seven aspects of integrity, and recommendations about eligibility. <u>This is required for all properties</u>.

The house is recommended for inclusion as a contributing resource to the National Register-eligible Old Fourth Ward Historic District under Criterion C due to its integrity of location, design, setting, workmanship, feeling, and association.

### References

List references used to research and evaluate the individual property.

Ancestry.com

1902 George A Dibble. Michigan, U.S., Death Records, 1867-1952. Electronic document, https://www.ancestry.com/discoveryui-content/view/3039205:60872.

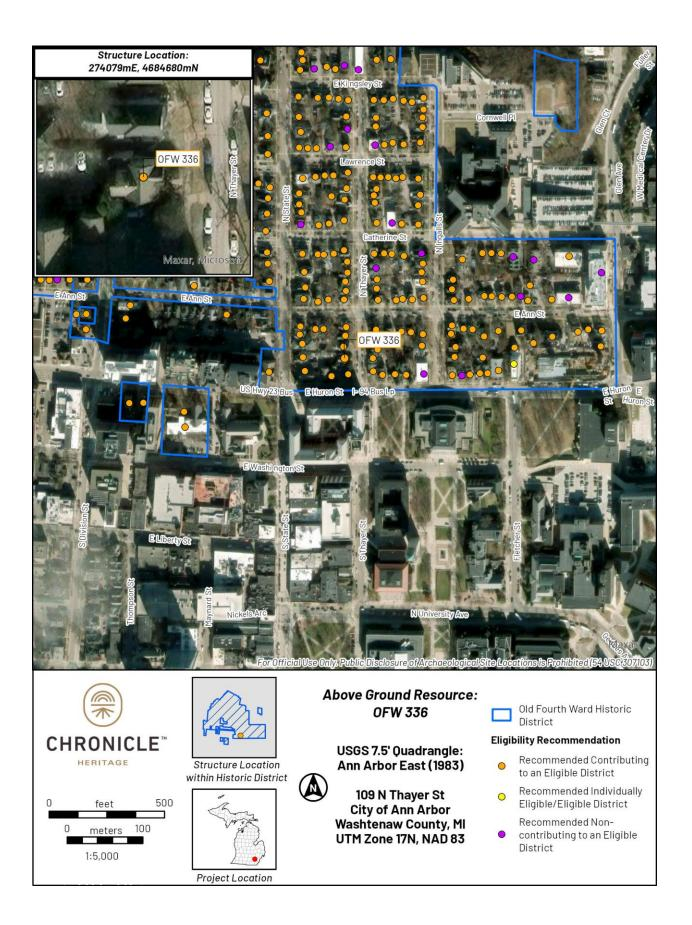
Mills, Glen V.

1898 Glen V. Mills' Ann Arbor City Directory (Ann Arbor, Michigan: Glen V. Mills, Publisher). https://aadl.org/directory-1898-aa-glen\_v\_mills.

1900 Glen V. Mills' Ann Arbor City Directory (Ann Arbor, Michigan: Glen V. Mills, Publisher).

https://aadl.org/directory-1900-aa-glen\_v\_mills.

R. L. Polk & Co. R. L. Polk & Co.'s 1910 Ann Arbor, Ypsilanti and Washtenaw County Directory (Detroit, Michigan: R.L. 1910 Polk & Company, Publishers). https://aadl.org/directory-1910-aa\_ypsi\_washtenaw-polk. 1915 Polk's Ann Arbor City Directory (Detroit, Michigan: R.L. Polk & Company, Publishers). https://aadl.org/directory-1915-aa\_polk. 1920 R.L. Polk & Co.'s Ann Arbor, Ypsilanti and Washtenaw County Directory (Detroit, Michigan: R.L. Polk & Company, Publishers). https://aadl.org/directory-1920-aa\_ypsi\_washtenaw-polk. 1925 Polk's Ann Arbor City Directory (Detroit, Michigan: R.L. Polk & Company, Publishers). https://aadl.org/directory-1925-aa\_polk. Polk's Ann Arbor City Directory Including Ypsilanti (Detroit, Michigan: R.L. Polk & Company, 1930 Publishers). https://aadl.org/directory-1930-aa vpsi-polk. 1955 Polk's Ann Arbor City Directory 1955 (Detroit, Michigan: R.L. Polk & Company, Publishers). https://aadl.org/directory-1955-aa polk. Sanborn Map Company 1899 Insurance Map from Ann Arbor, Washtenaw County, Michigan. New York, NY: Sanborn Map Company. United States Census Bureau 1900 Twelfth Census of the United States: Schedule No. 1—Population. www.Ancestry.com. 1910 Thirteenth Census of the United States: Schedule No. 1—Population. www.Ancestry.com.





Street Address	110 North Thayer Street	
City/Township, State, Zip Code	City of Ann Arbor, Michigan, 48104	
County	Washtenaw County	
Assessor's Parcel #	09-09-28-209-014	
Latitude/Longitude (to the 6th dec	imal point) Lat:42.2820180 Long	: -83.7362190
Ownership Private	Public-Local Public-State Public	ic-Federal 🗌 Multiple 🗌

(Insert primary photograph below.)

## Property Type

Building 🛛 select sub-type below	Structure
Commercial 🗌	
Residential 🔀	Object
Industrial 🗌	
Other 🗌	

## **Architectural Information**

Construction Date	1895					
Architectural Style	Vernacular					
Building Form	Rectilinear					
Roof Form	Side-gable with lower cross					
	gable					
Roof Materials	Asphalt shingle					
Exterior Wall Materials	Asbestos siding					
Foundation Materials	Cut stone block					
Window Materials	Wood					
Window Type	One-over-one, box, awning					
Outbuildings	Yes 🗌 🛛 No 🖾					
Number/Type:	NA					



Individually Eligible	Criterion A		Criterion B	(	Criterion C Criterion D				
Criteria Considera	tions:		a. 🗋 b. 🗋 c. 🗌 d. 🗋 e. 🦷 f. 🗍 g. 🗍						
			Non-contributing to a district	0	Historic District Name: Old Fourth Ward				
Not Eligible									
Area(s) of Significa	ance								
Period(s) of Signifi	icance	1824	824-1944						
Integrity – Does th	e property po	ossess	integrity in all or	some	of the 7 aspect	ts?			
Location 🛛 D	esign 🛛	Mate	rials 🗌 🛛 Workr	mansh	nip 🖂 🛛 Setti	ng 🖂	Feeling	$\boxtimes$	Association
General Integrity:		Intact	tact 🛛 Altered 🗌 Moved 🗌 Date(s):						
Historic Name			2 North Thayer Street prior to 1899						
Current/Common	Name	110 N	10 North Thayer Street						
Historic/Original O	wner								
Historic Building U	lse	Dome	estic						
Current Building U	lse	Dome	Domestic/Multiple Dwelling						
Architect/Engineer	r/Designer								
Builder/Contractor	•								
Survey Date 12	1/14/2023		Recorded By	Megar	n Funk		Agency R	eport a	#

For SHPO Use Only	SHPO Concurrence?: Y / N	Date:

Provide a detailed description of the property, including all character defining features and any accessory resources.

The vernacular-style residence at 110 North Thayer Street is on the east side of the road between East Huron Street to the south and East Ann Street to the north. It is a two-and-one-half story, wood-frame house with a rectangular footprint, a cut stone foundation, and a side-gabled asphalt shingle roof with lower forward and rear gables. The house is clad with painted asbestos shingles adhered in a grid pattern. Every other column in the grid is slightly raised and offset vertically creating depth and evoking the appearance of a stone façade with shallow pilasters. At the center of the façade is a recessed entrance that shelters an entry door with a large light in its upper half. Concrete steps access the porch and a small gable supported by brackets partially shelters the steps. Flanking the entrance are two shed-roofed bay windows with large one-over-one wooden sash windows. The upper façade contains two large windows, like those below but flush with the façade, that flank a small, one-over-one wooden sash window. Similar windows light the large forward gable and a small gabled dormer set south of the large gable as well as the north and south (side) elevations. Two shed-roofed additions flank a staircase on the east (rear) elevation and an interior brick chimney rises near the north elevation.

#### History of the Resource

Provide information on previous owners, land use, construction and alteration dates in a narrative format. <u>This is required</u> for all intensive level surveys and designation and recommended for other identification efforts.

The house was constructed around 1895 as 2 North Thayer Street and some of its first occupants were Laura Whitaker, a widow, and her daughters Caroline and Ella, both of whom were seamstresses. From 1898 through 1902, the house was occupied by Fredericka Liebig, a widow, and her daughter Elsa, a music teacher. Over the next 30 years, the residents of the house moved in and out frequently. Some residents include Maria Thayer, a widow, and her daughter Laurel, a teacher, in 1904/5; Fred Easterly, a watchman, and his wife Elizabeth and daughter Ruth in 1915; and Dr. Harry A. Wood, a physician, and his wife Dorothy in 1930. Beginning in the 1930s, the house is listed in city directories as an apartment building with five units.

### Statement of Significance/Recommendation of Eligibility

Provide a detailed explanation of the property's eligibility for the National Register, including an evaluation under at least one of the four criteria, discussion of the seven aspects of integrity, and recommendations about eligibility. <u>This is required for all properties</u>.

The house is recommended for inclusion as a contributing resource to the National Register-eligible Old Fourth Ward Historic District under Criterion C due to its integrity of location, design, setting, workmanship, feeling, and association.

#### References

List references used to research and evaluate the individual property.

City of Ann Arbor

2024 Historic Preservation Archive - Historic Architecture Survey for N Thayer Street. Electronic document, https://www.a2gov.org/departments/planning/historic-preservation/Pages/Archive-Lookup.aspx.

Mills, Glen V.

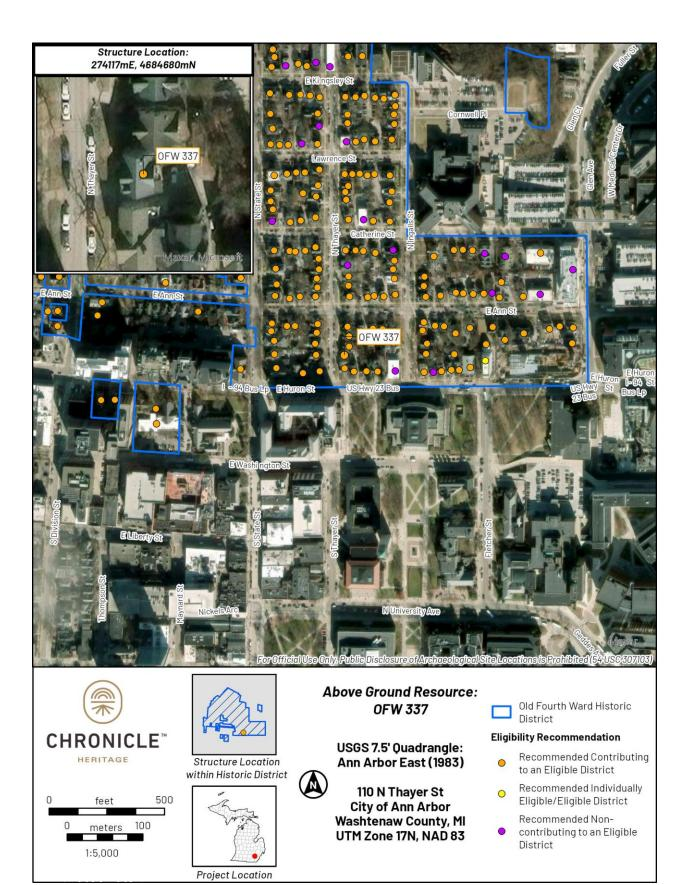
- 1895 Glen V. Mills Ann Arbor and Ypsilanti Directory (Ann Arbor, Michigan: Glen V. Mills, Publisher). https://aadl.org/directory-1895-aa\_ypsi-glen\_v\_mills.
- 1898 Glen V. Mills' Ann Arbor City Directory (Ann Arbor, Michigan: Glen V. Mills, Publisher). https://aadl.org/directory-1898-aa-glen\_v\_mills.
- 1902 Glen V. Mills' Ann Arbor City Directory (Ann Arbor, Michigan: Glen V. Mills, Publisher).

https://aadl.org/directory-1902-aa-glen\_v\_mills.

- 1904 Glen V. Mills' Ann Arbor City Directory (Ann Arbor, Michigan: Glen V. Mills, Publisher). https://aadl.org/directory-1904-aa-glen\_v\_mills.
- 1905 The Glen V. Mills Directory of the City of Ann Arbor (Ann Arbor, Michigan: The Glen V. Mills' Directory Co., Publisher). https://aadl.org/directory-1905-aa\_ypsi-glen\_v\_mills.
- R. L. Polk & Co.
  - 1915 Polk's Ann Arbor City Directory (Detroit, Michigan: R.L. Polk & Company, Publishers). https://aadl.org/directory-1915-aa\_polk.
  - 1930 Polk's Ann Arbor City Directory Including Ypsilanti (Detroit, Michigan: R.L. Polk & Company, Publishers). https://aadl.org/directory-1930-aa\_ypsi-polk.
  - 1935 Polk's Ann Arbor City Directory 1935 Including Ypsilanti (Detroit, Michigan: R.L. Polk & Company, Publishers). https://aadl.org/directory-1935-aa\_ypsi-polk.
  - 1960 Polk's Ann Arbor City Directory (Detroit, Michigan: R.L. Polk & Company, Publishers). https://aadl.org/directory-1960-aa\_polk.

Sanborn Map Company

1899 Insurance Map from Ann Arbor, Washtenaw County, Michigan. New York, NY: Sanborn Map Company.





Street Address	114 North Thayer Street
City/Township, State, Zip Code	City of Ann Arbor, Michigan, 48104
County	Washtenaw County
Assessor's Parcel #	09-09-28-209-013
Latitude/Longitude (to the 6th dec	cimal point) Lat:42.2819780 Long: -83.7366350
Ownership Private	Public-Local Public-State Public-Federal Multiple

(Insert primary photograph below.)

## **Property Type**

Building ⊠ select sub-type below Commercial □	Structure
Residential 🖂	Object
Industrial	· _
Other 🗌	

## **Architectural Information**

Construction Date	1904						
Architectural Style	Dutch Colonial						
Building Form	Rectilinear						
Roof Form	Cross-gambrel						
Roof Materials	Asphalt shingle						
Exterior Wall Materials	Vinyl siding						
Foundation Materials	Cut stone block						
Window Materials	Wood						
Window Type	One-over-one, round						
Outbuildings	Yes 🛛 🛛 No 🗌						
Number/Type:	1-Garage						



## Eligibility

				_					-		
Individually	Criterion A		Criterion B		Criterion	СП	Crite	erion D			
Eligible											
Criteria Conside	rations:		a. 🔄 b. 📃 c	:. 🗌 c		f. 🗌 g.					
Component of	Contributing	to a	Non-contribut	ing	Historic District Name:						
a Historic	district 🖂		to a district	]	Old Fourth Ward						
District											
Not Eligible											
Area(s) of Signif	icance				•						
Period(s) of Sigr	ificance	1824-	1944								
Integrity – Does	the property p	ossess	integrity in all of	or som	e of the 7	aspects?					
Location	Design 🛛	Mater	ials 🗌 🛛 Wo	rkman	ship 🛛	Setting	$\boxtimes$	Feeling	$\boxtimes$	Association	
General Integrity	<b>'</b> :	Intact	act 🛛 Altered 🗌 Moved 🗌 Date(s):					e(s):			
Historic Name											
Current/Commo	n Name	114 N	lorth Thayer St	reet							
Historic/Original	Owner										
Historic Building	Use	Dome	estic								
v			Domestic/Multiple Dwelling								
Architect/Engineer/Designer											
Builder/Contractor											
		•									
Survey Date	F	Recorded By	Meg	an Funk			Agency F	Report	#	l	

For SHPO Use Only SHPO Concurrence?: Y / N Date:

Provide a detailed description of the property, including all character defining features and any accessory resources.

The residence at 114 North Thayer Street is on the east side of the road between East Huron Street to the south and East Ann Street to the north. It is a one-and-one-half story, wood-frame, Dutch Colonial-style house with a rectangular footprint, a cut stone foundation, vinyl siding, and a cross-gambrel asphalt shingle roof. The asymmetrical façade contains a recessed entrance on the south that is sheltered by a gabled porch and projects slightly beyond the façade. It is supported by slender Tuscan columns and finished with a turned post balustrade. The wooden entry door has a large light in its upper half and is flanked on the south by a small window that may contain stained glass. North of the porch is a large, one-over-one wooden sash window. A modest asphalt shingled pent roof spans the façade between the first and second stories. Above, two one-over-one wooden sash windows and a small circular window light the upper story and attic. The north and south (side) elevations are lit by similar windows as well as a paired bay window on the north elevation.

Property records indicate 114 North Thayer has a 200 sq ft garage outbuilding. While a garage building is visible from the right-of-way on N. Thayer Street, the garage that is visible belongs to neighboring 812 E. Ann. The corresponding garage for 114 N. Thayer is obscured.

### History of the Resource

Provide information on previous owners, land use, construction and alteration dates in a narrative format. <u>This is required</u> for all intensive level surveys and designation and recommended for other identification efforts.

The house was constructed around 1904 and its first tenants appear to be George Green, a student, and his wife Lena. By 1908, the house was owned by Josephine Williams, a private tutor, and her sister Martha, who was an assistant at a doctor's office. After Josephine's death in 1918, Martha remained at the house until 1920. A few families lived at the house until Leland and Marion Randall purchased it around 1935. In 1936, Mabel Bush, a widow, and her daughter Helen moved in and rented the house into the late 1940s. Another tenant during this time was Elizabeth Dillon and various members of her family. Elizabeth was the proprietor of The Elizabeth Dillon Shop, which sold women's wear, and both Mabel and Helen worked at the shop.

## Statement of Significance/Recommendation of Eligibility

Provide a detailed explanation of the property's eligibility for the National Register, including an evaluation under at least one of the four criteria, discussion of the seven aspects of integrity, and recommendations about eligibility. <u>This is required for all properties</u>.

The house is recommended for inclusion as a contributing resource to the National Register-eligible Old Fourth Ward Historic District under Criterion C due to its integrity of location, design, setting, workmanship, feeling, and association.

The garage was not visible from the right-of-way and was not evaluated for contribution to the National Registereligible Old Fourth Ward Historic District.

#### References

List references used to research and evaluate the individual property.

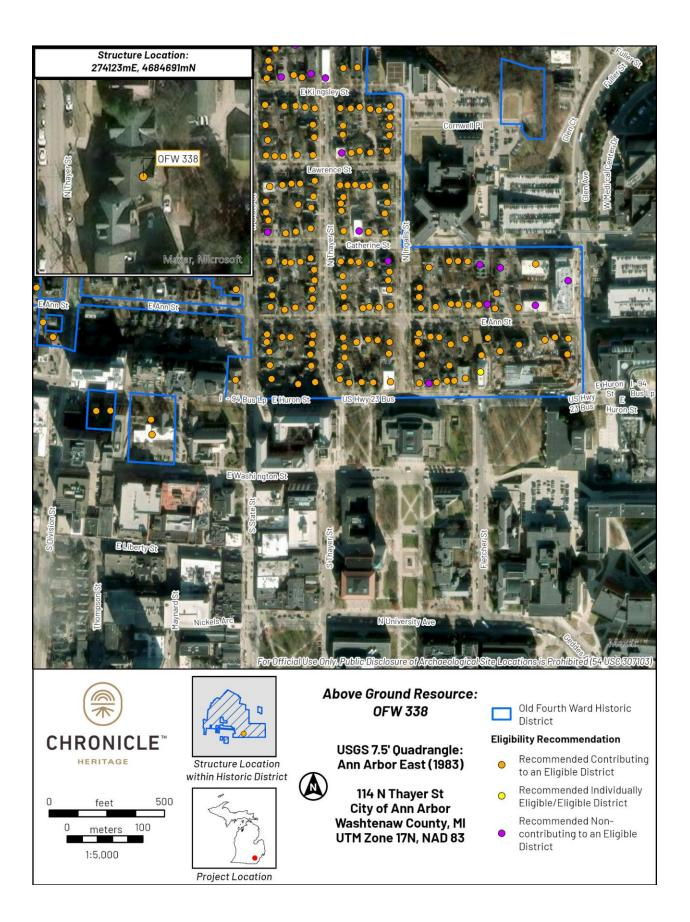
Ancestry.com

1918 Josephine A. Williams. U.S., Find a Grave Index, 1600s-Current. Electronic document, https://www.ancestry.com/discoveryui-content/view/69501804:60525.

City of Ann Arbor

2024 Historic Preservation Archive - Historic Architecture Survey for N Thayer Street. Electronic document, https://www.a2gov.org/departments/planning/historic-preservation/Pages/Archive-Lookup.aspx.

Mills, Glen 1904	V. Glen V. Mills' Ann Arbor City Directory (Ann Arbor, Michigan: Glen V. Mills, Publisher). https://aadl.org/directory-1904-aa-glen_v_mills.
R. L. Polk 8	
1908	R. L. Polk & Co.'s Directory of Ann Arbor, Ypsilanti and Washtenaw County (Detroit, Michigan: R.L. Polk & Company, Publishers). https://aadl.org/directory-1908-aa_ypsi_washtenaw-polk.
1920	R.L. Polk & Co.'s Ann Arbor, Ypsilanti and Washtenaw County Directory (Detroit, Michigan: R.L. Polk & Company, Publishers). https://aadl.org/directory-1920-aa_ypsi_washtenaw-polk.
1924	Polk's Ann Arbor, Ypsilanti and Washtenaw County Directory (Detroit, Michigan: R.L. Polk & Company, Publishers). https://aadl.org/directory-1922-aa_ypsi_washtenaw-polk
1930	Polk's Ann Arbor City Directory Including Ypsilanti (Detroit, Michigan: R.L. Polk & Company, Publishers). https://aadl.org/directory-1930-aa_ypsi-polk.
1935	Polk's Ann Arbor City Directory 1935 Including Ypsilanti (Detroit, Michigan: R.L. Polk & Company, Publishers). https://aadl.org/directory-1935-aa_ypsi-polk.
1936	Polk's Ann Arbor City Directory 1936 Including Ypsilanti (Detroit, Michigan: R.L. Polk & Company, Publishers). https://aadl.org/directory-1936-aa_ypsi-polk.
1938	Polk's Ann Arbor City Directory 1938 Including Ypsilanti (Detroit, Michigan: R.L. Polk & Company, Publishers). https://aadl.org/directory-1938-aa_ypsi-polk.
1945	Polk's Ann Arbor City Directory 1945 (Detroit, Michigan: R.L. Polk & Company, Publishers). https://aadl.org/directory-1945-aa-polk.
Sanborn Ma 1908	ap Company Insurance Map from Ann Arbor, Washtenaw County, Michigan. New York, NY: Sanborn Map Company.
United State 1940	es Census Bureau Sixteenth Census of the United States: 1940 Population Schedule. www.Ancestry.com.





Street Address	117 North Thayer Street							
City/Township, State, Zip Code	City of Ann Arbor, Michigan, 48104							
County	Washtenaw County							
Assessor's Parcel #	09-09-28-208-003							
Latitude/Longitude (to the 6th dec	cimal point) Lat:42.2819220 Long: -83.7369379							
Ownership Private	Public-Local Public-State Public-Federal Multiple							

## **Property Type**

Building Select sub-type below Commercial	Structure
Residential 🗵	Object
Industrial	
Other 🗌	

## **Architectural Information**

Construction Date	1895					
Architectural Style	Queen Anne					
Building Form	Rectilinear					
Roof Form	Front-gable					
Roof Materials	Asphalt shingle					
Exterior Wall Materials	Asbestos siding					
Foundation Materials	Cut stone block					
Window Materials	Wood					
Window Type	One-over-one, bay, round					
	arch, fixed					
	Yes 🗌 🛛 No 🖂					
Outbuildings						
Number/Type:	NA					



Individually	Criterion A		Criterion B		Criterion (		Crite	erion D	]	
Eligible										
Criteria Conside	erations:		a. 🗌 b. 🗌 c.	d.	🗌 e. 🗌	f. 🗌 g.				
Component of	Contributing	to a	Non-contributi	Non-contributing Historic District Name:						
a Historic	district 🖂		to a district	•	Old Fourth Ward					
District										
Not Eligible										
Area(s) of Signi	ficance									
Period(s) of Sig	nificance	1824	-1944							
Integrity – Does	s the property p	ossess	s integrity in all o	r some	e of the 7 a	spects?				
Location	Design 🛛	Mate	erials 🗌 🛛 Wor	kmansl	hip 🛛	Setting	$\boxtimes$	Feeling	□ A	ssociation 🛛
General Integrit	y:	Intact	ntact Altered Moved Date(s):							
Historic Name		3 No	rth Thayer Stree	t prior	to 1899					
Current/Commo	on Name	117/	115 North Thaye	r Stree	et					
Historic/Origina	l Owner									
Historic Building	g Use	Dom	estic							
<u>v</u>			Domestic/Multiple Dwelling							
Architect/Engin										
Builder/Contrac	tor									
Survey Date	11/15/2023		Recorded By	Mega	ın Funk			Agency F	Report #	

For SHPO Use Only	SHPO Concurrence?: Y / N	Date:

Provide a detailed description of the property, including all character defining features and any accessory resources.

The Queen Anne-style residence at 117 North Thayer Street is on the west side of the road between East Huron Street to the south and East Ann Street to the north. It is a two-and-one-half story, wood-frame house with a roughly rectangular footprint, a cut stone foundation, wooden sash windows, and a front-gabled asphalt shingle roof. The house is clad with asbestos shingles adhered in a grid pattern with every other column slightly raised and offset vertically. The pattern gives the impression of shallow pilasters while also emphasizing horizontal qualities. An interior chimney rises from a two-story, rear-gabled wing, near where it meets the primary roof. The façade is composed of a small porch that projects slightly beyond the east (façade) and north (side) elevations. The porch has a hipped roof, turned posts, and a simple balustrade. It shelters a double-leaf entry door with single-pane lights above panels. North of the door is a one-over-one sash window. Above the porch, a section of the façade projects forward and contains an off-center sash window. On the first story, the south half of the façade consists of an arched window and a cut-away-bay window that wraps the southeast corner of the house. Above, is a large, sash window and in the gable is a vinyl, sliding-pane window and wall A/C unit. One-over-one sash windows light the north and south (side) elevations and other windows include a cut-away-bay on the south elevation and a few sliding-pane windows. An open lean-to protects a basement door on the north elevation and a small, one-story addition constructed before 1975 projects from the south elevation.

## **History of the Resource**

Provide information on previous owners, land use, construction and alteration dates in a narrative format. <u>This is required</u> for all intensive level surveys and designation and recommended for other identification efforts.

The house was constructed around 1895 as 3 North Thayer Street. It was likely constructed for Arthur C. Nichols, a dentist, his wife Mae, and their daughter Cornelia. The Nichols lived at the house until 1902 or 1903 and over the next decade the house had a number of renters including Harry and Ida Schutte, Jennie Baker and her sons Horace, Robert, and Herman, and Thomas Lowry. By 1920, it was owned by Alfred Powell, a salesman, who lived there with his wife Mabel and two children. In 1920, the Powells also rented rooms to Alger Luckham, an architecture student, his wife Margaret, and Maude Blodgett, a librarian at Uof M. After Alfred's death in 1921, Mabel continued to live at the house and rent the additional rooms. Mabel Powell remained in the house through the 1940s. Around 1950 she moved to a home on Ashley Street, and she died in 1960.

## Statement of Significance/Recommendation of Eligibility

Provide a detailed explanation of the property's eligibility for the National Register, including an evaluation under at least one of the four criteria, discussion of the seven aspects of integrity, and recommendations about eligibility. <u>This is required for all properties</u>.

The house is recommended for inclusion as a contributing resource to the National Register-eligible Old Fourth Ward Historic District under Criterion C due to its integrity of location, design, setting, workmanship, and association.

### References

List references used to research and evaluate the individual property.


Ancestry.com

1921 Alfred J Powell. Michigan, U.S., Death Records, 1867-1952. Electronic document, https://www.ancestry.com/discoveryui-content/view/1589037:60872.

#### City of Ann Arbor

2024 Historic Preservation Archive - Historic Architecture Survey for N Thayer Street. Electronic document, https://www.a2gov.org/departments/planning/historic-preservation/Pages/Archive-Lookup.aspx.

Mills, Glen	V
1895	V. Glen V. Mills Ann Arbor and Ypsilanti Directory (Ann Arbor, Michigan: Glen V. Mills, Publisher). https://aadl.org/directory-1895-aa_ypsi-glen_v_mills.
1902	Glen V. Mills' Ann Arbor City Directory (Ann Arbor, Michigan: Glen V. Mills, Publisher). https://aadl.org/directory-1902-aa-glen_v_mills.
1905	The Glen V. Mills Directory of the City of Ann Arbor (Ann Arbor, Michigan: The Glen V. Mills' Directory Co., Publisher). https://aadl.org/directory-1905-aa_ypsi-glen_v_mills.
R. L. Polk	8 Co
1910	R. L. Polk & Co.'s 1910 Ann Arbor, Ypsilanti and Washtenaw County Directory (Detroit, Michigan: R.L. Polk & Company, Publishers). https://aadl.org/directory-1910-aa_ypsi_washtenaw-polk.
1915	Polk's Ann Arbor City Directory (Detroit, Michigan: R.L. Polk & Company, Publishers). https://aadl.org/directory-1915-aa_polk.
1920	R.L. Polk & Co.'s Ann Arbor, Ypsilanti and Washtenaw County Directory (Detroit, Michigan: R.L. Polk & Company, Publishers). https://aadl.org/directory-1920-aa_ypsi_washtenaw-polk.
1925	Polk's Ann Arbor City Directory (Detroit, Michigan: R.L. Polk & Company, Publishers). https://aadl.org/directory-1925-aa_polk.
1945	Polk's Ann Arbor City Directory 1945 (Detroit, Michigan: R.L. Polk & Company, Publishers). https://aadl.org/directory-1945-aa-polk.
Linited Sta	tes Census Bureau
1900	Twelfth Census of the United States: Schedule No. 1—Population. www.Ancestry.com.
1910	Thirteenth Census of the United States: Schedule No. 1—Population. www.Ancestry.com.
1920	Fourteenth Census of the United States: 1920 Population Schedule. www.Ancestry.com.
1930	Fifteenth Census of the United States: 1930 Population Schedule. www.Ancestry.com.
1940	Sixteenth Census of the United States: 1940 Population Schedule. www.Ancestry.com.
Sanborn M 1899	lap Company Insurance Map from Ann Arbor, Washtenaw County, Michigan. New York, NY: Sanborn Map Company.





Street Address	118 North Thayer S	Street		
City/Township, State, Zip Code	City of Ann Arbor,	Michigan, 48104		
County	Washtenaw County			
Assessor's Parcel # 09-09-28-2				
Latitude/Longitude (to the 6 <sup>th</sup> decimal point)		12.2820180	Long: -83.7371310	
Ownership Private	Public-Local	Public-State	Public-Federal	Multiple

(Insert primary photograph below.)

## **Property Type**

Building ⊠ select sub-type below Commercial □	Structure	
Residential 🖂	Object	
Industrial 🗌		
Other 🗌		

## **Architectural Information**

Construction Date	1904			
Architectural Style	Dutch Colonial			
Building Form	Rectilinear			
Roof Form	Gambrel with lower cross-			
	gambrel gables			
Roof Materials	Asphalt shingle			
Exterior Wall Materials	Asbestos			
Foundation Materials	Cut stone block			
Window Materials	Wood			
Window Type	One-over-one, casement,			
	round			
Outbuildings	Yes 🗌 🛛 No 🖾			
Number/Type:	NA			



## Eligibility

			-				
Individually	Criterion A		Criterion B	Criterio	Criterion C		
Eligible							
Criteria Considerations:		a. 🗌 b. 🗌 c.	. 🗌 d. 🗌 e. 🛛	] f. 🗌 g. [			
Component of	Contributing to a		Non-contributi	ng Historic	District Nam	ne:	
a Historic	district 🖂			Old Fou	irth Ward		
District							
Not Eligible							
Area(s) of Significance							
Period(s) of Sig	nificance	1824	324-1944				
Integrity – Does the property possess		s integrity in all o	or some of the 7	aspects?			
Location 🛛	Design 🛛				Association		
General Integrity: Intac		Intact	ntact 🛛 Altered 🗌 Moved 🗌 Date(s):				
Historic Name 116		116	116 N. Thayer Street on 1925 Sanborn Map				
Current/Commo			118 North Thayer Street				
Historic/Original Owner							
Historic Building Use Dome		Domestic					
Current Building Use Dome		Domestic/Multiple Dwelling					
Architect/Engineer/Designer							
Builder/Contractor							
· · · · · · · · · · · · · · · · · · ·							
Survey Date 11/14/2023		Recorded By	Megan Funk		Agency Repo	rt #	

For SHPO Use Only SHPO Concurrence?: Y / N Date:

Provide a detailed description of the property, including all character defining features and any accessory resources.

The residence at 118 North Thayer Street is on the east side of the road between East Huron Street to the south and East Ann Street to the north. It is a one-and-one-half story, wood-frame, Dutch Colonial-style house with a rectangular footprint, a cut stone foundation, asbestos siding, and a cross-gambrel asphalt shingle roof. The asymmetrical façade contains a recessed entrance on the north that is sheltered by a gabled porch and projects slightly beyond the façade. It is supported by square columns and finished with a turned post balustrade. The screened entry door is flanked on the north by a small window that may contain stained glass. South of the porch is a large, one-over-one wooden sash window. A modest asphalt shingled pent roof spans the façade between the first and second stories. Above, two one-over-one wooden sash windows and a small circular window light the upper story and attic. The north and south (side) elevations are lit by similar windows as well as two bay windows, one on each side elevation.

### **History of the Resource**

Provide information on previous owners, land use, construction and alteration dates in a narrative format. <u>This is required</u> for all intensive level surveys and designation and recommended for other identification efforts.

The house was constructed around 1904 and its first occupants appear to have been Ella Robinson, a widow, and her children Kenneth and Madalin. By 1908, the house was owned by Elizabeth Bodmer, a widow, who lived there in 1910 with her mother Caroline Weisgerber and two lodgers. Elizabeth lived at the house with various tenants until 1920. In 1925, the house was occupied by Alice Fenton, a widow, and her three children, Edwin, Florence, and Ruth and in the early 1930s it was occupied by Ellsworth and Artie Scovill, their son Louis, and two tenants. Ellsworth was a cabinet maker with a shop on South Ashley Street. In 1940, the house was rented by Clara Rockey, a widow, who worked at UofM as a helper. Initially, Clara lived there with her two sons, Frederick and Waldo, and a few lodgers. Her sons moved out between then and 1945, and Clara continued to rent the additional rooms in the house.

### Statement of Significance/Recommendation of Eligibility

Provide a detailed explanation of the property's eligibility for the National Register, including an evaluation under at least one of the four criteria, discussion of the seven aspects of integrity, and recommendations about eligibility. <u>This is required for all properties</u>.

The house is recommended for inclusion as a contributing resource to the National Register-eligible Old Fourth Ward Historic District under Criterion C due to its integrity of location, design, setting, workmanship, feeling, and association.

### References

List references used to research and evaluate the individual property.

City of Ann Arbor

2024 Historic Preservation Archive - Historic Architecture Survey for N Thayer Street. Electronic document, https://www.a2gov.org/departments/planning/historic-preservation/Pages/Archive-Lookup.aspx.

Mills, Glen V.

1904 Glen V. Mills' Ann Arbor City Directory (Ann Arbor, Michigan: Glen V. Mills, Publisher). https://aadl.org/directory-1904-aa-glen\_v\_mills.

R. L. Polk & Co.

1908 R. L. Polk & Co.'s Directory of Ann Arbor, Ypsilanti and Washtenaw County (Detroit, Michigan: R.L. Polk & Company, Publishers). https://aadl.org/directory-1908-aa\_ypsi\_washtenaw-polk.

1920	R.L. Polk & Co.'s Ann Arbor, Ypsilanti and Washtenaw County Directory (Detroit, Michigan: R.L. Polk & Company, Publishers). https://aadl.org/directory-1920-aa_ypsi_washtenaw-polk.
1925	Polk's Ann Arbor City Directory (Detroit, Michigan: R.L. Polk & Company, Publishers). https://aadl.org/directory-1925-aa_polk.
1930	Polk's Ann Arbor City Directory Including Ypsilanti (Detroit, Michigan: R.L. Polk & Company, Publishers). https://aadl.org/directory-1930-aa_ypsi-polk.
1940	Polk's Ann Arbor City Directory 1940 Including Ypsilanti (Detroit, Michigan: R.L. Polk & Company, Publishers). https://aadl.org/directory-1940-aa_ypsi-polk.
1945	Polk's Ann Arbor City Directory 1945 (Detroit, Michigan: R.L. Polk & Company, Publishers). https://aadl.org/directory-1945-aa-polk.
Sanhorn M	lap Company
1908	Insurance Map from Ann Arbor, Washtenaw County, Michigan. New York, NY: Sanborn Map Company.
United Sta	tes Census Bureau
1910	Thirteenth Census of the United States: Schedule No. 1—Population. www.Ancestry.com.
1940	Sixteenth Census of the United States: 1940 Population Schedule. www.Ancestry.com.

