#### **MEMORANDUM**

TO: Ordinance Revisions Committee

FROM: Brett Lenart, Planning Manager

Alexis DiLeo, City Planner

DATE: March 23, 2021

SUBJECT: New Zoning District for Transit Corridors

This memo presents the latest draft ordinance, proposes discussion questions, and seeks consensus for a recommendation to Planning Commission.

#### **Draft Ordinance**

Attached is the March 15, 2021 draft Ordinance to create a new zoning district for transit corridors.

- A *general intent statement* provides the intentions and goals of the district.
- A specific purpose statement provides guidance to the Planning Commission and City Council when considering a rezoning application. It identifies four areas that are appropriate to rezone to TC1 yet allows for additional corridors to be considered.
- Use specific standards are provided to ensure the typology of development in the district meets the general intent and specific purpose of the district.
  - Two types of buildings are regulated: mixed use buildings and townhouse/apartments.
  - Standards are provided for lots less than 250 feet wide and more than 250 feet wide, corresponding to lots less than one downtown block and more than one downtown block.
  - Mixed use buildings, in general, have higher standards for *transparency* and *frontage* than townhouse/apartments.
  - Mixed use buildings at the rear of larger lots have some exceptions.
- All building heights vary in proximity to residential districts, starting at 40 feet maximum height, moving to 75 feet maximum height, and culminating at 120 feet maximum height. Note that the lowest limit is now lower than the current height limit, and the higher end remains a healthy increase from the current limits.

### **Discussion Questions**

Staff continues to revise the draft ordinance to reflect community and Planning Commission feedback. The intent statement now enables the district to be more broadly used across the city. Its fundamental purpose remains supporting and sustaining existing transit service, which operates on a hub and spoke model. Applying the TC1 district too broadly may spread modest density gains across the full network rather than concentrate meaningful gains along the most efficient routes.

Should the TC1 district, in fact, be more broadly applied?

Should the West Stadium commercial area, in its entirety, be considered for the TC1 district? Should the TC1 district be applied only fronting West Stadium Boulevard? Should the West Stadium/South Maple area evolve into the next generation C2B and C3 district with a greater emphasis on pedestrian-oriented designs, walkability, and neighborhood services but still appropriate for automobile transportation and allowing auto-oriented uses?

Should corridors with characteristics such as shallow lot depths, strip commercial developments, lower traffic volumes, narrower rights-of-way or fewer travel lanes, or no commercial uses be TC1? Would a TC2 district, with different use specific standards and area, height and placement standards, be better?

Are the permitted uses (primary, accessory, and temporary) in line with the intent of the district? Should a proposed primary use be changed to a prohibited use, or to a special exception use? Should any use not currently permitted be permitted in some form?

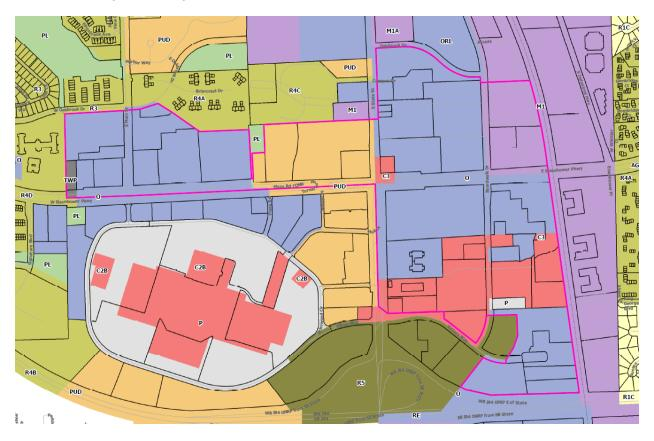
Do the use specific standards address all of the components necessary for a well-designed, comfortable place that supports active, sustainable, city living? Is a component missing?

### Next Steps

The Planning Commission will hold a public hearing on the proposed Ordinance to create a new zoning district on April 6, 2021.

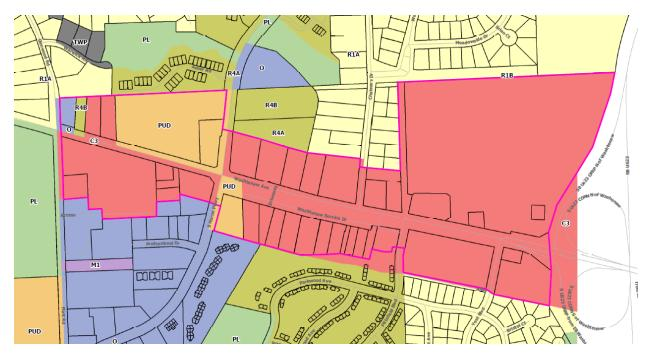
### Map 1: State Street and Eisenhower Applicability Area Current Zoning Map

South State Street between Oakbrook Drive and I-94 and East-West Eisenhower Boulevard between South Main Street and the railroad tracks.



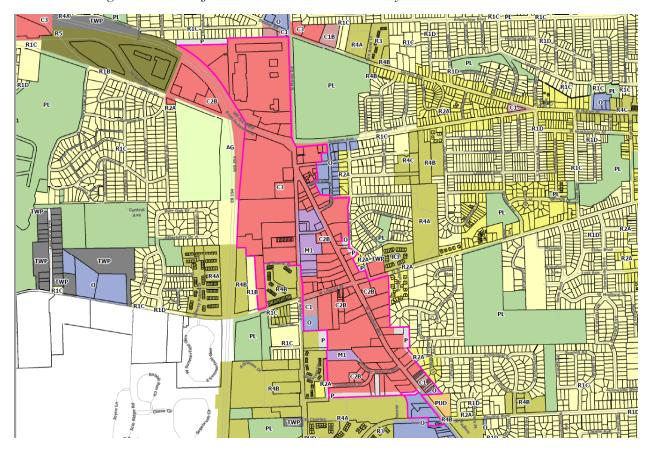
Map 2: Washtenaw Applicability Area Current Zoning Map

Washtenaw Avenue between US-23 and Platt Road



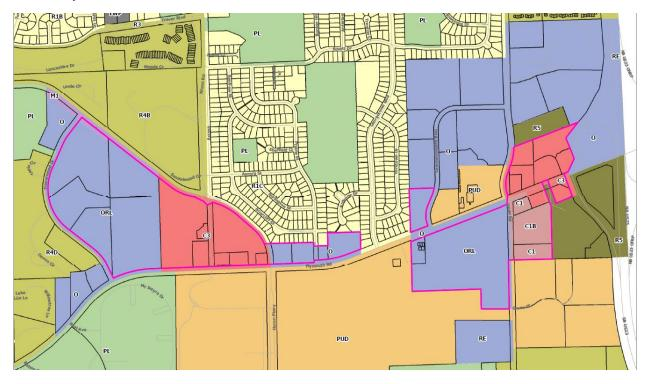
### Map 3: West Stadium Applicability Area Current Zoning Map

West Stadium Boulevard and North and South Maple Road between Jackson Road and Pauline Boulevard. Mixed-use zoning districts north of Jackson Road to Dexter Road may be also considered.



Map 4: Plymouth Road Applicability Area Current Zoning Map

Plymouth Road between Traverwood Drive and US-23.



# UNIFIED DEVELOPMENT CODE (NEW ZONING DISTRICT TC1 TRANSIT CORRIDOR)

AN ORDINANCE TO AMEND SECTIONS 5.12, 5.15, 5.16, 5.17, AND 5.20 OF CHAPTER 55 (UNIFIED DEVELOPMENT CODE) OF TITLE V OF THE CODE OF THE CITY OF ANN ARBOR

The City of Ann Arbor ordains:

Section 1. That Section 5.12 of Chapter 55 (Unified Development Code) of Title V of the Code of the City of Ann Arbor be amended to add the following section:

#### 5.12.9 TC1 Transit Corridor

#### A. General Intent Statement

This district is intended along existing transit corridors with regular fixed service provided by the Ann Arbor Area Transportation Authority on established commercial and office sites, often with deep front setbacks, vast surface parking lots and lower floor area ratios than the previous zoning designation allowed. This district has been created to facilitate, encourage, and support redevelopment and infill development to realize mixed use developments and achieve mixed use corridors that support and sustain transit service as well as encourage affordable housing, enable more housing choices, more sustainable forms of development, with reduced resource and energy needs. This district will further the goals expressed in all elements of the City's master plan, particularly the Sustainability Framework, the Land Use Element, the Climate Action Plan, the Transportation Plan and the Nonmotorized Transportation Plan.

#### B. Specific Purpose Statements

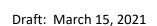
When approving a petition to rezone a site from its current designation to TC1, the Planning Commission and City Council should consider the following specific purpose statements:

- 1. This district should only replace the O, RE, ORL, C2B, C3 and M1 districts. It should not replace any other zoning designation, particularly a residential zoning district, except in unique and rare instances where another zoning district is entirely surrounded by the specifically mentioned districts.
- 2. This district should only be located fronting a transit corridor, meaning a street with existing fixed transit service. Abutting parcels may be considered only if they are to be rezoned and developed as a single, coordinated, integrated development. All areas of parcels zoned TC1 should be no more than ½ mile from a transit stop.
- 3. This following areas meet the general intent and specific purposes of the TC1 district. Other established commercially and office-zoned stretches of transit corridors may also be considered upon careful application of the criteria for a zoning map change, particularly

Draft: March 15, 2021

regarding the potential for meeting the general intent and specific purpose, and impacts and compatibility with surrounding land and zoning designations.

- a. South State Street between Oakbrook Drive and I-94 and East-West Eisenhower Boulevard between South Main Street and the railroad tracks.
- b. Washtenaw Avenue between US-23 and Platt Road.
- c. West Stadium Boulevard and North and South Maple Road between Jackson Road and Pauline Boulevard. Mixed-use zoning districts north of Jackson Road to Dexter Road may be also considered.
- d. Plymouth Road between Traverwood Drive and US-23.



Section 2. That Section 5.15, Table 5.15-1, of Chapter 55 (Unified Development Code) of Title V of the Code of the City of Ann Arbor be amended to read as follows:

#### TABLE 5.15-1: PRIMARY USE TABLE E = SPECIAL EXCEPTION P= PERMITTED BLANK CELL = PROHIBITED NOTE: ALL PROPERTIES ARE SUBJECT TO THE ADDITIONAL STANDARDS INDICATED FOR THAT USE IN THE RIGHT COLUMN NOTE: ALL PROPERTIES IN OVERLAY DISTRICTS ARE SUBJECT TO THE ADDITIONAL USE REGULATIONS IN SEC. 5.13 NOTE: SPECIFIC USES IN THE C1A/R, RE, AND ORL DISTRICTS ARE SUBJECT TO ADDITIONAL STANDARDS FOUND IN SECTIONS 5.12.5B, 5.13.4B, 5.13.5B RESPECTIVELY NONRESIDENTIAL AND USE-SPECIFIC RESIDENTIAL MIXED USE SPECIAL PURPOSE STANDARDS USE CATEGORY AND TYPE C1A/R R1B R1D R2A $R_2B$ R4AR4C R4D RE ORL $C_2B$ TC1 R6D1 $D_2$ PL $M_2$ 5.16 $C_1$ $\mathbb{C}_3$ R50 Д PRIMARY USES RESIDENTIAL 5.16.1 Household Living P P P P P P P P P P P P P P Р Р Р Р Р Р Р Р Adult Foster Care Dwelling, Assisted Р Р Р P P P Р Р Р Р Р Р Р Р Р 5.16.1B Living 5.16.1A; Р Р P Р Р Р Р Р Р Р Р Е Dwelling, Multi-Family 5.16.1C 5.16.1A; Р Р P PP Р Dwelling, Single-Family Р Р Р P Р Ρ Р P Р Р P Р Р Р Р Р 5.16.1B.2 P P Р Р Р P Р Р P Р Р Р Р Dwelling, Townhouse P 5.16.1A PP Р Р Р Р Р Р Р Р P Р Р Р Р Dwelling, Two-Family 5.16.1A House Trailer/Mobile Р 5.16.1A Home Park

Draft: March 15, 2021

P= PERMITTED E = SPECIAL EXCEPTION BLANK CELL = PROHIBITED

NOTE: ALL PROPERTIES ARE SUBJECT TO THE ADDITIONAL STANDARDS INDICATED FOR THAT USE IN THE RIGHT COLUMN

NOTE: ALL PROPERTIES IN OVERLAY DISTRICTS ARE SUBJECT TO THE ADDITIONAL USE REGULATIONS IN SEC. 5.13

NOTE: Specific uses in the C1A/R, RE, and ORL districts are subject to additional standards found in Sections 5.12.5B, 5.13.4B, 5.13.5B respectively

USE CATEGORY AND						R	RESI	DEN	ITIA	L									M	IXE	DU	SE				]					IAL RPOS		)	USE-SPECIFIC STANDARDS
Түре	AG	R1A	R1B	R1C	R1D	R1E	R2A	R2B	R3	R4A	R4B	R4C	R4D	R4E	R6	0	C1	C1A	C1B	C1A/R	D1	D2	C2B	C3	TC1	R5	Ь	PL	RE	ORL	$M_1$	M1A	$M_2$	5.16
Group Living																																		
Emergency Shelter											P	P	P	P		P	P	P	P	P	P	Р	P	P	P									
Fraternities, Sororities, and Student Cooperative Housing								E		Е	Е	Е	Е	E		E	P	Р	P	P	P	P	Р	P	P									5.16.1A; 5.16.1D
Group Housing								Е		Е	P	Р	Р	P		P	Р	Р	P	P	Р	Р	Р	P	Р									5.16.1A; 5.16.1E
Guest House										Р	P	P	Р	Р		Р	Р	Р	Р	Р	Р	Р	Р	Р	Р									5.16.1A; 5.16.1F
PUBLIC/ INSTITUTIONAL																																		5.16.2
Community and Cultural																																		
Cemetery	Р								1																									
Club Headquarters or Community Center								E		E	E	Е	Е	Е		Е	Р	P	Р	Р	Р	Р	Р	Р	Р									5.16.2C
Conference Center																					Е									Е				
Correctional Facility	1																											Р						
Museum, Art Gallery																					P	P	Р	P	P			P						

Draft: March 15, 2021

P= PERMITTED E = SPECIAL EXCEPTION BLANK CELL = PROHIBITED

NOTE: ALL PROPERTIES ARE SUBJECT TO THE ADDITIONAL STANDARDS INDICATED FOR THAT USE IN THE RIGHT COLUMN

NOTE: ALL PROPERTIES IN OVERLAY DISTRICTS ARE SUBJECT TO THE ADDITIONAL USE REGULATIONS IN Sec. 5.13

NOTE: SPECIFIC USES IN THE C1A/R, RE, AND ORL DISTRICTS ARE SUBJECT TO ADDITIONAL STANDARDS FOUND IN SECTIONS 5.12.5B, 5.13.4B, 5.13.5B RESPECTIVELY

USE CATEGORY AND						R	RESII	DEN	ITIA	.L									M	IXE	DU	SE				]					IAL RPOS		)	USE-SPECIFIC STANDARDS
Түре	AG	R1A	R1B	R1C	R1D	R1E	R2A	$R_2B$	R3	R4A	R4B	R4C	R4D	R4E	R6	0	C1	C1A	C1B	C1A/R	D1	$D_2$	C2B	C3	TC1	R5	Ь	PL	RE	ORL	M1	M1A	$M_2$	5.16
Funeral Services											4					Р	P	P	P	Р	P	P	P	P	P						P	P	P	
Government Offices and Courts																Р	P	P	Р	Р	Р	P	P	P	Р			P			P	P		
Library		P	P	P	P	Р	P	P	P	P	Р	P	P	Р		P	P	P	P	P	P	P	P	P	Р			P			P	P		
Park, Recreation and Open Space																												P						5.16.2G
Religious Assembly	Р	Е	Е	Е	Е	E	Е	Е	Е	E	Е	Е	Е	Е		E	Р	Р	P	P	Р	P	P	P	Р									
Day Care																																		
Adult Day Care Center		Е	E	Е	E	Е	Е	E	P	P	P	P	P	P		P	P	Р	P	Р	P	P	P	P	P					Е	Р	P	P	5.16.2A
Child Care Center	4	E	E	Е	E	Е	E	Е	P	P	P	P	P	P		P	P	P	P	P	P	P	P	P	P					Е	P	P	P	5.16.2B
Educational																																		
Institutions of Higher Learning, Private		Е	Е	Е	Е	Е	Е	E	E	E	Е	Е	E	Е		Р	Р	Р	Р	Р	Р	P	Р	Р	P						Р	Р	Р	5.16.2E
Institutions of Higher Learning, Public	Р	Р	P	P	P	P	Р	P	Р	Р	Р	Р	P	Р	Р	Р	P	Р	Р	P	Р	P	P	P	Р	Р	P	P	Р	Р	P	P	Р	
School, Private		E	E	E	Е	Е	E	E	E	E	E	Е	Е	E		Е	P	P	P	P	P	P	P	P	Р									
School, Public	P	P	P	P	P	Е	P	P	P	P	P	P	P	P	P	P	P	P	P	P	P	P	P	P	P	P	P	P	P	P	P	P	P	
School, Trade/Industrial																	Р	P	Р	Р	Р	P	P	P	Р			Р		Р	Р	Р	Р	
Health Care																																		

Draft: March 15, 2021

BLANK CELL = PROHIBITED

P= PERMITTED E = SPECIAL EXCEPTION

NOTE: ALL PROPERTIES ARE SUBJECT TO THE ADDITIONAL STANDARDS INDICATED FOR THAT USE IN THE RIGHT COLUMN

NOTE: ALL PROPERTIES IN OVERLAY DISTRICTS ARE SUBJECT TO THE ADDITIONAL USE REGULATIONS IN SEC. 5.13

NOTE: Specific uses in the C1A/R, RE, and ORL districts are subject to additional standards found in Sections 5.12.5B, 5.13.4B, 5.13.5B respectively

USE CATEGORY AND						R	RESII	DEN	ITIA	L									M	IXE	DU	SE				, ,	Non Si		SIDE IAL					USE-SPECIFIC STANDARDS
Түре	AG	R1A	R1B	R1C	R1D	R1E	R2A	$R_2B$	R3	R4A	R4B	R4C	R4D	R4E	R6	0	C1	C1A	C1B	C1A/R	D1	$D_2$	C2B	C3	TC1	ightarrow R5	Ь	bΓ	RE	ORL	$M_1$	M1A	$\mathrm{M}2$	5.16
Hospital										Е	E	Е	E	Е		Е	E	Е	Е	Е					P			P			Е	E		5.16.2D
Nursing Care Facility										Р	P	P	P	P		P	P	P	P	Р	P	P	P	P	P	P					P	P	P	5.16.2F
COMMERCIAL																																		5.16.3
Lodging																																		
Bed and Breakfast										1				1							Р	P	P	P	Р	Р								
Hotel																P	P	P	P	P	P	P	P	P	P	P								
Recreation, Entertainment, and Arts																																		
Adult Entertainment Business																															Р		Р	5.16.3A
Artist Studio			4						A	A						Р	P	Р	Р	Р	Р	P	P	P	Р						P	P	P	5.16.3B
General Entertainment									\ \ \ \ \ \ \ \ \ \ \ \ \ \ \ \ \ \ \								Р	Р	Р	Р	P	E	P	P	Р									5.16.3D
Indoor Recreation																Е	P	P	P	P	P	P	P	P	P			P		Е	Е	E	Е	5.16.3F
Outdoor Recreation	Р	Е	Е	Е	Е	Е	Е	E	Е	Е	Е	Е	E	Е									P	P				Р		Е				5.16.3K <sup>1</sup>

Draft: March 15, 2021

<sup>&</sup>lt;sup>1</sup> Ordinance No. ORD-19-15, effective June 16, 2019.

P= Permitted E = Special Exception Blank Cell = Prohibited

NOTE: ALL PROPERTIES ARE SUBJECT TO THE ADDITIONAL STANDARDS INDICATED FOR THAT USE IN THE RIGHT COLUMN

NOTE: ALL PROPERTIES IN OVERLAY DISTRICTS ARE SUBJECT TO THE ADDITIONAL USE REGULATIONS IN Sec. 5.13

NOTE: SPECIFIC USES IN THE C1A/R, RE, AND ORL DISTRICTS ARE SUBJECT TO ADDITIONAL STANDARDS FOUND IN SECTIONS 5.12.5B, 5.13.4B, 5.13.5B RESPECTIVELY

USE CATEGORY AND						R	RESI	DEN	ITIA	L									Μ	IXE	DU	SE				]				ENT Pui			)	USE-SPECIFIC STANDARDS
Түре	AG	R1A	R1B	R1C	R1D	R1E	R2A	R2B	R3	R4A	R4B	R4C	R4D	R4E	R6	0	C1	CIA	C1B	C1A/R	D1	D2	C2B	C3	TC1	R5	Ь	PL	RE	ORL	$M_1$	M1A	M2	5.16
Sales																																		
Automobiles, Motorcycles, Recreational Vehicles, Equipment (Sales and Rental)																					E	Е	Р	Р							Р	P		
Designated Marijuana Consumption Facility <sup>2</sup>																		Е	Е	Е	Е	Е	Е	Е	Е									5.16.3G
Fueling Station		A										7									Е	Е	Е	Р									Р	5.16.3E
Outdoor Sales, Permanent						-											P	P	P	P	Р	P	P	Р	Р									5.16.3L <sup>3</sup>
Medical Marijuana Provisioning Center, Marijuana Retailer <sup>4</sup>																	Е	Е	Е	Е	Е	E	E	E	E						Е	Е	Е	5.16.3G
Mobile Food Vending Service <sup>5</sup>																P	Р	Р	P	Р	Р	P	P	P	P	P	P	Р	Р	P	P	P	P	5.16.3I

<sup>&</sup>lt;sup>2</sup> Ordinance No. ORD-19-32, effective October 27, 2019.

<sup>&</sup>lt;sup>3</sup> Ordinance No. ORD-19-15, effective June 16, 2019.

<sup>&</sup>lt;sup>4</sup> Ordinance No. ORD-19-32, effective October 27, 2019.

<sup>&</sup>lt;sup>5</sup> Ordinance No. ORD -19-16, effective June 16, 2019.

P= Permitted E = Special Exception Blank Cell = Prohibited

NOTE: ALL PROPERTIES ARE SUBJECT TO THE ADDITIONAL STANDARDS INDICATED FOR THAT USE IN THE RIGHT COLUMN

NOTE: ALL PROPERTIES IN OVERLAY DISTRICTS ARE SUBJECT TO THE ADDITIONAL USE REGULATIONS IN SEC. 5.13

NOTE: SPECIFIC USES IN THE C1A/R, RE, AND ORL DISTRICTS ARE SUBJECT TO ADDITIONAL STANDARDS FOUND IN SECTIONS 5.12.5B, 5.13.4B, 5.13.5B RESPECTIVELY

USE CATEGORY AND						R	RESII	DEN	TIA	L									M	IXE	DU	SE				, ,					IAL .		)	USE-SPECIFIC STANDARDS
Түре	AG	R1A	R1B	R1C	R1D	R1E	$R_2A$	$R_2B$	R3	R4A	R4B	R4C	R4D	R4E	R6	0	C1	C1A	C1B	C1A/R	D1	D2	C2B	C3	TC1	R5	Ь	PL	RE	ORL	M1	M1A	$M_2$	5.16
Restaurant, Bar, Food Service																	Р	P	P	Р	Р	P	Р	Р	P									5.16.3P <sup>6</sup>
Retail Sales, General Merchandise							A										P	P	P	P	P	P	Р	P	P									
Wholesale, Resale, Building Material and Supplies																							Р	Р							Р	Р	Р	
Services and Repair																																		
Automobile, Truck, Construction Equipment Repair																					E	E	P	P							Р	P	P	5.16.3C
Contractors, General Construction, and Residential Building			4					1														P	Р	P							Р	Р	P	
Laundry, Cleaning, and Garment Services																	Р	Р	Р	Р	Р	P	Р	Р	Р						Р	Р	Р	
Parking Lot or Structure							4														Е	Е					Р	Р						5.16.3M <sup>7</sup>
Personal Services																Р	Р	Р	Р	Р	Р	P	Р	P	Р									5.16.3N <sup>8</sup>

<sup>&</sup>lt;sup>6</sup> Ordinance No. ORD -19-15, effective June 16, 2019.

<sup>&</sup>lt;sup>7</sup> Ordinance No. ORD -19-15, effective June 16, 2019.

<sup>8</sup> Ordinance No. ORD -19-15, effective June 16, 2019.

BLANK CELL = PROHIBITED

P= PERMITTED E = SPECIAL EXCEPTION

NOTE: ALL PROPERTIES ARE SUBJECT TO THE ADDITIONAL STANDARDS INDICATED FOR THAT USE IN THE RIGHT COLUMN

NOTE: ALL PROPERTIES IN OVERLAY DISTRICTS ARE SUBJECT TO THE ADDITIONAL USE REGULATIONS IN SEC. 5.13

NOTE: SPECIFIC USES IN THE C1A/R, RE, AND ORL DISTRICTS ARE SUBJECT TO ADDITIONAL STANDARDS FOUND IN SECTIONS 5.12.5B, 5.13.4B, 5.13.5B RESPECTIVELY

USE CATEGORY AND						R	RESI.	DEN	ITIA	ΛL									M	IXE	DU	SE				]	Non Si		SIDE IAL				)	USE-SPECIFIC STANDARDS
Түре	AG	R1A	R1B	R1C	R1D	R1E	R2A	R2B	R3	R4A	R4B	R4C	R4D	R4E	R6	0	C1	C1A	C1B	C1A/R	D1	D2	C2B	C3	TC1	R5	P	PL	RE	ORL	M1	M1A	M2	5.16
Vehicle Wash																					Е	Е	Е	P										
Veterinary, Kennel, and Animal Boarding																E	Е	E	E	E	Р	Р	Р	Р	Р						P	P	Р	5.16.3P <sup>9</sup>
OFFICE AND RESEARCH																																		5.16.4
Office-Type																																		
Bank, Credit Union, Financial Services										É						P	P	Р	Р	P	Р	Р	Р	Р	Р						Р	P		
Office, General			list.											7		P	Р	Р	P	Р	Р	P	Р	Р	P				Р	Р	Р	P		5.16.4C
Medical/Dental																P	Р	P	P	P	P	P	P	P	Р						Р	P		5.16.4C
Nonprofit Corporations		Е	Е	E	Е	Е	Е	Е	E	E	Е	Е	E	Е		P	P	P	P	P	P	P	P	P	P				Р	P	P	P		5.16.4B
Research and Development																																		
Laboratory									4																P				Р	Р	Р	P	Р	5.16.4A
Medical Laboratory																					P	P	P	P	P				P	Р	P	P	P	

Draft: March 15, 2021

<sup>&</sup>lt;sup>9</sup> Ordinance No. ORD -19-16, effective June 16, 2019.

P= PERMITTED E = SPECIAL EXCEPTION

BLANK CELL = PROHIBITED

NOTE: ALL PROPERTIES ARE SUBJECT TO THE ADDITIONAL STANDARDS INDICATED FOR THAT USE IN THE RIGHT COLUMN

NOTE: ALL PROPERTIES IN OVERLAY DISTRICTS ARE SUBJECT TO THE ADDITIONAL USE REGULATIONS IN SEC. 5.13

NOTE: SPECIFIC USES IN THE C1A/R, RE, AND ORL DISTRICTS ARE SUBJECT TO ADDITIONAL STANDARDS FOUND IN SECTIONS 5.12.5B, 5.13.4B, 5.13.5B RESPECTIVELY

USE CATEGORY AND						R	RESI.	DEN	ITIA	L									M	IXE.	DU	SE							SIDE IAL				)	USE-SPECIFIC STANDARDS
Түре	AG	R1A	R1B	R1C	R1D	R1E	$R_2A$	R2B	R3	R4A	R4B	R4C	R4D	R4E	R6	0	Cı	C1A	C1B	C1A/R	D1	D2	C2B	C3	TC1	R5	Ь	PL	RE	ORL	M1	M1A	M2	5.16
Marijuana Safety Compliance Facility <sup>10</sup>																													Р	P	P	P		5.16.3G
Research/Development												100			4										P				P	P	P	P	P	
TRANSPORTATION																																		
Marijuana Secure Transporter <sup>11</sup>															West of the second								Р	Р							Р	Р		5.16.3G
Railroad and Public Transportation Rights- of-Way		4																			Р	P	Р	Р				Р			Р	P	P	
Transit Center, Station, or Depot	-			A					h												Р	P	P	Р	Р			Р			Р	Р	Р	
Transportation Facilities					4				#																			P						
INDUSTRIAL																																		5.16.5
Agricultural																																		
Agriculture/Greenhouse	Р						4																											
Barns	Р																																	

<sup>&</sup>lt;sup>10</sup> Ordinance No. ORD-19-32, effective October 27, 2019.

<sup>&</sup>lt;sup>11</sup> Ordinance No. ORD-19-32, effective October 27, 2019.

P= PERMITTED E = SPECIAL EXCEPTION BLANK CELL = PROHIBITED

NOTE: ALL PROPERTIES ARE SUBJECT TO THE ADDITIONAL STANDARDS INDICATED FOR THAT USE IN THE RIGHT COLUMN

NOTE: ALL PROPERTIES IN OVERLAY DISTRICTS ARE SUBJECT TO THE ADDITIONAL USE REGULATIONS IN SEC. 5.13

NOTE: SPECIFIC USES IN THE C1A/R, RE, AND ORL DISTRICTS ARE SUBJECT TO ADDITIONAL STANDARDS FOUND IN SECTIONS 5.12.5B, 5.13.4B, 5.13.5B RESPECTIVELY

USE CATEGORY AND						R	RESII	DEN	TIA	L									M	IXE	DU	SE				]			SIDE IAL				)	USE-SPECIFIC STANDARDS
Түре	AG	R1A	R1B	R1C	R1D	R1E	$R_2A$	$R_2B$	R3	R4A	R4B	R4C	R4D	R4E	R6	0	Cı	C1A	C1B	C1A/R	D1	$D_2$	C2B	C3	TC1	R5	Ь	PL	RE	ORL	$M_1$	M1A	$M_2$	5.16
Borrow Pits	Е																	7																
Marijuana Microbusiness <sup>12</sup>																								Е					Е	Е	Е	Е	Е	5.16.3G
Marijuana Grower <sup>13</sup>						4																							Е	Е	Р	P	Р	5.16.3G
Manufacturing, Processing, Assembly, and Fabrication																																		
Asphalt, Concrete Mixing Plant, Sand and Gravel Pit	4						A																										Е	
Coal and Coke Dealer		4		0.				4	À																								P	
Food and Beverages					P.				4	M																					P	P	P	
Heavy Manufacturing						A																											P	5.16.5A
Laundry and Dry Cleaning Plant									4																						Р	P	Р	
Light Manufacturing							4			315																				P	P	P		5.16.5B
Marijuana Processor <sup>14</sup>								The second second	9'																				Е	Е	P	P	P	5.16.3G

<sup>&</sup>lt;sup>12</sup> Ordinance No. ORD-19-32, effective October 27, 2019.

<sup>&</sup>lt;sup>13</sup> Ordinance No. ORD-19-32, effective October 27, 2019.

<sup>14</sup> Ordinance No. ORD-19-26, effective September 22, 2019; Ordinance No. ORD-19-32, effective October 27, 2019.; Ordinance No. ORD-20-34, effective February 14, 2021.

P= PERMITTED E = SPECIAL EXCEPTION BLANK CELL = PROHIBITED

NOTE: ALL PROPERTIES ARE SUBJECT TO THE ADDITIONAL STANDARDS INDICATED FOR THAT USE IN THE RIGHT COLUMN

NOTE: ALL PROPERTIES IN OVERLAY DISTRICTS ARE SUBJECT TO THE ADDITIONAL USE REGULATIONS IN SEC. 5.13

NOTE: SPECIFIC USES IN THE C1A/R, RE, AND ORL DISTRICTS ARE SUBJECT TO ADDITIONAL STANDARDS FOUND IN SECTIONS 5.12.5B, 5.13.4B, 5.13.5B RESPECTIVELY

USE CATEGORY AND						R	RESII	DEN	ITIA	L									M	IXE	DU	SE				]			SIDE IAL				)	USE-SPECIFIC STANDARDS
Түре	AG	R1A	R1B	R1C	R1D	R1E	R2A	$R_2B$	R3	R4A	R4B	R4C	R4D	R4E	R6	0	C1	C1A	C1B	C1A/R	D1	D2	C2B	C3	TC1	R5	Ь	PL	RE	ORL	M1	M1A	$M_2$	5.16
Marijuana-Infused <sup>15</sup> Product Processor																							Е	Е										5.16.3G
Oil and Gas Wells												-																						5.16.5C
Pilot Manufacturing													7																P	P	P	P	P	
Scrap and Waste Material																																	Е	
Slaughterhouse																																	E	
Utilities and Communications																																		
Broadcasting Facility															7						P	Р	P	P	Р						Р	P	Р	
Data Processing and Computer Centers																Р	Р	Р	Р	Р	Р	Р	Р	Р	Р				Р	Р	Р	Р	Р	
Electric, Gas, and Sanitary Services																															Р	Р	Р	
Power and Fuel Rights- of-Way									1																								Р	
Wireless Communication Facilities	Р															P	P			Е	Е	Е	Р	P	Е	Е		P	P	P	P	Р	P	5.16.5D

<sup>&</sup>lt;sup>15</sup> Ordinance No. ORD-18-22, effective November 4, 2018.

P= Permitted E = Special Exception Blank Cell = Prohibited

NOTE: ALL PROPERTIES ARE SUBJECT TO THE ADDITIONAL STANDARDS INDICATED FOR THAT USE IN THE RIGHT COLUMN

NOTE: ALL PROPERTIES IN OVERLAY DISTRICTS ARE SUBJECT TO THE ADDITIONAL USE REGULATIONS IN SEC. 5.13

NOTE: SPECIFIC USES IN THE C1A/R, RE, AND ORL DISTRICTS ARE SUBJECT TO ADDITIONAL STANDARDS FOUND IN SECTIONS 5.12.5B, 5.13.4B, 5.13.5B RESPECTIVELY

USE CATEGORY AND						R	ESII	DEN	TIA	L									M	IXE	d U	SE				]					IAL . RPOS			USE-SPECIFIC STANDARDS
Түре	AG	R1A	R1B	R1C	R1D	R1E	R2A	$R_2B$	R3	R4A	R4B	R4C	R4D	R4E	R6	0	Cı	C1A	C1B	C1A/R	D1	D2	C2B	C3	TC1	R5	Ь	PL	RE	ORL	$M_1$	M1A	$\mathrm{M}2$	5.16
Warehousing and Storage																																		
Medium Term Car Storage																		,									Е							5.16.3J <sup>16</sup>
Short Term Car Storage															V												Р							5.16.3O <sup>17</sup>
Outdoor Storage														40																	P	P	P	
Warehousing and Indoor Storage			4																				Р	Р							Р	P	P	

<sup>&</sup>lt;sup>16</sup> Ordinance No. ORD -19-15, effective June 16, 2019.

<sup>&</sup>lt;sup>17</sup> Ordinance No. ORD -19-15, effective June 16, 2019.

Section 3. That Section 5.15, Table 5.15-2, of Chapter 55 (Unified Development Code) of Title V of the Code of the City of Ann Arbor be amended to read as follows:

#### TABLE 5.15-2: ACCESSORY USE TABLE E = SPECIAL EXCEPTION A= PERMITTED ACCESSORY USE BLANK CELL = PROHIBITED NOTE: ALL PROPERTIES ARE SUBJECT TO THE ADDITIONAL STANDARDS INDICATED FOR THAT USE IN THE RIGHT COLUMN NOTE: ALL PROPERTIES IN OVERLAY DISTRICTS ARE SUBJECT TO THE ADDITIONAL USE REGULATIONS IN SEC. 5.13 NOTE: SPECIFIC USES IN THE C1A/R, RE, AND ORL DISTRICTS ARE SUBJECT TO ADDITIONAL STANDARDS FOUND IN SECTIONS 5.12.5B, 5.13.4B, 5.13.5B RESPECTIVELY USE-NONRESIDENTIAL AND SPECIFIC MIXED USE RESIDENTIAL SPECIAL PURPOSE USE CATEGORY AND **STANDARDS TYPE** C1A/R R1C R2A R2B R4B R4C R4D $R_{1}B$ R1D CIB RE ORL R4A $C_2B$ R3 $M_2$ 5.16 DI D2 TC1 M1 R5PL0 C1 $C_3$ ACCESSORY 5.16.6 **USES** All Accessory Buildings 5.16.6A; Bed and Breakfast, AA A A A A A A A Α 5.16.6AAccessory AA A A A A Community Recreation 5.16.6A; 5.16.6A; Dish Antenna A | A | A | A | A | A | A | A 5.16.6A.3; A A A 5.16.6B 5.16.6A: Е Ε Ε Drive-Through Facility Ε Ε 5.16.6A.3; 5.16.6C

Draft: March 15, 2021

#### TABLE 5.15-2: ACCESSORY USE TABLE

E = Special Exception

A= PERMITTED ACCESSORY USE

BLANK CELL = PROHIBITED

NOTE: ALL PROPERTIES ARE SUBJECT TO THE ADDITIONAL STANDARDS INDICATED FOR THAT USE IN THE RIGHT COLUMN

NOTE: ALL PROPERTIES IN OVERLAY DISTRICTS ARE SUBJECT TO THE ADDITIONAL USE REGULATIONS IN Sec. 5.13

NOTE: SPECIFIC USES IN THE C1A/R, RE, AND ORL DISTRICTS ARE SUBJECT TO ADDITIONAL STANDARDS FOUND IN SECTIONS 5.12.5B, 5.13.4B, 5.13.5B

RESPECTIVELY

USE CATEGORY AND TYPE						R	ESI	DEN	VTIA	L									M	IXE	d U	SE				1	NON Si		SIDE				)	USE- SPECIFIC STANDARDS
1112	AG	R1A	R1B	R1C	R1D	R1E	R2A	R2B	R3	R4A	R4B	R4C	R4D	R4E	R6	0	Cı	C1A	C1B	C1A/R	D1	D2	C2B	C3	TC1	R5	Р	PL	RE	ORL	M1	M1A	M <sub>2</sub>	5.16
Dwelling Unit, Accessory <sup>18</sup>		A	A	A	A	A	A																											5.16.6A; 5.16.6D
Dwelling Unit, Manager's																															A	A	A	5.16.6A; 5.16.6E
Family Day Care Home	Α	A	A	A	A	A	A	A	A	A	A	A	A	A	A	A	A	A	A	A	A	A	A	A	A									5.16.6A; 5.16.6F
Group Day Care Home	A	A	A	A	A	A	A	A	A	A	A	A	A	A	A	A	A	A	A	A	A	A	A	A										5.16.6A; 5.16.6G
Home Occupation	A	A	A	A	A	A	A	A	A	A	A	A	A	A	A	A	A	A	A	A	A	A	A	A	A									5.16.6A; 5.16.6H
Incidental Services																A										A				A				5.16.6A; 5.16.6I
Management/Maintenan ce Office and Storage									A	A	A	A	A	A	A	A	A	A	A	A	A	A	A	A				A	A	A				5.16.6A
Medical Marijuana Home Occupation	A	A	A	A	A	A	A	A	A	A	A	A	Α	A	A	Α	Α	A	A	A	A	Α	A	A	A									5.16.6A; 5.16.3G

 $<sup>^{\</sup>rm 18}$  Ordinance No. ORD-20-34, effective February 14, 2021.

#### TABLE 5.15-2: ACCESSORY USE TABLE

E = Special Exception

A= PERMITTED ACCESSORY USE

BLANK CELL = PROHIBITED

NOTE: ALL PROPERTIES ARE SUBJECT TO THE ADDITIONAL STANDARDS INDICATED FOR THAT USE IN THE RIGHT COLUMN

NOTE: ALL PROPERTIES IN OVERLAY DISTRICTS ARE SUBJECT TO THE ADDITIONAL USE REGULATIONS IN SEC. 5.13

NOTE: SPECIFIC USES IN THE C1A/R, RE, AND ORL DISTRICTS ARE SUBJECT TO ADDITIONAL STANDARDS FOUND IN SECTIONS 5.12.5B, 5.13.4B, 5.13.5B

RESPECTIVELY

USE CATEGORY AND TYPE						R	RESI	DEN	NTI <i>A</i>	L									M	IXE	<b>D U</b>	SE				1			SIDI IAL				)	USE- SPECIFIC STANDARDS
	AG	R1A	R1B	R1C	R1D	R1E	R2A	R2B	R3	R4A	R4B	R4C	R4D	R4E	R6	0	Cı	C1A	C1B	C1A/R	$\mathbf{D}_1$	D2	C2B	C3	TC1	R5	Ь	PL	RE	ORL	M1	M1A	M2	5.16
Medical Marijuana Use or Cultivation	A	A	A	A	A	A	A	A	A	A	A	A	A	A	A	A	A	A	A	A	A	A	A	A	A									5.16.6A; 5.16.3G
Office, Administrative/Executiv e																												A			A	A	A	5.16.6A;
Outdoor Display and Vending Machines		4															A	A	A	A	A	A	A	A	A									5.16.6A; 5.16.6J
Outdoor Sales, Temporary																A	A	A	A	A	A	A	A	A	A									5.16.6A; 5.16.6K
Parking Attendant Building																											A							5.16.6A;
Restaurant, Bar, Food Service <sup>19</sup>																A										A								5.16.6A; 5.16.6L
Retail Sales, General Merchandise								M																						A	A	A	A	5.16.6A; 5.16.6M
Roadside Stand	Α																																	5.16.6A

<sup>&</sup>lt;sup>19</sup> Ordinance No. ORD-19-27, effective September 22, 2019.

#### TABLE 5.15-2: ACCESSORY USE TABLE

E = Special Exception A= Permitted Accessory Use Blank Cell = Prohibited

NOTE: ALL PROPERTIES ARE SUBJECT TO THE ADDITIONAL STANDARDS INDICATED FOR THAT USE IN THE RIGHT COLUMN

NOTE: ALL PROPERTIES IN OVERLAY DISTRICTS ARE SUBJECT TO THE ADDITIONAL USE REGULATIONS IN SEC. 5.13

NOTE: Specific uses in the C1A/R, RE, and ORL districts are subject to additional standards found in Sections 5.12.5B, 5.13.4B, 5.13.5B

RESPECTIVELY

USE CATEGORY AND TYPE		RESIDENTIAL											Mixed Use								NONRESIDENTIAL AND SPECIAL PURPOSE							USE- SPECIFIC STANDARDS						
	AG	R1A	R1B	R1C	R1D	R1E	R2A	R2B	R3	R4A	R4B	R4C	R4D	R4E	R6	0	C1	C1A	C1B	C1A/R	D1	D2	C2B	C3	TC1	R5	P	PL	RE	ORL	$\mathbf{M}_1$	M1A	$M_2$	5.16
Solar Energy System	A								A	A	A	A	A	A	A	A	A	A	A	A	A	A	A	A	A	A	A	A	A	A	A	A	A	5.16.6A 5.16.6N
Solar Energy System, Personal-Scale		A	A	A	A	A	A	A	A	A																								5.16.6A 5.16.6O
Wireless Communication Antenna	A	A	A	A	A	A	A	A	A	A	A	A	A	A	A	A	A	A	A	A	A	A	A	A	A	A	A	A	A	A	A	A	A	5.16.6A; 5.16.6P

Draft: March 15, 2021

Section 4. That Section 5.15, Table 5.15-3, of Chapter 55 (Unified Development Code) of Title V of the Code of the City of Ann Arbor be amended to read as follows:

## TABLE 5.15-3: TEMPORARY USE TABLE

P= PERMITTED E = SPECIAL EXCEPTION BLANK CELL = PROHIBITED

NOTE: ALL PROPERTIES ARE SUBJECT TO THE ADDITIONAL STANDARDS INDICATED FOR THAT USE IN THE RIGHT COLUMN

NOTE: ALL PROPERTIES IN OVERLAY DISTRICTS ARE SUBJECT TO THE ADDITIONAL USE REGULATIONS IN Sec. 5.13

NOTE: SPECIFIC USES IN THE C1A/R, RE, AND ORL DISTRICTS ARE SUBJECT TO ADDITIONAL STANDARDS FOUND IN SECTIONS 5.12.5, 5.13.4, AND 5.13.5 RESPECTIVELY

USE CATEGORY AND TYPE	RESIDENTIAL										Mixed Use								NONRESIDENTIAL AND SPECIAL PURPOSE						USE- SPECIFIC STANDARDS									
	AG	R1A	R1B	R1C	R1D	R1E	R2A	R2B	R3	R4A	R4B	R4C	R4D	R4E	R6	0	13	C1A	C1B	C1A/R	1Q	$\mathbf{p}_{\mathbf{q}}$	C2B	C3	$TC_1$	R5	$\mathbf{d}$	PL	$\mathbf{RE}$	ORL	$^{1}\mathrm{M}$	M1A	$M_2$	5.16
TEMPORARY USES																																		5.16.7
Christmas Tree Sales	P	Р	P	P	P	P	P	P	P	P	P	P	P	P	Р	Р	P	P	P	P	P	P	P	P	P									5.16.7A
Outdoor Sales, Temporary by Others																	E	Е	Е	Е	Е	Е	Е	Е	Е									5.16.7B
Special Event Sales	Р	Р	P	Р	Р	Р	Р	P	P	P	P	P	Р	Р	Р	Р	P	Р	Р	P	Р	P	P	P	P	Р	P	P	P	P	P	P	Р	5.16.7C
Temporary Outdoor Activity																											P/ E							$5.16.7 D^{20}$

<sup>&</sup>lt;sup>20</sup> Ordinance No. ORD-19-15, effective June 16, 2019.

# Section 5. That Section 5.16.3 of Chapter 55 (Unified Development Code) of Title V of the Code of the City of Ann Arbor be amended to add the following section:

#### Q. Transit Corridor Development

The specific standards below are intended to ensure development in the TC1 district creates places where people can live, work, socialize, play and shop in well-designed, comfortable places that support active, sustainable, city living.

		Lot Width up to 250 ft.	Lot Width 250 ft. and more
	Mixed Use Building	Minimum 2 stories, floor area of second story must be at least 75% of first story.  First story must be minimum of 15 ft. in height.	Minimum 2 stories, floor area of second story must be at least 75% of first story (buildings more than 750 feet from the transit corridor may be 1 story).
Buildings		Minimum 60% of the first floor facing any sidewalk between 2 and 9 ft in height must be clear windows and doors that allow views of interior space or product display areas. The bottom of any window or product display area used to satisfy the transparency standard must not be more than 3 ft above the adjacent sidewalk.  Buildings at the front setback must have a functional entrance door facing the transit corridor. Entrances at corners are acceptable.	First story must be minimum of 15 ft. in height.  Maximum 360 ft. diagonal.  Minimum 60% of the first floor facing any sidewalk between 2 and 9 ft in height must be clear windows and doors that allow views of interior space or product display areas. The bottom of any window or product display area used to satisfy the transparency standard must not be more than 3 ft above the adjacent sidewalk.  Buildings at the front setback must have a functional entrance door facing the transit corridor. Entrances at corners are acceptable.
	Townhouse/ Apartments	Minimum 2 stories.  Street-facing door and stoops required for Townhouses.	Minimum 3 stories.  Street facing door and stoop required for Townhouses.  Maximum 360 ft. diagonal.
Frontage	Mixed Use Building	Minimum frontage equal to lot width less 30 feet and any side required setback or buffer	Minimum 75% frontage
Building Frontage	Townhouse/ Apartments	Minimum frontage equal to lot width less 30 feet and any side required setback or buffer	Minimum 70% frontage
Site	All Buildings	Buildings must have a public or private sidewalk adjacent to all sides with main entrances.	Buildings must have a public or private sidewalk adjacent to all sides with main entrances.
		When the site is more than 62,500 sq ft, the site must be designed as blocks 250	When the site is more than 62,500 sq ft, the site must be designed as blocks 250

Draft: March 15, 2021

		Lot Width up to 250 ft.	Lot Width 250 ft. and more
		feet on each side or as near as practical given the site shape, with sidewalks, plazas, or drives separating the blocks.	feet on each side or as near as practical given the site shape, with sidewalks, plazas, or drives separating the blocks.
Access and Circulation	Mixed Use Buildings	No more than 1 curb cut for a two-way driveway or 2 curb cuts for a one-way driveway per lot.	No more than 2 curb cuts per Lot.
Acces	Townhouse/ Apartments	No more than 1 curb cut for a two-way driveway or 2 curb cuts for a one-way driveway per lot.	No more than 2 curb cuts per Lot.
Off- Street Parking	All Buildings	No minimum off-street vehicle parking for any land use.  Maximum vehicle parking standards, required bicycle spaces and EV parking spaces as provided in Table 5.19-1 shall	No minimum off-street vehicle parking for any land use.  Maximum vehicle parking standards, required bicycle spaces and EV parking spaces as provided in Table 5.19-1 shall
Parking Lot	All Buildings	apply.  Located in side or rear yard only.  Vehicular use area may not exceed area of building(s) footprint.	apply.  Located in side or rear yard only.  Vehicular use area may not exceed 125% of area of building(s) footprint.

# Section 6. That Section 5.17.4 of Chapter 55 (Unified Development Code) of Title V of the Code of the City of Ann Arbor be amended to read as follows:

[Note: Orientation of table changed from portrait to landscape and most footnotes incorporated into body for clarity and efficiency. Track changes only records new or changed regulations, not orientation change, formatting or moves.]

#### **5.17.4 Mixed Use Zoning Districts**

Dimensional standards for mixed use zoning districts are provided in Table 5:17-4.

Draft: March 15, 2021

#### TABLE 5:17-4: MIXED USE ZONING DISTRICT DIMENSIONS

NOTE: The requirements in this table may be superseded by the standards in Section **Error! Reference source not found.**.

DISTRICT	FLOOR ARE	A AND <b>FAR</b>	OPEN SPACE AND BUILDING COVERAGE		SETBACKS		Неіднт	LOT DIMENSIONS			
	FLOOR AREA	FAR	% LOT AREA	FRONT	SIDE	REAR	FEET AND STORIES	AREA	WIDTH		
o	None	Max: 75%	None	Min: 15 ft. Max: 40 ft. [A]		when abutting herwise 0 ft.	Max 55 ft. and 4 stories when within 300 ft. of abutting R zone, otherwise none.	Min: 6,000 sq. ft.	Min: 50 ft.		
C1	Max: 8,000 sq. ft. per nonresidential use	Max: 100%	None	Min: 10 ft. Max 25 ft. [A]	10000	when abutting herwise 0 ft.	Max 35 ft. and 3 stories	Min: 2,000 sq. ft.	Min: 20 ft.		
C1B	None	Max: 150%	None	Min: 10 ft. Max: 25 ft. [A]	100000A ~ ~	en abutting R erwise 0 ft.	Max 50 ft. and 4 stories	Min: 3,000 sq. ft.	Min: 20 ft.		
C1A	None	Max: 200%	None	None		o minimum of R district	None	None	None		
C1A/R	None	Max: 300%	None	None		o minimum of R district	None	None	None		
С2В	None	Max: 200%	None	Min: 10 ft. Max: 25 ft. [A]		when abutting herwise 0 ft.	Max: 55 ft. and 4 stories	Min: 4,000 sq. ft.	Min: 40 ft.		
C3	None	Max: 200%	None	Min: 10 ft Max: 25 ft. [A]		when abutting herwise 0 ft.	Max: 55 ft. and 4 stories	Min: 6,000 sq. ft.	Min: 60 ft.		
D1	None	Max: Up to 700% with premiums (Section 5.18.6), otherwise 400%	None	See Table 5:17- 7	See Tab	le 5:17-6	Min: 24 ft. and 2 stories [B] Max: See Table 5:17-6	None	None		

Draft: March 15, 2021

#### **TABLE 5:17-4: MIXED USE ZONING DISTRICT DIMENSIONS**

NOTE: The requirements in this table may be superseded by the standards in Section Error! Reference source not found..

DISTRICT	FLOOR ARE	A AND <b>FAR</b>	OPEN SPACE AND BUILDING COVERAGE		SETBACKS		Неіднт	LOT DIMENS	SIONS
	FLOOR AREA	FAR	% LOT AREA	FRONT	SIDE	REAR	FEET AND STORIES	AREA	WIDTH
D2	None	Max: Up to 400% with premiums (Section 5.18.6), otherwise 200%	Open Space Min: 10% Building Coverage Max: 80%	See Table 5:17- 7	See Tab	le 5:17-6	Min: 24 ft. and 2 stories Max: See Table 5:17-6	None	None
<u>T1</u>	See Section 5.16.3.Q	<u>None</u>	None	Mixed Use: Max 10 ft Townhouse/Apt: Max 20 ft		[C] abutting R erwise 0 ft.	Maximum in proximity to R district: Within 80 ft - 40 ft. Between 80-300 ft - 75 ft More than 300 ft - 120 ft	<u>None</u>	<u>None</u>

#### NOTES:

- [A] Maximum front setback applies to new detached Buildings; no maximum front setback for Buildings or additions to Buildings constructed before January 16, 2011. For Lots with more than one Front Lot Line, maximum Required Front Setback shall only apply to one Front Lot Line.
- [B] Minimum height and stories applies to new Buildings; no minimum height or story requirement for buildings constructed before December 26, 2009. The Floor Area of the required second Story must be at least 75% of the Floor Area of the first Story.
- [C] Plus one foot of additional setback for each foot of Building Height above 30 feet.

Draft: March 15, 2021

## Section 7. That Section 5.20.4 of Chapter 55 (Unified Development Code) of Title V of the Code of the City of Ann Arbor be amended to read as follows:

#### 5.20.4 Conflicting Land Use Buffers

- **A.** Conflicting land use buffer shall be provided under the following conditions:
  - 1. A Vehicular Use Area adjacent to a public park or land principally used or zoned for residential purposes.
  - 2. A refuse/recycling container adjacent to a public park or land principally used or zoned for residential purposes.
  - **3.** The portion of a parcel zoned O, RE, ORL, C, <u>TC</u> or M abutting a public park or parcel principally used or zoned for residential purposes.
  - **4.** The portion of a parcel zoned R3 or R4 adjacent to a parcel principally used or zoned for residential purposes.

Section 8. This ordinance shall take effect and be in force on and after ten days from legal publication.

Draft: March 15, 2021