Date: Thursday, April 4, 2024 Time: 6:00 PM – 7:30 PM Location: Zoom Online Meeting Attendees: Public Present: 6 Councilmembers Present: None City Staff Present: Luke Liu (PE), Christopher Cespedes Consultant Staff Present: Kristy Thullen (EIT, Wade Trim), JD Danner (EIT, Wade Trim), Lori Pawlik (PE, PTOE)

### **Meeting Notes**

Questions or comments from attendees were submitted both by computer and phone audio (live) which were paraphrased or through the Zoom Q&A feature. Answers and responses from staff during the meeting are marked with an '**a**'. Clarifications or responses provided after the meeting are denoted as "*Post-Meeting Notes*."

#### Overview

An electronic meeting through Zoom was held to provide a brief overview of the Traffic Calming process, to discuss the Starter Idea specific to Traver Road between John A Woods Drive and Barton Drive as modifications to the Starter Idea. Refer to the Traffic Calming Guidebook available at <u>a2gov.org/TrafficCalming</u> for additional information on the Traffic Calming process. Considering the Starter Idea shared at Meeting #1, community feedback, street conditions, utility locations, and engineering practices, staff will develop a Preliminary Plan for Meeting #2.

### Discussion

- 1. Stop Signs and Parking near Barton Drive: What can be done to mitigate parking and ignorance of stop sign at Barton Drive?
  - **a.** Enforcement can be performed by Community Standards https://www.a2gov.org/departments/police/units/Pages/Community-Standards.aspx.
- 2. Pedestrian safety: Are there any traffic calming measures that can improve pedestrian safety at the Barton Drive intersection?

Post-Meeting Notes: We are reviewing old petitions for the area with City staff and will provide an update at the next meeting. This has been a standing issue petitioned by the neighborhood and the school for some time.

#### Appendix A: Sign-in sheet

- Ross S
- Kat Baskin
- Lester Wyborny
- Amy Wisner
- Everett Armstrong
- Tom Stulberg

#### Appendix B: Meeting #1 Polling Results

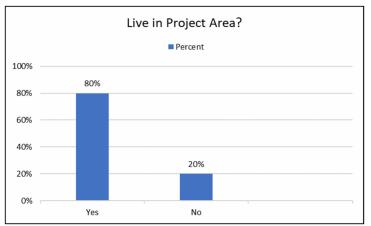
Γ

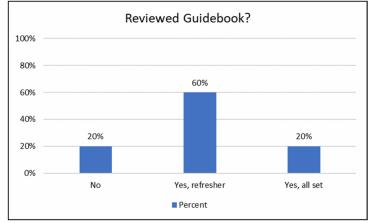
1. Do you live in the designated project area? (Multiple Choice)		
Responses		
	Percent	Count
Yes	80%	4
No	20%	1
Totals	100%	5

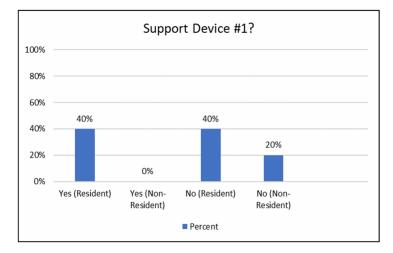
2. Have you reviewed the Traffic Calming Guidebook? (Multiple Choice)		
Responses		
	Percent	Count
No	20%	1
Yes, refresher	60%	3
Yes, all set	20%	1
Totals	100%	5

3. Do you suppor Extension? (M	-	
Responses		
	Percent	Count
Yes (Resident)	40%	2
Vee (Nee Desident)	00/	0

Yes (Resident)	40%	2
Yes (Non-Resident)	0%	0
No (Resident)	40%	2
No (Non-Resident)	20%	1
Totals	80%	5







4. Do you support Device #2, Speed Hump? (Multiple Choice)

Responses		
	Percent	Count
Yes (Resident)	80%	4
Yes (Non-Resident)	20%	1
No (Resident)	0%	0
No (Non-Resident)	0%	0
Totals	100%	5

5. Do you support an additional device,		
at the intersection of Barton Drive and		
Traver Road? (Multiple Choice)		

Responses		
	Percent	Count
Yes (Resident)	80%	4
Yes (Non-Resident)	20%	1
No (Resident)	0%	0
No (Non-Resident)	0%	0
Totals	100%	5

5. Do you support an additional device,
speed hump in project area? (Multiple
Choice)

Responses		
	Percent	Count
Yes (Resident)	80%	4
Yes (Non-Resident)	20%	1
No (Resident)	0%	0
No (Non-Resident)	0%	0
Totals	100%	5

