

## PHASE I ENVIRONMENTAL SITE ASSESSMENT AND NEPA EVALUATION

**MILLER MANOR** 

**727 MILLER AVENUE** 

**ANN ARBOR, MICHIGAN 48103** 

PREPARED FOR:

ANN ARBOR HOUSING DEVELOPMENT CORPORATION
2000 SOUTH INDUSTRIAL PARKWAY
ANN ARBOR, MICHIGAN 48104

PREPARED BY:

ENVIRONMENTAL RESOURCES GROUP, LLC 28003 CENTER OAKS COURT, SUITE 106 WIXOM, MICHIGAN 48393 PHONE NO.: (248) 773-7986

**ERG PROJECT NO.: 9942** 

**APRIL 5, 2023** 

## TABLE OF CONTENTS

1.0	EXEC	CUTIVE SUMMARY	1
	1.1	Summary	1
	1.2	Recognized Environmental Conditions	1
	1.3	Controlled Recognized Environmental Conditions	1
	1.4	Historical Recognized Environmental Conditions	1
	1.5	De Minimis Conditions	1
2.0	INTR	ODUCTION	2
	2.1	Purpose	2
	2.2	Standard Terminology – ASTM Standard E1527-21	2
	2.3	Detailed Scope of Services	3
	2.4	Significant Assumptions	3
	2.5	Limitations and Exceptions	3
	2.6	Deviations	4
	2.7	Special Terms and Conditions	4
	2.8	User Reliance	4
	2.9	Continued Viability	4
3.0	USE	R PROVIDED INFORMATION	6
	3.1	User Questionnaire	6
	3.2	Title Records	6
	3.3	Environmental Liens or Activity and Use Limitations	6
	3.4	Specialized Knowledge	6
	3.5	Valuation Reduction for Environmental Issues	6
	3.6	Commonly Known Information Indicative of a RElease	6
	3.7	Obvious Indications of a Release	7
	3.8	Reasons for Performing Phase I ESA	7
4.0	SITE	DESCRIPTION	8
	4.1	Location and Legal Description	8
	4.2	Size and Shape of the Site	8
	4.3	Site Improvements	8
	4.4	Current Use of Site	9
	4.5	Current Uses of Adjoining and surrounding Properties	9
5.0	PHYS	SICAL SETTING SOURCES	9
	5.1	Topography	10
	5.2	Surface Waters	10
	5.3	Geology and Soils	10
	5.4	Groundwater	10
6.0	HIST	ORICAL USE	11
	6.1	Topographic Maps	11
	6.2	Sanborn Fire Insurance Maps (Sanborn Maps)	12

## TABLE OF CONTENTS

	6.3	Aerial	Photographs	12
	6.4	City Di	rectories	13
	6.5	Munic	ipal Records	13
		6.5.1	Assessing Department	14
		6.5.2	Building Department	14
		6.5.3	Fire Department	14
	6.6	Previo	us Reports	14
	6.7	Land T	itle Records	14
	6.8	Other	Historical Resources	14
	6.9	Histor	ical Use Summary	15
		6.9.1	Site	15
		6.9.2	Surrounding Properties	15
7.0	REGU	JLATOR	Y REVIEW	16
	7.1	Standa	ard Environmental Records Sources	16
		7.1.1	Site Results	16
		7.1.2	Adjoining Properties Results	17
		7.1.3	Surrounding Properties Results	17
		7.1.4	Orphan Properties Summary	17
		7.1.5	Local Health Department	17
		7.1.6	LARA	17
		7.1.7	EGLE	17
8.0	SITE I	RECON	NAISSANCE	18
	8.1	Metho	odology and Limiting Conditions	18
	8.2	Site O	oservations	18
		8.2.1	Floor Drains, Sumps, Oil/Water Separators, Clarifiers and/or Grease Traps	19
		8.2.2	Wastewater including Sanitary Sewage and Storm Water	20
9.0	NON-	-ASTM S	SCOPE CONSIDERATIONS	21
10.0	INTERVIEWS			
	10.1	Intervi	ew with Owner	22
	10.2	2 Interview with Key Site/Property Manager		22
	10.3	Intervi	ews with Occupants	22
	10.4	intervi	ews with Past Owners	22
	10.5	Intervi	ews with Others	22
11.0	VAPC	OR ENCE	ROACHMENT SCREENING	23
12.0	FINDINGS, CONCLUSIONS AND RECOMMENDATIONS			24
	12.1	Recog	nized Environmental Conditions	24
	12.2	Contro	olled Recognized Environmental Conditions	24
	12.3	Histor	ical Recognized Environmental Conditions	24
	12.4	De Mi	nimis Conditions	24

## TABLE OF CONTENTS

	12.5 Data Gaps	24
13.0	DECLARATION OF ENVIRONMENTAL PROFESSIONALS	25
14.0	REFERENCES	26

#### **LIST OF APPENDICES**

Appendix 1	Figures
Appendix 2	Site Photographs
Appendix 3	Historical Research Documentation
Appendix 4	Regulatory Records Documentation
Appendix 5	Supporting Documentation
Appendix 6	Professional Resumes
Appendix 7	NFPA Evaluation

#### 1.0 EXECUTIVE SUMMARY

#### 1.1 SUMMARY

Environmental Resources Group, LLC (ERG) has conducted a Phase I Environmental Site Assessment (ESA) on the property located at 727 Miller Avenue, Ann Arbor, Washtenaw County, Michigan (the subject property, or "Site"). The purpose of this Phase I ESA was to assess existing site conditions and render an opinion as to the identified or potential presence of recognized environmental conditions in connection with the property within the scope and limitations of ASTM International's Standard Practice for Environmental Site Assessments: Phase I Environmental Site Assessment Process E1527-21 and consistent with the United States Environmental Protection Agency (EPA) All Appropriate Inquiry (AAI) Final Rule. Exceptions to or deductions from this scope of work are described in Section 2.0.

The Site is situated in an urban area immediately west of the City of Ann Arbor central business district, characterized by residential properties on main roads and side streets. It is comprised of an approximately 1.314-acre parcel of land improved with an approximately 74,000 square foot (sf), seven-story, free-standing multi-tenant residential apartment building and one-story administrative office wing, with associated asphalt-paved parking lot, concrete-paved walkways, and landscaped areas.

The Site was developed with three residential dwellings from prior to 1902 until the present multi-tenant residential apartment building and south portion of the administrative office wing were constructed in 1971. The north portion of the administrative office wing was originally added as a garage between 1987 and 1992 and converted to office space in 2015. The site building is presently operated as Miller Manor, a 106-unit affordable housing community, and has operated as multi-tenant public housing since construction.

#### 1.2 RECOGNIZED ENVIRONMENTAL CONDITIONS

This assessment has revealed no evidence of recognized environmental conditions (RECs) in connection with the Site and no further investigation is recommended.

#### 1.3 CONTROLLED RECOGNIZED ENVIRONMENTAL CONDITIONS

This assessment has revealed no evidence of controlled RECS (CRECs) in connection with the Site.

#### 1.4 HISTORICAL RECOGNIZED ENVIRONMENTAL CONDITIONS

This assessment has revealed no evidence of historical RECs (HRECs) in connection with the Site.

#### 1.5 DE MINIMIS CONDITIONS

This assessment has revealed no evidence of de minimis conditions in connection with the Site.

#### 2.0 INTRODUCTION

ERG was retained by Ann Arbor Housing Development Corporation, (the "Client" and "User"), to prepare this Phase I ESA in conformance with ASTM International's Standard Practice for Environmental Site Assessments: Phase I Environmental Site Assessment Process E1527-21 on the Site in accordance with our accepted proposal (Proposal No. 9942p) dated March 13, 2023, which incorporates ERG's Standard Terms and Conditions.

#### 2.1 PURPOSE

The ESA was designed to be consistent with the All-Appropriate Inquiries (AAI) regulations of USEPA and ASTM Standard E1527-21 (the Standard) and to provide an objective, professional opinion of environmental risks, if any, associated with the Site through the identification of RECs, to the extent feasible pursuant to the process prescribed in the Standard.

This ESA is intended to permit the User to satisfy one of the requirements to qualify for the innocent landowner, contiguous property owner, or bona fide prospective purchaser limitations on Comprehensive Environmental Response, Compensation, and Liability Act (CERCLA) liability (hereinafter, the "landowner liability protections," or "LLPs"): that is, the practice that constitutes "all appropriate inquiry into the previous ownership and uses of the property consistent with good commercial or customary practice" as defined at 42 U.S.C. §9601(35) (B). It is still the Client or User's (see above) responsibility to perform all other requirements to qualify for LLPs. This Phase I ESA was conducted in compliance with the scope and limitations of the Standard. The purpose of the Standard is to identify RECs in connection with the property and to satisfy one of the requirements to qualify for the innocent landowner, contiguous property owner, or bona fide prospective purchaser limitations on CERCLA liability, i.e., "all appropriate inquiry into the previous ownership and uses of the property consistent with good commercial or customary practice."

#### 2.2 STANDARD TERMINOLOGY - ASTM STANDARD E1527-21

The term *Recognized Environmental Condition* (REC) means (1) the presence of hazardous substances or petroleum products in, on, or at the subject property due to a release to the environment; (2) the likely presence of hazardous substances or petroleum products in, on, or at the subject property due to a release or likely release to the environment; or (3) the presence of hazardous substances or petroleum products in, on, or at the subject property under conditions that pose a material threat of a future release to the environment. A *de minimis condition* is not a recognized environmental condition.

Controlled Recognized Environmental Condition (CREC) is a REC affecting the subject property that has been addressed to the satisfaction of the applicable regulatory authority or authorities with hazardous substances or petroleum products allowed to remain in place subject to implementation of required controls (for example, activity and use limitations or other property use limitations).

Historical Recognized Environmental Condition (HREC) is a previous release of hazardous substances or petroleum products affecting the subject property that has been addressed to the satisfaction of the

applicable regulatory authority or authorities and meeting unrestricted use criteria established by the applicable regulatory authority or authorities without subjecting the subject property to any controls (for example, activity and use limitations or other property use limitations). A historical recognized environmental condition is not a REC.

A *de minimis condition* is condition related to a release that generally does not present a threat to human health or the environment and that generally would not be the subject of an enforcement action if brought to the attention of appropriate governmental agencies. A condition determined to be a de minimis condition is not a REC nor a CREC.

Business Environmental Risk (BER) refers to a risk which can have a material environmental or environmentally driven impact on the business associated with the current or planned use of commercial real estate, not necessarily related to those environmental issues required to be investigated ASTM E1527-21. Consideration of BER issues may involve addressing one or more non-scope considerations. BERs were outside the scope of this assessment and were not addressed.

#### 2.3 DETAILED SCOPE OF SERVICES

This ESA was conducted in accordance with ASTM Standard E1527-21 (the Standard), the AAI Rule 40 CFR Part 312 and any additional requirements of the client. The specific scope of services undertaken was stated as and included the following: a site reconnaissance, review of governmental records and environmental databases, interviews with personnel knowledgeable of site conditions, and review of available historical information on the Site and surrounding properties. The client is advised that federal, state, and local laws may impose environmental assessment obligations beyond the scope of this practice. Client is also notified that there are likely to be other legal obligations regarding hazardous substances or petroleum products discovered on the Subject property that are not addressed in this practice and that may pose risks of civil and/or criminal sanctions for non-compliance.

No additional services were requested to be addressed in this assessment by the Client, and ERG makes no conclusions or warranty as to the presence or absence of any materials or conditions that would require such services.

#### 2.4 SIGNIFICANT ASSUMPTIONS

ERG assumes the information reviewed in this assessment (including government records and environmental databases, prior ESAs, and historical sources) are reliable and accurate. We also assume all interviewees have responded truthfully and to the extent of their knowledge.

#### 2.5 LIMITATIONS AND EXCEPTIONS

The information gathered for this Phase I ESA is limited to information that is publicly available, obtainable within reasonable time and cost constraints, and is practically reviewable. It is also limited to conspicuous visual indicators encountered during the site reconnaissance.

It should not be concluded or assumed that an inquiry was not all appropriate inquiries merely because the inquiry did not identify recognized environmental conditions in connection with a subject property. Environmental site assessments must be evaluated based on the reasonableness of judgments made at the time and under the circumstances in which they were made. Subsequent environmental site assessments should not be considered valid standards to judge the appropriateness of any prior assessment based on hindsight, new information, use of developing technology or analytical techniques, or other factors.

No environmental site assessment can wholly eliminate uncertainty regarding the potential for RECs in connection with the Site. All appropriate inquiry does not mean an exhaustive assessment of a property. There is a point at which the cost of information obtained or the time required to gather it outweighs the usefulness of the information and, in fact, may be a material detriment to the orderly completion of transactions. One of the purposes of the practice is to identify a balance between the competing goals of limiting the costs and time demands inherent in performing an environmental site assessment and the reduction of uncertainty about unknown conditions resulting from additional information. No other warranty, expressed or implied, is made. Specifically, ERG does not and cannot represent that the Site contains no hazardous material, oil, or other latent condition beyond that observed by ERG during the Phase I ESA.

The ESA interpretations are made within the context of these limitations.

#### 2.6 DEVIATIONS

No deviations from the ASTM Practice E1527-21 and 40 CFR Part 312, Standards and Practices for All Appropriate Inquires were made during the preparation of this Phase I ESA Report.

#### 2.7 SPECIAL TERMS AND CONDITIONS

No special terms and conditions were required for this assessment.

#### 2.8 USER RELIANCE

This study and report have been prepared on behalf and for the exclusive use of the User solely for use in an environmental evaluation of the Site. This report and the findings contained herein shall not, in whole or in part, be disseminated or conveyed to any other party, nor be used by any other party in whole or in part, without the prior written consent of ERG.

Any use of the report by others, without the written consent of ERG is not permitted. ERG will not be held responsible for any damages or liability associated with the unauthorized use of this report.

#### 2.9 CONTINUED VIABILITY

In accordance with the Standard, a Phase I ESA is presumed to be viable when it is conducted within 180 days prior to the date of acquisition of the Site. The date of the viability is from the earliest of the following

critical Phase I ESA components: interviews, review of government records, visual inspections, and declaration by environmental professional. The following table provides a continued liability evaluation.

Critical Component	Completion Date
Interviews	March 23, 2023
Review of Government Records	March 15, 2023
Visual Inspections	March 28, 2023
Declaration of Environmental Professional	April 5, 2023

Based on the above evaluation, this Phase I ESA is valid without critical component update through September 11, 2023.

#### 3.0 USER PROVIDED INFORMATION

The Standard lays out the responsibilities of the User to satisfy the AAI into previous ownership of the Site requirement to qualify for the innocent landowner, contiguous property owner, or bona fide prospective purchaser limitations on CERCLA liability, herein after landowner liability protections. These responsibilities are presented in the following sections.

#### 3.1 USER QUESTIONNAIRE

ERG provided a User Questionnaire to Ms. Beth Yaroch of Ann Arbor Housing Development Corporation. Ms. Yaroch answered and returned the questionnaire on March 23, 2023. A copy of the User Questionnaire is included in Appendix 5. She indicated that she was unaware of any environmental concerns associated with the Site.

#### 3.2 TITLE RECORDS

Title record information was not provided to ERG.

#### 3.3 ENVIRONMENTAL LIENS OR ACTIVITY AND USE LIMITATIONS

ASTM E1527-21 requires that the User conduct a title search and/or a judicial records search (where appropriate) for environmental liens and activity and use limitations (AULs) dating back to 1980.

The User did not provide to ERG any recorded land title records or lien records filed under federal, tribal, state, or local law, for review.

ERG reviewed the EGLE Perfected Lien list, provided online. The Site was not identified on the list.

#### 3.4 SPECIALIZED KNOWLEDGE

Ms. Yaroch indicated that she had specialized knowledge that the Site has historically been used for residential housing apartments and single-family homes.

#### 3.5 VALUATION REDUCTION FOR ENVIRONMENTAL ISSUES

The property is not being purchased, so valuation reduction is not applicable for this assessment.

#### 3.6 COMMONLY KNOWN INFORMATION INDICATIVE OF A RELEASE

Ms. Yaroch indicated that she was unaware of commonly known or reasonably ascertainable information about the Site that would help the environmental professional to identify conditions indicative of releases or threatened releases at the Site.

#### 3.7 OBVIOUS INDICATIONS OF A RELEASE

Ms. Yaroch indicated that she was unaware of any obvious indicators that point to the presence or likely presence of releases at the Site.

#### 3.8 REASONS FOR PERFORMING PHASE I ESA

This Phase I ESA was completed to satisfy due diligence and AAI requirements to secure grant funds for Ann Arbor Housing Development Corporation.

#### 4.0 SITE DESCRIPTION

#### 4.1 LOCATION AND LEGAL DESCRIPTION

The Site is located at 727 Miller Avenue, City of Ann Arbor, Washtenaw County, Michigan. The Site is situated at the at the southwest corner of Miller Avenue and Miner Street. The closest major intersection is Miller Avenue and Main Street, located approximately 2,100 feet east-southeast of the Site (see Appendix 1, Location Map).

The Site consists of one parcel identified as Parcel ID No. 09-09-29-215-077. According to the Ann Arbor Assessing Department BS&A website, the Site is currently owned by Ann Arbor Housing Commission, which acquired it from the City of Ann Arbor in September 2014. The Legal Description of the parcel is as follows:

LOTS 36 37 38 ASSESSORS PLAT NO 20

#### 4.2 SIZE AND SHAPE OF THE SITE

The Site is rectangular and approximately 1.314-acres.

#### 4.3 SITE IMPROVEMENTS

The Site is improved with an approximately 74,000 sf, seven-story, slab-on-grade, multi-tenant residential apartment building with an associated asphalt-paved parking lot, concrete-paved sidewalks, and landscaped areas. A one-story administrative office wing extends north from the western side of the building. The site is accessed via two entrance drives from Miller Avenue in the northeast portion.

The public entrance is into a lobby in the southeast corner of the administrative office wing, which is occupied by the Ann Arbor Housing Commission. The first floor of the apartment building is configured with apartments in the south and west portions, and elevator, elevator mechanical room, kitchen, and community room in the central portion. The east portion of the first floor includes mechanical rooms for fire suppression and electrical controls, trash compactor and recycling, and boilers and furnaces.

The Site is served with the following utilities:

Utility	Provider
Water	City of Ann Arbor
Sanitary Sewer	City of Ann Arbor
Storm Sewer	City of Ann Arbor
Electricity	DTE Electric Company
Natural Gas	DTE Gas Company

According to the most recent GLWA *Annual Water Quality Report*, the water supplied to the Site meets Federal and State water quality standards.

Storm water runoff collected by roof drains and catch basins is discharged into the municipal storm water management system.

#### 4.4 CURRENT USE OF SITE

The Site is currently occupied by Miller Manor, an affordable housing community, and administrative offices for the Ann Arbor Housing Commission.

#### 4.5 CURRENT USES OF ADJOINING AND SURROUNDING PROPERTIES

The Site is in an urban area characterized by residential and recreational developments as tabulated below:

Direction	Adjoining Properties	Surrounding Properties
North	Residential	Residential
South	Public Park	Residential
East	Residential	Residential
West	Residential	Residential

None of the current uses of the adjoining and surrounding properties are suspected to represent an environmental concern to the Site.

#### 5.0 PHYSICAL SETTING SOURCES

#### 5.1 TOPOGRAPHY

The northern portion of the Site is essentially level and at the same topographic elevation as the surrounding properties, with a steep downward slope in the southern portion toward West Park. The topography of the surrounding area slopes to the east toward Huron River. According to the USGS *Ann Arbor West*, 7.5-Minute Series topographic quadrangle, the Site elevation is approximately 840 feet above mean sea level. A partial copy of the USGS topographic map reviewed is provided as Figure 1 in Appendix 1.

#### **5.2 SURFACE WATERS**

No surface waters were observed on or adjoining the Site. Based on review of aerial photographs, the closest surface water body is Huron River, which is located approximately 0.75-mile east of the Site.

#### 5.3 GEOLOGY AND SOILS

There are no predominant geological surface features such as rock outcroppings on the Site. The glacial deposits in Washtenaw County are variable in thickness, and based on a nearby well record, are greater than 150 feet thick in the Site vicinity. The glacial deposits in the Site area are mapped as end moraines of medium textured glacial till underlain by Mississippian age Coldwater Shale bedrock.

#### 5.4 GROUNDWATER

Under natural, undisturbed conditions, shallow groundwater flow generally follows the topography of the land surface and on this basis, the topography suggests that groundwater flow across the Site is to the south. However, localized conditions such as utility corridors and variations in soil type and content, can alter flow direction and thus the presumed flow may not coincide with the actual in the Site area. Based on topography and the elevation of Huron River, shallow groundwater in the vicinity of the Site is anticipated to be encountered in perched zones at a depth of approximately 25 feet below ground surface (bgs).

#### 6.0 HISTORICAL USE

The historical uses of the Site have been determined from information obtained from reviews of historical topographic maps, historical Sanborn™ Fire Insurance Maps, historical aerial photographs, historical city directories, municipal records, previous reports, interviews, and other information sources. Copies of the historical documentation reviewed are in Appendix 3.

#### 6.1 TOPOGRAPHIC MAPS

ERG reviewed historical USGS *Ann Arbor West* topographic maps for the Site and surrounding area provided by Environmental Data Resources (EDR) dated 1902, 1904, 1906, 1908, 1965, 1973, 1978, 1983, 2014, 2017, and 2019. This review provided the following information:

Year	Site	Adjoining and Surrounding Properties	
1902	Two residential dwellings	North: Four residential dwellings	
1904		South: Vacant Land	
1906		East: Residential dwelling	
1908		West: Residential dwelling	
1965	Two residential dwellings	North: Shaded urban area with no structures shown South: Vacant Land East: Residential dwelling West: Residential dwelling	
1973	Two residential dwellings and south portion of present building	North: Shaded urban area with no structures shown South: Vacant Land East: Residential dwelling West: Residential dwelling	
1978	Beyond range of map, which ends approximately 5 blocks east of Site	North: Beyond range of map South: Beyond range of map East: Beyond range of map West: Beyond range of map	
1983	Two residential dwellings and south portion of present building	North: Shaded urban area with no structures shown South: Vacant Land East: Residential dwelling West: Residential dwelling	
2014	The current US Topo topographic maps are a graphic representation of The National Map digital data.		
2017	Current US Topo map layers include most of the feature classes of a traditional topographic map.		
2019	However, some features shown on traditional topographic maps, such as pipelines, power lines, and many types of buildings are still absent from US Topo because suitable data are not currently available.		

No issues of environmental concern to the Site were noted on the available topographic maps.

#### 6.2 SANBORN FIRE INSURANCE MAPS (SANBORN MAPS)

ERG reviewed Sanborn Fire Insurance Maps provided by EDR. The findings of this review are summarized below:

Year	Site	Adjoining and Surrounding Properties
1916	The Site is beyond the range of the map, which ends east of the site	North: Beyond range of map South: Beyond range of map East: Beyond range of map West: Beyond range of map
1925 1931 1948	The Site is depicted with the three residential dwellings	North: Four residential dwellings South: Vacant East: Residential dwelling West: Residential dwelling
1972	The Site is depicted with the present apartment building and southern portion of administrative office wing	North: Four residential dwellings South: Vacant East: Residential dwelling West: Residential dwelling

No issues of environmental concern to the Site were noted on the available Sanborn Fire Insurance maps.

#### 6.3 AERIAL PHOTOGRAPHS

ERG reviewed historical aerial photographs provided by EDR and accessed on Google Earth in approximate 5-year intervals from 1937 through 2020. The aerial photographs reviewed are summarized below.

Year	Site	Adjoining and Surrounding Properties
1937 1940	The resolution of the 1937 and 1940 aerial photographs is poor, and does not allow individual features such as structures to be distinguished	North: Poor resolution South: Poor resolution East: Poor resolution West: Poor resolution
1949 1955 1961 1969	Developed with three residential dwellings	North: Developed with four residential dwellings South: Park East: Residential dwelling West: Residential dwelling
1973 1978 1983 1987	Developed with present apartment building, south portion of north wing	North: Developed with four residential dwellings South: Park East: Residential dwelling West: Residential dwelling

Year	Site	Adjoining and Surrounding Properties
1992	Addition to north wing to create present building configuration	North: Developed with four residential dwellings South: Park East: Residential dwelling West: Residential dwelling
1983- 2020	Developed with present building configuration	North: Developed with four residential dwellings South: Park East: Residential dwelling West: Residential dwelling

No issues of environmental concern to the Site were noted on the available topographic maps.

#### 6.4 CITY DIRECTORIES

Historical city directories were provided for the Site and surrounding area by EDR in approximate five-year intervals from 1932 to 2020. ERG reviewed the directories for historical use information for the Site and adjacent properties. Based on this review the Site was first listed as occupied by Theodore Schmidt, Edward Dow, Arthur Warner, Edward Schlander, and Henry Schneider, Concrete Contractor in 1932. The Site was subsequently listed as occupied by Henry Schneider, Concrete Contractor, and multiple residential listings in 1937, and multiple residential listings between 1942 and 1969. The Site was first listed as occupied by Miller Manor and multiple residential listings in 1974, and in subsequent directories by multiple residential listings along with entities including Miller Manor Apartments, Ann Arbor Housing Commission, City of Ann Arbor, Creative Connections, Nutrition Program for Elderly, and Miller Manor Residential Council. None of the historical listed occupants of the Site are considered an environmental concern.

ERG also reviewed city directory listings for the northern, eastern, and western adjacent properties on Miller Avenue.

Adjacent properties were listed with various commercial occupants since 1932. A summary of the listings for each property are tabulated below:

Direction	Adjacent Properties	
North Multiple Residential, Harris Brothers Mason Contractors (1960)		
East	Multiple Residential	
West	Multiple Residential	

The city directories did not identify any occupants of environmental concern at the surrounding properties.

#### 6.5 MUNICIPAL RECORDS

#### 6.5.1 ASSESSING DEPARTMENT

ERG attempted to obtain assessment information from the City of Ann Arbor Assessing Department, but no file information was available. A representative of the City of Ann Arbor Assessing Department indicated since the Site was city owned, no assessing records were maintained. ERG reviewed assessing records obtained on-line from the City of Ann Arbor BS&A website. According to these records the Site consists of one parcel identified as Parcel ID No. No. 09-09-29-215-077. The records list the property as owned by Ann Arbor Housing Commission, which acquired it from the City of Ann Arbor in September 2014. The property is listed as 1.314 acres in area.

No other pertinent historical information was noted in the available records.

#### 6.5.2 BUILDING DEPARTMENT

ERG submitted a FOIA request to the City of Ann Arbor Building Department for information regarding the historical use of the Site. As of the writing of this report, the City of Ann Arbor Building Department has not responded to ERG's request for information. If additional information is obtained which changes the conclusions of this report, the client will be notified.

#### 6.5.3 FIRE DEPARTMENT

ERG submitted a FOIA request to the City of Ann Arbor Fire Department regarding underground storage tanks, aboveground storage tanks, leaks, spills, and any other issues of environmental concern related to the Site. On April 3, 2023, the City of Ann Arbor Fire Department responded that no such records existed.

#### 6.6 PREVIOUS REPORTS

The User provided a copy of the *Phase I Environmental Site Assessment, Miller Manor, 727 Miller Avenue, Ann Arbor, Michigan, 48103*. The July 26, 2013 report was prepared by ERG on behalf of Norstar Development USA, L.P., and found no evidence of RECs

#### 6.7 LAND TITLE RECORDS

Land title records are records of historical ownership, which may include leases, land contracts and AULs on or of the Site recorded in the place where land title records are, by law or custom, recorded for the local jurisdiction in which the Site is located, often such records are kept by a municipal or county recorder or clerk. Such records may be obtained from title companies or directly from the local government agency. A chain of title was not provided to ERG. ERG did not review recorded land title records for the Site due to the sufficient prior use history of the Site obtained through the other standard historical sources.

#### 6.8 OTHER HISTORICAL RESOURCES

No other historical records were reviewed due to the sufficient prior use history of the Site obtained through the other standard historical sources.

#### 6.9 HISTORICAL USE SUMMARY

#### 6.9.1 SITE

The Site was depicted with two residential dwellings in the 1902 topographic map, the earliest historical source reviewed, and appeared similar in the 1904, 1906, and 1908 maps. The Site was depicted with three residential dwellings in the 1925 Sanborn Fire Insurance Map and appeared similar in the 1931 and 1938 maps. The site appeared developed with three residential dwellings in aerial photographs between 1949 and 1969. Municipal records document construction of the residential apartment building and south portion of the administrative office wing in 1969. According to the user, the addition to create the present building configuration was constructed in 1989. City directories document the Site with residential occupants and a concrete contractor between 1932 and 1969, and by multiple residential occupants, Miller Manor, and various entities associated with Miller Manor or the City of Ann Arbor between 1974 and 2020.

No historical uses of environmental concern were identified at the Site.

#### 6.9.2 SURROUNDING PROPERTIES

The northern, eastern, and western adjoining properties were developed with residential dwellings prior to 1902, and (with the exception of a mason contractor in 1960) have been documented with residential occupants by Sanborn Fire Insurance Maps, aerial photographs, and city directory listings between 1925 and 2002. The southern adjoining property was vacant land in the 1902 topographic map and has been depicted as vacant land or West Park in historical sources through 2020.

No historical uses of environmental concern were identified on any of the adjoining properties.

#### 7.0 REGULATORY REVIEW

#### 7.1 STANDARD ENVIRONMENTAL RECORDS SOURCES

ERG ordered a Regulatory Database Report from EDR containing the standard environmental record sources identified in ASTM E1527-21 as well as any additional environmental record source determined to be 1) reasonably ascertainable, 2) sufficiently useful, accurate, and complete and 3) generally obtained, pursuant to local good commercial or customary practice in initial ESAs in the type of commercial real estate transaction involved. A detailed description of the records reviewed and a listing of each of the identified sites are provided in Appendix 4. Accuracy and completeness of record information varies among information sources, including governmental sources. Record information is often inaccurate or incomplete. While ERG cannot warrant the accuracy of the information, it has made a reasonable effort to compensate for mistakes or insufficiencies in the information reviewed that are obvious considering other information of which ERG has actual knowledge. The purpose of the records review is to help identify RECs in connection with the Site. This includes both indications of the storage, use, generation, disposal, or release of hazardous substance at the Site and the potential for contaminants to migrate onto the Site from off-site sources via soil, groundwater, or vapor.

ERG reviewed the database in its entirety to determine if the Site or adjoining and surrounding properties are listed and can be identified as a REC to the Site. In making this determination, ERG uses our best professional judgment, considering factors such as distance from the Site, geology/hydrogeology, local water supply, vapor intrusion potential, and other factors, as well as information provided about a listed site, such as the type contaminants, site status, regulatory action level, etc. A summary of our findings is below, and we discuss only those sites that have been determined to have potential to impact the Site, if any.

#### 7.1.1 SITE RESULTS

The Site was identified in the MI ASBESTOS, RCRA-VSQG, FINDS, ECHO, MI LEAD, and MI WDS EDR environmental database listings. The MI ASBESTOS database lists 15 emergency notifications of removal between April 2018 and September 2022. The Site is listed as a Very Small Quantity Generator of ignitable hazardous waste, with the source listed as "lessors of residential buildings and dwellings". No violations of hazardous waste were listed. The previous 2013 Phase I ESA indicated the listing was attributed to storage of waste materials from maintenance activities for all Ann Arbor Housing Commission properties in a former garage area in the north wing of the site building. The waste materials are now stored at another location and the garage area has been renovated into office space. The FINDS, ECHO, and WDS are associated with the hazardous waste generator status. The MI LEAD database indicated an inspection on an unknown date, with abatement conducted in July 2013. The listing of the Site on the RCRA-VSQG database represents an environmental concern, but based on the limited quantity of generated waste and lack of violations, is not a REC.

7.1.2 ADJOINING PROPERTIES RESULTS

The adjoining properties were not identified in the EDR Radius Map Report in any environmental

databases reviewed.

7.1.3 SURROUNDING PROPERTIES RESULTS

EDR identified 56 listings for the surrounding properties within the target ASTM search distances.

Based on a variety of factors, including the regulatory status and specific database listing on which the site is identified; the topographic position, direction, and distance of the identified site relative to the Site;

local soil conditions in the area; the known or inferred groundwater flow direction in area and surface and

subsurface obstructions and preferential pathways (e.g., buildings, roads, sewers, utility service lines,

rivers, lakes, and ditches) between the identified site and the Site, ERG does not suspect the identified

sites to represent RECs to the Site.

7.1.4 ORPHAN PROPERTIES SUMMARY

Due to poor or inadequate address information, EDR is sometimes unable to map sites, called "orphan"

sites. Three orphan sites were identified in the EDR report. Based on one or more factors identified above,

ERG does not suspect these orphan sites to represent RECs to the Site.

7.1.5 LOCAL HEALTH DEPARTMENT

ERG submitted a FOIA request to the Washtenaw County Health Department – Environmental Health

Division regarding wells, septic systems, and issues of environmental concern related to the Site. As of the

writing of this report, the Washtenaw County Health Department has not responded to ERG's request for information. If additional information is obtained which changes the contents of this report, the client will

be notified.

7.1.6 LARA

The Site was not identified in the Michigan Department of Licensing and Regulatory Affairs, Bureau of Fire

Services, Storage Tank Division (LARA) on-line UST or AST databases.

7.1.7 EGLE

ERG submitted a FOIA request to EGLE to obtain prior environmental reports for the Site. On March 27,

2023 EGLE responded to ERG's request for information stating that no such records exist.

PHASE I ESA APRIL 5, 2023 727 MILLER AVENUE - ANN ARBOR, MICHIGAN ERG PROJECT NO.: 9942

#### 8.0 SITE RECONNAISSANCE

The site reconnaissance was conducted on March 28, 2023 by Mr. Donald Klingler of ERG. Access to the Site was provided by Ms. Beth Yaroch, representing the owner of the Site. Mr. Klingler was accompanied by Ms. Yaroch during the site reconnaissance. The Site reconnaissance included an inspection of the interior and exterior areas of the Site. Adjoining properties were viewed from the Site and/or from public Rights-of-Way. At the time of the reconnaissance, the weather was sunny, and the temperature was 40 °F. Photographs taken during the reconnaissance are included in Appendix 2.

#### 8.1 METHODOLOGY AND LIMITING CONDITIONS

The site reconnaissance consisted of visual and/or physical observations of the Site and improvements, adjoining properties as viewed from the Site boundaries, and the surrounding area based on visual observations made from adjacent public thoroughfares. Building exteriors were observed along the perimeter from the ground, unless described otherwise. Building interiors were observed as they were made safely accessible, unless described otherwise.

There were no limiting conditions encountered while conducting the site reconnaissance.

#### 8.2 SITE OBSERVATIONS

Site observations are summarized below:

Observations	Yes	No
Hazardous Substances and/or Petroleum Products		$\boxtimes$
Storage Tanks		$\boxtimes$
Unidentified Drums and Containers		$\boxtimes$
Hazardous Waste		$\boxtimes$
Potential Polychlorinated Biphenyl (PCB) Containing Equipment	$\boxtimes$	
Interior Stains or Corrosion Other than from Water	$\boxtimes$	$\boxtimes$
Floor Drains, Sumps, Oil/Water Separators, Clarifiers and/or Grease Traps	$\boxtimes$	
Pits, Ponds and/or Lagoons		$\boxtimes$
Stained Soil, Stained Pavement and/or Stressed Vegetation		$\boxtimes$
Odors		$\boxtimes$
Solid Waste	$\boxtimes$	
Non-hazardous Liquid Waste other than Sanitary Sewage or Storm Water		$\boxtimes$
Wastewater Including Sanitary Sewage and Storm Water	$\boxtimes$	

Observations	Yes	No
Liquid Discharges other than Sanitary Sewage or Storm Water		$\boxtimes$
Pools of Liquid Suspected to Represent an Environmental Concern		$\boxtimes$
Fill Materials, Dumping and/or Landfilling		$\boxtimes$
Wells		$\boxtimes$
Septic Systems		$\boxtimes$
Air Emissions	$\boxtimes$	
Other Potential Concerns		$\boxtimes$

#### 8.2.1 POTENTIAL POLYCHLORINATED BIPHENYL (PCB) CONTAINING EQUIPMENT

ERG observed one utility-owned pad-mounted transformer near the northeast corner of the Site building. The transformer was labeled as a non-PCB unit. The transformer was observed to be in good condition with no evidence of leakage.

Based on the age of the building, the apartment building elevator may use PCB-containing hydraulic fluid. ERG inspected the elevator mechanical room, and no evidence of leakage or staining was observed on the elevator mechanical equipment or concrete floor.

#### 8.2.2 INTERIOR STAINS OR CORROSION OTHER THAN FROM WATER

ERG observed staining on the concrete floor in the solid waste storage/compacting room in the northeast portion of the building. The source of the staining is standard household waste and does not represent an environmental concern.

#### 8.2.3 FLOOR DRAINS, SUMPS, OIL/WATER SEPARATORS, CLARIFIERS AND/OR GREASE TRAPS

Standard interior floor drains were observed. The drains tie into the municipal sanitary sewer system. No staining indicative of dumped materials was noted.

#### 8.2.4 SOLID WASTE

Solid waste from the residential units and administrative office operations is collected in a room in the northeast portion of the building pending disposal or recycling. The waste to be disposed is compacted before transport for off-site disposal. Standard interior floor drains were observed. The drains tie into the municipal sanitary sewer system. No staining indicative of dumped materials was noted. Potential sources of contamination, such as waste oil or automobile batteries, were not observed in the vicinity of the compactor. No staining or other issues were noted in or around the compactor.

#### 8.2.5 WASTEWATER INCLUDING SANITARY SEWAGE AND STORM WATER

Sanitary sewage disposal is provided by the City of Ann Arbor. ERG did not observe any sources of wastewater or liquid discharge into the sewer other than sanitary sewage.

Storm water runoff collected by roof drains and catch basins in discharged into the municipal storm water management system.

#### 8.2.6 AIR EMISSIONS

An emergency generator is located on the south side of the building. The generator uses natural gas and does not require an air discharge permit for emissions.

#### 9.0 NON-ASTM SCOPE CONSIDERATIONS

Unless noted below, ERG did not evaluate any other potential environmental conditions (i.e., further areas of possible business/environmental concern and/or liability) that are outside the scope of ASTM Standard Practice E1527-21. Examples of such potential environmental conditions that were beyond the scope of this Phase I ESA include asbestos-containing materials (ACMs), lead-based paint (LBP), radon, microbial growth, lead in drinking water, wetlands, Chinese drywall, cultural and historic resources, ecological resources, endangered species, environmental compliance, health and safety, high-voltage power lines, indoor air quality, industrial hygiene and/or noise pollution.

It is recommended that prior to performing renovation or demolition activities that a comprehensive asbestos survey be conducted to identify the nature and extent of ACMs, if any, at the Site.

ERG further advises users of this document who wish to obtain an evaluation of the Site relative to any of the non-ASTM issues to engage the services of a qualified environmental professional. ERG can provide these services, if requested.

At the request of the client a National Environmental Policy Act (NEPA) Evaluation was completed for the Site and is included in Appendix 7.

#### **10.0 INTERVIEWS**

#### **10.1 INTERVIEW WITH OWNER**

ERG provided an Owner's Questionnaire to Ms. Beth Yaroch, of Ann Arbor Housing Development Corporation, the current property owner. Ms. Yaroch answered and returned the questionnaire on March 23, 2023. A copy of the Owner's Questionnaire is included in Appendix 5.

Ms. Yaroch indicated that she was not aware of any USTs, ASTs, previous environmental assessment reports, or environmental liens on the property. She was not aware of any pending, threatened or past litigation, administrative proceedings relevant to hazardous substances or petroleum products on the property. Ms. Yaroch had no knowledge of notices from government agencies regarding possible violations of environmental laws, or any past or proposed remediation activities at the property associated with contaminated soil or groundwater.

#### 10.2 INTERVIEW WITH KEY SITE/PROPERTY MANAGER

Ms. Yaroch indicated the Site manager is Marilyn Watson-White. Refer to Section 10.1 above.

#### 10.3 INTERVIEWS WITH OCCUPANTS

Ms. Yaroch represents the occupants. Refer to section 10.1 above.

#### **10.4 INTERVIEWS WITH PAST OWNERS**

ERG was unable to locate the past property owners.

#### 10.5 INTERVIEWS WITH OTHERS

No other interviews were conducted.

#### 11.0 VAPOR ENCROACHMENT SCREENING

ERG conducted a "Tier I" (non-intrusive) Vapor Encroachment Screening (VES) on the Subject property in accordance with the ASTM E 2600-15 "Standard Guide for Vapor Encroachment Screening on Property Involved in Real Estate Transactions." The purpose of the Tier I VES is to conduct an initial screen to identify, to the extent feasible, the potential for a vapor encroachment condition (VEC) in connection with the subject property with respect to chemicals of concern that may migrate as vapors into the vadose zone of the Site as a result of contaminated soil and/or groundwater on or near the Site. ERG used the EDR Vapor Encroachment Screening App to evaluate the Site and surrounding properties with respect to VEC risk to the Site.

This VES utilized readily available data sources previously cited to include the type of soils, geology and groundwater characteristics of the subject property area (refer to Section 4.6) as well as known or potentially contaminated sites as identified on Federal, State, tribal and local databases. ERG also utilized previously cited standard historical sources of information to identify potential historical sources of contamination on the subject property and surrounding properties which may be indicative of a VEC. This data collection and analysis was coupled with a site reconnaissance of the Site and surrounding properties.

The Site was identified as a VEC risk based on the hazardous waste generator listing. However, based on quantity of generated waste and violation status, ERG determined the listing was not a REC. None of the adjacent properties, or any other properties were identified as VEC risks.

#### 12.0 FINDINGS, CONCLUSIONS AND RECOMMENDATIONS

ERG has completed a Phase I Environmental Site Assessment in conformance with the scope and limitations of ASTM Practice E1527-21 and 40 CFR Part 312, Standards and Practices for All Appropriate Inquires for 727 Miller Avenue, Ann Arbor, Washtenaw County, Michigan, the Site. Any exceptions to or deletions from this practice are described in Section 2.0 of this report.

#### 12.1 RECOGNIZED ENVIRONMENTAL CONDITIONS

This assessment has revealed no evidence of RECs in connection with the Site and no further investigation is recommended.

#### 12.2 CONTROLLED RECOGNIZED ENVIRONMENTAL CONDITIONS

This assessment has revealed no evidence of CRECs in connection with the Site.

#### 12.3 HISTORICAL RECOGNIZED ENVIRONMENTAL CONDITIONS

This assessment has revealed no evidence of HRECs in connection with the Site.

#### 12.4 DE MINIMIS CONDITIONS

This assessment has revealed no evidence of de minimis conditions in connection with the Site.

#### 12.5 DATA GAPS

A data gap is considered the lack of or inability to obtain information required by ASTM E1527-21, despite good faith efforts by ERG to obtain the information. A data gap in and of itself is not considered significant. The following data gaps were identified during the performance of this Phase I ESA:

- Title information was not provided as a part of this assessment
- Lien information was not provided as a part of this assessment
- FOIA requests were not returned to ERG prior to the writing of this report.

It is ERG's opinion that these data gaps are not significant and do not result in RECs and/or historic RECs with respect to the Site. However, if a FOIA response changes the conclusions of the report, the client will be notified.

#### 13.0 DECLARATION OF ENVIRONMENTAL PROFESSIONALS

We declare that, to the best of our professional knowledge and belief, we meet the definition of an Environmental Professional, as defined in 40 CFR §312.10.

We have the specific qualifications based on education, training, and experience to assess a property of the nature, history, and setting of the Site. We have developed and performed the *all appropriate inquiries* in conformance with the standards and practices set forth in 40 CFR Part 312.

Assessment Prepared By:

Assessment Reviewed By:

Robert T. Rinhubark

Donald A. Klingler

Robert T. Reichenbach

Qualification statements for the ERG personnel responsible for conducting this Phase I ESA are provided in Appendix 6.

#### 14.0 REFERENCES

ASTM Standard E1527-21, Standard Practice for Environmental Site Assessments: Phase I Environmental Site Assessment Process.

EDR Radius Map with GeoCheck®, 727 Miller Avenue, Ann Arbor, MI, March 15, 2023.

EDR Aerial Decade Package, 727 Miller Avenue, Ann Arbor, MI, March 15, 2023.

EDR Certified Sanborn Map® Report, 727 Miller Avenue, Ann Arbor, MI, March 15, 2023.

EDR Historical Topographic Map Report, 727 Miller Avenue, Ann Arbor, MI, March 15, 2023.

EDR City Directory Image Report, 727 Miller Avenue, Ann Arbor, MI, March 17, 2023.

Bedrock Geology Map of Michigan, MDEQ, 1987

USGS Summary of Hydrogeologic Conditions by County for the State of Michigan, 2007

USGS Ann Arbor West 7.5-Minute Series Topographic Quadrangle, 2014

GeoWebFace Map Page (state.mi.us)

Water Well Viewer (state.mi.us)

Web Soil Survey (usda.gov)

**Environmental Mapper (state.mi.us)** 

Michigan PFAS Sites (arcgis.com)

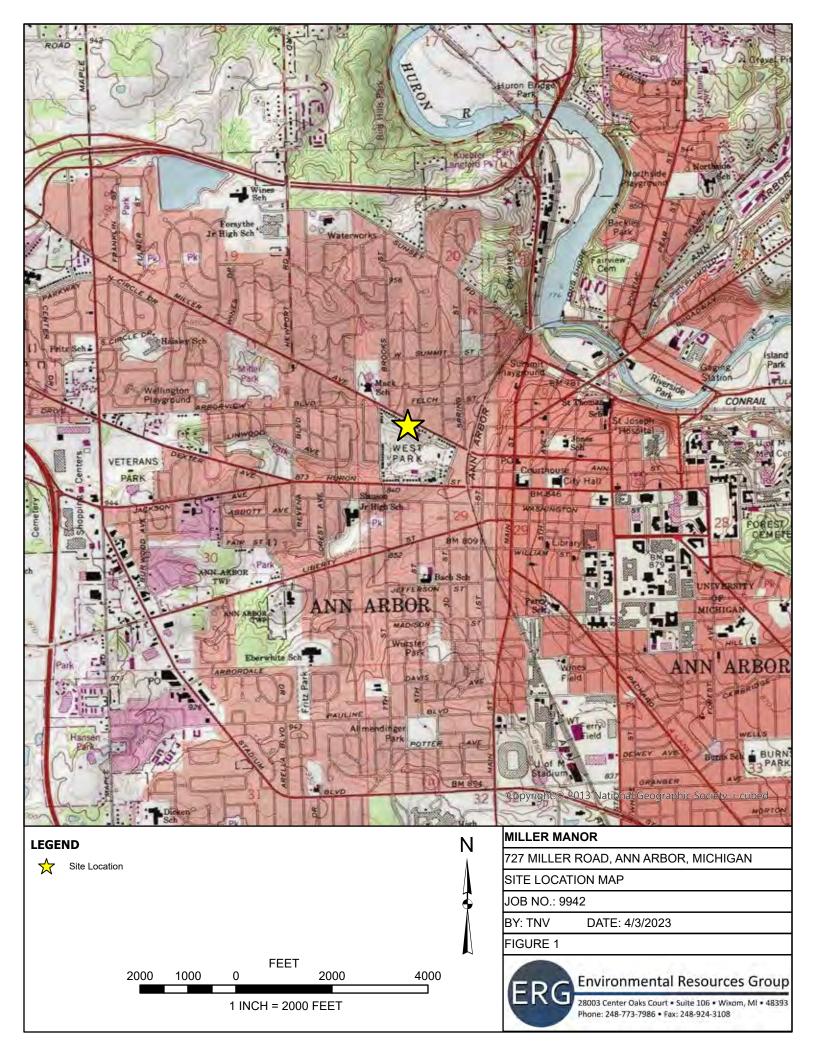
https://www.egle.state.mi.us/RIDE/

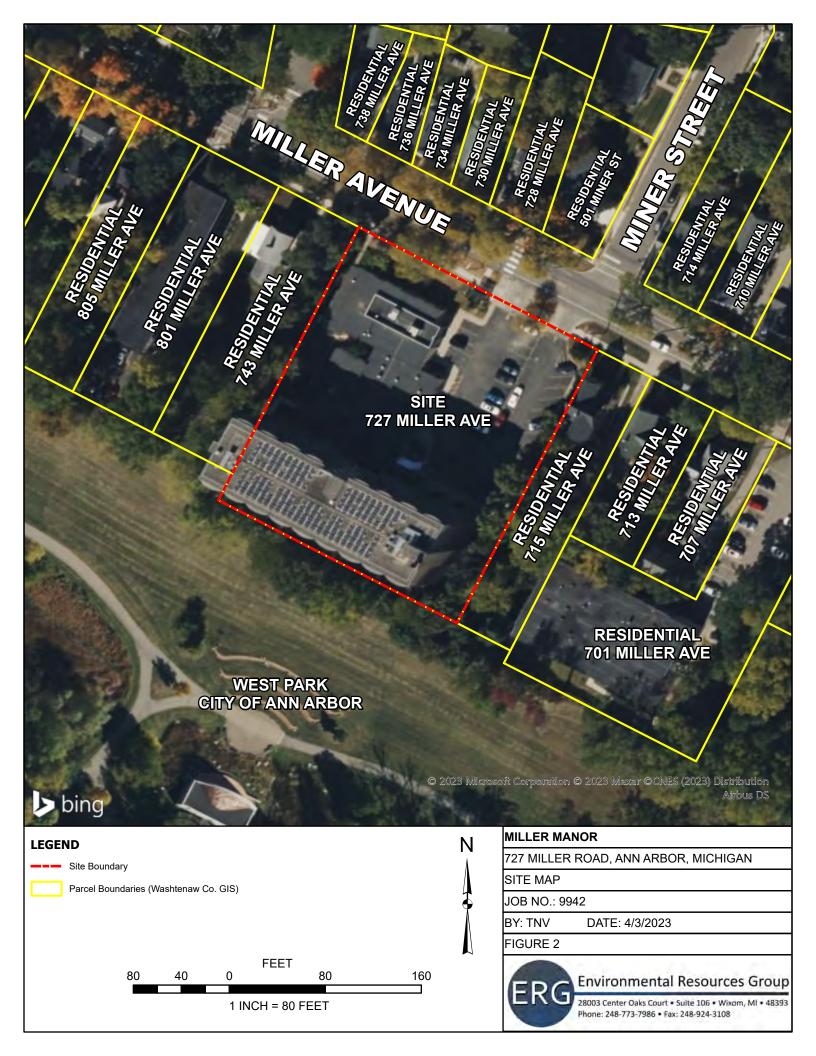
RenewMI: Projects in Progress (arcgis.com)

## **APPENDIX 1**

**FIGURES** 







# APPENDIX 2 SITE PHOTOGRAPHS



Photograph Date: March 28, 2023

Photo taken by: DAK

Site: 727 Miller Avenue, Ann Arbor, MI

ERG Project #: 9842





 View of Site looking southwest from northeast corner



2. View of Site looking southeast from northwest corner



3. View looking west along southern property boundary

Photograph Date: March 28, 2023

Photo taken by: DAK

Site: 727 Miller Avenue, Ann Arbor, MI

ERG Project #: 9842





4. Natural gas emergency generator near southeast corner of apartment building



5. Pad mounted transformer near northeast corner of apartment building



6. View of recycling container in northeast portion of building

Photograph Date: March 28, 2023

Photo taken by: DAK

Site: 727 Miller Avenue, Ann Arbor, MI

ERG Project #: 9842





7. View of trash compactor in northeast portion of apartment building



8. View of electrical controls and fire suppression equipment in northeast portion of apartment building



 View of floor drain in storage room in northeast portion of apartment building Photograph Date: March 28, 2023

Photo taken by: DAK

Site: 727 Miller Avenue, Ann Arbor, MI

ERG Project #: 9842





 View of boiler room in northeast portion of apartment building



11. View of elevator mechanical room in central portion of apartment building



12. View of typical residential apartment living room

Photograph Date: March 28, 2023

Photo taken by: DAK

Site: 727 Miller Avenue, Ann Arbor, MI

ERG Project #: 9842





13. View of typical residential apartment kitchen



14. View of typical residential apartment bathroom



15. View of typical space in administrative office wing

# APPENDIX 3

## HISTORICAL RESEARCH DOCUMENTATION



## **Miller Manor**

727 Miller Road Ann Arbor, MI 48103

Inquiry Number: 7279986.8

March 15, 2023

## The EDR Aerial Photo Decade Package



### **EDR Aerial Photo Decade Package**

03/15/23

Site Name: Client Name:

Miller Manor Environmental Resources Group, Inc.
727 Miller Road 28003 Center Oaks Court Suite 106
Ann Arbor, MI 48103 Wixom, MI 48393-0000

EDR Inquiry # 7279986.8 Contact: Donald A Klingler



Environmental Data Resources, Inc. (EDR) Aerial Photo Decade Package is a screening tool designed to assist environmental professionals in evaluating potential liability on a target property resulting from past activities. EDR's professional researchers provide digitally reproduced historical aerial photographs, and when available, provide one photo per decade.

#### Search Results:

Year	Scale	Details	Source
2020	1"=500'	Flight Year: 2020	USDA/NAIP
2016	1"=500'	Flight Year: 2016	USDA/NAIP
2012	1"=500'	Flight Year: 2012	USDA/NAIP
2009	1"=500'	Flight Year: 2009	USDA/NAIP
2006	1"=500'	Flight Year: 2006	USDA/NAIP
2000	1"=500'	Acquisition Date: January 01, 2000	USGS/DOQQ
1998	1"=500'	Acquisition Date: January 01, 1998	USGS/DOQQ
1993	1"=500'	Flight Date: April 23, 1993	USDA
1992	1"=500'	Acquisition Date: January 01, 1992	USGS/DOQQ
1987	1"=500'	Flight Date: June 05, 1987	USDA
1983	1"=500'	Flight Date: May 10, 1983	USDA
1978	1"=500'	Flight Date: June 28, 1978	USDA
1973	1"=500'	Flight Date: December 01, 1973	USGS
1969	1"=500'	Flight Date: March 19, 1969	USDA
1961	1"=500'	Flight Date: May 10, 1961	DTE
1955	1"=500'	Flight Date: September 06, 1955	USDA
1949	1"=500'	Flight Date: April 29, 1949	DTE
1940	1"=500'	Flight Date: October 09, 1940	USDA
1937	1"=500'	Flight Date: July 05, 1937	USDA

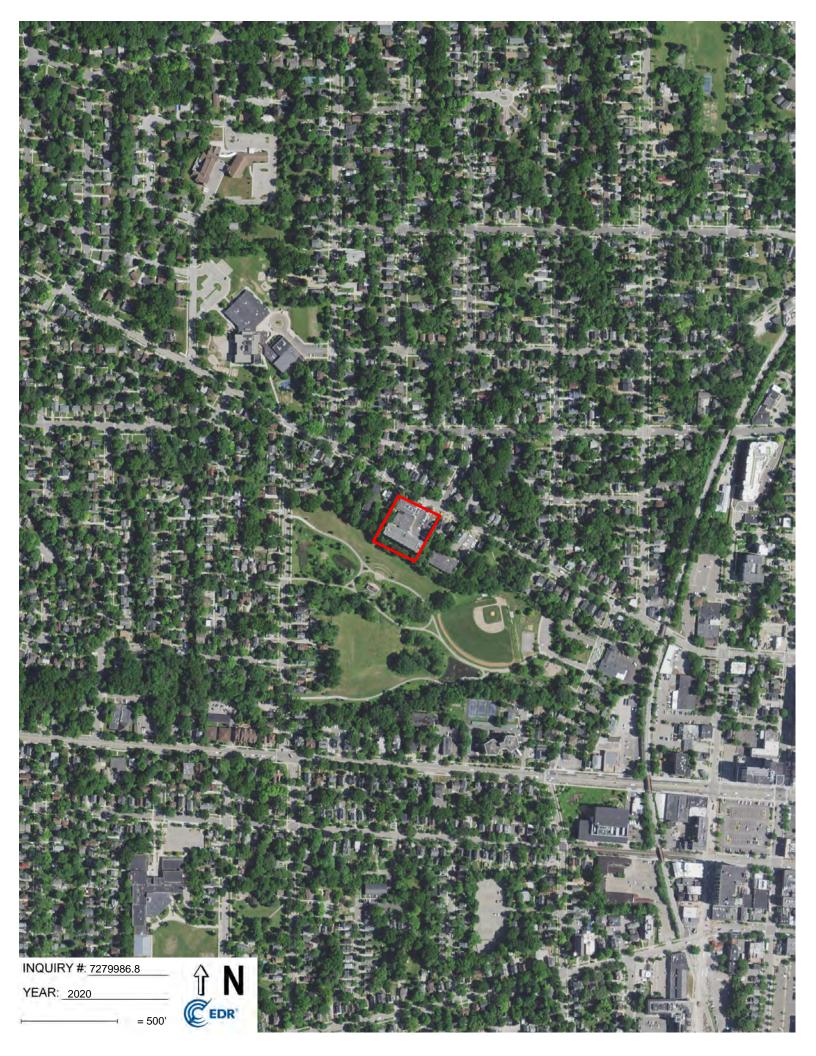
When delivered electronically by EDR, the aerial photo images included with this report are for ONE TIME USE ONLY. Further reproduction of these aerial photo images is prohibited without permission from EDR. For more information contact your EDR Account Executive.

#### **Disclaimer - Copyright and Trademark Notice**

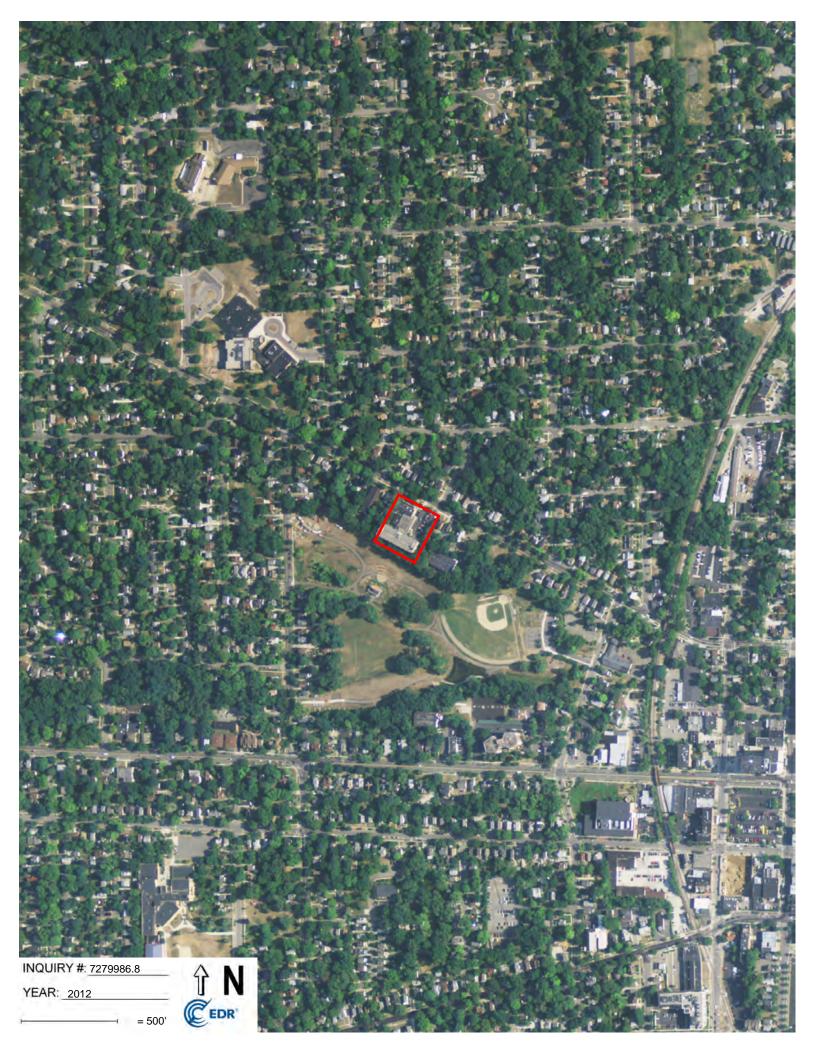
This Report contains certain information obtained from a variety of public and other sources reasonably available to Environmental Data Resources, LLC. It cannot be concluded from this Report that coverage information for the target and surrounding properties does not exist from other sources. This Report is provided on an "AS IS", "AS AVAILABLE" basis. NO WARRANTY EXPRESS OR IMPLIED IS MADE WHATSOEVER IN CONNECTION WITH THIS REPORT. ENVIRONMENTAL DATA RESOURCES, LLC AND ITS SUBSIDIARIES, AFFILIATES AND THIRD PARTY SUPPLIERS DISCLAIM ALL WARRANTIES, OF ANY KIND OR NATURE, EXPRESS OR IMPLIED, ARISING OUT OF OR RELATED TO THIS REPORT OR ANY OF THE DATA AND INFORMATION PROVIDED IN THIS REPORT, INCLUDING WITHOUT LIMITATION, ANY WARRANTIES REGARDING ACCURACY, QUALITY, CORRECTNESS, COMPLETENESS, COMPREHENSIVENESS, SUITABILITY, MERCHANTABILITY, FITNESS FOR A PARTICULAR PURPOSE, TITLE, NON-INFRINGEMENT, MISAPPROPRIATION, OR OTHERWISE. ALL RISK IS ASSUMED BY THE USER. IN NO EVENT SHALL ENVIRONMENTAL DATA RESOURCES, LLC OR ITS SUBSIDIARIES, AFFILIATES OR THIRD PARTY SUPPLIERS BE LIABLE TO ANYONE FOR ANY DIRECT, INCIDENTAL, INDIRECT, SPECIAL, CONSEQUENTIAL OR OTHER DAMAGES OF ANY TYPE OR KIND (INCLUDING BUT NOT LIMITED TO LOSS OF PROFITS, LOSS OF USE, OR LOSS OF DATA), ARISING OUT OF OR IN ANY WAY CONNECTED WITH THIS REPORT OR ANY OF THE DATA AND INFORMATION PROVIDED IN THIS REPORT. Any analyses, estimates, ratings, environmental risk levels, or risk codes provided in this Report are provided for illustrative purposes only, and are not intended to provide, nor should they be interpreted as providing any facts regarding, or prediction or forecast of, any environmental risk for any property. Only an assessment performed by a qualified environmental professional can provide findings, opinions or conclusions regarding the environmental risk or conditions in, on or at any property

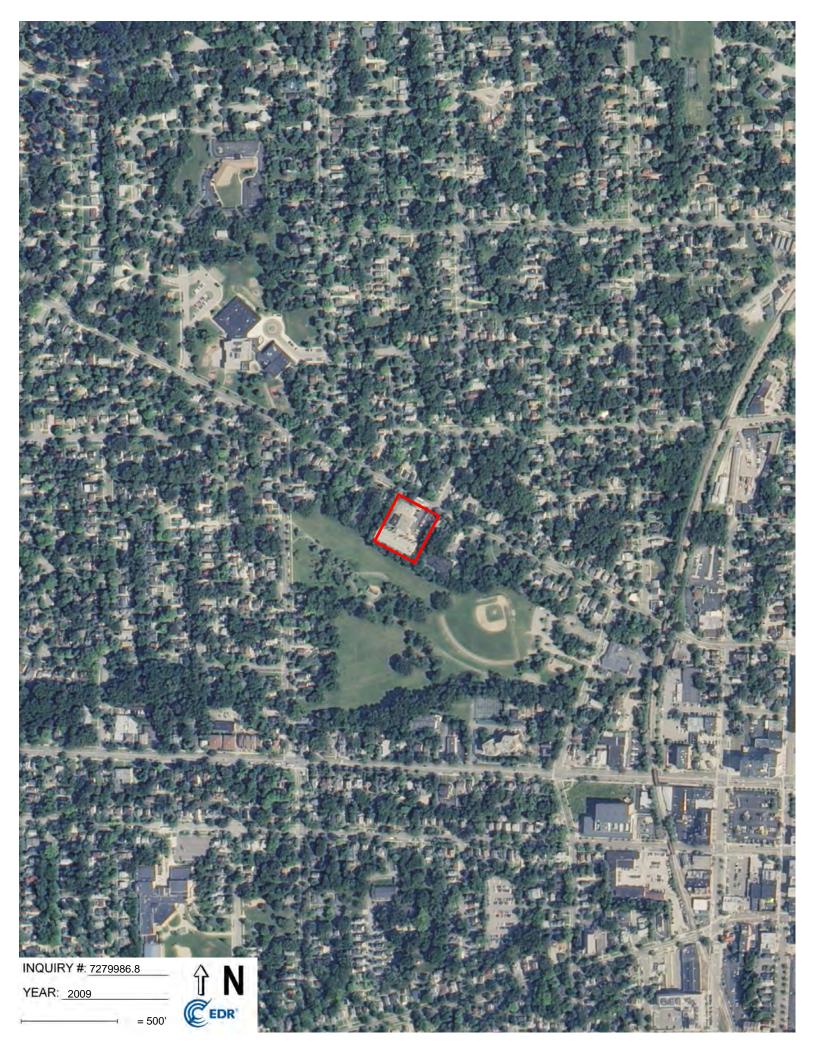
Copyright 2023 by Environmental Data Resources, Inc. All rights reserved. Reproduction in any media or format, in whole or in part, of any report or map of Environmental Data Resources, Inc., or its affiliates, is prohibited without prior written permission.

EDR and its logos (including Sanborn and Sanborn Map) are trademarks of Environmental Data Resources, LLC or its affiliates. All other trademarks used herein are the property of their respective owners.
























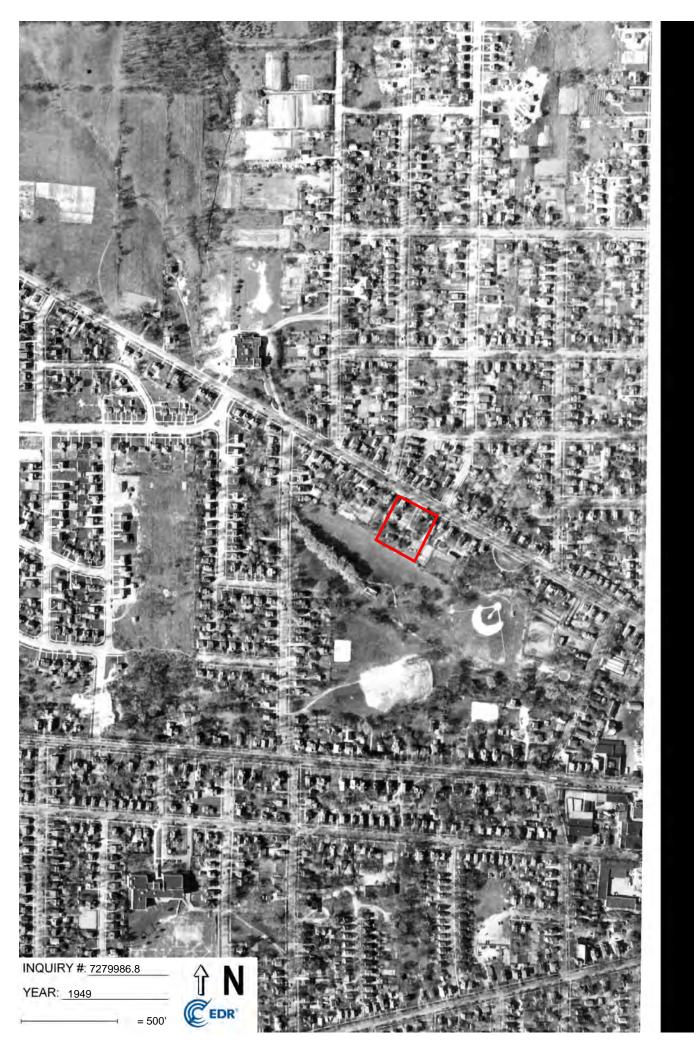


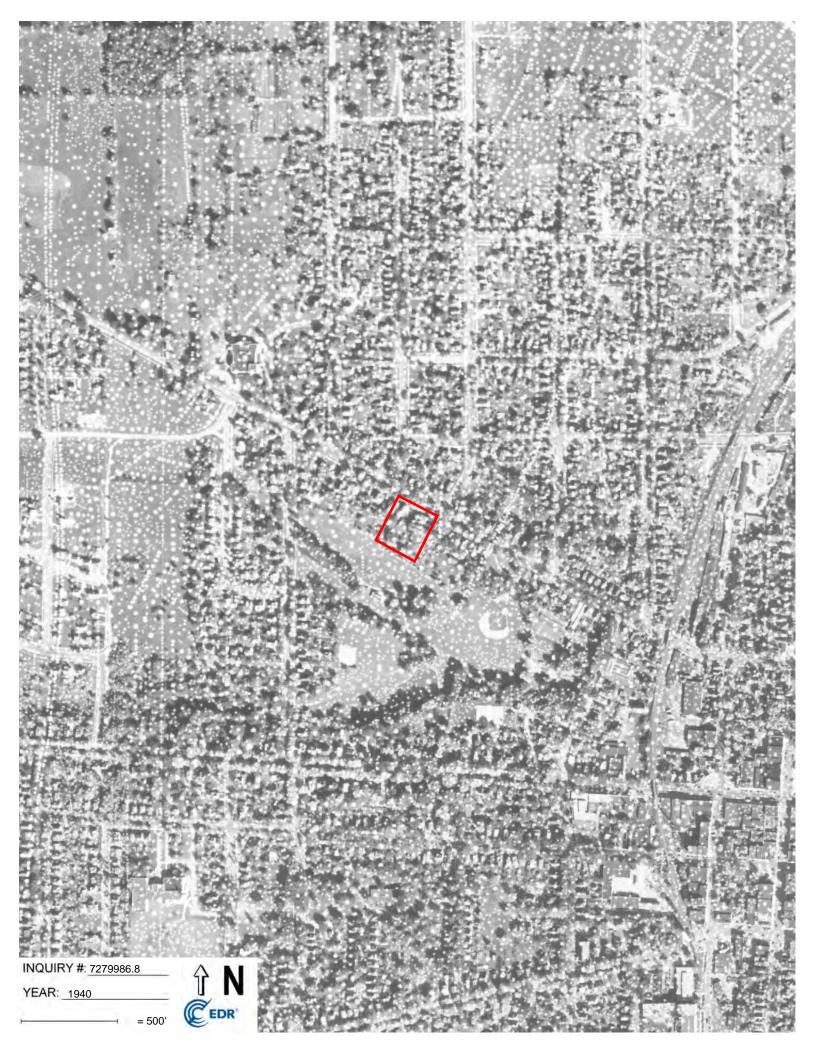














Miller Manor 727 Miller Road Ann Arbor, MI 48103

Inquiry Number: 7279986.5

March 17, 2023

## **The EDR-City Directory Image Report**



#### **TABLE OF CONTENTS**

#### **SECTION**

**Executive Summary** 

**Findings** 

**City Directory Images** 

Thank you for your business.

Please contact EDR at 1-800-352-0050 with any questions or comments.

#### **Disclaimer - Copyright and Trademark Notice**

This Report contains certain information obtained from a variety of public and other sources reasonably available to Environmental Data Resources, LLC. It cannot be concluded from this Report that coverage information for the target and surrounding properties does not exist from other sources. This Report is provided on an "AS IS", "AS AVAILABLE" basis. NO WARRANTY EXPRESS OR IMPLIED IS MADE WHATSOEVER IN CONNECTION WITH THIS REPORT. ENVIRONMENTAL DATA RESOURCES, LLC AND ITS SUBSIDIARIES, AFFILIATES AND THIRD PARTY SUPPLIERS DISCLAIM ALL WARRANTIES, OF ANY KIND OR NATURE, EXPRESS OR IMPLIED, ARISING OUT OF OR RELATED TO THIS REPORT OR ANY OF THE DATA AND INFORMATION PROVIDED IN THIS REPORT, INCLUDING WITHOUT LIMITATION, ANY WARRANTIES REGARDING ACCURACY, QUALITY, CORRECTNESS, COMPLETENESS, COMPREHENSIVENESS, SUITABILITY, MERCHANTABILITY, FITNESS FOR A PARTICULAR PURPOSE, TITLE, NON-INFRINGEMENT, MISAPPROPRIATION, OR OTHERWISE ALL RISK IS ASSUMED BY THE USER. IN NO EVENT SHALL ENVIRONMENTAL DATA RESOURCES, LLC OR ITS SUBSIDIARIES. AFFILIATES OR THIRD PARTY SUPPLIERS BE LIABLE TO ANYONE FOR ANY DIRECT. INCIDENTAL. INDIRECT. SPECIAL. CONSEQUENTIAL OR OTHER DAMAGES OF ANY TYPE OR KIND (INCLUDING BUT NOT LIMITED TO LOSS OF PROFITS, LOSS OF USE, OR LOSS OF DATA), ARISING OUT OF OR IN ANY WAY CONNECTED WITH THIS REPORT OR ANY OF THE DATA AND INFORMATION PROVIDED IN THIS REPORT. Any analyses, estimates, ratings, environmental risk levels, or risk codes provided in this Report are provided for illustrative purposes only, and are not intended to provide, nor should they be interpreted as providing any facts regarding, or prediction or forecast of, any environmental risk for any property. Only an assessment performed by a qualified environmental professional can provide findings, opinions or conclusions regarding the environmental risk or conditions in, on or at any property.

Copyright 2023 by Environmental Data Resources, LLC. All rights reserved. Reproduction in any media or format, in whole or in part, of any report or map of Environmental Data Resources, LLC, or its affiliates, is prohibited without prior written permission.

EDR and its logos (including Sanborn and Sanborn Map) are trademarks of Environmental Data Resources, LLC or its affiliates. All other trademarks used herein are the property of their respective owners.

#### **EXECUTIVE SUMMARY**

#### **DESCRIPTION**

Environmental Data Resources, Inc.'s (EDR) City Directory Report is a screening tool designed to assist environmental professionals in evaluating potential liability on a target property resulting from past activities. EDR's City Directory Report includes a search of available business directory data at approximately five year intervals.

#### **RECORD SOURCES**

The EDR City Directory Report accesses a variety of business directory sources, including Haines, InfoUSA, Polk, Cole, Bresser, and Stewart. Listings marked as EDR Digital Archive access Cole and InfoUSA records. The various directory sources enhance and complement each other to provide a more thorough and accurate report.

EDR is licensed to reproduce certain City Directory works by the copyright holders of those works. The purchaser of this EDR City Directory Report may include it in report(s) delivered to a customer.

#### **RESEARCH SUMMARY**

The following research sources were consulted in the preparation of this report. A check mark indicates where information was identified in the source and provided in this report.

<u>Year</u>	Target Street	Cross Street	<u>Source</u>
2020	$\overline{\checkmark}$		EDR Digital Archive
2017	$\overline{\checkmark}$		Cole Information
2014	$\overline{\checkmark}$		Cole Information
2010	$\overline{\square}$		Cole Information
2005	$\overline{\square}$		Cole Information
2000	$\overline{\square}$		Cole Information
1995	$\overline{\square}$		Cole Information
1992	$\overline{\checkmark}$		Cole Information
1988			Polk's City Directory
1984			Polk's City Directory
1979	$\overline{\square}$		Polk's City Directory
1974	$\overline{\square}$		Polk's City Directory
1969	$\overline{\square}$		Polk's City Directory
1964	$\overline{\checkmark}$		Polk's City Directory
1960	$\overline{\square}$		Polk's City Directory
1955	$\overline{\square}$		Polk's City Directory
1951	$\overline{\square}$		Polk's City Directory
1947	$\overline{\square}$		Polk's City Directory
1942	$\overline{\square}$		Polk's City Directory
1937			Polk's City Directory
1932	$\overline{\checkmark}$		Polk's City Directory

## **EXECUTIVE SUMMARY**

#### **RESEARCH SUMMARY**

The following research sources were consulted in the preparation of this report. A check mark indicates where information was identified in the source and provided in this report.

Year Target Street Cross Street Source

## **FINDINGS**

### TARGET PROPERTY STREET

727 Miller Road Ann Arbor, MI 48103

<u>Year</u>	<u>CD Image</u>	<u>Source</u>			
MILLERAVE					
2020	pg A2	EDR Digital Archive			
2017	pg A8	Cole Information			
2014	pg A11	Cole Information			
2010	pg A15	Cole Information			
2005	pg A19	Cole Information			
2000	pg A23	Cole Information			
1995	pg A26	Cole Information			
1992	pg A30	Cole Information			
1988	pg A32	Polk's City Directory			
1988	pg A33	Polk's City Directory			
1984	pg A34	Polk's City Directory			
1984	pg A35	Polk's City Directory			
1979	pg A36	Polk's City Directory			
1974	pg A37	Polk's City Directory			
1974	pg A38	Polk's City Directory			
1969	pg A39	Polk's City Directory			
1969	pg A40	Polk's City Directory			
1964	pg A41	Polk's City Directory			
1964	pg A42	Polk's City Directory			
1960	pg A43	Polk's City Directory			
1955	pg A44	Polk's City Directory			
1951	pg A45	Polk's City Directory			
1951	pg A46	Polk's City Directory			
1947	pg A47	Polk's City Directory			
1942	pg A48	Polk's City Directory			
1937	pg A49	Polk's City Directory			
1932	pg A50	Polk's City Directory			

7279986-5 Page 3

## **FINDINGS**

### **CROSS STREETS**

No Cross Streets Identified

7279986-5 Page 4



Target Street Cross Street Source

→ EDR Digital Archive

## MILLER AVE 2020

	WIIZZZI / WZ	2020
616	Kameshwari Pothukuchi	
	Richard Wallace	
622	Harry Todd	
	Jennifer Echols	
	Tod Kabza	
627	Christopher Moriarty	
	Kathleen Moriarty	
	Mary Fessler	
	Michael Moriarty	
628	Emily Zick	
	Jessica Rice	
	Stephanie Quarles	
630	Matthew McMenamin	
700	Jessica Gronemeyer	
	Robert Gronemeyer	
701	Angelo Weems	
	Carl Boyd	
	Chantel Bolen	
	Charlotte Bowins	
	Christina Marudas	
	Christopher Schantz	
	Cierra Goree	
	Cynthia Nelson	
	Delano Williams	
	Donald Pittman	
	Dorothy Bicy	
	Ed Bostic	
	Ethel Miles	
	Glenn Bradley	
	James Howard	
	Jennifer Torre	
	Kono Staple	
	Krystle Schmitt	
	Lawrence Holish	
	Lawson Bright	
	Ledia Campbell	
	Lisa Clemons	
	Lisa Coleman	
	Lisa Gibbons	
	Lynnette Bradley	
	Madeleine Borthwick	
	Mary-Anna Leigh	
	Maryann Gabany	
	Maurice Burgens	
	Michelle Nelson	
	Michelle Olin	
	Michelle Schemens	
	Morgan Ostrander	
	Nakenja Davis	
	Peter Summers	

<u>Target Street</u> <u>Cross Street</u> <u>Source</u>

✓ - EDR Digital Archive

MILLER AVE 2020 (Cont'd)

701 Renee Rotrock Robert Braxton Romone Cherry Scott Coulston Shamise Jones Shana Osterhout Shaquanna Mayfield Spencer Bostic Stacy Truhn Susan Hovatter Tamika Garza Tonya Pryor Wilfred Johnson Yangchu Higgins 706 Benjamin Johnson Catherine Jarvis Faeqa Alsadeqi Heather Phillips **HEATHER'S PLACE Ruth Phillips** 707 Julie Larsen William Kueser 710 Andrea Goldner **Graham Saathoff Hugh Crosmun** Katherine Oshman Katie Frenchie Matthew Jogan Melanie Crosmun 713 Acacia Shanklin Cynthia Olivas Linda Johnson Steven Gutterman William Schemens 714 **David Lawrence-Lupton** Dianne Hannemann Eduardo Gomez **Emma Garrett Heather Devries** James Lupton Katherine Postelli 715 **Evelynn Henry** Kara Conroy Lorraine Welker Steven Gutterman 727 Adrienne Conner Alan Edmonds Alisha Drain Alma Fisher Alonzo Schnaidt

<u>Target Street</u> <u>Cross Street</u> <u>Source</u>

✓ - EDR Digital Archive

MILLER AVE 2020 (Cont'd)

727 Amelia Barhitte

Anacin Jones

ANN ARBOR HOUSING COMMISSION

Anthony Murphy

**Antonial Walton** 

Aulam Khodadoust

Barbara Marena

Bennie Horne

Brenda Yepiz

Brita Hicks

Charles Francisco

Cheryl Carson

**Christine Maurer** 

Dajohn Womack

**Dalonte Armstrong** 

Dave Clair

Dean Baldwin

Deborah Gibson

Dima Askoul

Douglas Bidwell

Earl Gibbons

**Eddie Jones** 

**Ernie Rogers** 

**Gabriel Troy** 

Glynnis Leeth

**Gregory Shafer** 

Helen Birdsong

Ian Ellis

Jack West

James Douglas

James Jennings

Jennifer Navarro

Jeremiah Bizonet

John Berry

Johnie Boyd

Joshua Keatley

Joyce Roberts

Julia Torres

Karen Wanza

Kelly France

Kevin Bingham

Kiyah Holman

Kristina Fronrath

Larisa Henson

Larisa Sorokina

Leonard Donahoo

Marcia Perry

Marilyn Littlepage

Mark McCallum

Martin Strange

<u>Target Street</u> <u>Cross Street</u> <u>Source</u>

✓ - EDR Digital Archive

MILLER AVE 2020 (Cont'd)

727 Mary Doyle Matilda Booth Matthew Vanauker Michael Buckner Michael Hotchkiss Michael Wolowitz Nodar Chikvaidze Patricia McClary Patrick Doyle Paul Arrington Paul Jones Paul Kazarinoff Peggy Ballard Peter Anderson Priscilla Fisher Raisa Parmentier Rasheeda Pieske Ricky Hill Robert Brown Robin Hesson Russell Fisher Sandra McAfee Sandra Thomas Sean Donnelly Seth Zintel Sherron Pierce Simon Phillips Sonya Angevine Soundra Hughley Steven Woods Tahan Harris Teri Bostic Tonia Anderson Vernard Randle Victor Mumford Virginia Patterson Zehua Zhu 728 E Boutros Mohib Boutros 730 Cedric York Kathleen York Lauren York Vincent York VINCENT YORK'S JAZZISTRY 734 Anna Epperson 738 Helen Harding Kyle Rhodes 743 **Christine Beiras** Matthew Lichty Melissa Burkholder

Target Street Cross Street Source

→ EDR Digital Archive

MILLER AVE 2020 (Cont'd)

			 (oon a)
743	Samantha Gibbes		
801	Alberto Morales-Suare	Z	
	Amanda Kemble		
	Amanda Weck		
	Andrew Wood		
	Anna Faris		
	Arlene Pereira		
	Ashley Grebe		
	David Gottschling		
	Debra Siegel		
	Dennis Cauchon		
	Hanaa Ziad		
	Harvey Venier		
	Jaclyn Martin		
	Janet Binder		
	Jennifer Butler		
	Jonathan Seid		
	Joseph Sakshaug		
	Joshua Fishman		
	Kevin McGowan		
	Kristen Gottschling		
	Lark Ryan		
	Laurie Nicholson		
	Maren Klawiter		
	Marlena Duda		
	Nathaniel Frazier		
	Paul Mayer		
	Regina Bures		
	Samantha Bares		
	Sarah Grogan		
	Shannon Hastings		
	Spenser Robinson		
	Stephen Crall		
	Tegan Gifford		
	Timothy Everett		
	Valerie Mungia		
	Wesam el-Shaarawi		
805	Luke Rondel		
806	Anthony Catchot		
	Erin McCargar		
	Gary Wonders		
	Kathryn Antle		
809	Jeff Lamb		
	Nancy Silverrod		
810	James Arnott		
	Melanie Develyn		
	Theresa Benedetti		
812	Adrian Kim		
	Daniel Vukelich		
813	Vikki Enos		

Target Street Cross Street Source

→ EDR Digital Archive

MILLER AVE 2020 (Cont'd)

816	Mary McNamara
819	Jon Gustafson
	Melissa McGowan
	Nancy Gustafson
825	Barbra Smalley
	Elizabeth Smalley
	Mark Smalley
829	Jessica Carter
	Sajid Satti
833	Emily Hiber
	Jonathan Hill
	Kathleen Wang
	Lorena Lazo-de-la-Vega
	Michael Borsellino
	Padric Combest
837	Aileen Copenhaver
	B McNicholas
	Gina Monteiro
	Katherine Kawamura
	Matthew Pizzuto
	Thomas McNicholas
902	Lawrence Rozenfeld
	Lora Wingate
	Tomasz Baumiller

		*
506	TSELIOS, NICK	
507	LOUNSBURY, BENJAMIN	
508	OZONE HOUSE MILLER HOUSE	
	TOWNSEND, BRIANNA J	
510	YORK, JEREMY J	
511	EDWARDS, MATTHEW M	
	MANZANITAS	
514	DOPPELT, CHARLES I	
518	WHEALEY, RICHARD W	
522	KILE, GAIA L	
523	SAFERSTEIN, DAN B	
525	ANDERSON, CHARLES R	
020	MCANDREW, LAURA S	
530	JANSSEN, JENNIFER R	
601	BRIEGEL, JOHN J	
001	DEPEE, CHRISTIAN	
	KUSNETZKY, LARA R	
	POTEET, ELLEN	
604	LUCKEY, LALITE	
004	SHAWN, BILL R	
605	KURAS, JEFFREY S	
606	HACKNEY, ANTIONE D	
609	ROMINSKI, CRAIG L	
616	WALLACE, RICHARD R	
620	DANDELES, GREGORY M	
622	TODD, HARRY E	
627	MORIARTY, MICHAEL J	
628	HARRIS, MUHAMMAD	
700	GRONEMEYER, ROBERT M	
700 701	ADAMS, TOIYA L	
701	AVALON HOUSING	
	BICY, DOROTHY L	
	BOSTIC, ED F	
	CICILLINI, ELIZABETH	
	CLEMONS, LISA	
	COLEMAN, LISA M	
	DAVIS, NAKENJA A	
	GARCIA, DENERA	
	GOLDSTON, MARILYN	
	HOWARD, JAMES MOOMEY, HEATHER A	
	MOON, MATTHEW J	
	OLIN, MICHELLE L	
706	TORRE, JENNIFER A PHILLIPS, STEVE	
707	DAUGHERTY, SETH	
710	LARSEN, WILLIAM J JONES, DINAH L	
710 713	ADAIR, CASSIUS C	
113	DAVIS, KATHERINE E	
	DAVIO, IVATTIENINE E	

MILLER AVE 2017 (Cont'd)

713 HALL, MATTHEW S JOHNSON, TRACY L SHANKLIN, ACACIA M 714 ESCOTT, AMY E LAWRENCE, KATHRYN L 715 LOPEZ, VELMA K 727 ANDERSON, PETER B ARRINGTON, PAUL K BEHRENDT, CRYSTAL BERRY, JOHN A BIDWELL, DOUGLAS B BIRDSONG, HELEN A BIZONET, JEREMIAH L BLACK, ROBERT L BOSTIC, THOMAS L BRUNETTE, JAMIE A CLARK, CAROL L CRAWFORD, COE I DONAHOO, LEONARD C DONNELLY, SEAN G DUKE, LESLIE K ESPINOZA, JULIA A FISHER, ALMA E FISHER, PRISCILLA R FRENCH, MARTHA J FRONRATH, KRISTINA A GREEN, DIMA **GULLEY, HATHAWAY** HALL, ANDREW M HAMED, KAREN A HAMED, OMER HENSON, LEONARD E HILL, BRANDY L HILL, RICKY R HOLMAN, KIYAH A HORNE, BENNIE A HUGHLEY, SOUNDRA KEATLEY, JOSHUA J LEININGER, SUZETTE A LEWIS, MICHELLE L MATTEWS, JERRY MCCALLUM, MARK D MCCLARY, PATTY L MITCHELL, BARBARA J MUMFORD, VICTOR L PAPPANASTOS, JOHN PARSLOW, JAN PRATHER, DOUGLAS R RANDLE, VERNARD ROBERTS, JOYCE L

MILLER AVE 2017 (Cont'd)

727	SCHNAIDT, ALONZO J SHAFER, GREG G SOROKINA, LARISA STEPHENS, ANTHONY P STRANGE, MARTIN D SWANIGAN, RUSS WANZA, KAREN P WEST, JACK J WOLOWITZ, MICHAEL H
	YEPIZ, BRENDA L
	YODER, MICHELLE
728	BOUTROS, MOHIB E
730	YORK, VINCENT L
801	DUDA, MARLENA
	GREVE, PATRICIA E
	LEE, JAMY
	WAGNER, BEN
805	MCGRAW, ROBERT J
806	MORTON, SHANNON P
	ORLANDO, CARMELO
813	ENOS, JAY B
816	ODONNELL, BARBARA E
819	GUSTAFSON, JON R
825	SMALLEY, ELIZABETH A
829	SAMSON, KARIS A
833	COMBEST, PADRIC
837	EZEKIEL, ELAINE P
	KAWAMURA, JOHN
907	WILSON, KEVIN R
911	LAWRENCHUK, MICHAEL W

506	TSELIOS, NICK
507	DATAR, MAKARAND
508	OZONE HOUSE MILLER HOUSE
	SIMPSON, LAMEN
510	CLARK, FRANCIS
	MEYERS, KORTNI
511	MANZANITAS
	OCCUPANT UNKNOWN,
514	OCCUPANT UNKNOWN,
518	SCHWARTZ, RUSSELL H
	WHEALEY, RICHARD W
522	MIKLETHUN, KLDE
525	ANDERSON, CHARLES R
	MCANDREW, LAURA S
530	ZEMAN, DAVID
601	BRIEGEL, JOHN J
	JACOB, PAUL W
604	LYNN, LAUREN
	MCDOWELL, ERIC
605	KURAS, JEFFREY S
606	HACKNEY, ANTIONE D
609	ROMINSKI, CRAIG L
616	WALLACE, RICHARD R
620	OCCUPANT UNKNOWN,
622	TODD, HARRY E
627	MORIARTY, MICHAEL K
630	OCCUPANT UNKNOWN,
700	OCCUPANT UNKNOWN,
701	ADAMS, TOIYA L
	AVALON HOUSING
	BORTHWICK, MADELEINE L
	BOSTIC, ED F
	BOYD, CARL
	BRADLEY, WALTER
	BRIGHT, LAWSON
	CICILLINI, ELIZABETH
	GOLDSTON, MARILYN
	HUMPHREY, IDELLA V
	JOHNSON, WILFRED
	MOON, MACK
	MOON, MATTHEW J
	PAYNE, CARRISSA L
	SHANLEY, THOMAS
	STAMEY, DONNA
	TABORN, E
	TORRE, JENNIFER A
700	WELDON, TAMIKA
706 707	PHILLIPS, STEVE
707	GREIG, ADRIANE
710	CATO, KRISTEN S

MILLER AVE 2014 (Cont'd)

710 FRENCH, KATIE L JOGAN, MATTHEW M 713 JOHNSON, LINDA M SPOLUM, DANA P 714 ESCOTT, AMY E LAWRENCE, KATHRYN L LUPTON, JAMES H 726 MILLER, CHARLIE 727 AARON, ILENE T BAKER, JOHN G BANK, TERRY A BERRY, JOHN A BIDWELL, DOUGLAS B BINGHAM, KEVIN S BIZONET, JEREMIAH L BROWDER-CONNE, CRYSTAL B BRUNETTE, JAMIE A CLARK, CAROL L DANIELS, DARYL A DONNELLY, SEAN G DUKE, LESLIE K EDMONDS, AL J ESPINOSA, JULIA EVON, KIMBERLY D EZON, KIMBERLY FISHER, RUSSELL R GARSTECKI, THOMAS J GIBSON, DEBORAH A GILMORE, SHEILA R GREEN, DIMA GUIDAS, DAVID **GULLEY, HATHAWAY** HALL, ANDREW M HAMED, KAREN A HAYES, GWENYTH M HENSON, LEONARD E HICKS, ROSE M HILL, RICKY R HOLMAN, KIYAH A HORNE, BENNIE A HUNTER, BARBARA J LASWELL, SHIRLEY A LEE, JAMES A LEWIS, MICHELLE LITTLEPAGE, MARILYN K MANNEY, JOSEPH M MATTEWS, JERRY MIDDLETON, ANGELA M MITCHELL, BARBARA J

MUMFORD, VICTOR L

# MILLER AVE 2014 (Cont'd)

	· ,
707	MANAPPO JEMNIJEED V
727	NAVARRO, JENNIFER V
	ODGERS, TRACEY L
	PAPPANASTOS, JOHN
	PATTERSON, V
	PIESKE, JAMES M
	PRATHER, DOUGLAS R
	RANDLE, VERNARD
	ROBERTS, JOYCE L
	ROOKS, DEVERICK
	SCHNAIDT, ALONZO J
	SCHUMAIER, RICHARD
	SHAFER, GREG G
	STANGER, JOHN R
	STRANGE, MARTIN D
	SWANIGAN, RUFUS T
	THOMAS, SANDRA
	VINSON, KRISTINA L
	WALKER, GEORGIA Y
	WANZA, KAREN P
	WEST, JACK J
	WILSON, M
	YEPIZ, BRENDA L
728	OCCUPANT UNKNOWN,
730	YORK, VINCENT L
734	EPPERSON, ANNA M
	WOLF, DANIEL S
738	RHODES, KYLE R
743	WALKER, ROBERT
801	BOYD, ASHLEY N
	DAVIS, KWAYERA A
	ELSHAARAWI, WESAM
	GREANIA, ANGELA A
	GREVE, PATRICIA E
	KWON, YOUNG
	MULLINS, MEGAN
	RICHARD, EMILY
	RIEDER, KATHERINE A
	SLOBODA, ANDREW
	SUTTER, SARAH C
805	LUSSENDEN, KEN V
806	DOUGLASS, STEPHANIE
809	LAU-LAMB, ULRIKE L
810	LONG, KIMBERLY A
812	CARLSON, ROBERT J
813	ENOS, JAY B
816	ODONNELL, BARBARA E
819	GUSTAFSON, JON R
825	SMALLEY, ELIZABETH A
829	WALLACE, DAVID C
833	OCCUPANT UNKNOWN,
550	

MILLER AVE 2014 (Cont'd)

	WILLER AVE	2014	(Contra)	
837	ANDREWS, KATHERINE			
	WOODLEY, ALICE			
902	OCCUPANT UNKNOWN,			
905	LUSSENDEN, RYAN			
907	WILSON, KEVIN R			
908	OCCUPANT UNKNOWN,			
911	LAWRENCHUK, MALLORY C			

	WILLENAVE	2010
503	A J LIGHTFOOT ADULT DAY CARE	
506	TSELIOS, NICK	
508	OCCUPANT UNKNOWN,	
510	DAKIN, THERESA E	
	MANN, JENNIFER	
511	OCCUPANT UNKNOWN,	
	WEE WISDOM CHILD DEVMNT CTR	
514	LACEY, JOSHUA	
518	ROGERS, KATE	
522	MIKLETHUN, KLDE	
523	CARN, LISA J	
525	BAIRD, GREGORY W	
528	BARCLAY, BETH	
530	HEI WA COOP HOUSE	
	JANSSEN, JENNIFER	
601	BRIEGEL, JOHN J	
	DEPEE, CHRISTIAN	
	KUSNETZKY, LARA R	
604	RIETEMA, PHILLIP	
	WATROUS, ANGELA	
605	BILLMANN, SARA J	
606	HACKNEY, TRAVIS A	
609	ROMINSKI, CRAIG L	
616	WALLACE, RICHARD R	
620	SPROVTSOFF, JESSICA A	
622	TODD, HARRY E	
627	FESSLER, MICHAEL K	
700	BURKE, AARON Z	
701	ATKINS, ERIC	
	BORTHWICK, QUENTIN E	
	BOWENS, CHARLOTTE	
	BURSON, JENNIFER L	
	CICILLINI, ELIZABETH	
	CLEMONS, LISA	
	CLINKSCALE, CALISIA	
	DUERR, TAYLOR	
	GOLDSTON, MARILYN	
	GORSUCH, DUSTIN	
	GRAYE, ANGELA	
	HUMPHREY, IDELLA V	
	JOHNSON, WILFRED	
	PATMON, PATRICIA	
	PHILLIPS, MARIA	
	POWELL, KENNETH W	
	TORRE, JENNIFER M	
	WADLEY, SARAHNELL	
	WELDON, TAMIKA	
706	PHILLIPS, STEVE	
707	KNECHT, AMANDA	
	LARSEN, CAROLE S	

**Target Street Source** Cross Street Cole Information

> (Cont'd) MILLER AVE 2010

710 FRENCH, KATIE 714 ESCOTT, AMY E LUPTON, JAMES H 715 BOTT, JESSIE 727

ANN ARBOR HOUSING COMMISSION

BANK, TERRY A BERRY, JOHN A BIDWELL, DOUGLAS B BLACK, ROBERT L BOSTIC, TERRY A BROWDER, CRYSTAL R BROWN, ROBERT

CLARK, CAROL L

DONNELLY, SEAN G

DOUGLAS, JAMES

DRAIN, ANITA M

DREWERY, TIM

EDMONDS, AL J

ESPINOSA, JULIA EVON, KIMBERLY D

FAQI, ISSE

FISHER, RUSSELL R

FLOWERS, BONITA

FOX, CRAIG

FREEMAN, SHARMINE

GIBSON, DEBORAH A

GILMORE, SHEILA

**GREAT AMERICAN PUBLISHING** 

GREEN, NICHOLAS E

HALL, ANDREW M

HAMBRIGHT, BETTY A

HAMILTON, ALBERT B

HARRIS, LULAMAE

HENSON, LEONARD E

HICKS, ROSE

HIGHTOWER, SHEMEKA S

HOLMAN, KIYAH A

HUGHLEY, SOUNDRA

HUNTER, BARBARA J

JONES, EDDIE C

LALONDE-JR, ROBERT W

LASWELL, SHIRLEY A

MANNEY, JOSEPH M

MATTEWS, JERRY

MCCLARY, PATTY L

MIDDLETON, A

MILLER MANOR RESIDENT COUNCIL

MITCHELL, BARBARA

NAVARRO, JENNIFER

NELSON, YVONNE J

MILLER AVE 2010 (Cont'd)

727	OWENS, JULIE
	PAPPANASTOS, JOHN
	PARSLOW, JAN
	RANDLE, VERNARD
	ROBERTS, JOYCE L
	ROOKS, DEBORAH
	ROYCE, SUZANNAH C
	RUMLEY, THOMAS M
	RUSSELL, JEANIE
	SCHNAIDT, ALONZO
	SCHUMAIER, RICHARD
	SHAFER, GREG
	STRANGE, MARTIN D
	SWANIGAN, RUFUS
	THOMAS, ADAM
	VINSON, KRISTINA
	WANZA, KAREN P
	WIMSATT, JOHN S
	YEPIZ, BRENDA L
	ZHU, ZEHUA L
728	BOSTIC, EDWARD F
730	VINCENT YORKS JAZZISTRY
	YORK, VINCENT L
734	EAGLE, JESSE
738	RHODES, KYLE R
743	FLYNN, NATALIE D
801	BARGSTED, MATIAS
	BIENIEK, MATT
	BOSAK-SCHROEDER, C
	BROWN, STEPHEN A
	FERTIK, H
	FRAZIER, NATHANIEL A
	GERK, SARAH R
	LINFORD, NANCY J
	PATRICK, SEAN C
	PETROUS, JEFFREY
	SIEGEL, DEBRA
	WHEELER, ASHLEY
806	SEIBERT, KARL
809	LAMB, JEFF J
810	DEAN, JUDITH A
812	OCCUPANT UNKNOWN,
813	ENOS, VIKKI J
816	ODONNELL, RAYMOND C
819	GUSTAFSON, JON R
825	BIEDERMAN, JOHN C
833	HEATON, KATHY S
837	ANDREWS, KATHERINE
902	OCCUPANT UNKNOWN,
905	RIOLO, RICK L

MILLER AVE 2010 (Cont'd)

	MILETINAAL	 (Cont a)	
907	WILSON, KEVIN R		
908 911	WEEKLEY, ALEXANDRA L KIDLE, ANDREW J		

	WILLER AVE 2005
503	A J LIGHTFOOT ADULT DAY CARE
506	BRIEF, MICHAEL D
	TSELIOS, CHRIS
508	HILGENDORF, TANYA
510	DAKIN, THERESA E
	KELLEY, ERIN L
511	OCCUPANT UNKNOWN,
-44	WEE WISDOM CHILD DEVELOPMENT CENTER
514	GEE, MICHELLE
522	OCCUPANT UNKNOWN,
523	SAFERSTEIN, DAN B
525	HART, SARAH J
<b>500</b>	HIGBEE, ERIN
528 530	BARCLAY, BETH ANN ARBOR COMMUNITY CAR COOPERATIVE
550	MIKLETHUN, GAIA K
601	BENTZ, LINDSAY M
001	BRIEGEL, JOHN J
604	AISTARS, GUNTRA A
004	KATZ, LEAH
	LOGUE, D
	RUBIN, ROBERT
	SHEPARD, STANLEY
605	KURAS, JEFFREY S
606	HACKNEY, TRAVIS A
609	TUBBS, JENNIFER
616	WALLACE, RICHARD R
622	TODD, HARRY E
627	MORIARTY, MICHAEL K
628	FITZPATRICK, JENNIFER
630	HOFFMAN, STEPHANIE A
700	OCCUPANT UNKNOWN,
701	BORTHWICK, QUENTIN E
	BUSH, STEPHANNIE M
	CHEATHAM, MARY L
	DENT, RENEE
	EVANS, TAKISHA
	GIBBONS, LISA A
	GILLESPIE, GERTRUDE
	HAMMOND, SUZETTE
	HART, CONNIE
	HART, SANDRA HUEBLER, AARON
	HUMPHREY, IDELLA V
	LEWIS, A
	LONE, R O
	LOSEY, KEVIN E
	PATMON, PATRICIA
	POWELL, KENNETH W
	REED, NANCY

MILLER AVE 2005 (Cont'd)

	•	
701	TAYLOR, TERRY	
701	TAYLOR, TIMOTHY S	
	TUBBS, TERESA	
	WARREN, CONTRINA M	
706	ADAMS, STEVEN A	
700	HEATHERS PLACE	
707	APTUM DESIGN	
	LARSEN, JULIE	
	SINGH-BRINKMAN, NIRMALA	
710	ANDREWS, MEGAN B	
	BRITTON, M	
	NEYNABER, ROLAND C	
713	SANCHEZ, JOSHUA J	
714	DORN, SETH A	
	LAWRENCE, KATHRYN L	
	TAKKEN, NATANIA	
715	CRAWFORD, H S	
727	AARON, ILENE	
	ANGERS, D	
	BALDWIN, CATHY E	
	BANK, TERRY A	
	BARRY, J	
	BERRY, JOHN A	
	BIDWELL, DOUGLAS B	
	BLACK, ROBERT	
	BLOOM, CARRIE D	
	BOSTIC, TERRY	
	BROWN, ROBERT	
	BUSH, JEREMY J	
	CHEEK, R	
	CLARK, CAROL L	
	DAWSON, BRENDA D	
	DIANA, MARK S	
	DJ DR BOUNCE PRODUCTION	
	DONNELLY, SEAN G	
	DORSEY, JOHN	
	DOUGLAS, JAMES	
	EDMONDS, ALAN J	
	ESPINOSA, JULIA	
	EVON, KIMBERLY D	
	FISHER, RUSSELL R	
	GAUSE, ODELIA	
	GIBSON, DEBORAH	
	GREAT AMERICNA PUBLISHING	
	HALL, THERESA	
	HAMBRIGHT, BETTY	
	HARRIS, ANITA	
	HARRIS, LULAMAE	
	HIGHTOWER, SHEMEKA	
	HOLMAN, KIYAH A	

MILLER AVE 2005 (Cont'd)

727 HUNTER, BARBARA

JOHNSON, WANDA

JONES, ANDY N

KIRK, R

LASWELL, SHIRLEY A

MANNEY, JOSEPH

MATTEWS, JERRY

MATTHEW, J

MCGONAGLE, EDWARD

MILLER MANOR RESIDENT COUNCIL

MORRIS, HELENA J

NELSON, Y

PARKS, WILLARD O

PASCHAL, RODNEY M

PEE, JEFFREY

PORTER, ILENE

POWELL, EDWARD

RAETTIG, RON L

RANDLE, VERNARD

ROBERTS, JOYCE

ROSENBERG, DQ

ROYCE, SUZANNAH

RUFFINS, JONATHAN R

RUMLEY, THOMAS

SCHNAIDT, ALONZO

SCHUMAIER, RICHARD

SHEPHERD, ANDREA

SOROKINA, LARISA

STRANGE, MARTIN D

SULFARO, MICHAEL

SWANSON, MONICA

THOMPSON, KAREN D

WANZA, KAREN

WARREN, SHEILA A

WILLIAMS, SARAH J

WIMSATT, JOHN S

ZHU, ZEHUA L

728 BOSTIC, EDWARD F

730 YORK, VINCENT L

734 CALBERT, MONIQUE

736 OCCUPANT UNKNOWN,

738 FLOWERS, ROBERT K

743 HARRINGTON, BETH A

801 AVILES, VAZQUEZ

AVILES-VAZQUEZ, KATIA R

BARGSTED, MATIAS

BUSTOS, JUAN C

CAMPBELL, DAVID L

CARROLL, TARA

CASAS, FERNANDO A

MILLER AVE 2005 (Cont'd)

801	FRANCIS, MELISSA	
	KARBERT, NOAH	
	KIBLER, JOHN C	
	MEEK, COLIN J	
	NEAL, TRACY	
	QUIGLEY, TOM	
	RADOCCHIA, ALEXANDER E	
	ROLAND, COURTNEY J	
	ROTH, AMANDA L	
	TIBOR, WHITNEY V	
	TILLINGHAST, RYAN S	
	WILLIG, DANIEL	
805	LOPEZ, OLGA M	
806	BENJAMIN, MATT	
	FRANCELIA, WONDERS	
	SHADIGIAN, VANDA	
	WILLIAMS, ALFRED L	
	WONDERS, GARY A	
809	LAMB, JEFF J	
810	CASPER, GRETCHEN G	
812	DEAN, JUDITH A	
813	ENOS, VIKKI J	
816	ODONNELL, RAYMOND C	
819	GUSTAFSON, JON R	
825	BIEDERMAN, JOHN C	
829	GROSS, WILLIAM	
833	OCCUPANT UNKNOWN,	
837	BIBBY, J	
902	BABIC, LOUIS B	
905	RIOLO, RICK L	
907	WILSON, KEVIN R	
908	OCCUPANT UNKNOWN,	
911	KIDLE, ANDREW J	

503	GORDON, MAURICE	
	SMITH, CRAIG	
506	TSELIOS, PAULA	
507	WADHAMS, LAURIE	
510	CHEN, MICHAEL A	
	TRABACCA, ENRICO	
	WEIDEMAN, AMY A	
514	MULHOLLAND, WILLIAM	
518	CHAMPIEUX, ERIN	
	GRIFFIN-CARMITC, TAWNI M	
	TEPLEY, ALAN	
522	POWELL, DAN	
523	OCCUPANT UNKNOWN,	
525	HIGBEE, MATTHEW L	
	WEBER, T	
530	KILE, GAIA	
	MIKLETHUN, GAIA K	
563	OCCUPANT UNKNOWN,	
601	BRIEGEL, KRISTIN H	
	FRASIER, ELISE R	
	HERMANSON, KRISTIN	
	TIMURA, C T	
604	BAUER, ADAM	
	BRESEE, MARY C	
	HIGGINS, E	
605	BENTLEY, S	
	WEISE, JOHN	
606	HACKNEY, JOHNNIE R	
607	OCCUPANT UNKNOWN,	
609	BOGEN, NANCY	
616	WALLACE, RICHARD	
620	OCCUPANT UNKNOWN,	
622	OCCUPANT UNKNOWN,	
627	FESSLER, MARY C	
	MORIARTY, MICHAEL K	
628	SEYFARTH, PAUL	
630	CONE, KATHY M	
701	BOOTHBY, THOMAS R	
	BORTHWICK, M	
	CHAMBERS, BEVERLY	
	CHEATHAM, K	
	COCHRAN, NORRIS	
	HIBBERT, JAMES	
	HINES, TAMI M	
	HUMPHREY, IDELLA	
	KATHLEEN, NANCY	
	PARKER, JANELLE	
	ROGERS, DEANNA G	
706	ADAMS, STEVE	
	PHILLIPS, HEATHER	
	-,	

MILLER AVE 2000 (Cont'd)

	(
707	FRISCH, STEFAN
	HALLER, MERRICK C
	OZKAN, H T
710	MILLER, M
	NIEHAUS, JOHN W
	TENNANT, C
713	CASE, EMILY
	CURTIS, DORI M
	KEARIS, K C
714	BARZEL, TAMAR
	CASH, SEAN
	GHEEN, M
	GOMEZ, EDUARDO G
715	STEINMETZ, WILLIAM
727	ANN ARBOR CITY OF
	CREATIVE CONNECTIONS
	MILLER MANOR
	MILLER MANOR RESIDENT COUNCIL
	NUTRITION PROGRAM FOR ELDERLY MILLER MANOR
	ORRIN DONNA
	WASHTENAW COUNTY OF EMPLOYMENT TRAIN & COMMUNITY SERVICES
728	BOSTIC, EDWARD F
730	YORK, VINCENT
734	DYKES, RUBY L
	MCALLISTER, SCOTT A
738	FLOWERS, E E
801	BEAUCHAMP, MARY
	CAMPBELL, DAVID L
	CHEN, CHUN L
	ESHLEMAN, KENDRA
	GREENSHIELDS, R L
	HINCHLIFFE, PAMELA
	KAUCHAK, VALERIE
	KIRKPATRICK, KRISTIN
	KLAWITER, MAREN
	KNAPP, DAVID
	LINDBLAD, CARRIE A
	MCCORMICK, IAN D
	MITCHELL, TONY D
	RUSSELL, MICHAEL
	STJACQUE, RICHARD
	SWAIN, CRYSTAL M
805	HENDERSON, SHANE
300	MCALISTER, WILLIAM L
806	COPENHAVER, JOAN
809	LAMB, JEFF
810	DEAN, P A
812	DEAN, JUDITH
813	ENOS, VIKKI J
816	ODONNELL, RAYMOND C
010	ODOMALLE, INTIMONED O

MILLER AVE 2000 (Cont'd)

819	GUSTAFSON, JON
825	BIEDERMAN, JOHN C
829	BRADSHAW, JAMES
	PIKE, VIKKI
	WEBBER, K J
	WIMSATT, MATT
833	MARROQUIN, NICOLE
837	CITIZENS COMMISSION ON HUMAN RIGHTS
	OCCUPANT UNKNOWN,
902	BABIC, MARY J
	ROSENFELD, LOUIS
905	RIOLO, RICK
907	GARY, JANICE
908	RILEY, TOM
	YANIKOGLU, BERRIN A
911	KRESKE, ALLSION

	IVIILLLIX AVL	1999
506	TSELIOS, PAULA	
507	WADHAMS, LAURIE	
508	KRUGLER, JOSEPH	
	MILLER HOUSE	
510	CHEN, MICHAEL A	
	MCELWAIN, SALLY	
	SCHNEIDER, GREGORY E	
	WHEELOCK, INGRID	
511	HEIBEL, JANE D	
514	MULHOLLAND, WILLIAM	
518	CAZEPIS, ERIC N	
	SATORA, J	
523	CARN, LISA	
525	MINDELL, DAVID	
	SARRIS, TERRI L	
601	BRIEGEL, JOHN J	
	COYNE, E	
	HERMANSON, KRISTIN	
604	FAK, JOHN	
	GILSON, THOMAS	
	HUGHES, EMILY	
605	HALL, GEORGE A	
606	HACKNEY, CLYDE D	
607	MERCIER, CORA M	
609	BOGEN, NANCY	
616	MARSH, STEVE	
620	FINK, MATTHEW	
	SKANTZE, P A	
622	TODD, HARRY E	
627	FESSLER, MARY C	
	MORIARTY, MICHAEL K	
628	GEARHART, KRISTIN	
	LANGAN, THERESE M	
630	ROBERTS, C	
701	BALLARD, MICHAEL	
	BOOTHBY, THOMAS R	
	BOWMAN, A	
	CHEATHAM, K	
	CHIESA, JOSEPH	
	CLARK, S	
	DARNELL, JILL M	
	DEMPSEY, SHIRON	
	FINCH, KELLY	
	FLECK, ROBERT	
	HIBBERT, JAMES	
	HUMPHREY, IDELLA	
	IRBY, LEWIS	
	JUIDE, C	
	LAW, M C	
	MAZZIE, MICHAEL	

> (Cont'd) MILLER AVE 1995

701 PIECHOCKI, RAYMOND P READER, WILLIAM W REYNOLDS, COLLEEN ROSS, LEA SCHREIBER, ANDREW SHERMAN, JEFFREY

SNYCERSKI, J

STONGE, SUE STOVALL-BAKER, R TAYLOR, NICOLE

706 FERRARA, ANDREA 707 CHRISTENSON, DAVID

HERZOG, DAGMAR

HOBBS, B

JAUDEAU, MARTINE KREGER, DIANE STAUB, MICHAEL

710 HEADLY, AARON

LITZENBURGER, LIESEL

LORIO, JOE

SIEGEL, SHANA 713 ELDER, ANN

SCHEMERS, WILLIAM

714 SCHMUNK, JAMES

715 DONIGAN, A A

SIREFMAN, JOSHUA

727 ALLEN, J

ANN ARBOR HOUSING COMMISSION

BARRY, J BATES, JOHN BERRY, MARIAN S BUTLER, HAROLD R

CHUNG, C

DAVINSON, VIVIAN

FEGUER, FB

FRASER, JAMES D

GAUSE, O M

GINYARD, EUNICE

HAHN, FANNIE G

HAINES, M

HARRIS, LULAMAE HESTERLY, THOMAS

HOLT, F

HUNTER, BARBARA

HUNTER, ROBERT

JONES, HENRY

KENWORTHY, T M

KREAGER, RENA

LEE, RICHARD

MARTIN, MICHAEL R

MILLER AVE 1995 (Cont'd)

727 MCNEELY, R

METZ, C

MITCHELL, ROSIENA

OHARA, DENNIS

OHARE, DENNIS

OVERTON, CECIL

PALMER, M L

PAZ, GEORGE L

PEREZ, RICHARD P

PHIPPS, RAYMOND

PORTER, WILLIE

POTTER, VIRGIE

POWELL, EDWARD L

PULLEN, DONALD K

RAYER, WILLIAM J

REED, CHARLES V

REICHENECKER, ERNEST

RICHTER, JACOB

ROACH, LOUIS

RUSSELL, H N

SCOTT, M

STEWARTBERRY, MARIAN S

WALTHER, EVELYN

WARREN, EDWARD

WASHTENAW COUNTY HUMAN SVC

WATKINS, ROBERT J

WELLS, JOHN W

WHITFIELD, LAVERNE

WRIGHT, AMELIA

728 BOSTIC, BETTY

729 OCCUPANT UNKNOWNN

730 YORK, VINCENT

734 HUFF, A

JACKSON, SONYA

738 FLOWERS, E JR

743 NORMAND, ROBERT F

801 BEAUGRAND, MARIE

BROWN, DANIEL JR

CAMPBELL, DAVID L

CARROLL, CAITLIN

COLQUITT, PAMELA

CRYMES, S

DEAN, WESLEY W

DICKINSON, DAVID

FETTERLY, ABBY

FLOWER, A

FONG, PETER

GOFFETT, ERIN

HOOPER, FORREST G

JONES, JANICE

MILLER AVE 1995 (Cont'd)

801	KOHUT, DAVID C
	MAIMON, E
	OTTO, RICHARD
	PENNINGTON, J
	PRATT, NICOLE
	REED, HEATHER
	REICHARDT, MARC
	SANSOTERRA, DANIEL
	SEALE, JOHN
	STEORTZ, JAMES
	TRANSUE, THOMAS R
	UEDA, KEIKO
805	KEN LUSSENDEN CONTRACTING
	LUSSENDEN, KEN
806	GRIMARD, BARBARA H
	HEIRICH, DEBORAH
	MADDOX, COLBY
	WONDERS, F
809	LAMB, JEFF
810	DEAN, JUDITH A
812	DEAN, JUDITH
813	ENOS, VIKKI J
816	ODONNELL, RAYMOND C
819	GUSTAFSON, JON
825	BIEDERMAN, JOHN C
829	WALLACE, DAVID
833	JAQUEZ, CANDIDA
	SCHULTZ, BETHANY
837	BALOGH, VERNA
000	GINZLER, RON
902	ROSENFELD, LOUIS
907	GARY, JANICE
911	ROSENTHAL, RICHARD M

	WIII = = 1 / ( / L	.002	
506	•		
507			
508			
510			
	SCHNEIDER, GREGORY		
511	KERRY, KAREN		
514			
522	·		
601	BRIEGEL, JOHN J		
	HERMANSON, KRISTIN		
604	•		
605			
606	·		
607 609	,		
616	·		
620			
627			
021	MORIARTY, MICHAEL K		
630			
701	BRADLEY, J		
	DELAURIER, JULIE		
	LANPHIER, KRISTA		
	LEVIN, J		
	ROSS, LEA		
	SNYCERSKI, J		
	THOMAS, MAE L		
	WHETSTINE, RALPH		
706	FERRARA, ANDREA		
707	IKAI, SUSAN		
	PIERREJEROME, FRANTZ		
713	·		
714			
	MASON, WESLEY		
727	•		
	BAMBOLES, R		
	BARRY, J		
	BARRY, MARKA		
	BENNETTI, SANDRA		
	BUTLER, HAROLD R CHUNG, C		
	CITY HOUSING COMMS		
	DAVINSON, VIVIAN		
	FRASER, JAMES D		
	HUNTER, ROBERT		
	KENWORTHY, T M		
	MARTIN, G		
	MAYOR, BARBARA		
	MILLER MANOR		
	MILLER, RUSSELL		
	•		

MILLER AVE 1992 (Cont'd)

727 MITCHELL, ROSIENA NUTRTN PROG ELDRLY PAMEL, B RAYER, WILLIAM J RILEY, RF ROACH, LOUIS RUSH, S RUSSELL, H N STEWARTBERRY, MARIAN S WALKER, MARY WALTHER, EVELYN WASH CO SNR CNTR WILKERSON, RUSSELL WRIGHT, AMELIA 728 BOSTIC, BETTY YORK, VINCENT 730 734 HUFF, A 738 FLOWERS, WILLIAM E JR 743 MACKAY, GREG 801 BOWEN, MINDY BURES, R EVANS, MICHAEL J KALNARAUPS, ARTIS KRUSE, STEVEN 805 K LUSSENDEN CONTR K LUSSENDEN CONTRC 806 FRISCH, LISA MADDOX, COLBY 809 LAMB, JEFF 810 HAY, KEVIN ROLLA, E 812 813 ENOS, VIKKI J 816 ODONNELL, RAYMOND C 819 GUSTAFSON, JON 825 BIEDERMAN, JOHN C 833 ADAM, D RITCHEY, JAMES 902 MARKS, WILLIAM GARY, JANICE 907 910 AAPS STUDENT DAYCR

Cross Street

**Source** 

Polk's City Directory

MILLER AVE 1988

17

A A R R OVERPASS

417 Napier Greg 665-2039

420 Knight's Market gro 665-6494

423 Muncy's Bill Service v w car repr 994-0873

429 Vacant

433 Nik's Corner Grocery 663-5612

SPRING BEGINS

CHAPIN ENDS

500★Dushane Kathy

502★Yanari Yuri ⊚

\*Armstrong Evert T 761-7184

503 Garris Jack J @ 663-0270

504 Mulansey Robt J 662-5148

★Ashley Thos J 995-9522

506 Tselios Therese M @ 665-5082

507★Lilberg Barbara 663-2463

508 Buching Arnold J 668-0165

510★Schneider Gregory E @ 995-7288

511 Garris Michl J @ 662-5132

514 Mulholland Carl W @ 663-5415

518★Sagatawa Connie @ 662-1139

Schwabe Sheryl A 994-8080

522 Pearl Esther M Mrs 665-7318

523 Bettencourt E M 665-7338

530 Winter Kenneth @ 994-4244

Hine Alison 994-4244

525 Guarino Jennifer 663-5131

Michalec Paul A

FOUNTAIN BEGINS

601 Briegel John J @ 994-3097

604 Le Blanc M @ 769-1577

**★Bennett** 

Fisher Mark H 663-8604

605 Hall Geo A @ 662-9397

606 Hackney Johnnie R Mrs @ 761-3343

607 Mercier C M 663-5901

609 Moustakas Nancy @ 995-5497

ss West Park

616 Cheatham Patricia M Mrs ⊚ 663-9875

★Herron Scott

620 Haas Carl F II @ 996-8075

622 Vacant

627 Moriarty Michl K 994-3656

628 No Return

630★Barksdale Clyde M

701 West Park Apts 769-8520

1 Vacant

2★Olszewki Eva K

3mBraatch Kevin J 769-1235

4±Mc Avoy Stephen A 662-2627

5 Brennen M 761-8825

6 Orlesas

7 Wilson Raymond K 665-8271

8 Humphrey Idella 665-0535

9 No Return

10#Trunger W

MILLER AV-Contd	506 Eady Ethal 761-8684
11 Stegler R P	507 Leggett Robt J 665-7400
12 Vacant	508 Walker Ruth
13 Golding Antoinette	509 Vacant
14 Marsh Kay E	510 Jett Georgia A 663-9879
15★Mooney J	511 Bond Calvin 662-2836
16 Vacant	512 Gindvilla Maria 994-4044
17 Behr Joe	513 Davis Ruby 769-4880
18★Heartney Ed	514 Holt Fredrick
19 Vacant	515 Porter Willie
20 Culpepper Diane E 996-9376	516★Burr Susan
21★Wilding Kenneth D	517 Skoviak Stanley 761-8885
22 Brown A M 747-9148	601 Randall Ruth M 662-4063
23 Mc Garvey	602 Tucker Clara 668-8263
STREET CONTINUED	603 Bush Catherine 663-6181
706 Grygiel Mary K Mrs @ 668-7546	604 Baas Irene 994-5448
Leonard Jane 662-7103 707★Rizk M 996-0274	605 Holmes Maereatha 662-4529
710 Gilley Georgia 995-2431	606 Miller Russell 761-9307
713#Gold Leah	607 Hines Charles
714 Mason Wesley @ 663-1663	608 Pullen Donald K 668-7289
MINER BEGINS	609 Haines Margt 663-3530
715 Berels C 769-2856	610 Balhoff Beatrice A 662-3743 611 Mc Cabe Ferne 663-6080
Neynaber Roland 995-8716	
727 Miller Manor Apts 994-2828	612 Haywood Annie 769-0590
108 Shackett Jos 663-8197	613 Crowley Loretta 614 Nielsen Carl
110 Allen Annie 663-5301	615 Barry Marka 769-2629
112 Tousey Helen M 665-7914	616 Walter Margt 668-1372
113 Newell Laura 761-1672	617 Metz Carol 662-1268
114 Kieleszewski Clara	701 Reed Chas V 663-2522
201 Vacant	702 Norton Ernest G 663-4697
202 Solomon Geneva 761-5561	703★Betsey Margt 995-5777
203 Ginyard Eunice 662-1923	704 Scott Ethel M 668-1744
204 Potter Virgie 665-6894	705 Kirk Virginia
205 Davinson Vivian 761-6848	706 Anderson Chas
206 Spaulding Cora	707 Walther Lewis
207 Meyers Henry	708 Vacant
208 Irwin Ida 662-0897	710 Fegeur Freida 663-3788
209 Jones Hattie 761-7326	711 Roach Lewis
210 Tchou Ching Wu 665-8949	712 Birch Leon
211 Richter Jacob 668-7680	713 Stoll Lillian
212 No Return	714 Lewis Pearl
213 Marsh James	715 Paz Geo L 665-0044
214 Garcia Petro 663-0187	716 Berry Jean
215 No Return	717 Walker Mary L Mrs 662-8839
216 Mitchell Rosiena 663-1449	728 Bostic Betty L Mrs @ 994-3659
301 Martin Gertrude	730 York Vincent ⊚ 995-2171
302 O'Hare Ruth Mrs 769-0458	734 Huff Freida 663-2986
303 Poland Louis L 769-6261	Pencille Shirley A 663-4886
304 Wilson Maud 663-5910	736 Stehle Lorraine M ⊚
305 Wingertzahn Eug 663-4608	738 Flowers Wm E Jr ⊚ 663-5698
306 Perry Beatrice L 665-6513	743\text{\text{#Hafner Yates 761-7346}}
307 Palmer Mary L 663-5135 308★Winston Maude	GOTT BEGINS
309 Lewis Helen	801 West Side Apts 971-8873
310 Townsend Edith 994-3143	1★Crall Stephen 662-0356
311 Parks Annette	2 Messamore Thos A 662-7846 3 Vacant
312 Bamboles Ruby 996-1538	4★Anderson J
313 Dozier Lula 665-8158	5*Marken-Jones Karen 668-1474
314 German Eddie	6*Deaunee A
315 Carver Lucy M 668-7207	7≢Moran Marilyn 769-3685
316 Ross Bishop 662-5772	8*Baver Neal
317 Pamel Bessie 668-2459	9★Danto Lisa 769-9546
401 Lathrop Lillian	10★Ariang Joann
402 Ayers Minnie 761 1035	11#Curran E
403 Cooper Langston	12★Hardy Stephen M 994-1149
404 Bell Carolyn	14 Miller Amy L
405 Vacant	15 Wallace David C 665-4009
406 Freeman Joscelyn 665-7308	16★Clare T
407 Larson Charles	17 Huffer Lynne R 863-2685
408 Longaria Alex	18 Serafino Frank J 663-5084
409 Payne John 996-0698	805 ★Takeda Shareti @ 761-7282
410 Martin E Holly 665-6675	806★Dawdy C
411 Merritt Vernon 994-5118	★Logan Patricia D
412 Tessmer Dick 996-9360	809 No Return
413 Reichenecker Ernest	810 Hanson Regina
414 Watts Lorena 663-3046	812#Houle Wm A 662-7645
415 Ford Donna M	813★Lovell Gary M ⊚ 995-0082
416 Phillips Irene 769-2273 417 Hahn Fannie G 662-4829	816 O'Donnell Raymond @ 665-0549
501 Adrian Maggia 005 0719	819 Gustafson Jon R © 996-4586
501 Adrian Maggie 995-2713 502 No Return	820 Vacant
	825 Biederman John C @ 663-5209
503 Nettles Daisy 761-8615 504★Simpson Irene J	829 Asciutto Anthony
505 Alexander John	833 Stuckey Pam
The state of the s	Wakabayashi Mark

### MILLER AVE 1984

3750 Rigterink Richd @ 663-2021 Beach Wm 662-0594 8 Humphrey Idella 665-0535 9 High Robt 662-7086 3751 Dornseifer Rudolph @ 769-2846 FREDERICK ENDS 10 Vacant 11 Jackson June 996-4477 12 James Catherine MILLER AV -FROM 300 N MAIN 13\*Payne Johnny 14 Low Erika 15★Krause Mark ZIP CODE 48103 16\*Roberts Geo 662-0812 107 Becker Jack lwyr 665-6351 17 Gennis Sharon A 662-5184 18 Nelson D M 109 Dajac Incorporated real est 668-1555 111 Vacant 19 Klose Robt R 114 Smolinski Frank M Jr 20 No Return 116 Vacant Moore Charles 761-1292 118 Rodgers Richd L 663-2252 22 Herman Brenda W 995-9857 N ASHLEY ST INTERSECTS 23\*Graves Beth A 665-1481 202 Timms Place beauty shop 663-9577 STREET CONTINUED 706 Grygiel Mary K Mrs © 668-7546

\*Kinzinger John F 994-0444

707\*Behringer Harvey

710\*Herndon Diana L 995-1465

713\*Curtis Bruce 994-9136

714 Mason Wesley © 663-1663 206 Burgoyne & Pratt lwyrs 665-4068 207 Vacant 209 Maines Fadelma 665-6230 212 Bartlett Thos F Weber David 213\*Paxton Anthony J 761-7856 N 1ST INTERSECTS MINER BEGINS 303\*Raskowski T 715 No Return \*Geislen T 727 Miller Manor Apts 994-2828 401 Maynard Battery & Auto Electric Shop 108 Shackett Jos 663-8197 662-0217 110 Allen Jessie 663-5301 112 Bucholz Margt 665-7914 403 Vacant 410 Vacant 113 Hitdlebaugh Kenneth C 769-7039 114 Kieleszewski Clara 17 201 Pitts Gilbert A A R R OVERPASS 202 Solomon Geneva 761-5561 417 No Return 203 Ginyard Eunice 662-1923 No Return 204 Turner Lois 761-2197 420 Knight's Market gro 665-6494 205 Davinson Vivian 761-6848 423 Muncy's Bill Service gas sta 994-0873 206\*Spaulding Cora 423½ ★Shipley James 429\*Block Sidney 433 Nik's Corner Grocery 663-5612 SPRING BEGINS CHAPIN ENDS 207★White Jim 208 Arthur Chas 662-1197 209 Steebe Carmen 665-3326 210 Tchou Ching Wu 665-8949 211 Richter Jacob 500\*Lear Don 662-0853 212 Weir Ruth 994-4183 213 Mc Claine Ella M 668-0479 502 Ladin Dan @ 994-6389 503 Garris Jack J @ 761-7282 214 Morrison Mildred 662-0681 504\*Smith Rozann 995-0082 215 Davis Iva 506 Tselios Theresa @ 216 Mitchell Rosiena 663-1449 507 No Return 301 Mills Judge E 663-2516 302 O'Hare Ruth Mrs 769-0458 303\*Poland Louis 5071/2 Gonzales Thos 508 Arnold Jean M 761-7184 510 Brower Aaron M 662-4230 304 Wilson Maud 663-5910 511 Garris Michl J @ 662-5132 514 Mulholland C Pauline Mrs @ 663-5415 305 Wingertzahn Eug 663-4608 306 Perry Beatrice 518 Cazepis Nicholas H @ 665-5940 307 Palmer Mary L 663-5135 Schwabe Sheryl A 994-8080 522 Terrell Patricia A 769-9580 308 Newell Laura 761-1672 309 Lewis Helen 523\*Czupinski Stanley 530 Winter Kenneth ⊚ 994-4244 Hine Alison 994-4244 310 Townsend Edith 311 Burkett Carrie L 769-3432 525\*Murray N 665-0578 312 Daly Anna 313 Dozier Lula 665-8158 FOUNTAIN BEGINS 314 German Eddie 601 Briegel John V @ 994-3097 315 Carver Lucy M 668-7207 Bednarz Richd 663-0280 Bednarz Richd 663-0280
Baumgartner Frank R
604 Beck Susan L 668-8345
Palmier Steph 761-7573
605 Hall Geo A © 662-9397
606 Hackney Clyde D © 761-3343
607 Mercier C M 663-5901 316 Ross Bishop 662-5772 317 Pamel Bessie 668-2459 401 Lathrop Lillian 402★Ayers Minnie 403 Cooper Langston 404 Rau Gladys F 663-0715 405 Mieczkowski John 609 Brereton Derek P ⊚ 995-0664 406 Freeman Joscelyn 665-7308 Ss West Park 407 Grossman Roseanne 769-4386 616 Cheatham Donald L @ 663-9875 408★Harris James Sanders Pat 409 Payne John 996-0698 410 Holly Martin 665-6675 411 Merritt Vernon 620 Haas Carl F II @ 996-8075 622 Vacant 627 Wills Jerry 412★Tessmer Dick 413 Monroe Eula 665-9695 628 \* Kamsler Mark 761-3092 630 Bruetsch Robt T 769-3993 414 Watts Lorena 663-3046 701 West Park Apts 769-8520 415 Weir Mary 665-8986 1★Vanderweide Rae A 769-6181 416 Phillips Irene 769-2273 417 Hahn Fannie G 662-4829 501 Adrian Maggie 995-2713 502 Warrum Etta 663-2081 2 Quick Jeffrey A 3\*Spencer Sonya 4 Richardson Karla 5★Pearlin Geo 6 Turney Jerry 503 Nettles Daisy 761-8615

### MILLER AVE 1984

MILLER AV—Contd 504 Pride J 994-3830 825 Biederman John C @ 663-5209 829 Lipson Debra 665-2108 505 Morris Gladys R 833\*Babcock Robt 995-5080 506\*Johnson Ollie 837\*Greenhut M BROOKS BEGINS 507 Petty Priscilla 973-0801 902 Gee Leslie M ⊚ 665-4228 905 Riolo Rick L 769-0425 508 Liddell Susan W 665-2705 509 Ross Betty 662-5772 510 Johnson Myrtle 663-7852 511 Theros Alice 662-2743 512 Hocking Helen 761-3588 513\*Davis Willie 907\*Pantelas Clarence B 908\*Eridon James M N 7TH BEGINS 911 Brix Kelley A @ 665-8078 514 Claiborne Ella M 769-5694 920 Mack Elementary School 994-1950 515\*Sitarenios John A 769-0418 ARBOR VIEW BLVD BEGINS 516 Potter Virgie 665-6894 MAPLE RIDGE ENDS 517 Strauch Wm 665-4579 1001 Rutila Mel 662-6152 1003 Pope Betty L ⊚ 665-9225 1027 Eliot Johan W ⊚ 663-2655 RED OAK BEGINS 601 Randall Ruth M 662-4063 602 Mc Kenzie June L 668-7139 603 Bush Catherine 663-6181 1101 Kurtz Richd D @ 769-4280 604 Baas Irene 994-5448 1105 No Return 605 Holmes Maereatha 606 Miller Russell 607\*Hines Charles 1107 Rackham Cleo L Mrs @ 662-4908 1120 Pryce Thelma L Mrs @ 662-2974 608 Miller Stella B 761-3974 1128\*Kahn Steven 609 Haines Margt 663-3530 Bauer Patricia L @ 662-5475 610 Balhoff Beatrice 662-3743 Roller Norman 662-4068 1146 Wright Irma Mrs ⊚ 662-8086 611 Mc Cabe Ferne 663-6080 612 Haywood Annie 769-0590 1200 Pearson Constance E 994-9150 613 Rogers Klara 1201\*Gessmer Mary 1205\*Blake Steven B 1205\*Blake Steven B 1209\*Delph Ronald K 662-6236 1210 Osickey Paul 663-2506 POMONA BEGINS 614 Steere Edw N 662-7201 615 Steere Lilly 662-7201 616★Walters Margt 617\*Metz Carol 701 Reed Chas 663-2522 702 Haase Eliz 769-3313 703 Betsy Margt 1213\*Philp Martin A ⊚ 769-2398 1217 Wigley Fred K ⊚ 994-9069 WESLEY ENDS 704 Scott Ethel 705 Kirk Virginia 1305 Labunes Saml @ 665-7940 1308 Goetz Robt O ⊚ 663-0738 706 Anderson Chas 1309 Chew Robt @ 761-3837 1311 Koskela David R ⊚ 995-3449 707\*Walters Lewis 1316 No Return 708★Watkins R J 1322 Parliament Nancy C 668-6617 1328 Anderson David L 662-0911 710\*Fegeur Virginia 663-3788 711 Mc Andrew Ruth 996-8744 712 Anderson Martha 1334 Mauti Steven 668-8758 LINDA VISTA ENDS 713 Frazier Jas 1400 Saxton Frieda M Mrs ⊚ 662-1072 714 Martin Gertrude 715 Paz Geo L 665-0044 716 Benko Doris 994-5668 717 Walker Mary Mrs 662-8839 1401 Sloan Wm W 663-3265 1403 Pressley Marion ⊚ 662-7285 1405 Davis Wm J 662-8583 728 Bostic Edw F © 994-3659 730 York Vincent © 995-2171 1408 Li I-Chian @ 663-5641 1409 Thomsen Albert ⊚ 662-4189 734 Huf Freida 663-2986 1415 Calvary United Methodist Church 736 Stehle Lorraine M 665-8164 769-0869 First Church Of God 769-0869 738 Flowers Wm E Jr @ 663-5698 1416\*Webber Patricia 662-5759 1424 Beauvais Kathleen E 769-0165 NEWPORT RD BEGINS NEWPORT PL ENDS 743 Student House GOTT BEGINS 801 Arbor Park Apts 663-4101 1 Swift Gary 668-2488 2★Messamore Thos A 662-7846 3 Vaughan Andra NEWPORT RD INTERSECTS No Return 5 Humphrey Ronald H 996-2681 6\*Simpson Larry 995-1305 7\*Hoffman Joann 1518 Harris Gayann 769-9017 1521 Materka Robt 662-2221 1522 Van Sickle Robt W ⊚ 668-7362 1528★New Robt Rev 995-1061 1538 Urso Trudy K © 769-6305 PINE TREE BEGINS 8\*Larry Peter 9\*Hughes Lori 10 Collins Douglas 663-1263 1541 Grammatico Joel ⊚ 662-3203 11 Beall Bret S 663-9466 1547 Grammatico Fedele A ⊚ 668-8617 12 No Return 14 Steinmetz Danl 662-9217 15\*Wallace David C 665-9726 16\*Dorotinsky Bill L 761-1849 17 Sweeny Harold Crossen Janet 665-0067 1553 Hirt Darrell L 663-2258 1575 Blake Lisa 1593 Roper Albert F Jr 663-9193 18 Mc Neely Michl J 665-8047 805 Takeda Harllnori ⊚ 662-3819 1605 Ream Charles D @ 662-3704 1610 Curry Lethaniel @ 665-8023 1620 Oberstreet Geo W ⊚ 662-8495 806 Lynch David J 996-1353 1622 Roehm Darlene J Mrs © 663-3257 1628 Nichols Geo © 769-3791 1629 Hale Rebecca 665-3556 1645 Montgomery Hugh L © 663-2327 Wonders Gerald 996-3948 809 Goetze Lawrence A ⊚ 663-5872 810\*Wilkins Randall 761-1698 812 Leland Chas B 761-8049 1685 Eckstein Robt D @ 668-8101 813 Alexander Fran Funkhouser Brant 994-3515 1692 Vacant 816 O'Donnell Raymond @ 665-0549 WINES DR BEGINS 819 Hoelzer Helen Mrs @ 662-4246 1788 Meek Peter W @ 761-5671 Parsa Cathy R SAUNDERS CRESCENT BEGINS 820 Vacant

### MILLER AVE 1979

2 Klein Robt C 665-6541 MILLER AV -FROM 300 N MAIN 3 Claggett Dennis 761-1863 WEST AND NORTHWEST 4\*Chandler C 5\*Shumaker Susan 995-5893 6\*Cooker Wendy 995-8920 **ZIP CODE 48108** 107 Olympic Restaurant (Side Entrance) 109 Dajac Incorporated 668-1555 7∗Hupp J 8 Humphrey Eug L 665-0535 9\*Mc Lean Tom 663-5158 10 Mac Kenzie Marsha 665-5689 111 Quality Copy Center 769-5462 114 Vacant 11 Pozolo Kenneth M 662-5221 12 Allen Paul W 665-7397 116\*Blackburne Tom 118\*Lassalle Diana 13★Bis Glen 994-0020 \*Novak L N ASHLEY INTERSECTS 14 Marks Wm H 769-3281 202 Vacant 15±Lambert Matthew J 769-0964 16\*Leason Kevin C 769-0737 206 Sullivan D J & Associates consultants 662-7500 17 Vacant 207 No Return 18\*Abrams Douglas 665-2338 209 Boughner Harley F 19 Cantrell Eileen M 761-4372 209a Prochnow Violet A @ NO3-6544 20 Liston T 663-4716 212\*Fried Beverly S 21 Migdal Mark 995-2030 Sampson Paul D 22 Lebert Michl 995-9857 213\*Rebentisch Ann 23\*Chalfant Duane 995-4245 STREET CONTINUED N IST INTERSECTS 706 Grygiel Mary K Mrs © NO8-7546
707 Gunnels Lee © 663-7460
710\*Tselios Will 761-4636
713\*Vogel L 663-3672
714 Mason Wesley © 663-1663
MINER BEGINS ZIP CODE 48103 303★Owens Lynn ⊚ \*Dunnings Stuart 401 Maynard Battery & Auto Electric Shop 662-0217 403 Personal Growth Center 971-0102 410 Calvert's Rubbish Removal 761-6174 715\*Terwilliger J S 665-3513 727 Miller Manor Apts 994-2828 Calvert Brothers landscaping & concrete 871-6174 108 Sheldon Leonard 665-6109 110 Jessye Eva Mrs 663-2274 112 Bucholz Margt A A R R OVERPASS 113 Harris Rose 761-1385 417\*Hoskins M S 995-1824 \*Loomis Wm R 662-7497 114 Kelly Clara 663-6663 201 Pitts Gilbert **★Zielinski Rodney 668-1831** 202 Solomon Geneva 761-5561 420 Knight's Market gro 665-6494 203 Thompson Tillie 204 Turner Lois 761-2197 205 Davinson Vivian 761-6848 423 Bill Muncy's Service gas sta 994-0873 4231/2 Vacant 429 Wilson Ernest H @ NO2-2436 433 Corner Grocery NO3-5612 SPRING BEGINS CHAPIN ENDS 206 Bunch Herschel 207 No Return 208 Johnson Bernice B 663-9294 209 Steeb Carmon 665-9025 210 Tchou Ching Wu 665-8949 211 Bertsos Bessie 662-0828 500 Peachtree Preschool Workshop 665-5347 502 Connolly D P 663-8358 503 Garris Jack J @ 761-7282 212 Weir Ruth 662-0382 504 Taylor Dinah S 662-1687 213★Keling Elise 214 Ginyard Eunice 662-1923 506 No Return 507★Rosenthal Larry R 994-3186 215 Pallas James 761-6624 Willis Ella E Mrs 662-3714 216 Mitchell Rosiena 663-1449 508\*Tworek Margt R 994-1510 301 Mills Judge 663-2516 \*Halloway Martha J 665-4648 302 O'Hare Ruth Mrs 769-0458 510 Hurst Geo H @ NO8-8311 303 Furman Sarah 769-0974 Hurst Daryl L 668-6092 304 Wilson Maud 663-5910 511 Szegda Thos 305 Wingertzahn Eug 663-4608 514 Mulholland C Pauline Mrs @ 306 Zumbrogel Gladys 662-0844 307 Bates Gladys 665-8594 308 Newell Laura 761-1672 NO3-5415 Cazepis Nicholas H @ 665-5940 Frappier Darrell E 663-8139 309 Lewis Helen 310 Langedias Anthony C 662-3628 522 No Return 311 Burkett Carrie L 312 Ling M M 668-6818 523 Boucher Douglas H 662-6283 524 Miller House (Family Group Homes) social serv agencies 663-8887

\*Gayk Wm 663-8887

525 Thomas Wm W 668-7604

FOUNTAIN BEGINS 313 Dozier Lula 665-8158 314 Vas Eliz 315 Carver Lucy M 668-7207 316 Ross Bishop 662-5772 601★Briegel John 317 Lance Helen 662-7163 Gifford David 665-7806 401 Betts Nova 663-0780 402 Marsh Vena 761-3085 403 Cooper Langton 404 Rau Gladys F 663-0715 Hermanson Kristin 994-3097 604\*Cooper David 665-8305 605 Hall Geo A © NO2-9397 606 Hackney Clyde E © 761-3343 607 Mercier C M 663-5901 405 Rideout Clara B 663-7941 406 Freeman Joscelyn 665-7308 407 Grossman Roseanne 769-4386 609 Brereton Derek 995-0664 ss West Park 408 Berry Timothy 663-1844 616\*Hohmann James 662-4236 409 Tricoche Rosario Mrs 620 Esslinger Clara A Mrs @ NO2-2943 410★Holly Martin 622 No Return 411 Phillips Lula B 994-0579 627 Gibson Ray E 665-3230 412 Gibson Thos 628 Loup Tecla C 995-1674
630 Bryck Coats James F 663-8709
701 West Park Apts 769-8520
1\*Foster M 663-3640 413 Monroe Eula 665-9695 414 Watts Lorena 663-3046 415 Weir Mary 665-8986 416 Phillips Irene 662-4063

### MILLER AVE 1974

215 Pallas James MILLER AV-Contd 216 ★ Mitchell Rosieha ss West Park 301 Mills Judge 616 Van Valkenburg Richd Thomas Leon 769-2949 302 O'Hare Dennis 304 Furman Sarah 620 Esslinger Clara A Mrs @ NO2-2943 305★ Wingertzahn Eug 622★Goldenthal Robt H 761-5302 306 Zumbrogel Gladys 627 Gibson Ray E @ 665-3230 307 Bates Gladys 628 Parsons Wm 308 Hendrix Wilbur 630 ★ Bryckcoats James F 309 Armstrong Louise 701 West Park Apts 310 Newson Laura 1★Schimmelman Kay 665-9644 311 Burkett Clara 2 Scott John 312★Stegel Lillian 3 Vacant 4 Nickle Norman 663-9434 313 Dozier Eula 5 \* Scarbro Carl 662-9823 314 Vas Eliz 315 Carver Lucy M 6 \* Baron John 769-6672 316 ★ Ross Bishop 7★Jonash David R 665-7577 317★ Walker Ophelia 8 Humphrey Eug L 665-0535 401 ★ Betts Nova 9 Spears Ronald 402 ★ Cravens Carrie 10 ★ Ash Donna 763-6384 403 ★ Cooper Langton 11 ★ Kay Rosene 763-6384 404 Bauer Mary 12★Snowdon Suzanne C 662-0833 405 Pullock Polly 13★Peterson James R 668-7277 406 ★ Freeman Joscelyn 14 No Return 407 Burrell Ida 15 Vacant 408 ★ Berry Timothy 16 ★ Box Charles E 761-1856 409 ★ Tricoche Razaia 17 Vacant 410 ★ Hammond Capitola 18 ★ Larva Bruce 769-6672 411 Ho Leon B Rev 19★Cantrell Mark 761-4372 412 Gibson Thos 20 ★ Hillier Drob 761-3308 413 Monroe Eula 21 ★ Elston James 761-5949 414 Watts Lorena 22 tolin Michl 665-3248 23 ★Schwartz Larry 761-1367 415 Weir Mary 416 Phillips Irene STREET CONTINUED 417 Perry Beatrice 706 Grygiel Mary K Mrs @ NO8-7546 501 Sistrunk Katie 707 Gunnels Lee 663-7460 502 \* Kurtz Sena 710★Frommer Alan G 713 ★ Perrotta Kevin F 665-0775 503 Nettles Daisy 504 Pride John 714 Mason Wesley @ NO8-9052 505 Hedetniemi Wm MINER BEGINS 506 Bennett Della 715★ Lukasavitz Ray A 761-0721 507 Beckner Bertha 717 Schneider Henry @ NO8-6784 508 Liddell Susan Webber Margt Mrs 663-9089 509 Huddy Mary 724 Vacant 510★Smith Nova 727 Miller Manor Apts 769-0303 511 Figg Estelle 108 Swets Paul W 769-0307 512 Hocking Helen 110 Jessye Eva Mrs 513 Purfield Jane 112 Bucholz Margt 514 Tish Rose 113 Martin Gertrude 515 Easley John B 114 Kieliszewski Clara 516 Nesbitt Merle 201 Pitts Gilbert 517 Milne Mable 202 ★ James Florence 601 Randall Ruth 203 Thompson Tillie 602 ★ Mack Lula 204 Turner Lois 603 Bush Cath 205 Davidson Vivian 604 Solomon Geneva 206 ★ Conrad Euphemia 605 Ulnits Sophie 207 Gay Ernestine 606 Cleary Alice 208 Johnson Bernice 607 ★ Heselschwerdt Majorie 209 Steib Carmon 608 Miller Stella 210 Wood Antoinette 609 ★ Wallace Uzziah 211 Bertson Bessie 610 Reed Charles 212 \* Weir Ruth 662-0382 611 Appleton Jane 213★Klueter Kath 612 Haywood Annie 214 Ginyard Eunice DROD IMPLEMENT CO

Cross Street

**Source** 

Polk's City Directory

MILLER AVE 1974

MILLER AV-Contd

613 ★ Helsel Christine

614 Steire Edw N

615★Steere Lilly Mrs

616★ Kammann Ida

617 Simpson Pearl

701 Berg Walter

702 Haase Eliz

703 Black Vera

704 Wesenberg Alma

705 Mc Conahy Bernadine S

706 ★ Hardcastle Irene 662-3030

707 Markey Anna M

708 Howe Charles

710 Sundbeck Betty J

711 Schmidt Yvonne

712 Looby Thos

713★Armstrong Russell B Jr

714 Logan A J

715 Owens Riley

716 Leinonen Eliz

717 Walker Mary

728 Bostic Frank E @

730 Davis Cecil C @ NO2-3319

734 Klein Lawrence R 663-0838

736 Vollmer Laura A 665-9529 Spoelman Ronald

737 Vacant

738 Flowers Wm E Jr @ NO3-5698

743 \* Burke Gretchen 668-8984

GOTT BEGINS

801 Arbor Park Apts 662-7787

1 Lubanski J

2\*Clyde Carol 662-0884

3 Sturm Thos

4 Paffenbarger Josephine C 761-9779

5 \* Bush Carol 769-4718

6★Cooper Barbara 763-6430

7★Samp Paul F 665-7859

8★De Francesco Robbye 663-6879

9★Smith Steph W 665-3115

10★Scannel Joel

11★Fellows Paul

12 Vacant

14 # Helsey Dennis M

15 Smith Bobby

16 ★ Patrick Joann 665-9449

17 Hoffman Morton D

18 ★ Zunz Oliver 761-1110

805 Behnke Wm G @ 665-3446

806 ★ Johnson Bill

809 Goetze Lawrence A ⊚ 663-5872

812 Lane Ronald S 761-0539

813 Mannor Gary R 663-2083

816 Mc Namara Leo F @ 665-2701

7279986.5 Page: A38

**Cross Street** 

<u>Source</u>

Polk's City Directory

## MILLER AVE 1969

--- A A R R OVERPASS 417 APARTMENTS 1 STAAF ROBT JR 2 DENNY DAVID I 3 HEYDENS JOHN M 663-3211 4 SPEER PLTER 420 KNIGHT'S MARKET GRO NO3-6494 421 JONES AUTO DETAIL AUTO REPR 668-9811 423 GEE SUPER SERVICE NO8-9155 423% LOUIS CURT 429 WILSON ERNEST H . NO2-2436 433 CORNER GROCERY NO3-5612 --- SPRING BEGINS --- CHAPINS ENDS 500 SMITTY'S CATERING 665-6355 502 CHRIST THELMA MRS . NO3-0131 503 GARRIS JACK J . NO3-0270 504 BOURDAGES RADUL 665-7890 506 TSELIOS HARRY NO5-0868 507 GOLDEN FRED 662-1963 WILLIS ELLA MRS 662-3714 508 JAGER ROBT 663-2247 510 ENGLE PHYLLIS 511 HURST GEO 668-8311 514 MULHOLLAND PAULINE G MRS . NO3-5415 518 CAZEPIS NICHOLAS H . NO3-3468 522 KUNGES ANDREW . 665-0131 523 MORROW ROBT H . NO2-3886 524 KORZUCK NEIL R . NO2-3596 525 VACANT HUGHES MARY V --- FOUNTAIN BEGINS 601 DRAPER MICHL A CRAWFOOT JAMES 604 LUND SPENCER R 665-2413 605 HALL GEO A NO2-9397 606 HACKNEY CLYDE E ● 761-3343 607 CONLIN JULIA M 663-1311 609 BURCHFIELD COSETTE . SS WEST PARK 616 CRAMER DON J 761-9523 ENSLEY EDW 620 ESSLINGER CLARA A MRS . NO2-2943 622 CAVENDER TED M 761-1085 627 GIBSON RAY E 665-3230 628 NO RETURN 630 KELLEY VIRTIE MRS 769-3883 701 WEST PARK APTS 761-6768 1 TAYLOR VIRGINIA 662-5362 2 DAVIS FRED 3 SMITH HELEN 4 SMITH BETTY J 769-3673 5 NO RETURN 6 NO RETURN 7 WOLLEY GEO 761-1580 8 HYLLENBREN ANDERS 769-0915 9 SMITH GERALD 10 DENTIL GEO 11 BEMIS R D 665-2274 12 CLEMANS FRED

**Cross Street** 

<u>Source</u>

Polk's City Directory

### MILLER AVE 1969

203 MILLER AV-CONTD WEST PARK APTS-CONTD 14 LACKEY JAMES A 15 KRIBS Z 16 SHARPE R A 971-3240 17 PONICKI JOE 18 LELAND SUSAN 761-9453 19 VACANT 20 FIELDING DAN 21 TROWBRIDGE WILLETT 22 COREY LAWRENCE 663-7497 23 GOTTSMAN R STREET CONTINUED 706 GRYGIEL MARY K MRS . ND8-7546 LUTZ RONALD 668-7819 707 YOUNG ROBT 769-4172 710 HOFFMAN GWENDOLYN 761-4920 713 BAXTER ROBT 769-3287 714 MASON WESLEY . NO8-9052 --- MINER BEGINS 715 KUHN RICHD A . NO3-2984 717 SCHNEIDER HENRY . NO8-6784 WEBBER MARGT MRS 663-9089 724 MILES JESSE 727 VACANT REAR BURROUGHS EARL 761-2537 728 BOSTIC FRANK E . NO5-6619 730 DAVIS CECIL C . NO2-3319 734 JACKSON GEO W . NO2-1632 736 CRUMB CHARLES D VACANT 737 UPATNIEKS OJARS 665-4551 738 FLOWERS WM E JR . NO3-5698 743 WEBSTER LEANER MRS 663-9069 --- GOTT BEGINS 801 ARBOR PARK APTS 662-7787 1 SAVAGE VIRGINIA 2 MULLINGS RYLAND 665-6074 3 NO RETURN 4 MARTIN JOSEPHINE 5 STILWELL RUTH 769-5445 6 STEWART EDW 7 FARRAR SANDRA 8 MARCHESE ANTHONY G 662-6181 9 VACANT 10 CONRAD GARRIE MRS 11 BABIAK ZELAGID 761-7744 12 HAYWOOD GREGORY T 769-5426 14 MARCHESE THEO 662-6181 15 SMITH BOBBY 16 BREWER ROSS 769-5524 17 PRANTNER KARL 18 CHESTER GORDON 805 BEHNKE WM G . 665-3446 806 EZELL EVAN T 665-4720 GIBBS W TOMMY 665-4096 809 GOETZE LAWRENCE A . 663-5872 812 DRAKE ALLEN R . 761-0574 813 BUSH MICHL E 761-8254 816 MC NAMARA LED F . 665-2701 819 HOELZER ALF L . 662-4246 820 BILL'S KORNER GROCERY NO2-0013 825 BIEDERMAN JOHN C . 663-5209

Reiche Hilde 663-9975
429 Wilson Ernest H @ NO2-2436
433 Corner Grocery NO3-5612
Spring begins
Chapins ends
500 Vacant
502 Christ Thelma Mrs © NO3-0131
503 Garris Jack L @ NO3-0270
504 Ayan Geo V ⊚ NO8-9813
Erickson Jas
506 Pydyn Jan © NO8-6988
507 Crippen Emma K Mrs @ NO2-1993
Bohrmann Dieter
508 Egos Govart @ NO3-2216
510 Hurst Geo H @ NO8-8311
511 Mount Jos H NO5-6771
514 Mulholland Pauline G Mrs ®
NO3-5415
518 Cazepis Nicholas H @ NO3-3468
522 Vacant
523 Morrow Robt H @ NO2-3886
524 Korzuck Neil R @ NO2-3596
525 Bohnet Emma Mrs © NO2-7605
Fountain begins
ss West Park
601 Headly Peter D
604 Ottmar LaVerne C   NO3-4817
605 Hall Geo A @ NO2-9397
606 Hackney Clyde D ® NO3-4591
607 Conlin Julia M NO3-1311
609 Burchfield Cosette   NO3-2143
616 Dwyer Mabel L Mrs © NO3-0426
620 Esslinger Clara A Mrs @ NO2-2943
622 Barron Roy NO2-2481
627 Wright Ernest H NO2-4360
628 Dorsey Frank D @ NO3-8264
630 Shetterly Lillian M Mrs ©
NO2-1957

Target Street

**Cross Street** 

**Source** 

Polk's City Directory

MILLER AVE 1964

13 MILLER AV-Contd 701 Haines Pearl G Mrs @ NO8-8117 Lonsberry Jas F 706 Grygiel Mary K Mrs @ NO8-7546 707 Ladish Thos P NO5-0284 Yurko Andrew W NO5-9830 710 Schneider Albert T NO3-4839 713 Haas Amanda Mrs @ NO8-6136 Trece Alma NO8-6136 714 Mason Wesley @ NO8-9052 Miner begins 715 Kuhn Richd A @ NO3-2984 717 Schneider Henry @ NO8-6784 Armbruster Nellie 668-8466 724 Roger Ruth Mrs Dameron Walter 727 Werk Wm T @ NO2-2358 Dow Edw R NO3-2106 Littlejohn Gertrude L Mrs 663-6442 728 Bostic Frank E @ NO5-6619 730 Davis Cecil C @ NO2-3319 734 Jackson Geo W @ NO2-1632 736 Nelson Bruce A NO5-0900 Cuervo Irlando A NO5-0734 737 Cooper Eunice I Mrs NO3-5584 Noyes Dorothy E @ 738 Flowers Wm E @ NO3-5698 743 Schenk Philip L Rev @ NO2-1832 Gott begins 801 Arbor Park Apartments Apartments: 1 McCullough John 663-7023 2 Bryant W Michl 3 Dybdahl Franklin E 665-2647 4 Conykeare Bruce 665-3812 5 Fairchild Richd L 663-1709 6 Grimes Richd M 662-6657 7 Pittman Spencer 8 Black Jas R jr 662-4896 9 Collins Jack R NO2-2964 10 Burgett Richd R 665-6679 11 Domke Albert E 662-4008 12 Polevoy Leonid S 665-2116 14 No return 15 Thomas Wm C NO3-5742 16 Sailstad Chas A 665-3925 18 Maier Harold G 668-6362 Street continued 805 Behnke Wm G @ 665-3446 806 Whitfield Ruth E Mrs NO3-6689 Horton Lary D NO5-4560 809 Goetz Lawrence A @ NO3-5872 812 Drake Allen R © 665-0762 813 Northrop Robt P © 665-8746 816 McNamara Leo F @ 665-2701 819 Hoelzer Alf L @ NO2-4246 820 Fox Mkt gro NO2-0013 825 Biederman John C @ 663-5209 829 Phillipp Roman H NO3-5895 833 Lemble Geo F @ NO2-8556 837 Schief Jacob F @ NO3-5443 Weber Carrie Mrs NO3-8184 Brooks begins N 7th ends 902 Gee Leslie M @ NO5-4228 905 Cahill Chas J NO2-0318 907 Harris Douglas H @ NO2-1437

			Sanford Harold E 4NO3-5027
	ER AV Contd	0	Samord Harold E 4NO3-5021
502	Christ Thelma Mrs ©		Hedstrom Gerald W ANO5-8202
502	ΔNO3-0131	1 8	Glaser Edw ANO2-6929
	Garris Jack J © ANO3-0270		Nathanson Milton L ANO3-6122
503	Garris Jack J @ 41003-0210		Gordon Stewart G ANO2-0085
	Ayan Geo V @ ANO8-9813		
506	Vacant	111	DuLong Perry L ANO5-6360
507	Crippen Emma K Mrs ©		Starr Mathew C ANO5-8577
0	ANO2-1993	14	Whitfield Aubrey ANO3-6689
	Haertl Rudolph K ANO3-8137	15	Curtis Guy ANO5-8319
	Haerti Rudolphi K 4NO3-0151	16	Greenherg Marshall ANO3-2094
508	Clark Arth A ANO5-6235		Waltz Theresa
510	Hurst Geo A @ ΔNO8-8311		
511	Mohrlock Gustave ⊚ △NO3-5405		Vacant
514	Mulholland Wm ⊚ 4NO3-4515	805	Behnke Wm G @ carp ANO8-9704
		806	Fuester Robt C ANO2-1260
518	Cazepis Nicholas H ⊚ 4NO3-3468		Flitman D V ANO3-6548
522	Seybold Carrie C Mrs	1	Worley Karron L ANO3-1670
	ΔNO2-2093	000	
523	Vacant		Gostze Laurence A ANO3-5872
	Korzuck Neil R © ANO2-3596		Lutz Elma A Mrs © △NO8-8098
		813	Place Ruth M Mrs
	Bohnet Emma Mrs © $\Delta NO3-5956$	816	Miller Flossie W Mrs ⊚
88	West Park		ΔNO5-5516
	Fountain begins	910	
601	Sublette Warren J @ 4NO5-6923	919	Hoelzer Aif L @ ANO2-4246
	Ottmar LaVerne C @ ANO3-4817		Miller L Michl
		820	Fox Mkt gro ANO2-0013
	Hall Geo A @ ANO2-9283		Biederman John C ⊚ 4NO3-5209
	Lee Ethel R Mrs ©		Schelske Claire L AWO3-5621
	Conlin Julla M ANO3-1460		Lemble Geo E ⊚ 4NO2-8556
	Burchfield Cossette ⊚ 4NO3-2143		
	Dwyer Mabel L Mrs ⊚	837	Schief Jacob F @ ANO3-5443
010			Weber Carrie Mrs ANO3-8194
	ANO3-0426		Brooks begins
620	Esslinger Claire Mrs ©		N 7th ends
	ΔNO2-2943	902	Wightman Robt J © ANO2-1919
622	Barron Roy ANO2-2481		
	Wright Ernest H ⊚ ANO2-4360	905	Kemp Norman E @ ANO2-6254
	Dorsey Frank D @ ANO3-8264		Harris Douglas H @ ANO2-1437
620	Chattanin Lillian M Mas 6	908	Losey Vivian M Mrs ©
630	Shetterly Lillian M Mrs ©		ΔNO3-4305
	ΔNO2-1957	911	Frost Neuman P ANO5-6319
701	Haines Pearl Mrs © △NO8-8117		
	Tolen Osben D jr ANO2-7004	920	Mack Elem Sch ANO2-0393
706	Grygiel Mary K Mrs ®		Maple Ridge ends
	ANO8-7546		Gee Harold F ANO5-5501
		1003	Pope Francis R ⊚ ANO2-3642
	Vacant	1027	Eliot JW ANO3-2655
	Mohr Davld		Snyder Excavating Co ANO2-2022
713	Haas Amanda Mrs © △NO8-6137	1101	Snyder Howard R @ ANO2-2022
714	Mason Wesley © ANO8-9052	4105	
	Minor begins		Redland Robt @ ANO5-7394
716			Rachham Don N @ 4NO2-4908
	Kuhn Richd A @ ANO3-2984	1120	Pryce C Russell @ △NO2-2974
717	Schneider Henry ⊚ ANO8-6784		Sedwick Lee M @ ANO2-1120
	Botchen Gregory ANO5-7129		Kilmer Joyce ANO3-5764
724	Harris Bros mason contrs	1146	
	ΔNO2-9361		Markeson Clarence ⊚ ANO3-3494
	Harrls Bertrum ⊚ ANO2-9361		Jury Wayne G ⊚ ANO5-1551
707	Werk Wm T @ \$NO2-3358		Challancin Robt ANO3-6156
121		1205	George Jas C ⊚ ANO8-6354
	Dow Edw R ⊚ △NO3-1206		Contos John @ ANO3-6895
	Jahnke A Jas ANO2-6102		
	Dankle Event E & ANOS 0004	1210	Rose Harry J @ ANO3-1636
728	Bostic Frank E ⊚ ANO3-8284	1210	
728 730	Krueger Erwin F @ ANO2-7351	1213	Layher Richd L @ △NO3-8179
730	Krueger Erwin F ⊚ 4NO2-7351	1213	Layher Richd L @ △NO3-8179
730 732	Krueger Erwin F @ 4NO2-7351 No Return	1213	Layher Richd L @ ANO3-8179 Clark Virginia J Mrs @
730 732 734	Krueger Erwin F © 4NO2-7351 No Return No Return	1213 1217	Layher Richd L @ ANO3-8179 Clark Virginia J Mrs @ Wesley ends
730 732 734 736	Krueger Erwin F © 4NO2-7351 No Return No Return No Return	1213 1217	Layher Richd L @ ANO3-8179 Clark Virginia J Mrs @ Wesley ends Wuerfel Ida M Mrs @ ANO8-6187
730 732 734 736 737	Krueger Erwin F © ANO2-7351 No Return No Return No Return Cooper Eunice I Mrs ANO3-5584	1213 1217 1305	Layher Richd L @ \$NO3-8179 Clark Virginia J Mrs @ Wesley ends Wuerfel Ida M Mrs @ \$NO8-6187 Domeier Karl W \$NO8-6187
730 732 734 736 737	Krueger Erwin F © ANO2-7351 No Return No Return No Return Cooper Eunice I Mrs ANO3-5584	1213 1217 1305 1308	Layher Richd L @ \$\DANGO3-8179\$ Clark Virginia J Mrs @ \text{Wesley ends} Wuerfel Ida M Mrs @ \$\DANGO8-6187\$ Domeier Karl W \$\DANGO8-6187\$ Goetz Robt O @ \$\DANGO3-0738\$
730 732 734 736 737 738	Krueger Erwin F © 4NO2-7351 No Return No Return No Return Cooper Eunice I Mrs 4NO3-5584 Flowers Wm E © 4NO3-5698	1213 1217 1305 1308	Layher Richd L @ \$NO3-8179 Clark Virginia J Mrs @ Wesley ends Wuerfel Ida M Mrs @ \$NO8-6187 Domeier Karl W \$NO8-6187
730 732 734 736 737 738	Krueger Erwin F @ ANO2-7351 No Return No Return No Return Cooper Eunice I Mrs ANO3-5584 Flowers Wm E @ ANO3-5698 Schenk Phillip L Rev @	1213 1217 1305 1308	Layher Richd L @ \$\DANO3-8179\$ Clark Virginia J Mrs @ \text{Wesley ends} Wuerfel Ida M Mrs @ \$\DANO8-6187\$ Domeier Karl W \$\DANO8-6187\$ Goetz Robt O @ \$\DANO3-0738\$ Hall Ada B @ \$\DANO2-0045\$
730 732 734 736 737 738	Krueger Erwin F © ΔNO2-7351 No Return No Return No Return Cooper Eunice I Mrs ΔNO3-5584 Flowers Wm E © ΔNO3-5698 Schenk Phillip L Rev © ΔNO2-1832	1213 1217 1305 1308	Layher Richd L @ \$\DANO3-8179\$ Clark Virginia J Mrs @ Wesley ends Wuerfel Ida M Mrs @ \$\DANO8-6187\$ Domeier Karl W \$\DANO8-6187\$ Goetz Robt O @ \$\DANO3-0738\$ Hall Ada B @ \$\DANO2-0045\$ Bakeman Jas \$\DANO3-6345\$
730 732 734 736 737 738 743	Krueger Erwin F © \$\Delta\$NO2-7351 No Return No Return No Return Cooper Eunice I Mrs \$\Delta\$NO3-5584 Flowers Wm E © \$\Delta\$NO3-5698 Schenk Phillip L Rev © \$\Delta\$NO2-1832 Gott begins	1213 1217 1305 1308 1309	Layher Richd L @ \$\Delta NO3-8179\$ Clark Virginia J Mrs @ Wesley ends Wuerfel Ida M Mrs @ \$\Delta NO8-6187\$ Domeier Karl W \$\Delta NO8-6187\$ Goetz Robt O @ \$\Delta NO3-0738\$ Hall Ada B @ \$\Delta NO2-0045\$ Bakeman Jas \$\Delta NO3-6345\$ Davis Ledru E \$\Delta NO2-0045\$
730 732 734 736 737 738 743	Krueger Erwin F © ANO2-7351 No Return No Return No Return Cooper Eunice I Mrs ANO3-5584 Flowers Wm E © ANO3-5698 Schenk Phillip L Rev © ANO2-1832 Gott begins Parkview Apartments	1213 1217 1305 1308 1309	Layher Richd L @ ΔNO3-8179 Clark Virginia J Mrs @ Wesley ends Wuerfel Ida M Mrs @ ΔNO8-6187 Domeier Karl W ΔNO8-6187 Goetz Robt O @ ΔNO3-0738 Hall Ada B @ ΔΝΟ2-0045 Bakeman Jas ΔΝΟ3-6345 Davis Ledru E ΔΝΟ2-0045 No Return
730 732 734 736 737 738 743	Krueger Erwin F © \$\Delta\$NO2-7351 No Return No Return No Return Cooper Eunice I Mrs \$\Delta\$NO3-5584 Flowers Wm E © \$\Delta\$NO3-5698 Schenk Phillip L Rev © \$\Delta\$NO2-1832 Gott begins	1213 1217 1305 1308 1309	Layher Richd L @ ΔNO3-8179 Clark Virginia J Mrs @ Wesley ends Wuerfel Ida M Mrs @ ΔNO8-6187 Domeier Karl W ΔNO8-6187 Goetz Robt O @ ΔNO3-0738 Hall Ada B @ ΔΝΟ2-0045 Bakeman Jas ΔΝΟ3-6345 Davis Ledru E ΔΝΟ2-0045 No Return Bielby Carl A @ ΔΝΟ2-4922
730 732 734 736 737 738 743	Krueger Erwin F © ANO2-7351 No Return No Return No Return Cooper Eunice I Mrs ANO3-5584 Flowers Wm E © ANO3-5698 Schenk Phillip L Rev © ANO2-1832 Gott begins Parkview Apartments	1213 1217 1305 1308 1309 1311 1316 1322	Layher Richd L @ \$\Delta NO3-8179\$ Clark Virginia J Mrs @ \text{Wesley ends}\$ Wuerfel Ida M Mrs @ \$\Delta NO8-6187\$ Domeier Karl W \$\Delta NO3-0738\$ Hall Ada B @ \$\Delta NO2-0045\$ Bakeman Jas \$\Delta NO3-6345\$ Davis Ledru E \$\Delta NO2-0045\$ No Return Bielby Carl A @ \$\Delta NO2-4922\$ Sinelli Louis P @ \$\Delta NO3-6620\$
730 732 734 736 737 738 743 801 1	Krueger Erwin F © ΔNO2-7351 No Return No Return Cooper Eunice I Mrs ΔNO3-5584 Flowers Wm E © ΔNO3-5698 Schenk Phillip L Rev © ΔNO2-1832 Gott begins Parkview Apartments Burchard Chas W ΔNO3-6347 Brooke DeForrest ΔNO3-7275	1213 1217 1305 1308 1309 1311 1316 1322 1328	Layher Richd L @ \$\Delta NO3-8179\$ Clark Virginia J Mrs @ \text{Wesley ends}\$ Wuerfel Ida M Mrs @ \$\Delta NO8-6187\$ Domeier Karl W \$\Delta NO8-6187\$ Goetz Robt O @ \$\Delta NO3-0738\$ Hall Ada B @ \$\Delta NO2-0045\$ Bakeman Jas \$\Delta NO3-6345\$ Davis Ledru E \$\Delta NO2-0045\$ No Return Bielby Carl A @ \$\Delta NO2-4922\$ Sinelli Louis P @ \$\Delta NO3-6620\$ Eskin Max @ \$\Delta NO8-9801\$
730 732 734 736 737 738 743 801 1 2	Krueger Erwin F © ΔNO2-7351 No Return No Return No Return Cooper Eunice I Mrs ΔNO3-5584 Flowers Wm E © ΔNO3-5698 Schenk Phillip L Rev © ΔNO2-1832 Gott begins Parkview Apartments Burchard Chas W ΔNO3-6347 Brooke DeForrest ΔNO3-7275 McClammy Herbert ΔNO2-7484	1213 1217 1305 1308 1309 1311 1316 1322 1328	Layher Richd L @ \$\Delta NO3-8179\$ Clark Virginia J Mrs @ \text{Wesley ends}\$ Wuerfel Ida M Mrs @ \$\Delta NO8-6187\$ Domeier Karl W \$\Delta NO8-6187\$ Goetz Robt O @ \$\Delta NO3-0738\$ Hall Ada B @ \$\Delta NO2-0045\$ Bakeman Jas \$\Delta NO3-6345\$ Davis Ledru E \$\Delta NO2-0045\$ No Return Bielby Carl A @ \$\Delta NO2-4922\$ Sinelli Louis P @ \$\Delta NO3-6620\$ Eskin Max @ \$\Delta NO8-9801\$
730 732 734 736 737 738 743 801 1 2 3	Krueger Erwin F © ΔNO2-7351 No Return No Return No Return Cooper Eunice I Mrs ΔNO3-5584 Flowers Wm E © ΔNO3-5698 Schenk Phillip L Rev © ΔNO2-1832 Gott begins Parkview Apartments Burchard Chas W ΔNO3-6347 Brooke DeForrest ΔNO3-7275 McClammy Herbert ΔNO2-7484 Padula Chas A	1213 1217 1305 1308 1309 1311 1316 1322 1328	Layher Richd L @ \$\Delta NO3-8179\$ Clark Virginia J Mrs @ \text{Wesley ends}\$  Wuerfel Ida M Mrs @ \$\Delta NO8-6187\$ Domeier Karl W \$\Delta NO3-0738\$ Hall Ada B @ \$\Delta NO2-0045\$ Bakeman Jas \$\Delta NO3-6345\$ Davis Ledru E \$\Delta NO2-0045\$ No Return Bielby Carl A @ \$\Delta NO2-4922\$ Sinelli Louis P @ \$\Delta NO3-6620\$ Eskin Max @ \$\Delta NO8-9801\$ Moon Jerry W \$\Delta NO2-6928\$
730 732 734 736 737 738 743 801 1 2 3	Krueger Erwin F © ΔNO2-7351 No Return No Return No Return Cooper Eunice I Mrs ΔNO3-5584 Flowers Wm E © ΔNO3-5698 Schenk Phillip L Rev © ΔNO2-1832 Gott begins Parkview Apartments Burchard Chas W ΔNO3-6347 Brooke DeForrest ΔNO3-7275 McClammy Herbert ΔNO2-7484	1213 1217 1305 1308 1309 1311 1316 1322 1328	Layher Richd L @ \$\Delta NO3-8179\$ Clark Virginia J Mrs @ \text{Wesley ends}\$ Wuerfel Ida M Mrs @ \$\Delta NO8-6187\$ Domeier Karl W \$\Delta NO8-6187\$ Goetz Robt O @ \$\Delta NO3-0738\$ Hall Ada B @ \$\Delta NO2-0045\$ Bakeman Jas \$\Delta NO3-6345\$ Davis Ledru E \$\Delta NO2-0045\$ No Return Bielby Carl A @ \$\Delta NO2-4922\$ Sinelli Louis P @ \$\Delta NO3-6620\$ Eskin Max @ \$\Delta NO8-9801\$

**Target Street** 

Polk's City Directory

### MILLER AVE 1955

Fountain begins 601∆Tiplady Wm J ⊚ 604\Ottmar LaVerne C 0 ∆Junttonen Benj E 605 No Return 606∆Lee Ethel R Mrs 609\Durchfield Cosette 0 616∆Dwyer L Mabel Mrs о́ 620∆Esslinger Carl W ⊚ 622∆Barron Roy ss West Park 627∆Wright Ernest A 628∆Dorsey D Frank ⊚ 630∆Shetterly Lillian M Mrs @ 7014 Haines Paul S ⊚ ΔElliott Harold J 706∆Grygiel Mary K Mrs △Phillips Ormond 707∆Brown Mary Mrs ⊚ 710ΔO'Rourke Jas D Zimmerman Dale ∆Warrum Etta J 713∆Haas Amanda Mrs 0 714&Frederick Rosina H Mrs ⊚ AGerstler Theo H Miner begins 715∆Kuhn Richd A ⊚ 717∆Schneider Henry ⊚ AKesler Melvin J 724∆Hale Eliz S Mrs ⊚ Powell Geo 7274Schlanderer Louise Mrs ⊚ ∆Werk Wm T ⊚ ∆Dow Edw R AJohnke Aug J 728∆Lau Conrad N ⊚ 730∆Krueger Erwin F ⊚ 732 Lindemann Julius w o 734∆Jenpersen Elmer C @ 736∆Smith Olive A ⊚ 737∆DeGrow Harold D ⊚ 738∆Flowers Wm E ⊚ 743∆Schenk Philip L Rev ® Gott begins 8014Kugel Thos L 805∆Behnke Wm G ⊚ carp 806∆Gerstler Ruth L Mrs ⊚ 809∆Goetze Lawrence A 0 8124Lutz Elma R Mrs 💿 813 A Place Ruth M Mrs 🎯 816∆Laubengayer Edwin J @ 819∆Hoelzer Alf L ⊚ 820∆Fox Everett F gro

ALI

Polk's City Directory

### MILLER AVE 1951

504 Δ White Sidney J 506 Δ Ahling Henry W

JUJ4 171011 1001

507∆Crippen Sherburn T ⊚

508∆Hakala Wm T ⊚

510∆Hurst Geo H ⊚

511 A Hitchcock James R

514∆Mulholland Wm ⊚

518 A Hertchen Louisa C

Mrs ®

522∆Seybold Carrie C Mrs

523∆Frye Clara E Mrs ⊚

524∆Korzuck Neil R ⊚

525∆Bohnet Emma Mrs ⊚

Fountain begins

601 \( \Delta\) Tiplady Wm J \( \Tilde{\omega}\)

604∆Ottmar LaVerne C ⊚ 605∆Hall Geo A

606∆ Hadley Paul J ⊚

607 No Return

609ABurchfield Lillian M

Mrs. @

616∆Dwyer Bruce K ⊚

620∆Esslinger Carl W ⊚

622∆Barron Roy

ss West Park

627∆Wright Willard ⊚

628△Dorsey Frank D ⊚

630∆Shetterly Lillian M

Mrs

701∆Haines Mary K Mrs ⊚

706∆Grygiel Mary K Mrs

ΔPhillips Ormond 707ΔBrown Mary Mrs

710\(\Delta\)Hense Gilbert A

VanValkenburg Dalton

713∆Haas Amanda Mrs ⊚

714∆Frederick Jos J ⊚

Miner begins

715∆Kuhn Richd A ⊚

717∆Schneider Henry ⊚

AToney Karl N

724AHale Eliz S Mrs @

Doll Thos H

△Pettit Keith

727∆Schlanderer Edw ⊚

Werk Wm T

728∆Lau Conrad N ⊚

### MILLER AVE 1951

MILLER AV--Contd 730∆Krueger Erwin F ⊚ 732 Lindemann Julius W 🕲 734∆Jespersen Elmer C ⊚ 736∆Smith Olive A ⊚ ASteinway Y Fredk 737 Vacant 7384 Tucker Howard C 743∆Schenk Philip L Rev ⊚ Gott begins 801∆Hopkins Wm F 805∆Behnke Wm G ◎ 806∆Gerstler Ruth L Mrs ∆Lutz Wilbur C 809AGoetze Lawrence A 812∆Lutz Ernest H ⊚ 813∆Place Ruth M Mrs ⊚ 814 Laubengayer Edwin J 819∆Hoelzer Alf L ⊚ Titmus Ernest 820AFox Everett F gro 825∆Biederman John C ⊚ 829 Vacant 833∆Schlecht Geo F ◎ 837∆Schief Jacob F ⊚ Brooks begins N 7th ends 902∆Wightman Robt J ⊚ 905∆Kemp Norman E ⊚ 907∆Harris Douglas H ⊚ 908 Losey Vivian M Mrs ns∆Mack Christian Sch 911&Creal Cecil O @ Maple Ridge ends 1001 A Maheras Nicholas D ⊚ 1003∆Pope Francis R ⊚ 1027 Siler Thos D 1101&Snyder Excavating Co Snyder Howard R @ 1105∆Jchnson Bill J ⊚ 11074Rackham Donald N ⊚ 1120∆Pryce C Russell ⊚ 1128∆Sedwick Leo M 1201∆Hall Cady L @ 1205∆George James ⊚ 1209A Pateros Louis J ⊚ 1213∆Layher Richd L ⊚ 1217 AMcLaughlin Patk L ⊚ Wesley ends

1205 A Wijerfel Paul Rev @

Polk's City Directory

```
1118∆Anielewski Henry @
1122∆Kabri Reuben L @
1123∆Avery Eula V Mrs
1125∆Lepard Olen L @
1128∠Lake Francis X @
1126∆Ephort Fdr H @
                                                                                                                                                                                                                                                       710△Audritsh Fred F © 713△Haas Fred G © 714△Frederick Jos J ©
                                                                                                                                                                                                                                                                                                                                                                                   Miner begins
                                                                                                                                                                                                                                                       7154Kuhn Richd A ①
7174Schneider Henry ②
7244Hale Eliz S Mrs
Neff Thos A
Doll Thos H
                11282-Lake Francis X ①
11294-Bohnet Edw H ①
1132 Kazda Louis F
11334-Knapp Ida C ②
11354-Willer Mandel H
11364-VanWinkle Matthew
11374-Rouse Louis J ②
11394-Wing A ③
11104-Waterman Marrin H
                                                                                                                                                                                                                                                        7274Schlanderer Edw 6
4Stevens Robt W
7284Lau Conrad N 6
                                                                                                                                                                                                                                                    728 Lau Conrad N @
730 Mueller Wellace N
732 Dixon Wm
Lindemann Julius W
734 Lespersen Elmer C @
736 ASmith Olive A @
737 Leskin Max @
738 ATucker Howard C
743 ASchenk Philip Rev @
Gott begins
                  11404Waterman Mervin H @
                                                                                                                                  Wells intersects
                  MILLER AV-From 300 N Main
west and northwest beyond War-
                       ren
107 \( \Delta \) Hoaglin Edw T (\overline{0})
\( \Delta \) Hoaglin Mason H
\( \Delta \) Ann Arbor Mfrs Supply Co
111 \( \Delta \) Hoaglin's Pie Shop
114 Price Chas A (\overline{0})
115 \( \Delta \) Jones Ronnie
                                                                                                                                                                                                                                                       801\(\triangle Rankin Flora E \overline{\text{0}}\)
805\(\triangle Behnke Wm G \overline{\text{0}}\)
806\(\triangle Gerstler Ernest A \overline{\text{0}}\)
809\(\triangle Goetze Lawrence A \)
812\(\triangle Lutz Ernest H \overline{\text{0}}\)
813\(\triangle Winslow Mins L \overline{\text{0}}\)
816\(\triangle Laubengayer Edwin J \overline{\text{0}}\)
819\(\triangle Holzer Alf L \overline{\text{0}}\)
820\(\triangle Alartman Howard B gro \)
825\(\triangle Rederman John C \overline{\text{0}}\)
                       116\( \text{Herrier Herman D } \emptyset{0} \)
118\( \text{Arosentrater Herry P} \)
121\( \text{Beahan Frances J Mrs } \emptyset{0} \)
N Ashley intersects
202\( \text{Haisch's Service Sta filling} \)
                    202\( \text{Ataisch's Service Sta filling sta} \)
206\( \text{Ataisch Manselman Geo C \)
207 Thompson Hale C
208 Walters Paul
209 Guthrie Wm A
\( \text{Aprochnow Violet } \)
210 Dean Della Mrs
212\( \text{Avisel Clarence A} \)
213\( \text{Carras Wm S } \)
212\( \text{Atavender Geo E} \)
220\( \text{Schleicher Wm F } \)
\( \text{N ist intersects} \)
300\( \text{Ann Arbor Dairy Co (barn)} \)
303\( \text{Dixie Window Cleaning Co} \)
\( \text{Astterfield Cleo} \)
401\( \text{Aprocham Schleicher Vm Dairy Co (whole)} \)
beer
                                                                                                                                                                                                                                                        825∆Biederman John C
829∆Schlecht Geo F ⊚
837↓Schief Jacob F ⊚
                                                                                                                                                                                                                                                                                                                                                                           Brooks begins
N 7th ends
                                                                                                                                                                                                                                                       902\(Delta\) Wightman Robt J \(\tilde{\text{90}}\)
905\(Delta\) Carr Wm F
907\(Delta\) Harris Douglas H \(\tilde{\text{90}}\)
908\(Delta\) Losey Glenn A \(\tilde{\text{90}}\)
ns\(Delta\) Mack Christian Sch
911\(Delta\) Creal Cecil O \(\tilde{\text{9}}\)
Maple Ridge ends
                                                                                                                                                                                                                                                Maple Ridge of 1001 AMaheras Nick D  
1003 ATinnin Jack  
1027 ASiler Thos D  
1101 ASnyder Excavating Co  
Snyder Howard R  
1107 ALimpert Mabel L Mrs  
1120 AJones Oscar F  
1128 ASedwick Leo M  
1201 ASimmons Clifford H  
1205 AMCEWAN Robt  
1209 APatoros Louis J  
1213 AKillebrew Jos B  
1217 APechles Robt  
Wesley  
Wesley  

                         4104Cornwell Frank I coal
                                                                                                                                       AARR everpass
                     AARR everpass

AARR everpass

AARR everpass

ANATH  

AARR everpass

429 APR  

ABR  

AARR everpass

429 APR  

ABR  

AARR everpass

429 APR  

ABR  

AARR everpass

421 APR  

AARR everpass

421 APR  

AARR everpass

421 APR  

422 APR  

ABR  

AARR everpass

421 APR  

422 APR  

ABR  

AARR everpass

421 APR  

422 APR  

ABR  

AARR everpass

423 APR  

424 APR  

ABR  

425 APR  

ABR  

AARR everpass

428 APR  

429 APR  

ABR  

429 APR  

ABR  

429 APR  

ABR  

429 APR  

ABR  

429 APR  

429 APR
                                                                                                                                                                                                                                                                                                                                                                                       Wesley ends
                                                                                                                                                                                                                                                 13054Wuerfel Paul Rev ⑩
13094Brennan John C ⑩
13114Cummings S Fred jr
Linda Vista ends
                   Chapin ends
500 Knapp Wm
502 George Jas ©
Christ Thelma Mrs
503 AMohrlock Gustave
504 Ayan Geo V ©
506 Ahling Henry W
507 ACrippen Sherburn T ©
508 AHakala Wm T ©
510 AHurst Geo H
511 AHitchcock Ray J
514 AMulholland Wm ©
518 AHertchen Louisa C Mrs ©
522 ASeybold Edw ©
523 AFrye Clara E Mrs ©
523 AFrye Clara E Mrs ©
524 AKorzuck Paul ©
525 ABohnet Chas ©
Fountain begins
601 ATiplady Wm J ©
                                                                                                                                                       Chapin ends
                                                                                                                                                                                                                                                  1491∆Fraser Wm A @
1405⊅Hellner Edw F ®
City limits
                                                                                                                                                                                                                                                  Newport rd begins
15214 Schallhorn Emil A ①
                                                                                                                                                                                                                                                  landscape gdnr
15412Betts Wesley 

15532Betts Esmond G 

15534Partman Jacob L 

15932Wahr J Jos 

16052Staudenmaier Clarence
                                                                                                                                                                                                                                                 1631 Noles John R
1645 Vacant
1692 Steeb Chas W ①
1788 Vacant
                    601\(\Delta\) Tiplady Wm J \(\overline{0}\)
604\(\Delta\) Ottmar LaVerne C \(\overline{0}\)
605\(\Delta\) Lonskey Chas P
606\(\Delta\) King Walter G
607\(\Delta\) Hedlesky John jr
609\(\Delta\) Burchfield Lillian M Mrs \(\overline{0}\)
616\(\Delta\) Hakala Edwin U \(\overline{0}\)
620\(\Delta\) Esslinger Carl W \(\overline{0}\)
622\(\Delta\) Aili Isaac W
85 West Park
                                                                                                                                                                                                                                                  1880 4 Steeb Rolland A @
1881 4 Martin Earl W @
William R av begins
                                                                                                                                                                                                                                                   1520 Vacant
                                                                                                                                                                                                                                                  1990△Graf Alf A ⊚
2110△Northrup Benj F ⊚ pntr
Hanselman Edw
                                                                                                                                                                                                                                                                                   Bigbee Aibert
                    622AAII Isaac W
ss West Park
627AKeppler Wm M
628AShetterly J Albert ©
630 Shetterly Lillian M Mrs
701AHaines Paul S ©
706AGrygiel Anton © tailor
707ABrown Mary Mrs
                                                                                                                                                                                                                                                                                                                                                                         Fulmer begins
                                                                                                                                                                                                                                                   2220 Exelby Jos
                                                                                                                                                                                                                                                 AColeman Leonard ©
1222 Arnold Edw ©
2250AChristensen Paul E ©
                                                                                                                                                                                                                                              Franklin av beging
2050/2 Carpenter Chas @
IDOM CHADE
                                                                                                                                                                                                                                                                                                                                                            Draperies •
```

**Target Street** 

**Cross Street** 

<u>Source</u>

Polk's City Directory

```
MIN ALLDON DIMEOTORE
 500 Mardlin Frank E
500 Mardlin Frank E
Cassolios Aristomanis ©
502\(^1\) George Jas \(^0\)
Christ Thelma Mrs
503 Mohrlock Gustave
504\(^1\) Vogel Raymond W \(^0\)
506 Folts Ezra J
507\(^1\) Crippen Sherburn T \(^0\)
508\(^1\) Hakala Faunie Mrs
510\(^1\) Reganall Fannie Mrs
511\(^1\) Hitchcock Ray J
514\(^1\) Mulholland Wm \(^0\)
518\(^1\) Hertchen Jos M \(^0\)
 5184Hertchen Jos M ©
5224Seybold Edw ©
523 Frye Clara E Mrs ©
5244Korzuck Paul ©
5254Bohnet Chas ©
                                                                              Fountain begins
6014Tiplady Wm J © 6044Pearsail Fred W 6054Burchfield Lillian M Mrs © 6064Mann Edna Mrs ©
606△Mann Edna Mrs ©
616△Brown Henry D ©
Canter Edw E
620△Esslinger Carl W ©
622 Higley Dale O
ss West Park
627 Gronenberg Neil
628△Shetterly J Albert ©
630 Shetterly Lillian M Mrs
701△Haines Paul S ©
Elliott Jas
706△Grygiel Anton ⑨ tailor
707△Brown Fred ⑨
710 Miller Conrad E
713△Haas Fred G ⑩
714△Frederick Jos J ⑩
                                                                                         Miner begins
 715 Japinga Russell
           ADascola Dom D
 71745chneider Henry @
7244Hale Eliz Mrs @
Neff Thos A
Doll Thos H
  7274Schlanderer Edw @
Kulbicki Walter B
7374Wandel Geo ©
7384Sweet Harold A
7434Schenk Philip L ©
Got

801 Adamscheck Augusta W ©

ARankin Flora E

805ABehnke Wm G ©

806AGerstler Ernest A

Crawford Chas W

809AGoetze Lawrence A

812ALutz Ernest H ©

816ALaubengayer Edwin J ©

816ALaubengayer Edwin J ©

Collica Philip W

820 Webb's Mkt gro

825 Biederman John C ©

829 Smith Donald G

Jahnke Aug J

837ASchief Jacob F ©
                                                                                             Gott begins
   8374Schief Jacob F @
                                                                                     Brooks begins
                                                                                N Seventh ends
   902∆Wightman Robt J ◎
  905\(^Carr\) Wm F
907 Harris Douglas H @
908\(^Losey\) Glenn A
ns\(^Mack\) Christian Sch
911\(^Creal\) Cecil O @
                                                                        Maple Ridge ends
10014Tilford Robt B
10034Agler Wm
10274Waldron Alex M
```

792 (19 <b>37</b> ) R. L. F	OLK & CO.'S
MILLER AV—Contd	727 Sehlanderer Edw @
220 Schleicher Wm F @	Schneeberger Ernest I
N First intersects	Malloy Howard M
300 Ann Arbor Dairy Co barn	728 Lau Conrad N ®
303 Williams Jessie Mrs	730 Blanks Raymond P
309 Cut Rate Oil Co fill sta	Dunlap Robt 732 Lindemann Julius W ®
Barnhart Geo D Dean John W trucking	Engelhardt Wm G
401 Frey Christ beer distributor	Haines Lewis E
410 Cornwell Frank I Coal (yds)	734 Jesperson Elmer C
Ann Arbor R R intersects	736 Smith Jesse L ®
417 Chaney Leo	737 Balhoff Ivan S
Cobb Sidney J ®	738 Sweet Harold A
Schaefer Carl	743 Schenk Philip L Schenk Ella R ©
418 Third Ward Bldg	Gott begins
420 Ty's Service Market gros and	801 Adamscheck Augusta @
meats	805 Behnke Wm G © 806 Gerstler Ernest A
421 Tiny's Smoke Shop 423 Radio Cab Co	806 Gerstler Ernest A
Wilke Jos W filling sta	809 Johlfs Alf C
429 Kern Eliz B Mrs ©	812 Lutz Ernest H @ 813 Libolt Wm B @
Fritz Herman J pntr	816 Laubengayer Edwin J ©
433 Corner Grocery The	819 Hoelzer Alf L @
Cazepis Harry	820 Severns Harley L gro
Spring begins	825 Wietzsch Herman G
Chapin ends	Brooks begins
500 Cossolias Aristomenas gro	829 Hohlenkant Melvin Reganall Glenn E
Cavanaugh Thos J	837 Jones Clyde E
502 George Jas 503 Bischoff Geo J ®	Seventh ends
Mohrlock Gustave	ns Christian Mack Sehool
504 Vogel Raymond W @	902 Wightman Robt J @
504 Vogel Raymond W © 506 Ragnier Bernard D	905 Pennington Parker O jr
507 Crippen Sherburn T (a)	907 Harris Douglas H ®
508 Bennett Lewis ®	908 Kruse Otto H @ 911 Creal Cecil O @
510 Saraw Mary P Mrs 511 Edman Ralph W	Maple Ridge ends
514 Mulholland Wm ®	City Limits
518 Hertchen Jos M ®	1001 Eardley Armand J
522 Sevbold Edw @	1003 Morrow John M
523 Frye Clara E Mrs ⊚	1027 Power Eug B
524 Korzuck Paul ®	1120 Pryce Hattie Mrs © 1128 Joachim Francis J
525 Bohnet Chas ®	Ladd Wales W
Fountain begins	1201 Smith Lawrence L @
601 Tiplady Wm J ®	1205 McEwan Robt
604 Craig Roy R Welke Conrad L	1209 Patores Mary A Mrs drsmkr
605 Burchfield Lillian M Mrs ©	Patores Louis J
606 Will L Kenneth	1213 Cross Foster L © 1217 Sheehan Danl F
616 Lange Frank W ®	Wesley av intersects
620 Esslinger Carl W © 622 Phelps Wiley C	1305 Wuerfel Paul Rev ®
622 Phelps Wiley C	Fasquelle Rowan
ss West Park 627 Brewer Wm J	1309 Burns Grace Mrs
628 Shetterly J Albert ®	Court Russell W
Lusk Elmer H	1320 Miller Bert J Linda Vista av ends
630 Shetterly Lillian M Mrs	1401 Sumner Emmons G ®
701 Haines Paul S ®	1405 Suma Herman D @
Spurgeon Chas H	Newport rd begins
706 Grygiel Anton © tailor	1521 Schallhorn Emil A @
707 Brown Fred © Hackett Edw	1541 Kreger Carl F trucking
710 Berdnick Anton	1541 Kreger Carl F trucking 1553 Colvin Thes S ©
Miller Conrad E	1575 Hartman Jacob L @
713 Haas Fred G ①	1593 Wahr J Jos ©
714 Frederick Jos J ®	1605 Staudenmaier Clarence © pntr
Miner begins	1629 Schlecht Jacob @ fruit
715 Warren Geo A	grower
Vetter Adolph A	1685 Loper Jasper G
717 Sohneider Henry concrete	1692 Steeb Chas W ®
contr	McPhee Orlo W 1884 Martin Earl W @ dairy
724 Desy Carl J	1884 Martin Earl W @ dairy 1990 Graf Alf A @
Rarnett Loren	
Barnett Loren Hale Oeo W ®	2030 Bradbury John D

ANN ARBOR DIRECTORY OF	HOUSEHOLDERS (1932) 69
421 Vacant	801 Adamscheck Augusta
423 Staebler Oil Co filling sta	Samekinger Clifford P
Schneider Harold	805 Behnke Wm G
429 Kern Eliz B Mrs	806 Hunt Mary E Mrs
Fritz Herman J	Hunt Lilllan G drsmkr
433 Davis Martha C Mrs	809 Green John P pntr
Spring begins	812 Lutz Ernest H
Chapin ends	813 Libolt Wm B pntr
500 Corner Grocery The	816 Laubengayer Edwin J
Cazepis Heracles	819 Winsor Jas G
502 Leach Frank S	820 Severns Harley L gro
503 Bischoff Geo J	825 Biederman Meno L Mrs
Mohrlock Gustave	Brooks begin
504 Vogel Raymond W	829 Pennington Parker O
506 Walker Aaron G	Ryan Andrew T
507 Crippen Sherburn T	837 Martin Jos E
508 Bennett Lewis	Seventh end
510 Saraw Mary P Mrs	902 Wightman Robt J
511 Huli Louisa B Mrs	905 Maugh Lawrence C
514 Mulholland Wm	907 Harris Douglas H
518 Hertchen Jos M	908 Kruse Otto H
522 Seybold Edw	911 Creal Cecil O
523 Frye Geo C	918 Steinmayer Conrad
524 Korzuck Paul bldg contr	ns Christian Mack School
525 Bohnet Chas	\ Maple Ridge end
Formtain begins	City Limit
601 Tiplady Wm J	1001 East Fredk W
604 Root Delmar	1093 Curran Edw O
Bartley John E	1027 Marquardt Wm
605 Burchfield Lillian M Mrs	1120 Pryce Hattie Mrs
006 Weitzel Werner	1128 Pearson Alex H Dr
616 Lange Frank W	1201 Smith Lawrence L
620 Esslinger Carl W	1205 Schosser Jos F
622 Henry Stanley J	1209 Enners Wm G
ss City Park	1213 Whitley Thos
627 Bemis Marvin G	1217 Finkbeiner Wm
628 Shetterly J Albert	Wesley av intersect
630 Shetterly Clifford W	1305 Wuerfel Paul Rev
701 Haines Paul S	1309 Schallhorn Julius E pntr
Cole Marvin	Anderson Oscar
706 Grygiel Anton tailor	Linda Vista av end
707 Brown Fred	1401 Sumner Emmons G
710 Dosey Frank H	1405 Suma Herman D
713 Haas Fred G	Newport rd begin
714 Frederick Jos J	ss 1 w Schallhorn Emil A
715 Graf Eliz R Mrs	1553 Colvin Thos S
717 Schneider Henry concrete	1575 Hartmann Jacob L
contr	1593 Wahr J Jos
724 Hale Geo W	1605 Staudenmaier Clarence
Proctor Sigmund K	1629 Schlecht Jacob fruit grower
Halm Clarence	1689 Whiteman Wm J fruit grower
727 Sehlanderer Edw	1692 Steeb Chas W
Warner Arth D	McPhee Orlo W
Dow Edw R	(Houses beyond not number
728 Prince John J	e <b>d</b> )
730 Robins Carl D	G
Keishner Aug W	MINER—From 714 Miller av north
732 Lindemann Julius W	to Pearl, 2 west Spring
734 Heatley Leo J	516 Savis Louis
736 Smith Jesse L	520 Jacobus Leona Mrs
737 Schmidt Theo	Felch intersects
738 Horning Wm F pntr	607 Harberd Lettie L Mrs
743 Schenk Philip L	611 Barth Wm S
Gott begins	612 Cossolias Constantine

Miller Manor 727 Miller Road Ann Arbor, MI 48103

Inquiry Number: 7279986.3

March 15, 2023

# **Certified Sanborn® Map Report**



### **Certified Sanborn® Map Report**

03/15/23

Site Name: Client Name:

Miller Manor Environmental Resources Group, Inc. 727 Miller Road 28003 Center Oaks Court Suite 106

Ann Arbor, MI 48103 Wixom, MI 48393-0000 EDR Inquiry # 7279986.3 Contact: Donald A Klingler



The Sanborn Library has been searched by EDR and maps covering the target property location as provided by Environmental Resources Group, Inc. were identified for the years listed below. The Sanborn Library is the largest, most complete collection of fire insurance maps. The collection includes maps from Sanborn, Bromley, Perris & Browne, Hopkins, Barlow, and others. Only Environmental Data Resources Inc. (EDR) is authorized to grant rights for commercial reproduction of maps by the Sanborn Library LLC, the copyright holder for the collection. Results can be authenticated by visiting www.edrnet.com/sanborn.

The Sanborn Library is continually enhanced with newly identified map archives. This report accesses all maps in the collection as of the day this report was generated.

### Certified Sanborn Results:

Certification # FB70-4156-9E95

**PO** # 9942

Project Miller Manor

### Maps Provided:

1972

1948

1931

1925

1916



Sanborn® Library search results

Certification #: FB70-4156-9E95

The Sanborn Library includes more than 1.2 million fire insurance maps from Sanborn, Bromley, Perris & Browne, Hopkins, Barlow and others which track historical property usage in approximately 12,000 American cities and towns. Collections searched:

Library of Congress

✓ University Publications of America

▼ EDR Private Collection

The Sanborn Library LLC Since 1866™

### **Limited Permission To Make Copies**

Environmental Resources Group, Inc. (the client) is permitted to make up to FIVE photocopies of this Sanborn Map transmittal and each fire insurance map accompanying this report solely for the limited use of its customer. No one other than the client is authorized to make copies. Upon request made directly to an EDR Account Executive, the client may be permitted to make a limited number of additional photocopies. This permission is conditioned upon compliance by the client, its customer and their agents with EDR's copyright policy; a copy of which is available upon request.

### **Disclaimer - Copyright and Trademark Notice**

This Report contains certain information obtained from a variety of public and other sources reasonably available to Environmental Data Resources, LLC. It cannot be concluded from this Report that coverage information for the target and surrounding properties does not exist from other sources. This Report is provided on an "AS IS", "AS AVAILABLE" basis. NO WARRANTY EXPRESS OR IMPLIED IS MADE WHATSOEVER IN CONNECTION WITH THIS REPORT. ENVIRONMENTAL DATA RESOURCES, LLC AND ITS SUBSIDIARIES, AFFILIATES AND THIRD PARTY SUPPLIERS DISCLAIM ALL WARRANTIES, OF ANY KIND OR NATURE, EXPRESS OR IMPLIED, ARISING OUT OF OR RELATED TO THIS REPORT OR ANY OF THE DATA AND INFORMATION PROVIDED IN THIS REPORT, INCLUDING WITHOUT LIMITATION, ANY WARRANTIES REGARDING ACCURACY, QUALITY, CORRECTNESS, COMPLETENESS, COMPREHENSIVENESS, SUITABILITY, MERCHANTABILITY, FITNESS FOR A PARTICULAR PURPOSE, TITLE, NON-INFRINGEMENT, MISAPPROPRIATION, OR OTHERWISE. ALL RISK IS ASSUMED BY THE USER. IN NO EVENT SHALL ENVIRONMENTAL DATA RESOURCES, LLC OR ITS SUBSIDIARIES, AFFILIATES OR THIRD PARTY SUPPLIERS BE LIABLE TO ANYONE FOR ANY DIRECT, INCIDENTAL, INDIRECT, SPECIAL, CONSEQUENTIAL OR OTHER DAMAGES OF ANY TYPE OR KIND (INCLUDING BUT NOT LIMITED TO LOSS OF PROFITS, LOSS OF USE, OR LOSS OF DATA), ARISING OUT OF OR IN ANY WAY CONNECTED WITH THIS REPORT OR ANY OF THE DATA AND INFORMATION PROVIDED IN THIS REPORT. Any analyses, estimates, ratings, environmental risk levels, or risk codes provided in this Report are provided for illustrative purposes only, and are not intended to provide, nor should they be interpreted as providing any facts regarding, or prediction or forecast of, any environmental risk for any property. Only an assessment performed by a qualified environmental professional can provide findings, opinions or conclusions regarding the environmental risk or conditions in, on or at any property.

Copyright 2023 by Environmental Data Resources, Inc. All rights reserved. Reproduction in any media or format, in whole or in part, of any report or map of Environmental Data Resources, Inc., or its affiliates, is prohibited without prior written permission.

EDR and its logos (including Sanborn and Sanborn Map) are trademarks of Environmental Data Resources, LLC or its affiliates. All other trademarks used herein are the property of their respective owners.

page 2

### Sanborn Sheet Key

This Certified Sanborn Map Report is based upon the following Sanborn Fire Insurance map sheets.



### 1972 Source Sheets



Volume 1, Sheet 11 1972



Volume 1, Sheet 13 1972

### 1948 Source Sheets



Volume 1, Sheet 13



Volume 1, Sheet 11 1948



Volume 1, Sheet 19 1948

### 1931 Source Sheets



Volume 1, Sheet 19 1931



Volume 1, Sheet 11 1931



Volume 1, Sheet 13 1931



Volume 1, Sheet 18 1925



Volume 1, Sheet 16 1925

### Sanborn Sheet Key

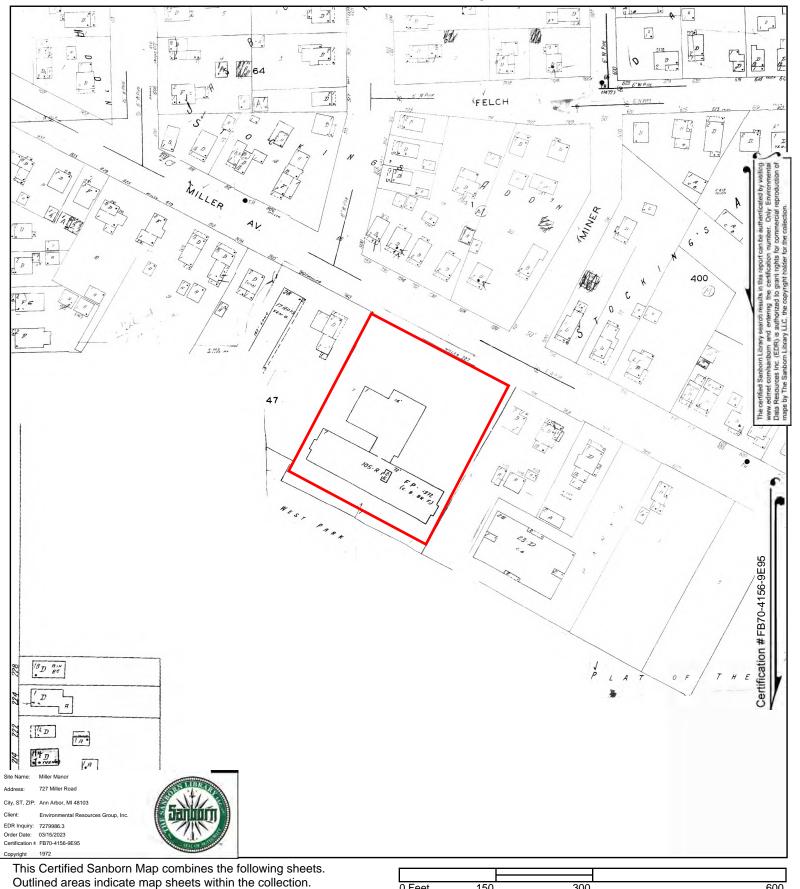
This Certified Sanborn Map Report is based upon the following Sanborn Fire Insurance map sheets.



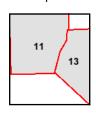


Volume 1, Sheet 30 1916

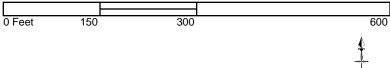






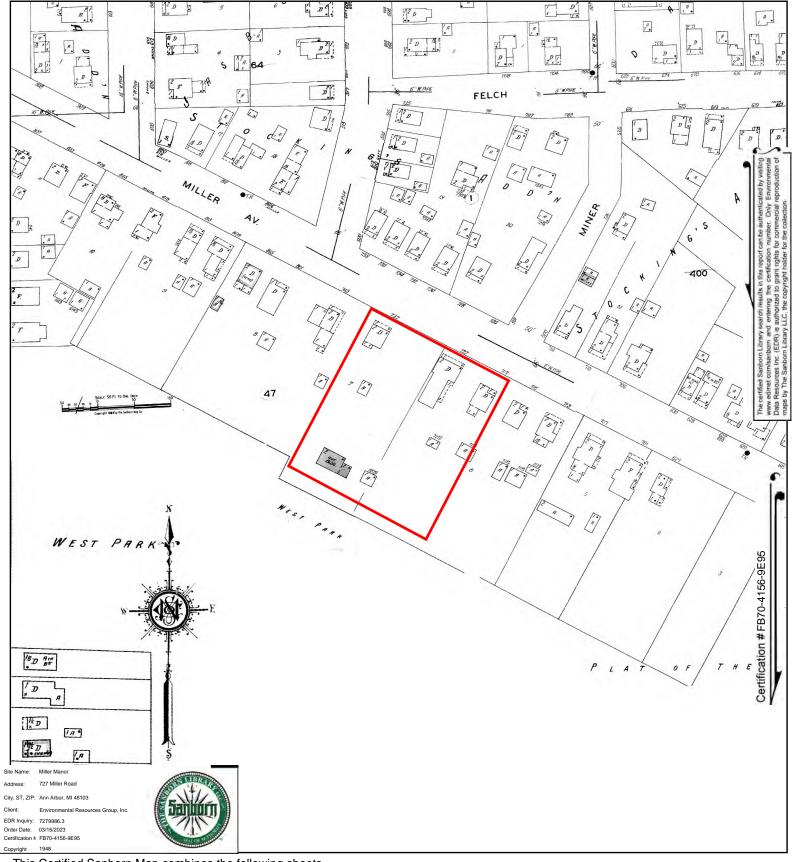


Volume 1, Sheet 13 Volume 1, Sheet 11



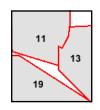
7279986 - 3 page 5



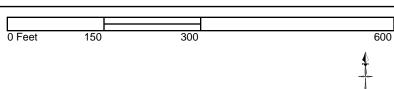


This Certified Sanborn Map combines the following sheets. Outlined areas indicate map sheets within the collection.

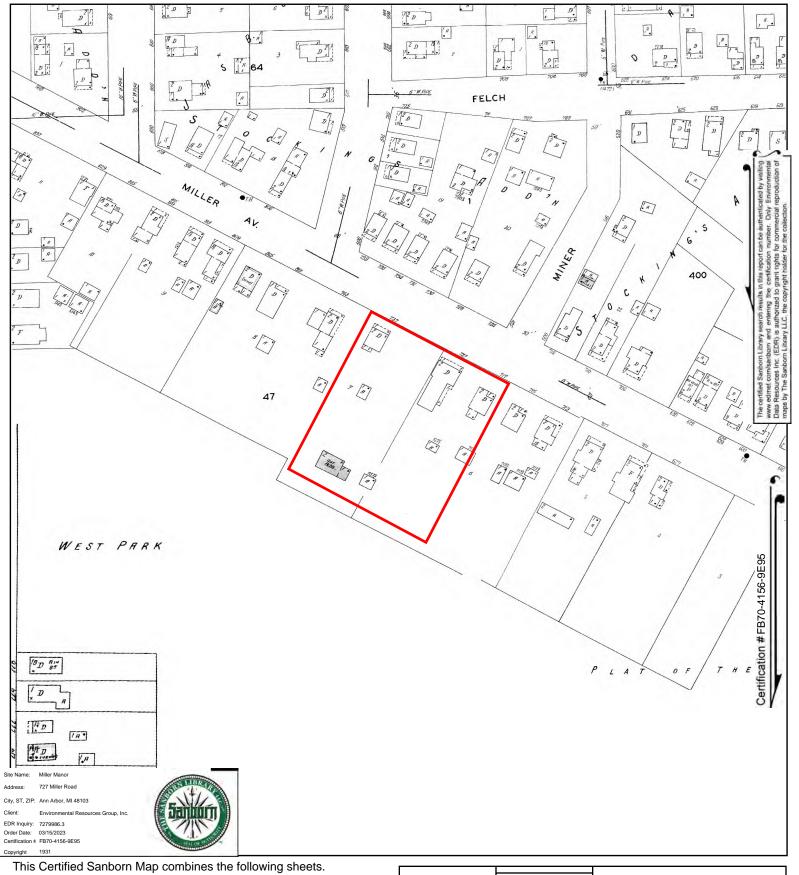




Volume 1, Sheet 19 Volume 1, Sheet 11 Volume 1, Sheet 13







Outlined areas indicate map sheets within the collection.





Volume 1, Sheet 13 Volume 1, Sheet 11 Volume 1, Sheet 19

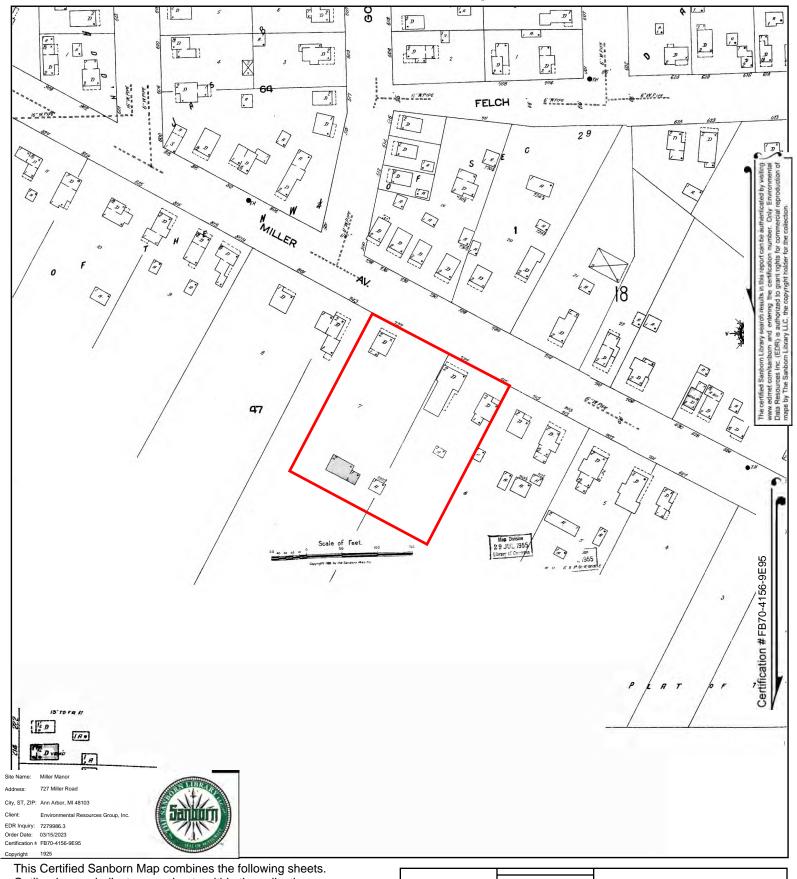




page 7

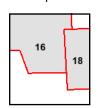
7279986 - 3



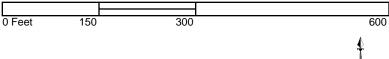


Outlined areas indicate map sheets within the collection.



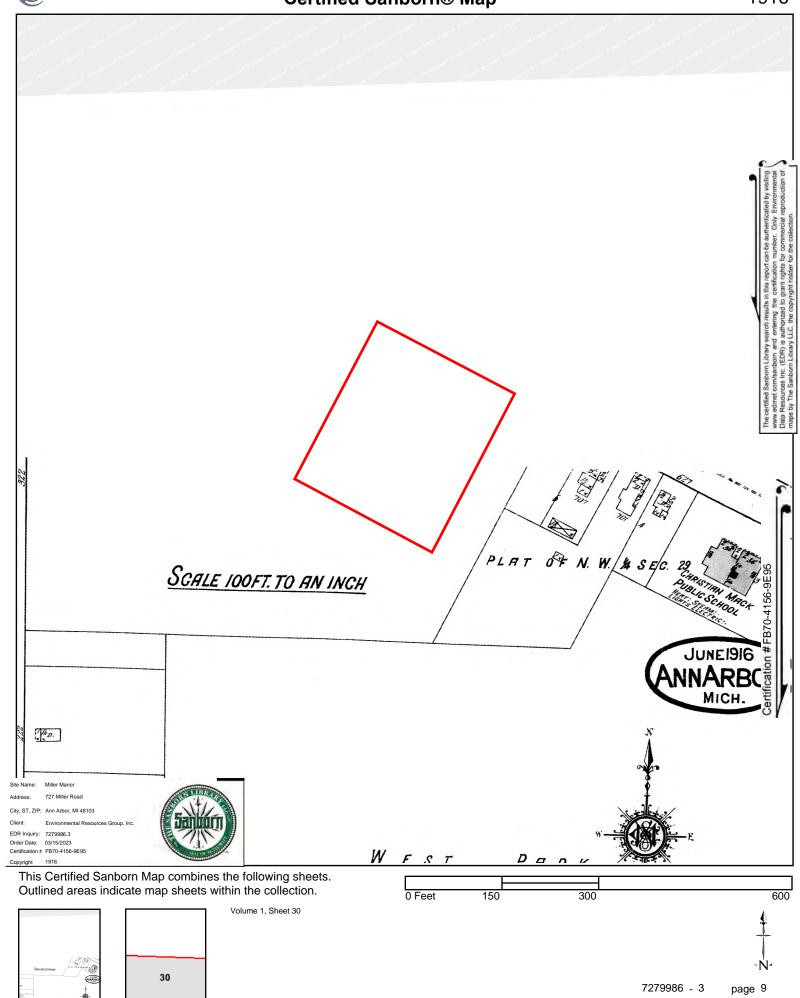


Volume 1, Sheet 16 Volume 1, Sheet 18









Miller Manor 727 Miller Road Ann Arbor, MI 48103

Inquiry Number: 7279986.4

March 15, 2023

# **EDR Historical Topo Map Report**

with QuadMatch™



### **EDR Historical Topo Map Report**

EDR Inquiry # 7279986.4

03/15/23

Site Name: Client Name:

Miller Manor Environmental Resources Group, Inc.
727 Miller Road 28003 Center Oaks Court Suite 106
Ann Arbor, MI 48103 Wixom, MI 48393-0000

Wixom, MI 48393-0000 Contact: Donald A Klingler



EDR Topographic Map Library has been searched by EDR and maps covering the target property location as provided by Environmental Resources Group, Inc. were identified for the years listed below. EDR's Historical Topo Map Report is designed to assist professionals in evaluating potential liability on a target property resulting from past activities. EDRs Historical Topo Map Report includes a search of a collection of public and private color historical topographic maps, dating back to the late 1800s.

Search Results: Coordinates:

P.O.# 9942 **Latitude**: 42.284913 42° 17′ 6″ North

Project: Miller Manor Longitude: -83.756697 -83° 45' 24" West

 UTM Zone:
 Zone 17 North

 UTM X Meters:
 272709.71

 UTM Y Meters:
 4685090.95

**Elevation:** 839.35' above sea level

Maps Provided:

2019 1906

2017 1904 2014 1902

1983

1978

1973, 1975

1965

1908

#### **Disclaimer - Copyright and Trademark Notice**

This Report contains certain information obtained from a variety of public and other sources reasonably available to Environmental Data Resources, LLC. It cannot be concluded from this Report that coverage information for the target and surrounding properties does not exist from other sources. This Report is provided on an "AS IS", "AS AVAILABLE" basis. NO WARRANTY EXPRESS OR IMPLIED IS MADE WHATSOEVER IN CONNECTION WITH THIS REPORT.

ENVIRONMENTAL DATA RESOURCES, LLC AND ITS SUBSIDIARIES, AFFILIATES AND THIRD PARTY SUPPLIERS DISCLAIM ALL WARRANTIES, OF ANY KIND OR NATURE, EXPRESS OR IMPLIED, ARISING OUT OF OR RELATED TO THIS REPORT OR ANY OF THE DATA AND INFORMATION PROVIDED IN THIS REPORT, INCLUDING WITHOUT LIMITATION, ANY WARRANTIES REGARDING ACCURACY, QUALITY, CORRECTNESS, COMPLETENESS, COMPREHENSIVENESS, SUITABILITY, MERCHANTABILITY, FITNESS FOR A PARTICULAR PURPOSE, TITLE, NON-INFRINGEMENT, MISAPPROPRIATION, OR OTHERWISE. ALL RISK IS ASSUMED BY THE USER. IN NO EVENT SHALL ENVIRONMENTAL DATA RESOURCES, LLC OR ITS SUBSIDIARIES, AFFILIATES OR THIRD PARTY SUPPLIERS BE LIABLE TO ANYONE FOR ANY DIRECT, INCIDENTAL, INDIRECT, SPECIAL, CONSEQUENTIAL OR OTHER DAMAGES OF ANY TYPE OR KIND (INCLUDING BUT NOT LIMITED TO LOSS OF PROFITS, LOSS OF USE, OR LOSS OF DATA), ARISING OUT OF OR IN ANY WAY CONNECTED WITH THIS REPORT OR ANY OF THE DATA AND INFORMATION PROVIDED IN THIS REPORT. Any analyses, estimates, ratings, environmental risk levels, or risk codes provided in this Report are provided for illustrative purposes only, and are not intended to provide, nor should they be interpreted as providing any facts regarding, or prediction or forecast of, any environmental risk for any property. Only an assessment performed by a qualified environmental professional can provide findings, opinions or conclusions regarding the environmental risk or conditions in, on or at any property.

Copyright 2023 by Environmental Data Resources, Inc. All rights reserved. Reproduction in any media or format, in whole or in part, of any report or map of Environmental Data Resources, Inc., or its affiliates, is prohibited without prior written permission.

EDR and its logos (including Sanborn and Sanborn Map) are trademarks of Environmental Data Resources, LLC or its affiliates. All other trademarks used herein are the property of their respective owners.

### Topo Sheet Key

This EDR Topo Map Report is based upon the following USGS topographic map sheets.

### 2019 Source Sheets



Ann Arbor West 2019 7.5-minute, 24000



Ann Arbor East 2019 7.5-minute, 24000

### 2017 Source Sheets



Ann Arbor West 2017 7.5-minute, 24000



Ann Arbor East 2017 7.5-minute, 24000

### 2014 Source Sheets



Ann Arbor West 2014 7.5-minute, 24000



Ann Arbor East 2014 7.5-minute, 24000



Ann Arbor East 1983 7.5-minute, 24000 Aerial Photo Revised 1983



Ann Arbor West 1983 7.5-minute, 24000 Aerial Photo Revised 1982

### Topo Sheet Key

This EDR Topo Map Report is based upon the following USGS topographic map sheets.

### 1978 Source Sheets



Ann Arbor East 1978 7.5-minute, 24000 Aerial Photo Revised 1973

### 1973, 1975 Source Sheets



Ann Arbor East 1973 7.5-minute, 24000 Aerial Photo Revised 1973



Ann Arbor West 1975 7.5-minute, 24000 Aerial Photo Revised 1975

### 1965 Source Sheets



Ann Arbor West 1965 7.5-minute, 24000 Aerial Photo Revised 1964



Ann Arbor East 1965 7.5-minute, 24000 Aerial Photo Revised 1964



Ann Arbor 1908 30-minute, 125000

### Topo Sheet Key

This EDR Topo Map Report is based upon the following USGS topographic map sheets.

### 1906 Source Sheets



Dexter 1906 15-minute, 62500



South Lyon 1906 15-minute, 62500

### 1904 Source Sheets



Ann Arbor 1904 30-minute, 125000

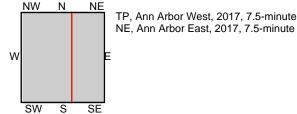


Dexter 1902 15-minute, 62500



South Lyon 1902 15-minute, 62500

SW



SITE NAME: Miller Manor ADDRESS: 727 Miller Road

Ann Arbor, MI 48103

CLIENT: Environmental Resources Group, Inc.

page 7

ADDRESS:

CLIENT:

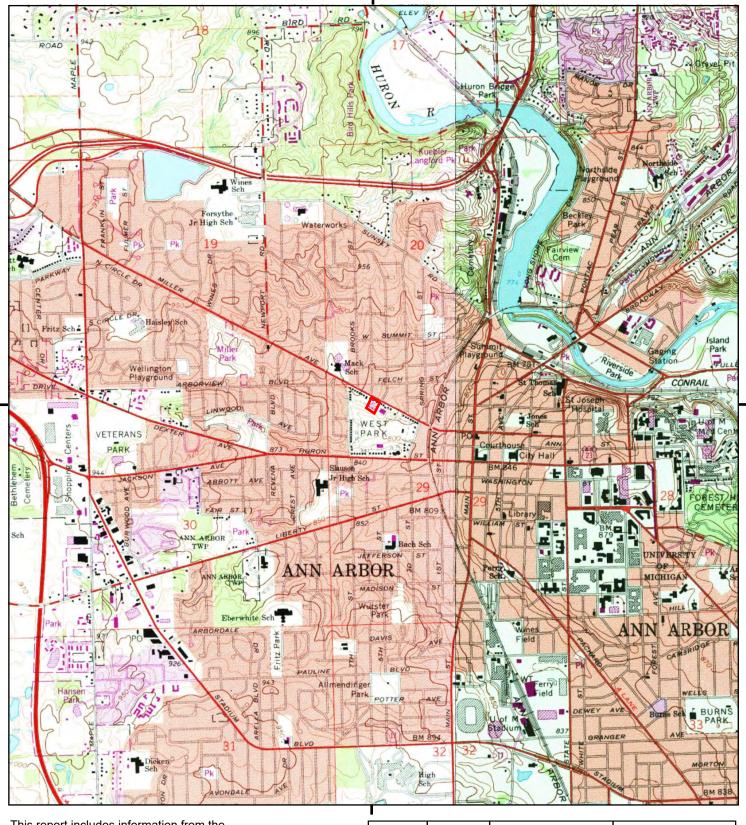
727 Miller Road Ann Arbor, MI 48103

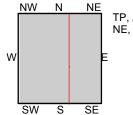
Environmental Resources Group, Inc.

NE, Ann Arbor East, 2014, 7.5-minute

W

SW





TP, Ann Arbor West, 1983, 7.5-minute NE, Ann Arbor East, 1983, 7.5-minute

SITE NAME: Miller Manor ADDRESS: 727 Miller Road

0.5

0.25

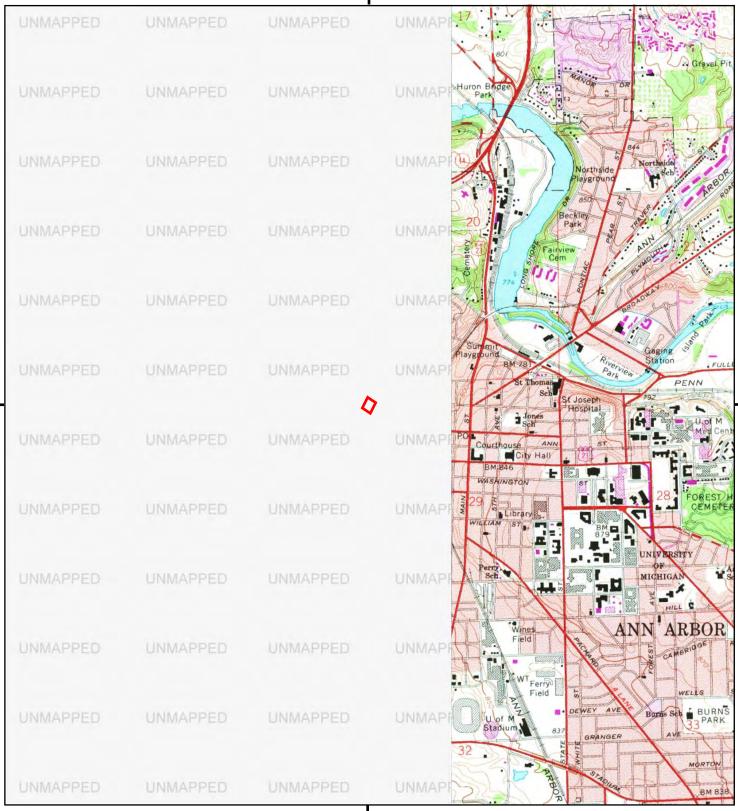
0 Miles

Ann Arbor, MI 48103

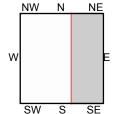
CLIENT: Environmental Resources Group, Inc.



### **Historical Topo Map**



This report includes information from the following map sheet(s).



NE, Ann Arbor East, 1978, 7.5-minute

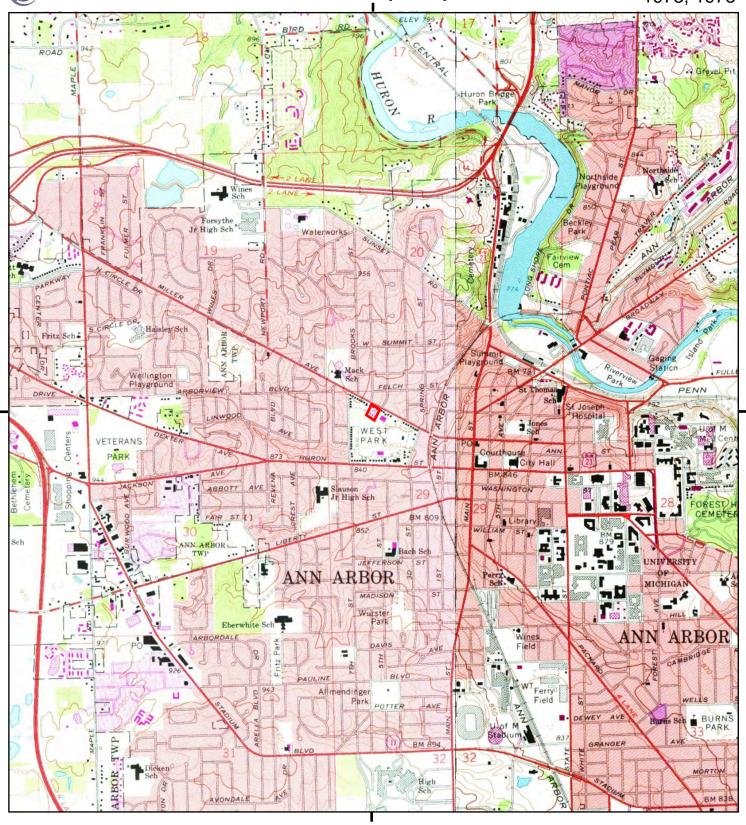
0 Miles 0.25 0.5 1

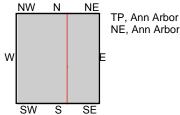
SITE NAME: Miller Manor ADDRESS: 727 Miller Road

Ann Arbor, MI 48103

CLIENT: Environmental Resources Group, Inc.







TP, Ann Arbor West, 1975, 7.5-minute NE, Ann Arbor East, 1973, 7.5-minute

SITE NAME: Miller Manor ADDRESS: 727 Miller Road

0.25

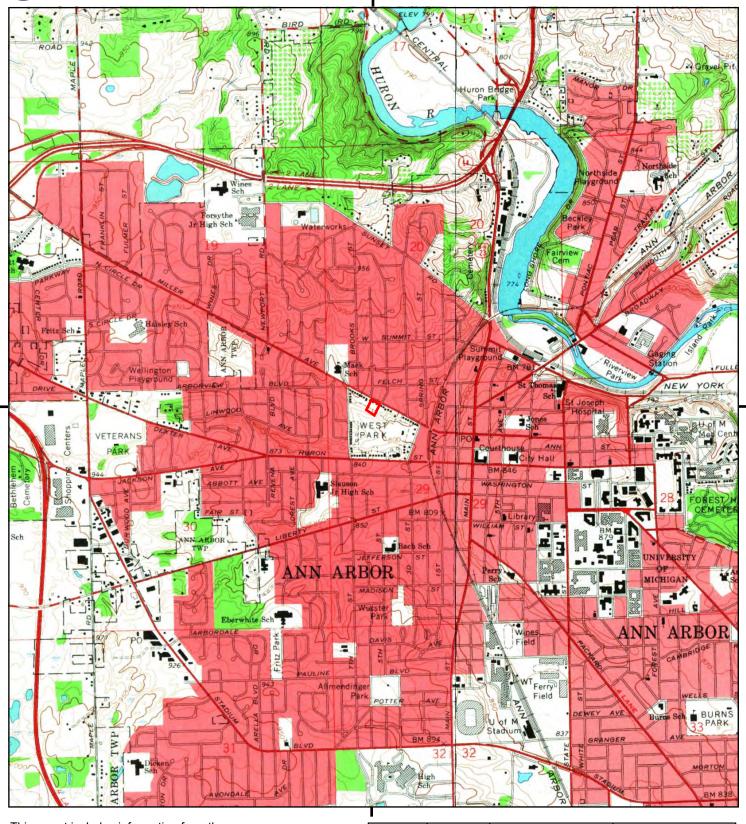
0 Miles

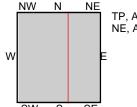
0.5

Ann Arbor, MI 48103

CLIENT: Environmental Resources Group, Inc.

1





TP, Ann Arbor West, 1965, 7.5-minute NE, Ann Arbor East, 1965, 7.5-minute

SITE NAME: Miller Manor ADDRESS: 727 Miller Road

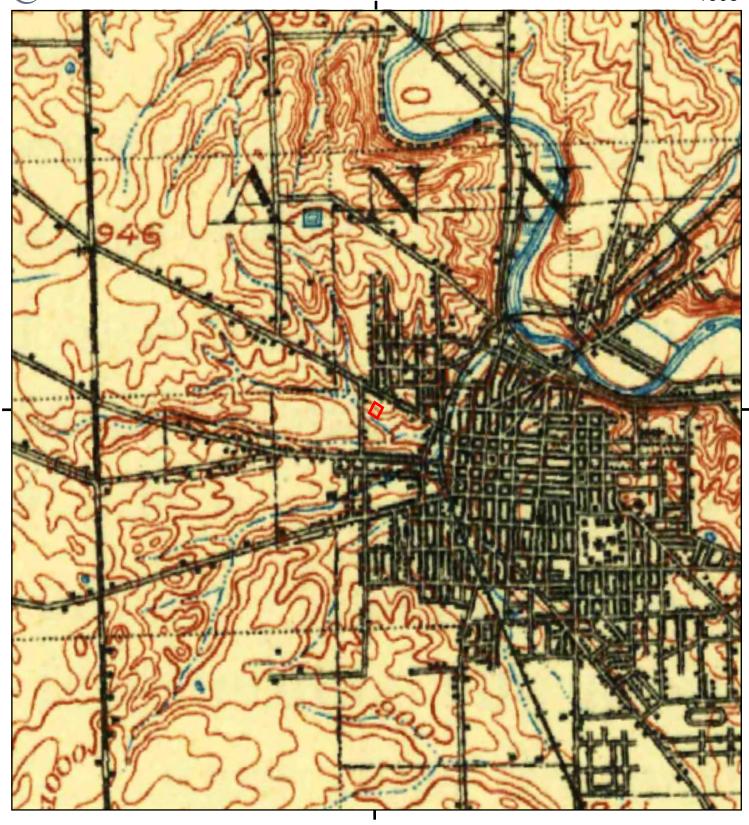
0.5

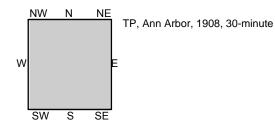
0.25

0 Miles

Ann Arbor, MI 48103

CLIENT: Environmental Resources Group, Inc.



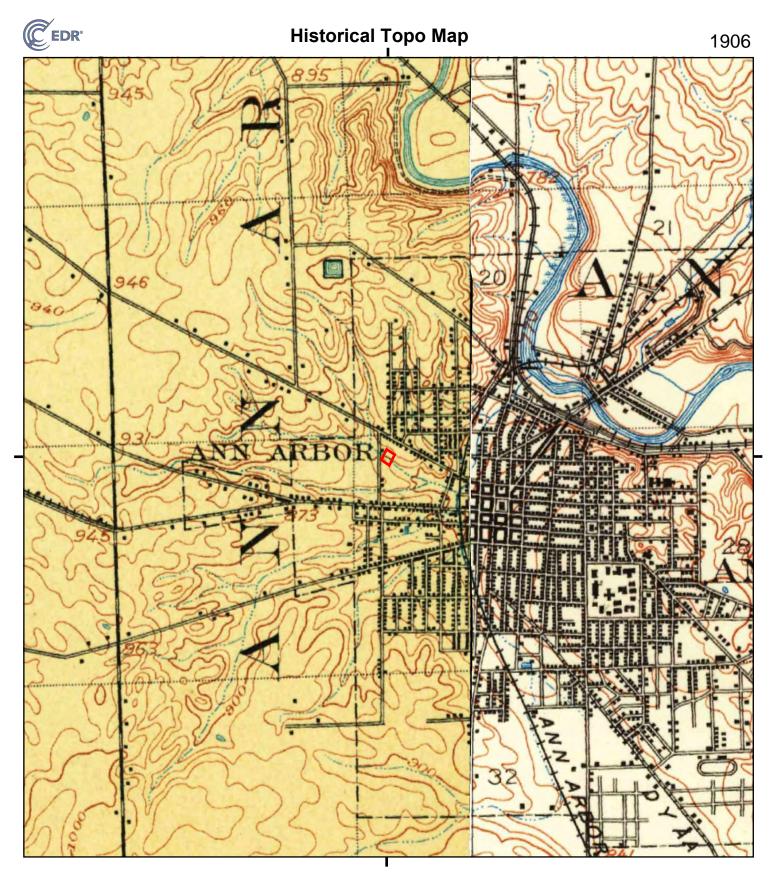


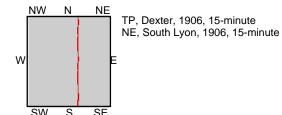
0 Miles 0.25 0.5 1 1.5

SITE NAME: Miller Manor ADDRESS: 727 Miller Road

Ann Arbor, MI 48103

CLIENT: Environmental Resources Group, Inc.





SITE NAME: Miller Manor ADDRESS: 727 Miller Road

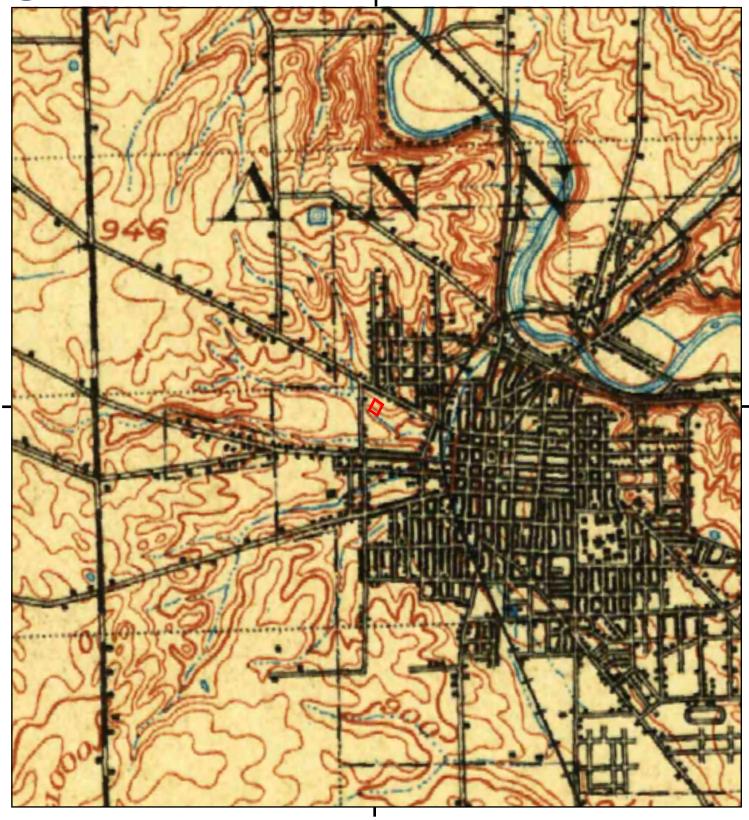
0.5

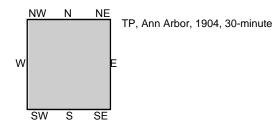
0.25

0 Miles

Ann Arbor, MI 48103

CLIENT: Environmental Resources Group, Inc.





0 Miles 0.25 0.5 1

SITE NAME: Miller Manor ADDRESS: 727 Miller Road

Ann Arbor, MI 48103

CLIENT: Environmental Resources Group, Inc.



TP, Dexter, 1902, 15-minute NE, South Lyon, 1902, 15-minute

SITE NAME: Miller Manor ADDRESS: 727 Miller Road

0.5

0.25

0 Miles

Ann Arbor, MI 48103

Environmental Resources Group, Inc. CLIENT:

## **APPENDIX 4**

## REGULATORY RECORDS DOCUMENTATION



Miller Manor 727 Miller Road Ann Arbor, MI 48103

Inquiry Number: 7279986.2s

March 15, 2023

## The EDR Radius Map™ Report with GeoCheck®



6 Armstrong Road, 4th floor Shelton, CT 06484 Toll Free: 800.352.0050 www.edrnet.com

# **TABLE OF CONTENTS**

SECTION	PAGE
Executive Summary	ES1
Overview Map.	<b>2</b>
Detail Map.	<b></b>
Map Findings Summary.	<b>4</b>
Map Findings.	
Orphan Summary	130
Government Records Searched/Data Currency Tracking.	GR-1
GEOCHECK ADDENDUM	
Physical Setting Source Addendum	A-1
Physical Setting Source Summary	A-2
Physical Setting Source Map.	A-8
Physical Setting Source Map Findings.	A-9
Physical Setting Source Records Searched	PSGR-1

Thank you for your business.
Please contact EDR at 1-800-352-0050
with any questions or comments.

#### **Disclaimer - Copyright and Trademark Notice**

This Report contains certain information obtained from a variety of public and other sources reasonably available to Environmental Data Resources, LLC. It cannot be concluded from this Report that coverage information for the target and surrounding properties does not exist from other sources. This Report is provided on an "AS IS", "AS AVAILABLE" basis. NO WARRANTY EXPRESS OR IMPLIED IS MADE WHATSOEVER IN CONNECTION WITH THIS REPORT. ENVIRONMENTAL DATA RESOURCES, LLC AND ITS SUBSIDIARIES, AFFILIATES AND THIRD PARTY SUPPLIERS DISCLAIM ALL WARRANTIES, OF ANY KIND OR NATURE, EXPRESS OR IMPLIED, ARISING OUT OF OR RELATED TO THIS REPORT OR ANY OF THE DATA AND INFORMATION PROVIDED IN THIS REPORT, INCLUDING WITHOUT LIMITATION, ANY WARRANTIES REGARDING ACCURACY, QUALITY, CORRECTNESS, COMPLETENESS, COMPREHENSIVENESS, SUITABILITY, MERCHANTABILITY, FITNESS FOR A PARTICULAR PURPOSE, TITLE, NON-INFRINGEMENT, MISAPPROPRIATION, OR OTHERWISE. ALL RISK IS ASSUMED BY THE USER. IN NO EVENT SHALL ENVIRONMENTAL DATA RESOURCES, LLC OR ITS SUBSIDIARIES, AFFILIATES OR THIRD PARTY SUPPLIERS BE LIABLE TO ANYONE FOR ANY DIFECT, INCIDENTAL, INDIRECT, SPECIAL, CONSEQUENTIAL OR OTHER DAMAGES OF ANY TYPE OR KIND (INCLUDING BUT NOT LIMITED TO LOSS OF PROFITS, LOSS OF USE, OR LOSS OF DATA) INFORMATION PROVIDED IN THIS REPORT. Any analyses, estimates, ratings, environmental risk levels, or risk codes provided in this Report are provided for illustrative purposes only, and are not intended to provide, nor should they be interpreted as providing any facts regarding, or prediction or forecast of, any environmental risk for any property. Only an assessment performed by a qualified environmental professional can provide findings, opinions or conclusions regarding the environmental risk or conditions in, on or at any property.

Copyright 2023 by Environmental Data Resources, LLC. All rights reserved. Reproduction in any media or format, in whole or in part, of any report or map of Environmental Data Resources, LLC, or its affiliates, is prohibited without prior written permission.

EDR and its logos (including Sanborn and Sanborn Map) are trademarks of Environmental Data Resources, LLC or its affiliates. All other trademarks used herein are the property of their respective owners.

A search of available environmental records was conducted by Environmental Data Resources, Inc (EDR). The report was designed to assist parties seeking to meet the search requirements of EPA's Standards and Practices for All Appropriate Inquiries (40 CFR Part 312), the ASTM Standard Practice for Environmental Site Assessments (E1527-21), the ASTM Standard Practice for Environmental Site Assessments for Forestland or Rural Property (E 2247-16), the ASTM Standard Practice for Limited Environmental Due Diligence: Transaction Screen Process (E 1528-14) or custom requirements developed for the evaluation of environmental risk associated with a parcel of real estate.

#### TARGET PROPERTY INFORMATION

#### **ADDRESS**

727 MILLER ROAD ANN ARBOR, MI 48103

#### **COORDINATES**

Latitude (North): 42.2849130 - 42<sup>^</sup> 17' 5.68" Longitude (West): 83.7566970 - 83<sup>^</sup> 45' 24.10"

Universal Tranverse Mercator: Zone 17 UTM X (Meters): 272703.4 UTM Y (Meters): 4684877.0

Elevation: 840 ft. above sea level

#### USGS TOPOGRAPHIC MAP ASSOCIATED WITH TARGET PROPERTY

Target Property Map: 14468121 ANN ARBOR WEST, MI

Version Date: 2019

Northeast Map: 14468119 ANN ARBOR EAST, MI

Version Date: 2019

## **AERIAL PHOTOGRAPHY IN THIS REPORT**

Portions of Photo from: 20140705 Source: USDA

# MAPPED SITES SUMMARY

# Target Property Address: 727 MILLER ROAD ANN ARBOR, MI 48103

Click on Map ID to see full detail.

MAP	SITE NAME	ADDRESS	DATABASE ACRONIVAS	RELATIVE	DIST (ft. & mi.)
ID A1	MILLER MANOR	727 MILLER AVENUE	DATABASE ACRONYMS MI ASBESTOS	ELEVATION	DIRECTION TP
A2	MAPLE TOWER LDHA LP	727 MILLER AVE	RCRA-VSQG, FINDS, ECHO		TP
А3	MILLER MANOR	727 MILLER AVENUE	MI ASBESTOS		TP
A4	MILLER MANOR APARTME	727 MILLER AVENUE	MI ASBESTOS, MI LEAD, MI WDS		TP
B5	BILL MUNCYS SERVICE	423 MILLER AVE	MI LUST, MI UST, MI AUL, MI INVENTORY, MI WDS	Lower	1132, 0.214, ESE
6	FULLSERV INC	603 WEST HURON STREE	NY MANIFEST	Lower	1197, 0.227, SSE
B7	391 AND 401 MILLER R	391 AND 401 MILLER R	MI INVENTORY, MI BEA	Lower	1365, 0.259, ESE
B8		391 AND 401 MILLER R	MI BEA	Lower	1365, 0.259, ESE
C9	DALE KRULL CONST	221 FELCH ST	MI LUST, MI UST, MI INVENTORY, MI ASBESTOS, MI	Lower	1628, 0.308, ENE
10	WCP INVESTMENTS PART	117 N 1ST ST	MI LUST, MI UST	Lower	1655, 0.313, ESE
D11	396-424 W. WASHINGTO	396-424 W. WASHINGTO	MI INVENTORY, MI PART 201, MI BEA	Lower	1677, 0.318, SE
E12	206 210 MILLER AVENU	206 210 MILLER AVENU	MI BEA	Lower	1705, 0.323, ESE
C13		220 FELCH STREET	MI BEA	Lower	1706, 0.323, ENE
C14	C.B DEVELOPMENT	220 FELCH ST	MI LUST, MI UST, MI AIRS, MI BEA	Lower	1706, 0.323, ENE
C15	ANN ARBOR ART CENTER	220 FELCH ST.	MI AUL	Lower	1706, 0.323, ENE
C16	ANN ARBOR ART CTR (F	220 FELCH	MI BEA	Lower	1706, 0.323, ENE
E17	206 210 MILLER AVENU	206 210 MILLER AVENU	MI INVENTORY, MI BEA	Lower	1731, 0.328, ESE
E18	NRT (10000227)	202 MILLER AVE	MI LUST, MI INVENTORY, MI BEA	Lower	1790, 0.339, ESE
D19	PARKS & RECREATION B	415 W WASHINGTON ST	MI LUST, MI UST, MI INVENTORY, MI AIRS	Lower	1829, 0.346, SE
E20		110 MILLER	MI BEA	Lower	1921, 0.364, ESE
E21	110 MILLER	110 MILLER	MI BEA	Lower	1921, 0.364, ESE
E22	110 MILLER	110 MILLER AVENUE	MI INVENTORY, MI BEA	Lower	1921, 0.364, ESE
F23	ASHLEY TERRANCE DEVE	208 W HURON ST	MI LUST, MI UST	Lower	1933, 0.366, SE
F24		204 W HURON	MI BEA	Lower	1943, 0.368, SE
F25	204 W HURON	204 W HURON	MI INVENTORY, MI BEA	Lower	1943, 0.368, SE
26	BEAKES STREET SERVIC	101 BEAKES ST	MI LUST, MI UST	Lower	2106, 0.399, East
G27	ANN ARBOR IMPLEMENT	210 S 1ST ST	MI LUST, MI UST, MI WDS	Lower	2148, 0.407, SE
H28	UNIVERSITY FUEL MART	300 N MAIN ST	MI LUST, MI UST, MI BEA, MI Financial Assurance,	Lower	2233, 0.423, ESE
H29		300 N MAIN	MI BEA	Lower	2233, 0.423, ESE
G30	BLANK SLATE CREAMERY	300 W. LIBERTY	US BROWNFIELDS, FINDS	Lower	2254, 0.427, SE
G31	300 WEST LIBERTY STR	300 WEST LIBERTY STR	MI INVENTORY, MI BEA	Lower	2254, 0.427, SE
l32	200 SOUTH ASHLEY STR	200 SOUTH ASHLEY STR	US BROWNFIELDS, FINDS	Lower	2302, 0.436, SE
133	BUDGET RENT A CAR	200 S ASHLEY ST	MI BEA, MI WDS	Lower	2302, 0.436, SE
134	200 S ASHLEY	200 S ASHLEY	MI INVENTORY, MI BEA	Lower	2302, 0.436, SE
135	BUDGET RENT A CAR	200 S ASHLEY ST	MI LUST, MI UST	Lower	2302, 0.436, SE
G36	226 WEST LIBERTY	226 WEST LIBERTY	US BROWNFIELDS, FINDS	Lower	2318, 0.439, SE
J37	626 - 724 NORTH MAIN	626 - 724 NORTH MAIN	MI INVENTORY, MI BEA	Lower	2374, 0.450, ENE
K38		221 W LIBERTY ST	MI BEA	Lower	2405, 0.455, SE
K39	221 W LIBERTY ST	221 WEST LIBERTY STR	MI LUST, MI INVENTORY, MI BEA	Lower	2405, 0.455, SE

# MAPPED SITES SUMMARY

Target Property Address: 727 MILLER ROAD ANN ARBOR, MI 48103

Click on Map ID to see full detail.

MAP ID	SITE NAME	ADDRESS		RELATIVE ELEVATION	DIST (ft. & mi.) DIRECTION
K40	221 W LIBERTY ST	221 W LIBERTY ST	MI BEA	Lower	2405, 0.455, SE
L41	U OF M ARGUS BLDG	400 4TH ST	MI INVENTORY	Lower	2459, 0.466, South
L42	U OF M ARGUS BLDG	400 4TH ST	MI LUST, MI UST, MI INVENTORY	Lower	2459, 0.466, South
L43	U OF M ARGUS BUILDIN	400 FOURTH ST	MI PART 201	Lower	2459, 0.466, South
J44	700 NORTH MAIN STREE	700 NORTH MAIN STREE	MI BEA	Lower	2460, 0.466, ENE
M45	CITY GARAGE	721 N MAIN ST	MI LUST, MI UST, MI INVENTORY, MI AIRS, MI WDS	Lower	2486, 0.471, ENE
M46	FORMER DPW YARD (AA)	721 N. MAIN STREET	US BROWNFIELDS	Lower	2486, 0.471, ENE
47	815 WILDT ST	815 WILDT ST.	MI INVENTORY, MI PART 201, MI BEA, MI WDS	Lower	2557, 0.484, NE
M48		626 - 724 N MAIN	MI BEA	Lower	2601, 0.493, ENE
49	EATON CORPORATION	315 SOUTH FIRST STRE	MI PART 201	Lower	2858, 0.541, SSE
50	ALLEN CREEK DRAIN	912 N MAIN ST	MI INVENTORY, MI PART 201, MI WDS	Lower	3009, 0.570, ENE
51	MONTGOMERY PUMPING S	432 MONTGOMERY AVE	MI LUST, MI UST, MI DEL PART 201, MI WDS	Higher	3090, 0.585, SW
N52	MICH CON BEAKES ST	BEAKES & SUMMIT STS	MI PART 201, MI BEA	Lower	3484, 0.660, ENE
N53	CITY GAS WORKS	BEAKES STREET	EDR MGP	Lower	3730, 0.706, ENE
54	MICH CON	841 BROADWAY STREET	MI BROWNFIELDS, MI PART 201, MI INVENTORY, MI WD	S Lower	3757, 0.712, ENE
55	LANSKY SCRAPYARD	1100 N MAIN ST	MI INVENTORY, MI PART 201, MI WDS	Lower	4062, 0.769, NE
56	THE ANN ARBOR GAS CO	BROADWAY STREET	EDR MGP	Lower	4250, 0.805, ENE
57	H & K CAMPUS PROPERT	212 - 216 SOUTH STAT	MI INVENTORY, MI PART 201, MI BEA	Higher	4452, 0.843, ESE
58	1943 JACKSON AVENUE	1943 JACKSON AVE	MI INVENTORY, MI PART 201, MI BEA, MI WDS	Higher	4495, 0.851, WSW
59	ARMEN CLEANERS	630 SOUTH ASHLEY STR	MI BROWNFIELDS, MI PART 201, MI INVENTORY, MI	Lower	4513, 0.855, SSE
60	1254 N. MAIN/ LOTUS	1254 NORTH MAIN STRE	MI PART 201, MI BEA	Lower	4820, 0.913, NE

## TARGET PROPERTY SEARCH RESULTS

The target property was identified in the following records. For more information on this property see page 8 of the attached EDR Radius Map report:

Site	Database(s)	EPA ID
MILLER MANOR 727 MILLER AVENUE ANN ARBOR, MI 48103	MI ASBESTOS	N/A
MAPLE TOWER LDHA LP 727 MILLER AVE	RCRA-VSQG EPA ID:: MID985612050	MID985612050
ANN ARBOR, MI 48103	FINDS Registry ID:: 110003656847	
	ECHO Registry ID: 110003656847	
MILLER MANOR 727 MILLER AVENUE ANN ARBOR, MI 48103	MI ASBESTOS	N/A
MILLER MANOR APARTME 727 MILLER AVENUE ANN ARBOR, MI 48103	MI ASBESTOS MI LEAD MI WDS Site Id: MID985612050 WMD Id: 405093	N/A

## **DATABASES WITH NO MAPPED SITES**

No mapped sites were found in EDR's search of available ("reasonably ascertainable ") government records either on the target property or within the search radius around the target property for the following databases:

## STANDARD ENVIRONMENTAL RECORDS

## Lists of Federal NPL (Superfund) sites

NPL..... National Priority List

Proposed NPL Proposed National Priority List Sites NPL LIENS Federal Superfund Liens

## Lists of Federal Delisted NPL sites

Delisted NPL..... National Priority List Deletions

# Lists of Federal sites subject to CERCLA removals and CERCLA orders

FEDERAL FACILITY..... Federal Facility Site Information listing

SEMS..... Superfund Enterprise Management System Lists of Federal CERCLA sites with NFRAP SEMS-ARCHIVE...... Superfund Enterprise Management System Archive Lists of Federal RCRA facilities undergoing Corrective Action CORRACTS...... Corrective Action Report Lists of Federal RCRA TSD facilities RCRA-TSDF...... RCRA - Treatment, Storage and Disposal Lists of Federal RCRA generators Federal institutional controls / engineering controls registries .....Land Use Control Information System US ENG CONTROLS..... Engineering Controls Sites List US INST CONTROLS...... Institutional Controls Sites List Federal ERNS list ERNS..... Emergency Response Notification System Lists of state- and tribal hazardous waste facilities NPL list. Lists of state and tribal landfills and solid waste disposal facilities MI SWF/LF..... Solid Waste Facilities Database Lists of state and tribal leaking storage tanks INDIAN LUST..... Leaking Underground Storage Tanks on Indian Land Lists of state and tribal registered storage tanks FEMA UST..... Underground Storage Tank Listing MI AST..... Aboveground Tanks INDIAN UST...... Underground Storage Tanks on Indian Land Lists of state and tribal voluntary cleanup sites INDIAN VCP..... Voluntary Cleanup Priority Listing ADDITIONAL ENVIRONMENTAL RECORDS Local Lists of Landfill / Solid Waste Disposal Sites MI HIST LF..... Inactive Solid Waste Facilities

MI SWRCY...... Recycling Facilities

ODI....... Open Dump Inventory IHS OPEN DUMPS...... Open Dumps on Indian Land

#### Local Lists of Hazardous waste / Contaminated Sites

US HIST CDL\_\_\_\_\_ Delisted National Clandestine Laboratory Register

MI CDL..... Clandestine Drug Lab Listing

US CDL...... National Clandestine Laboratory Register

#### Local Land Records

MI LIENS..... Lien List

LIENS 2..... CERCLA Lien Information

#### Records of Emergency Release Reports

HMIRS..... Hazardous Materials Information Reporting System

MI SPILLS Pollution Emergency Alerting System

#### Other Ascertainable Records

RCRA NonGen / NLR...... RCRA - Non Generators / No Longer Regulated

FUDS....... Formerly Used Defense Sites DOD...... Department of Defense Sites

SCRD DRYCLEANERS...... State Coalition for Remediation of Drycleaners Listing

US FIN ASSUR..... Financial Assurance Information

EPA WATCH LIST..... EPA WATCH LIST

2020 COR ACTION........... 2020 Corrective Action Program List

TSCA..... Toxic Substances Control Act

TRIS...... Toxic Chemical Release Inventory System

ICIS...... Integrated Compliance Information System

Act)/TSCA (Toxic Substances Control Act)
Material Licensing Tracking System

COAL ASH DOE...... Steam-Electric Plant Operation Data

COAL ASH EPA..... Coal Combustion Residues Surface Impoundments List

PCB TRANSFORMER...... PCB Transformer Registration Database

RADINFO...... Radiation Information Database

HIST FTTS..... FIFRA/TSCA Tracking System Administrative Case Listing

DOT OPS..... Incident and Accident Data

CONSENT..... Superfund (CERCLA) Consent Decrees

INDIAN RESERV..... Indian Reservations

FUSRAP..... Formerly Utilized Sites Remedial Action Program

UMTRA..... Uranium Mill Tailings Sites

LEAD SMELTERS..... Lead Smelter Sites

US AIRS...... Aerometric Information Retrieval System Facility Subsystem

US MINES...... Mines Master Index File ABANDONED MINES..... Abandoned Mines

UXO...... Unexploded Ordnance Sites

DOCKET HWC..... Hazardous Waste Compliance Docket Listing FUELS PROGRAM..... EPA Fuels Program Registered Listing

PFAS NPL..... Superfund Sites with PFAS Detections Information

PFAS FEDERAL SITES..... Federal Sites PFAS Information

PFAS TSCA..... PFAS Manufacture and Imports Information

PFAS RCRA MANIFEST...... PFAS Transfers Identified In the RCRA Database Listing

AQUEOUS FOAM NRC..... Aqueous Foam Related Incidents Listing

MI PFAS..... PFAS Contaminated Sites Listing

MI COAL ASH...... Coal Ash Disposal Sites
MI NPDES...... List of Active NPDES Permits

#### **EDR HIGH RISK HISTORICAL RECORDS**

#### **EDR Exclusive Records**

EDR Hist Auto...... EDR Exclusive Historical Auto Stations EDR Hist Cleaner.... EDR Exclusive Historical Cleaners

#### **EDR RECOVERED GOVERNMENT ARCHIVES**

#### Exclusive Recovered Govt. Archives

#### **SURROUNDING SITES: SEARCH RESULTS**

Surrounding sites were identified in the following databases.

Elevations have been determined from the USGS Digital Elevation Model and should be evaluated on a relative (not an absolute) basis. Relative elevation information between sites of close proximity should be field verified. Sites with an elevation equal to or higher than the target property have been differentiated below from sites with an elevation lower than the target property.

Page numbers and map identification numbers refer to the EDR Radius Map report where detailed data on individual sites can be reviewed.

Sites listed in bold italics are in multiple databases.

Unmappable (orphan) sites are not considered in the foregoing analysis.

## STANDARD ENVIRONMENTAL RECORDS

## Lists of state and tribal leaking storage tanks

MI LUST: The Leaking Underground Storage Tank Incident Reports contain an inventory of reported leaking underground storage tank incidents. The data come from the Department of Environmental Quality's Leaking Underground Storage Tank (LUST) Database.

A review of the MI LUST list, as provided by EDR, and dated 11/09/2022 has revealed that there are 14 MI LUST sites within approximately 0.5 miles of the target property.

Lower Elevation	Address	Direction / Distance	Map ID	Page
BILL MUNCYS SERVICE Facility Id: 00037093 Facility Id: 37093 Substance Release: Unknown,Unknown Release Status: Closed	423 MILLER AVE	ESE 1/8 - 1/4 (0.214 mi.)	B5	16
PALE KRULL CONST Facility Id: 00036137 Facility Id: 36137 Substance Release: Diesel Release Status: Closed	221 FELCH ST	ENE 1/4 - 1/2 (0.308 mi.)	<b>C9</b>	21
WCP INVESTMENTS PART Facility Id: 00035012 Facility Id: 35012 Substance Release: Unknown Release Status: Closed	117 N 1ST ST	ESE 1/4 - 1/2 (0.313 mi.)	10	24
C.B DEVELOPMENT Facility Id: 20892 Facility Id: 00020892 Substance Release: Diesel Substance Release: Gasoline Release Status: Closed	220 FELCH ST	ENE 1/4 - 1/2 (0.323 mi.)	C14	28
NRT (10000227) Facility Id: 10000227 Facility Id: 50006051 Substance Release: Unknown Release Status: Open	202 MILLER AVE	ESE 1/4 - 1/2 (0.339 mi.)	E18	37
PARKS & RECREATION B Facility Id: 00008428 Facility Id: 8428 Substance Release: Gasoline Release Status: Open	415 W WASHINGTON ST	SE 1/4 - 1/2 (0.346 mi.)	D19	38
ASHLEY TERRANCE DEVE Facility Id: 41872 Facility Id: 00041872 Substance Release: Diesel Substance Release: Gasoline Substance Release: Gasoline,Diesel Release Status: Closed	208 W HURON ST	SE 1/4 - 1/2 (0.366 mi.)	F23	45
BEAKES STREET SERVIC	101 BEAKES ST	E 1/4 - 1/2 (0.399 mi.)	26	50

Facility Id: 00010245 Facility Id: 10245 Release Status: Closed				
ANN ARBOR IMPLEMENT Facility Id: 35555 Facility Id: 00035555 Substance Release: Gasoline Release Status: Closed	210 S 1ST ST	SE 1/4 - 1/2 (0.407 mi.)	G27	55
UNIVERSITY FUEL MART Facility Id: 5725 Facility Id: 00005725 Substance Release: Gasoline Release Status: Closed	300 N MAIN ST	ESE 1/4 - 1/2 (0.423 mi.)	H28	56
BUDGET RENT A CAR Facility Id: 37272 Facility Id: 00037272 Substance Release: Gasoline Release Status: Closed	200 S ASHLEY ST	SE 1/4 - 1/2 (0.436 mi.)	135	85
221 W LIBERTY ST Facility Id: 50005381 Release Status: Closed	221 WEST LIBERTY STR	SE 1/4 - 1/2 (0.455 mi.)	K39	98
U OF M ARGUS BLDG Facility Id: 50000735 Release Status: Open	400 4TH ST	S 1/4 - 1/2 (0.466 mi.)	L42	100
CITY GARAGE Facility Id: 00008427 Facility Id: 8427 Substance Release: Diesel Substance Release: Unknown	721 N MAIN ST	ENE 1/4 - 1/2 (0.471 mi.)	M45	104

## Lists of state and tribal registered storage tanks

MI UST: The Underground Storage Tank database contains registered USTs. USTs are regulated under Subtitle I of the Resource Conservation and Recovery Act (RCRA). The data come from the Department of Environmental Quality's Michigan UST database.

A review of the MI UST list, as provided by EDR, has revealed that there is 1 MI UST site within approximately 0.25 miles of the target property.

Lower Elevation	Address	Direction / Distance	Map ID	Page
BILL MUNCYS SERVICE	423 MILLER AVE	ESE 1/8 - 1/4 (0.214 mi.)	B5	16

Database: UST, Date of Government Version: 09/30/2022

Tank Status: Closed in Ground Facility Type: CLOSED Facility Id: 00037093

Release Status: Closed

### State and tribal institutional control / engineering control registries

MI AUL: A listing of sites with institutional and/or engineering controls in place.

A review of the MI AUL list, as provided by EDR, and dated 11/18/2022 has revealed that there are 2 MI AUL sites within approximately 0.5 miles of the target property.

Lower Elevation	Address	Direction / Distance	Map ID	Page
BILL MUNCYS SERVICE Facility ID: 00037093	423 MILLER AVE	ESE 1/8 - 1/4 (0.214 mi.)	B5	16
ANN ARBOR ART CENTER	220 FELCH ST.	ENE 1/4 - 1/2 (0.323 mi.)	C15	34

#### ADDITIONAL ENVIRONMENTAL RECORDS

#### Local Brownfield lists

US BROWNFIELDS: The EPA's listing of Brownfields properties from the Cleanups in My Community program, which provides information on Brownfields properties for which information is reported back to EPA, as well as areas served by Brownfields grant programs.

A review of the US BROWNFIELDS list, as provided by EDR, and dated 02/23/2022 has revealed that there are 4 US BROWNFIELDS sites within approximately 0.5 miles of the target property.

Lower Elevation	Address	<b>Direction / Distance</b>	Map ID	Page
BLANK SLATE CREAMERY ACRES property ID: 169918 Cleanup Completion Date: -	300 W. LIBERTY	SE 1/4 - 1/2 (0.427 mi.)	G30	63
200 SOUTH ASHLEY STR ACRES property ID: 21901 Cleanup Completion Date: -	200 SOUTH ASHLEY STR	SE 1/4 - 1/2 (0.436 mi.)	<i>1</i> 32	73
226 WEST LIBERTY  ACRES property ID: 37481  Cleanup Completion Date: -	226 WEST LIBERTY	SE 1/4 - 1/2 (0.439 mi.)	G36	86
FORMER DPW YARD (AA) ACRES property ID: 159685 Cleanup Completion Date: -	721 N. MAIN STREET	ENE 1/4 - 1/2 (0.471 mi.)	M46	109

#### Local Lists of Hazardous waste / Contaminated Sites

MI PART 201: A Part 201 Listed site is a location that has been evaluated and scored by the DEQ using the Part 201 scoring model. The location is or includes a "facility" as defined by Part 201, where there has been a release of a hazardous substance(s) in excess of the Part 201 residential criteria, and/or where corrective actions have not been completed under Part 201 to meet the applicable cleanup criteria for unrestricted residential use. The Part 201 List does not include all of the sites of contamination that are subject to regulation under Part 201 because owners are not required to inform the DEQ about the sites and can pursue cleanup independently. Sites of environmental contamination that are not known to DEQ are not on the list, nor are sites with releases that resulted in low environmental impact.

A review of the MI PART 201 list, as provided by EDR, and dated 10/01/2013 has revealed that there

are 12 MI PART 201 sites within approximately 1 mile of the target property.

Equal/Higher Elevation	Address	Direction / Distance	Map ID	Page
H & K CAMPUS PROPERT Facility Status: Evaluation conducted Facility ID: 81000543	212 - 216 SOUTH STAT	ESE 1/2 - 1 (0.843 mi.)	57	124
1943 JACKSON AVENUE Facility Status: Interim Response in prog Facility ID: 81000064	<b>1943 JACKSON AVE</b> ress	WSW 1/2 - 1 (0.851 mi.)	58	125
Lower Elevation	Address	Direction / Distance	Map ID	Page
<b>396-424 W. WASHINGTO</b> Facility Status: Evaluation conducted Facility ID: 81000555	396-424 W. WASHINGTO	SE 1/4 - 1/2 (0.318 mi.)	D11	26
U OF M ARGUS BUILDIN Facility Status: See Leaking Underground Facility ID: 81000105	400 FOURTH ST d Storage Tank Site Database	S 1/4 - 1/2 (0.466 mi.)	L43	103
815 WILDT ST Facility Status: Evaluation conducted Facility ID: 81000560	815 WILDT ST.	NE 1/4 - 1/2 (0.484 mi.)	47	111
EATON CORPORATION Facility Status: Interim Response conduction Facility ID: 81000540	315 SOUTH FIRST STRE tted	SSE 1/2 - 1 (0.541 mi.)	49	114
ALLEN CREEK DRAIN Facility Status: Interim Response in prog Facility ID: 81000094	912 N MAIN ST ress	ENE 1/2 - 1 (0.570 mi.)	50	114
MICH CON BEAKES ST Facility Status: Interim Response in prog Facility ID: 81000024	BEAKES & SUMMIT STS ress	ENE 1/2 - 1 (0.660 mi.)	N52	117
MICH CON  Facility Status: Interim Response in prog Facility ID: 81000025	841 BROADWAY STREET ress	ENE 1/2 - 1 (0.712 mi.)	54	121
LANSKY SCRAPYARD Facility Status: Interim Response in prog Facility ID: 81000093	1100 N MAIN ST ress	NE 1/2 - 1 (0.769 mi.)	55	123
ARMEN CLEANERS Facility Status: Interim Response in prog Facility ID: 81000005	630 SOUTH ASHLEY STR ress	SSE 1/2 - 1 (0.855 mi.)	59	126
1254 N. MAIN/ LOTUS Facility Status: Evaluation conducted Facility ID: 81000547	1254 NORTH MAIN STRE	NE 1/2 - 1 (0.913 mi.)	60	128

MI INVENTORY: The Inventory of Facilities has three data sources: Facilities under Part 201, Environmental Remediation, of the Natural Resources and Environmental Protection Act, 1994 PA 451, as amended (NREPA) identified through state funded or private party response activities (Projects); Facilities under Part 213, Leaking Underground Storage Tanks of the NREPA; and Facilities identified through submittals of Baseline Environmental Assessments (BEA) submitted pursuant to Part 201 or Part 213 of the NREPA. The Part 201 Projects Inventory does not include all of the facilities that are subject to regulation under Part 201

because owners are not required to inform the Department of Environmental Quality (DEQ) about the facilities and can pursue cleanup independently. Facilities that are not known to DEQ are not on the Inventory, nor are locations with releases that resulted in low environmental impact. Part 213 facilities listed here may have more than one release; a list of releases for which corrective actions have been completed and list of releases for which corrective action has not been completed is located on the Leaking Underground Storage Tanks Site Search webpage. The DEQ may or may not have reviewed and concurred with the conclusion that the corrective actions described in a closure report meets criteria. A BEA is a document that new or prospective property owners/operations disclose to the DEQ identifying the property as a facility pursuant to Part 201 and Part 213. The Inventory of BEA Facilities overlaps in part with the Part 201 Projects facilities and Part 213 facilities. There may be more than one BEA for each facility.

A review of the MI INVENTORY list, as provided by EDR, and dated 10/17/2022 has revealed that there are 17 MI INVENTORY sites within approximately 0.5 miles of the target property.

Lower Elevation	Address	Direction / Distance	Map ID	Page
BILL MUNCYS SERVICE Facility ID: 37093	423 MILLER AVE	ESE 1/8 - 1/4 (0.214 mi.)	B5	16
<b>391 AND 401 MILLER R</b> Facility ID: 81000776	391 AND 401 MILLER R	ESE 1/4 - 1/2 (0.259 mi.)	B7	20
DALE KRULL CONST Facility ID: 81000723	221 FELCH ST	ENE 1/4 - 1/2 (0.308 mi.)	C9	21
<b>396-424 W. WASHINGTO</b> Facility ID: 81000555	396-424 W. WASHINGTO	SE 1/4 - 1/2 (0.318 mi.)	D11	26
<b>206 210 MILLER AVENU</b> Facility ID: 81000711	206 210 MILLER AVENU	ESE 1/4 - 1/2 (0.328 mi.)	E17	36
NRT (10000227) Facility ID: 81000707 Facility ID: 10000227	202 MILLER AVE	ESE 1/4 - 1/2 (0.339 mi.)	E18	37
PARKS & RECREATION B Facility ID: 8428	415 W WASHINGTON ST	SE 1/4 - 1/2 (0.346 mi.)	D19	38
<b>110 MILLER</b> Facility ID: 81000680	110 MILLER AVENUE	ESE 1/4 - 1/2 (0.364 mi.)	E22	44
<b>204 W HURON</b> Facility ID: 81000710	204 W HURON	SE 1/4 - 1/2 (0.368 mi.)	F25	49
300 WEST LIBERTY STR Facility ID: 81000633	300 WEST LIBERTY STR	SE 1/4 - 1/2 (0.427 mi.)	G31	72
<b>200 S ASHLEY</b> Facility ID: 81000705	200 S ASHLEY	SE 1/4 - 1/2 (0.436 mi.)	134	84
<b>626 - 724 NORTH MAIN</b> Facility ID: 81000816	626 - 724 NORTH MAIN	ENE 1/4 - 1/2 (0.450 mi.)	J37	96
<b>221 W LIBERTY ST</b> Facility ID: 81000724	221 WEST LIBERTY STR	SE 1/4 - 1/2 (0.455 mi.)	K39	98
U OF M ARGUS BLDG Facility ID: 50000735	400 4TH ST	S 1/4 - 1/2 (0.466 mi.)	L41	100
U OF M ARGUS BLDG Facility ID: 81000885	400 4TH ST	S 1/4 - 1/2 (0.466 mi.)	L42	100
CITY GARAGE Facility ID: 81000632	721 N MAIN ST	ENE 1/4 - 1/2 (0.471 mi.)	M45	104
815 WILDT ST	815 WILDT ST.	NE 1/4 - 1/2 (0.484 mi.)	47	111

Facility ID: 81000560

MI DEL PART 201: A deleted site has been removed from the Part 201 List because information known to the DEQ at the time of the evaluation does not support inclusion on the Part 201 List. This designation is often applied to sites where changes in cleanup criteria resulted in a determination that the site no longer exceeds any applicable cleanup criterion. A delisted site has been removed from the Part 201 List because response actions have reduced the levels of contaminants to concentrations which meet or are below the criteria for unrestricted residential use.

A review of the MI DEL PART 201 list, as provided by EDR, and dated 08/01/2013 has revealed that there is 1 MI DEL PART 201 site within approximately 1 mile of the target property.

Equal/Higher Elevation Address		Map ID	Page
MONTGOMERY PUMPING S 432 MONTGOME Facility Id: 81000314	ERY AVE SW 1/2 - 1 (0.585 mi.)	51	115

#### Other Ascertainable Records

MI BEA: A BEA is a document that new or prospective property owners/operations disclose to the DEQ identifying the property as a facility pursuant to Part 201 and Part 213. The Inventory of BEA Facilities overlaps in part with the Part 201 Projects facilities and Part 213 facilities. There may be more than one BEA for each facility.

A review of the MI BEA list, as provided by EDR, and dated 11/09/2022 has revealed that there are 27 MI BEA sites within approximately 0.5 miles of the target property.

Lower Elevation	ration Address Di		Map ID	Page
391 AND 401 MILLER R	391 AND 401 MILLER R	ESE 1/4 - 1/2 (0.259 mi.)	B7	20
Not reported	391 AND 401 MILLER R	ESE 1/4 - 1/2 (0.259 mi.)	B8	21
DALE KRULL CONST	221 FELCH ST	ENE 1/4 - 1/2 (0.308 mi.)	C9	21
396-424 W. WASHINGTO	396-424 W. WASHINGTO	SE 1/4 - 1/2 (0.318 mi.)	D11	26
206 210 MILLER AVENU	206 210 MILLER AVENU	ESE 1/4 - 1/2 (0.323 mi.)	E12	27
Not reported	220 FELCH STREET	ENE 1/4 - 1/2 (0.323 mi.)	C13	27
C.B DEVELOPMENT	220 FELCH ST	ENE 1/4 - 1/2 (0.323 mi.)	C14	28
ANN ARBOR ART CTR (F	220 FELCH	ENE 1/4 - 1/2 (0.323 mi.)	C16	35
206 210 MILLER AVENU	206 210 MILLER AVENU	ESE 1/4 - 1/2 (0.328 mi.)	E17	36
NRT (10000227)	202 MILLER AVE	ESE 1/4 - 1/2 (0.339 mi.)	E18	37
Not reported	110 MILLER	ESE 1/4 - 1/2 (0.364 mi.)	E20	43
110 MILLER	110 MILLER	ESE 1/4 - 1/2 (0.364 mi.)	E21	44
110 MILLER	110 MILLER AVENUE	ESE 1/4 - 1/2 (0.364 mi.)	E22	44
Not reported	204 W HURON	SE 1/4 - 1/2 (0.368 mi.)	F24	47
204 W HURON	204 W HURON	SE 1/4 - 1/2 (0.368 mi.)	F25	49
UNIVERSITY FUEL MART	300 N MAIN ST	ESE 1/4 - 1/2 (0.423 mi.)	H28	56
Not reported	300 N MAIN	ESE 1/4 - 1/2 (0.423 mi.)	H29	62
300 WEST LIBERTY STR	300 WEST LIBERTY STR	SE 1/4 - 1/2 (0.427 mi.)	G31	72
BUDGET RENT A CAR	200 S ASHLEY ST	SE 1/4 - 1/2 (0.436 mi.)	<i>1</i> 33	83
200 S ASHLEY	200 S ASHLEY	SE 1/4 - 1/2 (0.436 mi.)	<i>1</i> 34	84
626 - 724 NORTH MAIN	626 - 724 NORTH MAIN	ENE 1/4 - 1/2 (0.450 mi.)	J37	96
Not reported	221 W LIBERTY ST	SE 1/4 - 1/2 (0.455 mi.)	K38	97
221 W LIBERTY ST	221 WEST LIBERTY STR	SE 1/4 - 1/2 (0.455 mi.)	K39	98
221 W LIBERTY ST	221 W LIBERTY ST	SE 1/4 - 1/2 (0.455 mi.)	K40	99
700 NORTH MAIN STREE	700 NORTH MAIN STREE	ENE 1/4 - 1/2 (0.466 mi.)	J44	103

Lower Elevation	Address	Direction / Distance	Map ID	Page
815 WILDT ST	815 WILDT ST.	NE 1/4 - 1/2 (0.484 mi.)	47	111
Not reported	626 - 724 N MAIN	ENE 1/4 - 1/2 (0.493 mi.)	M48	113

NY MANIFEST: Manifest is a document that lists and tracks hazardous waste from the generator through transporters to a TSD facility.

A review of the NY MANIFEST list, as provided by EDR, and dated 01/01/2019 has revealed that there is 1 NY MANIFEST site within approximately 0.25 miles of the target property.

Lower Elevation	Address	Direction / Distance	Map ID	Page
FULLSERV INC EPA ID: MIG99999993	603 WEST HURON STREE	SSE 1/8 - 1/4 (0.227 mi.)	6	19

#### **EDR HIGH RISK HISTORICAL RECORDS**

#### **EDR Exclusive Records**

EDR MGP: The EDR Proprietary Manufactured Gas Plant Database includes records of coal gas plants (manufactured gas plants) compiled by EDR's researchers. Manufactured gas sites were used in the United States from the 1800's to 1950's to produce a gas that could be distributed and used as fuel. These plants used whale oil, rosin, coal, or a mixture of coal, oil, and water that also produced a significant amount of waste. Many of the byproducts of the gas production, such as coal tar (oily waste containing volatile and non-volatile chemicals), sludges, oils and other compounds are potentially hazardous to human health and the environment. The byproduct from this process was frequently disposed of directly at the plant site and can remain or spread slowly, serving as a continuous source of soil and groundwater contamination.

A review of the EDR MGP list, as provided by EDR, has revealed that there are 2 EDR MGP sites within approximately 1 mile of the target property.

Lower Elevation	Address	Direction / Distance	Map ID	Page
CITY GAS WORKS	BEAKES STREET	ENE 1/2 - 1 (0.706 mi.)	N53	121
THE ANN ARBOR GAS CO	BROADWAY STREET	ENE 1/2 - 1 (0.805 mi.)	56	124

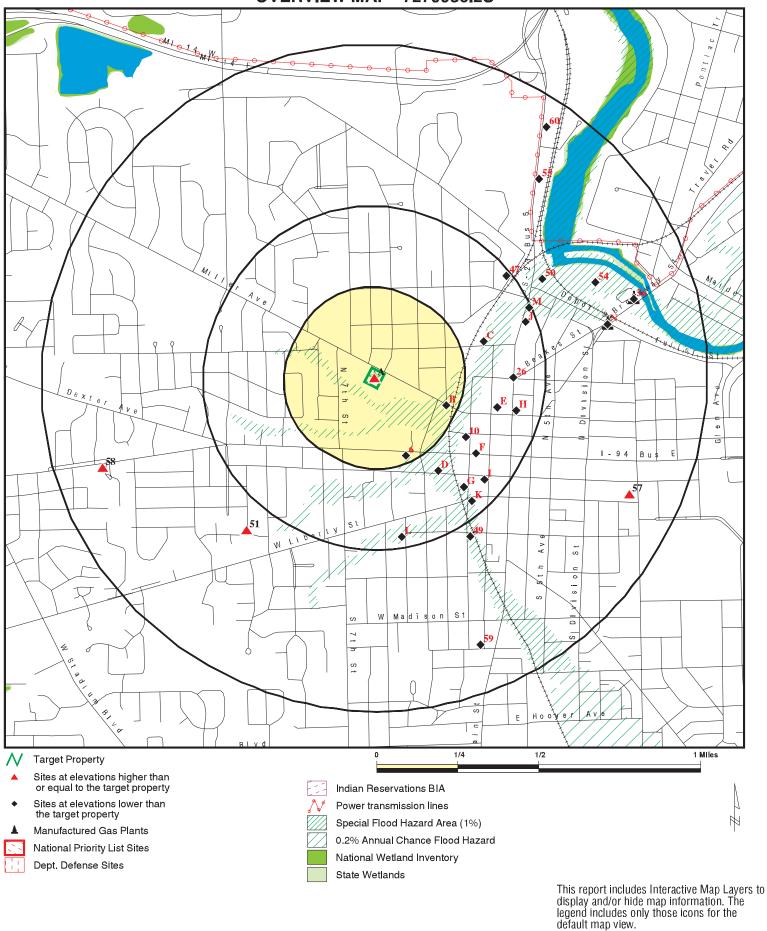
Due to poor or inadequate address information, the following sites were not mapped. Count: 3 records.

Site Name Database(s)

STAEBLER ROAD GW CONTAM MICHIGAN CONSOLIDATED COAL PLT #2 UNIVERSITY OF MICHIGAN LANDFILL #1

MI PART 201 SEMS-ARCHIVE SEMS-ARCHIVE

# **OVERVIEW MAP - 7279986.2S**

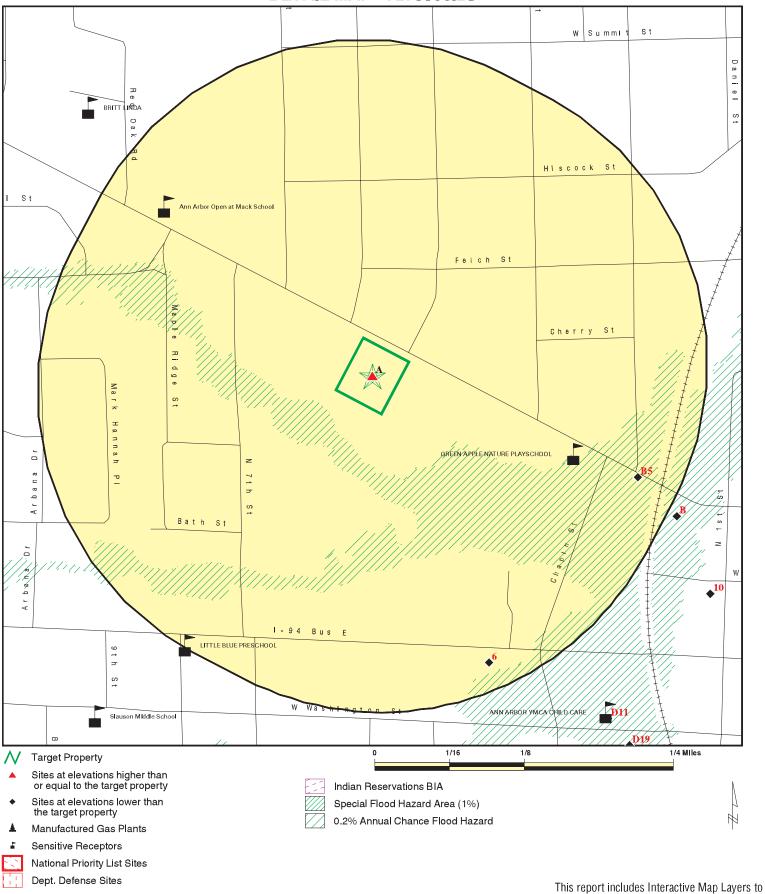


SITE NAME: Miller Manor
ADDRESS: 727 Miller Road
Ann Arbor MI 48103

CLIENT: Environmental Resources Group, Inc.
CONTACT: Donald A Klingler
INQUIRY #: 7279986.2s

LAT/LONG: 42.284913 / 83.756697 DATE: March 15, 2023 11:46 am

# **DETAIL MAP - 7279986.2S**



display and/or hide map information. The legend includes only those icons for the default map view.

SITE NAME: Miller Manor

ADDRESS: 727 Miller Road
Ann Arbor MI 48103

CLIENT: Environmental Resources Group, Inc.
CONTACT: Donald A Klingler
INQUIRY #: 7279986.2s

Ann Arbor MI 48103 INQUIRY #: 7279986.2s LAT/LONG: 42.284913 / 83.756697 DATE: March 15, 2023 11:49 am

Database	Search Distance (Miles)	Target Property	< 1/8	1/8 - 1/4	1/4 - 1/2	1/2 - 1	>1	Total Plotted
STANDARD ENVIRONMENT	TAL RECORDS							
Lists of Federal NPL (Su	perfund) site:	s						
NPL Proposed NPL NPL LIENS	1.000 1.000 1.000		0 0 0	0 0 0	0 0 0	0 0 0	NR NR NR	0 0 0
Lists of Federal Delisted	NPL sites							
Delisted NPL	1.000		0	0	0	0	NR	0
Lists of Federal sites sul CERCLA removals and C		rs						
FEDERAL FACILITY SEMS	0.500 0.500		0 0	0 0	0 0	NR NR	NR NR	0 0
Lists of Federal CERCLA	A sites with N	FRAP						
SEMS-ARCHIVE	0.500		0	0	0	NR	NR	0
Lists of Federal RCRA fa undergoing Corrective A								
CORRACTS	1.000		0	0	0	0	NR	0
Lists of Federal RCRA To	SD facilities							
RCRA-TSDF	0.500		0	0	0	NR	NR	0
Lists of Federal RCRA ge	enerators							
RCRA-LQG RCRA-SQG RCRA-VSQG	0.250 0.250 0.250	1	0 0 0	0 0 0	NR NR NR	NR NR NR	NR NR NR	0 0 1
Federal institutional con engineering controls reg								
LUCIS US ENG CONTROLS US INST CONTROLS	0.500 0.500 0.500		0 0 0	0 0 0	0 0 0	NR NR NR	NR NR NR	0 0 0
Federal ERNS list								
ERNS	0.001		0	NR	NR	NR	NR	0
Lists of state- and tribal hazardous waste facilities	es							
MI SHWS	1.000		0	0	0	0	NR	0
Lists of state and tribal land solid waste disposa								
MI SWF/LF	0.500		0	0	0	NR	NR	0
Lists of state and tribal l	eaking storag	ge tanks						
MI LUST	0.500		0	1	13	NR	NR	14

Database	Search Distance (Miles)	Target Property	< 1/8	1/8 - 1/4	1/4 - 1/2	1/2 - 1	> 1	Total Plotted
INDIAN LUST	0.500		0	0	0	NR	NR	0
Lists of state and tribal re	egistered sto	rage tanks						
FEMA UST MI UST MI AST INDIAN UST	0.250 0.250 0.250 0.250		0 0 0 0	0 1 0 0	NR NR NR NR	NR NR NR NR	NR NR NR NR	0 1 0 0
State and tribal institution control / engineering con		s						
MI AUL	0.500		0	1	1	NR	NR	2
Lists of state and tribal v	oluntary clea	anup sites						
INDIAN VCP	0.500		0	0	0	NR	NR	0
Lists of state and tribal b	rownfield sit	es						
MI BROWNFIELDS	0.500		0	0	0	NR	NR	0
ADDITIONAL ENVIRONMEN	TAL RECORD	<u>s</u>						
Local Brownfield lists								
US BROWNFIELDS	0.500		0	0	4	NR	NR	4
Local Lists of Landfill / S Waste Disposal Sites	olid							
MI HIST LF MI SWRCY INDIAN ODI DEBRIS REGION 9 ODI IHS OPEN DUMPS	0.500 0.500 0.500 0.500 0.500 0.500		0 0 0 0 0	0 0 0 0 0	0 0 0 0 0	NR NR NR NR NR	NR NR NR NR NR	0 0 0 0 0
Local Lists of Hazardous Contaminated Sites	waste/							
US HIST CDL MI PART 201 MI INVENTORY MI CDL MI DEL PART 201 US CDL	0.001 1.000 0.500 0.001 1.000 0.001		0 0 0 0 0	NR 0 1 NR 0 NR	NR 3 16 NR 0 NR	NR 9 NR NR 1 NR	NR NR NR NR NR	0 12 17 0 1 0
Local Land Records								
MI LIENS LIENS 2	0.001 0.001		0 0	NR NR	NR NR	NR NR	NR NR	0 0
Records of Emergency R	elease Repo	rts						
HMIRS MI SPILLS	0.001 0.001		0 0	NR NR	NR NR	NR NR	NR NR	0 0
Other Ascertainable Reco	ords							
RCRA NonGen / NLR	0.250		0	0	NR	NR	NR	0

FUDS 1.000 0 0 0 0 0 NR 0 0 NR 0 0 DOD 0.00 1.000 0 0 0 NR 0 0 NR 0 0 SCRD DRYCLEANERS 0.500 0 0 0 NR NR NR 0 0 US FIN ASSUR 0.001 0 NR NR NR NR NR 0 0 US FIN ASSUR 0.001 0 NR NR NR NR NR 0 0 2020 COR ACTION 0.250 0 0 NR NR NR NR NR 0 0 12020 COR ACTION 0.250 0 0 NR NR NR NR NR 0 0 175CA 0.001 0 NR NR NR NR NR 0 0 175CA 0.001 0 NR NR NR NR NR 0 0 175CA 0.001 0 NR NR NR NR NR 0 0 175CA 0.001 0 NR NR NR NR NR 0 0 175CA 0.001 0 NR NR NR NR NR 0 0 175CA 0.001 0 NR NR NR NR NR 0 0 175CA 0.001 0 NR NR NR NR NR 0 0 175CA 0.001 0 NR NR NR NR NR 0 0 175CA 0.001 0 NR NR NR NR NR 0 0 175CA 0.001 0 NR NR NR NR NR 0 0 175CA 0.001 0 NR NR NR NR NR 0 0 175CA 0.001 0 NR NR NR NR NR 0 0 175CA 0.001 0 NR NR NR NR 0 0 175CA 0.001 0 NR NR NR NR 0 0 175CA 0.001 0 NR NR NR NR 0 0 175CA 0.001 0 NR NR NR NR 0 0 175CA 0.001 0 NR NR NR NR 0 0 175CA 0.001 0 NR NR NR NR 0 0 175CA 0.001 0 NR NR NR NR 0 0 175CA 0.001 0 NR NR NR NR 0 0 175CA 0.001 0 NR NR NR NR 0 0 175CA 0.001 0 NR NR NR NR 0 0 175CA 0.001 0 NR NR NR NR 0 0 175CA 0.001 0 NR NR NR NR 0 0 175CA 0.001 0 NR NR NR NR 0 0 175CA 0.001 0 NR NR NR NR 0 0 175CA 0.001 0 NR NR NR NR 0 0 175CA 0.001 0 NR NR NR NR 0 0 175CA 0.001 0 NR NR NR NR 0 0 175CA 0.001 0 NR NR NR NR 0 0 175CA 0.001 0 NR NR NR NR 0 0 175CA 0.001 0 NR NR NR NR 0 0 175CA 0.001 0 NR NR NR NR 0 0 175CA 0.001 0 NR NR NR NR 0 0 175CA 0.001 NR NR NR NR 0 0 175CA 0.001 NR NR NR NR 0 0 175CA 0.001 NR NR NR NR	Database	Search Distance (Miles)	Target Property	< 1/8	1/8 - 1/4	1/4 - 1/2	1/2 - 1	> 1	Total Plotted
DOD	FUDS	1 000		0	0	0	0	NR	0
SCRD DRYCLEANERS   0.500									
US FIN ASSUR							_		
2020 COR ACTION	US FIN ASSUR	0.001		0	NR	NR	NR		0
TSCA	EPA WATCH LIST	0.001		0	NR	NR	NR	NR	0
TRIS	2020 COR ACTION	0.250		0	0	NR	NR	NR	0
SSTS				-					0
ROD 1.000									
RMP									
RAATS	=			-		-	-		
PRP PADS 0.001 0 NR NR NR NR NR 0 ICIS 0.001 0 NR NR NR NR NR NR 0 ICIS 0.001 0 NR NR NR NR NR NR 0 ICIS 0.001 0 NR NR NR NR NR 0 ICIS 0.001 0 NR NR NR NR NR NR 0 ICIS 0.001 0 NR NR NR NR NR 0 ICIS 0.001 0 NR NR NR NR NR 0 ICIS 0.001 0 NR NR NR NR NR 0 ICIS 0.001 0 NR NR NR NR NR 0 ICIS 0.001 0 NR NR NR NR NR 0 ICIS 0.001 0 NR NR NR NR NR 0 ICIS 0.001 0 NR NR NR NR NR 0 ICIS 0.001 0 NR NR NR NR NR 0 ICIS 0.001 0 NR NR NR NR NR 0 ICIS 0.001 0 NR NR NR NR NR 0 ICIS 0.001 0 NR NR NR NR NR 0 ICIS 0 NR NR NR NR 0 ICIS 0 NR NR NR NR 0 ICIS 0 NR NR NR NR 0 ICIS 0 NR NR NR NR 0 ICIS 0 NR NR NR NR NR NR N									
PADS         0.001         0         NR         NR         NR         NR         NR         O           FITS         0.001         0         NR         <	_								
CIS				-					
FTTS         0.001         0         NR         NR         NR         NR         NR         0           COAL ASH DOE         0.001         0         NR         NR         NR         NR         NR         0           COAL ASH EPA         0.500         0         0         0         NR         NR         NR         NR         0           PCB TRANSFORMER         0.001         0         NR									
MLTS									
COAL ASH DOE         0.001         0         NR         NR         NR         NR         0           COAL ASH EPA         0.500         0         0         0         NR         NR         NR         0           PCB TRANSFORMER         0.001         0         NR				_					
COAL ASH EPA         0.500         0         0         0         NR         NR         NR         0           PCB TRANSFORMER         0.001         0         NR									
PCB TRÂNSFORMER				-					
RADINFO 0.001 0 NR NR NR NR NR 0 O HIST FTTS 0.001 0 NR NR NR NR NR 0 DOT OPS 0.001 0 NR NR NR NR NR NR 0 O CONSENT 1.000 0 0 0 0 0 0 NR 0 O NR 0 O NR NR NR NR 0 O NR NR NR NR 0 O NR NR NR NR NR 0 O NR NR NR NR NR 0 O NR NR NR NR 0 O NR NR NR NR 0 O NR NR NR NR NR 0 O NR				_		-			
HIST FTTS									
DOT OPS         0.001         0         NR         NR         NR         NR         0           CONSENT         1.000         0         0         0         0         0         NR         0           INDIAN RESERV         1.000         0         0         0         0         0         NR         0           FUSRAP         1.000         0         0         0         0         NR         NR         0           LEAD SMELTERS         0.001         0         NR         NR         NR         NR         NR         0           US AIRS         0.001         0         NR	_			-					
CONSENT 1.000 0 0 0 0 NR 0 NR 0 NR 0 NR 1.000 0 0 0 0 0 NR 0 NR 0 PFAS PEDERAL SITES 0.250 0 NR				_					
INDIAN RESERV									
FUSRAP 1.000 0 0 0 0 0 NR 0 0 UMTRA 0.500 0 0 0 0 NR NR 0 0 UMTRA 0.500 0 0 0 0 NR NR NR 0 0 LEAD SMELTERS 0.001 0 NR NR NR NR NR NR 0 US AIRS 0.001 0 NR NR NR NR NR NR 0 US AIRS 0.250 0 NR NR NR NR NR NR 0 US MINES 0.250 0 0 NR NR NR NR NR NR 0 O HINDS 0.250 0 0 NR NR NR NR NR NR 0 O HINDS 0.001 1 0 NR NR NR NR NR 1 UXO 1.000 0 0 0 NR NR NR NR NR 1 UXO 0.001 1 0 NR NR NR NR NR 1 O DOCKET HWC 0.001 1 0 NR NR NR NR NR NR 0 O DOCKET HWC 0.001 1 0 NR NR NR NR NR NR 1 O DOCKET HWC 0.001 1 0 NR NR NR NR NR NR 0 O DOCKET HWC 0.250 0 NR NR NR NR NR NR 0 O PFAS NPL 0.250 0 NR NR NR NR NR 0 O PFAS FEDERAL SITES 0.250 0 NR NR NR NR NR NR 0 O PFAS FEDERAL SITES 0.250 0 NR NR NR NR NR 0 O PFAS RORA MANIFEST 0.250 0 NR NR NR NR NR 0 O PFAS RORA MANIFEST 0.250 0 NR NR NR NR NR 0 O PFAS WQP 0.250 0 NR NR NR NR NR 0 O PFAS WQP 0.250 0 NR NR NR NR NR 0 O PFAS ECHO 0.250 0 NR NR NR NR NR 0 O PFAS ECHO 0.250 0 NR NR NR NR NR 0 O PFAS ECHO 0.250 0 NR NR NR NR NR 0 O PFAS ECHO 0.250 0 NR NR NR NR NR 0 O PFAS ECHO FIRE TRAINING 0.250 0 NR NR NR NR NR 0 O PFAS PART 139 AIRPORT 0.250 0 NR NR NR NR NR				-					
UMTRA         0.500         0         0         0         NR         NR         0           LEAD SMELTERS         0.001         0         NR         NR         NR         NR         NR         0           US AIRS         0.001         0         NR         NR         NR         NR         NR         0           US MINES         0.250         0         0         NR         NR         NR         NR         0           ABANDONED MINES         0.250         0         0         NR		1.000		-			-		
US AIRS					0	0	NR		0
US MINES         0.250         0         0         NR         NR         NR         0           ABANDONED MINES         0.250         0         0         NR         NR         NR         NR         NR         0           FINDS         0.001         1         0         NR         1         0         DOCKET HWC         0.001         0         NR	LEAD SMELTERS	0.001		0	NR	NR	NR	NR	0
ABANDONED MINES 0.250 0 0 0 NR NR NR NR 0 FINDS 0.001 1 0 NR NR NR NR NR 1 UXO 1.000 0 0 0 0 0 0 NR 0 DOCKET HWC 0.001 0 NR NR NR NR NR NR 0 ECHO 0.001 1 0 NR NR NR NR NR NR 1 FUELS PROGRAM 0.250 0 0 NR NR NR NR NR NR 0 PFAS NPL 0.250 0 0 NR NR NR NR NR 0 PFAS FEDERAL SITES 0.250 0 0 NR NR NR NR NR 0 PFAS TSCA 0.250 0 0 NR NR NR NR NR 0 PFAS RCRA MANIFEST 0.250 0 0 NR NR NR NR NR 0 PFAS ATSDR 0.250 0 NR NR NR NR NR 0 PFAS WQP 0.250 0 NR NR NR NR NR 0 PFAS WQP 0.250 0 NR NR NR NR NR 0 PFAS NPDES 0.250 0 NR NR NR NR 0 PFAS ECHO 0.250 0 NR NR NR NR 0 PFAS ECHO 0.250 0 NR NR NR NR 0 PFAS ECHO 0.250 0 NR NR NR NR 0 PFAS ECHO 0.250 0 NR NR NR NR 0 PFAS ECHO FIRE TRAINING.250 0 NR NR NR NR NR 0 PFAS PART 139 AIRPORT 0.250 0 NR NR NR NR NR 0 NR NR NR NR 0 NR PFAS 0.250 0 NR NR NR NR NR 0 NR NR NR NR 0 NR NR NR NR NR 0 NR NR NR NR NR 0 NR NR NR NR NR NR 0 NR NR NR NR NR NR 0 NR	US AIRS	0.001		0	NR	NR	NR	NR	0
FINDS 0.001 1 0 NR NR NR NR NR 1 UXO 1.000 0 0 0 0 0 NR 0 DOCKET HWC 0.001 0 NR NR NR NR NR 0 ECHO 0.001 1 0 NR NR NR NR NR NR 1 FUELS PROGRAM 0.250 0 0 NR NR NR NR NR 0 PFAS NPL 0.250 0 0 NR NR NR NR 0 PFAS FEDERAL SITES 0.250 0 0 NR NR NR NR 0 PFAS TSCA 0.250 0 0 NR NR NR NR 0 PFAS RCRA MANIFEST 0.250 0 0 NR NR NR NR 0 PFAS ATSDR 0.250 0 0 NR NR NR NR 0 PFAS WQP 0.250 0 0 NR NR NR NR 0 PFAS NPDES 0.250 0 NR NR NR NR 0 PFAS ECHO 0.250 0 NR NR NR NR 0 PFAS ECHO 0.250 0 NR NR NR NR 0 PFAS ECHO 0.250 0 NR NR NR NR 0 PFAS ECHO 0.250 0 NR NR NR NR 0 PFAS ECHO 0.250 0 NR NR NR NR 0 PFAS ECHO 0.250 0 NR NR NR NR 0 PFAS PART 139 AIRPORT 0.250 0 NR NR NR NR 0 MI ASBESTOS 0.001 3 NR NR NR NR NR 0	US MINES	0.250		0	0	NR	NR	NR	0
UXO         1.000         0         0         0         0         NR         0           DOCKET HWC         0.001         0         NR         NR         NR         NR         NR         NR         0           ECHO         0.001         1         0         NR         NR         NR         NR         NR         1           FUELS PROGRAM         0.250         0         0         NR         NR         NR         NR         0           PFAS NPL         0.250         0         0         NR         NR         NR         NR         0           PFAS FEDERAL SITES         0.250         0         0         NR         NR         NR         NR         0           PFAS TSCA         0.250         0         0         NR         NR         NR         NR         0           PFAS TSCA         0.250         0         0         NR         NR         NR         NR         0           PFAS TSCA         0.250         0         0         NR         NR         NR         NR         0           PFAS TSCA         0.250         0         0         NR         NR         NR				0	-		NR		0
DOCKET HWC         0.001         0         NR         O         PFAS NPR         NR         NR         O         O         NR         NR         NR         NR         O         O         NR         NR         NR         NR         O         NR			1		NR		NR		
ECHO         0.001         1         0         NR         NR         NR         NR         NR         1           FUELS PROGRAM         0.250         0         0         NR         NR         NR         NR         0           PFAS NPL         0.250         0         0         NR         NR         NR         NR         0           PFAS FEDERAL SITES         0.250         0         0         NR         NR         NR         NR         0           PFAS TSCA         0.250         0         0         NR         NR         NR         NR         0           PFAS RCRA MANIFEST         0.250         0         0         NR         NR         NR         NR         0           PFAS ATSDR         0.250         0         0         NR         NR         NR         NR         0           PFAS WQP         0.250         0         0         NR         NR         NR         NR         0           PFAS PAS BECHO         0.250         0         0         NR         NR         NR         NR         0           PFAS PART 139 AIRPORT         0.250         0         0         NR         NR					-		-		
FUELS PROGRAM         0.250         0         0         NR         NR         NR         NR         0           PFAS NPL         0.250         0         0         NR         NR         NR         NR         0           PFAS FEDERAL SITES         0.250         0         0         NR         NR         NR         NR         0           PFAS TSCA         0.250         0         0         NR         NR         NR         NR         0           PFAS RCRA MANIFEST         0.250         0         0         NR         NR         NR         NR         0           PFAS ATSDR         0.250         0         0         NR         NR         NR         NR         0           PFAS WQP         0.250         0         0         NR         NR         NR         NR         0           PFAS PAS S CCHO         0.250         0         0         NR         NR         NR         NR         0           PFAS ECHO         0.250         0         0         NR         NR         NR         NR         0           PFAS PART 139 AIRPORT         0.250         0         0         NR         NR         NR				-					
PFAS NPL         0.250         0         0         NR         NR         NR         0           PFAS FEDERAL SITES         0.250         0         0         NR         NR         NR         0           PFAS TSCA         0.250         0         0         NR         NR         NR         NR         0           PFAS RCRA MANIFEST         0.250         0         0         NR         NR         NR         NR         0           PFAS ATSDR         0.250         0         0         NR         NR         NR         NR         0           PFAS WQP         0.250         0         0         NR         NR         NR         NR         0           PFAS NPDES         0.250         0         0         NR         NR         NR         NR         0           PFAS ECHO         0.250         0         0         NR         NR         NR         0           PFAS PART 139 AIRPORT         0.250         0         0         NR         NR         NR         0           AQUEOUS FOAM NRC         0.250         0         0         NR         NR         NR         NR         0           MI AIR			1						
PFAS FEDERAL SITES         0.250         0         0         NR         NR         NR         0           PFAS TSCA         0.250         0         0         NR         NR         NR         NR         0           PFAS RCRA MANIFEST         0.250         0         0         NR         NR         NR         NR         0           PFAS ATSDR         0.250         0         0         NR         NR         NR         NR         0           PFAS WQP         0.250         0         0         NR         NR         NR         0           PFAS NPDES         0.250         0         0         NR         NR         NR         0           PFAS ECHO         0.250         0         0         NR         NR         NR         0           PFAS PART 139 AIRPORT         0.250         0         0         NR         NR         NR         0           AQUEOUS FOAM NRC         0.250         0         0         NR         NR         NR         0           MI AIRS         0.001         0         NR         NR         NR         NR         0           MI ASBESTOS         0.001         3									
PFAS TSCA         0.250         0         0         NR         NR         NR         0           PFAS RCRA MANIFEST         0.250         0         0         NR         NR         NR         NR         0           PFAS ATSDR         0.250         0         0         NR         NR         NR         NR         0           PFAS WQP         0.250         0         0         NR         NR         NR         NR         0           PFAS NPDES         0.250         0         0         NR         NR         NR         0           PFAS ECHO         0.250         0         0         NR         NR         NR         0           PFAS PART 139 AIRPORT         0.250         0         0         NR         NR         NR         0           AQUEOUS FOAM NRC         0.250         0         0         NR         NR         NR         0           MI AIRS         0.001         0         NR         NR         NR         NR         0           MI ASBESTOS         0.001         3         0         NR         NR         NR         NR         NR				-					
PFAS RCRA MANIFEST         0.250         0         0         NR         NR         NR         NR         0           PFAS ATSDR         0.250         0         0         NR         NR         NR         NR         0           PFAS WQP         0.250         0         0         NR         NR         NR         NR         0           PFAS NPDES         0.250         0         0         NR         NR         NR         NR         0           PFAS ECHO         0.250         0         0         NR         NR         NR         0           PFAS PART 139 AIRPORT         0.250         0         0         NR         NR         NR         0           AQUEOUS FOAM NRC         0.250         0         0         NR         NR         NR         NR         0           MI AIRS         0.001         0         NR         NR         NR         NR         0           MI ASBESTOS         0.001         3         0         NR         <									
PFAS ATSDR         0.250         0         0         NR         NR         NR         0           PFAS WQP         0.250         0         0         NR         NR         NR         NR         0           PFAS NPDES         0.250         0         0         NR         NR         NR         NR         0           PFAS ECHO         0.250         0         0         NR         NR         NR         0           PFAS PART 139 AIRPORT         0.250         0         0         NR         NR         NR         0           AQUEOUS FOAM NRC         0.250         0         0         NR         NR         NR         0           MI PFAS         0.250         0         0         NR         NR         NR         0           MI AIRS         0.001         0         NR         NR         NR         NR         0           MI ASBESTOS         0.001         3         0         NR         NR         NR         NR         NR									
PFAS WQP         0.250         0         0         NR         NR         NR         NR         0           PFAS NPDES         0.250         0         0         NR         NR         NR         NR         0           PFAS ECHO         0.250         0         0         NR         NR         NR         0           PFAS PART 139 AIRPORT         0.250         0         0         NR         NR         NR         0           AQUEOUS FOAM NRC         0.250         0         0         NR         NR         NR         0           MI PFAS         0.250         0         0         NR         NR         NR         NR           MI AIRS         0.001         0         NR         NR         NR         NR         0           MI ASBESTOS         0.001         3         0         NR         NR         NR         NR         NR		0.050		-	-	NID			-
PFAS NPDES         0.250         0         0         NR         NR         NR         0           PFAS ECHO         0.250         0         0         NR         NR         NR         0           PFAS ECHO FIRE TRAINING0.250         0         0         NR         NR         NR         NR         0           PFAS PART 139 AIRPORT 0.250         0         0         NR         NR         NR         NR         0           AQUEOUS FOAM NRC         0.250         0         0         NR         NR         NR         NR         0           MI PFAS         0.250         0         0         NR         NR         NR         NR         0           MI AIRS         0.001         0         NR         NR         NR         NR         0           MI ASBESTOS         0.001         3         0         NR         NR         NR         NR         NR         3									
PFAS ECHO         0.250         0         0         NR         NR         NR         0           PFAS ECHO FIRE TRAINING0.250         0         0         NR         NR         NR         NR         0           PFAS PART 139 AIRPORT 0.250         0         0         NR         NR         NR         NR         0           AQUEOUS FOAM NRC 0.250         0         0         NR         NR         NR         NR         0           MI PFAS 0.250         0         0         NR         NR         NR         NR         0           MI AIRS 0.001         0         NR         NR         NR         NR         NR         0           MI ASBESTOS 0.001         3         0         NR         NR         NR         NR         NR									
PFAS ECHO FIRE TRAINING).250       0       0       NR       NR       NR       0         PFAS PART 139 AIRPORT 0.250       0       0       NR       NR       NR       0         AQUEOUS FOAM NRC 0.250       0       0       NR       NR       NR       NR       0         MI PFAS 0.250       0       0       NR       NR       NR       NR       0         MI AIRS 0.001       0       NR       NR       NR       NR       NR       0         MI ASBESTOS 0.001       3       0       NR       NR       NR       NR       NR       3									
PFAS PART 139 AIRPORT       0.250       0       0       NR       NR       NR       0         AQUEOUS FOAM NRC       0.250       0       0       NR       NR       NR       0         MI PFAS       0.250       0       0       NR       NR       NR       NR       0         MI AIRS       0.001       0       NR       NR       NR       NR       NR       0         MI ASBESTOS       0.001       3       0       NR       NR       NR       NR       3									
AQUEOUS FOAM NRC       0.250       0       0       NR       NR       NR       0         MI PFAS       0.250       0       0       NR       NR       NR       NR       0         MI AIRS       0.001       0       NR       NR       NR       NR       NR       0         MI ASBESTOS       0.001       3       0       NR       NR       NR       NR       3									
MI PFAS       0.250       0       0       NR       NR       NR       0         MI AIRS       0.001       0       NR       NR       NR       NR       0         MI ASBESTOS       0.001       3       0       NR       NR       NR       NR       3									
MI AIRS 0.001 0 NR NR NR NR 0 MI ASBESTOS 0.001 3 0 NR NR NR NR 3									
MI ASBESTOS 0.001 3 0 NR NR NR NR 3									
			3	_					
				0					

Database	Search Distance (Miles)	Target Property	< 1/8	1/8 - 1/4	1/4 - 1/2	1/2 - 1	> 1	Total Plotted
MI COAL ASH	0.500		0	0	0	NR	NR	0
MI DRYCLEANERS	0.250		0	0	NR	NR	NR	0
MI Financial Assurance	0.001		0	NR	NR	NR	NR	0
MI LEAD	0.001	1	0	NR	NR	NR	NR	1
NY MANIFEST	0.250		0	1	NR	NR	NR	1
MI NPDES	0.001		0	NR	NR	NR	NR	0
MI UIC	0.001		0	NR	NR	NR	NR	0
MI WDS	0.001	1	0	NR	NR	NR	NR	1
MINES MRDS	0.001		0	NR	NR	NR	NR	0
EDR HIGH RISK HISTORICA  EDR Exclusive Records  EDR MGP	1.000		0	0	0	2	NR	2
EDR Hist Auto	0.125		Ö	NR	NR	NR	NR	0
EDR Hist Cleaner	0.125		Ö	NR	NR	NR	NR	Ō
EDR RECOVERED GOVERNMENT ARCHIVES								
Exclusive Recovered Gov	vt. Archives							
MI RGA PART 201 MI RGA LF MI RGA LUST	0.001 0.001 0.001		0 0 0	NR NR NR	NR NR NR	NR NR NR	NR NR NR	0 0 0
- Totals		8	0	5	64	12	0	89

# NOTES:

TP = Target Property

NR = Not Requested at this Search Distance

Sites may be listed in more than one database

Direction Distance

**Property** 

Distance Elevation Site EDR ID Number

EDR ID Number

EPA ID Number

A1 MILLER MANOR MI ASBESTOS S122251252
Target 727 MILLER AVENUE N/A

727 MILLER AVENUE ANN ARBOR, MI 48103

Site 1 of 4 in cluster A

Actual: ASBESTOS:

**840 ft.** Notification ID: 130978

Name:MILLER MANORAddress:727 MILLER AVENUECity, State, Zip:ANN ARBOR, MI 48103

Contractor Name: TURNKEY Environmental Services

Project Number: CI300/113

Notification Type and Date: Emergency 04/10/2018

 Start Date:
 04/16/2018

 End Date:
 04/19/2018

 Linear Feet:
 Not reported

 Square Feet:
 1930

Notification ID: 150291

Name: MILLER MANOR
Address: 727 MILLER AVENUE
City,State,Zip: ANN ARBOR, MI 48103

Contractor Name: Environmental Maintenance Engineers, Inc.

Project Number: 20-580

Notification Type and Date: Emergency 11/25/2020

 Start Date:
 11/26/2020

 End Date:
 11/26/2020

 Linear Feet:
 Not reported

Square Feet: 10

A2 MAPLE TOWER LDHA LP RCRA-VSQG 1000528779
Target 727 MILLER AVE FINDS MID985612050

arget /2/ MILLER AVE FINDS MID9856120

Property ANN ARBOR, MI 48103 ECHO

Site 2 of 4 in cluster A

Actual: RCRA Listings:

840 ft. Date Form Received by Agency: 20150604

Handler Name: MAPLE TOWER LDHA LP

Handler Address:727 MILLER AVEHandler City, State, Zip:ANN ARBOR, MI 48103EPA ID:MID985612050Contact Name:LANCE R MITCHELL

Contact Address: Not reported
Contact City, State, Zip: Not reported
Contact Telephone: 734-794-6720 47229
Contact Fax: 734-994-0781
Contact Email: LMITCHELL@A2GOV.ORG

Contact Title: Not reported

EPA Region: 05
Land Type: Private

Federal Waste Generator Description: Conditionally Exempt Small Quantity Generator

Non-Notifier:

Biennial Report Cycle:

Accessibility:

Active Site Indicator:

State District Owner:

State District:

Mot reported

Handler Activities

Not reported

Not reported

Not reported

Not reported

Not reported

Active Site District:

Not reported

Not reported

Mailing Address:

727 MILLER AVE

Distance Elevation Site

ite Database(s) EPA ID Number

## MAPLE TOWER LDHA LP (Continued)

Closure Workload Universe:

1000528779

**EDR ID Number** 

Mailing City, State, Zip: ANN ARBOR, MI 48103

Owner Name: MAPLE TOWER LDHA LP

Owner Type: Private

Operator Name: MAPLE TOWER LDHA LP

Operator Type: Private Short-Term Generator Activity: No Importer Activity: No Mixed Waste Generator: No Transporter Activity: No Transfer Facility Activity: No Recycler Activity with Storage: Nο Small Quantity On-Site Burner Exemption: No Smelting Melting and Refining Furnace Exemption: No **Underground Injection Control:** No

Underground Injection Control:

Off-Site Waste Receipt:

Universal Waste Indicator:

Universal Waste Destination Facility:

No

Federal Universal Waste: No

Active Site Fed-Reg Treatment Storage and Disposal Facility:

Active Site Converter Treatment storage and Disposal Facility:

Active Site State-Reg Treatment Storage and Disposal Facility:

Not reported

Not reported

Not reported

Active Site State-Reg Handler: ---

Federal Facility Indicator:
Hazardous Secondary Material Indicator:
Sub-Part K Indicator:
Not reported
Not reported

Commercial TSD Indicator: No

Treatment Storage and Disposal Type:

2018 GPRA Permit Baseline:

2018 GPRA Renewals Baseline:

Permit Renewals Workload Universe:

Permit Workload Universe:

Permit Progress Universe:

Post-Closure Workload Universe:

Not reported

Not reported

Not reported

Not reported

Not reported

Not reported

202 GPRA Corrective Action Baseline:

Corrective Action Workload Universe:

No Subject to Corrective Action Universe:

No Non-TSDFs Where RCRA CA has Been Imposed Universe:

TSDFs Potentially Subject to CA Under 3004 (u)/(v) Universe:

No TSDFs Only Subject to CA under Discretionary Auth Universe:

No

Corrective Action Priority Ranking: No NCAPS ranking

Environmental Control Indicator:
Institutional Control Indicator:
No
Human Exposure Controls Indicator:
N/A
Groundwater Controls Indicator:
N/A

Operating TSDF Universe:

Not reported
Full Enforcement Universe:

Not reported

Significant Non-Complier Universe:

Unaddressed Significant Non-Complier Universe:

No Addressed Significant Non-Complier Universe:

No Significant Non-Complier With a Compliance Schedule Universe:

No Financial Assurance Required:

Not reported

Handler Date of Last Change: 20150609
Recognized Trader-Importer: No

Recognized Trader-Exporter:

No Importer of Spent Lead Acid Batteries:

No Exporter of Spent Lead Acid Batteries:

No

MAP FINDINGS Map ID Direction

Distance Elevation

Site Database(s) **EPA ID Number** 

## MAPLE TOWER LDHA LP (Continued)

1000528779

**EDR ID Number** 

Recycler Activity Without Storage: Not reported Manifest Broker: Not reported No

Sub-Part P Indicator:

Hazardous Waste Summary:

D001 Waste Code:

**IGNITABLE WASTE** Waste Description:

Handler - Owner Operator:

Owner/Operator Indicator: Owner

Owner/Operator Name: MAPLE TOWER LDHA LP

Legal Status: Private Date Became Current: 20140926 Date Ended Current: Not reported Owner/Operator Address: Not reported Owner/Operator City, State, Zip: Not reported Owner/Operator Telephone: Not reported Owner/Operator Telephone Ext: Not reported Owner/Operator Fax: Not reported Owner/Operator Email: Not reported

Owner/Operator Indicator: Owner Owner/Operator Name: CITY OF ANN ARBOR HOUSING COMM Legal Status: Municipal Date Became Current: 19700101 Date Ended Current: Not reported Owner/Operator Address: Not reported Owner/Operator City, State, Zip: Not reported Owner/Operator Telephone: Not reported Owner/Operator Telephone Ext: Not reported Owner/Operator Fax: Not reported Owner/Operator Email: Not reported

Owner/Operator Indicator: Operator

Owner/Operator Name: MAPLE TOWER LDHA LP

Legal Status: Private Date Became Current: 20140926 Date Ended Current: Not reported Owner/Operator Address: Not reported Owner/Operator City, State, Zip: Not reported Owner/Operator Telephone: Not reported Owner/Operator Telephone Ext: Not reported Owner/Operator Fax: Not reported Owner/Operator Email: Not reported

Owner/Operator Indicator: Operator Owner/Operator Name: CITY OF ANN ARBOR HOUSING COMM Legal Status: Municipal Date Became Current: 19700101 Date Ended Current: Not reported Owner/Operator Address: Not reported Owner/Operator City, State, Zip: Not reported Owner/Operator Telephone: Not reported Owner/Operator Telephone Ext: Not reported Owner/Operator Fax: Not reported

Distance EDR ID Number
Elevation Site EDR ID Number
Database(s) EPA ID Number

MAPLE TOWER LDHA LP (Continued)

1000528779

Owner/Operator Email: Not reported

Historic Generators:

Receive Date: 19910502 Handler Name: CITY OF ANN ARBOR HOUSING COMM

Federal Waste Generator Description: Conditionally Exempt Small Quantity Generator

State District Owner: Not reported

Large Quantity Handler of Universal Waste:

Recognized Trader Importer:

No
Recognized Trader Exporter:

No
Spent Lead Acid Battery Importer:

No
Spent Lead Acid Battery Exporter:

No
Current Record:

No

Non Storage Recycler Activity: Not reported Electronic Manifest Broker: Not reported

Receive Date: 20150604

Handler Name: MAPLE TOWER LDHA LP

Federal Waste Generator Description: Conditionally Exempt Small Quantity Generator

State District Owner: Not reported

Large Quantity Handler of Universal Waste:

Recognized Trader Importer:

No
Recognized Trader Exporter:

No
Spent Lead Acid Battery Importer:

No
Spent Lead Acid Battery Exporter:

No
Current Record:

No

Non Storage Recycler Activity: Not reported Electronic Manifest Broker: Not reported

List of NAICS Codes and Descriptions:

NAICS Code: 11131

NAICS Description: ORANGE GROVES

NAICS Code: 531110

NAICS Description: LESSORS OF RESIDENTIAL BUILDINGS AND DWELLINGS

Facility Has Received Notices of Violations:

Violations: No Violations Found

**Evaluation Action Summary:** 

Evaluations: No Evaluations Found

FINDS:

Registry ID: 110003656847

Click Here for FRS Facility Detail Report:

Environmental Interest/Information System:

RCRAInfo is a national information system that supports the Resource Conservation and Recovery Act (RCRA) program through the tracking of events and activities related to facilities that generate, transport, and treat, store, or dispose of hazardous waste. RCRAInfo allows RCRA program staff to track the notification, permit, compliance, and corrective action activities required under RCRA.

MAP FINDINGS Map ID

Direction Distance

**EDR ID Number** Elevation Site Database(s) **EPA ID Number** 

## MAPLE TOWER LDHA LP (Continued)

1000528779

Click this hyperlink while viewing on your computer to access additional FINDS: detail in the EDR Site Report.

ECHO:

Envid: 1000528779 Registry ID: 110003656847

DFR URL: http://echo.epa.gov/detailed-facility-report?fid=110003656847

MAPLE TOWER LDHA LP Name: Address: 727 MILLER AVE City, State, Zip: ANN ARBOR, MI 48103

MI ASBESTOS S119789825 А3 **MILLER MANOR 727 MILLER AVENUE Target** N/A

**Property** ANN ARBOR, MI 48103

Site 3 of 4 in cluster A

Actual: **ASBESTOS:** 840 ft. Notification ID: 143418

> Name: MILLER MANOR Address: 727 MILLER AVENUE City, State, Zip: ANN ARBOR, MI 48103

Contractor Name: Environmental Maintenance Engineers, Inc.

Project Number: 19-490

Notification Type and Date: Emergency 07/31/2019

Start Date: 07/31/2019 End Date: 07/31/2019 Linear Feet: Not reported

Square Feet: 30

Notification ID: 141702

Name: MILLER MANOR 727 MILLER AVENUE Address: ANN ARBOR, MI 48103 City,State,Zip:

Contractor Name: Environmental Maintenance Engineers, Inc.

Project Number: 19-317

Notification Type and Date: Emergency 05/13/2019

05/14/2019 Start Date: End Date: 05/14/2019 Linear Feet: Not reported

Square Feet: 16

Notification ID: 120189

MILLER MANOR Name: Address: 727 MILLER AVENUE City, State, Zip: ANN ARBOR, MI 48103

Contractor Name: Environmental Maintenance Engineers, Inc.

Project Number: Not reported

Notification Type and Date: Emergency 08/04/2016

Start Date: 08/05/2016 08/05/2016 End Date: Linear Feet: Not reported

Square Feet: 15

Notification ID: 146739

Name: MILLER MANOR 727 MILLER AVENUE Address:

Distance

Elevation Site Database(s) EPA ID Number

MILLER MANOR (Continued)

S119789825

**EDR ID Number** 

City, State, Zip: ANN ARBOR, MI 48103

Contractor Name: Environmental Maintenance Engineers, Inc.

Project Number: 20-035

Notification Type and Date: Emergency 01/15/2020

 Start Date:
 01/17/2020

 End Date:
 01/17/2020

 Linear Feet:
 Not reported

Square Feet: 20

Notification ID: 145625

Name: MILLER MANOR
Address: 727 MILLER AVENUE
City,State,Zip: ANN ARBOR, MI 48103

Contractor Name: Environmental Maintenance Engineers, Inc.

Project Number: 19-663

Notification Type and Date: Emergency 10/31/2019

 Start Date:
 10/31/2019

 End Date:
 11/01/2019

 Linear Feet:
 Not reported

Square Feet: 25

Notification ID: 148826

Name: MILLER MANOR
Address: 727 MILLER AVENUE
City,State,Zip: ANN ARBOR, MI 48103

Contractor Name: Environmental Maintenance Engineers, Inc.

Project Number: 20-347

Notification Type and Date: Emergency 07/20/2020

 Start Date:
 07/21/2020

 End Date:
 07/21/2020

 Linear Feet:
 Not reported

Square Feet: 12

Notification ID: 128683

Name: MILLER MANOR
Address: 727 MILLER AVENUE
City,State,Zip: ANN ARBOR, MI 48103

Contractor Name: Environmental Maintenance Engineers, Inc.

Project Number: 17-017B

Notification Type and Date: Regular 11/09/2017

 Start Date:
 11/27/2017

 End Date:
 11/27/2017

 Linear Feet:
 Not reported

Square Feet: 160

Notification ID: 128420

Name: MILLER MANOR
Address: 727 MILLER AVENUE
City,State,Zip: ANN ARBOR, MI 48103

Contractor Name: Environmental Maintenance Engineers, Inc.

Project Number: 17-017

Notification Type and Date: Regular 10/26/2017
Start Date: 11/09/2017
End Date: 11/10/2017
Linear Feet: Not reported
Square Feet: Not reported

Direction Distance

Distance Elevation Site EDR ID Number

EDR ID Number

EPA ID Number

A4 MILLER MANOR APARTMENTS MI ASBESTOS S111939673
Target 727 MILLER AVENUE MI LEAD N/A

Property ANN ARBOR, MI 48103

Site 4 of 4 in cluster A

 Actual:
 ASBESTOS:

 840 ft.
 Notification ID:
 159398

Name: MILLER MANOR APARTMENTS

Address: 727 MILLER AVENUE
City, State, Zip: ANN ARBOR, MI 48103

Contractor Name: Environmental Maintenance Engineers, Inc.

Project Number: 22-158

Notification Type and Date: Emergency 04/06/2022

 Start Date:
 04/07/2022

 End Date:
 04/07/2022

 Linear Feet:
 Not reported

Square Feet: 20

Notification ID: 161125

Name: MILLER MANOR APARTMENTS

Address: 727 MILLER AVENUE
City, State, Zip: ANN ARBOR, MI 48103
Contractor Name: Asbestos Abatement Inc.

Project Number: 1838

Notification Type and Date: Regular 08/04/2022

 Start Date:
 09/12/2022

 End Date:
 09/23/2022

 Linear Feet:
 Not reported

Square Feet: 30

Notification ID: 155116

Name: MILLER MANOR APARTMENTS

Address: 727 MILLER AVENUE
City,State,Zip: ANN ARBOR, MI 48103

Contractor Name: Environmental Maintenance Engineers, Inc.

Project Number: 21-435

Notification Type and Date: Emergency 08/31/2021

 Start Date:
 09/01/2021

 End Date:
 09/01/2021

 Linear Feet:
 Not reported

Square Feet: 24

Notification ID: 152021

Name: MILLER MANOR APARTMENTS

Address: 727 MILLER AVENUE
City,State,Zip: ANN ARBOR, MI 48103

Contractor Name: Environmental Maintenance Engineers, Inc.

Project Number: 21-075C

Notification Type and Date: Emergency 04/07/2021

 Start Date:
 04/08/2021

 End Date:
 04/08/2021

 Linear Feet:
 Not reported

Square Feet: 20

Notification ID: 152613

Name: MILLER MANOR APARTMENTS

Address: 727 MILLER AVENUE
City,State,Zip: ANN ARBOR, MI 48103

MI WDS

Direction Distance Elevation

evation Site Database(s) EPA ID Number

## **MILLER MANOR APARTMENTS (Continued)**

S111939673

**EDR ID Number** 

Contractor Name: Environmental Maintenance Engineers, Inc.

Project Number: 21-075D

Notification Type and Date: Emergency 05/10/2021

 Start Date:
 05/10/2021

 End Date:
 05/10/2021

 Linear Feet:
 Not reported

Square Feet: 12

Notification ID: 152612

Name: MILLER MANOR APARTMENTS

Address: 727 MILLER AVENUE
City, State, Zip: ANN ARBOR, MI 48103

Contractor Name: Environmental Maintenance Engineers, Inc.

Project Number: 21-223

Notification Type and Date: Emergency 05/10/2021

 Start Date:
 05/10/2021

 End Date:
 05/10/2021

 Linear Feet:
 Not reported

Square Feet: 15

LEAD CERT:

Name: Not reported
Address: 727 MILLER RD
City,State,Zip: ANN ARBOR, MI

SR #: 4058

Property Type: MULTIPLE FAMILY UNIT

Number Of Bedrooms:
Vear Of Construction:
Last Inspection Date:
Last Inspection Type:
Unknown
Inspected By:
Unknown
Hazard Control:
Ves

Address 2: Not reported Notification Date: Not reported Start Date: Not reported End Date: Not reported Revision #: Not reported Contractor Name: Not reported Not reported MI Cert # - 1: MI Cert # - 2: Not reported MI Cert # - 3: Not reported Contact Person - 1: Not reported Phone # - 1: Not reported Not reported Phone # - 2: Not reported Phone # - 3: Project Supervisor: Not reported Occupant Type: Not reported Housing Agency: Not reported Scope of Work Column1: Not reported Number of Service: Not reported Lead Based Paint Present: Not reported Lead Based Hazards Present: Not reported

Owner:

SR #: 4058

Owner Name/Tele: ANN ARBOR HOUSING COMMISSION, PH: UNKNOWN

Owner Address: UNKNOWN

MAP FINDINGS Map ID

Direction Distance

**EDR ID Number** Elevation Site Database(s) **EPA ID Number** 

## **MILLER MANOR APARTMENTS (Continued)**

S111939673

Owner City/State/Zip: UNKNOWN, MI-UNKNOWN

Inspection:

SR #: 4058 Inspection Date: Not reported Not reported Inspection Type: Not reported Inspected By: Phone: Not reported Hazards Found: Not reported

Haz Control:

4058 SR #: Start Date: 07/15/2013 End Date: 07/15/2013

Contractor Name Owner: ENVIRONMENTAL MAINTENANCE ENGINEERS INC.

Phone: (313)791-2600 Description: Abatement

WDS:

MAPLE TOWER LDHA LP Name: Address: 727 MILLER AVE City,State,Zip: ANN ARBOR, MI 48103 Site Id: MID985612050

WMD Id: 405093

Site Specific Name: MAPLE TOWER LDHA LP

Mailing Address: 727 MILLER AVE

Mailing City/State/Zip: 48103

WASHTENAW Mailing County:

**BILL MUNCYS SERVICE B5 ESE 423 MILLER AVE** ANN ARBOR, MI 48103

ANN ARBOR, MI 48103

1/8-1/4 0.214 mi.

Relative: Lower

Actual: 798 ft.

1132 ft. Site 1 of 3 in cluster B

City,State,Zip:

LUST: **BILL MUNCYS SERVICE** Name: Address: 423 MILLER AVE

> Facility ID: 37093 Source: Not reported Not reported Owner Name: Owner Address: Not reported Owner City, St, Zip: Not reported Owner Contact: Not reported Owner Phone: Not reported Country: Not reported District: Jackson

Bill Muncys Service Site Name:

42.28363 Latitude: Longitude: -83.75263 Date of Collection: Not reported

Method of Collection: The geographic coordinate determination method based on address

matching-house number.

100 Accuracy:

U001148462

N/A

MI LUST

MI UST

MI AUL

MI WDS

**MI INVENTORY** 

Direction Distance

Elevation Site Database(s) EPA ID Number

## **BILL MUNCYS SERVICE (Continued)**

U001148462

**EDR ID Number** 

Accuracy Value Unit: Not reported

Horizontal Data: North American Datum of 1983

Point Line Area: Not reported Desc Category: Not reported Regulatory Program: Not reported Risk Condition: Not reported Project Manager: Not reported Senate District: Not reported House District: Not reported US Congressional District: Not reported

Leak Number: 29517
Release Date: 01/25/1999
Substance Released: Not reported
Release Status: Closed
Release Closed Date: 01/14/2000

Leak Number: C-0073-99
Release Date: 02/02/1999
Substance Released: Unknown,Unknown

Release Status: Closed
Release Closed Date: 01/14/2000

UST:

Name: BILL MUNCYS SERVICE Address: 423 MILLER AVE

City,State,Zip: ANN ARBOR 48103-3339

Facility Type: CLOSED Facility ID: 00037093

Owner Name: BILL MUNCYS SERV
Owner Address: 423 MILLER AVE
Owner City: ANN ARBOR

Owner State: MI

48103-3339 Owner Zip: Owner Contact: Not reported 7349940873 Owner Phone: Contact: WM E MUNCY (734) 994-0873 Contact Phone: Date of Collection: 01/11/2001 Accuracy: 100 Horizontal Datum: NAD83 Accuracy Value Unit: **FEET** 

Source: STATE OF MICHIGAN

Point Line Area: POINT

Desc Category: Plant Entrance (Freight)

Method of Collection: Address Matching-House Number District: Region 2 - Jackson District Office

Tank ID: 1 Capacity: 500

Tank Status: Closed in Ground

Substance: Used Oil Install Date: Not reported 01/25/1999 Remove Date: Not reported Tank Number: Not reported Tank Details Compartments: Tank Release Detection: Not reported Pipe Release Detection: Not reported Piping Material: Not reported

MAP FINDINGS Map ID

Direction Distance

**EDR ID Number** Elevation Site Database(s) **EPA ID Number** 

#### **BILL MUNCYS SERVICE (Continued)**

U001148462

Piping Type: Not reported Not reported Tank Construction: Impressed Device: Not reported 42.28363 Latitude: Longitude: -83.75263

AUL:

**BILL MUNCYS SERVICE** Name: Address: **423 MILLER AVENUE** City, State, Zip: ANN ARBOR CITY, MI 48103

Status: Recorded Not reported Site Name:

423 Miller Ave., Ann Arbor Property:

Land Use Restriction Type: RC Program Type: Part 213 Nicholas Swartz Program Support Assigned User: Program Support Assigned Date: 05/13/2009 Legal Description Of Property: Migrated Based On The Deq Ref #: 11121305057 MDEQ Reference Number: RC-RRD-213-05-057 Property Or Description Restricted Area: Bill Muncy's Service

Lead Division: STD

File Name Of Hyperlinked Legal Doc: U:\\KERMIT\\11121305057.pdf

Mapped Polygons Area In Acres: 0.2177 Mapped Polygons Area In Square Miles: 0.0003 Date Data Entry Started: 05/13/2009 Date Data Entry Finished: 05/13/2009 Individual Or Staff Assoc With The Mapping: Nicholas Swartz

Program Used To Map Restricted Features: ArcInfo 9.3 and IcoMap 4.2

Date Legal Paperwork Stamped/Filed/Register Of Deeds: 11/10/1999

Commercial I Land Use Restriction: 0 Commercial li Land Use Restriction: 0 0 Commercial Iii Land Use Restriction: Commercial Iv Land Use Restriction: 0 Industrial Land Use Restriction: 0 Residential Land Use Restriction: 0 Recreational Land Use Restriction: 0 Multiple Land-Use Restrictions: 0 Site Specific Restrictions: 1 Groundwater Consumption Restrictions: 1 Groundwater Contact Restrictions: 0 Special Well Construction Requirements: 0 Special Building Restrictions: 0 Excavation And Soil Movement Restrictions: 1 Soil Movement Requirements: 0 There Is A Restriction On All Construction: 0 Monitoring Well Protected, No Tampering Or Removal: 0 There Is An Exposure Barrier In Place: 0 There Is A Health And Safety Plan: 1 There Is A Permanent Marker On The Site: 0

Comment: Request received on 6/15/2005.

Map Comments: Property polygon is NOT mapped in KERMIT as of 10/10/2008. LUR is

mapped in KERMIT as of 20090513 - Nick Swartz

INVENTORY:

Name: **BILL MUNCYS SERVICE** 

MAP FINDINGS Map ID

Direction Distance

**EDR ID Number** Elevation Site Database(s) **EPA ID Number** 

## **BILL MUNCYS SERVICE (Continued)**

U001148462

1009224134

N/A

**NY MANIFEST** 

Address: 423 MILLER AVE ANN ARBOR, MI 48103 City,State,Zip:

Township: Ann Arbor District: Jackson Data Source: Risk Controlled Bill Muncys Service Lust Name:

Regulatory Program: 213 Release Status: Closed Project Manager: Wilde, Dan Latitude: 42.283631 -83.752637 Longitude:

WDS:

Name: **BILL MUNCY SERVICE** Address: 423 MILLER AVE ANN ARBOR, MI 48103 City,State,Zip:

Site Id: MIG000010499 WMD Id: 457070

Site Specific Name: **BILL MUNCY SERVICE** 

Mailing Address: 423 MILLER AVE

Mailing City/State/Zip: 48103 Mailing County: WASHTENAW

**FULLSERV INC** 

603 WEST HURON STREET

6 **FULLSERV INC** 

SSE 1/8-1/4 0.227 mi. 1197 ft.

**603 WEST HURON STREET** ANN ARBOR, MI 48103

Relative: NY MANIFEST: Lower Name:

Address: Actual: City,State,Zip: 810 ft.

ANN ARBOR, MI 48103 USA Country:

EPA ID: MIG99999993 Facility Status: Not reported

603 WEST HURON STREET Location Address 1:

Code: ΒP

Location Address 2: Not reported Total Tanks: Not reported Location City: ANN ARBOR

Location State: ΜI 48103 Location Zip: Location Zip 4: Not reported

NY MANIFEST:

EPAID: MIG99999993 Mailing Name: **FULLSERV INC** Mailing Contact: TOMMY JOHNSON

Mailing Address 1: 603 WEST HURON STREET

Mailing Address 2: Not reported Mailing City: ANN ARBOR Mailing State: MΙ Mailing Zip: 48103 Mailing Zip 4: Not reported

Mailing Country: USA

3139130690 Mailing Phone:

Direction Distance

Distance Elevation Site EDR ID Number Database(s) EPA ID Number

B7 391 AND 401 MILLER ROAD MI INVENTORY S127499834
ESE 391 AND 401 MILLER ROAD MI BEA N/A

1/4-1/2 WASHTENAW (County), MI 48104

0.259 mi.

1365 ft. Site 2 of 3 in cluster B

Relative: INVENTORY:

 Lower
 Name:
 391 AND 401 MILLER ROAD

 Actual:
 Address:
 391 AND 401 MILLER ROAD

799 ft. City,State,Zip: MI 48104
Township: Ann Arbor City
District: Jackson

Data Source: Risks Not Determined

Lust Name: Not reported

Regulatory Program: 201

Release Status: Not reported
Project Manager: Wilde, Dan
Latitude: NaN
Longitude: NaN

BEA:

Name: 391 AND 401 MILLER ROAD Address: 391 AND 401 MILLER ROAD

MI 48104 City,State,Zip: Secondary Address: Not reported BEA Number: Not reported Not reported District: 08/24/2012 Date Received: Submitter Name: Not reported Petition Determination: Not reported Petition Disclosure: Not reported Not reported Category: Determination 20107A: Not reported Reviewer: Not reported Division Assigned: Not reported 81000776 Location ID:

Submittal Type: Baseline Environmental Assessment

Submittal Number: B201201191JK
Approval Status: RRD Received
Workflow Status: Submitted

Date Submitted: 2012-08-28 10:29:32
Date Completed: Not reported
Township: Ann Arbor City
Work Unit: Jackson

Comments: Category B1 REVIEW CONCLUSION: BEA identifies a new concern, in whole

or in part, and assessment of the available information indicates no

imminent, ongoing or evident future significant risk exists.

Organization: Trenton Corporation
Contact: Christie L. Santiago
Contact Type: Submitter Contact

Direction Distance

Elevation Site Database(s) EPA ID Number

B8 MI BEA S112241405
ESE 391 AND 401 MILLER ROAD N/A

391 AND 401 MILLER ROAD ANN ARBOR CITY, MI 48104

1/4-1/2 0.259 mi.

1365 ft. Site 3 of 3 in cluster B

Relative: BEA: Lower Name:

LowerName:Not reportedActual:Address:391 AND 401 MILLER ROAD

799 ft. City,State,Zip: ANN ARBOR CITY, MI 48104
Secondary Address: Not reported
BEA Number: 1191
District: Jackson
Date Received: 08/24/2012

Submitter Name: Trenton Corporation

Petition Determination: No Request

Petition Disclosure: 0

Category: Not reported
Determination 20107A: No Request
Reviewer: hisket
Division Assigned: RD

Not reported Location ID: Submittal Type: Not reported Submittal Number: Not reported Approval Status: Not reported Workflow Status: Not reported Date Submitted: Not reported Date Completed: Not reported Township: Not reported Work Unit: Not reported Comments: Not reported Organization: Not reported Contact: Not reported Contact Type: Not reported

C9 DALE KRULL CONST MI LUST U001147611
ENE 221 FELCH ST MI UST N/A

1/4-1/2 ANN ARBOR, MI 48103

0.308 mi.

1628 ft. Site 1 of 5 in cluster C

Relative:

Lower LUST: Nan

Actual: Name: DALE KRULL CONST 790 ft. Address: 221 FELCH ST

City, State, Zip: ANN ARBOR, MI 48103

Facility ID: 36137 Source: Not reported WING, GREG Owner Name: Owner Address: Not reported Not reported Owner City, St, Zip: Not reported Owner Contact: Owner Phone: Not reported Country: Not reported District: Jackson

Site Name: Saline Construction

Latitude: 42.28623 Longitude: -83.75044 Date of Collection: Not reported

Method of Collection: The geographic coordinate determination method based on address

MI INVENTORY

**MI ASBESTOS** 

MI BEA MI WDS **EDR ID Number** 

Direction Distance

Elevation Site Database(s) EPA ID Number

## **DALE KRULL CONST (Continued)**

U001147611

**EDR ID Number** 

matching-house number.

Accuracy: 100

Accuracy Value Unit: Not reported

Horizontal Data: North American Datum of 1983

Point Line Area: Not reported
Desc Category: Not reported
Regulatory Program: Not reported
Risk Condition: Not reported
Project Manager: Not reported
Senate District: Not reported
House District: Not reported
US Congressional District: Not reported

Leak Number:20238Release Date:05/27/1992Substance Released:Not reportedRelease Status:ClosedRelease Closed Date:07/07/1993

Leak Number: C-0852-92
Release Date: 05/27/1992
Substance Released: Diesel
Release Status: Closed
Release Closed Date: 07/07/1993

UST:

Name: DALE KRULL CONST Address: 221 FELCH ST

City, State, Zip: ANN ARBOR 48103-3369

Facility Type: CLOSED Facility ID: 00036137

Owner Name: B & H INVESTMENTS
Owner Address: 725 W ELLSWORTH RD

Owner City: ANN ARBOR
Owner State: MI

48108-3320 Owner Zip: Owner Contact: Not reported 7347696781 Owner Phone: Contact: JACOB W. HAAS (734) 769-6781 Contact Phone: Date of Collection: 01/11/2001 Accuracy: 100 Horizontal Datum: NAD83

Source: STATE OF MICHIGAN

Point Line Area: POINT

Accuracy Value Unit:

Desc Category: Plant Entrance (Freight)

Method of Collection: Address Matching-House Number District: Region 2 - Jackson District Office

**FEET** 

Tank ID: 1
Capacity: 5000

Tank Status: Removed from Ground

Substance: Gasoline
Install Date: 01/01/1975
Remove Date: 06/20/1996
Tank Number: Not reported
Tank Details Compartments: Not reported
Tank Release Detection: Not reported

Direction Distance

**EDR ID Number** Elevation Site Database(s) **EPA ID Number** 

## **DALE KRULL CONST (Continued)**

U001147611

Pipe Release Detection: Not reported Not reported Piping Material: Piping Type: Not reported Tank Construction: Not reported Impressed Device: Not reported 42.28623 Latitude: -83.75044 Longitude:

INVENTORY:

Name: 221 FELCH STREET Address: 221 FELCH STREET

City,State,Zip: MI 48103 Township: Ann Arbor City District: Jackson

Data Source: Risks Not Determined

Lust Name: Not reported

Regulatory Program: 201

Release Status: Not reported Project Manager: Wilde, Dan Latitude: NaN Longitude: NaN

ASBESTOS:

Notification ID: 124927 Name: BUILDING

Address: 221 FELCH STREET City, State, Zip: ANN ARBOR, MI 48103 Contractor Name: Rightway Remediation LLC

Project Number: Not reported Notification Type and Date: Regular 05/10/2017 Start Date: 06/12/2017 End Date: 06/15/2017 Linear Feet: 25 4000 Square Feet:

BEA:

Name: 221 FELCH STREET 221 FELCH STREET Address:

City,State,Zip: MI 48103 Secondary Address: Not reported BEA Number: Not reported District: Not reported 04/10/2017 Date Received: Submitter Name: Not reported Petition Determination: Not reported Petition Disclosure: Not reported Not reported Category: Determination 20107A: Not reported Reviewer: Not reported Division Assigned: Not reported 81000723 Location ID:

Submittal Type: Baseline Environmental Assessment

Submittal Number: B201701568JK Approval Status: RRD Received Workflow Status: Submitted

Date Submitted: 2017-04-14 13:54:27

Direction Distance

**EDR ID Number** Elevation Site Database(s) **EPA ID Number** 

**DALE KRULL CONST (Continued)** 

U001147611

Date Completed: Not reported Ann Arbor City Township: Work Unit: Jackson Comments: Not reported

Organization: Kingsley Condominiums, LLC

Mary Hoeh Contact: Contact Type: **Submitter Contact** 

WDS:

Name: J C BEAL GROUP Address: 221 FELCH ST City,State,Zip: ANN ARBOR, MI 48103

Site Id: MIK858948376

WMD Id: 452925

Site Specific Name: BEAL CONSTRUCTION SERVICES INC

Mailing Address: 221 FELCH ST Mailing City/State/Zip: 48103

WASHTENAW

Mailing County:

**B&HINVESTMENTS** Name: Address: 221 FELCH ST City,State,Zip: ANN ARBOR, MI 48103

Site Id: MIG000037415

WMD Id: 444628

Site Specific Name: **B&HINVESTMENTS** Mailing Address: 221 FELCH ST

Mailing City/State/Zip: 48103

Mailing County: WASHTENAW

10 WCP INVESTMENTS PARTNERSHIP

**ESE** 117 N 1ST ST ANN ARBOR, MI 48104

1/4-1/2 0.313 mi. 1655 ft.

Relative: LUST: Lower WCP INVESTMENTS PARTNERSHIP Name:

Address: 117 N 1ST ST Actual:

City,State,Zip: ANN ARBOR, MI 48104 813 ft.

Facility ID: 35012 Source: Not reported Owner Name: Poole, Charles Not reported Owner Address: Owner City,St,Zip: Not reported Owner Contact: Not reported Owner Phone: 248-675-9392 Country: Not reported District: Jackson

Site Name: Wcp Investments Partnership

Latitude: 42.28171 Longitude: -83.75113 Date of Collection: Not reported

Method of Collection: The geographic coordinate determination method based on address

matching-house number.

100 Accuracy:

Accuracy Value Unit: Not reported

Horizontal Data: North American Datum of 1983 MI LUST

MI UST

U000714759

N/A

Direction Distance

Elevation Site Database(s) EPA ID Number

## WCP INVESTMENTS PARTNERSHIP (Continued)

U000714759

**EDR ID Number** 

Point Line Area: Not reported
Desc Category: Not reported
Regulatory Program: Not reported
Risk Condition: Not reported
Project Manager: Not reported
Senate District: Not reported
House District: Not reported
US Congressional District: Not reported

Leak Number: 19149
Release Date: 03/19/1991
Substance Released: Unknown
Release Status: Closed
Release Closed Date: 08/06/1993

Leak Number: C-3069-91
Release Date: 03/19/1991
Substance Released: Unknown
Release Status: Closed
Release Closed Date: 08/06/1993

UST:

Name: WCP INVESTMENTS PARTNERSHIP

Address: 117 N 1ST ST

City,State,Zip: ANN ARBOR 48104-1354

Facility Type: CLOSED Facility ID: 00035012

Owner Name: WCP INVESTMENTS PARTNERSHIP

Owner Address: 425 N MAIN ST Owner City: ANN ARBOR

Owner State: MI

Owner Zip: 48104-1157 Owner Contact: Not reported 7346633213 Owner Phone: THOMAS PORTER Contact: Contact Phone: (734) 663-3213 Date of Collection: 01/11/2001 Accuracy: 100 Horizontal Datum: NAD83 Accuracy Value Unit: **FEET** 

Source: STATE OF MICHIGAN

Point Line Area: POINT

Desc Category: Plant Entrance (Freight)

Method of Collection: Address Matching-House Number District: Region 2 - Jackson District Office

Tank ID: 1 Capacity: 15000

Tank Status: Removed from Ground

Other(UNK) Substance: Not reported Install Date: 07/06/1991 Remove Date: Tank Number: Not reported Tank Details Compartments: Not reported Not reported Tank Release Detection: Not reported Pipe Release Detection: Piping Material: Not reported Piping Type: Not reported Tank Construction: Not reported

Direction Distance

**EDR ID Number** Elevation Site Database(s) **EPA ID Number** 

WCP INVESTMENTS PARTNERSHIP (Continued)

U000714759

S110126804

Impressed Device: Not reported 42.28171 Latitude: Longitude: -83.75113

D11 396-424 W. WASHINGTON/ANNARBOR YMCA MI INVENTORY

396-424 W. WASHINGTON ST. MI PART 201 SE N/A

1/4-1/2 ANN ARBOR, MI 48103 MI BEA

0.318 mi.

1677 ft. Site 1 of 2 in cluster D

Relative: INVENTORY: Lower 396-424 W. WASHINGTON/ANNARBOR YMCA Name:

Address: 396-424 W. WASHINGTON ST. Actual:

City,State,Zip: ANN ARBOR, MI 48103 804 ft.

Township: Ann Arbor City District: Jackson

Data Source: Risks Present and Require Action in Short-term

Lust Name: Not reported Regulatory Program: 201

Release Status: Not reported Project Manager: Wilde, Dan Latitude: 42.281025 Longitude: -83.752361

PART 201:

Facility ID: 81000555

**Facility Status: Evaluation conducted** 

Source: Not reported

SAM Score: 36

SAM Score Date: 05/31/2005 Township: 02S Range: 06E Section: 29

Not reported Quarter: Quarter/Quarter: Not reported Pollutants: Not reported

BEA:

396-424 W. WASHINGTON/ANNARBOR YMCA Name:

Address: 396-424 W. WASHINGTON ST.

ANN ARBOR, MI 48103 City,State,Zip:

Secondary Address: Not reported BEA Number: Not reported Not reported District: Date Received: 01/28/2002 Not reported Submitter Name: Not reported Petition Determination: Petition Disclosure: Not reported Category: Not reported Determination 20107A: Not reported Not reported Reviewer: Not reported Division Assigned: 81000555 Location ID:

Submittal Type: **Baseline Environmental Assessment** 

P200200337JK Submittal Number: Approval Status: **RRD** Received Workflow Status: Submitted

Direction Distance

Elevation Site Database(s) EPA ID Number

396-424 W. WASHINGTON/ANNARBOR YMCA (Continued)

S110126804

**EDR ID Number** 

Date Submitted: 2004-01-31 07:29:04
Date Completed: Not reported
Township: Ann Arbor City
Work Unit: Jackson

Comments: I responded with brief written e-mail and telephone call on 2/13/02.

Awaiting a response within 15 business days of this date.

Organization: Ann Arbor YMCA
Contact: Cathi Duchon
Contact Type: Submitter Contact

E12 206 210 MILLER AVENUE & 307 309 NORTH ASHLEY STREE

ESE 206 210 MILLER AVENUE

MI BEA S127499119

N/A

1/4-1/2 ANN ARBOR, MI 48103

0.323 mi.

1705 ft. Site 1 of 6 in cluster E

Relative: BEA: Lower Na

Name: 206 210 MILLER AVENUE & 307 309 NORTH ASHLEY STREET

 Actual:
 Address:
 206 210 MILLER AVENUE

 811 ft.
 City,State,Zip:
 ANN ARBOR, MI 48103

Secondary Address: Not reported BEA Number: Not reported Not reported District: 12/26/2017 Date Received: Submitter Name: Not reported Petition Determination: Not reported Petition Disclosure: Not reported Category: Not reported Determination 20107A: Not reported Reviewer: Not reported Division Assigned: Not reported 81000711 Location ID:

Submittal Type: Baseline Environmental Assessment

Submittal Number: B201701614JK
Approval Status: RRD Received
Workflow Status: Submitted
Date Submitted: 2018-01-05 10:58:28

Date Submitted. 2016-01-05 10.

Date Completed: Not reported
Township: Not reported
Work Unit: Jackson

Comments: CONTENT MANAGER
Organization: Huron Contracting, LLC
Contact: Joseph Hunter
Contact Type: Submitter Contact

\_\_\_\_

C13 MI BEA S105768045 ENE 220 FELCH STREET N/A

1/4-1/2 ANN ARBOR TOWNSHIP, MI

0.323 mi.

1706 ft. Site 2 of 5 in cluster C

Relative: BEA:

Lower Name: Not reported

Actual:Address:220 FELCH STREET790 ft.City,State,Zip:ANN ARBOR TOWNSHIP, MI

Secondary Address: Not reported

Direction Distance

Elevation Site Database(s) **EPA ID Number** 

(Continued) S105768045

BEA Number: 54 Jackson District: Date Received: 12/18/1996

Submitter Name: Ann Arbor Art Association

Petition Determination: No Request

Petition Disclosure: Category: Ν

Determination 20107A: No Request temppm Reviewer: Division Assigned: STD Location ID: Not reported Not reported Submittal Type: Submittal Number: Not reported Approval Status: Not reported Workflow Status: Not reported Date Submitted: Not reported Date Completed: Not reported Township: Not reported Work Unit: Not reported Comments: Not reported Organization: Not reported Contact: Not reported Not reported Contact Type:

**C.B DEVELOPMENT** MI LUST U003082673 220 FELCH ST MI UST N/A

**ENE** 1/4-1/2 ANN ARBOR, MI 48103

0.323 mi.

C14

1706 ft. Site 3 of 5 in cluster C

Relative: LUST: Lower Name: C.B DEVELOPMENT 220 FELCH ST Address: Actual:

City,State,Zip: ANN ARBOR, MI 48103 790 ft. Facility ID: 20892

Source: Not reported Owner Name: Hikade, Robert Owner Address: Not reported Owner City, St, Zip: Not reported Not reported Owner Contact: Owner Phone: (517) 321-3331 Country: Not reported District: Jackson

Site Name: Saline Construction

42.28651 Latitude: Longitude: -83.75064 Date of Collection: Not reported

The geographic coordinate determination method based on address Method of Collection:

matching-house number.

100 Accuracy:

Accuracy Value Unit: Not reported

Horizontal Data: North American Datum of 1983 Center of a facility or station Point Line Area:

Desc Category: Not reported Regulatory Program: Not reported Risk Condition: Not reported Not reported Project Manager: Senate District: Not reported MI AIRS

MI BEA

**EDR ID Number** 

Direction Distance

**EDR ID Number** Elevation Site Database(s) **EPA ID Number** 

## C.B DEVELOPMENT (Continued)

U003082673

House District: Not reported US Congressional District: Not reported

Leak Number: 20068 Release Date: 06/04/1992 Substance Released: Not reported Release Status: Closed 04/23/1997 Release Closed Date:

Leak Number: 20227 Release Date: 05/26/1992 Substance Released: Not reported Release Status: Closed Release Closed Date: 04/23/1997

Leak Number: 20253 05/28/1992 Release Date: Substance Released: Not reported Release Status: Closed Release Closed Date: 04/23/1997

Leak Number: C-0851-92 Release Date: 05/26/1992 Substance Released: Diesel Release Status: Closed Release Closed Date: 04/23/1997

Leak Number: C-0856-92 05/28/1992 Release Date: Substance Released: Diesel Release Status: Closed Release Closed Date: 04/23/1997

Leak Number: C-0908-92 06/04/1992 Release Date: Substance Released: Gasoline Release Status: Closed Release Closed Date: 04/23/1997

UST:

C.B DEVELOPMENT Name: Address: 220 FELCH ST

City,State,Zip: ANN ARBOR 48103-3392

Facility Type: **CLOSED** Facility ID: 00020892

Owner Name: **CB DEVELOPEMENT** Owner Address: 725 W ELLSWORTH RD

Owner City: ANN ARBOR

Owner State: MI

48108-3320 Owner Zip: Owner Contact: Not reported Owner Phone: 7347696781 Contact: DONALD BUTCHER

Contact Phone: (734) 769-6781 Date of Collection: 01/11/2001 Accuracy: 100 Horizontal Datum: NAD83 Accuracy Value Unit: **FEET** 

Direction Distance

Elevation Site Database(s) EPA ID Number

# C.B DEVELOPMENT (Continued)

U003082673

**EDR ID Number** 

Source: STATE OF MICHIGAN

Point Line Area: POINT

Desc Category: Plant Entrance (Freight)

Method of Collection: Address Matching-House Number District: Region 2 - Jackson District Office

 Tank ID:
 4

 Capacity:
 4000

Tank Status: Removed from Ground

Substance: Diesel Install Date: Not reported 05/28/1992 Remove Date: Not reported Tank Number: Not reported Tank Details Compartments: Tank Release Detection: Not reported Pipe Release Detection: Not reported Not reported Piping Material: Piping Type: Not reported Tank Construction: Not reported Impressed Device: Not reported Latitude: 42.28651 Longitude: -83.75064

Name: C.B DEVELOPMENT Address: 220 FELCH ST

City, State, Zip: ANN ARBOR 48103-3392

Facility Type: CLOSED Facility ID: 00020892

Owner Name: CB DEVELOPEMENT
Owner Address: 725 W ELLSWORTH RD

Owner City: ANN ARBOR

Owner State: MI

 Owner Zip:
 48108-3320

 Owner Contact:
 Not reported

 Owner Phone:
 7347696781

 Contact:
 DONALD BUTCHER

Contact: DONALD BOTC
Contact Phone: (734) 769-6781
Date of Collection: 01/11/2001
Accuracy: 100
Horizontal Datum: NAD83
Accuracy Value Unit: FEET

Source: STATE OF MICHIGAN

Point Line Area: POINT

Desc Category: Plant Entrance (Freight)

Method of Collection: Address Matching-House Number
District: Region 2 - Jackson District Office

Tank ID: 3 Capacity: 1000

Tank Status: Removed from Ground

Substance: Diesel

Install Date: Not reported 05/28/1992 Remove Date: Tank Number: Not reported Not reported Tank Details Compartments: Tank Release Detection: Not reported Pipe Release Detection: Not reported Piping Material: Not reported Piping Type: Not reported

Direction Distance

Elevation Site Database(s) EPA ID Number

## C.B DEVELOPMENT (Continued)

U003082673

**EDR ID Number** 

Tank Construction:

Impressed Device:

Latitude:

Longitude:

Not reported
42.28651
-83.75064

Name: C.B DEVELOPMENT Address: 220 FELCH ST

City, State, Zip: ANN ARBOR 48103-3392

Facility Type: CLOSED Facility ID: 00020892

Owner Name: CB DEVELOPEMENT
Owner Address: 725 W ELLSWORTH RD

Owner City: ANN ARBOR

Owner State: MI

 Owner Zip:
 48108-3320

 Owner Contact:
 Not reported

 Owner Phone:
 7347696781

 Contact:
 DONALD BUTCHER

Contact Phone: (734) 769-6781
Date of Collection: 01/11/2001
Accuracy: 100
Horizontal Datum: NAD83

Horizontal Datum: NAD83 Accuracy Value Unit: FEET

Source: STATE OF MICHIGAN

Point Line Area: POINT

Desc Category: Plant Entrance (Freight)

Method of Collection: Address Matching-House Number District: Region 2 - Jackson District Office

Tank ID: 2 Capacity: 500

Tank Status: Removed from Ground

Substance: Diesel Install Date: Not reported Remove Date: 05/28/1992 Not reported Tank Number: Tank Details Compartments: Not reported Tank Release Detection: Not reported Pipe Release Detection: Not reported Piping Material: Not reported Piping Type: Not reported Tank Construction: Not reported Impressed Device: Not reported Latitude: 42.28651 -83.75064 Longitude:

Name: C.B DEVELOPMENT Address: 220 FELCH ST

City, State, Zip: ANN ARBOR 48103-3392

Facility Type: CLOSED Facility ID: 00020892

Owner Name: CB DEVELOPEMENT
Owner Address: 725 W ELLSWORTH RD

Owner City: ANN ARBOR

Owner State: MI

 Owner Zip:
 48108-3320

 Owner Contact:
 Not reported

 Owner Phone:
 7347696781

Direction Distance

Elevation Site Database(s) EPA ID Number

## C.B DEVELOPMENT (Continued)

U003082673

**EDR ID Number** 

Contact: DONALD BUTCHER
Contact Phone: (734) 769-6781
Date of Collection: 01/11/2001
Accuracy: 100
Horizontal Datum: NAD83
Accuracy Value Unit: FEET

Source: STATE OF MICHIGAN

Point Line Area: POINT

Desc Category: Plant Entrance (Freight)

Method of Collection: Address Matching-House Number
District: Region 2 - Jackson District Office

Tank ID: 1 Capacity: 500

Tank Status: Removed from Ground

Substance: Gasoline Install Date: 05/11/1969 05/28/1992 Remove Date: Tank Number: Not reported Tank Details Compartments: Not reported Tank Release Detection: Not reported Pipe Release Detection: Not reported Piping Material: Not reported Piping Type: Not reported Tank Construction: Not reported Not reported Impressed Device: 42.28651 Latitude: Longitude: -83.75064

AIRS:

Name: MICHIGAN FEDERATION OF FOOD CO-OPS (DAILY GRIND)

Address: 220 FELCH STREET
City, State, Zip: ANN ARBOR, MI 48103

State Registration Number: B7537
Naics Code: Not reported
Contact Email: Not reported
Contact Name: Not reported
Contact Phone: Not reported

Contact Address: (same as site address)

Contact City, St, Zip:

Permit Number:

Date Received:

Not reported
899-80
10/06/1980

Application Reason: TWO FABRIC FILTER BAGS ON TWO EXISTING VENTS TO CONTROL FUGITIVE

**EMISSIONS** 

Record Type: Not reported State County FIPS: Not reported Facility Category: Not reported SIC Primary: Not reported Not reported Tribal Code: Facility Status Code: Not reported Facility Status: Active Supplemental Location Text: NO<sub>3</sub> Business Name: Not reported Principal Product: Not reported Principal Product Description: Not reported

UTM Zone (Geo Coordinates Universal Transverse Mercator System): Not reported

UTM Horizontal Coord: Not reported UTM Vertical Coord: Not reported

Direction Distance

Elevation Site Database(s) EPA ID Number

C.B DEVELOPMENT (Continued)

U003082673

**EDR ID Number** 

Mailing Name: Not reported Not reported Mailing Contact Person: Mailing Street: Not reported Mailing City: Not reported Mailing State: Not reported Mailing Zip: Not reported Mailing Zip 4 Extension: Not reported Compliance Person: Not reported Compliance Area Code: Not reported Compliance Phone Number: Not reported **Emission Inventory Contact Person:** Not reported El Contact Area Code: Not reported El Contact Phone Number: Not reported Permit Contact Person: Not reported Permit Contact Person Area Code: Not reported Permit Contact Person Phone Number: Not reported Not reported Federal Employer Id Number: # Of Employees: Not reported Reporting Year: Not reported Date Record Was Created: Not reported

BEA:

Name: C.B DEVELOPMENT Address: 220 FELCH ST

City,State,Zip: ANN ARBOR, MI 48103

Secondary Address: Not reported BEA Number: Not reported District: Not reported Date Received: 01/15/2009 Submitter Name: Not reported Petition Determination: Not reported Petition Disclosure: Not reported Category: Not reported Determination 20107A: Not reported Not reported Reviewer: Not reported Division Assigned: 00020892 Location ID:

Submittal Type: Baseline Environmental Assessment

Submittal Number: P200900949JK
Approval Status: RRD Received
Workflow Status: Submitted

Date Submitted: 2009-01-16 13:56:36

Date Completed:

Township:

Work Unit:

Not reported
Ann Arbor
Jackson

Comments: Category A1 (Associated ID #s like ITS and Site ID go here.) REVIEW

CONCLUSION: BEA is entirely of previously identified concerns, and concerns have already been dealt with appropriately. FURTHER

ASSESSMENT, NOTIFICATION, AND/OR MITIGATION ACTION TO BE TAKEN: (any

other information is entered here) Notification provided to: Date:

(Name here) (date here)

Organization: A2 Real Property Group LLC

Contact: Robert Cleveland
Contact Type: Submitter Contact

Name: C.B DEVELOPMENT Address: 220 FELCH ST

Direction Distance

Elevation Site Database(s) EPA ID Number

C.B DEVELOPMENT (Continued)

City,State,Zip: ANN ARBOR, MI 48103

Secondary Address: Not reported BEA Number: Not reported District: Not reported Date Received: 12/18/1996 Not reported Submitter Name: Not reported Petition Determination: Petition Disclosure: Not reported Not reported Category: Determination 20107A: Not reported Not reported Reviewer: Division Assigned: Not reported

Submittal Type: Baseline Environmental Assessment

00020892

Submittal Number: B199600054JK
Approval Status: RRD Received
Workflow Status: Submitted

Date Submitted: 2004-01-31 07:29:04

Date Completed: Not reported
Township: Ann Arbor
Work Unit: Jackson

Comments: Category A1 (Associated ID #s like ITS and Site ID go here.) REVIEW

CONCLUSION: BEA is entirely of previously identified concerns, and concerns have already been dealt with appropriately. FURTHER

ASSESSMENT, NOTIFICATION, AND/OR MITIGATION ACTION TO BE TAKEN: (any

other information is entered here) Notification provided to: Date:

(Name here) (date here) Ann Arbor Art Association Ms. Marsha Chamberlain

Contact Type: Submitter Contact

C15 ANN ARBOR ART CENTER (FMR. STD OIL) MI AUL S118839642
ENE 220 FELCH ST. N/A

1/4-1/2 ANN ARBOR CITY, MI

Location ID:

Organization:

Contact:

0.323 mi.

1706 ft. Site 4 of 5 in cluster C

 Relative:
 AUL:

 Lower
 Name:

 ANN ARBOR ART CENTER (FMR. STD OIL)

 Actual:
 Address:
 220 FELCH ST.

 790 ft.
 City,State,Zip:
 ANN ARBOR CITY, MI

 Status:
 Pending

Site Name: Ann Arbor Art Center (Fmr. Std Oil)

Property: on-site
Land Use Restriction Type: RC
Program Type: Part 201
Program Support Assigned User: Not reported
Program Support Assigned Date: Not reported
Legal Description Of Property: Site Address
Based On The Deg Ref #: 11120116050

MDEQ Reference Number: RC-RRD-201-16-050
Property Or Description Restricted Area: Not reported

Lead Division: RRD

File Name Of Hyperlinked Legal Doc:

Mapped Polygons Area In Acres:

Mapped Polygons Area In Square Miles:

Date Data Entry Started:

Date Data Entry Finished:

Not reported

Not reported

Not reported

**EDR ID Number** 

U003082673

Direction Distance

**EDR ID Number** Elevation Site Database(s) **EPA ID Number** 

## ANN ARBOR ART CENTER (FMR. STD OIL) (Continued)

S118839642

Individual Or Staff Assoc With The Mapping: Not reported Program Used To Map Restricted Features: Not reported Date Legal Paperwork Stamped/Filed/Register Of Deeds: Not reported Commercial I Land Use Restriction: Commercial li Land Use Restriction: 0

0 Commercial lii Land Use Restriction: 0 Commercial Iv Land Use Restriction: Industrial Land Use Restriction: 0 Residential Land Use Restriction: 0 Recreational Land Use Restriction: 0 0 Multiple Land-Use Restrictions: Site Specific Restrictions: 0 **Groundwater Consumption Restrictions:** 0 **Groundwater Contact Restrictions:** 0 Special Well Construction Requirements: 0 Special Building Restrictions: 0 Excavation And Soil Movement Restrictions: 0 Soil Movement Requirements: 0 There Is A Restriction On All Construction: 0 0 Monitoring Well Protected, No Tampering Or Removal: There Is An Exposure Barrier In Place: 0 There Is A Health And Safety Plan: 0 There Is A Permanent Marker On The Site:

Comment: 20160615 provided reference # to consultant.

Map Comments: Not reported

C16 ANN ARBOR ART CTR (FORMER STANDARD OIL)

MI BEA \$109416630

N/A

220 FELCH 1/4-1/2 ANN ARBOR CITY, MI

0.323 mi.

**ENE** 

1706 ft. Site 5 of 5 in cluster C

Relative: BEA:

Lower Name: ANN ARBOR ART CTR (FORMER STANDARD OIL)

Address: 220 FELCH Actual:

City, State, Zip: ANN ARBOR CITY, MI 790 ft.

> Secondary Address: Not reported BEA Number: 949 District: Jackson 01/15/2009 Date Received:

Submitter Name: A2 Real Property Group LLC

Petition Determination: Affirmed Petition Disclosure: Ν Category:

Determination 20107A: No Request Reviewer: katkov Division Assigned: RRD Location ID: Not reported Submittal Type: Not reported Submittal Number: Not reported Approval Status: Not reported Workflow Status: Not reported Date Submitted: Not reported Date Completed: Not reported Township: Not reported Work Unit: Not reported Not reported Comments: Organization: Not reported

Direction Distance

Distance Elevation Site EDR ID Number

EDR ID Number

EPA ID Number

#### ANN ARBOR ART CTR (FORMER STANDARD OIL) (Continued)

S109416630

Contact: Not reported Contact Type: Not reported

E17 206 210 MILLER AVENUE & 307 309 NORTH ASHLEY STREE MI INVENTORY S128267048
ESE 206 210 MILLER AVENUE, & 307 309 NORTH ASHLEY STREET MI BEA N/A

1/4-1/2 ANN ARBOR, MI 48103

0.328 mi.

1731 ft. Site 2 of 6 in cluster E

Relative: INVENTORY:

LowerName:206 210 MILLER AVENUE & 307 309 NORTH ASHLEY STREETActual:Address:206 210 MILLER AVENUE, & 307 309 NORTH ASHLEY STREET

811 ft. City, State, Zip: ANN ARBOR, MI 48103

Township: Not reported District: Jackson

Data Source: Risks Not Determined

Lust Name: Not reported

Regulatory Program: 201

Release Status: Not reported
Project Manager: Wilde, Dan
Latitude: 42.28358616
Longitude: -83.75003373

BEA:

Name: 206 210 MILLER AVENUE & 307 309 NORTH ASHLEY STREET Address: 206 210 MILLER AVENUE, & 307 309 NORTH ASHLEY STREET

City, State, Zip: ANN ARBOR, MI 48103

Secondary Address: Not reported BEA Number: Not reported District: Not reported Date Received: 12/26/2017 Submitter Name: Not reported Petition Determination: Not reported Not reported Petition Disclosure: Not reported Category: Determination 20107A: Not reported Reviewer: Not reported Division Assigned: Not reported 81000711 Location ID: Submittal Type: BEA

Submittal Number: B201701614JK
Approval Status: RRD Received
Workflow Status: Submitted

Date Submitted: 2018-01-05 10:58:28
Date Completed: Not reported

Township: Not reported Work Unit: Jackson

Comments: CONTENT MANAGER
Organization: Huron Contracting, LLC

Contact: Not reported
Contact Type: Submitter Contact

Direction Distance

Elevation Site Database(s) EPA ID Number

E18 NRT (10000227) MI LUST S123643429
ESE 202 MILLER AVE MI INVENTORY N/A

1/4-1/2 ANN ARBOR, MI 48104 MI BEA

0.339 mi.

1790 ft. Site 3 of 6 in cluster E

Relative: LUST: Lower Name:

Actual: Address: 202 MILLER AVE 814 ft. City, State, Zip: ANN ARBOR, MI 48104

Facility ID: 10000227 Source: Not reported Owner Name: Haskll, Dave Owner Address: Not reported Owner City,St,Zip: Not reported Owner Contact: Not reported Owner Phone: Not reported Country: Not reported District: Jackson

Site Name: NRT(Fac 10000227)
Latitude: Not reported

**NRT** 

Longitude: Not reported Date of Collection: Not reported Method of Collection: Not reported Not reported Accuracy: Accuracy Value Unit: Not reported Not reported Horizontal Data: Not reported Point Line Area: Desc Category: Not reported Regulatory Program: Not reported Risk Condition: Not reported Project Manager: Not reported Senate District: Not reported House District: Not reported US Congressional District: Not reported

Leak Number:32112Release Date:11/05/2018Substance Released:UnknownRelease Status:OpenRelease Closed Date:Not reported

Leak Number: C-0252-18
Release Date: 11/05/2018
Substance Released: Unknown
Release Status: Open
Release Closed Date: Not reported

INVENTORY:

 Name:
 202 MILLER AVENUE

 Address:
 202 MILLER AVE

 City,State,Zip:
 ANN ARBOR, MI 48104

Township: Not reported District: Jackson

Data Source: Risks Not Determined

Lust Name: Not reported

Regulatory Program: 201

Release Status: Not reported Project Manager: Wilde, Dan Latitude: 42.28355815

**EDR ID Number** 

Direction Distance

**EDR ID Number** Elevation Site Database(s) **EPA ID Number** 

NRT (10000227) (Continued)

S123643429

Longitude: -83.74989035

NRT Name:

Address: 202 MILLER AVE City, State, Zip: ANN ARBOR, MI 48104

Township: Ann Arbor District: Jackson

Data Source: Risks Not Determined Lust Name: NRT(Fac 10000227)

Regulatory Program: 213 Release Status: Open Wilde, Dan Project Manager: Latitude: NaN Longitude: NaN

BEA:

202 MILLER AVENUE Name: Address: 202 MILLER AVE City,State,Zip: ANN ARBOR, MI 48104

Secondary Address: Not reported BEA Number: Not reported Not reported District: Date Received: 07/05/2018 Not reported Submitter Name: Not reported Petition Determination: Petition Disclosure: Not reported Not reported Category: Determination 20107A: Not reported Reviewer: Not reported Division Assigned: Not reported Location ID: 81000707 Submittal Type: BEA

B201801659JK Submittal Number: Approval Status: **RRD** Received Workflow Status: Submitted

Date Submitted: 2018-07-17 11:09:36 Not reported Date Completed: Township: Not reported Work Unit: Jackson

Comments: CONTENT MANAGER (LKG)

Organization: 202 Miller, LLC Contact: Not reported Contact Type: **Submitter Contact** 

D19 U000266403 **PARKS & RECREATION BLDG** MI LUST SE **415 W WASHINGTON ST** MI UST N/A

1/4-1/2 ANN ARBOR, MI 48103 0.346 mi.

1829 ft. Site 2 of 2 in cluster D

LUST: Relative: Lower PARKS & RECREATION BLDG Name: 415 W WASHINGTON ST Address: Actual: City, State, Zip: ANN ARBOR, MI 48103 808 ft.

Facility ID: 8428 Source: Not reported Owner Name: Assoc Inc, V&V MI INVENTORY

**MI AIRS** 

Direction Distance

Elevation Site Database(s) EPA ID Number

## PARKS & RECREATION BLDG (Continued)

U000266403

**EDR ID Number** 

Owner Address: Not reported
Owner City,St,Zip: Not reported
Owner Contact: Not reported
Owner Phone: Not reported
Country: Not reported
District: Jackson

Site Name: Parks & Recreation Bldg

Latitude: 42.28043 Longitude: -83.75225 Date of Collection: Not reported

Method of Collection: The geographic coordinate determination method based on address

matching-house number.

Accuracy: 100

Accuracy Value Unit: Not reported

Horizontal Data: North American Datum of 1983

Point Line Area: Not reported
Desc Category: Not reported
Regulatory Program: Not reported
Risk Condition: Not reported
Project Manager: Not reported
Senate District: Not reported
House District: Not reported
US Congressional District: Not reported

Leak Number: 15752
Release Date: 12/20/1989
Substance Released: Not reported
Release Status: Open
Release Closed Date: Not reported

Leak Number:19213Release Date:03/06/1992Substance Released:Not reportedRelease Status:OpenRelease Closed Date:Not reported

Leak Number: 32522
Release Date: 09/19/1989
Substance Released: Not reported
Release Status: Open
Release Closed Date: Not reported

Leak Number: C-0371-92
Release Date: 03/06/1992
Substance Released: Gasoline
Release Status: Open

Release Closed Date: Not reported

Leak Number: C-0549-89
Release Date: 09/19/1989
Substance Released: Not reported
Release Status: Open
Release Closed Date: Not reported

Leak Number: C-1222-89
Release Date: 12/20/1989
Substance Released: Not reported

Direction Distance

Elevation Site Database(s) EPA ID Number

## PARKS & RECREATION BLDG (Continued)

U000266403

**EDR ID Number** 

Release Status: Open
Release Closed Date: Not reported

UST:

Name: PARKS & RECREATION BLDG
Address: 415 W WASHINGTON ST
City, State, Zip: ANN ARBOR 48103-4229

Facility Type: CLOSED Facility ID: 00008428

Owner Name: CITY OF ANN ARBOR

Owner Address: PO BOX 8647 100 N FIFTH AVE

Owner City: ANN ARBOR
Owner State: MI
Owner Zip: 48107

 Owner Zip:
 48107

 Owner Contact:
 Not reported

 Owner Phone:
 7347946000

 Contact:
 DANIEL J. CULLEN

 Contact Phone:
 (734) 994-6696

 Date of Collection:
 01/11/2001

Accuracy: 100
Horizontal Datum: NAD83
Accuracy Value Unit: FEET

Source: STATE OF MICHIGAN

Point Line Area: POINT

Desc Category: Plant Entrance (Freight)

Method of Collection: Address Matching-House Number District: Region 2 - Jackson District Office

 Tank ID:
 3

 Capacity:
 1000

Tank Status: Removed from Ground

Diesel Substance: Install Date: 04/02/1982 Remove Date: 12/19/1989 Tank Number: Not reported Tank Details Compartments: Not reported Tank Release Detection: Not reported Pipe Release Detection: Not reported Piping Material: Not reported Piping Type: Not reported Not reported Tank Construction: Not reported Impressed Device: Latitude: 42.28043 Longitude: -83.75225

Name: PARKS & RECREATION BLDG
Address: 415 W WASHINGTON ST
City,State,Zip: ANN ARBOR 48103-4229

Facility Type: CLOSED Facility ID: 00008428

Owner Name: CITY OF ANN ARBOR

Owner Address: PO BOX 8647 100 N FIFTH AVE

Owner City: ANN ARBOR

Owner State: MI
Owner Zip: 48107
Owner Contact: Not reported
Owner Phone: 7347946000
Contact: DANIEL J. CULLEN
Contact Phone: (734) 994-6696

Direction Distance

Elevation Site Database(s) EPA ID Number

## PARKS & RECREATION BLDG (Continued)

U000266403

**EDR ID Number** 

Date of Collection: 01/11/2001
Accuracy: 100
Horizontal Datum: NAD83
Accuracy Value Unit: FEET

Source: STATE OF MICHIGAN

Point Line Area: POINT

Desc Category: Plant Entrance (Freight)

Method of Collection: Address Matching-House Number District: Region 2 - Jackson District Office

Tank ID: 2 Capacity: 6000

Tank Status: Removed from Ground

Substance: Gasoline Install Date: 04/02/1982 Remove Date: 02/19/1993 Tank Number: Not reported Tank Details Compartments: Not reported Tank Release Detection: Not reported Pipe Release Detection: Not reported Piping Material: Not reported Piping Type: Not reported Tank Construction: Not reported Impressed Device: Not reported Latitude: 42.28043 Longitude: -83.75225

Name: PARKS & RECREATION BLDG
Address: 415 W WASHINGTON ST
City,State,Zip: ANN ARBOR 48103-4229

Facility Type: CLOSED Facility ID: 00008428

Owner Name: CITY OF ANN ARBOR

Owner Address: PO BOX 8647 100 N FIFTH AVE

Owner City: ANN ARBOR

Owner State: MI 48107 Owner Zip: Owner Contact: Not reported Owner Phone: 7347946000 DANIEL J. CULLEN Contact: Contact Phone: (734) 994-6696 Date of Collection: 01/11/2001 Accuracy: 100 Horizontal Datum: NAD83

Source: STATE OF MICHIGAN

Point Line Area: POINT

Desc Category: Plant Entrance (Freight)

Method of Collection: Address Matching-House Number District: Region 2 - Jackson District Office

**FEET** 

Tank ID:

Accuracy Value Unit:

Capacity: 6000

Tank Status: Removed from Ground

Substance: Gasoline
Install Date: 04/02/1982
Remove Date: 02/19/1993
Tank Number: Not reported
Tank Details Compartments: Not reported

Direction Distance

**EDR ID Number** Elevation Site Database(s) **EPA ID Number** 

## PARKS & RECREATION BLDG (Continued)

U000266403

Tank Release Detection: Not reported Pipe Release Detection: Not reported Piping Material: Not reported Piping Type: Not reported Tank Construction: Not reported Impressed Device: Not reported 42.28043 Latitude: -83.75225 Longitude:

INVENTORY:

PARKS & RECREATION BLDG Name: Address: 415 W WASHINGTON ST ANN ARBOR, MI 48103 City,State,Zip:

Township: Ann Arbor District: Jackson

Data Source: Risks Present and Immediate Lust Name: Parks & Recreation Bldg

Regulatory Program: Release Status: Open Wilde, Dan Project Manager: Latitude: 42.280434 Longitude: -83.752253

AIRS:

Name: ANN ARBOR, CITY OF

Address: 415 W WASHINGTON STREET

City, State, Zip: ANN ARBOR, MI 48107

State Registration Number: N5977 Naics Code: Not reported Contact Email: Not reported Contact Name: WILLIAM WHEELER Contact Phone: 3139942744 Contact Address: P.O. BOX 8647

ANN ARBOR, MI 48107 Contact City, St, Zip:

Permit Number: 392-96 Date Received: 08/09/1996

Application Reason: REMEDIATION SYSTEM FOR SOIL CONTAM W/ GASOL & F.O.

Record Type: Not reported State County FIPS: Not reported Facility Category: Not reported SIC Primary: Not reported Tribal Code: Not reported Facility Status Code: Not reported Facility Status: InActive Not reported Supplemental Location Text: **Business Name:** Not reported Principal Product: Not reported Principal Product Description: Not reported

UTM Zone (Geo Coordinates Universal Transverse Mercator System): Not reported

**UTM Horizontal Coord:** Not reported **UTM Vertical Coord:** Not reported Mailing Name: Not reported Mailing Contact Person: Not reported Mailing Street: Not reported Mailing City: Not reported Mailing State: Not reported

Direction Distance

**EDR ID Number** Elevation Site Database(s) **EPA ID Number** 

## PARKS & RECREATION BLDG (Continued)

U000266403

Mailing Zip: Not reported Mailing Zip 4 Extension: Not reported Compliance Person: Not reported Compliance Area Code: Not reported Compliance Phone Number: Not reported **Emission Inventory Contact Person:** Not reported El Contact Area Code: Not reported El Contact Phone Number: Not reported Permit Contact Person: Not reported Permit Contact Person Area Code: Not reported Permit Contact Person Phone Number: Not reported Not reported Federal Employer Id Number: # Of Employees: Not reported Reporting Year: Not reported Date Record Was Created: Not reported

S108084201 E20 MI BEA N/A

Not reported

110 MILLER

**ESE** 110 MILLER

1/4-1/2 ANN ARBOR CITY, MI

0.364 mi.

1921 ft. Site 4 of 6 in cluster E

BEA: Relative: Lower Name: Address: Actual:

ANN ARBOR CITY, MI City, State, Zip: 817 ft. Secondary Address: Not reported

BEA Number: 335 Jackson District: Date Received: 01/04/2002

Submitter Name: Ann Arbor Real Estate Group LLC

Petition Determination: Affirmed Petition Disclosure: Category: Ν Determination 20107A: Affirmed Reviewer: katkov Division Assigned: **ERD** Location ID: Not reported Not reported Submittal Type: Submittal Number: Not reported Approval Status: Not reported Workflow Status: Not reported

Date Submitted: Not reported Date Completed: Not reported Not reported Township: Work Unit: Not reported Not reported Comments: Organization: Not reported Contact: Not reported Contact Type: Not reported

Direction Distance

Distance EDR ID Number Elevation Site EDR ID Number Database(s) EPA ID Number

E21 110 MILLER MI BEA S127498474
ESE 110 MILLER N/A

110 MILLER 110 MILLER

Not reported

MI 48104

1/4-1/2 WASHTENAW (County), MI 48104

0.364 mi.

1921 ft. Site 5 of 6 in cluster E

Relative: BEA: Lower Name:

Actual: Address:
817 ft. City,State,Zip:
Secondary Address:

BEA Number: Not reported District: Not reported Date Received: 01/04/2002 Submitter Name: Not reported Petition Determination: Not reported Petition Disclosure: Not reported Category: Not reported Determination 20107A: Not reported Reviewer: Not reported

Reviewer: Not reported Division Assigned: Not reported Location ID: 81000680

Submittal Type: Baseline Environmental Assessment

Submittal Number: P200200335JK
Approval Status: RRD Received
Workflow Status: Submitted
Date Submitted: 2004-01-31 07:29:04
Date Completed: Not reported
Township: Ann Arbor City
Work Unit: Jackson

Comments: CONTENT MANAGER

Organization: Ann Arbor Real Estate Group LLC

110 MILLER

Contact: Mr Gerald Spears
Contact Type: Submitter Contact

E22 110 MILLER MI INVENTORY S127819046
ESE 110 MILLER AVENUE MI BEA N/A

1/4-1/2 ANN ARBOR, MI 48104

0.364 mi.

1921 ft. Site 6 of 6 in cluster E

Relative: INVENTORY: Lower Name:

 Actual:
 Address:
 110 MILLER AVENUE

 817 ft.
 City,State,Zip:
 ANN ARBOR, MI 48104

Township: Not reported District: Jackson

Data Source: Risks Not Determined Lust Name: Not reported

Regulatory Program: 201
Release Status: Not reported
Project Manager: Wilde, Dan
Latitude: 42.2835139
Longitude: -83.74923369

BEA:

Name: 110 MILLER

Address: 110 MILLER AVENUE
City,State,Zip: ANN ARBOR, MI 48104

Direction Distance

Elevation Site Database(s) **EPA ID Number** 

110 MILLER (Continued) S127819046

Secondary Address: Not reported BEA Number: Not reported Not reported District: Date Received: 01/04/2002 Submitter Name: Not reported Petition Determination: Not reported Not reported Petition Disclosure: Category: Not reported Determination 20107A: Not reported

Reviewer: Not reported Division Assigned: Not reported 81000680 Location ID:

Submittal Type: **Baseline Environmental Assessment** 

Submittal Number: P200200335JK Approval Status: **RRD** Received Workflow Status: Submitted

2004-01-31 00:00:00 Date Submitted:

Date Completed: Not reported Township: Not reported Work Unit: Jackson

Comments: **CONTENT MANAGER** 

Organization: Not reported

Mr Gerald Spears, Migrate from ERNIE Contact:

Contact Type: **Submitter Contact** 

F23 **ASHLEY TERRANCE DEVELOPMENT** MI LUST U004051408 MI UST N/A

SE 208 W HURON ST 1/4-1/2 ANN ARBOR, MI 48104

0.366 mi.

Lower

1933 ft. Site 1 of 3 in cluster F

LUST: Relative:

ASHLEY TERRANCE DEVELOPMENT Name: 208 W HURON ST Address: Actual:

City,State,Zip: ANN ARBOR, MI 48104 824 ft.

Facility ID: 41872 Source: Not reported Owner Name: Data Syst, Electronic Owner Address: Not reported

Owner City, St, Zip: Not reported Owner Contact: Not reported Owner Phone: (214) 605-8674 Country: Not reported District: Jackson

Ashley Terrance Development Site Name:

Latitude: 42.28161 -83.75020 Longitude: Not reported Date of Collection:

Method of Collection: The geographic coordinate determination method based on GPS code

measurements (pseudo range) standard positioning service (SA Off).

Accuracy:

Accuracy Value Unit: Not reported

Horizontal Data: North American Datum of 1983

Point Line Area: Not reported Desc Category: Not reported Regulatory Program: Not reported Risk Condition: Not reported Project Manager: Not reported **EDR ID Number** 

Direction Distance

Elevation Site Database(s) EPA ID Number

## **ASHLEY TERRANCE DEVELOPMENT (Continued)**

U004051408

**EDR ID Number** 

Senate District: Not reported House District: Not reported US Congressional District: Not reported

Leak Number:8755Release Date:07/24/2006Substance Released:DieselRelease Status:ClosedRelease Closed Date:01/08/2008

Leak Number: 8755
Release Date: 07/24/2006
Substance Released: Gasoline
Release Status: Closed
Release Closed Date: 01/08/2008

Leak Number:C-0249-06Release Date:07/24/2006Substance Released:Gasoline,DieselRelease Status:ClosedRelease Closed Date:01/08/2008

UST:

Name: ASHLEY TERRANCE DEVELOPMENT

Address: 208 W HURON ST
City, State, Zip: ANN ARBOR 48104-1319

Facility Type: CLOSED Facility ID: 00041872

Owner Name: ASHLEY TERRACE HOLDINGS LLC
Owner Address: 30600 TELEGRAPH RD SUITE 4290

Owner City: BINGHAM FARMS

Owner State: MI Owner Zip: 48025 Owner Contact: Not reported Owner Phone: 2482036458 Jim Hehle Contact: Contact Phone: (248) 203-6458 Date of Collection: 10/07/2006 Accuracy: 40 NAD83 Horizontal Datum: Accuracy Value Unit: **FEET** 

Source: STATE OF MICHIGAN

Point Line Area: POINT

Desc Category: Plant Entrance (Freight)

Method of Collection: GPS Code Meas. Standard Positioning Service SA Off

District: Region 2 - Jackson District Office

Tank ID: 2 Capacity: 650

Tank Status: Removed from Ground

Substance: Gasoline Install Date: Not reported Remove Date: 07/12/2006 Tank Number: Not reported Not reported Tank Details Compartments: Not reported Tank Release Detection: Pipe Release Detection: Not reported Piping Material: Not reported Piping Type: Not reported

Direction Distance

Elevation Site Database(s) **EPA ID Number** 

**ASHLEY TERRANCE DEVELOPMENT (Continued)** 

U004051408

**EDR ID Number** 

Tank Construction: Not reported Impressed Device: Not reported 42.28161 Latitude: Longitude: -83.75020

ASHLEY TERRANCE DEVELOPMENT Name:

Address: 208 W HURON ST City,State,Zip: ANN ARBOR 48104-1319

Facility Type: CLOSED Facility ID: 00041872

ASHLEY TERRACE HOLDINGS LLC Owner Name: Owner Address: 30600 TELEGRAPH RD SUITE 4290

**BINGHAM FARMS** Owner City:

Owner State: MI Owner Zip: 48025 Owner Contact: Not reported Owner Phone: 2482036458 Contact: Jim Hehle Contact Phone: (248) 203-6458 10/07/2006 Date of Collection: 40 Accuracy:

NAD83 Horizontal Datum: Accuracy Value Unit: **FEET** 

STATE OF MICHIGAN Source:

Point Line Area: **POINT** 

Desc Category: Plant Entrance (Freight)

Method of Collection: GPS Code Meas. Standard Positioning Service SA Off

District: Region 2 - Jackson District Office

Tank ID: Capacity: 1000

Tank Status: Removed from Ground

Substance: Gasoline Install Date: Not reported 07/12/2006 Remove Date: Not reported Tank Number: Tank Details Compartments: Not reported Tank Release Detection: Not reported Pipe Release Detection: Not reported Piping Material: Not reported Piping Type: Not reported Tank Construction: Not reported Impressed Device: Not reported Latitude: 42.28161 -83.75020 Longitude:

MI BEA S107466504 F24 N/A

SE **204 W HURON** 

1/4-1/2 **ANN ARBOR CITY, MI 48104** 

0.368 mi.

1943 ft. Site 2 of 3 in cluster F

Relative: BEA: Lower Name: Not reported 204 W HURON Address: Actual:

City,State,Zip: ANN ARBOR CITY, MI 48104 825 ft.

Secondary Address: Not reported BEA Number: 669 District: Jackson

MAP FINDINGS Map ID Direction

Distance

**EDR ID Number** Elevation Site Database(s) **EPA ID Number** 

(Continued) S107466504

Date Received: 11/22/2005

Ashley Terrace Holdings LLC Submitter Name:

Petition Determination: Affirmed Petition Disclosure: Category: Ν

Determination 20107A: No Request Reviewer: katkov Division Assigned: **ERD** Location ID: Not reported Submittal Type: Not reported Not reported Submittal Number: Not reported Approval Status: Workflow Status: Not reported Date Submitted: Not reported Not reported Date Completed:

Not reported Township: Work Unit: Not reported Not reported Comments: Organization: Not reported Contact: Not reported Contact Type: Not reported

Name: Not reported Address: 204 W HURON

City,State,Zip: ANN ARBOR CITY, MI 48104

Secondary Address: Not reported BEA Number: 670 District: Jackson 11/22/2005 Date Received:

Ashley Terrace Condominiums LLC Submitter Name:

Petition Determination: Affirmed Petition Disclosure: Category: Ν

Determination 20107A: No Request Reviewer: katkov ERD Division Assigned: Not reported Location ID: Submittal Type: Not reported Submittal Number: Not reported Approval Status: Not reported Workflow Status: Not reported Date Submitted: Not reported Date Completed: Not reported Not reported Township: Work Unit: Not reported Comments: Not reported Organization: Not reported Contact: Not reported Contact Type: Not reported

Direction Distance

Distance EDR ID Number
Elevation Site EPA ID Number

F25 204 W HURON MI INVENTORY S127499109
SE 204 W HURON MI BEA N/A

1/4-1/2 WASHTENAW (County), MI 48104

0.368 mi.

1943 ft. Site 3 of 3 in cluster F

Relative: INVENTORY: Lower Name:

 Lower
 Name:
 204 W HURON

 Actual:
 Address:
 204 W HURON

 825 ft.
 City,State,Zip:
 MI 48104

 Township:
 Not reported

 District:
 Jackson

Data Source: Risks Not Determined

Lust Name: Not reported

Regulatory Program: 201

Release Status: Not reported Project Manager: Wilde, Dan Latitude: 42.28168544 Longitude: -83.74998715

BEA:

204 W HURON Name: Address: 204 W HURON MI 48104 City,State,Zip: Secondary Address: Not reported BEA Number: Not reported Not reported District: Date Received: 11/22/2005 Not reported Submitter Name: Petition Determination: Not reported Petition Disclosure: Not reported Not reported Category: Determination 20107A: Not reported Reviewer: Not reported Division Assigned: Not reported 81000710 Location ID:

Submittal Type: Baseline Environmental Assessment

Submittal Number: P200500669JK
Approval Status: RRD Received
Workflow Status: Submitted

Date Submitted: 2005-11-23 08:24:34
Date Completed: Not reported
Township: Not reported
Work Unit: Jackson

Comments: CONTENT MANAGER Category B1 (Associated ID #s like ITS and Site ID go

here.) REVIEW CONCLUSION: BEA identifies a new concern, in whole or in

part, and assessment of the available information indicates no imminent, ongoing or evident future significant risk exists. FURTHER

ASSESSMENT, NOTIFICATION, AND/OR MITIGATION ACTION TO BE TAKEN: (any

other information is entered here) Notification provided to: Date:

(Name here)

Organization: Ashley Terrace Holdings LLC

Contact: Mr Laith Hermiz
Contact Type: Submitter Contact

Name: 204 W HURON
Address: 204 W HURON
City,State,Zip: MI 48104
Secondary Address: Not reported

Direction Distance

Distance Elevation Site EDR ID Number

Database(s) EPA ID Number

204 W HURON (Continued) S127499109

BEA Number: Not reported
District: Not reported
Date Received: 11/22/2005
Submitter Name: Not reported
Petition Determination: Not reported
Petition Disclosure: Not reported
Category: Not reported

Determination 20107A:

Reviewer:

Division Assigned:

Location ID:

Not reported

Not reported

Not reported

Not reported

81000710

Submittal Type: Baseline Environmental Assessment

Submittal Number: P200500670JK
Approval Status: RRD Received
Workflow Status: Submitted

Date Submitted: 2005-11-23 08:57:33

Date Completed:

Township:

Work Unit:

Not reported

Not reported

Jackson

Comments: CONTENT MANAGER Category B1 (Associated ID #s like ITS and Site ID go

here.) REVIEW CONCLUSION: BEA identifies a new concern, in whole or in

part, and assessment of the available information indicates no imminent, ongoing or evident future significant risk exists. FURTHER

ASSESSMENT, NOTIFICATION, AND/OR MITIGATION ACTION TO BE TAKEN: (any

other information is entered here) Notification provided to: Date:

(Name here)

Organization: Ashley Terrace Condominiums LLC

Contact: Mr Laith Hermiz
Contact Type: Submitter Contact

\_\_\_\_\_

26 BEAKES STREET SERVICE STATION MI LUST U000266122
East 101 BEAKES ST MI UST N/A

East 101 BEAKES ST 1/4-1/2 ANN ARBOR, MI 48104

0.399 mi. 2106 ft.

Relative: LUST: Lower Name:

Lower Name: BEAKES STREET SERVICE STATION

Actual: Address: 101 BEAKES ST 812 ft. City,State,Zip: ANN ARBOR, MI 48104

Facility ID: 10245 Source: Not reported Owner Name: Of Kinde, Village Owner Address: Not reported Owner City, St, Zip: Not reported Owner Contact: Not reported Owner Phone: Not reported Country: Not reported District: Jackson Site Name: Beakes St Latitude: 42.28506 Longitude: -83.74831 Date of Collection: Not reported

Method of Collection: The geographic coordinate determination method based on address

matching-house number.

Accuracy: 100

Accuracy Value Unit: Not reported

Horizontal Data: North American Datum of 1983

Direction Distance

Elevation Site Database(s) EPA ID Number

## **BEAKES STREET SERVICE STATION (Continued)**

U000266122

**EDR ID Number** 

Point Line Area: Not reported Desc Category: Not reported Regulatory Program: Not reported Risk Condition: Not reported Project Manager: Not reported Senate District: Not reported House District: Not reported US Congressional District: Not reported

Leak Number:32475Release Date:09/27/1989Substance Released:Not reportedRelease Status:ClosedRelease Closed Date:08/23/1994

Leak Number: C-0587-89
Release Date: 09/27/1989
Substance Released: Not reported
Release Status: Closed
Release Closed Date: 08/23/1994

UST:

Owner State:

Name: BEAKES STREET SERVICE STATION

Address: 101 BEAKES ST

City,State,Zip: ANN ARBOR 48104-1009

Facility Type: CLOSED Facility ID: 00010245

Owner Name: CITY OF ANN ARBOR

Owner Address: PO BOX 8647 100 N FIFTH AVE

MI

Owner City: ANN ARBOR

Owner Zip: 48107 Owner Contact: Not reported 7347946000 Owner Phone: DANIEL J. CULLEN Contact: Contact Phone: (734) 994-6696 Date of Collection: 01/11/2001 Accuracy: 100 Horizontal Datum: NAD83 Accuracy Value Unit: **FEET** 

Source: STATE OF MICHIGAN

Point Line Area: POINT

Desc Category: Plant Entrance (Freight)

Method of Collection: Address Matching-House Number District: Region 2 - Jackson District Office

Tank ID: 5 Capacity: 2000

Tank Status: Removed from Ground

Used Oil Substance: 04/11/1956 Install Date: Remove Date: 09/27/1989 Tank Number: Not reported Tank Details Compartments: Not reported Not reported Tank Release Detection: Not reported Pipe Release Detection: Piping Material: Not reported Piping Type: Not reported Tank Construction: Not reported

Direction Distance

Elevation Site Database(s) EPA ID Number

#### **BEAKES STREET SERVICE STATION (Continued)**

U000266122

**EDR ID Number** 

Impressed Device: Not reported Latitude: 42.28506 Longitude: -83.74831

Name: BEAKES STREET SERVICE STATION

Address: 101 BEAKES ST

City,State,Zip: ANN ARBOR 48104-1009

Facility Type: CLOSED Facility ID: 00010245

Owner Name: CITY OF ANN ARBOR

Owner Address: PO BOX 8647 100 N FIFTH AVE

Owner City: ANN ARBOR

Owner State: MI Owner Zip: 48107 Owner Contact: Not reported Owner Phone: 7347946000 Contact: DANIEL J. CULLEN (734) 994-6696 Contact Phone: Date of Collection: 01/11/2001 Accuracy: 100

Horizontal Datum: NAD83 Accuracy Value Unit: FEET

Source: STATE OF MICHIGAN

Point Line Area: POINT

Desc Category: Plant Entrance (Freight)

Method of Collection: Address Matching-House Number District: Region 2 - Jackson District Office

Tank ID: 4 Capacity: 500

Tank Status: Removed from Ground Other(FUEL OIL) Substance: Install Date: 04/11/1956 Remove Date: 09/27/1989 Tank Number: Not reported Tank Details Compartments: Not reported Tank Release Detection: Not reported Pipe Release Detection: Not reported Piping Material: Not reported Piping Type: Not reported Tank Construction: Not reported Impressed Device: Not reported Latitude: 42.28506 Longitude: -83.74831

Name: BEAKES STREET SERVICE STATION

Address: 101 BEAKES ST

City, State, Zip: ANN ARBOR 48104-1009

Facility Type: CLOSED Facility ID: 00010245

Owner Name: CITY OF ANN ARBOR

Owner Address: PO BOX 8647 100 N FIFTH AVE

Owner City: ANN ARBOR

Owner State: MI
Owner Zip: 48107
Owner Contact: Not reported
Owner Phone: 7347946000
Contact: DANIEL J. CULLEN

Direction Distance

Elevation Site Database(s) EPA ID Number

## **BEAKES STREET SERVICE STATION (Continued)**

U000266122

**EDR ID Number** 

Contact Phone: (734) 994-6696
Date of Collection: 01/11/2001
Accuracy: 100
Horizontal Datum: NAD83
Accuracy Value Unit: FEET

Source: STATE OF MICHIGAN

Point Line Area: POINT

Desc Category: Plant Entrance (Freight)

Method of Collection: Address Matching-House Number District: Region 2 - Jackson District Office

Tank ID: 3 Capacity: 3000

Tank Status: Removed from Ground

Substance: Gasoline 04/11/1956 Install Date: Remove Date: 09/27/1989 Not reported Tank Number: Tank Details Compartments: Not reported Tank Release Detection: Not reported Pipe Release Detection: Not reported Piping Material: Not reported Piping Type: Not reported Tank Construction: Not reported Impressed Device: Not reported 42.28506 Latitude: Longitude: -83.74831

Name: BEAKES STREET SERVICE STATION

Address: 101 BEAKES ST

City, State, Zip: ANN ARBOR 48104-1009

Facility Type: CLOSED Facility ID: 00010245

Owner Name: CITY OF ANN ARBOR

Owner Address: PO BOX 8647 100 N FIFTH AVE

Owner City: ANN ARBOR

Owner State: MI 48107 Owner Zip: Owner Contact: Not reported 7347946000 Owner Phone: Contact: DANIEL J. CULLEN Contact Phone: (734) 994-6696 Date of Collection: 01/11/2001 Accuracy: 100 NAD83 Horizontal Datum:

Accuracy Value Unit: FEET
Source: STATE OF MICHIGAN

Point Line Area: POINT

Desc Category: Plant Entrance (Freight)

Method of Collection: Address Matching-House Number
District: Region 2 - Jackson District Office

Tank ID: 2 Capacity: 4000

Tank Status: Removed from Ground

Substance: Gasoline
Install Date: 04/11/1956
Remove Date: 09/27/1989
Tank Number: Not reported

Direction Distance

Elevation Site Database(s) EPA ID Number

## **BEAKES STREET SERVICE STATION (Continued)**

U000266122

**EDR ID Number** 

Tank Details Compartments: Not reported Not reported Tank Release Detection: Pipe Release Detection: Not reported Piping Material: Not reported Piping Type: Not reported Tank Construction: Not reported Impressed Device: Not reported 42.28506 Latitude: Longitude: -83.74831

Name: BEAKES STREET SERVICE STATION

Address: 101 BEAKES ST

City, State, Zip: ANN ARBOR 48104-1009

Facility Type: CLOSED Facility ID: 00010245

Owner Name: CITY OF ANN ARBOR

Owner Address: PO BOX 8647 100 N FIFTH AVE

**ANN ARBOR** Owner City: Owner State: MI 48107 Owner Zip: Owner Contact: Not reported 7347946000 Owner Phone: Contact: DANIEL J. CULLEN Contact Phone: (734) 994-6696 01/11/2001 Date of Collection: Accuracy: 100 Horizontal Datum: NAD83 Accuracy Value Unit: **FEET** 

Source: STATE OF MICHIGAN

Point Line Area: POINT

Desc Category: Plant Entrance (Freight)

Method of Collection: Address Matching-House Number District: Region 2 - Jackson District Office

Tank ID: 1 Capacity: 2000

Tank Status: Removed from Ground

Substance: Gasoline Install Date: 04/11/1956 09/27/1989 Remove Date: Tank Number: Not reported Not reported Tank Details Compartments: Tank Release Detection: Not reported Pipe Release Detection: Not reported Not reported Piping Material: Piping Type: Not reported Tank Construction: Not reported Impressed Device: Not reported 42.28506 Latitude: Longitude: -83.74831

Direction Distance

Elevation Site Database(s) **EPA ID Number** 

**G27** ANN ARBOR IMPLEMENT CO MI LUST U000715216 N/A

SE 210 S 1ST ST MI UST

MI WDS 1/4-1/2 ANN ARBOR, MI 48104

0.407 mi.

2148 ft. Site 1 of 4 in cluster G

LUST: Relative: Lower

ANN ARBOR IMPLEMENT CO Name: 210 S 1ST ST

Address: Actual: City,State,Zip: ANN ARBOR, MI 48104 818 ft.

Facility ID: 35555 Source: Not reported Owner Name: Hiske, Terry Not reported Owner Address: Owner City, St, Zip: Not reported Owner Contact: Not reported Owner Phone: Not reported Country: Not reported District: Jackson

Ann Arbor Implement Site Name:

Latitude: 42.28031 Longitude: -83.75120 Date of Collection: Not reported

Method of Collection: The geographic coordinate determination method based on address

matching-house number.

Accuracy: 100

Accuracy Value Unit: Not reported

Horizontal Data: North American Datum of 1983

Point Line Area: Not reported Desc Category: Not reported Regulatory Program: Not reported Risk Condition: Not reported Project Manager: Not reported Senate District: Not reported House District: Not reported US Congressional District: Not reported

Leak Number: 22410 Release Date: 06/11/1993 Substance Released: Not reported Release Status: Closed Release Closed Date: 10/06/1993

Leak Number: C-0744-93 Release Date: 06/11/1993 Substance Released: Gasoline Release Status: Closed 10/06/1993 Release Closed Date:

UST:

ANN ARBOR IMPLEMENT CO Name:

Address: 210 S 1ST ST

City,State,Zip: ANN ARBOR 48104-1306

Facility Type: CLOSED Facility ID: 00035555

Owner Name: ANN ARBOR IMPLEMENT CO Owner Address: 3614 WINDWHEEL PT

**PINCKNEY** Owner City:

Owner State: MI Owner Zip: 48169-8437 **EDR ID Number** 

Direction Distance

**EDR ID Number** Elevation Site Database(s) **EPA ID Number** 

## **ANN ARBOR IMPLEMENT CO (Continued)**

U000715216

Owner Contact: Not reported Owner Phone: 7346632495 PAUL E. LOHR Contact: Contact Phone: (734) 663-2495 Date of Collection: 01/11/2001 Accuracy: 100 Horizontal Datum: NAD83 Accuracy Value Unit: **FEET** 

STATE OF MICHIGAN Source:

Point Line Area: **POINT** 

Desc Category: Plant Entrance (Freight)

Method of Collection: Address Matching-House Number Region 2 - Jackson District Office District:

Tank ID: Capacity: 1000

Tank Status: Removed from Ground

Gasoline Substance: Install Date: 01/01/1976 Remove Date: 06/11/1993 Tank Number: Not reported Tank Details Compartments: Not reported Tank Release Detection: Not reported Pipe Release Detection: Not reported Piping Material: Not reported Not reported Piping Type: Not reported Tank Construction: Impressed Device: Not reported Latitude: 42.28031 Longitude: -83.75120

WDS:

Name: ANN ARBOR IMPLEMENT

Address: 210 S 1ST ST

City,State,Zip: ANN ARBOR, MI 48104

Site Id: MIG000040501

WMD Id: 417046

Site Specific Name: ANN ARBOR IMPLEMENT

Mailing Address: 210 S 1ST ST Mailing City/State/Zip: 48104 Mailing County: WASHTENAW

**UNIVERSITY FUEL MART** MI LUST U003866613 H28

**ESE** 300 N MAIN ST MI UST N/A

MI BEA 1/4-1/2 ANN ARBOR, MI 48104

0.423 mi. **MI Financial Assurance** 

2233 ft. Site 1 of 2 in cluster H MI WDS

LUST: Relative: Lower UNIVERSITY FUEL MART Name:

Address: 300 N MAIN ST Actual:

ANN ARBOR, MI 48104 City,State,Zip: 824 ft.

Facility ID: 5725 Source: Not reported Owner Name: Arnold, Jerry Owner Address: Not reported Owner City,St,Zip: Not reported Owner Contact: Not reported

Direction Distance

Elevation Site Database(s) **EPA ID Number** 

## **UNIVERSITY FUEL MART (Continued)**

U003866613

**EDR ID Number** 

Owner Phone: 734-891-1523 Not reported Country: District: Jackson

Site Name: Amoco Station #5172

Latitude: 42.28339 -83.74827 Longitude: Date of Collection: Not reported

Method of Collection: The geographic coordinate determination method based on address

matching-house number.

Accuracy:

Accuracy Value Unit: Not reported

Horizontal Data: North American Datum of 1983

Point Line Area: Not reported Desc Category: Not reported Regulatory Program: Not reported Risk Condition: Not reported Not reported Project Manager: Senate District: Not reported House District: Not reported US Congressional District: Not reported

Leak Number: 19996 Release Date: 03/03/1992 Substance Released: Not reported Release Status: Closed Release Closed Date: 10/10/1996

Leak Number: C-0372-92 03/03/1992 Release Date: Substance Released: Gasoline Release Status: Closed Release Closed Date: 10/10/1996

UST:

UNIVERSITY FUEL MART Name: Address: 300 N MAIN ST ANN ARBOR 48104-1134

City,State,Zip: Facility Type: **ACTIVE** 

Facility ID: 00005725

BAYDOUN ANN ARBOR LLC Owner Name:

Owner Address: 300 N MAIN ST Owner City: **ANN ARBOR** 

Owner State: MI Owner Zip: 48104 Owner Contact: Not reported Owner Phone: 7347478210 Bassam Beydoun Contact: Contact Phone: (313) 641-8181 01/11/2001 Date of Collection: Accuracy: 100 NAD83 Horizontal Datum:

Accuracy Value Unit: **FEET** STATE OF MICHIGAN Source:

POINT Point Line Area:

Plant Entrance (Freight) Desc Category:

Method of Collection: Address Matching-House Number District: Region 2 - Jackson District Office

Tank ID: 6

Direction Distance

Elevation Site Database(s) EPA ID Number

## **UNIVERSITY FUEL MART (Continued)**

U003866613

**EDR ID Number** 

Capacity: 6000

Tank Status: Currently In Use Substance: Gasoline Install Date: 05/30/2003 Remove Date: Not reported Not reported Tank Number: Not reported Tank Details Compartments: Tank Release Detection: Not reported Pipe Release Detection: Not reported Piping Material: Not reported Piping Type: Not reported Not reported Tank Construction: Not reported Impressed Device: Latitude: 42.28339 Longitude: -83.74827

Name: UNIVERSITY FUEL MART

Address: 300 N MAIN ST

City, State, Zip: ANN ARBOR 48104-1134

Facility Type: ACTIVE Facility ID: 00005725

Owner Name: BAYDOUN ANN ARBOR LLC

Owner Address: 300 N MAIN ST
Owner City: ANN ARBOR
Owner State: MI
Owner Zip: 48104

Owner Contact: Not reported
Owner Phone: 7347478210
Contact: Bassam Beydoun
Contact Phone: (313) 641-8181
Date of Collection: 01/11/2001

Accuracy: 100
Horizontal Datum: NAD83
Accuracy Value Unit: FEET

Source: STATE OF MICHIGAN

Point Line Area: POINT

Desc Category: Plant Entrance (Freight)

Method of Collection: Address Matching-House Number District: Region 2 - Jackson District Office

Tank ID: 5 Capacity: 12000

Tank Status: Currently In Use Substance: Gasoline 05/30/2003 Install Date: Not reported Remove Date: Tank Number: Not reported Tank Details Compartments: Not reported Tank Release Detection: Not reported Pipe Release Detection: Not reported Piping Material: Not reported Piping Type: Not reported Tank Construction: Not reported Not reported Impressed Device: Latitude: 42.28339

Longitude:

Name: UNIVERSITY FUEL MART

-83.74827

Direction Distance

Elevation Site Database(s) EPA ID Number

## **UNIVERSITY FUEL MART (Continued)**

U003866613

**EDR ID Number** 

Address: 300 N MAIN ST

City, State, Zip: ANN ARBOR 48104-1134

Facility Type: ACTIVE Facility ID: 00005725

Owner Name: BAYDOUN ANN ARBOR LLC

Owner Address: 300 N MAIN ST
Owner City: ANN ARBOR
Owner State: MI

Owner Zip: 48104 Owner Contact: Not reported 7347478210 Owner Phone: Contact: Bassam Beydoun (313) 641-8181 Contact Phone: Date of Collection: 01/11/2001 Accuracy: 100 Horizontal Datum: NAD83 Accuracy Value Unit: **FEET** 

Source: STATE OF MICHIGAN

Point Line Area: POINT

Desc Category: Plant Entrance (Freight)

Method of Collection: Address Matching-House Number District: Region 2 - Jackson District Office

Tank ID: 4

Capacity: 10000

Tank Status: Removed from Ground

Substance: Gasoline Install Date: 04/28/1970 Remove Date: 05/23/2003 Tank Number: Not reported Tank Details Compartments: Not reported Tank Release Detection: Not reported Pipe Release Detection: Not reported Piping Material: Not reported Piping Type: Not reported Tank Construction: Not reported Impressed Device: Yes Latitude: 42.28339 Longitude: -83.74827

Name: UNIVERSITY FUEL MART

Address: 300 N MAIN ST

City, State, Zip: ANN ARBOR 48104-1134

Facility Type: ACTIVE Facility ID: 00005725

Owner Name: BAYDOUN ANN ARBOR LLC

Owner Address: 300 N MAIN ST
Owner City: ANN ARBOR
Owner State: MI

 Owner Zip:
 48104

 Owner Contact:
 Not reported

 Owner Phone:
 7347478210

 Contact:
 Bassam Beydoun

 Contact Phone:
 (313) 641-8181

 Date of Collection:
 01/11/2001

 Accuracy:
 100

Horizontal Datum: NAD83
Accuracy Value Unit: FEET

Direction Distance

Elevation Site Database(s) EPA ID Number

## **UNIVERSITY FUEL MART (Continued)**

U003866613

**EDR ID Number** 

Source: STATE OF MICHIGAN

Point Line Area: POINT

Desc Category: Plant Entrance (Freight)

Method of Collection: Address Matching-House Number District: Region 2 - Jackson District Office

Tank ID: 3 Capacity: 8000

Tank Status: Removed from Ground

Substance: Gasoline Install Date: 04/28/1984 05/24/2003 Remove Date: Tank Number: Not reported Not reported Tank Details Compartments: Tank Release Detection: Not reported Pipe Release Detection: Not reported Piping Material: Not reported Piping Type: Not reported Tank Construction: Not reported Impressed Device: Yes 42.28339 Latitude: Longitude: -83.74827

Name: UNIVERSITY FUEL MART

Address: 300 N MAIN ST

City, State, Zip: ANN ARBOR 48104-1134

Facility Type: ACTIVE Facility ID: 00005725

Owner Name: BAYDOUN ANN ARBOR LLC

Owner Address: 300 N MAIN ST Owner City: ANN ARBOR

Owner State: MI Owner Zip: 48104 Owner Contact: Not reported Owner Phone: 7347478210 Bassam Beydoun Contact: Contact Phone: (313) 641-8181 Date of Collection: 01/11/2001 Accuracy: 100

Accuracy Value Unit: FEET
Source: STATE OF MICHIGAN

Point Line Area: POINT

Horizontal Datum:

Desc Category: Plant Entrance (Freight)

Method of Collection: Address Matching-House Number District: Region 2 - Jackson District Office

NAD83

Tank ID: 2

Capacity: 6000

Tank Status: Removed from Ground

Substance: Gasoline Install Date: 04/28/1962 05/24/2003 Remove Date: Tank Number: Not reported Not reported Tank Details Compartments: Tank Release Detection: Not reported Pipe Release Detection: Not reported Piping Material: Not reported Piping Type: Not reported

Direction Distance

**EDR ID Number** Elevation Site Database(s) **EPA ID Number** 

## **UNIVERSITY FUEL MART (Continued)**

U003866613

Tank Construction: Not reported Impressed Device: Yes Latitude: 42.28339 Longitude: -83.74827

UNIVERSITY FUEL MART Name:

Address: 300 N MAIN ST

City,State,Zip: ANN ARBOR 48104-1134

Facility Type: **ACTIVE** Facility ID: 00005725

BAYDOUN ANN ARBOR LLC Owner Name:

Owner Address: 300 N MAIN ST **ANN ARBOR** Owner City:

Owner State: MI Owner Zip: 48104 Owner Contact: Not reported Owner Phone: 7347478210 Bassam Beydoun Contact: Contact Phone: (313) 641-8181 01/11/2001 Date of Collection: Accuracy: 100

NAD83 Horizontal Datum: Accuracy Value Unit: **FEET** 

STATE OF MICHIGAN Source:

**POINT** Point Line Area:

Desc Category: Plant Entrance (Freight)

Method of Collection: Address Matching-House Number District: Region 2 - Jackson District Office

Tank ID: Capacity: 6000

Tank Status: Removed from Ground

Substance: Gasoline Install Date: 04/28/1958 Remove Date: 11/01/1988 Not reported Tank Number: Tank Details Compartments: Not reported Tank Release Detection: Not reported Pipe Release Detection: Not reported Not reported Piping Material: Piping Type: Not reported Tank Construction: Not reported Impressed Device: Not reported Latitude: 42.28339 -83.74827 Longitude:

# BEA:

UNIVERSITY FUEL MART Name:

Address: 300 N MAIN ST

ANN ARBOR, MI 48104 City,State,Zip:

Secondary Address: Not reported BEA Number: Not reported District: Not reported 09/13/2002 Date Received: Submitter Name: Not reported Petition Determination: Not reported Petition Disclosure: Not reported Category: Not reported

Direction Distance

Elevation Site Database(s) EPA ID Number

## **UNIVERSITY FUEL MART (Continued)**

U003866613

**EDR ID Number** 

Determination 20107A:

Reviewer:

Division Assigned:

Location ID:

Not reported

Not reported

Not reported

00005725

Submittal Type: Baseline Environmental Assessment

Submittal Number: B200200397JK
Approval Status: RRD Received
Workflow Status: Submitted
Date Submitted: 2004-01-31 07:29:04

Date Completed:

Township:

Work Unit:

Comments:

Not reported

Ann Arbor

Jackson

Not reported

Organization: Armada Oil & Gas Company Inc

Contact: Mr Allie Berry
Contact Type: Submitter Contact

FINANCIAL ASSURANCE 3:

Name: UNIVERSITY FUEL MART

Address: 300 N MAIN ST

City,State,Zip: ANN ARBOR, MI 48104-1134

2022

Facility ID: 00005725 Exempt: No 03/03/2023 **Expiration Date:** Bond Rating Tests: Not reported Commerical Insurance: Not reported Not reported Guarantee: Letter of Credit: Not reported Risk Retention Group: Not reported Not reported Self Insurance: State Funds: CHECKED Surety Bond: Not reported Trust Funds: Not reported

WDS:

Year:

 Name:
 AMOCO OIL CO

 Address:
 300 N MAIN ST

 City,State,Zip:
 ANN ARBOR, MI 48104

Site Id: MID985607571 WMD Id: 404649

Site Specific Name: AMOCO OIL CO 5172
Mailing Address: P O BOX 352917

Mailing City/State/Zip: 43635
Mailing County: Not reported

H29 MI BEA S105768021 ESE 300 N MAIN N/A

1/4-1/2 ANN ARBOR CITY, MI

0.423 mi.

2233 ft. Site 2 of 2 in cluster H

Relative: BEA:

 Lower
 Name:
 Not reported

 Actual:
 Address:
 300 N MAIN

824 ft. City, State, Zip: ANN ARBOR CITY, MI

Secondary Address: Not reported

Direction Distance

Elevation Site Database(s) EPA ID Number

(Continued) S105768021

BEA Number: 397
District: Jackson
Date Received: 09/13/2002

Submitter Name: Armada Oil & Gas Company Inc

Petition Determination: No Request

Petition Disclosure: 0
Category: S

Determination 20107A: No Request Reviewer: massonp Division Assigned: STD Not reported Location ID: Not reported Submittal Type: Submittal Number: Not reported Approval Status: Not reported Workflow Status: Not reported Date Submitted: Not reported Date Completed: Not reported Township: Not reported Work Unit: Not reported Comments: Not reported Not reported Organization: Not reported Contact: Contact Type: Not reported

G30 BLANK SLATE CREAMERY US BROWNFIELDS 1016456591
SE 300 W. LIBERTY FINDS N/A

1/4-1/2 ANN ARBOR, MI 48103

0.427 mi.

2254 ft. Site 2 of 4 in cluster G

Relative: US BROWNFIELDS:

Lower Name:

 Actual:
 Address:
 300 W. LIBERTY

 818 ft.
 City,State,Zip:
 ANN ARBOR, MI 48103

Recipient Name: Downriver Community Conference

Grant Type: Assessment
Property Number: -

Parcel size: 0.12
Latitude: 42.279645
Longitude: -83.751305

HCM Label: Address Matching-House Number

Map Scale:

Point of Reference: Entrance Point of a Facility or Station

Highlights: Site is a former gasoline fueling station. Developer is looking to remodel into a creamery with potential residential units. Former Use

**BLANK SLATE CREAMERY** 

remodel into a creamery with potential residential units. Former Use: The subject property has been developed since at least 1888 with the

subject building (utilized for wool storage), and a residential dwelling on the southern portion of the subject property. The residential dwelling was converted into a furniture storage building and an annex was constructed between the two buildings. By 1925, the annex and furniture storage building had been demolished, leaving the

Subject Building. The site was converted into a gasoline filling station and auto service garage and existed as such, until

approximately 1968, when Ann Arbor Implement utilized the subject property as storage. In 1972, a grocery store was opened on the subject property utilizing the subject building, until 1994 when the

subject property was vacated.

Datum: North American Datum of 1983

**EDR ID Number** 

Direction Distance

Elevation Site Database(s) **EPA ID Number** 

## **BLANK SLATE CREAMERY (Continued)**

1016456591

**EDR ID Number** 

Acres Property ID: 169918 IC Data Access: Start Date: Redev Completition Date: Completed Date: Acres Cleaned Up: Cleanup Funding: Cleanup Funding Source: Assessment Funding: 12495 Assessment Funding Source: **EPA** Redevelopment Funding: Redev. Funding Source: Redev. Funding Entity Name: Redevelopment Start Date:

Assessment Funding Entity: US EPA - Brownfields Assessment Cooperative Agreement

Cleanup Funding Entity:

Grant Type: Petroleum

Accomplishment Type: Phase II Environmental Assessment

Accomplishment Count:

Cooperative Agreement Number: 00E01038 Start Date: 9/30/2013 Ownership Entity: Private Completion Date: 10/30/2013

Current Owner: Did Owner Change: Ν Cleanup Required: Υ Video Available: Ν Photo Available: Institutional Controls Required: U IC Category Proprietary Controls: IC Cat. Info. Devices: IC Cat. Gov. Controls: IC Cat. Enforcement Permit Tools: IC in place date: IC in place: Ν State/tribal program date: State/tribal program ID: State/tribal NFA date: Air cleaned: Asbestos found: Asbestos cleaned: Controled substance found: Controled substance cleaned: Drinking water affected:

Drinking water cleaned: Groundwater affected: Groundwater cleaned: Lead contaminant found: Lead cleaned up: No media affected: Unknown media affected: Other cleaned up: Other metals found: Other metals cleaned: Other contaminants found: Other contams found description:

PAHs found:

Direction Distance Elevation

Site Database(s) EPA ID Number

## **BLANK SLATE CREAMERY (Continued)**

1016456591

**EDR ID Number** 

PAHs cleaned up: PCBs found: PCBs cleaned up: Petro products found: Petro products cleaned: Sediments found: Sediments cleaned: Soil affected: Soil cleaned up: Surface water cleaned: VOCs found: VOCs cleaned: Cleanup other description: Num. of cleanup and re-dev. jobs: Past use greenspace acreage: Past use residential acreage: Surface Water: Past use commercial acreage: 0.12 Past use industrial acreage: Future use greenspace acreage: Future use residential acreage: Future use commercial acreage: 0.12 Future use industrial acreage: Superfund Fed. landowner flag: Arsenic cleaned up: Cadmium cleaned up: Chromium cleaned up: Copper cleaned up: Iron cleaned up: mercury cleaned up: Nickel Cleaned Up: No clean up: Pesticides cleaned up: Selenium cleaned up: SVOCs cleaned up: Unknown clean up: Arsenic contaminant found: Cadmium contaminant found: Chromium contaminant found: Copper contaminant found: Iron contaminant found: Mercury contaminant found: Nickel contaminant found: No contaminant found: Pesticides contaminant found: Selenium contaminant found: SVOCs contaminant found: Unknown contaminant found: Future Use: Multistory Media affected Bluiding Material: Media affected indoor air: Building material media cleaned up: Indoor air media cleaned up: Unknown media cleaned up:

Past Use: Multistory Property Description:

The subject property has been developed since at least 1888 with the

subject building (utilized for wool storage), and a residential

Direction Distance Elevation

on Site Database(s) EPA ID Number

## **BLANK SLATE CREAMERY (Continued)**

1016456591

**EDR ID Number** 

dwelling on the southern portion of the subject property. The residential dwelling was converted into a furniture storage building and an annex was constructed between the two buildings. By 1925, the annex and furniture storage building had been demolished, leaving the Subject Building. The site was converted into a gasoline filling station and auto service garage and existed as such, until approximately 1968, when Ann Arbor Implement utilized the subject property as storage. In 1972, a grocery store was opened on the subject property utilizing the subject building, until 1994 when the subject property was vacated.

Below Poverty Number: 3005 Below Poverty Percent: 43.58 Meidan Income: 5186 Meidan Income Number: 3910 Meidan Income Percent: 56.7 Vacant Housing Number: 326 Vacant Housing Percent: 8.81 **Unemployed Number:** 312 **Unemployed Percent:** 4.52

Name: BLANK SLATE CREAMERY

Address: 300 W. LIBERTY
City, State, Zip: ANN ARBOR, MI 48103

Recipient Name: Downriver Community Conference

Grant Type: Assessment

Property Number:
Parcel size:

 Parcel size:
 0.12

 Latitude:
 42.279645

 Longitude:
 -83.751305

HCM Label: Address Matching-House Number

Map Scale:

Point of Reference: Entrance Point of a Facility or Station Highlights: Site is a former gasoline fueling statio

Site is a former gasoline fueling station. Developer is looking to remodel into a creamery with potential residential units. Former Use: The subject property has been developed since at least 1888 with the subject building (utilized for wool storage), and a residential dwelling on the southern portion of the subject property. The

dwelling on the southern portion of the subject property. The residential dwelling was converted into a furniture storage building and an annex was constructed between the two buildings. By 1925, the annex and furniture storage building had been demolished, leaving the Subject Building. The site was converted into a gasoline filling

station and auto service garage and existed as such, until approximately 1968, when Ann Arbor Implement utilized the subject property as storage. In 1972, a grocery store was opened on the

subject property utilizing the subject building, until 1994 when the subject property was vacated.

Datum: North American Datum of 1983

EPA

Acres Property ID: 169918
IC Data Access: -

Start Date: Redev Completition Date: Completed Date: Acres Cleaned Up: Cleanup Funding: Cleanup Funding Source: Assessment Funding: 4500

Assessment Funding Source:

Distance Elevation

on Site Database(s) EPA ID Number

## **BLANK SLATE CREAMERY (Continued)**

1016456591

**EDR ID Number** 

Redevelopment Funding: Redev. Funding Source: Redev. Funding Entity Name: Redevelopment Start Date: -

Assessment Funding Entity: US EPA - Brownfields Assessment Cooperative Agreement

Cleanup Funding Entity:

Grant Type: Petroleum

Accomplishment Type: Supplemental Assessment

Accomplishment Count: N

Cooperative Agreement Number: 00E01038
Start Date: 9/30/2013
Ownership Entity: Private
Completion Date: 10/30/2013

**Current Owner:** Did Owner Change: Ν Cleanup Required: Υ Video Available: Ν Photo Available: Institutional Controls Required: U IC Category Proprietary Controls: IC Cat. Info. Devices: IC Cat. Gov. Controls: IC Cat. Enforcement Permit Tools: IC in place date: IC in place: State/tribal program date: State/tribal program ID: State/tribal NFA date: Air cleaned: Asbestos found: Asbestos cleaned: Controled substance found: Controled substance cleaned: Drinking water affected: Drinking water cleaned: Groundwater affected: Groundwater cleaned: Lead contaminant found: Lead cleaned up: No media affected: Unknown media affected: Other cleaned up: Other metals found: Other metals cleaned: Other contaminants found: Other contams found description: PAHs found: PAHs cleaned up: PCBs found: PCBs cleaned up: Petro products found: Petro products cleaned: Sediments found: Sediments cleaned:

Soil affected: Soil cleaned up: Surface water cleaned:

Distance Elevation Site

Site Database(s) EPA ID Number

## **BLANK SLATE CREAMERY (Continued)**

1016456591

**EDR ID Number** 

VOCs found: VOCs cleaned: Cleanup other description: Num. of cleanup and re-dev. jobs: Past use greenspace acreage: Past use residential acreage: Surface Water: Past use commercial acreage: 0.12 Past use industrial acreage: Future use greenspace acreage: Future use residential acreage: Future use commercial acreage: 0.12 Future use industrial acreage: Superfund Fed. landowner flag: Arsenic cleaned up: Cadmium cleaned up: Chromium cleaned up: Copper cleaned up: Iron cleaned up: mercury cleaned up: Nickel Cleaned Up: No clean up: Pesticides cleaned up: Selenium cleaned up: SVOCs cleaned up: Unknown clean up: Arsenic contaminant found: Cadmium contaminant found:

Property Description:

Media affected indoor air:

The subject property has been developed since at least 1888 with the subject building (utilized for wool storage), and a residential dwelling on the southern portion of the subject property. The residential dwelling was converted into a furniture storage building and an annex was constructed between the two buildings. By 1925, the annex and furniture storage building had been demolished, leaving the Subject Building. The site was converted into a gasoline filling station and auto service garage and existed as such, until approximately 1968, when Ann Arbor Implement utilized the subject property as storage. In 1972, a grocery store was opened on the subject property utilizing the subject building, until 1994 when the subject property was vacated.

Direction Distance

**EDR ID Number** Elevation Site Database(s) **EPA ID Number** 

## **BLANK SLATE CREAMERY (Continued)**

1016456591

Below Poverty Number: 3005 43.58 Below Poverty Percent: Meidan Income: 5186 Meidan Income Number: 3910 Meidan Income Percent: 56.7 Vacant Housing Number: 326 Vacant Housing Percent: 8.81 **Unemployed Number:** 312 **Unemployed Percent:** 4.52

**BLANK SLATE CREAMERY** Name:

Address: 300 W. LIBERTY City,State,Zip: ANN ARBOR, MI 48103

Recipient Name: **Downriver Community Conference** 

Grant Type: Assessment

Property Number: Parcel size: 0.12 Latitude: 42.279645 Longitude: -83.751305

Address Matching-House Number HCM Label:

Map Scale:

Point of Reference: Entrance Point of a Facility or Station

Highlights: Site is a former gasoline fueling station. Developer is looking to

remodel into a creamery with potential residential units. Former Use: The subject property has been developed since at least 1888 with the

subject building (utilized for wool storage), and a residential dwelling on the southern portion of the subject property. The residential dwelling was converted into a furniture storage building and an annex was constructed between the two buildings. By 1925, the annex and furniture storage building had been demolished, leaving the Subject Building. The site was converted into a gasoline filling

station and auto service garage and existed as such, until

approximately 1968, when Ann Arbor Implement utilized the subject property as storage. In 1972, a grocery store was opened on the subject property utilizing the subject building, until 1994 when the

subject property was vacated.

North American Datum of 1983 Datum:

Acres Property ID: 169918 IC Data Access: Start Date: Redev Completition Date: Completed Date: Acres Cleaned Up: Cleanup Funding: Cleanup Funding Source:

Assessment Funding: 2100 Assessment Funding Source: Developer Redevelopment Funding:

Redev. Funding Source: Redev. Funding Entity Name: Redevelopment Start Date:

Assessment Funding Entity: Private/Other Funding

Cleanup Funding Entity:

Grant Type: Petroleum

Accomplishment Type: Phase I Environmental Assessment

Accomplishment Count:

Cooperative Agreement Number: 00E01038

Direction Distance Elevation

on Site Database(s) EPA ID Number

#### **BLANK SLATE CREAMERY (Continued)**

1016456591

**EDR ID Number** 

Start Date: 7/26/2013 Ownership Entity: Private Completion Date: 9/13/2013 Current Owner: Did Owner Change: Ν Cleanup Required: Υ Video Available: Ν Photo Available: Institutional Controls Required: U IC Category Proprietary Controls: IC Cat. Info. Devices: IC Cat. Gov. Controls: IC Cat. Enforcement Permit Tools: IC in place date: IC in place: State/tribal program date: State/tribal program ID: State/tribal NFA date: Air cleaned: Asbestos found: Asbestos cleaned: Controled substance found: Controled substance cleaned: Drinking water affected: Drinking water cleaned: Groundwater affected: Groundwater cleaned: Lead contaminant found: Lead cleaned up: No media affected: Unknown media affected: Other cleaned up: Other metals found: Other metals cleaned: Other contaminants found: Other contams found description: PAHs found: PAHs cleaned up: PCBs found: PCBs cleaned up: Petro products found: Petro products cleaned: Sediments found: Sediments cleaned: Soil affected: Soil cleaned up: Surface water cleaned: VOCs found: VOCs cleaned: Cleanup other description: Num. of cleanup and re-dev. jobs: Past use greenspace acreage: Past use residential acreage: Surface Water: Past use commercial acreage: 0.12 Past use industrial acreage:

Future use greenspace acreage:

MAP FINDINGS Map ID Direction

Distance Elevation Site

Database(s) **EPA ID Number** 

## **BLANK SLATE CREAMERY (Continued)**

1016456591

**EDR ID Number** 

Future use residential acreage: Future use commercial acreage: 0.12 Future use industrial acreage: Superfund Fed. landowner flag: Arsenic cleaned up: Cadmium cleaned up: Chromium cleaned up: Copper cleaned up: Iron cleaned up: mercury cleaned up: Nickel Cleaned Up: No clean up: Pesticides cleaned up: Selenium cleaned up: SVOCs cleaned up: Unknown clean up: Arsenic contaminant found: Cadmium contaminant found: Chromium contaminant found: Copper contaminant found: Iron contaminant found: Mercury contaminant found: Nickel contaminant found: No contaminant found: Pesticides contaminant found: Selenium contaminant found: SVOCs contaminant found: Unknown contaminant found: Future Use: Multistory Media affected Bluiding Material: Media affected indoor air: Building material media cleaned up: Indoor air media cleaned up: Unknown media cleaned up: Past Use: Multistory

Property Description: The subject property has been developed since at least 1888 with the

subject building (utilized for wool storage), and a residential dwelling on the southern portion of the subject property. The residential dwelling was converted into a furniture storage building and an annex was constructed between the two buildings. By 1925, the annex and furniture storage building had been demolished, leaving the Subject Building. The site was converted into a gasoline filling station and auto service garage and existed as such, until approximately 1968, when Ann Arbor Implement utilized the subject

property as storage. In 1972, a grocery store was opened on the subject property utilizing the subject building, until 1994 when the subject property was vacated.

Below Poverty Number: 3005 Below Poverty Percent: 43.58 Meidan Income: 5186 Meidan Income Number: 3910 Meidan Income Percent: 56.7 Vacant Housing Number: 326 Vacant Housing Percent: 8.81 **Unemployed Number:** 312 **Unemployed Percent:** 4.52

Direction Distance

**EDR ID Number** Elevation Site Database(s) **EPA ID Number** 

#### **BLANK SLATE CREAMERY (Continued)**

1016456591

FINDS:

110057204190 Registry ID:

Click Here for FRS Facility Detail Report: Environmental Interest/Information System:

US EPA Assessment, Cleanup and Redevelopment Exchange System (ACRES)

is an federal online database for Brownfields Grantees to

electronically submit data directly to EPA.

Click this hyperlink while viewing on your computer to access

additional FINDS: detail in the EDR Site Report.

MI INVENTORY G31 **300 WEST LIBERTY STREET** S123340542 MI BEA N/A

300 WEST LIBERTY STREET

300 WEST LIBERTY STREET

**300 WEST LIBERTY STREET** SE 1/4-1/2 ANN ARBOR, MI 48103

0.427 mi.

2254 ft. Site 3 of 4 in cluster G

Relative: INVENTORY:

Lower Name: Address: Actual: City, State, Zip: 818 ft.

ANN ARBOR, MI 48103 Township: Not reported Jackson District:

Risks Controlled-Interim Data Source:

Lust Name: Not reported

Regulatory Program: 201 Release Status: Not reported Project Manager: Wilde, Dan 42.27987492 Latitude: Longitude: -83.7512821

BEA:

300 WEST LIBERTY STREET Name: 300 WEST LIBERTY STREET Address: City, State, Zip: ANN ARBOR, MI 48103

Secondary Address: Not reported BEA Number: Not reported District: Not reported Date Received: 11/06/2013 Submitter Name: Not reported Petition Determination: Not reported Not reported Petition Disclosure: Category: Not reported Determination 20107A: Not reported Reviewer: Not reported Division Assigned: Not reported 81000633 Location ID:

Submittal Type: **Baseline Environmental Assessment** 

Submittal Number: B201301268JK Approval Status: **RRD Received** Workflow Status: Submitted

Date Submitted: 2013-11-08 15:08:29 Date Completed: Not reported Township: Not reported Work Unit: Jackson

Category B1 No Associated ID #s identified. REVIEW CONCLUSION: BEA Comments:

Direction Distance

**EDR ID Number** Elevation Site Database(s) **EPA ID Number** 

300 WEST LIBERTY STREET (Continued)

S123340542

identifies a new concern, in whole or in part, and assessment of the available information indicates no imminent, ongoing or evident future significant risk exists. FURTHER ASSESSMENT, NOTIFICATION, AND/OR MITIGATION ACTION TO BE TAKEN: None Documentation of Due Care Compliance (DDCC) was reviewed and approved by DEQ on 1/16/14.

Organization: Block M Properties, LLC

Louis Stultz Contact: **Submitter Contact** Contact Type:

**200 SOUTH ASHLEY STREET** US BROWNFIELDS 132 1010353140 **200 SOUTH ASHLEY STREET** SE **FINDS** N/A

1/4-1/2 ANN ARBOR, MI 48104

0.436 mi.

2302 ft. Site 1 of 4 in cluster I **US BROWNFIELDS:** Relative:

Lower 200 SOUTH ASHLEY STREET Name: Address: 200 SOUTH ASHLEY STREET Actual: 830 ft. ANN ARBOR, MI 48104

City,State,Zip: Recipient Name: Washtenaw County Grant Type: Assessment

Property Number: 09-09-29-146-006 Parcel size: 0.1

Latitude: 42.28064 Longitude: -83.74931

Address Matching-House Number HCM Label:

Map Scale: 1:24,000

Point of Reference: Center of a Facility or Station

Former Use: Main use as a gasoline station and car rental business Highlights:

Datum: North American Datum of 1983

Acres Property ID: 21901 IC Data Access: Start Date: Redev Completition Date: Completed Date: Acres Cleaned Up: Cleanup Funding: Cleanup Funding Source: Assessment Funding: Assessment Funding Source: Redevelopment Funding: Redev. Funding Source: Redev. Funding Entity Name: Redevelopment Start Date:

Cleanup Funding Entity: Grant Type: Petroleum

Accomplishment Type:

Assessment Funding Entity:

Accomplishment Count:

Cooperative Agreement Number: 96583901 Start Date:

Ownership Entity: Private

Completion Date:

Current Owner: Gui Ponce de Leon

Did Owner Change: Cleanup Required: Υ Video Available: Ν Photo Available: Υ

MAP FINDINGS Map ID Direction

Distance Elevation Site

**EDR ID Number** Database(s) **EPA ID Number** 

## 200 SOUTH ASHLEY STREET (Continued)

1010353140

Institutional Controls Required: U IC Category Proprietary Controls: IC Cat. Info. Devices: IC Cat. Gov. Controls: IC Cat. Enforcement Permit Tools: IC in place date: IC in place: U State/tribal program date: State/tribal program ID: State/tribal NFA date: Air cleaned: Asbestos found: Asbestos cleaned: Controled substance found: Controled substance cleaned: Drinking water affected: Drinking water cleaned: Groundwater affected: Groundwater cleaned: Lead contaminant found: Lead cleaned up: No media affected: Unknown media affected: Other cleaned up: Other metals found: Other metals cleaned: Other contaminants found: Other contams found description: PAHs found: PAHs cleaned up: PCBs found: PCBs cleaned up: Petro products found: Petro products cleaned: Sediments found: Sediments cleaned: Soil affected: Soil cleaned up: Surface water cleaned: VOCs found: VOCs cleaned: Cleanup other description: Num. of cleanup and re-dev. jobs: Past use greenspace acreage: Past use residential acreage: Surface Water: Past use commercial acreage: 0.1 Past use industrial acreage: Future use greenspace acreage: Future use residential acreage: Future use commercial acreage: Future use industrial acreage: Superfund Fed. landowner flag: Arsenic cleaned up: Cadmium cleaned up: Chromium cleaned up: Copper cleaned up:

Direction Distance Elevation

stance EDR ID Number evation Site Database(s) EPA ID Number

#### 200 SOUTH ASHLEY STREET (Continued)

1010353140

Iron cleaned up: mercury cleaned up: Nickel Cleaned Up: No clean up: Pesticides cleaned up: Selenium cleaned up: SVOCs cleaned up: Unknown clean up: Arsenic contaminant found: Cadmium contaminant found: Chromium contaminant found: Copper contaminant found: Iron contaminant found: Mercury contaminant found: Nickel contaminant found: No contaminant found: Pesticides contaminant found: Selenium contaminant found: SVOCs contaminant found: Unknown contaminant found: Future Use: Multistory Media affected Bluiding Material: Media affected indoor air: Building material media cleaned up: Indoor air media cleaned up: Unknown media cleaned up:

Property Description: Main use as a gasoline station and car rental business

Below Poverty Number: 3542 Below Poverty Percent: 45.29 Meidan Income: 8025 Meidan Income Number: 4606 Meidan Income Percent: 58.9 Vacant Housing Number: 444 10.63 Vacant Housing Percent: Unemployed Number: 334 Unemployed Percent: 4.27

Past Use: Multistory

Name:200 SOUTH ASHLEY STREETAddress:200 SOUTH ASHLEY STREETCity, State, Zip:ANN ARBOR, MI 48104Recipient Name:Washtenaw CountyGrant Type:AssessmentProperty Number:09-09-29-146-006

 Parcel size:
 0.1

 Latitude:
 42.28064

 Longitude:
 -83.74931

HCM Label: Address Matching-House Number

Map Scale: 1:24,000

Point of Reference: Center of a Facility or Station

Highlights: Former Use: Main use as a gasoline station and car rental business

Datum: North American Datum of 1983

Acres Property ID: 21901
IC Data Access: Start Date: Redev Completition Date: Completed Date: -

Distance

Elevation Site Database(s) EPA ID Number

#### 200 SOUTH ASHLEY STREET (Continued)

1010353140

**EDR ID Number** 

Acres Cleaned Up:

Cleanup Funding:

Cleanup Funding Source:

Assessment Funding:

Assessment Funding Source:

PMA

Redevelopment Funding:

Redev. Funding Source:

Redev. Funding Entity Name:

Redevelopment Start Date:

Assessment Funding Entity: Private/Other Funding

Cleanup Funding Entity:

Grant Type: Petroleum

Accomplishment Type: Phase II Environmental Assessment

Accomplishment Count: N

Cooperative Agreement Number: 96583901
Start Date: 4/26/2006
Ownership Entity: Private
Completion Date: 5/22/2006

Current Owner: Gui Ponce de Leon

Did Owner Change: Ν Cleanup Required: Υ Video Available: Ν Photo Available: Institutional Controls Required: IC Category Proprietary Controls: IC Cat. Info. Devices: IC Cat. Gov. Controls: IC Cat. Enforcement Permit Tools: IC in place date: IC in place: U State/tribal program date: State/tribal program ID: State/tribal NFA date: Air cleaned: Asbestos found: Asbestos cleaned: Controled substance found: Controled substance cleaned: Drinking water affected: Drinking water cleaned: Groundwater affected: Groundwater cleaned: Lead contaminant found: Lead cleaned up: No media affected: Unknown media affected: Other cleaned up: Other metals found: Other metals cleaned: Other contaminants found: Other contams found description: PAHs found: PAHs cleaned up:

PCBs found: PCBs cleaned up: Petro products found: Petro products cleaned:

Direction Distance Elevation

Site Database(s) EPA ID Number

## 200 SOUTH ASHLEY STREET (Continued)

1010353140

**EDR ID Number** 

Sediments found: Sediments cleaned: Soil affected: Soil cleaned up: Surface water cleaned: VOCs found: VOCs cleaned: Cleanup other description: Num. of cleanup and re-dev. jobs: Past use greenspace acreage: Past use residential acreage: Surface Water: Past use commercial acreage: 0.1 Past use industrial acreage: Future use greenspace acreage: Future use residential acreage: Future use commercial acreage: Future use industrial acreage: Superfund Fed. landowner flag: Arsenic cleaned up: Cadmium cleaned up: Chromium cleaned up: Copper cleaned up: Iron cleaned up: mercury cleaned up: Nickel Cleaned Up: No clean up: Pesticides cleaned up: Selenium cleaned up: SVOCs cleaned up: Unknown clean up: Arsenic contaminant found: Cadmium contaminant found: Chromium contaminant found: Copper contaminant found: Iron contaminant found: Mercury contaminant found: Nickel contaminant found: No contaminant found: Pesticides contaminant found: Selenium contaminant found: SVOCs contaminant found: Unknown contaminant found: Future Use: Multistory Media affected Bluiding Material: Media affected indoor air: Building material media cleaned up: Indoor air media cleaned up: Unknown media cleaned up: Past Use: Multistory

Property Description: Main use as a gasoline station and car rental business

Below Poverty Number: 3542
Below Poverty Percent: 45.29
Meidan Income: 8025
Meidan Income Number: 4606
Meidan Income Percent: 58.9
Vacant Housing Number: 444

Direction Distance

**EDR ID Number** Elevation Site Database(s) **EPA ID Number** 

### 200 SOUTH ASHLEY STREET (Continued)

1010353140

Vacant Housing Percent: 10.63 **Unemployed Number:** 334 **Unemployed Percent:** 4.27

Name: 200 SOUTH ASHLEY STREET 200 SOUTH ASHLEY STREET Address: ANN ARBOR, MI 48104 City,State,Zip: Recipient Name: Washtenaw County Grant Type: Assessment 09-09-29-146-006

Property Number: Parcel size: 0.1 Latitude: 42.28064 -83.74931 Longitude:

HCM Label: Address Matching-House Number

Map Scale: 1:24,000

Point of Reference: Center of a Facility or Station

Highlights: Former Use: Main use as a gasoline station and car rental business

North American Datum of 1983 Datum:

Acres Property ID: 21901 IC Data Access: Start Date: Redev Completition Date: Completed Date: Acres Cleaned Up: Cleanup Funding: Cleanup Funding Source: Assessment Funding: 1500 Assessment Funding Source: **EPA** Redevelopment Funding: Redev. Funding Source: Redev. Funding Entity Name: Redevelopment Start Date:

Assessment Funding Entity: US EPA - Brownfields Assessment Cooperative Agreement

Cleanup Funding Entity:

Grant Type: Petroleum

Accomplishment Type: Phase I Environmental Assessment

Accomplishment Count:

Cooperative Agreement Number: 96583901 Start Date: 3/1/2003 Ownership Entity: Private Completion Date: 3/30/2006

Current Owner: Gui Ponce de Leon

Did Owner Change: Cleanup Required: Υ Video Available: Ν Photo Available: Institutional Controls Required: U IC Category Proprietary Controls: IC Cat. Info. Devices: IC Cat. Gov. Controls: IC Cat. Enforcement Permit Tools: IC in place date: IC in place: U State/tribal program date: State/tribal program ID: State/tribal NFA date: Air cleaned:

Distance Elevation Site

Database(s)

## 200 SOUTH ASHLEY STREET (Continued)

1010353140

**EDR ID Number** 

**EPA ID Number** 

Asbestos found: Asbestos cleaned: Controled substance found: Controled substance cleaned: Drinking water affected: Drinking water cleaned: Groundwater affected: Groundwater cleaned: Lead contaminant found: Lead cleaned up: No media affected: Unknown media affected: Other cleaned up: Other metals found: Other metals cleaned: Other contaminants found: Other contams found description: PAHs found: PAHs cleaned up: PCBs found: PCBs cleaned up: Petro products found: Petro products cleaned: Sediments found: Sediments cleaned: Soil affected: Soil cleaned up: Surface water cleaned: VOCs found: VOCs cleaned: Cleanup other description: Num. of cleanup and re-dev. jobs: Past use greenspace acreage: Past use residential acreage: Surface Water: Past use commercial acreage: 0.1 Past use industrial acreage: Future use greenspace acreage: Future use residential acreage: Future use commercial acreage: Future use industrial acreage: Superfund Fed. landowner flag: Arsenic cleaned up: Cadmium cleaned up: Chromium cleaned up: Copper cleaned up: Iron cleaned up: mercury cleaned up: Nickel Cleaned Up: No clean up: Pesticides cleaned up: Selenium cleaned up: SVOCs cleaned up: Unknown clean up: Arsenic contaminant found: Cadmium contaminant found:

Chromium contaminant found:

Direction Distance

**EDR ID Number** Elevation Site Database(s) **EPA ID Number** 

## 200 SOUTH ASHLEY STREET (Continued)

1010353140

Copper contaminant found: Iron contaminant found: Mercury contaminant found: Nickel contaminant found: No contaminant found: Pesticides contaminant found: Selenium contaminant found: SVOCs contaminant found: Unknown contaminant found: Future Use: Multistory Media affected Bluiding Material: Media affected indoor air: Building material media cleaned up: Indoor air media cleaned up: Unknown media cleaned up: Past Use: Multistory

Property Description: Main use as a gasoline station and car rental business

Below Poverty Number: 3542 Below Poverty Percent: 45.29 8025 Meidan Income: Meidan Income Number: 4606 Meidan Income Percent: 58.9 444 Vacant Housing Number: Vacant Housing Percent: 10.63 Unemployed Number: 334 **Unemployed Percent:** 4.27

Name: 200 SOUTH ASHLEY STREET Address: 200 SOUTH ASHLEY STREET City,State,Zip: ANN ARBOR, MI 48104 Recipient Name: Washtenaw County Grant Type: Assessment Property Number: 09-09-29-146-006

Parcel size: 0.1 42.28064 Latitude: -83.74931 Longitude:

Address Matching-House Number HCM Label:

Map Scale: 1:24,000

Center of a Facility or Station Point of Reference:

Highlights: Former Use: Main use as a gasoline station and car rental business

Datum: North American Datum of 1983

Acres Property ID: 21901 IC Data Access: Start Date: Redev Completition Date: Completed Date: Acres Cleaned Up: Cleanup Funding: Cleanup Funding Source: Assessment Funding: 5650 Assessment Funding Source: **EPA** Redevelopment Funding: Redev. Funding Source: Redev. Funding Entity Name: Redevelopment Start Date:

Assessment Funding Entity: US EPA - Brownfields Assessment Cooperative Agreement

Cleanup Funding Entity:

MAP FINDINGS Map ID Direction

Distance Elevation Site

Database(s)

1010353140

**EDR ID Number** 

**EPA ID Number** 

#### 200 SOUTH ASHLEY STREET (Continued)

Grant Type: Petroleum

Accomplishment Type: Phase II Environmental Assessment

Accomplishment Count: Ν

Cooperative Agreement Number: 96583901 Start Date: 4/26/2006 Ownership Entity: Private Completion Date: 5/22/2006

Gui Ponce de Leon

Current Owner: Did Owner Change: Cleanup Required: Video Available: Ν Photo Available: Υ Institutional Controls Required: U IC Category Proprietary Controls: IC Cat. Info. Devices: IC Cat. Gov. Controls: IC Cat. Enforcement Permit Tools: IC in place date: IC in place: State/tribal program date: State/tribal program ID: State/tribal NFA date: Air cleaned: Asbestos found: Asbestos cleaned: Controled substance found: Controled substance cleaned: Drinking water affected: Drinking water cleaned: Groundwater affected: Groundwater cleaned: Lead contaminant found: Lead cleaned up: No media affected: Unknown media affected: Other cleaned up: Other metals found: Other metals cleaned: Other contaminants found: Other contams found description: PAHs found: PAHs cleaned up: PCBs found: PCBs cleaned up: Petro products found: Petro products cleaned: Sediments found: Sediments cleaned: Soil affected:

Soil cleaned up: Surface water cleaned:

Cleanup other description: Num. of cleanup and re-dev. jobs: Past use greenspace acreage: Past use residential acreage:

VOCs found: VOCs cleaned:

Distance Site

Elevation Site Database(s) EPA ID Number

## 200 SOUTH ASHLEY STREET (Continued)

1010353140

**EDR ID Number** 

Surface Water: 0.1 Past use commercial acreage: Past use industrial acreage: Future use greenspace acreage: Future use residential acreage: Future use commercial acreage: Future use industrial acreage: Superfund Fed. landowner flag: Arsenic cleaned up: Cadmium cleaned up: Chromium cleaned up: Copper cleaned up: Iron cleaned up: mercury cleaned up: Nickel Cleaned Up: No clean up: Pesticides cleaned up: Selenium cleaned up: SVOCs cleaned up: Unknown clean up: Arsenic contaminant found: Cadmium contaminant found: Chromium contaminant found: Copper contaminant found: Iron contaminant found: Mercury contaminant found: Nickel contaminant found: No contaminant found: Pesticides contaminant found: Selenium contaminant found: SVOCs contaminant found: Unknown contaminant found: Future Use: Multistory Media affected Bluiding Material: Media affected indoor air: Building material media cleaned up: Indoor air media cleaned up: Unknown media cleaned up:

Property Description: Main use as a gasoline station and car rental business

Below Poverty Number: 3542 Below Poverty Percent: 45.29 Meidan Income: 8025 Meidan Income Number: 4606 Meidan Income Percent: 58.9 Vacant Housing Number: 444 Vacant Housing Percent: 10.63 **Unemployed Number:** 334 **Unemployed Percent:** 4.27

FINDS:

Past Use: Multistory

Registry ID: 110038697041

Click Here for FRS Facility Detail Report:

Environmental Interest/Information System:

US EPA Assessment, Cleanup and Redevelopment Exchange System (ACRES)

Direction Distance

Elevation Site Database(s) EPA ID Number

## 200 SOUTH ASHLEY STREET (Continued)

1010353140

**EDR ID Number** 

is an federal online database for Brownfields Grantees to electronically submit data directly to EPA.

<u>Click this hyperlink</u> while viewing on your computer to access additional FINDS: detail in the EDR Site Report.

 I33
 BUDGET RENT A CAR
 MI BEA
 \$108414364

 SE
 200 S ASHLEY ST
 MI WDS
 N/A

1/4-1/2 ANN ARBOR, MI 48104

0.436 mi.

2302 ft. Site 2 of 4 in cluster I

 Relative:
 BEA:

 Lower
 Name:
 Not reported

 Actual:
 Address:
 200 S ASHLEY

830 ft. City, State, Zip: ANN ARBOR CITY, MI 48104

Secondary Address:

BEA Number:

District:

Date Received:

Submitter Name:

Petition Determination:

Not reported

803

Jackson

03/01/2007

Tierra Equities

Affirmed

Petition Disclosure:

Category:

Determination 20107A:

Reviewer:

Division Assigned:

Location ID:

Submittal Type:

Submittal Number:

Not reported

Not reported

Approval Status: Not reported Workflow Status: Not reported Date Submitted: Not reported Date Completed: Not reported Township: Not reported Work Unit: Not reported Comments: Not reported Organization: Not reported Contact: Not reported Contact Type: Not reported

WDS:

Name: BUDGET RENT A CAR
Address: 200 S ASHLEY ST
City,State,Zip: ANN ARBOR, MI 48104

Site Id: MIG000019366 WMD Id: 453592

Site Specific Name: BUDGET RENT A CAR Mailing Address: 200 S ASHLEY ST

Mailing City/State/Zip: 48104

Mailing County: WASHTENAW

Direction Distance

Distance EDR ID Number
Elevation Site EPA ID Number

134 200 S ASHLEY MI INVENTORY S127499071
SE 200 S ASHLEY MI BEA N/A

200 S ASHLEY

1/4-1/2 WASHTENAW (County), MI 48104

0.436 mi.

2302 ft. Site 3 of 4 in cluster I

Relative: INVENTORY: Lower Name:

Actual: Address: 200 S ASHLEY
830 ft. City,State,Zip: MI 48104
Township: Ann Arbor City
District: Jackson

Data Source: Risks Not Determined

Lust Name: Not reported

Regulatory Program: 201

Release Status: Not reported Project Manager: Wilde, Dan Latitude: 42.2805 Longitude: -83.7498

BEA:

200 S ASHLEY Name: Address: 200 S ASHLEY MI 48104 City,State,Zip: Secondary Address: Not reported BEA Number: Not reported Not reported District: Date Received: 03/01/2007 Not reported Submitter Name: Petition Determination: Not reported Petition Disclosure: Not reported Not reported Category: Determination 20107A: Not reported Reviewer: Not reported Division Assigned: Not reported 81000705 Location ID:

Submittal Type: Baseline Environmental Assessment

Submittal Number: P200700803JK
Approval Status: RRD Received
Workflow Status: Submitted

Date Submitted: 2007-03-01 15:55:48
Date Completed: Not reported
Township: Ann Arbor City
Work Unit: Jackson

Comments: RECORD MANAGER Category A1 (Associated ID #s like ITS and Site ID go

here.) REVIEW CONCLUSION: BEA is entirely of previously identified concerns, and concerns have already been dealt with appropriately. Closed UST site, the only contamination found at the property consisted of PNAs in a few spots, not significantly above criteria.

FURTHER ASSESSMENT, NOTIFICATION, AND/OR MITIGATION ACTION TO BE

TAKEN: (any other information is entered here) Notification provided

to:

Organization: Tierra Equities
Contact: Gui Ponce de Leon
Contact Type: Submitter Contact

Direction Distance

Distance Elevation Site EDR ID Number

EDR ID Number

EPA ID Number

 I35
 BUDGET RENT A CAR
 MI LUST
 U001148628

 SE
 200 S ASHLEY ST
 MI UST
 N/A

1/4-1/2 ANN ARBOR, MI 48104

0.436 mi.

2302 ft. Site 4 of 4 in cluster I

Relative: LUST: Lower Name

Actual: 830 ft. Name: BUDGET RENT A CAR
Address: 200 S ASHLEY ST
City,State,Zip: ANN ARBOR, MI 48104
Facility ID: 37272

Source: Not reported Owner Name: R Patterson, Donald Owner Address: Not reported Not reported Owner City, St, Zip: Owner Contact: Not reported Owner Phone: (616) 637-4453 Country: Not reported District: Jackson

Site Name: Budget Rent-a-car Latitude: 42.28033
Longitude: -83.75003
Date of Collection: Not reported

Method of Collection: The geographic coordinate determination method based on address

matching-house number.

Accuracy: 100

Accuracy Value Unit: Not reported

Horizontal Data: North American Datum of 1983

Point Line Area: Not reported Desc Category: Not reported Regulatory Program: Not reported Risk Condition: Not reported Project Manager: Not reported Senate District: Not reported House District: Not reported US Congressional District: Not reported

Leak Number:22050Release Date:04/28/1993Substance Released:Not reportedRelease Status:ClosedRelease Closed Date:08/05/1993

Leak Number:C-0508-93Release Date:04/28/1993Substance Released:GasolineRelease Status:ClosedRelease Closed Date:08/05/1993

UST:

Name:BUDGET RENT A CARAddress:200 S ASHLEY STCity, State, Zip:ANN ARBOR 48104-1349

Facility Type: CLOSED Facility ID: 00037272

Owner Name: BUDGET RENT A CAR SYSTEM INC

Owner Address: 4225 NAPERVILLE RD

Owner City: LISLE
Owner State: IL
Owner Zip: 60532

Direction Distance

**EDR ID Number** Elevation Site Database(s) **EPA ID Number** 

**BUDGET RENT A CAR (Continued)** 

U001148628

Owner Contact: Not reported 6309557203 Owner Phone: DAVID MCDONALD Contact: Contact Phone: (734) 941-8198 Date of Collection: 01/11/2001 Accuracy: 100 Horizontal Datum: NAD83 Accuracy Value Unit: **FEET** 

STATE OF MICHIGAN Source:

Point Line Area: **POINT** 

Desc Category: Plant Entrance (Freight)

Address Matching-House Number Method of Collection: Region 2 - Jackson District Office District:

Tank ID: Capacity: 6000

Tank Status: Removed from Ground

Gasoline Substance: Install Date: 04/01/1988 Remove Date: 04/28/1993 Tank Number: Not reported Tank Details Compartments: Not reported Tank Release Detection: Not reported Pipe Release Detection: Not reported Piping Material: Not reported Not reported Piping Type: Tank Construction: Not reported Impressed Device: Not reported Latitude: 42.28033 Longitude: -83.75003

**US BROWNFIELDS** 226 WEST LIBERTY 1010353143 226 WEST LIBERTY **FINDS** N/A

226 WEST LIBERTY

SE 1/4-1/2 ANN ARBOR, MI 48104

0.439 mi.

G36

2318 ft. Site 4 of 4 in cluster G

Relative: US BROWNFIELDS: Lower Name:

Address: 226 WEST LIBERTY Actual: City,State,Zip: ANN ARBOR, MI 48104 825 ft. Recipient Name: Washtenaw County Grant Type: Assessment

> Property Number: 09-09-29-224-002 Parcel size: 0.2 42.2799 Latitude: Longitude: -83.75088

HCM Label: Map Scale: Point of Reference:

Highlights: Former Use: Mainly an Auto Repair and Body Shop

Datum: North American Datum of 1983

Acres Property ID: 37481 IC Data Access: Start Date: Redev Completition Date: Completed Date: Acres Cleaned Up: Cleanup Funding:

Direction Distance

**EDR ID Number** Elevation Site Database(s) **EPA ID Number** 

226 WEST LIBERTY (Continued)

1010353143

Cleanup Funding Source: 1500 Assessment Funding: Assessment Funding Source: Redevelopment Funding: Redev. Funding Source: Redev. Funding Entity Name: Redevelopment Start Date:

Assessment Funding Entity: US EPA - Brownfields Assessment Cooperative Agreement

Cleanup Funding Entity:

Grant Type: Petroleum

Accomplishment Type: Phase I Environmental Assessment

Accomplishment Count:

Cooperative Agreement Number: 96583901 Start Date: 6/27/2006 Ownership Entity: Private Completion Date: 7/28/2006

Dr. Gui Ponce de Leon

Current Owner: Did Owner Change: Ν Cleanup Required: Video Available: Ν Photo Available: Υ Institutional Controls Required: Ν IC Category Proprietary Controls: IC Cat. Info. Devices: IC Cat. Gov. Controls: IC Cat. Enforcement Permit Tools: IC in place date: IC in place: State/tribal program date: State/tribal program ID: State/tribal NFA date: Air cleaned: Asbestos found: Asbestos cleaned: Controled substance found: Controled substance cleaned: Drinking water affected: Drinking water cleaned: Groundwater affected: Groundwater cleaned: Lead contaminant found:

Lead cleaned up: No media affected: Unknown media affected: Other cleaned up: Other metals found: Other metals cleaned: Other contaminants found: Other contams found description: PAHs found: PAHs cleaned up: PCBs found: PCBs cleaned up:

Petro products found: Petro products cleaned: Sediments found: Sediments cleaned:

MAP FINDINGS Map ID Direction

Distance Elevation Site

Database(s) **EPA ID Number** 

226 WEST LIBERTY (Continued)

1010353143

**EDR ID Number** 

Soil affected: Soil cleaned up: Surface water cleaned: VOCs found: VOCs cleaned: Cleanup other description: Num. of cleanup and re-dev. jobs: Past use greenspace acreage: Past use residential acreage: Surface Water: Past use commercial acreage: 0.2 Past use industrial acreage: Future use greenspace acreage: Future use residential acreage: Future use commercial acreage: 0.2 Future use industrial acreage: Superfund Fed. landowner flag: Arsenic cleaned up: Cadmium cleaned up: Chromium cleaned up: Copper cleaned up: Iron cleaned up: mercury cleaned up: Nickel Cleaned Up: No clean up: Pesticides cleaned up: Selenium cleaned up: SVOCs cleaned up: Unknown clean up: Arsenic contaminant found: Cadmium contaminant found: Chromium contaminant found: Copper contaminant found: Iron contaminant found: Mercury contaminant found: Nickel contaminant found: No contaminant found: Pesticides contaminant found: Selenium contaminant found: SVOCs contaminant found: Unknown contaminant found: Future Use: Multistory Media affected Bluiding Material: Media affected indoor air: Building material media cleaned up: Indoor air media cleaned up: Unknown media cleaned up: Past Use: Multistory Property Description:

Mainly an Auto Repair and Body Shop

Below Poverty Number: 3388 Below Poverty Percent: 45.28 Meidan Income: 5186 4387 Meidan Income Number: Meidan Income Percent: 58.63 Vacant Housing Number: 381 Vacant Housing Percent: 9.54 **Unemployed Number:** 321

Distance

Elevation Site Database(s) EPA ID Number

226 WEST LIBERTY (Continued)

1010353143

**EDR ID Number** 

Unemployed Percent: 4.29

Name: 226 WEST LIBERTY
Address: 226 WEST LIBERTY
City,State,Zip: ANN ARBOR, MI 48104
Recipient Name: Washtenaw County
Grant Type: Assessment
Property Number: 09-09-29-224-002

 Parcel size:
 0.2

 Latitude:
 42.2799

 Longitude:
 -83.75088

Highlights: Former Use: Mainly an Auto Repair and Body Shop

Datum: North American Datum of 1983

 Acres Property ID:
 37481

 IC Data Access:

 Start Date:

 Redev Completition Date:

 Completed Date:

 Acres Cleaned Up:

 Cleanup Funding:

 Cleanup Funding Source:

 Assessment Funding:
 5525

Assessment Funding Source: PMA Consultants, LLC

Redevelopment Funding: Redev. Funding Source: Redev. Funding Entity Name: Redevelopment Start Date: -

Assessment Funding Entity: Private/Other Funding

Cleanup Funding Entity:

Grant Type: Petroleum

Accomplishment Type: Phase II Environmental Assessment

Accomplishment Count: N
Cooperative Agreement Number: 96583901

Start Date: 10/24/2006 Ownership Entity: Private Completion Date: 11/15/2006

Current Owner: Dr. Gui Ponce de Leon
Did Owner Change: N

Did Owner Change: Cleanup Required: Video Available: Ν Photo Available: Υ Institutional Controls Required: Ν IC Category Proprietary Controls: IC Cat. Info. Devices: IC Cat. Gov. Controls: IC Cat. Enforcement Permit Tools: IC in place date: IC in place: Ν State/tribal program date: State/tribal program ID: State/tribal NFA date: Air cleaned:

Asbestos found: Asbestos cleaned:

Distance EDR ID Number
Elevation Site EDR ID Number
Database(s) EPA ID Number

226 WEST LIBERTY (Continued)

1010353143

Controled substance found: Controled substance cleaned: Drinking water affected: Drinking water cleaned: Groundwater affected: Groundwater cleaned: Lead contaminant found: Lead cleaned up: No media affected: Unknown media affected: Other cleaned up: Other metals found: Other metals cleaned: Other contaminants found: Other contams found description: PAHs found: PAHs cleaned up: PCBs found: PCBs cleaned up: Petro products found: Petro products cleaned: Sediments found: Sediments cleaned: Soil affected: Soil cleaned up: Surface water cleaned: VOCs found: VOCs cleaned: Cleanup other description: Num. of cleanup and re-dev. jobs: Past use greenspace acreage: Past use residential acreage: Surface Water: Past use commercial acreage: 0.2 Past use industrial acreage: Future use greenspace acreage: Future use residential acreage: Future use commercial acreage: 0.2 Future use industrial acreage: Superfund Fed. landowner flag: Arsenic cleaned up: Cadmium cleaned up: Chromium cleaned up: Copper cleaned up: Iron cleaned up: mercury cleaned up: Nickel Cleaned Up: No clean up: Pesticides cleaned up: Selenium cleaned up: SVOCs cleaned up: Unknown clean up: Arsenic contaminant found: Cadmium contaminant found: Chromium contaminant found: Copper contaminant found: Iron contaminant found:

Direction Distance

Elevation Site Database(s) EPA ID Number

226 WEST LIBERTY (Continued)

Past Use: Multistory

1010353143

**EDR ID Number** 

Mercury contaminant found:

Nickel contaminant found:

No contaminant found:

Pesticides contaminant found:

Selenium contaminant found:

SVOCs contaminant found:

Unknown contaminant found:

Future Use: Multistory

Media affected Bluiding Material:

Media affected indoor air:

Building material media cleaned up:

Indoor air media cleaned up:

Unknown media cleaned up:

-

Property Description: Mainly an Auto Repair and Body Shop

Below Poverty Number: 3388 Below Poverty Percent: 45.28 5186 Meidan Income: Meidan Income Number: 4387 Meidan Income Percent: 58.63 Vacant Housing Number: 381 Vacant Housing Percent: 9.54 **Unemployed Number:** 321 **Unemployed Percent:** 4.29

Name: 226 WEST LIBERTY
Address: 226 WEST LIBERTY
City,State,Zip: ANN ARBOR, MI 48104
Recipient Name: Washtenaw County
Grant Type: Assessment
Property Number: 09-09-29-224-002

 Parcel size:
 0.2

 Latitude:
 42.2799

 Longitude:
 -83.75088

 HCM Label:

HCM Label: Map Scale: Point of Reference: -

Highlights: Former Use: Mainly an Auto Repair and Body Shop

Datum: North American Datum of 1983

Acres Property ID: 37481 IC Data Access: Start Date: Redev Completition Date: Completed Date: Acres Cleaned Up: Cleanup Funding: Cleanup Funding Source: Assessment Funding: 6275 Assessment Funding Source: Redevelopment Funding: Redev. Funding Source: Redev. Funding Entity Name: Redevelopment Start Date:

Assessment Funding Entity: US EPA - Brownfields Assessment Cooperative Agreement

Cleanup Funding Entity:

Grant Type: Petroleum

Accomplishment Type: Phase II Environmental Assessment

Distance Elevation Site

Site Database(s) EPA ID Number

#### 226 WEST LIBERTY (Continued)

1010353143

**EDR ID Number** 

Accomplishment Count:

Cooperative Agreement Number:

Start Date:

Ownership Entity:

Completion Date:

N
96583901
10/24/2006
Private
11/15/2006

Current Owner: Dr. Gui Ponce de Leon

Did Owner Change: Cleanup Required: Video Available: Ν Photo Available: Υ Institutional Controls Required: Ν IC Category Proprietary Controls: IC Cat. Info. Devices: IC Cat. Gov. Controls: IC Cat. Enforcement Permit Tools: IC in place date: IC in place: Ν State/tribal program date: State/tribal program ID: State/tribal NFA date: Air cleaned: Asbestos found: Asbestos cleaned: Controled substance found: Controled substance cleaned: Drinking water affected: Drinking water cleaned: Groundwater affected: Groundwater cleaned: Lead contaminant found: Lead cleaned up: No media affected: Unknown media affected: Other cleaned up: Other metals found: Other metals cleaned: Other contaminants found: Other contams found description: PAHs found: PAHs cleaned up: PCBs found: PCBs cleaned up: Petro products found: Petro products cleaned: Sediments found: Sediments cleaned: Soil affected: Soil cleaned up: Surface water cleaned: VOCs found: VOCs cleaned: Cleanup other description: Num. of cleanup and re-dev. jobs: Past use greenspace acreage: Past use residential acreage: Surface Water:

Past use commercial acreage:

0.2

Distance Elevation

Site Database(s) EPA ID Number

## 226 WEST LIBERTY (Continued)

1010353143

**EDR ID Number** 

Past use industrial acreage: Future use greenspace acreage: Future use residential acreage: Future use commercial acreage: 0.2 Future use industrial acreage: Superfund Fed. landowner flag: Arsenic cleaned up: Cadmium cleaned up: Chromium cleaned up: Copper cleaned up: Iron cleaned up: mercury cleaned up: Nickel Cleaned Up: No clean up: Pesticides cleaned up: Selenium cleaned up: SVOCs cleaned up: Unknown clean up: Arsenic contaminant found: Cadmium contaminant found: Chromium contaminant found: Copper contaminant found: Iron contaminant found: Mercury contaminant found: Nickel contaminant found: No contaminant found: Pesticides contaminant found: Selenium contaminant found: SVOCs contaminant found: Unknown contaminant found: Future Use: Multistory Media affected Bluiding Material: Media affected indoor air: Building material media cleaned up: Indoor air media cleaned up: Unknown media cleaned up:

Property Description: Mainly an Auto Repair and Body Shop

Below Poverty Number: 3388 Below Poverty Percent: 45.28 Meidan Income: 5186 Meidan Income Number: 4387 Meidan Income Percent: 58.63 Vacant Housing Number: 381 Vacant Housing Percent: 9.54 Unemployed Number: 321 **Unemployed Percent:** 4.29

Past Use: Multistory

Name:226 WEST LIBERTYAddress:226 WEST LIBERTYCity,State,Zip:ANN ARBOR, MI 48104Recipient Name:Washtenaw CountyGrant Type:AssessmentProperty Number:09-09-29-224-002

 Parcel size:
 0.2

 Latitude:
 42.2799

 Longitude:
 -83.75088

Direction Distance

**EDR ID Number** Elevation Site Database(s) **EPA ID Number** 

226 WEST LIBERTY (Continued)

1010353143

HCM Label: Map Scale:

Point of Reference:

Highlights: Former Use: Mainly an Auto Repair and Body Shop

Datum: North American Datum of 1983

Acres Property ID: 37481 IC Data Access: Start Date: Redev Completition Date: Completed Date: Acres Cleaned Up: Cleanup Funding: Cleanup Funding Source: Assessment Funding: Assessment Funding Source: Redevelopment Funding: Redev. Funding Source: Redev. Funding Entity Name: Redevelopment Start Date: Assessment Funding Entity:

Grant Type: Petroleum

Accomplishment Type:

Cleanup Funding Entity:

No media affected: Unknown media affected: Other cleaned up:

Accomplishment Count:

Cooperative Agreement Number: 96583901 Start Date: Ownership Entity: Private

Completion Date:

Dr. Gui Ponce de Leon **Current Owner:** 

Did Owner Change: Ν Cleanup Required: Video Available: Ν Photo Available: Institutional Controls Required: Ν IC Category Proprietary Controls: IC Cat. Info. Devices: IC Cat. Gov. Controls: IC Cat. Enforcement Permit Tools: IC in place date: IC in place: Ν State/tribal program date: State/tribal program ID: State/tribal NFA date: Air cleaned: Asbestos found: Asbestos cleaned: Controled substance found: Controled substance cleaned: Drinking water affected: Drinking water cleaned: Groundwater affected: Groundwater cleaned: Lead contaminant found: Lead cleaned up:

Map ID MAP FINDINGS
Direction

Distance
Elevation Site Database(s)

226 WEST LIBERTY (Continued)

1010353143

**EDR ID Number** 

**EPA ID Number** 

Other metals found: Other metals cleaned: Other contaminants found: Other contams found description: PAHs found: PAHs cleaned up: PCBs found: PCBs cleaned up: Petro products found: Petro products cleaned: Sediments found: Sediments cleaned: Soil affected: Soil cleaned up: Surface water cleaned: VOCs found: VOCs cleaned: Cleanup other description: Num. of cleanup and re-dev. jobs: Past use greenspace acreage: Past use residential acreage: Surface Water: Past use commercial acreage: 0.2 Past use industrial acreage: Future use greenspace acreage: Future use residential acreage: Future use commercial acreage: 0.2 Future use industrial acreage: Superfund Fed. landowner flag: Arsenic cleaned up: Cadmium cleaned up: Chromium cleaned up: Copper cleaned up: Iron cleaned up: mercury cleaned up: Nickel Cleaned Up: No clean up: Pesticides cleaned up: Selenium cleaned up: SVOCs cleaned up: Unknown clean up: Arsenic contaminant found: Cadmium contaminant found: Chromium contaminant found: Copper contaminant found: Iron contaminant found: Mercury contaminant found: Nickel contaminant found: No contaminant found: Pesticides contaminant found: Selenium contaminant found: SVOCs contaminant found: Unknown contaminant found: Future Use: Multistory Media affected Bluiding Material: Media affected indoor air: Building material media cleaned up:

Direction Distance

**EDR ID Number** Elevation Site Database(s) **EPA ID Number** 

226 WEST LIBERTY (Continued)

1010353143

Indoor air media cleaned up: Unknown media cleaned up:

Past Use: Multistory

Property Description: Mainly an Auto Repair and Body Shop

Below Poverty Number: 3388 Below Poverty Percent: 45.28 Meidan Income: 5186 Meidan Income Number: 4387 Meidan Income Percent: 58.63 Vacant Housing Number: 381 Vacant Housing Percent: 9.54 Unemployed Number: 321 Unemployed Percent: 4.29

FINDS:

110038707628 Registry ID:

Click Here for FRS Facility Detail Report:

Environmental Interest/Information System:

US EPA Assessment, Cleanup and Redevelopment Exchange System (ACRES)

is an federal online database for Brownfields Grantees to

electronically submit data directly to EPA.

Click this hyperlink while viewing on your computer to access

additional FINDS: detail in the EDR Site Report.

MI INVENTORY S127500346 **J37** 626 - 724 NORTH MAIN STREET 626 - 724 NORTH MAIN STREET MI BEA N/A

**ENE** 1/4-1/2 ANN ARBOR, MI 48104

0.450 mi.

2374 ft. Site 1 of 2 in cluster J

INVENTORY: Relative:

Lower 626 - 724 NORTH MAIN STREET Name: 626 - 724 NORTH MAIN STREET Address: Actual: City,State,Zip: ANN ARBOR, MI 48104 801 ft.

Township: Not reported

District: Jackson Data Source: Risks Not Determined

Lust Name: Not reported

Regulatory Program: 201

Release Status: Not reported Project Manager: Wilde, Dan Latitude: 42.2875271 -83.74752148 Longitude:

BEA:

626 - 724 NORTH MAIN STREET Name: 626 - 724 NORTH MAIN STREET Address:

City,State,Zip: ANN ARBOR, MI 48104

Not reported Secondary Address: BEA Number: Not reported District: Not reported Date Received: 06/02/2010 Submitter Name: Not reported Petition Determination: Not reported Petition Disclosure: Not reported

Direction Distance

**EDR ID Number** Elevation Site Database(s) **EPA ID Number** 

# 626 - 724 NORTH MAIN STREET (Continued)

S127500346

Category: Not reported Determination 20107A: Not reported Not reported Reviewer: Division Assigned: Not reported 81000816 Location ID:

Baseline Environmental Assessment Submittal Type:

Submittal Number: P201001042JK Approval Status: **RRD** Received Workflow Status: Submitted

Date Submitted: 2010-06-03 08:32:44 Date Completed: Not reported

Township: Not reported Work Unit: Jackson

Comments: Category B1 (Associated ID #s like ITS and Site ID go here.) REVIEW

CONCLUSION: BEA identifies a new concern, in whole or in part, and assessment of the available information indicates no imminent, ongoing or evident future significant risk exists. FURTHER ASSESSMENT,

NOTIFICATION, AND/OR MITIGATION ACTION TO BE TAKEN: None, the

developers will address risks via approved due care plan. (any other

information is entered here) Notification provided to:

Organization: Near North LDHA LP Contact: Michael Appel Contact Type: Submitter Contact

K38 MI BEA S106521766 SE 221 W LIBERTY ST N/A

Not reported

1/4-1/2 **ANN ARBOR CITY, MI 48103** 

0.455 mi.

2405 ft. Site 1 of 3 in cluster K

Relative: BEA: Lower Name:

> 221 W LIBERTY ST Address:

Actual: City,State,Zip: ANN ARBOR CITY, MI 48103 823 ft.

Secondary Address: Not reported BEA Number: 564 District: Jackson

> Date Received: 08/04/2004 Submitter Name: 221 West Liberty, L.L.C.

Petition Determination: Affirmed Petition Disclosure: Category: Ν Determination 20107A: Pending Reviewer: englishc STD Division Assigned: Location ID:

Not reported Submittal Type: Not reported Submittal Number: Not reported Approval Status: Not reported Workflow Status: Not reported Date Submitted: Not reported Date Completed: Not reported Township: Not reported Work Unit: Not reported Comments: Not reported Organization: Not reported Contact: Not reported Not reported Contact Type:

Direction Distance

Elevation Site Database(s) EPA ID Number

K39 221 W LIBERTY ST MI LUST S108986888
SE 221 WEST LIBERTY STREET MI INVENTORY N/A

221 WEST LIBERTY STREET MI INVENTORY N/A
ANN ARBOR, MI 48104 MI BEA

1/4-1/2 0.455 mi.

2405 ft. Site 2 of 3 in cluster K

Relative: LUST: Lower Nam

LowerName:LIBERTY STREETActual:Address:221 W LIBERTY ST823 ft.City,State,Zip:ANN ARBOR, MI 48104

Facility ID: 50005381 Source: 14

GLASIUS, EINAR Owner Name: Owner Address: Not reported Owner City,St,Zip: Not reported Owner Contact: Not reported Owner Phone: Not reported Country: Not reported District: Jackson Liberty Street Site Name: Latitude: 42.27939 -83.75013 Longitude: Date of Collection: Not reported

Method of Collection: The geographic coordinate determination method based on

interpolation-map

Accuracy: 15

Accuracy Value Unit: Not reported

Horizontal Data: North American Datum of 1983

Point Line Area: Not reported Desc Category: Not reported Regulatory Program: Not reported Risk Condition: Not reported Project Manager: Not reported Senate District: Not reported House District: Not reported US Congressional District: Not reported

Leak Number:13666Release Date:07/13/2004Substance Released:Not reportedRelease Status:ClosedRelease Closed Date:04/23/2015

INVENTORY:

 Name:
 221 W LIBERTY ST

 Address:
 221 W LIBERTY ST

 City, State, Zip:
 ANN ARBOR, MI 48104

Township: Not reported District: Jackson

Data Source: Risks Not Determined

Lust Name: Not reported Regulatory Program: 201

Release Status: Not reported
Project Manager: Wilde, Dan
Latitude: 42.27942426
Longitude: -83.75086242

BEA:

Name: 221 W LIBERTY ST

Direction Distance

Distance Elevation Site EDR ID Number

EDR ID Number

EPA ID Number

221 W LIBERTY ST (Continued)

S108986888

Address: 221 WEST LIBERTY STREET City, State, Zip: ANN ARBOR, MI 48104

Secondary Address: Not reported BEA Number: Not reported District: Not reported 08/04/2004 Date Received: Submitter Name: Not reported Petition Determination: Not reported Petition Disclosure: Not reported Category: Not reported Determination 20107A: Not reported Not reported Reviewer: Division Assigned: Not reported Location ID: 81000724

Submittal Type: Baseline Environmental Assessment

Submittal Number: P200400564JK
Approval Status: RRD Received
Workflow Status: Submitted

Date Submitted: 2004-08-05 00:00:00

Date Completed:

Township:

Work Unit:

Comments:

Organization:

Not reported

Not reported

Not reported

Not reported

Contact: Ms. Teresa Welsh, Migrate from ERNIE

Contact Type: Submitter Contact

K40 221 W LIBERTY ST MI BEA S114023928
SE 221 W LIBERTY ST N/A

1/4-1/2 WASHTENAW (County), MI 48103

0.455 mi.

2405 ft. Site 3 of 3 in cluster K

Relative: BEA: Lower Na

 Lower
 Name:
 221 W LIBERTY ST

 Actual:
 Address:
 221 W LIBERTY ST

 823 ft.
 City,State,Zip:
 MI 48103

Secondary Address: Not reported
BEA Number: Not reported
District: Not reported
Date Received: 08/04/2004
Submitter Name: Not reported
Petition Determination: Not reported
Petition Disclosure: Not reported

Category: Not reported
Determination 20107A: Not reported
Reviewer: Not reported
Division Assigned: Not reported
Location ID: 81000724

Submittal Type: Baseline Environmental Assessment

Submittal Number: P200400564JK
Approval Status: RRD Received
Workflow Status: Submitted

Date Submitted: 2004-08-05 13:26:37
Date Completed: Not reported
Township: Ann Arbor City
Work Unit: Jackson
Comments: Not reported

Direction Distance

**EDR ID Number** Elevation Site Database(s) **EPA ID Number** 

221 W LIBERTY ST (Continued) S114023928

Organization: 221 West Liberty, L.L.C. Ms. Teresa Welsh Contact: Contact Type: **Submitter Contact** 

L41 U OF M ARGUS BLDG MI INVENTORY S100427038

South 400 4TH ST N/A

1/4-1/2 ANN ARBOR, MI 48103

0.466 mi.

2459 ft. Site 1 of 3 in cluster L

Relative: INVENTORY:

Lower U OF M ARGUS BLDG Name:

Address: 400 4TH ST Actual:

City,State,Zip: ANN ARBOR, MI 48103 825 ft.

> Township: Not reported District: Jackson

Data Source: Risks Present and Require Action in Short-term

Lust Name: U Of M Argus Bldg.

Regulatory Program: 213 Release Status: Open

Project Manager: Matthewson, Christopher

Latitude: 42.27788321 Longitude: -83.75505603

L42 **U OF M ARGUS BLDG** MI LUST U004275201 South 400 4TH ST MI UST N/A

ANN ARBOR, MI 48103 1/4-1/2

0.466 mi.

2459 ft. Site 2 of 3 in cluster L

Relative: LUST: Lower U OF M ARGUS BLDG Name:

400 4TH ST Address: Actual:

City,State,Zip: ANN ARBOR, MI 48103 825 ft. Facility ID: 50000735

Source: Not reported Owner Name: Simon, Faiz Not reported Owner Address: Owner City,St,Zip: Not reported Owner Contact: Not reported Owner Phone: Not reported Country: Not reported District: Jackson

Site Name: U Of M Argus Bldg.

Latitude: 42.27788 Longitude: -83.75505 Date of Collection: Not reported

Method of Collection: The geographic coordinate determination method based on address

matching-house number.

Accuracy: 100

Accuracy Value Unit: Not reported

Horizontal Data: North American Datum of 1983 Point Line Area: Entrance Point of a facility or station

Desc Category: Not reported Regulatory Program: Not reported Risk Condition: Not reported **MI INVENTORY** 

Direction Distance

Elevation Site Database(s) EPA ID Number

# U OF M ARGUS BLDG (Continued)

U004275201

**EDR ID Number** 

Project Manager: Not reported Senate District: Not reported House District: Not reported US Congressional District: Not reported

Leak Number: 15411
Release Date: 02/14/1990
Substance Released: Not reported
Release Status: Open
Release Closed Date: Not reported

UST:

Name: U OF M ARGUS BLDG

Address: 400 4TH ST

City, State, Zip: ANN ARBOR 48103-4816

Facility Type: CLOSED
Facility ID: 50000735
Owner Name: NRT OWNER
Owner Address: UNKNOWN
Owner City: UNKNOWN
Owner State: MI

Owner Zip: 99999 Owner Contact: Not reported Owner Phone: Not reported Not reported Contact: Not reported Contact Phone: Date of Collection: Not reported Not reported Accuracy: Horizontal Datum: Not reported Accuracy Value Unit: Not reported Not reported Source: Point Line Area: Not reported Not reported Desc Category: Method of Collection: Not reported District: Not reported

Tank ID:

Capacity: Not reported
Tank Status: Non-Registered Tank

Substance: Not reported Install Date: Not reported Not reported Remove Date: Not reported Tank Number: Tank Details Compartments: Not reported Tank Release Detection: Not reported Not reported Pipe Release Detection: Not reported Piping Material: Piping Type: Not reported Tank Construction: Not reported

Impressed Device:
Latitude:
Longitude:
Not reported
Not reported
Not reported

UST 2:

Name: U OF M ARGUS BLDG

Address: 400 4TH ST

City, State, Zip: ANN ARBOR, MI 48103-4816

Region: Not reported

Direction
Distance

Elevation Site Database(s) EPA ID Number

# U OF M ARGUS BLDG (Continued)

U004275201

**EDR ID Number** 

**BANKRUPTCY** Owner Name: Not Recorded Owner Address: Not reported Owner City: Owner State: Not reported Owner Zip: 99999 Owner Phone: Not reported Record ID: UTK-105925-15 Not reported Facility Status: Tank ID: Not reported Tank Status: Non-Registered Tank

Not reported Tank Capacity: Tank Content: Not reported Install Date: 01/01/1900 Removal Date: 01/01/1900 Not reported Tank Release Detect: Pipe Release Detect: Not reported Not reported Tank Piping Material: Tank Constr. Material: Not reported

Name: U OF M ARGUS BLDG

Address: 400 4TH ST

City, State, Zip: ANN ARBOR, MI 48103-4816

Region: 1
Owner Name: NRT OWNER
Owner Address: Unknown

Owner City: Unknown
Owner State: MI
Owner Zip: 99999
Owner Phone: Not reported
Record ID: UTK-105925-15

Facility Status: Inactive Tank ID: 1

Tank Status: NON-Registered Tank

Tank Capacity: Not reported Not reported Tank Content: Install Date: Not reported Removal Date: Not reported Tank Release Detect: Not reported Pipe Release Detect: Not reported Tank Piping Material: Not reported Tank Constr. Material: Not reported

#### INVENTORY:

Name: ARGUS II BUILDING
Address: 400 4TH STREET
City,State,Zip: ANN ARBOR, MI 48103

Township: Not reported District: Jackson

Data Source: Risks Present and Immediate

Lust Name: Not reported

Regulatory Program: 201

Release Status: Not reported
Project Manager: Matthewson, Christopher

Latitude: 42.27783763 Longitude: -83.75554505

Direction Distance

Elevation Site Database(s) EPA ID Number

L43 U OF M ARGUS BUILDING MI PART 201 S109029760

N/A

N/A

**EDR ID Number** 

South 400 FOURTH ST 1/4-1/2 ANN ARBOR, MI 48103

0.466 mi.

2459 ft. Site 3 of 3 in cluster L

 Relative:
 PART 201:

 Lower
 Facility ID:
 81000105

Actual: Facility Status: See Leaking Underground Storage Tank Site Database

825 ft. Source: Not reported

SAM Score: 37

 SAM Score Date:
 11/01/2006

 Township:
 02S

 Range:
 06E

 Section:
 29

Quarter: Not reported Quarter/Quarter: Not reported Pollutants: Not reported

J44 700 NORTH MAIN STREET MI BEA \$127500455

J44 700 NORTH MAIN STREET ENE 700 NORTH MAIN STREET 1/4-1/2 ANN ARBOR, MI 48104

0.466 mi.

2460 ft. Site 2 of 2 in cluster J

 Relative:
 BEA:

 Lower
 Name:
 700 NORTH MAIN STREET

 Actual:
 Address:
 700 NORTH MAIN STREET

 797 ft.
 City,State,Zip:
 ANN ARBOR, MI 48104

Secondary Address: Not reported BEA Number: Not reported District: Not reported Date Received: 02/01/2019 Submitter Name: Not reported Petition Determination: Not reported Not reported Petition Disclosure: Category: Not reported Determination 20107A: Not reported Reviewer: Not reported Division Assigned: Not reported 81000646 Location ID:

Submittal Type: Baseline Environmental Assessment

Submittal Number: 81000646-BEA-1
Approval Status: RRD Received
Workflow Status: Submitted

Date Submitted: 2019-02-11 15:39:49

Date Completed: 1/18/1919
Township: Not reported
Work Unit: Jackson
Comments: Not reported

Organization: Trowbridge Land Holdings LLC

Contact: Chiaravalli , Alicia
Contact Type: Environmental Specialist

Name: 700 NORTH MAIN STREET Address: 700 NORTH MAIN STREET City, State, Zip: ANN ARBOR, MI 48104

Secondary Address: Not reported BEA Number: Not reported District: Not reported

Direction Distance

**EDR ID Number** Elevation Site Database(s) **EPA ID Number** 

# 700 NORTH MAIN STREET (Continued)

S127500455

MI INVENTORY

**MI AIRS** 

MI WDS

Date Received: 04/06/2018 Submitter Name: Not reported Not reported Petition Determination: Not reported Petition Disclosure: Category: Not reported Not reported Determination 20107A: Not reported Reviewer: Division Assigned: Not reported 81000646 Location ID:

Submittal Type: **Baseline Environmental Assessment** 

B201801640JK Submittal Number: Approval Status: **RRD** Received Workflow Status: Submitted

Date Submitted: 2018-04-12 15:14:15

Date Completed: Not reported Township: Not reported Work Unit: Jackson Comments: Not reported

Organization: Ann Arbor Senior Living Owner, LLC

Contact: Allan Longyear **Submitter Contact** Contact Type:

U000266500 **CITY GARAGE** MI LUST 721 N MAIN ST MI UST N/A

1/4-1/2 ANN ARBOR, MI 48104

0.471 mi.

2486 ft. Site 1 of 3 in cluster M

M45

**ENE** 

LUST: Relative: Lower CITY GARAGE Name: Address: 721 N MAIN ST Actual: ANN ARBOR, MI 48104 City, State, Zip: 784 ft.

Facility ID: 8427

Source: Not reported

Owner Name: Consumer Center LLC, Fraser

Owner Address: Not reported Owner City, St, Zip: Not reported Owner Contact: Not reported (313) 581-7635 Owner Phone: Country: Not reported District: Jackson

Site Name: City Of Ann Arbor Garage

Latitude: 42.28769 Longitude: -83.74794 Date of Collection: Not reported

Method of Collection: The geographic coordinate determination method based on address

matching-house number.

Accuracy: 100

Accuracy Value Unit: Not reported

Horizontal Data: North American Datum of 1983

Point Line Area: Not reported Desc Category: Not reported Not reported Regulatory Program: Risk Condition: Not reported Project Manager: Not reported Senate District: Not reported House District: Not reported US Congressional District: Not reported

Direction Distance

Elevation Site Database(s) EPA ID Number

#### **CITY GARAGE (Continued)**

U000266500

**EDR ID Number** 

Leak Number: 14597
Release Date: 12/15/1989
Substance Released: Not reported
Release Status: Closed
Release Closed Date: 01/05/2000

Leak Number:25882Release Date:06/16/1995Substance Released:Not reportedRelease Status:ClosedRelease Closed Date:01/05/2000

Leak Number:2995Release Date:10/23/1991Substance Released:Not reportedRelease Status:ClosedRelease Closed Date:01/05/2000

Leak Number:C-0753-95Release Date:06/16/1995Substance Released:DieselRelease Status:ClosedRelease Closed Date:01/05/2000

Leak Number:C-1129-89Release Date:12/15/1989Substance Released:Not reportedRelease Status:ClosedRelease Closed Date:01/05/2000

Leak Number: C-2246-91
Release Date: 10/23/1991
Substance Released: Unknown
Release Status: Closed
Release Closed Date: 01/05/2000

# UST:

Name: CITY GARAGE Address: 721 N MAIN ST

City, State, Zip: ANN ARBOR 48104-1030

Facility Type: CLOSED Facility ID: 00008427

Owner Name: CITY OF ANN ARBOR

Owner Address: PO BOX 8647 100 N FIFTH AVE

Owner City: ANN ARBOR

 Owner State:
 MI

 Owner Zip:
 48107

 Owner Contact:
 Not reported

 Owner Phone:
 7347946000

 Contact:
 SANDRA M KENZIE

Contact Phone: (734) 994-2744
Date of Collection: 01/11/2001
Accuracy: 100
Horizontal Datum: NAD83
Accuracy Value Unit: FEET

Source: STATE OF MICHIGAN

Point Line Area: POINT

Desc Category: Plant Entrance (Freight)

Direction Distance

Elevation Site Database(s) EPA ID Number

CITY GARAGE (Continued) U000266500

Method of Collection: Address Matching-House Number District: Region 2 - Jackson District Office

Tank ID: 3

Not reported Capacity: Tank Status: Closed in Ground Other(UNK) Substance: Not reported Install Date: 06/16/1995 Remove Date: Tank Number: Not reported Tank Details Compartments: Not reported Tank Release Detection: Not reported Not reported Pipe Release Detection: Not reported Piping Material: Piping Type: Not reported Tank Construction: Not reported Impressed Device: Not reported Latitude: 42.28769 -83.74794 Longitude:

Name: CITY GARAGE Address: 721 N MAIN ST

City, State, Zip: ANN ARBOR 48104-1030

Facility Type: CLOSED Facility ID: 00008427

Owner Name: CITY OF ANN ARBOR

Owner Address: PO BOX 8647 100 N FIFTH AVE

Owner City: ANN ARBOR

Owner State: MI Owner Zip: 48107 Owner Contact: Not reported 7347946000 Owner Phone: SANDRA M KENZIE Contact: Contact Phone: (734) 994-2744 Date of Collection: 01/11/2001 100 Accuracy:

Horizontal Datum: NAD83
Accuracy Value Unit: FEET

Source: STATE OF MICHIGAN

Point Line Area: POINT

Desc Category: Plant Entrance (Freight)

Method of Collection: Address Matching-House Number
District: Region 2 - Jackson District Office

Tank ID: 2 Capacity: 2000

Tank Status: Removed from Ground

Substance: Diesel Install Date: 04/02/1978 Remove Date: 12/14/1989 Tank Number: Not reported Tank Details Compartments: Not reported Tank Release Detection: Not reported Pipe Release Detection: Not reported Piping Material: Not reported Piping Type: Not reported Tank Construction: Not reported Impressed Device: Not reported Latitude: 42.28769

Direction Distance

Elevation Site Database(s) EPA ID Number

CITY GARAGE (Continued) U000266500

Longitude: -83.74794

Name: CITY GARAGE Address: 721 N MAIN ST

City, State, Zip: ANN ARBOR 48104-1030

Facility Type: CLOSED Facility ID: 00008427

Owner Name: CITY OF ANN ARBOR

Owner Address: PO BOX 8647 100 N FIFTH AVE

Owner City: ANN ARBOR

Owner State: MI Owner Zip: 48107 Owner Contact: Not reported Owner Phone: 7347946000 Contact: SANDRA M KENZIE Contact Phone: (734) 994-2744 Date of Collection: 01/11/2001 Accuracy: 100

Accuracy: 100
Horizontal Datum: NAD83
Accuracy Value Unit: FEET

Source: STATE OF MICHIGAN

Point Line Area: POINT

Desc Category: Plant Entrance (Freight)

Method of Collection: Address Matching-House Number District: Region 2 - Jackson District Office

Tank ID: 1

Capacity: 500

Tank Status: Removed from Ground

Used Oil Substance: 04/03/1971 Install Date: 09/15/1991 Remove Date: Tank Number: Not reported Tank Details Compartments: Not reported Tank Release Detection: Not reported Not reported Pipe Release Detection: Piping Material: Not reported Piping Type: Not reported Tank Construction: Not reported Impressed Device: Not reported Latitude: 42.28769 Longitude: -83.74794

INVENTORY:

Name: 721 NORTH MAIN STREET

Address: 721 N MAIN ST

City, State, Zip: ANN ARBOR, MI 48104

Township: Not reported District: Jackson

Data Source: Risks Controlled-Interim

Lust Name: Not reported Regulatory Program: 201

Release Status: Not reported
Project Manager: Miller, Mary
Latitude: 42.28788944
Longitude: -83.74873447

Direction Distance

Elevation Site Database(s) EPA ID Number

CITY GARAGE (Continued) U000266500

AIRS:

 Name:
 ANN ARBOR, CITY OF

 Address:
 721 N MAIN STREET

 City,State,Zip:
 ANN ARBOR, MI 48107

State Registration Number: N3684
Naics Code: Not reported
Contact Email: Not reported

Contact Name: WILLIAM WHEELER
Contact Phone: 3139942744
Contact Address: P.O. BOX 8647
Contact City,St,Zip: ANN ARBOR, MI 48107

 Permit Number:
 393-96

 Date Received:
 08/09/1996

Application Reason: SOIL AND GROUNDWATER REMEDIATION SYSTEM

Record Type: Not reported State County FIPS: Not reported Facility Category: Not reported SIC Primary: 4789 Tribal Code: Not reported Facility Status Code: Not reported Facility Status: InActive Supplemental Location Text: Not reported

Business Name:

Principal Product:

Principal Product Description:

Principal Product Description:

PLET MAINTENANCE GARAGE

LTM Zone (Goe Coordinates Universal Transverse Merceter System):

UTM Zone (Geo Coordinates Universal Transverse Mercator System): 16

**UTM Horizontal Coord:** Not reported **UTM Vertical Coord:** Not reported Mailing Name: **ENERGY OFFICE** Mailing Contact Person: DAVID KONKLE Mailing Street: P O BOX 8647 Mailing City: **ANN ARBOR** Mailing State: MI Mailing Zip: 48107

Mailing Zip 4 Extension:

Compliance Person:

Compliance Area Code:

Not reported
DAVID KONKLE
313

Compliance Phone Number: 9963150

Emission Inventory Contact Person: JAMES HACKBARTH

El Contact Area Code: 313
El Contact Phone Number: 9942815
Permit Contact Person: DAVID KONKLE

Permit Contact Person Area Code: 313
Permit Contact Person Phone Number: 9963150
Federal Employer Id Number: Not reported

# Of Employees: 17
Reporting Year: 1994
Date Record Was Created: 05/05/1993

WDS:

Name: CITY OF ANN ARBOR
Address: 721 N MAIN ST
City,State,Zip: ANN ARBOR, MI 48104

Site Id: MID981795701 WMD Id: 400281

Site Specific Name: CITY OF ANN ARBOR MUNICIPAL GARAGE

Direction Distance

**EDR ID Number** Elevation Site **EPA ID Number** Database(s)

**CITY GARAGE (Continued)** U000266500

Mailing Address: 721 N MAIN ST Mailing City/State/Zip: 48104

WASHTENAW Mailing County:

M46 **US BROWNFIELDS** 1016139367 FORMER DPW YARD (AA) **ENE** 721 N. MAIN STREET N/A

1/4-1/2 ANN ARBOR, MI 48103

0.471 mi.

2486 ft. Site 2 of 3 in cluster M

**US BROWNFIELDS:** Relative: Lower Name:

Datum:

FORMER DPW YARD (AA) Address: 721 N. MAIN STREET Actual: City,State,Zip: ANN ARBOR, MI 48103 784 ft.

Recipient Name: **Downriver Community Conference** 

Grant Type: Assessment Property Number: 09-09-20-409-006

Parcel size: 5.1 Latitude: 42.28767 Longitude: -83.748893

HCM Label: Address Matching-House Number

Map Scale:

Point of Reference: Entrance Point of a Facility or Station

Since the late 1920s, the site has been occupied by: the City of Ann Highlights: Arbor s municipal garage, DPW yard, and departments of fleet services and street maintenance. The City plans to redevelop the site into a public use area. Former Use: In the early 1900s, the site was vacant land with a section of Allen Creek, a tributary to the Huron River, flowing through the site from southwest to northeast. In the late 1920s, Allen Creek was enclosed and the site was first developed for

use by the City. Since the late 1920s, the site has been occupied by: the City's municipal garage, DPW yard, and departments of fleet

services and street maintenance. North American Datum of 1983

Acres Property ID: 159685 IC Data Access:

Start Date: Redev Completition Date: Completed Date: Acres Cleaned Up: Cleanup Funding: Cleanup Funding Source:

Assessment Funding: 16250 EPA Assessment Funding Source: Redevelopment Funding: Redev. Funding Source: Redev. Funding Entity Name: Redevelopment Start Date:

Assessment Funding Entity: US EPA - Brownfields Assessment Cooperative Agreement

Cleanup Funding Entity:

Grant Type:

Accomplishment Type: Phase II Environmental Assessment

Accomplishment Count:

Cooperative Agreement Number: 00E01038 Start Date: 11/19/2012 Ownership Entity: Government Completion Date: 4/30/2013

Current Owner: The City of Ann Arbor Map ID MAP FINDINGS
Direction

Distance EDR ID Number
Elevation Site EDR ID Number
Database(s) EPA ID Number

FORMER DPW YARD (AA) (Continued)

1016139367

Did Owner Change: Ν U Cleanup Required: Video Available: Ν Photo Available: Institutional Controls Required: IC Category Proprietary Controls: IC Cat. Info. Devices: IC Cat. Gov. Controls: IC Cat. Enforcement Permit Tools: IC in place date: IC in place: Ν State/tribal program date: State/tribal program ID: State/tribal NFA date: Air cleaned: Asbestos found: Asbestos cleaned: Controled substance found: Controled substance cleaned: Drinking water affected: Drinking water cleaned: Groundwater affected: Groundwater cleaned: Lead contaminant found: Lead cleaned up: No media affected: Unknown media affected: Other cleaned up: Other metals found: Υ Other metals cleaned: Other contaminants found: Other contams found description: chloride PAHs found: PAHs cleaned up: PCBs found: PCBs cleaned up: Petro products found: Petro products cleaned: Sediments found: Sediments cleaned: Soil affected: Soil cleaned up: Surface water cleaned: VOCs found: VOCs cleaned: Cleanup other description: Num. of cleanup and re-dev. jobs: Past use greenspace acreage: Past use residential acreage: Surface Water: Past use commercial acreage: Past use industrial acreage: Future use greenspace acreage: Future use residential acreage:

Future use commercial acreage:

Future use industrial acreage: Superfund Fed. landowner flag: 5.1

Direction Distance

**EDR ID Number** Elevation Site Database(s) **EPA ID Number** 

# FORMER DPW YARD (AA) (Continued)

1016139367

Arsenic cleaned up: Cadmium cleaned up: Chromium cleaned up: Copper cleaned up: Iron cleaned up: mercury cleaned up: Nickel Cleaned Up: No clean up: Pesticides cleaned up: Selenium cleaned up: SVOCs cleaned up: Unknown clean up: Arsenic contaminant found: Cadmium contaminant found: Chromium contaminant found: Copper contaminant found: Iron contaminant found: Mercury contaminant found: Nickel contaminant found: No contaminant found: Pesticides contaminant found: Selenium contaminant found: SVOCs contaminant found: Unknown contaminant found: Future Use: Multistory Media affected Bluiding Material: Media affected indoor air: Building material media cleaned up: Indoor air media cleaned up: Unknown media cleaned up: Past Use: Multistory

Property Description:

In the early 1900s, the site was vacant land with a section of Allen Creek, a tributary to the Huron River, flowing through the site from southwest to northeast. In the late 1920s, Allen Creek was enclosed and the site was first developed for use by the City. Since the late 1920s, the site has been occupied by: the City s municipal garage, DPW

yard, and departments of fleet services and street maintenance.

Below Poverty Number: 1438 Below Poverty Percent: 31.37 Meidan Income: 5355 Meidan Income Number: 2083 Meidan Income Percent: 45.44 Vacant Housing Number: 342 Vacant Housing Percent: 14.37 **Unemployed Number:** 178 **Unemployed Percent:** 3.88

47 815 WILDT ST 815 WILDT ST. NE 1/4-1/2

ANN ARBOR, MI 48103

INVENTORY: Relative: Lower Name:

0.484 mi. 2557 ft.

815 WILDT ST Address: 815 WILDT ST. Actual: City,State,Zip: ANN ARBOR, MI 48103 809 ft.

Township: Ann Arbor City MI INVENTORY S105768029 MI PART 201 N/A

**MI BEA** 

MI WDS

Direction Distance

**EDR ID Number** Elevation Site Database(s) **EPA ID Number** 

815 WILDT ST (Continued)

S105768029

District: Jackson

Data Source: Risks Present and Require Action in Short-term

Not reported Lust Name:

Regulatory Program: 201

Release Status: Not reported Project Manager: Wilde, Dan 42.289827 Latitude: -83.748176 Longitude:

PART 201:

Facility ID: 81000560

Facility Status: **Evaluation conducted** 

Source: Not reported

SAM Score: SAM Score Date: 06/02/2005 Township: 02S Range: 06E Section: 20

Quarter: Not reported Quarter/Quarter: Not reported Pollutants: Not reported

BEA:

Name: 815 WILDT ST Address: 815 WILDT ST.

City,State,Zip: ANN ARBOR, MI 48103

Secondary Address: Not reported BEA Number: Not reported District: Not reported Date Received: 06/07/2001 Submitter Name: Not reported Petition Determination: Not reported Petition Disclosure: Not reported Not reported Category: Determination 20107A: Not reported Reviewer: Not reported Division Assigned: Not reported 81000560 Location ID:

Submittal Type: **Baseline Environmental Assessment** 

Submittal Number: P200100295JK Approval Status: **RRD** Received Workflow Status: Submitted

Date Submitted: 2004-01-31 07:29:04 Date Completed: Not reported

Township: Ann Arbor City Work Unit: Jackson Comments: Not reported Organization: Wildt LLC Contact: Dennis Vessels Contact Type: **Submitter Contact** 

Not reported Name: Address: 815 WILDT ST

ANN ARBOR CITY, MI 48103 City,State,Zip:

Secondary Address: Ann Arbor, MI

BEA Number: 295

Direction Distance

Elevation Site Database(s) EPA ID Number

815 WILDT ST (Continued) \$105768029

District: Jackson
Date Received: 06/07/2001
Submitter Name: Wildt LLC
Petition Determination: Affirmed
Petition Disclosure: 1
Category: N

Determination 20107A: No Request lipinskl Reviewer: Division Assigned: ERD Location ID: Not reported Not reported Submittal Type: Submittal Number: Not reported Approval Status: Not reported Workflow Status: Not reported Not reported Date Submitted: Not reported Date Completed: Township: Not reported Not reported Work Unit: Comments: Not reported Organization: Not reported Not reported Contact: Contact Type: Not reported

WDS:

Name: ANN ARBOR BEARING & MFG CO

Address: 815 WILDT ST City,State,Zip: ANN ARBOR, MI 48103

Site Id: MIG000004678

WMD ld: 458532

Site Specific Name: ANN ARBOR BEARING & MFG CO

Mailing Address: 815 WILDT ST

Mailing City/State/Zip: 48103

Mailing County: WASHTENAW

M48 MI BEA S110482796

ENE 626 - 724 N MAIN

1/4-1/2 ANN ARBOR CITY, MI 48103

0.493 mi.

2601 ft. Site 3 of 3 in cluster M

 Relative:
 BEA:

 Lower
 Name:
 Not reported

 Actual:
 Address:
 626 - 724 N MAIN

**784 ft.** City,State,Zip: ANN ARBOR CITY, MI 48103

Secondary Address:

BEA Number:

District:

Date Received:

Not reported
1042
Jackson
06/02/2010

Submitter Name: Near North LDHA LP

Petition Determination:
Petition Disclosure:
1
Category:
Determination 20107A:
Reviewer:
Division Assigned:
Location ID:
Submittal Type:
Affirmed
Affirmed
Reviewer:
Ratkov
RRD
Not reported
Not reported

N/A

Direction Distance

**EDR ID Number** Elevation Site Database(s) **EPA ID Number** 

(Continued) S110482796

Submittal Number: Not reported Not reported Approval Status: Workflow Status: Not reported Date Submitted: Not reported Date Completed: Not reported Township: Not reported Work Unit: Not reported Comments: Not reported Organization: Not reported Contact: Not reported Contact Type: Not reported

**EATON CORPORATION** MI PART 201 S108632632 49 N/A

SSE 315 SOUTH FIRST STREET 1/2-1 ANN ARBOR, MI 48103

0.541 mi. 2858 ft.

Relative: PART 201: Lower Facility ID:

81000540 **Facility Status:** Interim Response conducted Actual:

Source: Not reported 820 ft.

SAM Score: 35 SAM Score Date: 03/27/2007 Township: 02S 06E Range: Section: 29

> Quarter: Not reported Quarter/Quarter: Not reported Not reported Pollutants:

50 **ALLEN CREEK DRAIN** MI INVENTORY S103086312 ENE MI PART 201 912 N MAIN ST N/A

1/2-1 ANN ARBOR, MI 48104 0.570 mi.

3009 ft.

INVENTORY: Relative: Lower

ALLEN CREEK DRAIN Name: Address: 912 N MAIN ST Actual: City,State,Zip: ANN ARBOR, MI 48104 778 ft.

Township: temptownship District: Jackson

Data Source: Risks Present and Require Action in Short-term

Lust Name: Not reported Regulatory Program: 201 Not reported Release Status: Wilde, Dan Project Manager: Latitude: 42.289173 -83.746566 Longitude:

PART 201:

Facility ID: 81000094

**Facility Status:** Interim Response in progress

Not reported Source:

SAM Score: 28 MI WDS

Direction Distance

**EDR ID Number** Elevation Site Database(s) **EPA ID Number** 

**ALLEN CREEK DRAIN (Continued)** 

S103086312

SAM Score Date: 06/18/2004 02S Township: 06E Range: Section: 20 Quarter: SE Quarter/Quarter: SE

Pollutants: Benzene; Ethylbenzene; Toluene; Xylenes

WDS:

Name: SHEFFIELD PHARMACEUTICALS

912 N MAIN ST Address: City,State,Zip: ANN ARBOR, MI 48104

Site Id: MIG000043698

WMD Id: 426688

Site Specific Name: SHEFFIELD PHARMACEUTICALS

Mailing Address: 912 N MAIN ST

Mailing City/State/Zip: 48104

Mailing County: WASHTENAW

MONTGOMERY PUMPING STATION 51

U000266410 MI LUST MI UST N/A

SW **432 MONTGOMERY AVE** ANN ARBOR, MI 48103 1/2-1

MI DEL PART 201

0.585 mi.

MI WDS

3090 ft.

Relative: LUST: Higher

MONTGOMERY PUMPING STATION Name:

Address: 432 MONTGOMERY AVE Actual: City,State,Zip: ANN ARBOR, MI 48103 847 ft.

Facility ID: 10243 Source: Not reported

Owner Name: City Comm Hospital, Traverse

Not reported Owner Address: Owner City,St,Zip: Not reported Owner Contact: Not reported Owner Phone: Not reported Country: Not reported District: Jackson

Site Name: Ann Arbor, Montgomery Pumping St

Latitude: 42.27864 Longitude: -83.76463 Date of Collection: Not reported

Method of Collection: The geographic coordinate determination method based on address

matching-house number.

Accuracy: 100

Accuracy Value Unit: Not reported

Horizontal Data: North American Datum of 1983

Point Line Area: Not reported Desc Category: Not reported Regulatory Program: Not reported Not reported Risk Condition: Project Manager: Not reported Senate District: Not reported House District: Not reported US Congressional District: Not reported

Leak Number: 2963

Direction Distance

Elevation Site Database(s) EPA ID Number

# MONTGOMERY PUMPING STATION (Continued)

U000266410

**EDR ID Number** 

Release Date: 10/11/1991
Substance Released: Not reported
Release Status: Closed
Release Closed Date: 08/20/1992

Leak Number:C-2234-91Release Date:10/11/1991Substance Released:UnknownRelease Status:ClosedRelease Closed Date:08/20/1992

UST:

Name: MONTGOMERY PUMPING STATION

Address: 432 MONTGOMERY AVE City, State, Zip: ANN ARBOR 48103-4117

Facility Type: CLOSED Facility ID: 00010243

Owner Name: CITY OF ANN ARBOR

Owner Address: PO BOX 8647 100 N FIFTH AVE

Owner City: ANN ARBOR

Owner State: MI Owner Zip: 48107 Owner Contact: Not reported Owner Phone: 7347946000 DANIEL J. CULLEN Contact: (734) 994-6696 Contact Phone: Date of Collection: 01/11/2001 Accuracy: 100

Horizontal Datum: NAD83
Accuracy Value Unit: FEET

Source: STATE OF MICHIGAN

Point Line Area: POINT

Desc Category: Plant Entrance (Freight)

Method of Collection: Address Matching-House Number District: Region 2 - Jackson District Office

Tank ID:

Capacity: 5000

Tank Status: Removed from Ground

Substance: Diesel Install Date: 03/17/1966 09/15/1991 Remove Date: Tank Number: Not reported Tank Details Compartments: Not reported Tank Release Detection: Not reported Not reported Pipe Release Detection: Not reported Piping Material: Piping Type: Not reported Tank Construction: Not reported Impressed Device: Not reported 42.27864 Latitude: Longitude: -83.76463

DEL\_PART201:

Facility ID: 81000314

Status: Delisted - no longer meets criteria specified in rules

Direction Distance

**EDR ID Number** Elevation Site Database(s) **EPA ID Number** 

#### **MONTGOMERY PUMPING STATION (Continued)**

U000266410

WDS:

CITY OF ANN ARBOR Name: 432 MONTGOMERY AVE Address: City,State,Zip: ANN ARBOR, MI 48103

Site Id: MIG000029069

WMD Id: 448371

Site Specific Name: CITY OF ANN ARBOR Mailing Address: 432 MONTGOMERY AVE

Mailing City/State/Zip: 48103 Mailing County: WASHTENAW

N52 MI PART 201 S103086285 **MICH CON BEAKES ST ENE BEAKES & SUMMIT STS** MI BEA N/A

0.660 mi.

1/2-1

3484 ft. Site 1 of 2 in cluster N

PART 201: Relative:

Lower Facility ID: 81000024

ANN ARBOR, MI 48104

Facility Status: Interim Response in progress Actual:

Source: Not reported 790 ft. SAM Score: 41 SAM Score Date: 06/09/2004

Township: 02S Range: 06E Section: 20 Quarter: SE Quarter/Quarter: SE

As; Benzene; Cd; Cr+6; Cu; CN; Ethylbenzene; Pb; Toluene; Hg Pollutants:

BEA:

MICH CON - BEAKES STREET Name:

BEAKES STREET & EAST SUMMIT STREET Address:

BEA

City, State, Zip: ANN ARBOR, MI 48104

Secondary Address: Not reported BEA Number: Not reported Not reported District: 07/17/1998 Date Received: Submitter Name: Not reported Petition Determination: Not reported Petition Disclosure: Not reported Category: Not reported Determination 20107A: Not reported Reviewer: Not reported Division Assigned: Not reported 81000024 Location ID:

Submittal Type: B199800142JK Submittal Number: Approval Status: **RRD** Received Workflow Status: Submitted

2004-01-31 07:29:04 Date Submitted:

Date Completed: Not reported Township: Not reported Work Unit: Jackson Comments: Not reported Organization: Xcess, Ltd. Contact: Not reported

Direction Distance

**EDR ID Number** Elevation Site Database(s) **EPA ID Number** 

# MICH CON BEAKES ST (Continued)

S103086285

Contact Type: Submitter Contact

MICH CON - BEAKES STREET Name:

BEAKES STREET & EAST SUMMIT STREET Address:

City, State, Zip: ANN ARBOR, MI 48104

Secondary Address: Not reported BEA Number: Not reported District: Not reported Date Received: 10/25/2000 Submitter Name: Not reported Not reported Petition Determination: Not reported Petition Disclosure: Not reported Category: Determination 20107A: Not reported Reviewer: Not reported Not reported Division Assigned: 81000024 Location ID: Submittal Type: BEA

B200000264JK Submittal Number: Approval Status: **RRD Received** Workflow Status: Submitted

Date Submitted: 2004-01-31 07:29:04 Date Completed: Not reported Township: Not reported Work Unit: Jackson Comments: Not reported Organization: Michael Kessler Contact: Not reported Contact Type: **Submitter Contact** 

MICH CON - BEAKES STREET Name:

BEAKES STREET & EAST SUMMIT STREET Address:

**Submitter Contact** 

City, State, Zip: ANN ARBOR, MI 48104

Secondary Address: Not reported BEA Number: Not reported Not reported District: Date Received: 10/25/2000 Submitter Name: Not reported Petition Determination: Not reported Petition Disclosure: Not reported Category: Not reported Determination 20107A: Not reported Reviewer: Not reported Not reported Division Assigned: 81000024 Location ID: Submittal Type: BEA

Submittal Number: B200000265JK Approval Status: **RRD** Received Workflow Status: Submitted

Contact Type:

Date Submitted: 2004-01-31 07:29:04 Date Completed: Not reported Township: Not reported Work Unit: Jackson Comments: Not reported Organization: Mark Pfaff Contact: Not reported

Map ID MAP FINDINGS
Direction

Distance

Elevation Site Database(s) EPA ID Number

# MICH CON BEAKES ST (Continued)

S103086285

**EDR ID Number** 

Name: MICH CON - BEAKES STREET

Address: BEAKES STREET & EAST SUMMIT STREET

City,State,Zip: ANN ARBOR, MI 48104

Secondary Address: Not reported BEA Number: Not reported Not reported District: Date Received: 11/14/2013 Submitter Name: Not reported Petition Determination: Not reported Petition Disclosure: Not reported Not reported Category: Not reported Determination 20107A: Not reported Reviewer: Division Assigned: Not reported 81000024 Location ID: Submittal Type: BEA

Submittal Number: B201301272JK
Approval Status: RRD Received
Workflow Status: Submitted

Date Submitted: 2013-11-18 11:38:41
Date Completed: Not reported
Township: Not reported
Work Unit: Jackson

Comments: Category B1 No Associated ID #s identified. REVIEW CONCLUSION: BEA

identifies a new concern, in whole or in part, and assessment of the available information indicates no imminent, ongoing or evident future significant risk exists. FURTHER ASSESSMENT, NOTIFICATION, AND/OR MITIGATION ACTION TO BE TAKEN: none No other information at this time.

Organization: Bartlett Street Holdings, LLC

Contact: Not reported
Contact Type: Submitter Contact

Name: MICH CON BEAKES ST Address: BEAKES & SUMMIT STS City,State,Zip: ANN ARBOR, MI 48104

Secondary Address: Not reported BEA Number: Not reported District: Not reported Date Received: 10/25/2000 Submitter Name: Not reported Petition Determination: Not reported Petition Disclosure: Not reported Category: Not reported Not reported Determination 20107A: Not reported Reviewer: Not reported Division Assigned: Location ID: 81000024

Submittal Type: Baseline Environmental Assessment

Submittal Number: B200000264JK
Approval Status: RRD Received
Workflow Status: Submitted

Date Submitted: 2004-01-31 07:29:04
Date Completed: Not reported
Township: temptownship
Work Unit: Jackson
Comments: Not reported
Organization: Michael Kessler

MAP FINDINGS Map ID Direction

Elevation

Distance

Site Database(s) **EPA ID Number** 

# MICH CON BEAKES ST (Continued)

S103086285

**EDR ID Number** 

Contact: Michael Kessler **Submitter Contact** Contact Type:

MICH CON BEAKES ST Name: Address: **BEAKES & SUMMIT STS** City,State,Zip: ANN ARBOR, MI 48104

Secondary Address: Not reported BEA Number: Not reported District: Not reported Date Received: 10/25/2000 Not reported Submitter Name: Not reported Petition Determination: Not reported Petition Disclosure: Category: Not reported Not reported Determination 20107A: Not reported Reviewer: Division Assigned: Not reported 81000024 Location ID:

Submittal Type: **Baseline Environmental Assessment** 

Submittal Number: B200000265JK Approval Status: **RRD** Received Workflow Status: Submitted Date Submitted: 2004-01-31 07:29:04

Date Completed: Not reported Township: temptownship Work Unit: Jackson Comments: Not reported Organization: Mark Pfaff Contact: Mark Pfaff Contact Type: **Submitter Contact** 

Name: MICH CON BEAKES ST Address: **BEAKES & SUMMIT STS** City,State,Zip: ANN ARBOR, MI 48104 Not reported

BEA Number: Not reported District: Not reported Date Received: 07/17/1998 Submitter Name: Not reported Petition Determination: Not reported Petition Disclosure: Not reported Not reported Category: Determination 20107A: Not reported Not reported Reviewer: Not reported Division Assigned: 81000024 Location ID:

Secondary Address:

Submittal Type: Baseline Environmental Assessment

Submittal Number: B199800142JK Approval Status: **RRD** Received Workflow Status: Submitted

2004-01-31 07:29:04 Date Submitted: Date Completed: Not reported temptownship Township: Work Unit: Jackson Comments: Not reported Organization: Xcess. Ltd. Contact: Tom Stachler

Direction Distance

**EDR ID Number** Elevation Site Database(s) **EPA ID Number** 

MICH CON BEAKES ST (Continued)

S103086285

Contact Type: **Submitter Contact** 

MICH CON BEAKES ST Name: **BEAKES & SUMMIT STS** Address: City, State, Zip: ANN ARBOR, MI 48104

Secondary Address: Not reported BEA Number: Not reported Not reported District: 11/14/2013 Date Received: Submitter Name: Not reported Petition Determination: Not reported Not reported Petition Disclosure: Category: Not reported Determination 20107A: Not reported Reviewer: Not reported Division Assigned: Not reported 81000024 Location ID:

Submittal Type: **Baseline Environmental Assessment** 

Submittal Number: B201301272JK Approval Status: **RRD Received** Workflow Status: Submitted

Date Submitted: 2013-11-18 11:38:41 Date Completed: Not reported Township: temptownship Work Unit: Jackson

Comments: Category B1 No Associated ID #s identified. REVIEW CONCLUSION: BEA

> identifies a new concern, in whole or in part, and assessment of the available information indicates no imminent, ongoing or evident future significant risk exists. FURTHER ASSESSMENT, NOTIFICATION, AND/OR MITIGATION ACTION TO BE TAKEN: none No other information at this time.

Bartlett Street Holdings, LLC Organization:

Contact: Garnet Johnson Contact Type: Submitter Contact

N53 **CITY GAS WORKS EDR MGP** 1008408080

**ENE BEAKES STREET** N/A

ANN ARBOR, MI 48104 1/2-1

0.706 mi.

3730 ft. Site 2 of 2 in cluster N

Relative: Manufactured Gas Plants:

Lower Alternate Name: ANN ARBOR GAS CO. No additional information available

Actual: 783 ft.

MI BROWNFIELDS 54 MICH CON S108417361

**841 BROADWAY STREET ENE** MI PART 201 N/A

ANN ARBOR, MI 48105 **MI INVENTORY** 1/2-1 MI WDS

0.712 mi. 3757 ft.

**BROWNFIELDS:** Relative:

Lower MICH. CON BROADWAY SITE Name:

Address: 841 BROADWAY Actual: City,State,Zip: ANN ARBOR, MI 765 ft. Facility ID: Not reported

TC7279986.2s Page 121

Direction Distance

**EDR ID Number** Elevation Site Database(s) **EPA ID Number** 

MICH CON (Continued) S108417361

Region:

Not reported Status: Properry Use: Not reported BEA: No 81000025 Ernie Id Number: X Coordinate: Not reported Y Coordinate: Not reported Project Name: Not reported Date Year Funded: Not reported Total Brownfield Incentives: Not reported Approved Amount: Not reported **Grant Award Amount:** Not reported Loan Award Amount: Not reported Waterfront Award Amount: Not reported Not reported Brownfield Site Assessment: Development Type: Not reported

PART 201:

Prior Use:

Contaminants:

81000025 Facility ID:

**Facility Status:** Interim Response in progress Source: Petroleum & Coal Products

Not reported

Not reported

SAM Score: 07/14/2004 SAM Score Date: Township: 02S 06E Range: Section: 20 Quarter: SW Quarter/Quarter: SE

Pollutants: As; CN; Pb; Ni; Zn; Phthalates

INVENTORY:

MICH CON Name:

Address: 841 BROADWAY STREET City,State,Zip: ANN ARBOR, MI 48105

Township: Not reported District: Jackson

Data Source: Risks Present and Require Action in Short-term

Lust Name: Not reported

Regulatory Program: 201

Release Status: Not reported

Matthewson, Christopher Project Manager:

42.28908894 Latitude: Longitude: -83.74323819

WDS:

COUNTY OF WASHTENAW DRAIN COMMISSION Name:

Address: 841 BROADWAY ST City,State,Zip: ANN ARBOR, MI 48105

Site Id: MIG000043564 WMD Id: 441690

Site Specific Name: WASHTENAW COUNTY DRAIN COMM

Mailing Address: 841 BROADWAY ST

Mailing City/State/Zip: 48105

Mailing County: WASHTENAW

Direction Distance

Elevation Site Database(s) EPA ID Number

55 LANSKY SCRAPYARD MI INVENTORY \$105144767 NE 1100 N MAIN ST MI PART 201 N/A

1/2-1 ANN ARBOR, MI 48104 MI WDS

0.769 mi. 4062 ft.

Relative: INVENTORY:

 Lower
 Name:
 LANSKY SCRAPYARD

 Actual:
 Address:
 1100 N MAIN ST

 791 ft.
 City,State,Zip:
 ANN ARBOR, MI 48104

Township: Not reported District: Jackson

Data Source: Risks Present and Require Action in Short-term

Lust Name: Not reported Regulatory Program: 201

Release Status: Not reported
Project Manager: Wilde, Dan
Latitude: 42.2932627
Longitude: -83.74667164

PART 201:

Facility ID: 81000093

Facility Status: Interim Response in progress

Source: Not reported

SAM Score: 24

SAM Score Date: 06/18/2004
Township: 02S
Range: 06E
Section: 20
Quarter: SE
Quarter/Quarter: NW

Pollutants: PCB's; Diesel fuel; Metals; PNAs

WDS:

Name: ANN ARBOR ART TRAIN Address: 1100 N MAIN ST City,State,Zip: ANN ARBOR, MI 48104

Site Id: MIG000041541

WMD Id: 420748

Site Specific Name: ANN ARBOR ART TRAIN

Mailing Address: 1100 N MAIN ST

Mailing City/State/Zip: 48104

Mailing County: WASHTENAW

Name: MCKINLEY FOUNDATION

Address: 1100 N MAIN ST
City,State,Zip: ANN ARBOR, MI 48104

Site Id: MIG000022118

WMD Id: 452117

Site Specific Name: MCKINLEY FOUNDATION

Mailing Address: 1100 N MAIN ST

Mailing City/State/Zip: 48104

Mailing County: WASHTENAW

Direction Distance

**EDR ID Number** Elevation Site Database(s) **EPA ID Number** 

56 THE ANN ARBOR GAS CO **EDR MGP** 1008408081 N/A

**ENE BROADWAY STREET** ANN ARBOR, MI 48104 1/2-1

0.805 mi. 4250 ft.

Relative: Manufactured Gas Plants:

Lower Alternate Name: THE WASHTENAW GAS CO. The former MGP at this site produced gas

utilizing both the coal carbonization and carburetted water gas methods and Actual:

operated from approximately 1899 to the early 1940s 768 ft.

MI INVENTORY 57 **H&K CAMPUS PROPERTIES** S110126794

212 - 216 SOUTH STATE STREET **ESE** MI PART 201 N/A MI BEA

1/2-1 ANN ARBOR, MI 48104

0.843 mi. 4452 ft.

Relative: INVENTORY: Higher Name:

**H & K CAMPUS PROPERTIES** Address: 212 - 216 SOUTH STATE STREET Actual:

City,State,Zip: ANN ARBOR, MI 48104 873 ft.

Township: Not reported District: Jackson

Data Source: Risks Present and Require Action in Short-term

Lust Name: Not reported

Regulatory Program: 201 Release Status: Not reported Project Manager: Wilde, Dan 42.27973453 Latitude: Longitude: -83.74139053

PART 201:

Facility ID: 81000543

**Facility Status: Evaluation conducted** 

Source: Not reported

SAM Score: 27 SAM Score Date: 05/25/2005 02S Township: Range: 06E Section: 29

Quarter: Not reported Quarter/Quarter: Not reported Not reported Pollutants:

BEA:

H & K CAMPUS PROPERTIES Name: 212 - 216 SOUTH STATE STREET Address:

City,State,Zip: ANN ARBOR, MI Secondary Address: Not reported BEA Number: Not reported Not reported District: Date Received: 04/29/2022 Submitter Name: Not reported Petition Determination: Not reported Petition Disclosure: Not reported Category: Not reported Determination 20107A: Not reported Not reported Reviewer: Division Assigned: Not reported 81000543 Location ID:

Direction Distance

Distance Elevation Site EDR ID Number

EDR ID Number

EPA ID Number

# H & K CAMPUS PROPERTIES (Continued)

S110126794

Submittal Type: BEA

Submittal Number: 81000543-BEA-1
Approval Status: In Review
Workflow Status: Submitted

Date Submitted: 2022-05-02 19:00:47

Date Completed: 00:00.0
Township: Not reported
Work Unit: Jackson
Comments: Not reported

Organization: LPM Ann Arbor Property Owner

Contact: Not reported Contact Type: Not reported

58 1943 JACKSON AVENUE MI INVENTORY \$103086306

1943 JACKSON AVENUE

WSW 1943 JACKSON AVE 1/2-1 ANN ARBOR, MI 48104 MI PART 201 N/A MI BEA MI WDS

0.851 mi. 4495 ft.

Relative: INVENTORY: Higher Name:

Actual: Address: 1943 JACKSON AVE 925 ft. City,State,Zip: ANN ARBOR, MI 48104

Township: Not reported District: Jackson

Data Source: Risks Present and Require Action in Short-term

Lust Name: Not reported

Regulatory Program: 201

Release Status: Not reported Project Manager: Wilde, Dan Latitude: 42.280977 Longitude: -83.772388

PART 201:

Facility ID: 81000064

Facility Status: Interim Response in progress

Source: Not reported

SAM Score: 28

 SAM Score Date:
 06/17/2004

 Township:
 02S

 Range:
 06E

 Section:
 30

 Quarter:
 NW

 Quarter/Quarter:
 SE

Pollutants: Cd; Cu; Pb; Ni; Zn

BEA:

Name: 1943 JACKSON AVENUE Address: 1943 JACKSON AVE City,State,Zip: ANN ARBOR, MI 48104

Secondary Address:

BEA Number:

District:

Not reported

Date Received:

Os/07/2003

Submitter Name:

Petition Determination:

Petition Disclosure:

Not reported

Not reported

Not reported

Direction Distance

Elevation Site Database(s) **EPA ID Number** 

1943 JACKSON AVENUE (Continued)

S103086306

**EDR ID Number** 

Category: Not reported Determination 20107A: Not reported Not reported Reviewer: Division Assigned: Not reported 81000064 Location ID:

Submittal Type: **Baseline Environmental Assessment** 

Submittal Number: P200300452JK Approval Status: **RRD** Received Workflow Status: Submitted

2004-01-31 07:29:04 Date Submitted:

Date Completed: Not reported Township: Not reported Work Unit: Jackson

Comments: RECORD MANAGER Category A3 (Associated ID #s like ITS and Site ID go

here.) REVIEW CONCLUSION: BEA is entirely of previously identified concerns, and further follow up is required. FURTHER ASSESSMENT,

NOTIFICATION, AND/OR MITIGATION ACTION TO BE TAKEN: The former plating

facility has been demolished but 1,1,1-TCA contaminated spoils, among

other things, appear not to have been disturbed. There is a

substantial amount of development nearby and at the very least, the

ongoing due car **GSB Holdings LLC** Francis Clark **Submitter Contact** 

WDS:

Organization: Contact:

Contact Type:

Name: BARNARD PLATING CO Address: 1943 JACKSON AVE City,State,Zip: ANN ARBOR, MI 48103

Site Id: MID005344742

WMD Id: 393320

Site Specific Name: BARNARD PLATING CO Mailing Address: 1943 JACKSON AVE

Mailing City/State/Zip: 48103 Mailing County: WASHTENAW

MI BROWNFIELDS \$108228925 **ARMEN CLEANERS** 59 SSE **630 SOUTH ASHLEY STREET** MI PART 201 N/A

ANN ARBOR, MI 48103 1/2-1

**MI INVENTORY** 0.855 mi. **MI ASBESTOS** MI DRYCLEANERS 4513 ft. MI WDS

Relative:

Lower **BROWNFIELDS:** 

Name: ARMEN CLEANERS Actual: Address: 630 S. ASHLEY STREET 828 ft.

ANN ARBOR, MI City,State,Zip: Facility ID: Not reported Region:

Status: Not reported

Properry Use: Not reported BEA: No

Ernie Id Number: 81000005 X Coordinate: Not reported Y Coordinate: Not reported Project Name: Not reported Date Year Funded: Not reported

Direction Distance

Elevation Site Database(s) EPA ID Number

**ARMEN CLEANERS (Continued)** 

S108228925

**EDR ID Number** 

Total Brownfield Incentives: Not reported Not reported Approved Amount: **Grant Award Amount:** Not reported Loan Award Amount: Not reported Waterfront Award Amount: Not reported Not reported Brownfield Site Assessment: Not reported Development Type: Prior Use: Not reported Contaminants: Not reported

PART 201:

Facility ID: 81000005

Facility Status: Interim Response in progress

Source: Not reported

SAM Score: 48

 SAM Score Date:
 08/18/2004

 Township:
 02S

 Range:
 06E

 Section:
 29

 Quarter:
 SW

 Quarter/Quarter:
 SE

 Pollutants:
 PCE

INVENTORY:

Name: ARMEN CLEANERS

Address: 630 SOUTH ASHLEY STREET City, State, Zip: ANN ARBOR, MI 48103

Township: Not reported District: Jackson

Data Source: Risks Present and Immediate

Lust Name: Not reported

Regulatory Program: 201

Release Status: Not reported
Project Manager: Wilde, Dan
Latitude: 42.27301839
Longitude: -83.75036056

ASBESTOS:

Notification ID: 155856

Name: ARMEN CLEANERS

Address: 630 SOUTH ASHLEY STREET City, State, Zip: ANN ARBOR, MI 48103

Contractor Name: Environmental Maintenance Engineers, Inc.

Project Number: 21-529

Notification Type and Date: Regular 10/08/2021

 Start Date:
 10/25/2021

 End Date:
 10/26/2021

 Linear Feet:
 60

 Square Feet:
 40

DRYCLEANERS:

Name: ARMEN CLEANERS
Address: 630 S. ASHLEY ST.
City,State,Zip: ANN ARBOR, MI 48103

fadd2: Not reported

Direction Distance

Distance Elevation Site EDR ID Number

Database(s) EPA ID Number

# **ARMEN CLEANERS (Continued)**

S108228925

Facility Status:

Establishment#:

DCM #:

DCM Type:

Total lb:

Inspector:

Last Insp Date:

Closed

8100025

Not reported

Not reported

johnyu

Not reported

Name: ARMEN CLEANERS Address: 630 S. ASHLEY ST. City,State,Zip: ANN ARBOR, MI 48103

fadd2: Not reported Facility Status: Closed Establishment#: 8100048 DCM #: Not reported Commercial DCM Type: Total lb: Not reported Inspector: jacklarsen Last Insp Date: Not reported

WDS:

Name: STATE OF MICHIGAN EGLE -RRD

Address: 630 S ASHLEY ST City,State,Zip: ANN ARBOR, MI 48103

Site Id: MID016708935 WMD Id: 394498

Site Specific Name: FORMER ARMEN DRY CLEANER

Mailing Address: 301 E LOUIS GLICK HWY

Mailing City/State/Zip: 49201 Mailing County: JACKSON

1254 N. MAIN/ LOTUS ENGINEERING

NE 1254 NORTH MAIN STREET 1/2-1 ANN ARBOR, MI 48197

0.913 mi. 4820 ft.

60

 Relative:
 PART 201:

 Lower
 Facility ID:
 81000547

Actual: Facility Status: Evaluation conducted 795 ft. Source: Not reported

SAM Score: 35

 SAM Score Date:
 05/24/2005

 Township:
 02S

 Range:
 06E

 Section:
 20

Quarter: Not reported
Quarter/Quarter: Not reported
Pollutants: Not reported

BEA:

Name: 1254 N. MAIN/ LOTUS ENGINEERING

Address: 1254 NORTH MAIN STREET City, State, Zip: ANN ARBOR, MI 48197

Secondary Address: Not reported BEA Number: Not reported District: Not reported

MI PART 201

MI BEA

S110126797

N/A

Direction Distance

Elevation Site Database(s) EPA ID Number

# 1254 N. MAIN/ LOTUS ENGINEERING (Continued)

S110126797

**EDR ID Number** 

Date Received: 07/09/2018 Not reported Submitter Name: Petition Determination: Not reported Petition Disclosure: Not reported Category: Not reported Determination 20107A: Not reported Not reported Reviewer: Not reported Division Assigned: Location ID: 81000547

Submittal Type: Baseline Environmental Assessment

Submittal Number: B201801660JK
Approval Status: RRD Received
Workflow Status: Submitted

Date Submitted: 2018-07-17 11:56:55

Date Completed:

Township:

Work Unit:

Comments:

Organization:

Contact:

Contact:

Date Completed:

Ann Arbor City

Jackson

Not reported

1254 SD, LLC

Brian Kuberski

Contact Type:

Submitter Contact

Name: 1254 N. MAIN/ LOTUS ENGINEERING

Address: 1254 NORTH MAIN STREET City, State, Zip: ANN ARBOR, MI 48197

Secondary Address: Not reported Not reported BEA Number: District: Not reported 06/02/2000 Date Received: Submitter Name: Not reported Petition Determination: Not reported Petition Disclosure: Not reported Category: Not reported Determination 20107A: Not reported Not reported Reviewer: Not reported Division Assigned: 81000547 Location ID:

Submittal Type: Baseline Environmental Assessment

Submittal Number: P200000238JK
Approval Status: RRD Received
Workflow Status: Submitted

Date Submitted: 2004-01-31 07:29:04
Date Completed: Not reported
Township: Ann Arbor City

Work Unit: Jackson

Comments: RECORD MANAGER

Organization: MARCO Acquisition Corporation

Contact: Rena Pomaville
Contact Type: Submitter Contact

Count: 3 records. ORPHAN SUMMARY

City	EDR ID	Site Name	Site Address	Zip	Database(s)
ANN ARBOR	1003871803	MICHIGAN CONSOLIDATED COAL PLT #2	BEADES & SUMMIT STS	48104	SEMS-ARCHIVE
ANN ARBOR	S106131755	STAEBLER ROAD GW CONTAM	N. STAEBLER RD & JACKSON RD	48103	MI PART 201
ANN ARBOR	1003871798	UNIVERSITY OF MICHIGAN LANDFILL #1	WASHINGTON HEIGHTS	48104	SEMS-ARCHIVE

To maintain currency of the following federal and state databases, EDR contacts the appropriate governmental agency on a monthly or quarterly basis, as required.

**Number of Days to Update:** Provides confirmation that EDR is reporting records that have been updated within 90 days from the date the government agency made the information available to the public.

### STANDARD ENVIRONMENTAL RECORDS

#### Lists of Federal NPL (Superfund) sites

NPL: National Priority List

National Priorities List (Superfund). The NPL is a subset of CERCLIS and identifies over 1,200 sites for priority cleanup under the Superfund Program. NPL sites may encompass relatively large areas. As such, EDR provides polygon coverage for over 1,000 NPL site boundaries produced by EPA's Environmental Photographic Interpretation Center (EPIC) and regional EPA offices.

Date of Government Version: 01/25/2023 Source: EPA
Date Data Arrived at EDR: 02/03/2023 Telephone: N/A

Number of Days to Update: 25 Next Scheduled EDR Contact: 04/10/2023
Data Release Frequency: Quarterly

**NPL Site Boundaries** 

Sources

EPA's Environmental Photographic Interpretation Center (EPIC)

Telephone: 202-564-7333

EPA Region 1 EPA Region 6

Telephone 617-918-1143 Telephone: 214-655-6659

EPA Region 3 EPA Region 7

Telephone 215-814-5418 Telephone: 913-551-7247

EPA Region 4 EPA Region 8

Telephone 404-562-8033 Telephone: 303-312-6774

EPA Region 5 EPA Region 9

Telephone 312-886-6686 Telephone: 415-947-4246

EPA Region 10

Telephone 206-553-8665

Proposed NPL: Proposed National Priority List Sites

A site that has been proposed for listing on the National Priorities List through the issuance of a proposed rule in the Federal Register. EPA then accepts public comments on the site, responds to the comments, and places on the NPL those sites that continue to meet the requirements for listing.

Date of Government Version: 01/25/2023 Source: EPA
Date Data Arrived at EDR: 02/02/2023 Telephone: N/A

Next Scheduled EDR Contact: 04/10/2023
Data Release Frequency: Quarterly

NPL LIENS: Federal Superfund Liens

Federal Superfund Liens. Under the authority granted the USEPA by CERCLA of 1980, the USEPA has the authority to file liens against real property in order to recover remedial action expenditures or when the property owner received notification of potential liability. USEPA compiles a listing of filed notices of Superfund Liens.

Date of Government Version: 10/15/1991 Date Data Arrived at EDR: 02/02/1994 Date Made Active in Reports: 03/30/1994

Number of Days to Update: 56

Source: EPA

Telephone: 202-564-4267 Last EDR Contact: 08/15/2011

Next Scheduled EDR Contact: 11/28/2011 Data Release Frequency: No Update Planned

#### Lists of Federal Delisted NPL sites

Delisted NPL: National Priority List Deletions

The National Oil and Hazardous Substances Pollution Contingency Plan (NCP) establishes the criteria that the EPA uses to delete sites from the NPL. In accordance with 40 CFR 300.425.(e), sites may be deleted from the NPL where no further response is appropriate.

Date of Government Version: 01/25/2023 Date Data Arrived at EDR: 02/02/2023 Date Made Active in Reports: 02/28/2023

Number of Days to Update: 26

Source: EPA Telephone: N/A

Last EDR Contact: 03/01/2023

Next Scheduled EDR Contact: 04/10/2023 Data Release Frequency: Quarterly

### Lists of Federal sites subject to CERCLA removals and CERCLA orders

FEDERAL FACILITY: Federal Facility Site Information listing

A listing of National Priority List (NPL) and Base Realignment and Closure (BRAC) sites found in the Comprehensive Environmental Response, Compensation and Liability Information System (CERCLIS) Database where EPA Federal Facilities Restoration and Reuse Office is involved in cleanup activities.

Date of Government Version: 12/20/2022 Date Data Arrived at EDR: 12/21/2022 Date Made Active in Reports: 03/10/2023

Number of Days to Update: 79

Source: Environmental Protection Agency

Telephone: 703-603-8704 Last EDR Contact: 12/21/2022

Next Scheduled EDR Contact: 04/10/2023 Data Release Frequency: Varies

### SEMS: Superfund Enterprise Management System

SEMS (Superfund Enterprise Management System) tracks hazardous waste sites, potentially hazardous waste sites, and remedial activities performed in support of EPA's Superfund Program across the United States. The list was formerly know as CERCLIS, renamed to SEMS by the EPA in 2015. The list contains data on potentially hazardous waste sites that have been reported to the USEPA by states, municipalities, private companies and private persons, pursuant to Section 103 of the Comprehensive Environmental Response, Compensation, and Liability Act (CERCLA). This dataset also contains sites which are either proposed to or on the National Priorities List (NPL) and the sites which are in the screening and assessment phase for possible inclusion on the NPL.

Date of Government Version: 01/25/2023 Date Data Arrived at EDR: 02/02/2023 Date Made Active in Reports: 02/28/2023

Number of Days to Update: 26

Source: EPA

Telephone: 800-424-9346 Last EDR Contact: 03/01/2023

Next Scheduled EDR Contact: 04/24/2023 Data Release Frequency: Quarterly

#### Lists of Federal CERCLA sites with NFRAP

SEMS-ARCHIVE: Superfund Enterprise Management System Archive

SEMS-ARCHIVE (Superfund Enterprise Management System Archive) tracks sites that have no further interest under the Federal Superfund Program based on available information. The list was formerly known as the CERCLIS-NFRAP, renamed to SEMS ARCHIVE by the EPA in 2015. EPA may perform a minimal level of assessment work at a site while it is archived if site conditions change and/or new information becomes available. Archived sites have been removed and archived from the inventory of SEMS sites. Archived status indicates that, to the best of EPA's knowledge, assessment at a site has been completed and that EPA has determined no further steps will be taken to list the site on the National Priorities List (NPL), unless information indicates this decision was not appropriate or other considerations require a recommendation for listing at a later time. The decision does not necessarily mean that there is no hazard associated with a given site; it only means that based upon available information, the location is not judged to be potential NPL site.

Date of Government Version: 01/25/2023 Date Data Arrived at EDR: 02/02/2023 Date Made Active in Reports: 02/28/2023

Number of Days to Update: 26

Source: EPA

Telephone: 800-424-9346 Last EDR Contact: 03/01/2023

Next Scheduled EDR Contact: 04/24/2023 Data Release Frequency: Quarterly

#### Lists of Federal RCRA facilities undergoing Corrective Action

CORRACTS: Corrective Action Report

CORRACTS identifies hazardous waste handlers with RCRA corrective action activity.

Date of Government Version: 11/21/2022 Date Data Arrived at EDR: 11/21/2022 Date Made Active in Reports: 12/05/2022

Number of Days to Update: 14

Source: EPA

Telephone: 800-424-9346 Last EDR Contact: 03/09/2023

Next Scheduled EDR Contact: 04/03/2023 Data Release Frequency: Quarterly

#### Lists of Federal RCRA TSD facilities

RCRA-TSDF: RCRA - Treatment, Storage and Disposal

RCRAInfo is EPA's comprehensive information system, providing access to data supporting the Resource Conservation and Recovery Act (RCRA) of 1976 and the Hazardous and Solid Waste Amendments (HSWA) of 1984. The database includes selective information on sites which generate, transport, store, treat and/or dispose of hazardous waste as defined by the Resource Conservation and Recovery Act (RCRA). Transporters are individuals or entities that move hazardous waste from the generator offsite to a facility that can recycle, treat, store, or dispose of the waste. TSDFs treat, store, or dispose of the waste.

Date of Government Version: 11/21/2022 Date Data Arrived at EDR: 11/21/2022 Date Made Active in Reports: 12/05/2022

Number of Days to Update: 14

Source: Environmental Protection Agency

Telephone: 312-886-6186 Last EDR Contact: 03/09/2023

Next Scheduled EDR Contact: 04/03/2023
Data Release Frequency: Quarterly

### Lists of Federal RCRA generators

RCRA-LQG: RCRA - Large Quantity Generators

RCRAInfo is EPA's comprehensive information system, providing access to data supporting the Resource Conservation and Recovery Act (RCRA) of 1976 and the Hazardous and Solid Waste Amendments (HSWA) of 1984. The database includes selective information on sites which generate, transport, store, treat and/or dispose of hazardous waste as defined by the Resource Conservation and Recovery Act (RCRA). Large quantity generators (LQGs) generate over 1,000 kilograms (kg) of hazardous waste, or over 1 kg of acutely hazardous waste per month.

Date of Government Version: 11/21/2022 Date Data Arrived at EDR: 11/21/2022 Date Made Active in Reports: 12/05/2022

Number of Days to Update: 14

Source: Environmental Protection Agency

Telephone: 312-886-6186 Last EDR Contact: 03/09/2023

Next Scheduled EDR Contact: 04/03/2023 Data Release Frequency: Quarterly

#### RCRA-SQG: RCRA - Small Quantity Generators

RCRAInfo is EPA's comprehensive information system, providing access to data supporting the Resource Conservation and Recovery Act (RCRA) of 1976 and the Hazardous and Solid Waste Amendments (HSWA) of 1984. The database includes selective information on sites which generate, transport, store, treat and/or dispose of hazardous waste as defined by the Resource Conservation and Recovery Act (RCRA). Small quantity generators (SQGs) generate between 100 kg and 1,000 kg of hazardous waste per month.

Date of Government Version: 11/21/2022 Date Data Arrived at EDR: 11/21/2022 Date Made Active in Reports: 12/05/2022

Number of Days to Update: 14

Source: Environmental Protection Agency

Telephone: 312-886-6186 Last EDR Contact: 03/09/2023

Next Scheduled EDR Contact: 04/03/2023 Data Release Frequency: Quarterly

RCRA-VSQG: RCRA - Very Small Quantity Generators (Formerly Conditionally Exempt Small Quantity Generators)
RCRAInfo is EPA's comprehensive information system, providing access to data supporting the Resource Conservation
and Recovery Act (RCRA) of 1976 and the Hazardous and Solid Waste Amendments (HSWA) of 1984. The database
includes selective information on sites which generate, transport, store, treat and/or dispose of hazardous waste
as defined by the Resource Conservation and Recovery Act (RCRA). Very small quantity generators (VSQGs) generate
less than 100 kg of hazardous waste, or less than 1 kg of acutely hazardous waste per month.

Date of Government Version: 11/21/2022 Date Data Arrived at EDR: 11/21/2022 Date Made Active in Reports: 12/05/2022

Number of Days to Update: 14

Source: Environmental Protection Agency

Telephone: 312-886-6186 Last EDR Contact: 03/09/2023

Next Scheduled EDR Contact: 04/03/2023 Data Release Frequency: Quarterly

#### Federal institutional controls / engineering controls registries

#### LUCIS: Land Use Control Information System

LUCIS contains records of land use control information pertaining to the former Navy Base Realignment and Closure properties.

Date of Government Version: 11/02/2022 Date Data Arrived at EDR: 11/08/2022 Date Made Active in Reports: 01/10/2023

Number of Days to Update: 63

Source: Department of the Navy Telephone: 843-820-7326 Last EDR Contact: 02/03/2023

Next Scheduled EDR Contact: 05/22/2023 Data Release Frequency: Varies

#### US ENG CONTROLS: Engineering Controls Sites List

A listing of sites with engineering controls in place. Engineering controls include various forms of caps, building foundations, liners, and treatment methods to create pathway elimination for regulated substances to enter environmental media or effect human health.

Date of Government Version: 10/27/2022 Date Data Arrived at EDR: 11/16/2022 Date Made Active in Reports: 02/09/2023

Number of Days to Update: 85

Source: Environmental Protection Agency

Telephone: 703-603-0695 Last EDR Contact: 02/21/2023

Next Scheduled EDR Contact: 06/05/2023 Data Release Frequency: Varies

#### US INST CONTROLS: Institutional Controls Sites List

A listing of sites with institutional controls in place. Institutional controls include administrative measures, such as groundwater use restrictions, construction restrictions, property use restrictions, and post remediation care requirements intended to prevent exposure to contaminants remaining on site. Deed restrictions are generally required as part of the institutional controls.

Date of Government Version: 10/27/2022 Date Data Arrived at EDR: 11/16/2022 Date Made Active in Reports: 02/09/2023

Number of Days to Update: 85

Source: Environmental Protection Agency

Telephone: 703-603-0695 Last EDR Contact: 02/21/2023

Next Scheduled EDR Contact: 06/05/2023

Data Release Frequency: Varies

#### Federal ERNS list

ERNS: Emergency Response Notification System

Emergency Response Notification System. ERNS records and stores information on reported releases of oil and hazardous

substances.

Date of Government Version: 12/12/2022 Date Data Arrived at EDR: 12/14/2022 Date Made Active in Reports: 12/19/2022

Number of Days to Update: 5

Source: National Response Center, United States Coast Guard

Source: Department of Environment, Great Lakes, and Energy

Telephone: 202-267-2180 Last EDR Contact: 12/14/2022

Next Scheduled EDR Contact: 04/03/2023 Data Release Frequency: Quarterly

#### Lists of state- and tribal hazardous waste facilities

SHWS: This state does not maintain a SHWS list. See the Federal CERCLIS list and Federal NPL list. This state does not maintain a SHWS list. See the Federal CERCLIS list and Federal NPL list.

Date of Government Version: N/A Date Data Arrived at EDR: 10/31/2013 Date Made Active in Reports: 11/20/2013

Number of Days to Update: 20

Telephone: 517-284-5103

Last EDR Contact: 01/17/2023

Next Scheduled EDR Contact: 05/01/2023 Data Release Frequency: No Update Planned

#### Lists of state and tribal landfills and solid waste disposal facilities

SWF/LF: Solid Waste Facilities Database

Solid Waste Facilities/Landfill Sites. SWF/LF type records typically contain an inventory of solid waste disposal facilities or landfills in a particular state. Depending on the state, these may be active or inactive facilities or open dumps that failed to meet RCRA Subtitle D Section 4004 criteria for solid waste landfills or disposal sites.

Date of Government Version: 12/15/2022 Date Data Arrived at EDR: 12/15/2022 Date Made Active in Reports: 03/03/2023

Number of Days to Update: 78

Source: Department of Environment, Great Lakes, and Energy

Telephone: 517-335-4035 Last EDR Contact: 12/15/2022

Next Scheduled EDR Contact: 04/03/2023 Data Release Frequency: Semi-Annually

### Lists of state and tribal leaking storage tanks

LUST: Leaking Underground Storage Tank Sites

Leaking Underground Storage Tank Incident Reports. LUST records contain an inventory of reported leaking underground storage tank incidents. Not all states maintain these records, and the information stored varies by state.

Date of Government Version: 11/09/2022 Date Data Arrived at EDR: 11/09/2022 Date Made Active in Reports: 01/17/2023

Number of Days to Update: 69

Source: Department of Environment, Great Lakes, and Energy

Telephone: 517-373-9837 Last EDR Contact: 02/03/2023

Next Scheduled EDR Contact: 05/22/2023 Data Release Frequency: Annually

INDIAN LUST R9: Leaking Underground Storage Tanks on Indian Land LUSTs on Indian land in Arizona, California, New Mexico and Nevada

Date of Government Version: 11/23/2022 Date Data Arrived at EDR: 12/06/2022 Date Made Active in Reports: 03/03/2023

Number of Days to Update: 87

Source: Environmental Protection Agency

Telephone: 415-972-3372 Last EDR Contact: 01/17/2023

Next Scheduled EDR Contact: 05/01/2023 Data Release Frequency: Varies

INDIAN LUST R5: Leaking Underground Storage Tanks on Indian Land

Leaking underground storage tanks located on Indian Land in Michigan, Minnesota and Wisconsin.

Date of Government Version: 10/14/2022 Date Data Arrived at EDR: 12/06/2022 Date Made Active in Reports: 03/03/2023

Number of Days to Update: 87

Source: EPA, Region 5 Telephone: 312-886-7439 Last EDR Contact: 01/17/2023

Next Scheduled EDR Contact: 05/01/2023 Data Release Frequency: Varies

INDIAN LUST R6: Leaking Underground Storage Tanks on Indian Land

LUSTs on Indian land in New Mexico and Oklahoma.

Date of Government Version: 11/23/2022 Date Data Arrived at EDR: 12/06/2022 Date Made Active in Reports: 03/03/2023

Number of Days to Update: 87

Source: EPA Region 6 Telephone: 214-665-6597 Last EDR Contact: 01/17/2023

Next Scheduled EDR Contact: 05/01/2023 Data Release Frequency: Varies

INDIAN LUST R8: Leaking Underground Storage Tanks on Indian Land

LUSTs on Indian land in Colorado, Montana, North Dakota, South Dakota, Utah and Wyoming.

Date of Government Version: 11/23/2022 Date Data Arrived at EDR: 12/06/2022 Date Made Active in Reports: 03/03/2023

Number of Days to Update: 87

Source: EPA Region 8 Telephone: 303-312-6271 Last EDR Contact: 01/17/2023

Next Scheduled EDR Contact: 05/01/2023 Data Release Frequency: Varies

INDIAN LUST R7: Leaking Underground Storage Tanks on Indian Land LUSTs on Indian land in Iowa, Kansas, and Nebraska

Date of Government Version: 10/14/2022 Date Data Arrived at EDR: 12/06/2022

Date Made Active in Reports: 03/03/2023 Number of Days to Update: 87 Source: EPA Region 7 Telephone: 913-551-7003 Last EDR Contact: 01/17/2023

Next Scheduled EDR Contact: 05/01/2023 Data Release Frequency: Varies

INDIAN LUST R10: Leaking Underground Storage Tanks on Indian Land LUSTs on Indian land in Alaska, Idaho, Oregon and Washington.

Date of Government Version: 04/20/2022 Date Data Arrived at EDR: 06/13/2022 Date Made Active in Reports: 08/16/2022

Number of Days to Update: 64

Source: EPA Region 10 Telephone: 206-553-2857 Last EDR Contact: 01/17/2023

Next Scheduled EDR Contact: 05/01/2023 Data Release Frequency: Varies

INDIAN LUST R4: Leaking Underground Storage Tanks on Indian Land LUSTs on Indian land in Florida, Mississippi and North Carolina.

Date of Government Version: 11/26/2022 Date Data Arrived at EDR: 12/06/2022 Date Made Active in Reports: 03/03/2023

Number of Days to Update: 87

Source: EPA Region 4 Telephone: 404-562-8677 Last EDR Contact: 01/17/2023

Next Scheduled EDR Contact: 05/01/2023 Data Release Frequency: Varies

INDIAN LUST R1: Leaking Underground Storage Tanks on Indian Land A listing of leaking underground storage tank locations on Indian Land.

Date of Government Version: 10/19/2022 Date Data Arrived at EDR: 12/06/2022 Date Made Active in Reports: 03/03/2023

Number of Days to Update: 87

Source: EPA Region 1 Telephone: 617-918-1313 Last EDR Contact: 01/17/2023

Next Scheduled EDR Contact: 05/01/2023 Data Release Frequency: Varies

Lists of state and tribal registered storage tanks

FEMA UST: Underground Storage Tank Listing

A listing of all FEMA owned underground storage tanks.

Date of Government Version: 10/14/2021 Date Data Arrived at EDR: 11/05/2021 Date Made Active in Reports: 02/01/2022

Number of Days to Update: 88

Source: FEMA

Telephone: 202-646-5797 Last EDR Contact: 12/28/2022

Next Scheduled EDR Contact: 04/17/2023 Data Release Frequency: Varies

UST: Underground Storage Tank Facility List

Registered Underground Storage Tanks. UST's are regulated under Subtitle I of the Resource Conservation and Recovery Act (RCRA) and must be registered with the state department responsible for administering the UST program. Available information varies by state program.

Date of Government Version: 09/30/2022 Date Data Arrived at EDR: 11/03/2022 Date Made Active in Reports: 01/24/2023

Number of Days to Update: 82

Source: Department of Licensing & Regulatory Affairs

Telephone: 517-373-1820 Last EDR Contact: 02/06/2023

Next Scheduled EDR Contact: 05/22/2023 Data Release Frequency: Annually

UST 2: Underground Storage Tank Listing

A listing of underground storage tank site locations that have unknown owner information.

Date of Government Version: 01/28/2022 Date Data Arrived at EDR: 02/01/2022 Date Made Active in Reports: 04/25/2022

Number of Days to Update: 83

Source: Department of Licensing & Regulatory Affairs

Telephone: 517-373-1820 Last EDR Contact: 01/04/2023

Next Scheduled EDR Contact: 04/24/2023

Data Release Frequency: Varies

AST: Aboveground Tanks

Registered Aboveground Storage Tanks.

Date of Government Version: 07/05/2022 Date Data Arrived at EDR: 08/11/2022 Date Made Active in Reports: 10/31/2022

Number of Days to Update: 81

Source: Department of Licensing & Regulatory Affairs

Telephone: 517-373-1820 Last EDR Contact: 02/02/2023

Next Scheduled EDR Contact: 05/22/2023 Data Release Frequency: No Update Planned

INDIAN UST R4: Underground Storage Tanks on Indian Land

The Indian Underground Storage Tank (UST) database provides information about underground storage tanks on Indian land in EPA Region 4 (Alabama, Florida, Georgia, Kentucky, Mississippi, North Carolina, South Carolina, Tennessee and Tribal Nations)

Date of Government Version: 11/23/2022 Date Data Arrived at EDR: 12/06/2022 Date Made Active in Reports: 03/03/2023

Number of Days to Update: 87

Source: EPA Region 4 Telephone: 404-562-9424 Last EDR Contact: 01/17/2023

Next Scheduled EDR Contact: 05/01/2023 Data Release Frequency: Varies

INDIAN UST R9: Underground Storage Tanks on Indian Land

The Indian Underground Storage Tank (UST) database provides information about underground storage tanks on Indian land in EPA Region 9 (Arizona, California, Hawaii, Nevada, the Pacific Islands, and Tribal Nations).

Date of Government Version: 11/23/2022 Date Data Arrived at EDR: 12/06/2022 Date Made Active in Reports: 03/03/2023

Number of Days to Update: 87

Source: EPA Region 9 Telephone: 415-972-3368 Last EDR Contact: 01/17/2023

Next Scheduled EDR Contact: 05/01/2023 Data Release Frequency: Varies

INDIAN UST R8: Underground Storage Tanks on Indian Land

The Indian Underground Storage Tank (UST) database provides information about underground storage tanks on Indian land in EPA Region 8 (Colorado, Montana, North Dakota, South Dakota, Utah, Wyoming and 27 Tribal Nations).

Date of Government Version: 11/23/2022 Date Data Arrived at EDR: 12/06/2022 Date Made Active in Reports: 03/03/2023

Number of Days to Update: 87

Source: EPA Region 8 Telephone: 303-312-6137 Last EDR Contact: 01/17/2023

Next Scheduled EDR Contact: 05/01/2023 Data Release Frequency: Varies

INDIAN UST R7: Underground Storage Tanks on Indian Land

The Indian Underground Storage Tank (UST) database provides information about underground storage tanks on Indian land in EPA Region 7 (Iowa, Kansas, Missouri, Nebraska, and 9 Tribal Nations).

Date of Government Version: 10/14/2022 Date Data Arrived at EDR: 12/06/2022 Date Made Active in Reports: 03/03/2023

Number of Days to Update: 87

Source: EPA Region 7 Telephone: 913-551-7003 Last EDR Contact: 01/17/2023

Next Scheduled EDR Contact: 05/01/2023

Data Release Frequency: Varies

INDIAN UST R1: Underground Storage Tanks on Indian Land

The Indian Underground Storage Tank (UST) database provides information about underground storage tanks on Indian land in EPA Region 1 (Connecticut, Maine, Massachusetts, New Hampshire, Rhode Island, Vermont and ten Tribal Nations).

Date of Government Version: 10/19/2022 Date Data Arrived at EDR: 12/06/2022 Date Made Active in Reports: 03/03/2023

Number of Days to Update: 87

Source: EPA, Region 1 Telephone: 617-918-1313 Last EDR Contact: 01/17/2023

Next Scheduled EDR Contact: 05/01/2023 Data Release Frequency: Varies

INDIAN UST R6: Underground Storage Tanks on Indian Land

The Indian Underground Storage Tank (UST) database provides information about underground storage tanks on Indian land in EPA Region 6 (Louisiana, Arkansas, Oklahoma, New Mexico, Texas and 65 Tribes).

Date of Government Version: 11/23/2022 Date Data Arrived at EDR: 12/06/2022 Date Made Active in Reports: 03/03/2023

Number of Days to Update: 87

Source: EPA Region 6 Telephone: 214-665-7591 Last EDR Contact: 01/17/2023

Next Scheduled EDR Contact: 05/01/2023

Data Release Frequency: Varies

INDIAN UST R10: Underground Storage Tanks on Indian Land

The Indian Underground Storage Tank (UST) database provides information about underground storage tanks on Indian land in EPA Region 10 (Alaska, Idaho, Oregon, Washington, and Tribal Nations).

Date of Government Version: 04/20/2022 Date Data Arrived at EDR: 06/13/2022 Date Made Active in Reports: 08/16/2022

Number of Days to Update: 64

Source: EPA Region 10 Telephone: 206-553-2857 Last EDR Contact: 01/17/2023

Next Scheduled EDR Contact: 05/01/2023 Data Release Frequency: Varies

INDIAN UST R5: Underground Storage Tanks on Indian Land

The Indian Underground Storage Tank (UST) database provides information about underground storage tanks on Indian land in EPA Region 5 (Michigan, Minnesota and Wisconsin and Tribal Nations).

Date of Government Version: 10/14/2022 Date Data Arrived at EDR: 12/06/2022 Date Made Active in Reports: 03/03/2023

Number of Days to Update: 87

Source: EPA Region 5 Telephone: 312-886-6136 Last EDR Contact: 01/17/2023

Next Scheduled EDR Contact: 05/01/2023

Data Release Frequency: Varies

#### State and tribal institutional control / engineering control registries

AUL: Engineering and Institutional Controls

A listing of sites with institutional and/or engineering controls in place.

Date of Government Version: 11/18/2022 Date Data Arrived at EDR: 11/22/2022 Date Made Active in Reports: 02/13/2023

Number of Days to Update: 83

Source: Department of Environment, Great Lakes, and Energy

Telephone: 517-373-4828 Last EDR Contact: 02/15/2023

Next Scheduled EDR Contact: 06/05/2023 Data Release Frequency: Quarterly

#### Lists of state and tribal voluntary cleanup sites

INDIAN VCP R1: Voluntary Cleanup Priority Listing

A listing of voluntary cleanup priority sites located on Indian Land located in Region 1.

Date of Government Version: 07/27/2015 Date Data Arrived at EDR: 09/29/2015 Date Made Active in Reports: 02/18/2016

Number of Days to Update: 142

Source: EPA, Region 1 Telephone: 617-918-1102 Last EDR Contact: 12/13/2022

Next Scheduled EDR Contact: 04/03/2023

Data Release Frequency: Varies

INDIAN VCP R7: Voluntary Cleanup Priority Lisitng

A listing of voluntary cleanup priority sites located on Indian Land located in Region 7.

Date of Government Version: 03/20/2008 Date Data Arrived at EDR: 04/22/2008 Date Made Active in Reports: 05/19/2008

Number of Days to Update: 27

Source: EPA, Region 7 Telephone: 913-551-7365 Last EDR Contact: 07/08/2021

Next Scheduled EDR Contact: 07/20/2009

Data Release Frequency: Varies

#### Lists of state and tribal brownfield sites

BROWNFIELDS: Brownfields and USTfield Site Database

All state funded Part 201 and 213 sites, as well as LUST sites that have been redeveloped by private entities using the BEA process. Be aware that this is not a list of all of the potential brownfield sites in Michigan.

Date of Government Version: 08/25/2022 Date Data Arrived at EDR: 10/18/2022 Date Made Active in Reports: 01/04/2023

Number of Days to Update: 78

Source: Department of Environment, Great Lakes, and Energy

Telephone: 517-373-4805 Last EDR Contact: 01/20/2023

Next Scheduled EDR Contact: 05/01/2023

Data Release Frequency: Varies

BROWNFIELDS 2: Brownfields Building and Land Site Locations

A listing of brownfield building and land site locations. The listing is a collaborative effort of Michigan Economic Development Corporation, Michigan Economic Developers Association, Detrot Edison, Detroit Area Commercial Board of Realtors

Date of Government Version: 10/17/2022 Date Data Arrived at EDR: 10/20/2022 Date Made Active in Reports: 01/04/2023

Number of Days to Update: 76

Source: Economic Development Corporation

Telephone: 888-522-0103 Last EDR Contact: 01/17/2023

Next Scheduled EDR Contact: 05/01/2023

Data Release Frequency: Varies

### ADDITIONAL ENVIRONMENTAL RECORDS

#### Local Brownfield lists

US BROWNFIELDS: A Listing of Brownfields Sites

Brownfields are real property, the expansion, redevelopment, or reuse of which may be complicated by the presence or potential presence of a hazardous substance, pollutant, or contaminant. Cleaning up and reinvesting in these properties takes development pressures off of undeveloped, open land, and both improves and protects the environment. Assessment, Cleanup and Redevelopment Exchange System (ACRES) stores information reported by EPA Brownfields grant recipients on brownfields properties assessed or cleaned up with grant funding as well as information on Targeted Brownfields Assessments performed by EPA Regions. A listing of ACRES Brownfield sites is obtained from Cleanups in My Community. Cleanups in My Community provides information on Brownfields properties for which information is reported back to EPA, as well as areas served by Brownfields grant programs.

Date of Government Version: 02/23/2022 Date Data Arrived at EDR: 03/10/2022 Date Made Active in Reports: 03/10/2022

Number of Days to Update: 0

Source: Environmental Protection Agency

Telephone: 202-566-2777 Last EDR Contact: 03/14/2023

Next Scheduled EDR Contact: 06/26/2023 Data Release Frequency: Semi-Annually

#### Local Lists of Landfill / Solid Waste Disposal Sites

HIST LF: Inactive Solid Waste Facilities

The database contains historical information and is no longer updated.

Date of Government Version: 03/01/1997 Date Data Arrived at EDR: 02/28/2003 Date Made Active in Reports: 03/06/2003

Number of Days to Update: 6

Source: Department of Environment, Great Lakes, and Energy

Telephone: 517-335-4034 Last EDR Contact: 02/28/2003 Next Scheduled EDR Contact: N/A

Data Release Frequency: No Update Planned

SWRCY: Recycling Facilities

A listing of recycling center locations.

Date of Government Version: 03/18/2022 Date Data Arrived at EDR: 03/21/2022 Date Made Active in Reports: 06/16/2022

Number of Days to Update: 87

Source: Department of Environment, Great Lakes, and Energy

Telephone: 517-241-5719 Last EDR Contact: 12/15/2022

Next Scheduled EDR Contact: 04/03/2023 Data Release Frequency: Varies

INDIAN ODI: Report on the Status of Open Dumps on Indian Lands

Location of open dumps on Indian land.

Date of Government Version: 12/31/1998 Date Data Arrived at EDR: 12/03/2007 Date Made Active in Reports: 01/24/2008

Number of Days to Update: 52

Source: Environmental Protection Agency

Telephone: 703-308-8245 Last EDR Contact: 01/20/2023

Next Scheduled EDR Contact: 05/08/2023

Data Release Frequency: Varies

ODI: Open Dump Inventory

An open dump is defined as a disposal facility that does not comply with one or more of the Part 257 or Part 258

Subtitle D Criteria.

Date of Government Version: 06/30/1985 Date Data Arrived at EDR: 08/09/2004 Date Made Active in Reports: 09/17/2004

Number of Days to Update: 39

Source: Environmental Protection Agency

Telephone: 800-424-9346 Last EDR Contact: 06/09/2004 Next Scheduled EDR Contact: N/A

Data Release Frequency: No Update Planned

DEBRIS REGION 9: Torres Martinez Reservation Illegal Dump Site Locations

A listing of illegal dump sites location on the Torres Martinez Indian Reservation located in eastern Riverside

County and northern Imperial County, California.

Date of Government Version: 01/12/2009 Date Data Arrived at EDR: 05/07/2009 Date Made Active in Reports: 09/21/2009

Number of Days to Update: 137

Source: EPA, Region 9 Telephone: 415-947-4219 Last EDR Contact: 01/13/2023

Next Scheduled EDR Contact: 05/01/2023 Data Release Frequency: No Update Planned

IHS OPEN DUMPS: Open Dumps on Indian Land

A listing of all open dumps located on Indian Land in the United States.

Date of Government Version: 04/01/2014 Date Data Arrived at EDR: 08/06/2014 Date Made Active in Reports: 01/29/2015

Number of Days to Update: 176

Source: Department of Health & Human Serivces, Indian Health Service

Telephone: 301-443-1452 Last EDR Contact: 01/27/2023

Next Scheduled EDR Contact: 05/08/2023 Data Release Frequency: Varies

#### Local Lists of Hazardous waste / Contaminated Sites

US HIST CDL: National Clandestine Laboratory Register

A listing of clandestine drug lab locations that have been removed from the DEAs National Clandestine Laboratory Register.

Date of Government Version: 01/06/2023 Date Data Arrived at EDR: 02/02/2023 Date Made Active in Reports: 02/10/2023

Number of Days to Update: 8

Source: Drug Enforcement Administration

Telephone: 202-307-1000 Last EDR Contact: 02/02/2023

Next Scheduled EDR Contact: 06/05/2023 Data Release Frequency: No Update Planned

#### INVENTORY: Inventory of Facilities

The Inventory of Facilities has three data sources: Facilities under Part 201, Environmental Remediation, of the Natural Resources and Environmental Protection Act, 1994 PA 451, as amended (NREPA) identified through state funded or private party response activities (Projects); Facilities under Part 213, Leaking Underground Storage Tanks of the NREPA; and Facilities identified through submittals of Baseline Environmental Assessments (BEA) submitted pursuant to Part 201 or Part 213 of the NREPA. The Part 201 Projects Inventory does not include all of the facilities that are subject to regulation under Part 201 because owners are not required to inform the Department of Environmental Quality (DEQ) about the facilities and can pursue cleanup independently. Facilities that are not known to DEQ are not on the Inventory, nor are locations with releases that resulted in low environmental impact. Part 213 facilities listed here may have more than one release; a list of releases for which corrective actions have been completed and list of releases for which corrective action has not been completed is located on the Leaking Underground Storage Tanks Site Search webpage. The DEQ may or may not have reviewed and concurred with the conclusion that the corrective actions described in a closure report meets criteria. A BEA is a document that new or prospective property owners/operations disclose to the DEQ identifying the property as a facility pursuant to Part 201 and Part 213. The Inventory of BEA Facilities overlaps in part with the Part 201 Projects facilities and Part 213 facilities. There may be more than one BEA for each facility.

Date of Government Version: 10/17/2022 Date Data Arrived at EDR: 10/18/2022 Date Made Active in Reports: 01/04/2023 Number of Days to Update: 78 Source: Department of Environment, Great Lakes, and Energy Telephone: 517-284-5136 Last EDR Contact: 01/18/2023

Next Scheduled EDR Contact: 05/01/2023 Data Release Frequency: Quarterly

#### PART 201: Part 201 Site List

A Part 201 Listed site is a location that has been evaluated and scored by the DEQ using the Part 201 scoring model. The location is or includes a "facility" as defined by Part 201, where there has been a release of a hazardous substance(s) in excess of the Part 201 residential criteria, and/or where corrective actions have not been completed under Part 201 to meet the applicable cleanup criteria for unrestricted residential use. The Part 201 List does not include all of the sites of contamination that are subject to regulation under Part 201 because owners are not required to inform the DEQ about the sites and can pursue cleanup independently. Sites of environmental contamination that are not known to DEQ are not on the list, nor are sites with releases that resulted in low environmental impact.

Date of Government Version: 10/01/2013 Date Data Arrived at EDR: 10/03/2014 Date Made Active in Reports: 10/03/2014

Number of Days to Update: 0

Source: Department of Environment, Great Lakes, and Energy

Telephone: 517-284-5103 Last EDR Contact: 07/22/2019

Last EDR Contact: 01/17/2023

Next Scheduled EDR Contact: 11/04/2019
Data Release Frequency: No Update Planned

CDL: Clandestine Drug Lab Listing
A listing of clandestine drug lab locations.

Date of Government Version: 10/31/2022 Date Data Arrived at EDR: 11/08/2022 Date Made Active in Reports: 01/24/2023

Number of Days to Update: 77

Source: Department of Community Health Telephone: 517-373-3740

Next Scheduled EDR Contact: 05/01/2023 Data Release Frequency: No Update Planned

#### DEL PART 201: Delisted List of Contaminated Sites

A deleted site has been removed from the Part 201 List because information known to the DEQ at the time of the evaluation does not support inclusion on the Part 201 List. This designation is often applied to sites where changes in cleanup criteria resulted in a determination that the site no longer exceeds any applicable cleanup criterion.

A delisted site has been removed from the Part 201 List because response actions have reduced the levels of contaminants

to concentrations which meet or are below the criteria for unrestricted residential use.

Date of Government Version: 08/01/2013 Date Data Arrived at EDR: 08/01/2013 Date Made Active in Reports: 09/11/2013

Number of Days to Update: 41

Source: Department of Environment, Great Lakes, and Energy

Telephone: 517-373-9541 Last EDR Contact: 07/22/2019

Next Scheduled EDR Contact: 11/04/2019 Data Release Frequency: Varies

#### US CDL: Clandestine Drug Labs

A listing of clandestine drug lab locations. The U.S. Department of Justice ("the Department") provides this web site as a public service. It contains addresses of some locations where law enforcement agencies reported they found chemicals or other items that indicated the presence of either clandestine drug laboratories or dumpsites. In most cases, the source of the entries is not the Department, and the Department has not verified the entry and does not guarantee its accuracy. Members of the public must verify the accuracy of all entries by, for example, contacting local law enforcement and local health departments.

Date of Government Version: 01/06/2023 Date Data Arrived at EDR: 02/02/2023 Date Made Active in Reports: 02/10/2023

Number of Days to Update: 8

Source: Drug Enforcement Administration

Telephone: 202-307-1000 Last EDR Contact: 02/02/2023

Next Scheduled EDR Contact: 06/05/2023 Data Release Frequency: Quarterly

#### Local Land Records

#### LIENS: Lien List

An Environmental Lien is a charge, security, or encumbrance upon title to a property to secure the payment of a cost, damage, debt, obligation, or duty arising out of response actions, cleanup, or other remediation of hazardous substances or petroleum products upon a property, including (but not limited to) liens imposed pursuant to CERCLA 42 USC \* 9607(1) and similar state or local laws. In other words: a lien placed upon a property's title due to an environmental condition

Date of Government Version: 11/17/2022 Date Data Arrived at EDR: 11/21/2022 Date Made Active in Reports: 12/30/2022

Number of Days to Update: 39

Source: Department of Environment, Great Lakes, and Energy

Telephone: 517-241-7603 Last EDR Contact: 01/10/2023

Next Scheduled EDR Contact: 04/24/2023

Data Release Frequency: Varies

### LIENS 2: CERCLA Lien Information

A Federal CERCLA ('Superfund') lien can exist by operation of law at any site or property at which EPA has spent Superfund monies. These monies are spent to investigate and address releases and threatened releases of contamination. CERCLIS provides information as to the identity of these sites and properties.

Date of Government Version: 01/25/2023 Date Data Arrived at EDR: 02/02/2023 Date Made Active in Reports: 02/28/2023

Number of Days to Update: 26

Source: Environmental Protection Agency

Telephone: 202-564-6023 Last EDR Contact: 03/01/2023

Next Scheduled EDR Contact: 04/10/2023 Data Release Frequency: Semi-Annually

#### Records of Emergency Release Reports

HMIRS: Hazardous Materials Information Reporting System

Hazardous Materials Incident Report System. HMIRS contains hazardous material spill incidents reported to DOT.

Date of Government Version: 12/13/2022 Date Data Arrived at EDR: 12/14/2022 Date Made Active in Reports: 03/10/2023

Number of Days to Update: 86

Source: U.S. Department of Transportation Telephone: 202-366-4555

Last EDR Contact: 12/14/2022

Next Scheduled EDR Contact: 04/03/2023 Data Release Frequency: Quarterly

PEAS: Pollution Emergency Alerting System

Environmental pollution emergencies reported to the Department of Environmental Quality such as tanker accidents, pipeline breaks, and release of reportable quantities of hazardous substances.

Date of Government Version: 09/27/2022 Date Data Arrived at EDR: 10/18/2022 Date Made Active in Reports: 01/05/2023

Number of Days to Update: 79

Source: Department of Environment, Great Lakes, and Energy

Telephone: 517-373-8427 Last EDR Contact: 01/18/2023

Next Scheduled EDR Contact: 05/01/2023 Data Release Frequency: Quarterly

#### Other Ascertainable Records

RCRA NonGen / NLR: RCRA - Non Generators / No Longer Regulated

RCRAInfo is EPA's comprehensive information system, providing access to data supporting the Resource Conservation and Recovery Act (RCRA) of 1976 and the Hazardous and Solid Waste Amendments (HSWA) of 1984. The database includes selective information on sites which generate, transport, store, treat and/or dispose of hazardous waste as defined by the Resource Conservation and Recovery Act (RCRA). Non-Generators do not presently generate hazardous waste.

Date of Government Version: 11/21/2022 Date Data Arrived at EDR: 11/21/2022 Date Made Active in Reports: 12/05/2022

Number of Days to Update: 14

Source: Environmental Protection Agency

Telephone: 312-886-6186 Last EDR Contact: 03/09/2023

Next Scheduled EDR Contact: 04/03/2023 Data Release Frequency: Quarterly

FUDS: Formerly Used Defense Sites

The listing includes locations of Formerly Used Defense Sites properties where the US Army Corps of Engineers is actively working or will take necessary cleanup actions.

Date of Government Version: 11/01/2022 Date Data Arrived at EDR: 11/10/2022 Date Made Active in Reports: 02/09/2023

Number of Days to Update: 91

Source: U.S. Army Corps of Engineers

Telephone: 202-528-4285 Last EDR Contact: 02/14/2023

Next Scheduled EDR Contact: 05/29/2023 Data Release Frequency: Varies

DOD: Department of Defense Sites

This data set consists of federally owned or administered lands, administered by the Department of Defense, that have any area equal to or greater than 640 acres of the United States, Puerto Rico, and the U.S. Virgin Islands.

Date of Government Version: 06/07/2021 Date Data Arrived at EDR: 07/13/2021 Date Made Active in Reports: 03/09/2022

Number of Days to Update: 239

Source: USGS

Telephone: 888-275-8747 Last EDR Contact: 01/13/2023

Next Scheduled EDR Contact: 04/24/2023 Data Release Frequency: Varies

FEDLAND: Federal and Indian Lands

Federally and Indian administrated lands of the United States. Lands included are administrated by: Army Corps of Engineers, Bureau of Reclamation, National Wild and Scenic River, National Wildlife Refuge, Public Domain Land, Wilderness, Wilderness Study Area, Wildlife Management Area, Bureau of Indian Affairs, Bureau of Land Management, Department of Justice, Forest Service, Fish and Wildlife Service, National Park Service.

Date of Government Version: 04/02/2018 Date Data Arrived at EDR: 04/11/2018 Date Made Active in Reports: 11/06/2019

Number of Days to Update: 574

Source: U.S. Geological Survey Telephone: 888-275-8747 Last EDR Contact: 01/03/2023

Next Scheduled EDR Contact: 04/17/2023

Data Release Frequency: N/A

SCRD DRYCLEANERS: State Coalition for Remediation of Drycleaners Listing

The State Coalition for Remediation of Drycleaners was established in 1998, with support from the U.S. EPA Office of Superfund Remediation and Technology Innovation. It is comprised of representatives of states with established drycleaner remediation programs. Currently the member states are Alabama, Connecticut, Florida, Illinois, Kansas, Minnesota, Missouri, North Carolina, Oregon, South Carolina, Tennessee, Texas, and Wisconsin.

Date of Government Version: 07/30/2021 Date Data Arrived at EDR: 02/03/2023 Date Made Active in Reports: 02/10/2023

Number of Days to Update: 7

Source: Environmental Protection Agency

Telephone: 615-532-8599 Last EDR Contact: 02/02/2023

Next Scheduled EDR Contact: 05/22/2023 Data Release Frequency: Varies

US FIN ASSUR: Financial Assurance Information

All owners and operators of facilities that treat, store, or dispose of hazardous waste are required to provide proof that they will have sufficient funds to pay for the clean up, closure, and post-closure care of their facilities.

Date of Government Version: 12/13/2022 Date Data Arrived at EDR: 12/14/2022 Date Made Active in Reports: 03/10/2023

Number of Days to Update: 86

Source: Environmental Protection Agency

Telephone: 202-566-1917 Last EDR Contact: 12/14/2022

Next Scheduled EDR Contact: 04/03/2023 Data Release Frequency: Quarterly

EPA WATCH LIST: EPA WATCH LIST

EPA maintains a "Watch List" to facilitate dialogue between EPA, state and local environmental agencies on enforcement matters relating to facilities with alleged violations identified as either significant or high priority. Being on the Watch List does not mean that the facility has actually violated the law only that an investigation by EPA or a state or local environmental agency has led those organizations to allege that an unproven violation has in fact occurred. Being on the Watch List does not represent a higher level of concern regarding the alleged violations that were detected, but instead indicates cases requiring additional dialogue between EPA, state and local agencies - primarily because of the length of time the alleged violation has gone unaddressed or unresolved.

Date of Government Version: 08/30/2013 Date Data Arrived at EDR: 03/21/2014 Date Made Active in Reports: 06/17/2014

Number of Days to Update: 88

Source: Environmental Protection Agency

Telephone: 617-520-3000 Last EDR Contact: 01/30/2023

Next Scheduled EDR Contact: 05/15/2023 Data Release Frequency: Quarterly

2020 COR ACTION: 2020 Corrective Action Program List

The EPA has set ambitious goals for the RCRA Corrective Action program by creating the 2020 Corrective Action Universe. This RCRA cleanup baseline includes facilities expected to need corrective action. The 2020 universe contains a wide variety of sites. Some properties are heavily contaminated while others were contaminated but have since been cleaned up. Still others have not been fully investigated yet, and may require little or no remediation. Inclusion in the 2020 Universe does not necessarily imply failure on the part of a facility to meet its RCRA obligations.

Date of Government Version: 09/30/2017 Date Data Arrived at EDR: 05/08/2018 Date Made Active in Reports: 07/20/2018

Number of Days to Update: 73

Source: Environmental Protection Agency

Telephone: 703-308-4044 Last EDR Contact: 02/03/2023

Next Scheduled EDR Contact: 05/15/2023

Data Release Frequency: Varies

TSCA: Toxic Substances Control Act

Toxic Substances Control Act. TSCA identifies manufacturers and importers of chemical substances included on the TSCA Chemical Substance Inventory list. It includes data on the production volume of these substances by plant site.

Date of Government Version: 12/31/2016 Date Data Arrived at EDR: 06/17/2020 Date Made Active in Reports: 09/10/2020

Number of Days to Update: 85

Source: EPA

Telephone: 202-260-5521 Last EDR Contact: 03/13/2023

Next Scheduled EDR Contact: 06/26/2023 Data Release Frequency: Every 4 Years

TRIS: Toxic Chemical Release Inventory System

Toxic Release Inventory System. TRIS identifies facilities which release toxic chemicals to the air, water and land in reportable quantities under SARA Title III Section 313.

Date of Government Version: 12/31/2021
Date Data Arrived at EDR: 11/01/2022
Date Made Active in Reports: 02/09/2023

Number of Days to Update: 100

Source: EPA

Telephone: 202-566-0250 Last EDR Contact: 02/16/2023

Next Scheduled EDR Contact: 05/29/2023 Data Release Frequency: Annually

SSTS: Section 7 Tracking Systems

Section 7 of the Federal Insecticide, Fungicide and Rodenticide Act, as amended (92 Stat. 829) requires all registered pesticide-producing establishments to submit a report to the Environmental Protection Agency by March 1st each year. Each establishment must report the types and amounts of pesticides, active ingredients and devices being produced, and those having been produced and sold or distributed in the past year.

Date of Government Version: 10/17/2022 Date Data Arrived at EDR: 10/18/2022 Date Made Active in Reports: 01/10/2023

Number of Days to Update: 84

Source: EPA

Telephone: 202-564-4203 Last EDR Contact: 01/18/2023

Next Scheduled EDR Contact: 05/01/2023 Data Release Frequency: Annually

ROD: Records Of Decision

Record of Decision. ROD documents mandate a permanent remedy at an NPL (Superfund) site containing technical and health information to aid in the cleanup.

Date of Government Version: 01/25/2023 Date Data Arrived at EDR: 02/02/2023 Date Made Active in Reports: 02/28/2023

Number of Days to Update: 26

Source: EPA

Telephone: 703-416-0223 Last EDR Contact: 03/01/2023

Next Scheduled EDR Contact: 06/12/2023 Data Release Frequency: Annually

RMP: Risk Management Plans

When Congress passed the Clean Air Act Amendments of 1990, it required EPA to publish regulations and guidance for chemical accident prevention at facilities using extremely hazardous substances. The Risk Management Program Rule (RMP Rule) was written to implement Section 112(r) of these amendments. The rule, which built upon existing industry codes and standards, requires companies of all sizes that use certain flammable and toxic substances to develop a Risk Management Program, which includes a(n): Hazard assessment that details the potential effects of an accidental release, an accident history of the last five years, and an evaluation of worst-case and alternative accidental releases; Prevention program that includes safety precautions and maintenance, monitoring, and employee training measures; and Emergency response program that spells out emergency health care, employee training measures and procedures for informing the public and response agencies (e.g the fire department) should an accident occur.

Date of Government Version: 04/27/2022 Date Data Arrived at EDR: 05/04/2022 Date Made Active in Reports: 05/10/2022

Number of Days to Update: 6

Source: Environmental Protection Agency

Telephone: 202-564-8600 Last EDR Contact: 01/17/2023

Next Scheduled EDR Contact: 05/01/2023 Data Release Frequency: Varies

RAATS: RCRA Administrative Action Tracking System

RCRA Administration Action Tracking System. RAATS contains records based on enforcement actions issued under RCRA pertaining to major violators and includes administrative and civil actions brought by the EPA. For administration actions after September 30, 1995, data entry in the RAATS database was discontinued. EPA will retain a copy of the database for historical records. It was necessary to terminate RAATS because a decrease in agency resources made it impossible to continue to update the information contained in the database.

Date of Government Version: 04/17/1995 Date Data Arrived at EDR: 07/03/1995 Date Made Active in Reports: 08/07/1995

Number of Days to Update: 35

Source: EPA

Telephone: 202-564-4104 Last EDR Contact: 06/02/2008

Next Scheduled EDR Contact: 09/01/2008 Data Release Frequency: No Update Planned

PRP: Potentially Responsible Parties

A listing of verified Potentially Responsible Parties

Date of Government Version: 10/27/2022 Date Data Arrived at EDR: 11/01/2022 Date Made Active in Reports: 11/15/2022

Number of Days to Update: 14

Source: EPA

Telephone: 202-564-6023 Last EDR Contact: 03/01/2023

Next Scheduled EDR Contact: 05/15/2023 Data Release Frequency: Quarterly

PADS: PCB Activity Database System

PCB Activity Database. PADS Identifies generators, transporters, commercial storers and/or brokers and disposers of PCB's who are required to notify the EPA of such activities.

Date of Government Version: 01/20/2022 Date Data Arrived at EDR: 01/20/2022 Date Made Active in Reports: 03/25/2022

Number of Days to Update: 64

Source: EPA

Telephone: 202-566-0500 Last EDR Contact: 01/04/2023

Next Scheduled EDR Contact: 04/17/2023 Data Release Frequency: Annually

ICIS: Integrated Compliance Information System

The Integrated Compliance Information System (ICIS) supports the information needs of the national enforcement and compliance program as well as the unique needs of the National Pollutant Discharge Elimination System (NPDES) program.

Date of Government Version: 11/18/2016 Date Data Arrived at EDR: 11/23/2016 Date Made Active in Reports: 02/10/2017

Number of Days to Update: 79

Source: Environmental Protection Agency

Telephone: 202-564-2501 Last EDR Contact: 12/28/2022

Next Scheduled EDR Contact: 04/17/2023 Data Release Frequency: Quarterly

FTTS: FIFRA/ TSCA Tracking System - FIFRA (Federal Insecticide, Fungicide, & Rodenticide Act)/TSCA (Toxic Substances Control Act)

FTTS tracks administrative cases and pesticide enforcement actions and compliance activities related to FIFRA, TSCA and EPCRA (Emergency Planning and Community Right-to-Know Act). To maintain currency, EDR contacts the Agency on a quarterly basis.

Date of Government Version: 04/09/2009 Date Data Arrived at EDR: 04/16/2009

Date Made Active in Reports: 05/11/2009 Number of Days to Update: 25 Source: EPA/Office of Prevention, Pesticides and Toxic Substances

Telephone: 202-566-1667 Last EDR Contact: 08/18/2017

Next Scheduled EDR Contact: 12/04/2017 Data Release Frequency: No Update Planned

FTTS INSP: FIFRA/ TSCA Tracking System - FIFRA (Federal Insecticide, Fungicide, & Rodenticide Act)/TSCA (Toxic Substances Control Act) A listing of FIFRA/TSCA Tracking System (FTTS) inspections and enforcements.

Date of Government Version: 04/09/2009 Date Data Arrived at EDR: 04/16/2009 Date Made Active in Reports: 05/11/2009

Number of Days to Update: 25

Source: EPA

Telephone: 202-566-1667 Last EDR Contact: 08/18/2017

Next Scheduled EDR Contact: 12/04/2017 Data Release Frequency: No Update Planned

MLTS: Material Licensing Tracking System

MLTS is maintained by the Nuclear Regulatory Commission and contains a list of approximately 8,100 sites which possess or use radioactive materials and which are subject to NRC licensing requirements. To maintain currency, EDR contacts the Agency on a quarterly basis.

Date of Government Version: 10/26/2022 Date Data Arrived at EDR: 11/22/2022 Date Made Active in Reports: 12/05/2022

Number of Days to Update: 13

Source: Nuclear Regulatory Commission

Telephone: 301-415-7169 Last EDR Contact: 01/17/2023

Next Scheduled EDR Contact: 05/01/2023 Data Release Frequency: Quarterly

COAL ASH DOE: Steam-Electric Plant Operation Data
A listing of power plants that store ash in surface ponds.

Date of Government Version: 12/31/2020 Date Data Arrived at EDR: 11/30/2021 Date Made Active in Reports: 02/22/2022

Number of Days to Update: 84

Source: Department of Energy Telephone: 202-586-8719 Last EDR Contact: 03/03/2023

Next Scheduled EDR Contact: 06/12/2023 Data Release Frequency: Varies

COAL ASH EPA: Coal Combustion Residues Surface Impoundments List

A listing of coal combustion residues surface impoundments with high hazard potential ratings.

Date of Government Version: 01/12/2017 Date Data Arrived at EDR: 03/05/2019 Date Made Active in Reports: 11/11/2019

Number of Days to Update: 251

Source: Environmental Protection Agency

Telephone: N/A

Last EDR Contact: 02/27/2023

Next Scheduled EDR Contact: 06/12/2023 Data Release Frequency: Varies

PCB TRANSFORMER: PCB Transformer Registration Database

The database of PCB transformer registrations that includes all PCB registration submittals.

Date of Government Version: 09/13/2019 Date Data Arrived at EDR: 11/06/2019 Date Made Active in Reports: 02/10/2020

Number of Days to Update: 96

Source: Environmental Protection Agency

Telephone: 202-566-0517 Last EDR Contact: 02/03/2023

Next Scheduled EDR Contact: 05/15/2023

Data Release Frequency: Varies

**RADINFO: Radiation Information Database** 

The Radiation Information Database (RADINFO) contains information about facilities that are regulated by U.S. Environmental Protection Agency (EPA) regulations for radiation and radioactivity.

Date of Government Version: 07/01/2019 Date Data Arrived at EDR: 07/01/2019 Date Made Active in Reports: 09/23/2019

Number of Days to Update: 84

Source: Environmental Protection Agency

Telephone: 202-343-9775 Last EDR Contact: 12/20/2022

Next Scheduled EDR Contact: 04/10/2023 Data Release Frequency: Quarterly

HIST FTTS: FIFRA/TSCA Tracking System Administrative Case Listing

A complete administrative case listing from the FIFRA/TSCA Tracking System (FTTS) for all ten EPA regions. The information was obtained from the National Compliance Database (NCDB). NCDB supports the implementation of FIFRA (Federal Insecticide, Fungicide, and Rodenticide Act) and TSCA (Toxic Substances Control Act). Some EPA regions are now closing out records. Because of that, and the fact that some EPA regions are not providing EPA Headquarters with updated records, it was decided to create a HIST FTTS database. It included records that may not be included in the newer FTTS database updates. This database is no longer updated.

Date of Government Version: 10/19/2006 Date Data Arrived at EDR: 03/01/2007 Date Made Active in Reports: 04/10/2007

Number of Days to Update: 40

Source: Environmental Protection Agency

Telephone: 202-564-2501 Last EDR Contact: 12/17/2007

Next Scheduled EDR Contact: 03/17/2008

Data Release Frequency: No Update Planned

HIST FTTS INSP: FIFRA/TSCA Tracking System Inspection & Enforcement Case Listing

A complete inspection and enforcement case listing from the FIFRA/TSCA Tracking System (FTTS) for all ten EPA regions. The information was obtained from the National Compliance Database (NCDB). NCDB supports the implementation of FIFRA (Federal Insecticide, Fungicide, and Rodenticide Act) and TSCA (Toxic Substances Control Act). Some EPA regions are now closing out records. Because of that, and the fact that some EPA regions are not providing EPA Headquarters with updated records, it was decided to create a HIST FTTS database. It included records that may not be included in the newer FTTS database updates. This database is no longer updated.

Date of Government Version: 10/19/2006 Date Data Arrived at EDR: 03/01/2007 Date Made Active in Reports: 04/10/2007

Number of Days to Update: 40

Source: Environmental Protection Agency

Telephone: 202-564-2501 Last EDR Contact: 12/17/2008

Next Scheduled EDR Contact: 03/17/2008 Data Release Frequency: No Update Planned

DOT OPS: Incident and Accident Data

Department of Transporation, Office of Pipeline Safety Incident and Accident data.

Date of Government Version: 01/02/2020 Date Data Arrived at EDR: 01/28/2020 Date Made Active in Reports: 04/17/2020

Number of Days to Update: 80

Source: Department of Transporation, Office of Pipeline Safety

Telephone: 202-366-4595 Last EDR Contact: 01/24/2023

Next Scheduled EDR Contact: 05/08/2023 Data Release Frequency: Quarterly

CONSENT: Superfund (CERCLA) Consent Decrees

Major legal settlements that establish responsibility and standards for cleanup at NPL (Superfund) sites. Released periodically by United States District Courts after settlement by parties to litigation matters.

Date of Government Version: 09/30/2022 Date Data Arrived at EDR: 10/21/2022 Date Made Active in Reports: 01/10/2023

Number of Days to Update: 81

Source: Department of Justice, Consent Decree Library

Telephone: Varies

Last EDR Contact: 01/03/2023

Next Scheduled EDR Contact: 04/17/2023

Data Release Frequency: Varies

**BRS: Biennial Reporting System** 

The Biennial Reporting System is a national system administered by the EPA that collects data on the generation and management of hazardous waste. BRS captures detailed data from two groups: Large Quantity Generators (LQG) and Treatment, Storage, and Disposal Facilities.

Date of Government Version: 12/31/2019 Date Data Arrived at EDR: 03/02/2022 Date Made Active in Reports: 03/25/2022

Number of Days to Update: 23

Source: EPA/NTIS Telephone: 800-424-9346 Last EDR Contact: 03/09/2023

Next Scheduled EDR Contact: 04/03/2023 Data Release Frequency: Biennially

INDIAN RESERV: Indian Reservations

This map layer portrays Indian administered lands of the United States that have any area equal to or greater than 640 acres.

Date of Government Version: 12/31/2014 Date Data Arrived at EDR: 07/14/2015 Date Made Active in Reports: 01/10/2017

Number of Days to Update: 546

Source: USGS

Telephone: 202-208-3710 Last EDR Contact: 01/06/2023

Next Scheduled EDR Contact: 04/17/2023 Data Release Frequency: Semi-Annually

FUSRAP: Formerly Utilized Sites Remedial Action Program

DOE established the Formerly Utilized Sites Remedial Action Program (FUSRAP) in 1974 to remediate sites where radioactive contamination remained from Manhattan Project and early U.S. Atomic Energy Commission (AEC) operations.

Date of Government Version: 07/26/2021 Date Data Arrived at EDR: 07/27/2021 Date Made Active in Reports: 10/22/2021

Number of Days to Update: 87

Source: Department of Energy Telephone: 202-586-3559 Last EDR Contact: 01/30/2023

Next Scheduled EDR Contact: 05/15/2023

Data Release Frequency: Varies

UMTRA: Uranium Mill Tailings Sites

Uranium ore was mined by private companies for federal government use in national defense programs. When the mills shut down, large piles of the sand-like material (mill tailings) remain after uranium has been extracted from the ore. Levels of human exposure to radioactive materials from the piles are low; however, in some cases tailings were used as construction materials before the potential health hazards of the tailings were recognized.

Date of Government Version: 08/30/2019 Date Data Arrived at EDR: 11/15/2019 Date Made Active in Reports: 01/28/2020

Number of Days to Update: 74

Source: Department of Energy Telephone: 505-845-0011 Last EDR Contact: 02/13/2023

Next Scheduled EDR Contact: 05/29/2023 Data Release Frequency: Varies

LEAD SMELTER 1: Lead Smelter Sites

A listing of former lead smelter site locations.

Date of Government Version: 01/25/2023 Date Data Arrived at EDR: 02/02/2023 Date Made Active in Reports: 02/28/2023

Number of Days to Update: 26

Source: Environmental Protection Agency

Telephone: 703-603-8787 Last EDR Contact: 03/01/2023

Next Scheduled EDR Contact: 04/10/2023 Data Release Frequency: Varies

LEAD SMELTER 2: Lead Smelter Sites

A list of several hundred sites in the U.S. where secondary lead smelting was done from 1931and 1964. These sites

may pose a threat to public health through ingestion or inhalation of contaminated soil or dust

Date of Government Version: 04/05/2001 Date Data Arrived at EDR: 10/27/2010 Date Made Active in Reports: 12/02/2010

Number of Days to Update: 36

Source: American Journal of Public Health

Telephone: 703-305-6451 Last EDR Contact: 12/02/2009 Next Scheduled EDR Contact: N/A

Data Release Frequency: No Update Planned

US AIRS (AFS): Aerometric Information Retrieval System Facility Subsystem (AFS)

The database is a sub-system of Aerometric Information Retrieval System (AIRS). AFS contains compliance data on air pollution point sources regulated by the U.S. EPA and/or state and local air regulatory agencies. This information comes from source reports by various stationary sources of air pollution, such as electric power plants, steel mills, factories, and universities, and provides information about the air pollutants they produce. Action, air program, air program pollutant, and general level plant data. It is used to track emissions and compliance data from industrial plants.

Date of Government Version: 10/12/2016 Date Data Arrived at EDR: 10/26/2016 Date Made Active in Reports: 02/03/2017

Number of Days to Update: 100

Source: EPA

Telephone: 202-564-2496 Last EDR Contact: 09/26/2017

Next Scheduled EDR Contact: 01/08/2018 Data Release Frequency: Annually

US AIRS MINOR: Air Facility System Data A listing of minor source facilities.

Date of Government Version: 10/12/2016 Date Data Arrived at EDR: 10/26/2016 Date Made Active in Reports: 02/03/2017

Number of Days to Update: 100

Source: EPA

Telephone: 202-564-2496 Last EDR Contact: 09/26/2017

Next Scheduled EDR Contact: 01/08/2018 Data Release Frequency: Annually

MINES VIOLATIONS: MSHA Violation Assessment Data

Mines violation and assessment information. Department of Labor, Mine Safety & Health Administration.

Date of Government Version: 11/29/2022 Date Data Arrived at EDR: 11/30/2022 Date Made Active in Reports: 12/22/2022

Number of Days to Update: 22

Source: DOL, Mine Safety & Health Admi

Telephone: 202-693-9424 Last EDR Contact: 02/23/2023

Next Scheduled EDR Contact: 06/12/2023 Data Release Frequency: Quarterly

US MINES: Mines Master Index File

Contains all mine identification numbers issued for mines active or opened since 1971. The data also includes violation information.

Date of Government Version: 11/07/2022 Date Data Arrived at EDR: 11/17/2022 Date Made Active in Reports: 02/10/2023

Number of Days to Update: 85

Source: Department of Labor, Mine Safety and Health Administration

Telephone: 303-231-5959 Last EDR Contact: 02/22/2023

Next Scheduled EDR Contact: 06/05/2023 Data Release Frequency: Semi-Annually

#### US MINES 2: Ferrous and Nonferrous Metal Mines Database Listing

This map layer includes ferrous (ferrous metal mines are facilities that extract ferrous metals, such as iron ore or molybdenum) and nonferrous (Nonferrous metal mines are facilities that extract nonferrous metals, such as gold, silver, copper, zinc, and lead) metal mines in the United States.

Date of Government Version: 05/06/2020 Date Data Arrived at EDR: 05/27/2020 Date Made Active in Reports: 08/13/2020

Number of Days to Update: 78

Source: USGS

Telephone: 703-648-7709 Last EDR Contact: 02/24/2023

Next Scheduled EDR Contact: 06/05/2023 Data Release Frequency: Varies

#### US MINES 3: Active Mines & Mineral Plants Database Listing

Active Mines and Mineral Processing Plant operations for commodities monitored by the Minerals Information Team of the USGS.

Date of Government Version: 04/14/2011 Date Data Arrived at EDR: 06/08/2011 Date Made Active in Reports: 09/13/2011

Number of Days to Update: 97

Source: USGS

Telephone: 703-648-7709 Last EDR Contact: 02/24/2023

Next Scheduled EDR Contact: 06/05/2023

Data Release Frequency: Varies

#### ABANDONED MINES: Abandoned Mines

An inventory of land and water impacted by past mining (primarily coal mining) is maintained by OSMRE to provide information needed to implement the Surface Mining Control and Reclamation Act of 1977 (SMCRA). The inventory contains information on the location, type, and extent of AML impacts, as well as, information on the cost associated with the reclamation of those problems. The inventory is based upon field surveys by State, Tribal, and OSMRE program officials. It is dynamic to the extent that it is modified as new problems are identified and existing problems are reclaimed.

Date of Government Version: 12/20/2022 Date Data Arrived at EDR: 12/20/2022 Date Made Active in Reports: 03/10/2023

Number of Days to Update: 80

Source: Department of Interior Telephone: 202-208-2609 Last EDR Contact: 03/01/2023

Next Scheduled EDR Contact: 06/19/2023 Data Release Frequency: Quarterly

### FINDS: Facility Index System/Facility Registry System

Facility Index System. FINDS contains both facility information and 'pointers' to other sources that contain more detail. EDR includes the following FINDS databases in this report: PCS (Permit Compliance System), AIRS (Aerometric Information Retrieval System), DOCKET (Enforcement Docket used to manage and track information on civil judicial enforcement cases for all environmental statutes), FURS (Federal Underground Injection Control), C-DOCKET (Criminal Docket System used to track criminal enforcement actions for all environmental statutes), FFIS (Federal Facilities Information System), STATE (State Environmental Laws and Statutes), and PADS (PCB Activity Data System).

Date of Government Version: 08/03/2022 Date Data Arrived at EDR: 08/25/2022 Date Made Active in Reports: 10/24/2022

Number of Days to Update: 60

Source: EPA

Telephone: (312) 353-2000 Last EDR Contact: 02/28/2023

Next Scheduled EDR Contact: 06/12/2023 Data Release Frequency: Quarterly

UXO: Unexploded Ordnance Sites

A listing of unexploded ordnance site locations

Date of Government Version: 11/09/2021 Date Data Arrived at EDR: 10/20/2022 Date Made Active in Reports: 01/10/2023

Number of Days to Update: 82

Source: Department of Defense Telephone: 703-704-1564 Last EDR Contact: 01/09/2023

Next Scheduled EDR Contact: 04/24/2023

Data Release Frequency: Varies

DOCKET HWC: Hazardous Waste Compliance Docket Listing

A complete list of the Federal Agency Hazardous Waste Compliance Docket Facilities.

Date of Government Version: 05/06/2021 Date Data Arrived at EDR: 05/21/2021 Date Made Active in Reports: 08/11/2021

Number of Days to Update: 82

Source: Environmental Protection Agency

Telephone: 202-564-0527 Last EDR Contact: 02/24/2023

Next Scheduled EDR Contact: 06/05/2023 Data Release Frequency: Varies

ECHO: Enforcement & Compliance History Information

ECHO provides integrated compliance and enforcement information for about 800,000 regulated facilities nationwide.

Date of Government Version: 09/25/2022 Date Data Arrived at EDR: 09/30/2022 Date Made Active in Reports: 12/22/2022

Number of Days to Update: 83

Source: Environmental Protection Agency

Telephone: 202-564-2280 Last EDR Contact: 01/04/2023

Next Scheduled EDR Contact: 04/17/2023 Data Release Frequency: Quarterly

FUELS PROGRAM: EPA Fuels Program Registered Listing

This listing includes facilities that are registered under the Part 80 (Code of Federal Regulations) EPA Fuels

Programs. All companies now are required to submit new and updated registrations.

Date of Government Version: 11/10/2022 Date Data Arrived at EDR: 11/10/2022 Date Made Active in Reports: 02/09/2023

Number of Days to Update: 91

Source: EPA

Telephone: 800-385-6164 Last EDR Contact: 02/14/2023

Next Scheduled EDR Contact: 05/29/2023 Data Release Frequency: Quarterly

PFAS NPL: Superfund Sites with PFAS Detections Information

EPA's Office of Land and Emergency Management and EPA Regional Offices maintain data describing what is known about site investigations, contamination, and remedial actions under the Comprehensive Environmental Response, Compensation, and Liability Act (CERCLA) where PFAS is present in the environment.

Date of Government Version: 02/23/2022 Date Data Arrived at EDR: 07/08/2022 Date Made Active in Reports: 11/08/2022

Number of Days to Update: 123

Source: Environmental Protection Agency

Telephone: 703-603-8895 Last EDR Contact: 01/10/2023

Next Scheduled EDR Contact: 04/17/2023 Data Release Frequency: Varies

PFAS FEDERAL SITES: Federal Sites PFAS Information

Several federal entities, such as the federal Superfund program, Department of Defense, National Aeronautics and Space Administration, Department of Transportation, and Department of Energy provided information for sites with known or suspected detections at federal facilities.

Date of Government Version: 02/23/2022 Date Data Arrived at EDR: 03/31/2022 Date Made Active in Reports: 11/08/2022

Number of Days to Update: 222

Source: Environmental Protection Agency

Telephone: 202-272-0167 Last EDR Contact: 01/05/2023

Next Scheduled EDR Contact: 04/17/2023 Data Release Frequency: Varies

PFAS TSCA: PFAS Manufacture and Imports Information

EPA issued the Chemical Data Reporting (CDR) Rule under the Toxic Substances Control Act (TSCA) and requires chemical manufacturers and facilities that manufacture or import chemical substances to report data to EPA. EPA publishes non-confidential business information (non-CBI) and includes descriptive information about each site, corporate parent, production volume, other manufacturing information, and processing and use information.

Date of Government Version: 01/03/2022 Date Data Arrived at EDR: 03/31/2022 Date Made Active in Reports: 11/08/2022

Number of Days to Update: 222

Source: Environmental Protection Agency

Telephone: 202-272-0167 Last EDR Contact: 01/05/2023

Next Scheduled EDR Contact: 04/17/2023

Data Release Frequency: Varies

#### PFAS RCRA MANIFEST: PFAS Transfers Identified In the RCRA Database Listing

To work around the lack of PFAS waste codes in the RCRA database, EPA developed the PFAS Transfers dataset by mining e-Manifest records containing at least one of these common PFAS keywords: PFAS, PFOA, PFOS, PERFL, AFFF, GENX, GEN-X (plus the VT waste codes). These keywords were searched for in the following text fields: Manifest handling instructions (MANIFEST HANDLING INSTR), Non-hazardous waste description (NON HAZ WASTE DESCRIPTION), DOT printed information (DOT\_PRINTED\_INFORMATION), Waste line handling instructions (WASTE\_LINE\_HANDLING\_INSTR), Waste residue comments (WASTE\_RESIDUE\_COMMENTS).

Date of Government Version: 01/03/2022 Date Data Arrived at EDR: 03/31/2022 Date Made Active in Reports: 11/08/2022

Number of Days to Update: 222

Source: Environmental Protection Agency

Telephone: 202-272-0167 Last EDR Contact: 01/05/2023

Next Scheduled EDR Contact: 04/17/2023 Data Release Frequency: Varies

### PFAS ATSDR: PFAS Contamination Site Location Listing

PFAS contamination site locations from the Department of Health & Human Services, Center for Disease Control & Prevention. ATSDR is involved at a number of PFAS-related sites, either directly or through assisting state and federal partners. As of now, most sites are related to drinking water contamination connected with PFAS production facilities or fire training areas where aqueous film-forming firefighting foam (AFFF) was regularly used.

Date of Government Version: 06/24/2020 Date Data Arrived at EDR: 03/17/2021 Date Made Active in Reports: 11/08/2022

Number of Days to Update: 601

Source: Department of Health & Human Services

Telephone: 202-741-5770 Last EDR Contact: 01/23/2023

Next Scheduled EDR Contact: 05/08/2023 Data Release Frequency: Varies

#### PFAS WQP: Ambient Environmental Sampling for PFAS

The Water Quality Portal (WQP) is a part of a modernized repository storing ambient sampling data for all environmental media and tissue samples. A wide range of federal, state, tribal and local governments, academic and non-governmental organizations and individuals submit project details and sampling results to this public repository. The information is commonly used for research and assessments of environmental quality.

Date of Government Version: 01/03/2022 Date Data Arrived at EDR: 03/31/2022 Date Made Active in Reports: 11/08/2022

Number of Days to Update: 222

Source: Environmental Protection Agency

Telephone: 202-272-0167 Last EDR Contact: 01/05/2023

Next Scheduled EDR Contact: 04/17/2023 Data Release Frequency: Varies

#### PFAS NPDES: Clean Water Act Discharge Monitoring Information

Any discharger of pollutants to waters of the United States from a point source must have a National Pollutant Discharge Elimination System (NPDES) permit. The process for obtaining limits involves the regulated entity (permittee) disclosing releases in a NPDES permit application and the permitting authority (typically the state but sometimes EPA) deciding whether to require monitoring or monitoring with limits.

Date of Government Version: 01/03/2022 Date Data Arrived at EDR: 03/31/2022 Date Made Active in Reports: 11/08/2022

Number of Days to Update: 222

Source: Environmental Protection Agency

Telephone: 202-272-0167 Last EDR Contact: 01/05/2023

Next Scheduled EDR Contact: 04/17/2023 Data Release Frequency: Varies

#### PFAS ECHO: Facilities in Industries that May Be Handling PFAS Listing

Regulators and the public have expressed interest in knowing which regulated entities may be using PFAS. EPA has developed a dataset from various sources that show which industries may be handling PFAS. Approximately 120,000 facilities subject to federal environmental programs have operated or currently operate in industry sectors with processes that may involve handling and/or release of PFAS.

Date of Government Version: 01/03/2022 Date Data Arrived at EDR: 03/31/2022 Date Made Active in Reports: 11/08/2022

Number of Days to Update: 222

Source: Environmental Protection Agency

Telephone: 202-272-0167 Last EDR Contact: 01/05/2023

Next Scheduled EDR Contact: 04/17/2023 Data Release Frequency: Varies

#### PFAS ECHO FIRE TRAINING: Facilities in Industries that May Be Handling PFAS Listing

A list of fire training sites was added to the Industry Sectors dataset using a keyword search on the permitted facilitys name to identify sites where fire-fighting foam may have been used in training exercises. Additionally, you may view an example spreadsheet of the subset of fire training facility data, as well as the keywords used in selecting or deselecting a facility for the subset. as well as the keywords used in selecting or deselecting a facility for the subset. These keywords were tested to maximize accuracy in selecting facilities that may use fire-fighting foam in training exercises, however, due to the lack of a required reporting field in the data systems for designating fire training sites, this methodology may not identify all fire training sites or may potentially misidentify them.

Date of Government Version: 08/22/2018
Date Data Arrived at EDR: 03/31/2022
Date Made Active in Reports: 11/08/2022

Number of Days to Update: 222

Source: Environmental Protection Agency Telephone: 202-272-0167 Last EDR Contact: 01/05/2023

Next Scheduled EDR Contact: 04/17/2023 Data Release Frequency: Varies

#### PFAS PART 139 AIRPORT: All Certified Part 139 Airports PFAS Information Listing

Since July 1, 2006, all certified part 139 airports are required to have fire-fighting foam onsite that meet military specifications (MIL-F-24385) (14 CFR 139.317). To date, these military specification fire-fighting foams are fluorinated and have been historically used for training and extinguishing. The 2018 FAA Reauthorization Act has a provision stating that no later than October 2021, FAA shall not require the use of fluorinated AFFF. This provision does not prohibit the use of fluorinated AFFF at Part 139 civilian airports; it only prohibits FAA from mandating its use. The Federal Aviation Administration?s document AC 150/5210-6D - Aircraft Fire Extinguishing Agents provides guidance on Aircraft Fire Extinguishing Agents, which includes Aqueous Film Forming Foam (AFFF).

Date of Government Version: 08/22/2018
Date Data Arrived at EDR: 10/26/2022
Date Made Active in Reports: 11/08/2022

Number of Days to Update: 13

Source: Environmental Protection Agency

Telephone: 202-272-0167 Last EDR Contact: 01/05/2023

Next Scheduled EDR Contact: 04/17/2023 Data Release Frequency: Varies

#### AQUEOUS FOAM NRC: Aqueous Foam Related Incidents Listing

The National Response Center (NRC) serves as an emergency call center that fields initial reports for pollution and railroad incidents and forwards that information to appropriate federal/state agencies for response. The spreadsheets posted to the NRC website contain initial incident data that has not been validated or investigated by a federal/state response agency. Response center calls from 1990 to the most recent complete calendar year where there was indication of Aqueous Film Forming Foam (AFFF) usage are included in this dataset. NRC calls may reference AFFF usage in the ?Material Involved? or ?Incident Description? fields.

Date of Government Version: 02/23/2022 Date Data Arrived at EDR: 03/31/2022 Date Made Active in Reports: 11/08/2022

Number of Days to Update: 222

Source: Environmental Protection Agency Telephone: 202-272-0167

Last EDR Contact: 01/05/2023

Next Scheduled EDR Contact: 04/17/2023 Data Release Frequency: Varies

### PFAS: PFAS Contaminated Sites Listing

PFAS have been widely used in numerous industrial and residential applications since the 1950a??s. Their stability and unique chemical properties produce waterproof, stain resistant, and nonstick qualities in products. They are found in some firefighting foams and a wide range of consumer products such as carpet treatments, non-stick cookware, water-resistant fabrics, food packaging materials, and personal care products.

Date of Government Version: 08/25/2022 Date Data Arrived at EDR: 11/07/2022 Date Made Active in Reports: 01/24/2023

Number of Days to Update: 78

Source: Department of Environment, Great Lakes & Energy

Telephone: 517-284-9278 Last EDR Contact: 02/07/2023

Next Scheduled EDR Contact: 05/22/2023 Data Release Frequency: Varies

AIRS: Permit and Emissions Inventory Data Permit and emissions inventory data.

Date of Government Version: 12/07/2022 Date Data Arrived at EDR: 12/12/2022 Date Made Active in Reports: 03/03/2023

Number of Days to Update: 81

Source: Department of Environment, Great Lakes, and Energy

Telephone: 517-373-7074 Last EDR Contact: 03/09/2023

Next Scheduled EDR Contact: 06/26/2023 Data Release Frequency: Annually

ASBESTOS: Asbestos Notification Listing Asbestos

Date of Government Version: 01/31/2023 Date Data Arrived at EDR: 02/09/2023 Date Made Active in Reports: 03/02/2023

Number of Days to Update: 21

Source: Department of Licensing & Regulatory Affairs

Telephone: 517-284-7699 Last EDR Contact: 02/01/2023

Next Scheduled EDR Contact: 04/17/2023 Data Release Frequency: Quarterly

BEA: Baseline Environmental Assessment Database

A BEA is a document that new or prospective property owners/operations disclose to the DEQ identifying the property as a facility pursuant to Part 201 and Part 213. The Inventory of BEA Facilities overlaps in part with the Part 201 Projects facilities and Part 213 facilities. There may be more than one BEA for each facility.

Date of Government Version: 11/09/2022 Date Data Arrived at EDR: 11/09/2022 Date Made Active in Reports: 01/24/2023

Number of Days to Update: 76

Source: Department of Environment, Great Lakes, and Energy

Telephone: 517-373-9541 Last EDR Contact: 02/03/2023

Next Scheduled EDR Contact: 05/22/2023 Data Release Frequency: No Update Planned

COAL ASH: Coal Ash Disposal Sites

Coal fired power plants in Southeast Michigan that have coal ash handling on site.

Date of Government Version: 04/01/2021 Date Data Arrived at EDR: 04/06/2021 Date Made Active in Reports: 06/24/2021

Number of Days to Update: 79

Source: Department of Environment, Great Lakes, and Energy

Telephone: 586-753-3754 Last EDR Contact: 12/20/2022

Next Scheduled EDR Contact: 04/10/2023

Data Release Frequency: Varies

DRYCLEANERS: Drycleaning Establishments
A listing of drycleaning facilities in Michigan.

Date of Government Version: 07/11/2022 Date Data Arrived at EDR: 07/14/2022 Date Made Active in Reports: 09/22/2022

Number of Days to Update: 70

Source: Department of Environment, Great Lakes, and Energy

Telephone: 517-335-4586 Last EDR Contact: 01/13/2023

Next Scheduled EDR Contact: 04/24/2023 Data Release Frequency: Quarterly

Financial Assurance 1: Financial Assurance Information Listing

Financial assurance information.

Date of Government Version: 09/29/2022 Date Data Arrived at EDR: 09/30/2022 Date Made Active in Reports: 12/13/2022

Number of Days to Update: 74

Source: Department of Environment, Great Lakes, and Energy

Telephone: 517-335-6610 Last EDR Contact: 12/20/2022

Next Scheduled EDR Contact: 04/10/2023 Data Release Frequency: Semi-Annually

Financial Assurance 2: Financial Assurance Information Listing

A listing of financial assurance information for solid waste facilities. Financial assurance is intended to ensure that resources are available to pay for the cost of closure, post-closure care, and corrective measures if the owner or operator of a regulated facility is unable or unwilling to pay.

Date of Government Version: 12/06/2022 Date Data Arrived at EDR: 12/09/2022 Date Made Active in Reports: 03/02/2023

Number of Days to Update: 83

Source: Department of Environment, Great Lakes, and Energy

Telephone: 517-335-4034 Last EDR Contact: 12/05/2022

Next Scheduled EDR Contact: 04/03/2023 Data Release Frequency: Varies

FINANCIAL ASSURANCE 3: Financial Assurance Information Listing

Financial assurance information for underground storage tank facilities.

Date of Government Version: 09/22/2022 Date Data Arrived at EDR: 10/12/2022 Date Made Active in Reports: 12/29/2022

Number of Days to Update: 78

Source: Department of Licensing & Regulatory Affairs

Telephone: 517-335-7279 Last EDR Contact: 01/06/2023

Next Scheduled EDR Contact: 04/10/2023 Data Release Frequency: Varies

LEAD CERT: Lead Safe Housing Registry

A listing of Michigan properties included in the Lead Safe Housing Registry.

Date of Government Version: 03/25/2020 Date Data Arrived at EDR: 03/25/2020 Date Made Active in Reports: 06/15/2020

Number of Days to Update: 82

Source: Department of Community Health

Telephone: 517-335-9699 Last EDR Contact: 02/23/2023

Next Scheduled EDR Contact: 06/12/2023 Data Release Frequency: Quarterly

NPDES: List of Active NPDES Permits

General information regarding NPDES (National Pollutant Discharge Elimination System) permits and NPDES Storm

Water permits.

Date of Government Version: 07/05/2022 Date Data Arrived at EDR: 09/27/2022 Date Made Active in Reports: 12/13/2022

Number of Days to Update: 77

Source: Department of Environment, Great Lakes, and Energy

Telephone: 517-241-1300 Last EDR Contact: 12/29/2022

Next Scheduled EDR Contact: 04/10/2023

Data Release Frequency: Varies

UIC: Underground Injection Wells Database

A listing of underground injection well locations. The UIC Program is responsible for regulating the construction, operation, permitting, and closure of injection wells that place fluids underground for storage or disposal.

Date of Government Version: 10/14/2022 Date Data Arrived at EDR: 10/19/2022 Date Made Active in Reports: 01/04/2023

Number of Days to Update: 77

Source: Department of Environment, Great Lakes, and Energy

Telephone: 517-241-1515 Last EDR Contact: 01/17/2023

Next Scheduled EDR Contact: 05/01/2023 Data Release Frequency: Quarterly

WDS: Waste Data System

The Waste Data System (WDS) tracks activities at facilities regulated by the Solid Waste, Scrap Tire, Hazardous Waste, and Liquid Industrial Waste programs.

Date of Government Version: 08/11/2022 Date Data Arrived at EDR: 08/11/2022 Date Made Active in Reports: 10/31/2022

Number of Days to Update: 81

Source: Department of Environment, Great Lakes, and Energy

Telephone: 517-284-6562 Last EDR Contact: 02/10/2023

Next Scheduled EDR Contact: 05/29/2023 Data Release Frequency: Varies

MINES MRDS: Mineral Resources Data System

Mineral Resources Data System

Date of Government Version: 08/23/2022 Date Data Arrived at EDR: 11/22/2022 Date Made Active in Reports: 02/28/2023

Number of Days to Update: 98

Source: USGS

Telephone: 703-648-6533 Last EDR Contact: 02/24/2023

Next Scheduled EDR Contact: 06/05/2023 Data Release Frequency: Varies

PCS INACTIVE: Listing of Inactive PCS Permits

An inactive permit is a facility that has shut down or is no longer discharging.

Date of Government Version: 11/05/2014 Date Data Arrived at EDR: 01/06/2015 Date Made Active in Reports: 05/06/2015

Number of Days to Update: 120

Source: EPA

Telephone: 202-564-2496 Last EDR Contact: 12/28/2022

Next Scheduled EDR Contact: 04/17/2023 Data Release Frequency: Semi-Annually

PCS: Permit Compliance System

PCS is a computerized management information system that contains data on National Pollutant Discharge Elimination System (NPDES) permit holding facilities. PCS tracks the permit, compliance, and enforcement status of NPDES facilities.

Date of Government Version: 07/14/2011 Date Data Arrived at EDR: 08/05/2011 Date Made Active in Reports: 09/29/2011

Number of Days to Update: 55

Source: EPA, Office of Water Telephone: 202-564-2496 Last EDR Contact: 12/28/2022

Next Scheduled EDR Contact: 04/17/2023 Data Release Frequency: Semi-Annually

PCS ENF: Enforcement data

No description is available for this data

Date of Government Version: 12/31/2014 Date Data Arrived at EDR: 02/05/2015 Date Made Active in Reports: 03/06/2015

Number of Days to Update: 29

Source: EPA

Telephone: 202-564-2497 Last EDR Contact: 12/28/2022

Next Scheduled EDR Contact: 04/17/2023

Data Release Frequency: Varies

#### **EDR HIGH RISK HISTORICAL RECORDS**

#### **EDR Exclusive Records**

EDR MGP: EDR Proprietary Manufactured Gas Plants

The EDR Proprietary Manufactured Gas Plant Database includes records of coal gas plants (manufactured gas plants) compiled by EDR's researchers. Manufactured gas sites were used in the United States from the 1800's to 1950's to produce a gas that could be distributed and used as fuel. These plants used whale oil, rosin, coal, or a mixture of coal, oil, and water that also produced a significant amount of waste. Many of the byproducts of the gas production, such as coal tar (oily waste containing volatile and non-volatile chemicals), sludges, oils and other compounds are potentially hazardous to human health and the environment. The byproduct from this process was frequently disposed of directly at the plant site and can remain or spread slowly, serving as a continuous source of soil and groundwater contamination.

Date of Government Version: N/A Date Data Arrived at EDR: N/A Date Made Active in Reports: N/A

Number of Days to Update: N/A

Source: EDR, Inc. Telephone: N/A Last EDR Contact: N/A

Next Scheduled EDR Contact: N/A

Data Release Frequency: No Update Planned

EDR Hist Auto: EDR Exclusive Historical Auto Stations

EDR has searched selected national collections of business directories and has collected listings of potential gas station/filling station/service station sites that were available to EDR researchers. EDR's review was limited to those categories of sources that might, in EDR's opinion, include gas station/filling station/service station establishments. The categories reviewed included, but were not limited to gas, gas station, gasoline station, filling station, auto, automobile repair, auto service station, service station, etc. This database falls within a category of information EDR classifies as "High Risk Historical Records", or HRHR. EDR's HRHR effort presents unique and sometimes proprietary data about past sites and operations that typically create environmental concerns, but may not show up in current government records searches.

Date of Government Version: N/A Date Data Arrived at EDR: N/A Date Made Active in Reports: N/A

Number of Days to Update: N/A

Source: EDR, Inc. Telephone: N/A Last EDR Contact: N/A

Next Scheduled EDR Contact: N/A Data Release Frequency: Varies

#### EDR Hist Cleaner: EDR Exclusive Historical Cleaners

EDR has searched selected national collections of business directories and has collected listings of potential dry cleaner sites that were available to EDR researchers. EDR's review was limited to those categories of sources that might, in EDR's opinion, include dry cleaning establishments. The categories reviewed included, but were not limited to dry cleaners, cleaners, laundry, laundromat, cleaning/laundry, wash & dry etc. This database falls within a category of information EDR classifies as "High Risk Historical Records", or HRHR. EDR's HRHR effort presents unique and sometimes proprietary data about past sites and operations that typically create environmental concerns, but may not show up in current government records searches.

Date of Government Version: N/A Source: EDR, Inc.
Date Data Arrived at EDR: N/A Telephone: N/A
Date Made Active in Reports: N/A Last EDR Contact: N/A

Number of Days to Update: N/A Next Scheduled EDR Contact: N/A Data Release Frequency: Varies

#### **EDR RECOVERED GOVERNMENT ARCHIVES**

#### Exclusive Recovered Govt. Archives

#### RGA PART 201: Recovered Government Archive State Hazardous Waste Facilities List

The EDR Recovered Government Archive State Hazardous Waste database provides a list of SHWS incidents derived from historical databases and includes many records that no longer appear in current government lists. Compiled from Records formerly available from the Department of Environmental Quality in Michigan.

Date of Government Version: N/A
Date Data Arrived at EDR: 07/01/2013
Date Made Active in Reports: 12/24/2013
Number of Days to Update: 176

Telephone: N/A Last EDR Contact: 06/01/2012 Next Scheduled EDR Contact: N/A Data Release Frequency: Varies

#### RGA LF: Recovered Government Archive Solid Waste Facilities List

The EDR Recovered Government Archive Landfill database provides a list of landfills derived from historical databases and includes many records that no longer appear in current government lists. Compiled from Records formerly available from the Department of Environmental Quality in Michigan.

Date of Government Version: N/A Date Data Arrived at EDR: 07/01/2013 Date Made Active in Reports: 01/13/2014 Number of Days to Update: 196

Telephone: N/A Last EDR Contact: 06/01/2012 Next Scheduled EDR Contact: N/A Data Release Frequency: Varies

### RGA LUST: Recovered Government Archive Leaking Underground Storage Tank

The EDR Recovered Government Archive Leaking Underground Storage Tank database provides a list of LUST incidents derived from historical databases and includes many records that no longer appear in current government lists. Compiled from Records formerly available from the Department of Environmental Quality in Michigan.

Date of Government Version: N/A Date Data Arrived at EDR: 07/01/2013 Date Made Active in Reports: 12/24/2013 Number of Days to Update: 176

Source: Department of Environment, Great Lakes, and Energy Telephone: N/A

Source: Department of Environment, Great Lakes, and Energy

Source: Department of Environment, Great Lakes, and Energy

Last EDR Contact: 06/01/2012 Next Scheduled EDR Contact: N/A Data Release Frequency: Varies

### OTHER DATABASE(S)

Depending on the geographic area covered by this report, the data provided in these specialty databases may or may not be complete. For example, the existence of wetlands information data in a specific report does not mean that all wetlands in the area covered by the report are included. Moreover, the absence of any reported wetlands information does not necessarily mean that wetlands do not exist in the area covered by the report.

CT MANIFEST: Hazardous Waste Manifest Data

Facility and manifest data. Manifest is a document that lists and tracks hazardous waste from the generator through transporters to a tsd facility.

Date of Government Version: 11/16/2022

Date Data Arrived at EDR: 11/16/2022 Date Made Active in Reports: 02/06/2023

Number of Days to Update: 82

Source: Department of Energy & Environmental Protection

Telephone: 860-424-3375 Last EDR Contact: 02/10/2023

Next Scheduled EDR Contact: 05/22/2023 Data Release Frequency: No Update Planned

NJ MANIFEST: Manifest Information

Hazardous waste manifest information.

Date of Government Version: 12/31/2018 Date Data Arrived at EDR: 04/10/2019 Date Made Active in Reports: 05/16/2019

Number of Days to Update: 36

Source: Department of Environmental Protection

Telephone: N/A

Last EDR Contact: 12/28/2022

Next Scheduled EDR Contact: 04/17/2023 Data Release Frequency: Annually

NY MANIFEST: Facility and Manifest Data

Manifest is a document that lists and tracks hazardous waste from the generator through transporters to a TSD

facility.

Date of Government Version: 01/01/2019 Date Data Arrived at EDR: 10/29/2021 Date Made Active in Reports: 01/19/2022

Number of Days to Update: 82

Source: Department of Environmental Conservation

Telephone: 518-402-8651 Last EDR Contact: 01/27/2023

Next Scheduled EDR Contact: 05/08/2023 Data Release Frequency: Quarterly

PA MANIFEST: Manifest Information

Hazardous waste manifest information.

Date of Government Version: 06/30/2018 Date Data Arrived at EDR: 07/19/2019 Date Made Active in Reports: 09/10/2019

Number of Days to Update: 53

Source: Department of Environmental Protection

Telephone: 717-783-8990 Last EDR Contact: 01/06/2023

Next Scheduled EDR Contact: 04/24/2023 Data Release Frequency: Annually

RI MANIFEST: Manifest information

Hazardous waste manifest information

Date of Government Version: 12/31/2020 Date Data Arrived at EDR: 11/30/2021 Date Made Active in Reports: 02/18/2022

Number of Days to Update: 80

Source: Department of Environmental Management

Telephone: 401-222-2797 Last EDR Contact: 02/13/2022

Next Scheduled EDR Contact: 05/29/2023 Data Release Frequency: Annually

WI MANIFEST: Manifest Information

Hazardous waste manifest information.

Date of Government Version: 05/31/2018 Date Data Arrived at EDR: 06/19/2019 Date Made Active in Reports: 09/03/2019

Number of Days to Update: 76

Source: Department of Natural Resources

Telephone: N/A

Last EDR Contact: 03/06/2023

Next Scheduled EDR Contact: 06/19/2023 Data Release Frequency: Annually

Oil/Gas Pipelines

Source: Endeavor Business Media

Petroleum Bundle (Crude Oil, Refined Products, Petrochemicals, Gas Liquids (LPG/NGL), and Specialty Gases (Miscellaneous)) N = Natural Gas Bundle (Natural Gas, Gas Liquids (LPG/NGL), and Specialty Gases (Miscellaneous)). This map includes information copyrighted by Endeavor Business Media. This information is provided on a best effort basis and Endeavor Business Media does not guarantee its accuracy nor warrant its fitness for any particular purpose. Such information has been reprinted with the permission of Endeavor Business Media.

Electric Power Transmission Line Data

Source: Endeavor Business Media

This map includes information copyrighted by Endeavor Business Media. This information is provided on a best effort basis and Endeavor Business Media does not guarantee its accuracy nor warrant its fitness for any particular purpose. Such information has been reprinted with the permission of Endeavor Business Media.

Sensitive Receptors: There are individuals deemed sensitive receptors due to their fragile immune systems and special sensitivity to environmental discharges. These sensitive receptors typically include the elderly, the sick, and children. While the location of all sensitive receptors cannot be determined, EDR indicates those buildings and facilities - schools, daycares, hospitals, medical centers, and nursing homes - where individuals who are sensitive receptors are likely to be located.

#### AHA Hospitals:

Source: American Hospital Association, Inc.

Telephone: 312-280-5991

The database includes a listing of hospitals based on the American Hospital Association's annual survey of hospitals.

Medical Centers: Provider of Services Listing

Source: Centers for Medicare & Medicaid Services

Telephone: 410-786-3000

A listing of hospitals with Medicare provider number, produced by Centers of Medicare & Medicaid Services,

a federal agency within the U.S. Department of Health and Human Services.

Nursing Homes

Source: National Institutes of Health

Telephone: 301-594-6248

Information on Medicare and Medicaid certified nursing homes in the United States.

**Public Schools** 

Source: National Center for Education Statistics

Telephone: 202-502-7300

The National Center for Education Statistics' primary database on elementary

and secondary public education in the United States. It is a comprehensive, annual, national statistical database of all public elementary and secondary schools and school districts, which contains data that are comparable across all states.

Private Schools

Source: National Center for Education Statistics

Telephone: 202-502-7300

The National Center for Education Statistics' primary database on private school locations in the United States.

Daycare Centers: Day Care Centers, Group & Family Homes

Source: Bureau of REgulatory Services

Telephone: 517-373-8300

Flood Zone Data: This data was obtained from the Federal Emergency Management Agency (FEMA). It depicts 100-year and 500-year flood zones as defined by FEMA. It includes the National Flood Hazard Layer (NFHL) which incorporates Flood Insurance Rate Map (FIRM) data and Q3 data from FEMA in areas not covered by NFHL.

Source: FEMA

Telephone: 877-336-2627

Date of Government Version: 2003, 2015

NWI: National Wetlands Inventory. This data, available in select counties across the country, was obtained by EDR in 2002, 2005, 2010 and 2015 from the U.S. Fish and Wildlife Service.

State Wetlands Data: Wetlands Inventory
Source: Department of Natural Resources

Telephone: 517-241-2254

Current USGS 7.5 Minute Topographic Map Source: U.S. Geological Survey

### STREET AND ADDRESS INFORMATION

© 2015 TomTom North America, Inc. All rights reserved. This material is proprietary and the subject of copyright protection and other intellectual property rights owned by or licensed to Tele Atlas North America, Inc. The use of this material is subject to the terms of a license agreement. You will be held liable for any unauthorized copying or disclosure of this material.

## **GEOCHECK ®- PHYSICAL SETTING SOURCE ADDENDUM**

#### **TARGET PROPERTY ADDRESS**

MILLER MANOR 727 MILLER ROAD ANN ARBOR, MI 48103

#### **TARGET PROPERTY COORDINATES**

Latitude (North): 42.284913 - 42<sup>^</sup> 17' 5.69" Longitude (West): 83.756697 - 83<sup>^</sup> 45' 24.11"

Universal Tranverse Mercator: Zone 17 UTM X (Meters): 272703.4 UTM Y (Meters): 4684877.0

Elevation: 840 ft. above sea level

### **USGS TOPOGRAPHIC MAP**

Target Property Map: 14468121 ANN ARBOR WEST, MI

Version Date: 2019

Northeast Map: 14468119 ANN ARBOR EAST, MI

Version Date: 2019

EDR's GeoCheck Physical Setting Source Addendum is provided to assist the environmental professional in forming an opinion about the impact of potential contaminant migration.

Assessment of the impact of contaminant migration generally has two principle investigative components:

- 1. Groundwater flow direction, and
- 2. Groundwater flow velocity.

Groundwater flow direction may be impacted by surface topography, hydrology, hydrogeology, characteristics of the soil, and nearby wells. Groundwater flow velocity is generally impacted by the nature of the geologic strata.

### **GROUNDWATER FLOW DIRECTION INFORMATION**

Groundwater flow direction for a particular site is best determined by a qualified environmental professional using site-specific well data. If such data is not reasonably ascertainable, it may be necessary to rely on other sources of information, such as surface topographic information, hydrologic information, hydrogeologic data collected on nearby properties, and regional groundwater flow information (from deep aquifers).

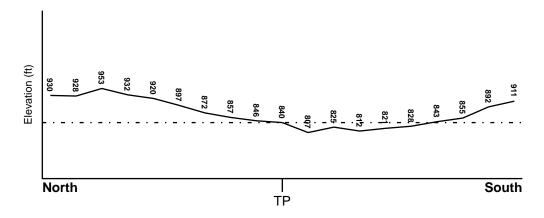
### **TOPOGRAPHIC INFORMATION**

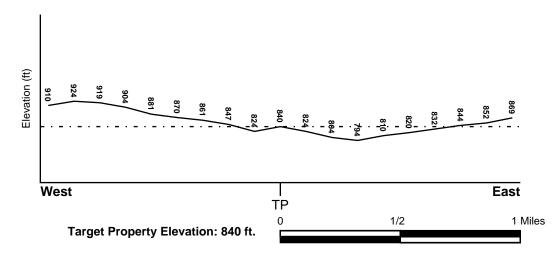
Surface topography may be indicative of the direction of surficial groundwater flow. This information can be used to assist the environmental professional in forming an opinion about the impact of nearby contaminated properties or, should contamination exist on the target property, what downgradient sites might be impacted.

#### TARGET PROPERTY TOPOGRAPHY

General Topographic Gradient: General SE

#### SURROUNDING TOPOGRAPHY: ELEVATION PROFILES





Source: Topography has been determined from the USGS 7.5' Digital Elevation Model and should be evaluated on a relative (not an absolute) basis. Relative elevation information between sites of close proximity should be field verified.

### HYDROLOGIC INFORMATION

Surface water can act as a hydrologic barrier to groundwater flow. Such hydrologic information can be used to assist the environmental professional in forming an opinion about the impact of nearby contaminated properties or, should contamination exist on the target property, what downgradient sites might be impacted.

Refer to the Physical Setting Source Map following this summary for hydrologic information (major waterways and bodies of water).

#### **FEMA FLOOD ZONE**

Flood Plain Panel at Target Property FEMA Source Type

26161C0242E FEMA FIRM Flood data

Additional Panels in search area: FEMA Source Type

26161C0261E FEMA FIRM Flood data 26161C0244E FEMA FIRM Flood data 26161C0263E FEMA FIRM Flood data

**NATIONAL WETLAND INVENTORY** 

NWI Electronic

NWI Quad at Target Property

Data Coverage

ANN ARBOR WEST YES - refer to the Overview Map and Detail Map

### HYDROGEOLOGIC INFORMATION

Hydrogeologic information obtained by installation of wells on a specific site can often be an indicator of groundwater flow direction in the immediate area. Such hydrogeologic information can be used to assist the environmental professional in forming an opinion about the impact of nearby contaminated properties or, should contamination exist on the target property, what downgradient sites might be impacted.

### Site-Specific Hydrogeological Data\*:

Search Radius: 1.25 miles Status: Not found

### **AQUIFLOW®**

Search Radius: 1.000 Mile.

EDR has developed the AQUIFLOW Information System to provide data on the general direction of groundwater flow at specific points. EDR has reviewed reports submitted by environmental professionals to regulatory authorities at select sites and has extracted the date of the report, groundwater flow direction as determined hydrogeologically, and the depth to water table.

	LOCATION	GENERAL DIRECTION
MAP ID	FROM TP	GROUNDWATER FLOW
A1	1/4 - 1/2 Mile SE	N
A2	1/4 - 1/2 Mile SE	NNW
5	1/2 - 1 Mile NE	Not Reported
6	1/2 - 1 Mile SE	ENE
7	1/2 - 1 Mile East	ENE
1G	1/2 - 1 Mile NE	Not Reported

	LOCATION	GENERAL DIRECTION
MAP ID	FROM TP	GROUNDWATER FLOW
2G	1/2 - 1 Mile East	ENE
3G	1/4 - 1/2 Mile SE	N
4G	1/4 - 1/2 Mile SE	NNW
5G	1/2 - 1 Mile SE	ENE

For additional site information, refer to Physical Setting Source Map Findings.

### **GROUNDWATER FLOW VELOCITY INFORMATION**

Groundwater flow velocity information for a particular site is best determined by a qualified environmental professional using site specific geologic and soil strata data. If such data are not reasonably ascertainable, it may be necessary to rely on other sources of information, including geologic age identification, rock stratigraphic unit and soil characteristics data collected on nearby properties and regional soil information. In general, contaminant plumes move more quickly through sandy-gravelly types of soils than silty-clayey types of soils.

#### **GEOLOGIC INFORMATION IN GENERAL AREA OF TARGET PROPERTY**

Geologic information can be used by the environmental professional in forming an opinion about the relative speed at which contaminant migration may be occurring.

#### **ROCK STRATIGRAPHIC UNIT**

#### **GEOLOGIC AGE IDENTIFICATION**

Era: Paleozoic Category: Stratified Sequence

System: Mississippian

Series: Osagean and Kinderhookian Series
Code: M1 (decoded above as Era, System & Series)

Geologic Age and Rock Stratigraphic Unit Source: P.G. Schruben, R.E. Arndt and W.J. Bawiec, Geology of the Conterminous U.S. at 1:2,500,000 Scale - a digital representation of the 1974 P.B. King and H.M. Beikman Map, USGS Digital Data Series DDS - 11 (1994).

#### DOMINANT SOIL COMPOSITION IN GENERAL AREA OF TARGET PROPERTY

The U.S. Department of Agriculture's (USDA) Soil Conservation Service (SCS) leads the National Cooperative Soil Survey (NCSS) and is responsible for collecting, storing, maintaining and distributing soil survey information for privately owned lands in the United States. A soil map in a soil survey is a representation of soil patterns in a landscape. Soil maps for STATSGO are compiled by generalizing more detailed (SSURGO) soil survey maps. The following information is based on Soil Conservation Service STATSGO data.

Soil Component Name: BOYER

Soil Surface Texture: sandy loam

Hydrologic Group: Class B - Moderate infiltration rates. Deep and moderately deep,

moderately well and well drained soils with moderately coarse

textures.

Soil Drainage Class: Well drained. Soils have intermediate water holding capacity. Depth to

water table is more than 6 feet.

Hydric Status: Soil does not meet the requirements for a hydric soil.

Corrosion Potential - Uncoated Steel: LOW

Depth to Bedrock Min: > 60 inches

Depth to Bedrock Max: > 60 inches

## **GEOCHECK® - PHYSICAL SETTING SOURCE SUMMARY**

			Soil Layer	Information			
	Bou	ındary		Classi	fication		
Layer	Upper	Lower	Soil Texture Class	AASHTO Group	Unified Soil	Permeability Rate (in/hr)	Soil Reaction (pH)
1	0 inches	7 inches	sandy loam	Granular materials (35 pct. or less passing No. 200), Silty, or Clayey Gravel and Sand.	COARSE-GRAINED SOILS, Sands, Sands with fines, Silty Sand.	Max: 6.00 Min: 2.00	Max: 7.30 Min: 5.60
2	7 inches	18 inches	loamy sand	Granular materials (35 pct. or less passing No. 200), Silty, or Clayey Gravel and Sand.	COARSE-GRAINED SOILS, Sands, Sands with fines, Silty Sand.	Max: 6.00 Min: 2.00	Max: 7.30 Min: 5.60
3	18 inches	34 inches	sandy loam	Granular materials (35 pct. or less passing No. 200), Silty, or Clayey Gravel and Sand.	COARSE-GRAINED SOILS, Sands, Sands with fines, Clayey sand.	Max: 6.00 Min: 2.00	Max: 7.80 Min: 5.60
4	34 inches	60 inches	gravelly - sand	Granular materials (35 pct. or less passing No. 200), Stone Fragments, Gravel and Sand.	COARSE-GRAINED SOILS, Sands, Clean Sands, Poorly graded sand.	Max: 20.00 Min: 20.00	Max: 8.40 Min: 7.40

#### OTHER SOIL TYPES IN AREA

Based on Soil Conservation Service STATSGO data, the following additional subordinant soil types may appear within the general area of target property.

Soil Surface Textures: loamy sand

muck loam

Surficial Soil Types: loamy sand

muck loam

Shallow Soil Types: silty clay loam

sandy loam clay loam

Deeper Soil Types: sand

sand and gravel

stratified clay loam loam

## **GEOCHECK® - PHYSICAL SETTING SOURCE SUMMARY**

coarse sand muck

#### **LOCAL / REGIONAL WATER AGENCY RECORDS**

EDR Local/Regional Water Agency records provide water well information to assist the environmental professional in assessing sources that may impact ground water flow direction, and in forming an opinion about the impact of contaminant migration on nearby drinking water wells.

#### WELL SEARCH DISTANCE INFORMATION

DATABASE SEARCH DISTANCE (miles)

Federal USGS 1.000

Federal FRDS PWS Nearest PWS within 1 mile

State Database 1.000

#### FEDERAL USGS WELL INFORMATION

		LOCATION
MAP ID	WELL ID	FROM TP
<del></del>		

No Wells Found

#### FEDERAL FRDS PUBLIC WATER SUPPLY SYSTEM INFORMATION

MAP ID	WELL ID	LOCATION FROM TP
3	MI0003940	1/2 - 1 Mile ESE

Note: PWS System location is not always the same as well location.

#### STATE DATABASE WELL INFORMATION

MAP ID	WELL ID	LOCATION FROM TP
4	MI5000000368017	1/2 - 1 Mile SW
B8	MI5000000381458	1/2 - 1 Mile SE
B9	MI5000000381457	1/2 - 1 Mile ESE
10	MI5000000368016	1/2 - 1 Mile SW
11	MI5000000379898	1/2 - 1 Mile ESE

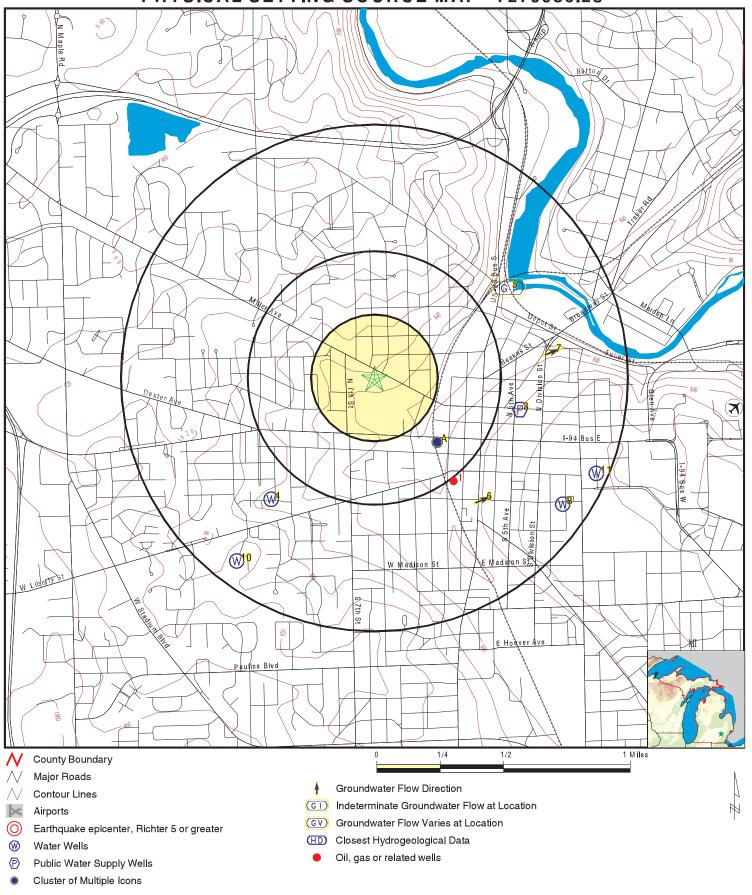
#### OTHER STATE DATABASE INFORMATION

#### STATE OIL/GAS WELL INFORMATION

MAP ID	WELL ID	FROM TP
1	MIOG12000089860	1/2 - 1 Mile SE

LOCATION

## PHYSICAL SETTING SOURCE MAP - 7279986.2s



SITE NAME: Miller Manor

ADDRESS: 727 Miller Road

CLIENT: Environmental Resources Group, Inc.
CONTACT: Donald A Klingler

Ann Arbor MI 48103 LAT/LONG: 42.284913 / 83.756697 INQUIRY #: 7279986.2s DATE: March 15, 2023 11:50 am

Map ID Direction Distance

Elevation Database EDR ID Number

SE 1/4 - 1/2 Mile Lower Site ID: 810075
Groundwater Flow: N

Shallowest Water Table Depth: 6.16 Deepest Water Table Depth: 6.90

Average Water Table Depth: Not Reported Date: 04/1990

SE

Site ID: 810148 Groundwater Flow: NNW

1/4 - 1/2 Mile
Lower

Shallowest Water Table Depth: Not Reported
Deepest Water Table Depth: Not Reported

Average Water Table Depth:

Date: 04/23/1996

**AQUIFLOW** 

**AQUIFLOW** 

**FRDS PWS** 

63226

45873

MI0003940

S ESE 1/2 - 1 Mile Higher

Epa region: 05 State: MI

 Pwsid:
 MI0003940
 Pwsname:
 LOCH ALPINE SANITARY AUTHORITY

 Cityserved:
 Not Reported
 Stateserved:
 MI

Zipserved: Not Reported 26161 Fipscounty: Status: Active Retpopsrvd: 1608 Groundwater Pwssvcconn: 536 Psource longname: **CWS** Local Govt Pwstype: Owner:

Contact: CLARK, SPAULDING Contactorgname: CLARK, SPAULDING Contactphone: Contactaddress1: CLARK, SPAULDING Contactaddress1: 827 North Zeeb Road

Contactaddress2: Not Reported Contactcity: ANN ARBOR Contactstate: MI Contactzip: 48103

Pwsactivitycode: A

Pwsid: MI0003940 Facid: 8249

Facname: IRON REMOVAL PLANT Factype: Treatment\_plant Facactivitycode: A Trobjective: iron removal

Trtprocess: filtration, pressure sand Factypecode: TP

Pwsid: MI0003940 Facid: 8249

Facname: IRON REMOVAL PLANT Factype: Treatment\_plant Facactivitycode: A Trobjective: disinfection

Tritprocess: hypochlorination, pre Factypecode: TP

Pwsid: MI0003940 Facid: 8249

Facname: IRON REMOVAL PLANT Factype: Treatment\_plant
Facactivitycode: A Trobjective: manganese removal

Trtprocess: filtration, greensand Factypecode: TP

PWS ID: PWS name: LOCH ALPINE SANITARY AUTHORITY

Address: 4530 WEST HURON RIVER DRIVE
Care of: LOCH ALPINE SANITARY AUTHORITY

City: ANN ARBOR State: MI

Zip: 48103 Owner: LOCH ALPINE SANITARY AUTHORITY

Source code: Ground water Population: 1233

PWS ID:MI0003940PWS type:Not ReportedPWS name:Not ReportedPWS address:Not ReportedPWS city:Not ReportedPWS state:Not Reported

PWS zip: Not Reported County: WASHTENAW

Source: Ground water Treatment Objective: CORROSION CONTROL

Process: INHIBITOR, POLYPHOSPHATE Population: 1233

County: WASHTENAW Source: Ground water

Treatment Objective: DISINFECTION Process: HYPOCHLORINATION, POST

Population: 1233

PWS ID: MI0003940 Activity status: Active

Date system activated: Not Reported Date system deactivated: Not Reported

Retail population: 00001071 System name: LOCH ALPINE SANITARY AUTHORITY

System address: LOCH ALPINE SANITARY AUTHORITY
System address: 4530 WEST HURON RIVER DRIVE

System city: ANN ARBOR System state: MI

System zip: 48103

Population served: 1,001 - 2,500 Persons Treatment: Treated

Latitude: 421659 Longitude: 0834444

4 SW MI WELLS MI500000368017 1/2 - 1 Mile

Higher

Well ID: 81000005043 Permit #: Not Reported

Owner: CITY OF ANN ARBOR Well Depth (ft): 173

Well Type: Type I Public Other Type Info: Not Reported Well Status: Active Other Status Info: Not Reported

Water Supply Serial #: 220 Well #: ANN ARBOR WELL #1 MONTGOMERY

 Driller ID:
 Not Reported
 Drill Method:
 Unknown

 Other Method Info:
 Not Reported
 Construction Date:
 19620101

Casing Type: Unknown Other Casing Info: Not Reported Casing Diameter (in): 28 Casing Depth (ft): 132
Screen Start Depth (ft): 0 Screen End Depth (ft): 0
Stetic Water Level (ft): 0 Flowing: N

Static Water Level (ft): 999.99 Flowing: Ν Test Drawdown Depth: 0 Test Hours: 0 Test Water Flow Rate: 1250 Test Method: UNK Well Grouted: Υ Pump Capacity (gpm): 0 Elevation (ft): 850 Specific Capacity: 0

Rock Top (ft): 0

5 Site ID: Not Reported

NE Groundwater Flow: Not Reported AQUIFLOW 45843

NE 1/2 - 1 Mile Lower Groundwater Flow: Not Reported Shallowest Water Table Depth: Not Reported

Deepest Water Table Depth: Not Reported

Average Water Table Depth: 3.5

Date: 12/17/1991

6 Site ID: 810318 SE Groundwater Flow: ENE

1/2 - 1 Mile
Higher

Shallowest Water Table Depth: 20
Deepest Water Table Depth: 112

Average Water Table Depth: Not Reported 12/1991

TC7279986.2s Page A-10

**AQUIFLOW** 

39436

Map ID Direction Distance

Elevation Database EDR ID Number

East 1/2 - 1 Mile Lower Site ID: 810292
Groundwater Flow: ENE
Shallowest Water Table Depth: Not Reported

Average Water Table Depth: 7

Deepest Water Table Depth:

Date: 01/10/1992

MI WELLS MI500000381458

**AQUIFLOW** 

39428

SE 1/2 - 1 Mile Higher

Well ID: 81000020948 Permit #: 2014 00306

Not Reported

Owner: MAYNARD HOUSE ASSOCIATES LLC

Well Depth (ft): 95 Well Type: Heat Pump Return

Well Status: Other Type Info: Not Reported Active Other Status Info: Not Reported Water Supply Serial #: Well #: Not Reported Driller ID: 81-2014 ROTARY Drill Method: Other Method Info: Not Reported Casing Type: 20140711 **PVC Plastic** Construction Date:

Casing Diameter (in): Other Casing Info: Not Reported Casing Depth (ft): 44 Screen Start Depth (ft): 44 Screen End Depth (ft): 96 Static Water Level (ft): 66 Flowing: Ν Test Drawdown Depth: 0 Test Hours: 0 Test Water Flow Rate: 0 AIR Well Grouted: Υ Test Method: Pump Capacity (qpm): 0 Elevation (ft): 0 Specific Capacity: 0 Rock Top (ft): 0

B9
ESE MI WELLS MI5000000381457
1/2 - 1 Mile
Higher

Well ID: 81000020947 Permit #: 2014 00307

Owner: MAYNARD HOUSE ASSOCIATES LLC

Well Depth (ft): Heat Pump Supply

Well Status: Other Type Info: Not Reported Active Other Status Info: Not Reported Water Supply Serial #: Well #: Not Reported Driller ID: 81-2014 Drill Method: **ROTARY** Other Method Info: Not Reported PVC Plastic Casing Type: 20140711 Construction Date:

Casing Diameter (in): Other Casing Info: Not Reported 8 Casing Depth (ft): 156 Screen Start Depth (ft): 156 Screen End Depth (ft): Static Water Level (ft): 68 171 Test Drawdown Depth: 78 Flowing: Ν Test Water Flow Rate: Test Hours: 200 1 AIR Well Grouted: Υ Test Method: Pump Capacity (gpm): 250 Elevation (ft): 0 Specific Capacity: Rock Top (ft): 0

Map ID Direction Distance

Elevation Database EDR ID Number 10

SW 1/2 - 1 Mile **MI WELLS** MI5000000368016

Higher

Well ID: 81000005042 Permit #: Not Reported

SNYDER, DORIS K. Well Depth (ft): Owner: 112 Other Type Info: Household

Well Type: Not Reported Other Status Info: Not Reported Well Status: Not Reported Water Supply Serial #: Well #: Not Reported Driller ID: 47-0026 Drill Method: **ROTARY** 

Other Method Info: Not Reported Construction Date: 19840831 Steel-black Other Casing Info: Not Reported Casing Type:

Casing Diameter (in): Casing Depth (ft): 108 Screen Start Depth (ft): 108 Screen End Depth (ft): 112 63 Flowing: Ν Static Water Level (ft): Test Drawdown Depth: 85 Test Hours: 1 Test Water Flow Rate: UNK 20 Test Method: Pump Capacity (gpm): Well Grouted: Υ 0 Elevation (ft): 918 Specific Capacity: 0

Rock Top (ft):

**ESE** MI WELLS MI5000000379898 1/2 - 1 Mile Higher

Well ID: 81000019069 Permit #: 2010 00118 THE BELL TOWER HOTEL Well Depth (ft): 172 Owner:

Well Type: Other Type Info: Not Reported Irrigation Well Status: Active Other Status Info: Not Reported Water Supply Serial #: Well #: Not Reported 81-2014 Drill Method: **ROTARY** Driller ID: Other Method Info: Not Reported Construction Date: 20100626 PVC Plastic Casing Type: Other Casing Info: Not Reported

Casing Diameter (in): Casing Depth (ft): 152 Screen Start Depth (ft): 162 Screen End Depth (ft): 172 Flowing: Static Water Level (ft): 66 Ν Test Drawdown Depth: 172 Test Hours: 2 Test Water Flow Rate: 200 Test Method: AIR Well Grouted: Υ Pump Capacity (gpm): 85 Specific Capacity: 0

Elevation (ft): 0 Rock Top (ft): 0

Site ID:

Not Reported

1G NE Groundwater Flow: Not Reported 1/2 - 1 Mile Shallowest Water Table Depth: Not Reported Lower

Deepest Water Table Depth: Not Reported

Average Water Table Depth: 3.5 12/17/1991 Date:

**AQUIFLOW** 

45843

Map ID Direction Distance Elevation

Lower

Lower

Database

2G East Site ID: Groundwater Flow: 1/2 - 1 Mile

ENE Shallowest Water Table Depth: Not Reported Deepest Water Table Depth: Not Reported

810292

Average Water Table Depth:

01/10/1992 Date:

1/4 - 1/2 Mile

Site ID: 810075 Groundwater Flow: Ν

Shallowest Water Table Depth: 6.16 Deepest Water Table Depth: 6.90

Average Water Table Depth: Not Reported Date: 04/1990

4G SE 1/4 - 1/2 Mile

Lower

Site ID: 810148 Groundwater Flow: NNW

Shallowest Water Table Depth: Not Reported Deepest Water Table Depth: Not Reported

Average Water Table Depth:

Date: 04/23/1996

5G SE 1/2 - 1 Mile Lower

Site ID: 810318 Groundwater Flow: **ENE** 

Shallowest Water Table Depth: 20 Deepest Water Table Depth: 112

Not Reported Average Water Table Depth: Date: 12/1991

EDR ID Number

**AQUIFLOW** 39428

**AQUIFLOW** 

63226

**AQUIFLOW** 

45873

**AQUIFLOW** 39436

TC7279986.2s Page A-13

Map ID Direction Distance

stance Database EDR ID Number

1 SE OIL\_GAS MIOG12000089860 1/2 - 1 Mile

 API Well #:
 21161611317000
 Permit #:
 NP02291

 Completion:
 0
 Well Type:
 Not Reported

Well Status: Plugging Approved Bore Type: Mineral (Non-Confidential)

Slant: V Total Depth Drilled: 770

True Vertical Depth: 0 Deepest Formation: TRAVERSE GROUP

Formation Tops: Not Reported Field Name: Not Reported Production Formation: Not Reported Production Unit #: Not Reported

Lease Name: Ann Arbor Courthouse Well #: 1

Operator #: 2222 Company Name: Unknown

Surface Owner: Not Reported State Owned Land: 0

Federally Owned Land: 0 Permit Date: Not Reported

Plug Date: Not Reported H2S Concentration: 0

## AREA RADON INFORMATION

State Database: MI Radon

Radon Test Results

Zipcode	Test Date	LT Sign	Result
48103	4/24/2006	<	0.3
48103	3/17/2008	<	0.3
48103	3/3/2007	<	0.3
48103	3/9/2007	<	0.3
48103	3/2/2007	<	0.3
48103	3/25/1997	<	0.3
48103	10/20/2006	<	0.3
48103	2/8/2006	<	0.3
48103	8/25/1995	<	0.3
48103	7/26/2005	<	0.3
48103	7/25/2005	<	0.3
48103	6/6/2005	<	0.3
48103	2/8/2006	<	0.3
48103	2/9/2006	<	0.3
48103	1/16/2004		0.5
48103	2/9/2004		0.5
48103	8/10/1995		0.3
48103	1/13/2004	<	0.3
48103	2/2/2006	<	0.3
48103	1/21/2004	<	0.3
48103	4/9/2004	<	0.3
48103	2/9/2006		0.5
48103	2/13/2006		0.5
48103	4/18/2008		0.5
48103	11/1/2001	<	0.3
48103	5/1/2006	<	0.3
48103	1/30/2006	<	0.3
48103	1/26/2006	<	0.3
48103	1/24/2006	<	0.3
48103	2/14/2006	<	0.3
48103	2/24/2007		0.5
48103	3/13/2003	<	0.3
48103	3/17/2003	<	0.3
48103	4/7/2003	<	0.3
48103	7/24/2002	<	0.3
48103	10/22/2002	<	0.3
48103	3/11/2000		0.5
48103	4/15/2009		0.5
48103	11/19/2009		0.5
48103	3/9/2007	<	0.3
48103	6/12/2008	<	0.3
48103	2/11/2002	<	0.3
48103	2/28/2004	<	0.3
48103	5/20/2008	<	0.3
48103	9/6/1994		0.4
48103	3/8/2004	<	0.3
48103			

	2/10/2004	<	0.3
48103	1/23/2008	<	0.3
48103	1/31/2008	<	0.3
48103	2/11/1999	<	0.3
48103	1/7/1998	<	0.3
48103	5/15/2002 6/6/2002	<	0.3
48103		<	0.3
48103	5/19/2003	<	0.3
48103	6/25/2007	<	0.3
48103	4/9/2007	<	0.3
48103	3/5/2002	<	0.3
48103	3/21/2006	<	0.3
48103	3/4/2006	<	0.3
48103	1/19/2007	<	0.3
48103	1/17/2007	<	0.3
48103	3/4/2006	<	0.3
48103	1/8/2007	<	0.3
48103	3/27/2006	<	0.3
48103	4/22/1997	<	0.3
48103	12/20/1995		0.8
48103	2/20/2003		0.5
48103	1/20/2003		0.5
48103	2/11/2003		0.5
48103	2/17/2009		1.0
48103	2/17/2009		1.0
48103	1/7/1998		0.8
48103	1/10/2003		0.8
48103	2/16/2002		0.8
48103	4/30/2005		0.7
48103	4/25/2005		0.7
48103	12/31/1993		0.9
48103	8/21/2003		0.8
48103	9/11/1995		0.9
48103	10/17/2005		0.6
48103	8/23/2003		0.9
48103	11/5/2001		0.9
48103	5/22/2003		0.9
48103	2/24/2004		0.6
48103	11/5/2004		0.6
48103	1/27/2004		0.6
48103	1/31/2005		0.8
48103	1/24/2004		0.8
48103	2/4/2006		0.8
48103	2/1/2003		0.7
48103	2/2/2007		0.6
48103	2/13/2006		0.8
48103	2/8/2007		0.7
48103	10/20/2008		0.7
48103	4/24/2006		0.8
48103	4/5/2008		0.7
48103	8/18/2007		0.7
48103	5/16/2005		0.9
48103	12/10/2007		0.8
48103	3/7/2006		0.9
48103	2/20/2006		0.9
48103	2/10/2006		0.9
48103			

	2/20/2006	0.9
48103	2/10/2006	0.9
48103	6/5/1999	0.6
48103	3/1/2008	0.8
48103	11/28/1994	0.7
48103	2/24/1995	0.7
48103	9/21/2000	0.7
48103	11/21/2005	0.9
48103	6/29/2001	0.8
48103	2/10/2009	0.6
48103	11/2/2007	0.9
48103	1/7/2008	0.9
48103	11/19/2009	0.6
48103	5/27/1994	0.8
48103	1/26/2009	0.8
48103	2/5/2009	0.7
48103	4/23/1997	0.6
48103	5/3/1996	0.6
48103	4/27/1995	0.9
48103	8/27/1996	0.5
48103	12/2/1996	0.5
48103	11/23/2009	0.8
48103	2/17/2009	0.8
48103	11/9/2001	0.7
48103	1/7/1998	0.6
48103	12/2/1996	0.6
48103	2/19/2003	0.6
48103	11/22/2002	0.6
48103	6/12/2009	0.9
48103	3/19/2002	0.5
48103	10/21/1996	0.7
48103	2/7/2003	0.7
48103	3/13/2002	0.7
48103	7/5/2003	0.6
48103	3/29/2002	0.6
48103	1/25/2003	0.6
48103	4/16/2009	1.6
48103	2/17/2009	1.6
48103	3/18/1999	1.5
48103	9/11/1995	1.5
48103	7/5/1995	1.5
48103	2/3/2007	1.6
48103	11/7/2005	1.6
48103	2/15/2007	1.6
48103	4/10/2006	1.6
48103	4/10/2006	1.6
48103	4/24/2006	1.6
48103	6/3/2006	1.6
48103	2/4/2006	1.6
48103	3/2/2007	1.6
48103	8/18/2007	1.6
48103	4/8/2008	1.6
48103	8/9/1999	1.6
48103	3/6/2009	1.6
48103	8/17/2009	1.6
48103	2/16/2007	1.5
48103		

	40/7/0000	4 -
	10/7/2006	1.5
48103	7/17/2006	1.5
48103	7/11/2008	1.5
48103	6/13/2001	1.5
48103	3/6/2002	1.5
48103	11/6/2001	1.5
48103	5/21/2005	1.5
48103	3/2/2005	1.5
48103	3/26/2003	1.4
48103	2/28/2004	1.4
48103	2/13/2006	1.4
48103	4/18/2009	1.5
48103	4/25/2009	1.5
48103	5/9/2009	1.5
48103	2/5/2009	1.5
48103	2/5/2009	1.5
48103	3/25/1997	1.4
48103	10/30/1995	1.4
48103	8/24/1995	1.4
48103	4/14/1997	1.4
48103	2/16/1999	1.4
48103	11/29/2007	1.4
48103	5/12/1999	1.4
48103	1/22/2010	1.4
48103	1/19/2010	1.4
48103	6/2/2006	1.4
48103	2/2/2007	1.4
48103	5/5/2007	1.4
48103	2/9/2006	1.4
		1.4
48103	2/4/2006 4/47/2006	
48103	4/17/2006	1.4
48103	5/20/2008	1.4
48103	4/5/2008	1.4
48103	1/28/2006	1.3
48103	2/13/2006	1.3
48103	2/20/2006	1.3
48103	2/13/2006	1.3
48103	2/10/2006	1.3
48103	2/20/1996	1.3
48103	1/15/2003	1.3
48103	5/15/2003	1.3
48103	11/7/2002	1.3
48103	3/30/2004	1.3
48103	12/20/2003	1.3
48103	6/25/2004	1.3
48103	3/14/2009	1.3
48103	2/12/1999	1.2
48103	4/15/1996	1.2
48103	1/31/2003	1.2
48103	4/3/2008	1.2
48103	7/6/2001	1.2
48103	8/28/2002	1.2
48103	8/20/2003	1.2
48103	5/1/2003	1.2
48103	4/25/2005	1.2
48103	2/16/2004	1.2
48103		

	1/21/2005	1.2
48103	3/1/2005	1.2
48103	2/6/2006	1.2
48103	1/19/2006	1.2
48103	12/12/2006	1.2
48103	2/13/2006	1.2
48103	12/18/1995	1.1
48103	2/7/2003	1.1
48103	2/14/2005	1.1
48103	4/15/2005	1.1
48103	7/5/1995	1.1
48103	11/9/2001	1.1
48103	10/3/2000	1.2
48103	2/2/2009	1.2
48103	2/17/2009	1.2
48103	1/7/2010	1.2
48103	10/24/2007	1.1
48103	3/24/1995	1.1
48103	3/13/1995	1.1
48103	11/4/2004	1.1
48103	3/27/2006	1.1
48103	4/17/2006	1.1
48103	2/13/2006	1.1
48103	2/9/2006	1.1
48103	2/13/2006	1.1
48103	2/8/2006	1.1
48103	6/16/2006	1.1
		1.1
48103 48103	2/12/2008	
	4/4/2003 11/5/2004	1.0
48103	11/5/2004	1.0
48103	12/1/2008	1.1
48103	2/17/2009	1.1
48103	2/2/2009	1.1
48103	2/15/1999	1.0
48103	1/14/1995	1.0
48103	8/19/1994	1.0
48103	3/1/2007	1.0
48103	2/4/2006	1.0
48103	4/3/2006	1.0
48103	2/13/2006	1.0
48103	5/26/2009	1.0
48103	1/4/2008	1.0
48103	4/9/2007	1.0
48103	3/15/2008	1.0
48103	5/21/2003	18.7
48103	4/10/2006	18.7
48103	2/9/2009	18.7
48103	6/5/2009	4.5
48103	2/6/2009	4.5
48103	2/21/2009	4.5
48103	3/6/2009	4.5
48103	2/2/2009	4.5
48103	10/20/1997	4.4
48103	7/21/2003	4.4
48103	2/22/2007	4.3
48103	2/2/2006	4.3
48103		0

	2/10/2000	4.2
48103	2/11/2009	4.2
48103	2/14/2009	4.2
48103	2/21/2009	4.2
48103	3/20/2009	4.2
48103	5/30/2003	4.0
48103	2/7/2003	4.0
48103	8/28/2004	4.0
48103	1/28/2002	4.4
48103	2/15/2005	4.4
48103	4/12/2004	4.4
48103	11/7/2005	4.4
48103	5/7/2009	4.3
48103	9/24/2007	4.3
48103	3/2/1998	4.1
48103	10/25/2001	4.1
48103	12/5/2001	4.1
48103	11/3/2001	4.1
48103	6/1/2002	4.1
48103	2/7/2003	4.1
48103	2/13/2006	4.0
48103	3/6/2006	4.0
48103	5/7/2009	4.0
48103	7/6/2007	4.6
48103	5/22/2006	4.4
48103	1/28/2006	4.4
48103	2/14/2006	4.4
48103	7/20/2007	4.4
48103	1/28/2000	4.4
48103	1/11/2000	4.4
48103	1/24/2009	4.4
48103	3/16/2009	4.3
48103	11/24/2009	4.3
48103	4/30/2003	4.1
48103	2/20/2006	4.1
48103	12/16/2006	4.1
48103	6/22/2006	4.1
48103	1/18/2010	4.6
48103	2/21/2009	4.6
48103	2/17/2009	4.6
48103	5/14/1997	4.5
48103	4/6/1998	4.5
48103	10/30/2001	4.5
48103	1/31/1994	4.4
48103	3/27/2009	4.4
		4.4
48103 48103	3/25/2009 8/25/2003	4.4
48103	10/30/2002	4.2
48103	12/13/2002	4.2
	3/14/2003	4.2
48103 48103	3/14/2003	4.2
48103		4.2
	5/8/2006 1/26/2006	
48103	1/26/2006 2/13/2006	4.1
48103		4.1 4.1
48103 48103	5/14/2009 3/9/2007	4.1
	3/9/2007	4.1
48103		

	3/31/2008	4.1
40402	11/8/2001	4.5
48103		
48103	2/6/2007	4.5
48103	4/22/2006	4.5
48103	1/28/2006	4.5
48103	3/13/2006	4.5
48103	11/6/2006	4.5
48103	7/16/2002	4.3
48103	1/17/2002	4.3
48103	10/27/2001	4.3
48103	2/21/2006	4.2
48103	2/13/2006	4.2
48103	7/27/2001	4.1
48103	2/7/2009	4.1
	2/6/2009	4.1
48103		
48103	5/5/1997	4.0
48103	4/18/1997	4.0
48103	2/8/2006	4.5
48103	4/4/2000	4.5
48103	9/6/2005	1.9
48103	3/7/2005	1.9
48103	3/4/2006	1.9
48103	4/10/2006	1.9
48103	3/23/2006	1.9
48103	11/5/2001	1.9
48103	4/14/1997	1.9
48103	3/30/1998	1.9
48103	1/24/1996	1.9
48103	6/1/2002	1.9
48103	2/1/2003	1.9
48103	2/7/2003	1.9
48103	11/12/2004	1.9
48103	6/7/1995	1.8
48103	2/8/1999	1.8
48103	8/16/2003	1.8
48103	2/4/2006	1.9
48103	2/20/2006	1.9
48103	2/11/2006	1.9
48103	2/21/2006	1.9
48103	2/1/2006	1.9
48103	5/8/2006	1.9
48103	4/5/2008	1.9
48103	4/8/2008	1.9
48103	12/10/1999	1.9
48103	3/27/2009	1.9
48103	4/21/1995	1.8
48103	3/21/2009	1.8
48103	5/9/2009	1.8
48103	11/12/2009	1.8
48103	11/4/2005	1.8
48103	2/10/2006	1.8
48103	2/9/2006	1.8
48103	2/27/2006	1.8
48103	2/20/2006	1.8
48103	12/16/2006	1.8
48103	3/4/2006	1.7
48103		

	4/20/2007		4 7
	4/28/2007		1.7
48103	2/16/1999		1.7
48103	11/16/2001		1.7
48103	6/17/2002		1.7
48103	8/11/2003		1.7
48103	10/27/2001		1.7
48103	3/13/2003		1.7
48103	10/29/2002		1.7
			1.7
48103	2/22/2003		
48103	6/25/2004		1.7
48103	11/3/2004		1.7
48103	3/26/2004		1.7
48103	4/21/2005		1.7
48103	2/15/2005		1.7
48103	2/16/2007		1.7
48103	2/6/2006		1.7
48103	6/27/1995		1.6
48103	2/20/1999		1.6
48103	11/24/2003		1.6
48103	10/27/2001		1.6
48103	12/6/2001		1.6
48103	1/17/2002		1.6
48103	1/30/2004		1.6
48103	5/28/2007		1.6
48103	4/14/1997		3.2
48103	2/27/2009		0.3
		<	
48103	2/27/2009	<	0.3
48103	2/26/2009	<	0.3
48103	1/14/2003		7.6
48103	2/14/2004		7.6
48103	3/3/2007		7.6
48103	3/27/2009		7.3
48103	12/14/1998		7.2
48103	9/26/2006		7.2
48103	2/4/2006		7.2
48103	9/2/2008		6.9
48103	1/14/2000		6.9
48103	3/14/2009		6.9
48103	11/28/1997		6.8
48103	4/16/2005		6.6
48103	4/10/2006		6.6
48103	10/23/2007		6.6
48103	8/11/2008		6.6
48103	7/17/2001		6.6
48103	1/24/2000		7.6
48103	4/6/2009		7.6
48103	2/22/1999		7.5
48103	5/1/2003		7.5
48103	2/2/2007		7.5
48103	2/7/2006		7.5
48103	6/5/1999		7.2
48103	1/24/2009		7.2
48103	12/21/2002		7.1
48103	10/17/2005		7.1
48103	2/20/2006		6.8
48103	11/7/2007		6.8
48103	1.7772001		0.0
<del>1</del> 0103			

	7/13/2009	6.8
48103	4/24/2003	6.5
48103	3/16/2005	6.5
48103	6/11/2004	6.5
48103	2/25/2006	6.5
48103	1/26/2006	6.5
48103	4/16/2008	6.5
48103	8/18/2007	6.5
48103	7/24/2007	6.5
48103	4/28/2007	6.5
48103	8/13/1999	6.5
48103	2/12/2009	6.5
48103	4/3/2009	6.5
48103	4/3/2009	6.5
48103	2/7/2003	6.4
48103	6/1/2002	6.4
48103	2/27/2007	6.4
48103	6/9/2008	6.4
48103	7/21/1994	6.4
48103	11/13/2009	6.4
48103	5/22/2009	6.4
48103	4/13/2009	6.3
48103	11/9/2009	6.3
48103	11/3/2009	6.3
48103	11/3/1997	6.2
48103	7/15/1996	6.2
48103	2/4/1994	6.2
48103	6/5/2003	6.2
48103	10/17/2001	6.2
48103	2/24/2003	6.2
48103	1/22/2007	6.2
48103	2/27/2007	6.2
48103	1/28/2006	6.2
48103	11/22/2008	6.2
48103	12/6/2005	6.1
48103	6/14/1999	6.1
48103	6/9/2006	4.9
48103	2/9/2006	4.9
48103	2/17/2006	4.9
48103	3/13/2006	4.9
48103	12/10/2007	4.9
48103	2/28/2009	6.1
48103	3/7/1994	6.0
48103	8/24/2002	6.0
48103	6/2/2003	6.0
48103	8/1/2005	6.0
48103	4/2/2004	6.0
48103	5/25/2006	5.6
48103	1/20/2007	5.6
48103	1/12/2008	5.6
48103	11/9/2007	5.6
48103	1/25/2010	5.6
48103	4/17/2006	5.2
48103	11/23/2007	5.2
48103	12/24/2008	5.2
48103	4/10/2007	5.2
48103	7/10/2007	3.2
70100		

	4/3/2004	4.6
48103	2/10/2007	4.6
48103	1/24/2006	4.6
48103	1/26/2006	6.0
48103	1/28/2006	6.0
48103	10/11/2008	6.0
48103	1/15/2000	6.0
48103	12/8/2009	6.0
48103	2/12/2009	5.6
48103	9/17/1998	5.5
48103	4/24/1996	5.5
48103	2/15/2000	5.2
48103	7/3/2009	5.2
48103	3/28/1998	5.1
48103	6/11/2001	4.9
48103	2/12/2009	4.9
48103	2/13/1998	4.8
48103	8/3/1998	4.8
48103	3/27/1999	5.9
48103	2/19/1996	5.9
48103	2/16/1999	5.9
48103	3/8/1997	5.9
48103	2/9/2002	5.9
48103	12/17/2001	5.9
48103	4/5/2003	5.9
48103	12/9/2003	5.9
48103	11/28/2005	5.9
48103	4/19/2004	5.9
48103	12/26/2009	5.5
48103	2/28/2003	5.1
48103	6/1/2002	5.1
48103	7/31/2009	4.8
48103	12/3/2008	4.8
48103	4/14/1997	4.7
48103	10/4/1995	4.7
48103	2/11/2006	5.9
48103	10/24/2007	5.9
48103	9/15/2008	5.9
48103	7/1/1999	5.9
48103	5/5/1999	5.9
48103	3/27/2000	5.9
48103	1/27/2000	5.9
48103	2/20/2009	5.9
48103	11/16/2009	5.9
48103	2/17/2009	5.9
48103	4/6/2009	5.5
48103	12/8/2008	5.5
48103	11/24/1997	5.4
48103	11/24/1997	5.4
48103	1/23/2003	5.4
48103	5/9/2003	5.4
48103	12/22/2003	5.4
48103	1/28/2006	5.1
48103	4/9/2007	5.1
48103	2/20/1995	5.1
48103	1/13/2003	4.7
48103		

	8/7/2003	4.7
48103	3/28/2005	4.7
48103	1/29/2003	5.8
48103	2/15/2005	5.8
48103	4/27/2006	5.8
48103	2/14/2006	5.4
48103	2/13/2006	5.4
48103	3/22/2007	5.4
48103	10/30/1995	5.0
	8/15/1997	5.0
48103		
48103	2/12/1999	5.0
48103	2/7/2003	5.0
48103	2/27/2003	5.0
48103	10/29/2001	5.0
48103	1/20/2003	5.0
48103	1/25/2003	4.8
48103	11/5/2002	4.8
48103	4/2/2003	4.8
48103	11/1/2001	4.8
48103	7/5/2005	4.8
48103	2/20/2006	4.8
48103	3/27/2009	5.4
48103	1/24/2009	5.4
48103	1/24/2009	5.4
48103	5/1/1997	5.3
48103	1/5/2002	5.3
48103	2/2/2007	5.0
48103	3/14/2006	5.0
48103	1/28/2006	5.0
48103	2/15/2000	4.7
48103	11/2/2009	4.7
48103	8/7/2009	4.7
48103	2/5/2002	5.7
48103	4/23/2005	5.7
48103	6/22/2006	5.7
48103	8/2/2004	5.3
48103	1/28/2006	5.3
48103	2/13/2006	5.3
48103	2/11/2006	5.3
48103	6/22/2001	5.0
48103	8/25/2006	4.7
48103	4/18/2008	4.7
48103	5/22/2009	4.7
48103	2/15/2000	4.7
48103	4/21/2008	5.7
48103	9/24/2007	5.7
48103	12/10/2005	5.3
48103	6/9/2008	5.3
48103	10/2/2008	5.3
48103	2/21/2009	5.3
48103	3/1/1999	4.9
	5/20/1997	4.9
48103		
48103	11/5/2002	4.9
48103	1/15/2002	4.9
48103	2/3/2003	4.9
48103	4/9/2002	4.9
48103		

	4/30/2004	4.9
40402	1/18/2007	4.8
48103		
48103	3/21/2008	4.8
48103	2/8/1999	5.6
48103	2/16/1998	5.6
48103	10/27/2001	5.6
48103	12/26/2009	5.3
48103	3/5/1998	5.2
48103	7/20/1995	5.2
48103	2/3/2003	5.2
48103	4/11/2003	5.2
48103	6/1/2002	5.2
48103	12/22/2003	5.2
48103	7/5/2005	5.2
48103	12/19/1996	7.9
48103	3/21/2002	7.9
48103	11/1/2002	7.9
48103	1/18/2002	7.9
48103	3/5/2007	7.9
48103	10/24/2007	7.5
48103	5/2/2000	7.5
48103	8/21/2000	7.5
48103	9/29/1999	7.5
	7/13/2009	
48103		7.5
48103	1/21/2002	7.4
48103	1/16/2003	7.4
48103	8/19/2005	7.4
48103	2/18/2005	7.4
48103	2/5/2007	7.1
48103	8/9/2007	7.1
48103	2/17/2009	7.1
48103	6/27/1995	7.0
48103	3/5/1999	7.0
48103	9/1/1998	6.7
48103	9/29/1997	6.7
48103	1/29/2003	6.7
48103	11/26/2001	6.7
48103	2/13/2003	6.7
48103	2/2/2007	6.7
48103	4/13/2009	7.9
48103	4/3/2006	7.8
48103	2/13/2006	7.4
48103	12/11/2009	7.4
48103	9/6/1997	7.3
48103	2/20/2006	7.0
48103	5/22/2008	6.7
48103	2/7/2000	6.7
48103	7/2/2001	6.7
48103	2/6/2009	6.7
48103	11/21/2009	6.7
48103	4/3/1999	7.8
48103	2/10/2000	7.8
48103	1/24/2009	7.8
48103	1/26/2009	7.8
48103	2/2/2007	7.7
48103	5/7/2003	7.3
48103	3/1/2003	7.5
70100		

	10/26/2002	7.3
48103	2/11/2003	7.3
48103	2/15/2006	7.3
48103	5/4/2006	7.3
48103	1/21/1995	7.3
48103	12/3/2001	6.9
48103	2/28/2002 1/17/2009	6.9 2.0
48103 48103	3/5/2009	2.0
48103	5/28/1994	25.5
48103	2/15/2006	25.3
48103	2/20/2006	23.8
48103	12/11/2002	23.6
48103	4/2/1997	23.4
48103	3/10/2009	18.3
48103	5/8/2003	18.2
48103	6/6/2002	18.1
48103	12/9/2002	17.6
48103	7/8/2003	2.0
48103	7/18/2003	2.0
48103	11/12/2001	2.0
48103	10/6/2003	2.0
48103 48103	4/9/1997 2/7/2006	59.5 49.8
48103	1/8/2007	49.6 49.2
48103	3/11/1996	48.9
48103	6/27/2008	48.5
48103	3/18/1999	44.8
48103	4/3/2006	42.1
48103	1/27/2009	23.1
48103	11/1/2004	22.6
48103	10/14/1996	22.2
48103	2/6/2009	21.9
48103	2/10/2003	17.4
48103	4/15/2006	17.1
48103	10/29/2001	16.9
48103 48103	4/3/2009 11/20/2004	16.9 16.8
48103	1/10/2003	16.7
48103	2/20/1999	16.7
48103	7/31/2006	16.1
48103	10/22/2007	16.1
48103	1/22/2008	16.0
48103	2/9/2009	16.0
48103	12/7/2005	15.9
48103	11/14/2002	15.7
48103	12/1/1997	14.1
48103	1/5/2002	14.1
48103	10/21/2004	14.1
48103	12/24/2005	14.1
48103	4/3/2006 4/7/2008	14.0
48103 48103	4/7/2008 2/12/2000	14.0 14.0
48103	12/18/1996	13.9
48103	2/7/2003	13.9
48103	1/17/1996	13.7
48103		

	2/11/1995	15.4
48103	10/28/2000	15.4
48103	7/20/2004	15.1
48103	5/18/2007	15.1
48103	3/5/2009	15.1
48103	3/23/2004	15.0
48103	6/27/2003	14.9
48103	11/6/2001	14.7
48103	10/15/2004	14.7
48103	11/24/2007	14.7
48103	2/26/2009	14.6
48103	1/23/2001	14.5
48103	10/29/2001	14.3
48103	2/21/2003	14.2
48103	6/5/2004	14.2
48103	2/21/2008	13.6
48103	3/29/1999	13.5
48103	4/30/2005	13.5
48103	2/7/2006	13.5
48103	2/16/2007	13.5
48103	10/26/1996	13.4
48103	9/12/1997	13.4
48103	6/11/1999	13.4
48103	12/23/2002	13.3
48103	10/29/2001	13.2
48103	2/18/2005	13.2
48103	2/11/1995	13.1
48103	2/5/1996	13.0
48103	4/27/2004	13.0
48103	3/3/2006	13.0
48103	7/25/2003	12.9
48103	1/17/2004	12.9
48103	10/30/2001	12.8
48103	1/18/2003	12.7
48103	2/6/2006	12.7
48103	3/2/2009	12.6
48103	9/13/2006	12.5
48103	4/17/1998	12.4
48103	10/22/2001	12.4
48103	11/9/2001	12.4
48103	2/16/1995	9.0
48103	11/12/2009	9.0
48103	3/12/2005	8.9
48103	4/16/2004	8.9
48103	2/9/2007	8.9
48103	8/28/1999	8.9
48103	11/27/2009	12.4
48103	11/6/1995	12.2
48103	1/21/2003	11.1
48103	4/28/2001	11.1
48103	1/20/2003	11.0
48103	5/12/1999	10.2
48103	1/17/2002	10.1
48103	5/3/2004	10.1
48103	10/26/2004	10.1
48103	2/26/2004	10.1
48103		

	4/25/2006	10.1
48103	3/14/2006	10.1
48103	6/18/1999	10.1
48103	6/3/1995	10.0
48103	2/28/2003	10.0
48103	10/13/1998	8.0
48103	3/22/1996	12.0
48103	3/6/2009	12.0
48103	2/12/1999	11.9
48103	2/2/2009	11.9
48103	11/16/2006	10.9
48103	11/13/2002	10.8
48103	1/21/2003	10.8
48103	3/17/2008	10.8
48103	3/14/2000	10.8
48103	7/12/1997	10.7
48103	10/30/1997	10.7
48103	2/22/1999	10.7
48103	5/16/2009	10.0
48103	12/6/2001	9.9
48103	2/2/2007	9.9
48103	6/6/1994	8.9
48103	6/25/2009	8.9
48103	3/12/2003	8.8
48103	2/25/2006	8.8
48103	2/2/2007	8.8
48103	2/15/2000	8.8
48103	2/13/2006	11.8
48103	2/3/2006	11.8
48103	4/7/2008	11.8
48103	11/6/2001	11.7
48103	11/27/2004	11.7
48103	1/30/2006	11.7
48103	2/6/2009	11.7
48103	1/24/2005	11.6
48103	4/7/2003	10.7
48103	10/29/2001	10.7
48103	4/5/2004	10.6
48103	4/7/2006	10.6
48103	3/25/1999	10.5
48103	12/1/2009	9.8
48103	7/23/2002	9.7
48103	7/21/2004	9.7
48103	4/3/2006	8.5
48103	2/20/2006	8.5
48103	3/30/2006	8.5
48103	4/10/2006	8.5
48103	9/24/2007	8.5
48103	1/21/2003	8.4
48103	11/5/2004	8.4
48103	2/27/2006	11.6
48103	11/16/2007	11.6
48103	10/29/2007	11.4
48103	6/18/1999	11.4
48103	7/24/2004	10.5
48103	11/16/2005	10.5
48103		

	0/5/0000	40.5
40400	6/5/2006	10.5
48103	2/21/2009	10.5
48103	3/30/2004	10.4
48103	2/27/2006	9.7
48103	2/7/2006	9.7
48103	1/6/2006	9.6
48103	10/2/2007	9.6
48103	2/27/2006	8.4
48103	5/1/2006	8.4
48103	4/4/2009	8.4
48103	2/22/1999	8.3
48103	3/30/2004	8.3
48103	5/15/2008	11.3
48103	3/15/1996	11.2
48103	2/16/2005	11.2
48103	2/27/2006	11.2
48103	2/13/2009	10.4
48103	8/30/2006	10.3
48103	10/10/2007	10.3
48103	11/28/1998	10.2
48103	3/21/2003	10.2
48103	12/1/2003	10.2
48103	5/5/1997	9.5
48103	2/11/2002	9.4
48103	2/28/2003	8.7
48103	6/18/2004	8.7
48103	12/22/2006	8.7
48103	9/13/2008	8.7
48103	11/29/1999	8.7
48103	12/9/2002	2.1
48103	1/12/2005	2.1
48103	3/7/2005	2.1
48103	3/11/2004	2.1
48103	4/16/2005	2.0
48103	11/4/2005	2.0
48103	9/6/2005	2.0
48103	4/28/2007	9.4
48103	4/4/2003	9.3
48103	8/13/1999	8.2
48103	2/2/2009	8.2
48103	4/17/2002	8.1
48103	2/17/2006	8.1
48103	3/18/2005	2.1
48103	3/4/2006	2.1
48103	1/28/2006	2.1
48103	3/23/2006	2.0
48103	2/8/2006	2.0
48103	3/31/2006	2.0
48103	11/16/1995	9.2
48103	4/8/1997	9.2
48103	7/28/2004	9.2
48103	7/12/1997	9.1
48103	3/22/2008	8.3
48103	1/31/1995	8.3
48103	2/22/2003	8.2
48103	4/8/2002	8.2
48103		

	4/5/2004	8.2
48103	12/9/2004	8.2
48103	2/27/2006	8.2
48103	5/8/2006	8.2
48103	2/27/2006	2.1
48103	5/22/2009	2.1
48103	5/22/2006	2.0
48103	2/18/2000	9.1
48103	2/3/2009	9.1
48103	8/26/1995	9.0
48103	10/27/2001	9.0
48103	4/22/2002	9.0
48103	7/17/2006	9.0
48103	9/6/2005	8.6
48103	4/15/1999	8.6
48103	12/1/2000	8.6
48103	11/16/2009	8.6
48103	8/27/2001	8.5
48103	3/28/2008	2.1
48103	11/30/1994	2.1
48103	3/20/2008	2.0
48103	10/25/2002	21.6
48103	1/13/2003	20.9
48103	6/18/2001	30.6
48103	6/1/1998	20.2
48103	1/13/2003	20.2
48103	12/10/2002	19.6
48103	8/17/2009	2.1
48103	6/9/2009	2.1
48103	3/5/2009	2.1
48103	1/9/2009	2.0
48103	1/18/2002	28.6
48103	5/28/1994	26.7
48103	2/20/2009	19.2
48103	4/3/2009	19.1
48103	9/2/2009	0.9
48103	5/22/2009	2.9
48103	9/6/2007	2.9
48103	3/3/2008	2.9
48103	5/13/1999	2.8
48103	3/16/1995	2.8
48103	12/21/2009	2.8
48103	11/3/2009	2.7
48103	3/15/1997	2.6
48103	3/5/1999	2.6
48103	2/24/2009	2.6
48103	6/22/2009	2.6
48103	4/4/2000	2.9
48103	2/3/2000	2.9
48103	5/31/1999	2.9
48103	2/6/2001	2.9
48103	5/22/2006	2.5
48103	3/25/1994	2.5
48103	1/23/1996	2.5
48103	4/18/1997	2.5
48103	6/14/2003	2.5
48103		•

	1/3/2006	2.5
48103	8/18/2007	2.5
48103	3/16/2007	2.5
48103	10/20/1994	2.5
48103	8/8/1994	2.5
48103	2/25/2000	2.5
48103	4/19/1999	2.5
48103	3/2/1995	2.5
48103	1/14/2009	2.5
48103	2/6/2009	2.5
48103	2/12/2009	2.5
48103	1/30/2009	2.5
48103	7/13/2009	2.5
48103	8/30/1997	2.4
48103	2/1/2003	2.4
48103	9/3/2002	2.4
48103	2/14/2004	2.4
48103	9/27/2004	2.4
48103	6/26/2006	2.4
48103	9/5/2007	2.4
48103	4/8/2008	2.4
48103	11/24/2008	2.4
48103	4/17/2006	2.2
48103	2/10/2006	2.2
48103	1/24/2009	2.4
48103	3/16/2009	2.4
48103	4/20/1994	2.3
48103	3/21/2008	2.2
48103	3/9/2009	2.3
48103	4/10/2009	2.3
48103	7/6/2001	2.2
48103	12/6/1999	2.2
48103	3/6/2003	2.3
48103	4/18/2003	2.3
48103	3/14/1998	2.2
48103	6/18/1994	2.2
48103	9/6/1994	2.2
48103	9/15/1994	2.2
48103	10/1/2004	2.3
48103	6/12/1996	2.2
48103	2/26/2009	2.2
48103	12/29/1997	2.1
48103	8/19/2005	2.1
48103	3/1/2005	2.3
	2/28/2005	_
48103		2.2
48103	3/2/1999	2.1
48103	2/16/1996	2.1
48103	9/12/1997	2.1
48103	2/6/2006	2.3
48103	2/9/2007	2.3
48103	2/3/2007	2.3
48103	2/4/2006	2.3
48103	2/27/2006	2.3
48103	2/26/2004	2.2
48103	2/7/2004	2.2
48103	2/6/2006	2.2
48103		

	2/26/2002	0.4
10.100	3/26/2002	2.1
48103	11/2/2001	2.1
48103	6/26/2006	3.0
48103	4/25/2006	3.0
48103	4/10/2006	3.0
48103	4/3/2006	3.0
48103	12/10/2007	3.0
48103	1/10/2009	2.9
48103	2/5/2009	2.9
48103	2/13/2009	2.9
48103	3/2/2009	2.9
48103	2/8/1996	2.7
48103	11/5/2001	2.7
48103	5/8/2002	2.7
48103	3/21/2003	2.6
48103	2/8/2008	3.0
48103	2/25/2000	3.0
48103	1/10/2003	2.7
48103	2/9/2005	2.7
48103	1/13/2005	2.7
48103	11/7/2001	2.6
48103	4/4/2005	2.6
48103	8/27/2004	2.6
48103	5/26/2000	3.0
48103	11/20/2003	2.8
48103	1/21/2002	2.8
48103	2/3/2003	2.8
48103	1/29/2003	2.8
48103	2/14/2004	2.7
48103	7/11/2006	2.7
48103	12/6/2006	2.7
48103	1/31/2006	2.6
48103	2/16/2007	2.6
48103	2/5/2007	2.6
48103	1/28/2006	2.6
48103	12/12/2005	2.6
48103	1/24/2006	2.6
48103	2/13/2006	2.6
48103	2/9/2006	2.6
48103	11/27/1998	2.9
48103	4/14/1997	2.9
48103	2/7/1994	2.9
48103	1/31/1994	2.9
48103	7/16/2004	2.8
48103	2/4/2006	2.8
48103	3/10/2006	2.8
48103	2/2/2007	2.8
48103	11/28/2005	2.8
48103	2/6/2006	2.7
48103	4/22/2006	2.7
48103	12/10/2007	2.7
48103	2/13/2007	2.6
48103	5/22/2009	2.6
48103	3/3/2007	2.6
48103	11/9/2007	2.6
48103	5/3/2003	2.9
48103		

	2/25/2002		2.9
48103	2/25/2002		2.9
48103	1/25/2003		2.9
48103	6/1/2002		2.9
48103	1/28/2003		2.9
48103	9/6/2005		2.9
48103	5/1/2006		2.8
48103	2/12/2007		2.8
48103	2/9/2007		2.8
	1/30/2006		2.8
48103			
48103	1/14/2008		2.8
48103	7/2/1994		2.6
48103	11/29/1994		2.6
48103	11/6/2000		2.6
48103	6/16/2005		2.9
48103	2/20/2006		2.9
48103	2/22/2007		2.9
48103	2/6/2006		2.9
48103	5/16/2008		2.8
48103	10/12/2007		2.8
48103	5/7/2007		2.8
48103	12/21/2009		2.7
48103	2/14/2009		2.7
48103	3/2/2009		2.7
48103	3/19/2009	<	0.3
48103	2/6/2006		3.8
48103	11/7/2005		3.8
48103	7/24/2006		3.8
48103	2/2/2007		3.8
48103	1/10/2008		3.8
48103	1/18/2008		3.8
48103	2/20/2007		3.8
48103	12/8/2004		3.6
48103	8/27/2004		3.6
48103	3/31/2004		3.6
48103	2/16/2007		3.6
48103	2/25/2008	<	0.3
48103	3/9/2007	<	0.3
48103	2/23/2009	<	0.3
48103	2/24/2009	<	0.3
48103	2/7/2001		3.8
48103	11/12/2009		3.8
48103	1/26/2007		3.6
48103	12/19/2005		3.6
48103	2/6/2006		3.6
48103	11/9/2007		3.6
48103	1/29/2009		3.6
48103	1/31/2009		3.6
48103	4/3/2009		3.6
48103	2/6/2009		3.6
48103	10/28/1997		3.5
48103	4/7/2004		3.5
48103	7/12/2005		3.5
48103	6/16/2004		3.5
48103	1/15/2004		3.5
48103	11/13/2004		3.5
	11/13/2004		ა.ט
48103			

	12/2/1994		0.3
40400		<	0.3
48103	3/14/1995	<	0.3
48103	3/27/2009		3.5
48103	2/28/2005		3.5
48103	2/13/2006		3.5
48103	8/4/2006		3.5
48103	2/6/2006		3.5
48103	1/30/2006		3.5
48103	5/22/2007		3.5
48103	8/3/1998		3.4
48103	1/31/1994		3.4
48103	10/15/1998		3.4
48103	1/16/2003		3.4
48103	10/14/2004		3.4
48103	2/6/2007		3.4
48103	1/30/2006		3.4
48103	5/1/2006		3.4
48103	2/13/2006		3.4
48103	2/9/2006		3.4
48103	6/5/2006		3.4
48103	10/24/2000		0.3
48103	10/25/2000	<	0.3
	2/11/2003		3.2
48103			
48103	1/30/2003		3.2
48103	5/31/2003		3.2
48103	10/29/2001		3.2
48103	12/20/2001		3.2
48103	5/16/2002		3.2
48103	1/6/2007		3.1
48103	1/27/2006		3.1
48103	9/21/2000	<	0.3
48103	9/21/2000	<	0.3
48103	8/7/2000	<	0.3
48103	3/4/2006		3.2
48103	4/22/2006		3.2
48103	2/15/2006		3.2
48103	2/4/2006		3.2
48103	10/17/2008		3.1
48103	3/15/2008		3.1
48103	3/5/2009		3.4
48103	8/20/2001		3.3
48103	11/16/1996		3.3
48103	2/12/1999		3.3
48103	1/26/2001	<	0.3
48103	2/9/2001	<	0.3
48103	7/5/1994		3.1
48103	10/30/2002		3.3
48103	3/10/2003		3.3
48103	2/18/2004		3.3
48103	11/16/2006		3.2
48103	11/15/2007		3.2
48103	6/14/1999	<	0.3
48103	6/21/1999	<	0.3
48103	6/19/1999	<	0.3
48103	12/10/2004		3.3
48103	2/6/2006		3.3
48103			

	2/42/2007		2.2
	2/13/2007		3.3
48103	2/8/2006		3.3
48103	2/6/2006		3.3
48103	7/22/2008		3.2
48103	3/15/2008		3.2
48103	12/10/1994		
48103	1/24/2001		
48103	3/6/2009		3.1
48103	1/9/2010		3.1
48103	2/10/2009		3.1
48103	2/4/2009		3.2
48103	8/3/1998		3.1
	2/15/1999		3.1
48103			
48103	10/19/1998		3.0
48103	2/18/1999		3.0
48103	2/22/1999		3.0
48103	11/3/2003		3.0
48103	11/9/2007		3.3
48103	2/8/1999		3.9
48103	2/24/2003		3.9
48103	12/13/2002		3.9
48103	3/28/2003		3.9
48103	6/26/2003		3.9
48103	2/6/2009		3.8
48103	11/29/1995		3.7
48103	10/14/1995		3.7
48103	11/2/2002		3.1
48103	8/17/2009	<	0.3
	2/2/2004		3.9
48103			
48103	1/24/2005		3.9
48103	11/13/2004		3.9
48103	10/16/2006		3.9
48103	1/28/2003		3.7
48103	10/17/2005		3.7
48103	2/14/2005		3.7
48103	11/22/2004		3.7
48103	9/6/2005		3.7
48103	10/31/2005		3.7
48103	2/15/2005		3.0
48103	3/7/2005		3.0
48103	2/6/2004		3.0
48103	12/11/2009	<	0.3
48103	3/30/2006		3.9
48103	11/9/2007		3.9
48103	1/18/1995		3.9
48103	9/10/1999		3.9
48103	1/10/2000		3.9
48103	4/9/2007		3.7
48103	2/9/2006		3.7
48103	2/8/2007		3.7
48103	3/20/2008		3.7
48103	8/17/1999		3.3
48103	4/3/2009		3.3
48103	11/10/2009	<	0.3
48103	11/2/2009	<	0.3
48103	3/2/2009		3.9
48103			

#### AREA RADON INFORMATION

	2/26/2009		3.9	
40402				
48103	6/9/2007		3.7 3.7	
48103		12/14/2007		
48103		2/26/2007		
48103	10/31/2008		3.7	
48103	10/29/2007		3.7	
48103	7/27/2007		3.7	
48103	6/3/1994		3.7	
48103	3/6/2003		3.1	
48103	11/2/2001		3.1	
48103	12/17/2004		3.1	
48103	2/15/2005		3.1	
48103	11/1/2004		3.1	
48103	3/27/1998		3.8	
48103	4/4/2000		3.7	
48103	3/20/2009		3.7	
48103	2/14/2009		3.7	
48103	6/24/2009		3.7	
48103	3/27/2009		3.7	
48103	7/9/1994		3.4	
48103	4/20/1999		3.4	
48103	6/29/2009	<	0.3	
48103	4/15/2009	<	0.3	
48103	10/30/2001		3.8	
48103	3/20/2003		3.8	
48103	12/13/2001		3.8	
48103	12/1/2003		3.8	
48103	8/2/2005		3.8	
48103	5/14/2005		3.8	
48103	11/5/2001		3.6	

Federal EPA Radon Zone for WASHTENAW County: 1

Note: Zone 1 indoor average level > 4 pCi/L.

: Zone 2 indoor average level >= 2 pCi/L and <= 4 pCi/L.

: Zone 3 indoor average level < 2 pCi/L.

Federal Area Radon Information for Zip Code: 48103

Number of sites tested: 25

	Area	Average Activity	% <4 pCi/L	% 4-20 pCi/L	% >20 pCi/L
Living Area - 2nd Floor Not Reported Not Reported Not Reported Not Reported Not Reported A.768 pCi/L 72% 24% 4%	Living Area - 2nd Floor	Not Reported	Not Reported	Not Reported	Not Reported Not Reported 4%

## PHYSICAL SETTING SOURCE RECORDS SEARCHED

#### **TOPOGRAPHIC INFORMATION**

USGS 7.5' Digital Elevation Model (DEM)

Source: United States Geologic Survey

EDR acquired the USGS 7.5' Digital Elevation Model in 2002 and updated it in 2006. The 7.5 minute DEM corresponds to the USGS 1:24,000- and 1:25,000-scale topographic quadrangle maps. The DEM provides elevation data with consistent elevation units and projection.

Current USGS 7.5 Minute Topographic Map Source: U.S. Geological Survey

#### HYDROLOGIC INFORMATION

Flood Zone Data: This data was obtained from the Federal Emergency Management Agency (FEMA). It depicts 100-year and 500-year flood zones as defined by FEMA. It includes the National Flood Hazard Layer (NFHL) which incorporates Flood Insurance Rate Map (FIRM) data and Q3 data from FEMA in areas not covered by NFHL.

Source: FEMA

Telephone: 877-336-2627

Date of Government Version: 2003, 2015

NWI: National Wetlands Inventory. This data, available in select counties across the country, was obtained by EDR in 2002, 2005, 2010 and 2015 from the U.S. Fish and Wildlife Service.

State Wetlands Data: Wetlands Inventory Source: Department of Natural Resources

Telephone: 517-241-2254

#### HYDROGEOLOGIC INFORMATION

AQUIFLOW<sup>R</sup> Information System

Source: EDR proprietary database of groundwater flow information

EDR has developed the AQUIFLOW Information System (AIS) to provide data on the general direction of groundwater flow at specific points. EDR has reviewed reports submitted to regulatory authorities at select sites and has extracted the date of the report, hydrogeologically determined groundwater flow direction and depth to water table information.

#### **GEOLOGIC INFORMATION**

Geologic Age and Rock Stratigraphic Unit

Source: P.G. Schruben, R.E. Arndt and W.J. Bawiec, Geology of the Conterminous U.S. at 1:2,500,000 Scale - A digital representation of the 1974 P.B. King and H.M. Beikman Map, USGS Digital Data Series DDS - 11 (1994).

STATSGO: State Soil Geographic Database

Source: Department of Agriculture, Natural Resources Conservation Service (NRCS)

The U.S. Department of Agriculture's (USDA) Natural Resources Conservation Service (NRCS) leads the national Conservation Soil Survey (NCSS) and is responsible for collecting, storing, maintaining and distributing soil survey information for privately owned lands in the United States. A soil map in a soil survey is a representation of soil patterns in a landscape. Soil maps for STATSGO are compiled by generalizing more detailed (SSURGO) soil survey maps.

SSURGO: Soil Survey Geographic Database

Source: Department of Agriculture, Natural Resources Conservation Service (NRCS)

Telephone: 800-672-5559

SSURGO is the most detailed level of mapping done by the Natural Resources Conservation Service, mapping scales generally range from 1:12,000 to 1:63,360. Field mapping methods using national standards are used to construct the soil maps in the Soil Survey Geographic (SSURGO) database. SSURGO digitizing duplicates the original soil survey maps. This level of mapping is designed for use by landowners, townships and county natural resource planning and management.

#### PHYSICAL SETTING SOURCE RECORDS SEARCHED

#### LOCAL / REGIONAL WATER AGENCY RECORDS

#### FEDERAL WATER WELLS

PWS: Public Water Systems

Source: EPA/Office of Drinking Water

Telephone: 202-564-3750

Public Water System data from the Federal Reporting Data System. A PWS is any water system which provides water to at least 25 people for at least 60 days annually. PWSs provide water from wells, rivers and other sources.

PWS ENF: Public Water Systems Violation and Enforcement Data

Source: EPA/Office of Drinking Water

Telephone: 202-564-3750

Violation and Enforcement data for Public Water Systems from the Safe Drinking Water Information System (SDWIS) after August 1995. Prior to August 1995, the data came from the Federal Reporting Data System (FRDS).

USGS Water Wells: USGS National Water Inventory System (NWIS)

This database contains descriptive information on sites where the USGS collects or has collected data on surface water and/or groundwater. The groundwater data includes information on wells, springs, and other sources of groundwater.

#### STATE RECORDS

Water Well Data

Source: Department of Environmental Quality

Telephone: 517-335-9218

The data in this file was obtained from Wellogic, the Michigan Department of Environmental Quality Statewide Groundwater Database (SGWD). Wellogic contains approximately 425,000 water well records found within the State of Michigan, and although it represents the best available data, it cannot be considered a complete database of all the wells or well records in existence. Locations of verified municipal and private water well sites compiled from Michigan Department of Public Health, Water Well and Pump Records. Available in the following MI counties: Calhoun, Eaton, Genesee, Ingham, Jackson, Kalamazoo, Kent, Midland, Muskegon, Oakland, Ottawaw, Saginaw, St. Clair, Washtenaw.

#### OTHER STATE DATABASE INFORMATION

Michigan Oil and Gas Wells

Source: Department of Environmental Quality

Telephone: 517-241-1528

Locations of oil and gas wells are compiled from permit records on file at the Geological Survey Division (GSD),

Michigan Department of Natural Resources.

#### RADON

State Database: MI Radon

Source: Department of Environmental Quality

Telephone: 517-335-9551 Radon Test Results

Michigan Radon Test Results

Source: Department of Environmental Quality

Telephone: 517-335-8037

These results are from test kits distributed by the local health departments and used by

Michigan residents. There is no way of knowing whether the devices were used properly, whether there are duplicates (or repeat verification) test (i.e., more than one sample per home), etc.

Area Radon Information

Source: USGS

Telephone: 703-356-4020

The National Radon Database has been developed by the U.S. Environmental Protection Agency

(USEPA) and is a compilation of the EPA/State Residential Radon Survey and the National Residential Radon Survey.

The study covers the years 1986 - 1992. Where necessary data has been supplemented by information collected at

private sources such as universities and research institutions.

#### PHYSICAL SETTING SOURCE RECORDS SEARCHED

EPA Radon Zones Source: EPA

Telephone: 703-356-4020

Sections 307 & 309 of IRAA directed EPA to list and identify areas of U.S. with the potential for elevated indoor

radon levels.

#### OTHER

Airport Landing Facilities: Private and public use landing facilities

Source: Federal Aviation Administration, 800-457-6656

Epicenters: World earthquake epicenters, Richter 5 or greater

Source: Department of Commerce, National Oceanic and Atmospheric Administration

Earthquake Fault Lines: The fault lines displayed on EDR's Topographic map are digitized quaternary faultlines, prepared

in 1975 by the United State Geological Survey

#### STREET AND ADDRESS INFORMATION

© 2015 TomTom North America, Inc. All rights reserved. This material is proprietary and the subject of copyright protection and other intellectual property rights owned by or licensed to Tele Atlas North America, Inc. The use of this material is subject to the terms of a license agreement. You will be held liable for any unauthorized copying or disclosure of this material.

# APPENDIX 5 SUPPORTING DOCUMENTATION



#### 727 MILLER AV Ann Arbor, MI 48103 (Property Address)

Parcel Number: 09-09-29-215-077



1 Image / 0 Sketches

#### Property Owner: ANN ARBOR HOUSING COMMISSION

#### **Summary Information**

- > Residential Building Summary
  - Year Built: N/A Bedrooms: 0
  - Full Baths: 1
- Half Baths: 0
- Sq. Feet: N/A
- Acres: 1.314
- > Assessed Value: \$0 | Taxable Value: \$0
- > Property Tax information found

#### Owner and Taxpayer Information

ANN ARBOR HOUSING Owner COMMISSION

727 MILLER AVE Ann Arbor, MI 48103

SEE OWNER INFORMATION Taxpayer

#### General Information for Tax Year 2023

201 201 Commercial	Unit	09 CITY OF ANN ARBOR
ANN ARBOR PUBLIC SCHOOLS	Assessed Value	\$0
No Data to Display	Taxable Value	\$0
3	State Equalized Value	\$0
No Data to Display	Date of Last Name Change	12/23/2014
No Data to Display	Notes	Not Available
No	Census Block Group	No Data to Display
No Data to Display	Exemption	No Data to Display
	ANN ARBOR PUBLIC SCHOOLS  No Data to Display  3  No Data to Display  No Data to Display  No	ANN ARBOR PUBLIC SCHOOLS  No Data to Display  Taxable Value  State Equalized Value  No Data to Display  No Data to Display  No Data to Display  No Census Block Group

#### **Principal Residence Exemption Information**

#### **Homestead Date** No Data to Display

Principal Residence Exemption	June 1st	Final
2023	0.0000 %	-
2022	0.0000 %	0.0000 %

#### **Previous Year Information**

Year	MBOR Assessed	Final SEV	Final Taxable
2022	\$0	\$0	\$0

#### **Land Information**

Zoning Code	R4C	Total Acres	1.314
Land Value	\$372,046	Land Improvements	\$0
Renaissance Zone	No	Renaissance Zone Expiration Date	No Data to Display
ECF Neighborhood	237 Westside Apartments	Mortgage Code	No Data to Display
Lot Dimensions/Comments	No Data to Display	Neighborhood Enterprise Zone	No

	Total Frontage: 0.00 ft	Average Depth: 0.00 ft
No lots found.		
Lot(s)	Frontage	Depth

**Legal Description** 

LOTS 36 37 38 ASSESSORS PLAT NO 20

#### Land Division Act Information

By continuing to use this website you agree to the BS&A Online Terms of Use.  $^{ extbf{X}}$ 

**Date of Last Split/Combine** No Data to Display Number of Splits Left Not Available

Date Form Filed	No Data to Display	Unallocated Div.s of Parent	: 0
Date Created	01/01/0001	Unallocated Div.s Transferr	<b>ed</b> 0
Acreage of Parent	0.00	Rights Were Transferred	No
Split Number	0	Courtesy Split	No
Parent Parcel	No Data to Display		

#### Sale History

Sale Date	Sale Price	Instrument	Grantor	Grantee	Terms of Sale	Liber/Page	Comments
09/25/2014	\$1.00	U	CITY OF ANN ARBOR	ANN ARBOR HOUSING COMMISSION	21-NOT USED/OTHER	5059/311	

#### Building Information - 0 sq ft RANCH, C-BC (Residential)

#### General

Floor Area	0 sq ft	Estimated TCV	Not Available
Garage Area	0 sq ft	Basement Area	0 sq ft
Foundation Size	0 sq ft		
Year Built	No Data to Display	Year Remodeled	No Data to Display
Occupancy	Single Family	Class	С
Effective Age	17 yrs	Tri-Level	No
Percent Complete	100%	Heat	Forced Air w/ Ducts
AC w/Separate Ducts	No	Wood Stove Add-on	No
Basement Rooms	0	Water	Public Water
1st Floor Rooms	0	Sewer	Public Sewer
2nd Floor Rooms	0	Style	RANCH, C-BC
Redrooms	0		

#### **Exterior Information**

Brick Veneer	0 sq ft	Stone Veneer	0 sq ft	
Basement Finish				
busement runtsn				
Recreation	0 sq ft	Recreation % Good	0%	
Living Area	0 sq ft	Living Area % Good	0%	
Walk Out Doors	0	No Concrete Floor Area	0 sq ft	

#### **Plumbing Information**

3 Fixture Bath

Copyright © 2023 BS&A Software, Inc.

<sup>\*\*</sup>Disclaimer: BS&A Software provides BS&A Online as a way for municipalities to display information online and is not responsible for the content or accuracy of the data herein. This data is provided for reference only and WITHOUT WARRANTY of any kind, expressed or inferred. Please contact your local municipality if you believe there are errors in the data.



#### **OWNER/KEY SITE MANAGER QUESTIONNAIRE**

Please provide the following information, if available, before the property visit by the consultant. The key site manager should be a person with good knowledge of the uses and physical characteristics of the property, such as a property manager, building manager, the chief physical plant supervisor, or maintenance supervisor.

Complete pages 1-4. If applicable, provide information described in subsequent pages. If additional pages for response are necessary, please attach to this form.

Beth yaroch	Beth yaroch		th Gar	och		3/23/2023		
Print Name		Signatu	Beth Garoch Signature			Date		
1.0 PROPERTY	INFORMATIO	N						
Property Name Miller Manor			y Identificatio block of Miller	-	Lot or Parcel ID #	÷)		
Property Street Address		City		County		State MI	Zip 48103	
727 Miller Ave		Ann Art	oor		htenaw			
Property Size (Acres)	# Buildings	# Units		# Storie	es	Square F	ootage (total)	
1	1	106		7		74,0000		
Foundation		Property	y Use					
X Slab on Grade	Basement	☐ Com	nmercial 🔲	Industrial 🔀	Other (specify)	apartment rer	ntal & offices	
2022 - extensive repaireplaced. Hallway repaireplaced. Hallway repaired to 2022 - emergency get suppression installed to 2.0 KEY SITE MAKEY Site Manager Name	airs & painting, west nerator replaced & u hroughout resident	t stairwell painted upgraded, upgrades t	to exterior lig as & into unit	hting, pathway	to park at west e	nd of property	y added; Fire	
Marilyn Watson-White			Property & Compliance Specialist		Ann Arbor H	Ann Arbor Housing Commission		
Address 727 Miller Ave			City Ann Arbo	r		State Mi	Zip 48103	
Phone 734.794.6720 x47221		Cell 734.731.4049			Fax 734.994.0781			
Email mwatson@a2gov.org								
3.0 CURRENT P	ROPERTY OW	NER						
Owner Name & Title Jannifer Hall			Compa Maple	iny : Tower LDHA L	_P			
Address			City			State	Zip	
2000 S Industrial			Ann Arbo	or		MI	48104	
Date of Acquisition built in 1971			1			ı	- 1	



4.0 UTILITIES					
Utility	Provider	Utility		Provider	
Electricity	DTE	Fuel Oil	n/a		
Natural Gas	DTE	Steam	n/a		
Sanitary Sewerage	City of Ann Arbor	Potable Wa	ble Water City of Ann Arbor		
Solid Waste Removal (in	ıclude medical waste)	·			
	PERATIONS				
Is the property currently	for any of the following ope	rations? (Check all that ap	ply)		
Manufacturing Oper	ations Gasoline	Service Station	Automobile F	Repair	
Printing Facility	☐ Dry Clea	ning*	Photo Develo	pment	
Junkyard Or Landfill		reatment , Transfer, Storag	<del></del>	•	
,		_			
* If dry cleaning operati	ions currently occur or have	occurred at property, plea	se provide information b	elow	
Describe current operati					
rental property (apartr	nents) and offices				
	ATIONS & OWNERS				
Has the Property ever be	een used for any of the follow	wing operations? <b>(Check a</b> l	ll that apply)		
Manufacturing Oper	ations Gasoline	Service Station	Automobile F	Repair	
Printing Facility	Dry Clea	ning*	Photo Develo	ppment	
☐ Junkyard Or Landfill	☐ Waste Tr	reatment , Transfer, Storag	e ,Disposal, Processing O	r Recycling	
* If dry cleaning operati	ions currently occur or have	occurred at property, plea	se provide information b	elow	
Doscribo proporty usolo	perations prior to the constr	uction of buildings currentl	y at the property:		
vacant land	peracions prior to the constr	oction of bolidings corrella	y at the property.		
Provide previous prope	rty owners, occupants, and		ges as necessary		
Company	Owner/Occupant/ Operator	Dates of Occupancy	Operations	Contact Name & Number	
Ann Arbor Housing	same	1971 to present	rental units & offices	734.794.6720	
Commission /	same	2014 to present	rental units & offices	734.794.6720	
Maple Tower LDHA LP	-				
	-				
	<u> </u>				
<u> </u>		l	I	1	



7.0	7.0 NEIGHBORING OPERATIONS							
Check any operations which occur, or have occurred in the past, at adjoining properties.								
Ma	nufactur	ing Operations	Gasoline Service Stati	on		Automobile Repair		
Prir	nting Fac	cility	Dry Cleaning*			☐ Photo Development		
Jun		r Landfill		ansfer, Sto	rage <b>,</b> Dis	posal, Processing Or Recycling		
8.0	EXIS	TING DOCUMENTA	ATION					
Does th	ne follow	ving documentation exis	t? <i>If yes, please provide c</i>	opies.				
YES	NO			YES	NO			
		ESA Report				Community Right-To-Know Pla	an	
X		Env. Compliance Audi	Reports			Safety Plans		
		Environmental Permit	S			SPCC Plans		
		UST/AST Registration:	5	X		Emergency Preparedness & Pre	evention	Plans
		Underground Injection	Permits			Hydro geologic Reports		
		MSDS				Government Correspondence 8	& Violatio	ons
		Hazardous Waste Gen	erator Notices			Recorded AULs		
		Geotechnical Studies				Environmental Liens		
		Risk Assessments				Other		
9.0	KNO	WN ENVIRONMEN	TAL CONCERNS				YES	NO
Are you aware of any pending, threatened, or past litigation relevant to hazardous substances or petroleum						->-		
produc	t in, on,	or from the property?						
		of any pending, threater ducts in, on, or from the		proceedin	gs releva	ant to hazardous substances or		X
			ernmental agencies regard substances or petroleum p		le violatio	on of environmental laws or		X
				the prope	rty or ad	jacent properties in response		
		ed soil, groundwater, and						X
		of any proposed remedi					X	
			tach pages as necessary. remediation required whe	never dryw	all is dist	turbed		
All en	vironme	ntal testing reports can	be accessed on our websit	e www.a2	gov.org/l	nousing commission		
Ann	Arbor Fi	re Dept. has designated	this building as "shelter in	place"				



Are you aware of any of the following currently or previously located at the subject property?  Check all that apply. If you answer yes to any of the items provide the additional information described on the following pages.						
	Yes Currently	Yes- Previously	No- Never	If Yes, provide additional information in section below		
Underground Storage Tanks			X			
Above Ground Storage Tanks			X			
Electrical transformers or capacitors			X			
Hydraulic equipment, including elevators, dock levelers, lifts, compactors, & balers	X			elevators are hydraulic trash compactor		
Chemical storage (greater than 5 gallons)			X			
Hazardous wastes, including used oil			X			
Wells, including potable water wells, monitoring wells, test wells			X			
Sumps			X			
Pits			X			
Floor drains	X					
Surface water bodies, stornwater discharge, and/or wetlands			X			
Lagoons			X			
Septic sytems			X			
Oil water separators			X			
Drycleaners			X			
Asbestos	X			in drywall compound; remediation required whenever disturbing		
Radon studies/mitigation systems	X					
Lead			X			
Air emissions, including emergency generators, fume hoods, & spray paint booths	X			emergency generator natural gas		
Mold growth and/or water intrusion			X			

# PHASE I ENVIRONMENTAL SITE ASSESSMENT USER QUESTIONNAIRE



#### 1.0 USER INFORMATION

**Directions:** Please provide the following information regarding the future user of the property.

Property Name		Project Number		Date	
Miller Manor				3/23/2023	
	A	<u> </u>	DI 11	<u> </u>	
Person Completing Form	Association with Pro	operty	Phone Nu	mber	
beth yaroch	Deputy Director		734.794.6	5720x47206	
Purpose of Conducting Phase I ESA (purchase,	, re-fi, leasing, pre-sale	le info., etc.)			
to release grant funds					
Purchasing / Leasing Entity L		Lender, if applicable			
Maple Towers LDHA LP					
Describe any known site history operations ar	nd/or occupants				
Built as HUD Public Housing & offices in 1971	L; Has remained in this	s use since then; converted	d to RAD - F	PBV in 2014	

#### 2.0 PROPERTY INFORMATION

**Directions:** Please answer all questions (1-6) to the best of your knowledge and in good faith. Mark the column corresponding to the appropriate response. If "yes" please provide further info in Comments. Note: *U-NR* indicated "*Unknown*" or "*No Response*".

	QUESTION		NER/OCO	CUPANT	COMMENTS
		Yes	No	U-NR	
1.	Did a search of land title records (or judicial records where appropriate) dating back to at least 1980 identify any environmental liens filed or recorded against the subject property?			х	
2	Did a search of land title records (or judicial records where appropriate) identify any Activity Use Limitations (AULs), such as engineered controls, land use restrictions or institutional controls that are in place at the subject property and/or have been filed or recorded against the subject property under federal, tribal, state or local law?			х	

# PHASE I ENVIRONMENTAL SITE ASSESSMENT USER QUESTIONNAIRE



QUESTION			NER/OCO	CUPANT	COMMENTS
		Yes	No	U-NR	
3	Do you have any specialized knowledge or experience related to the subject property or nearby properties? For example, are you involved in the same line of business as the current or former occupants of the subject property or an adjoining property so that you would have specialized knowledge of the chemicals and processes used by this type of business?	x			residential housing - apartments and single family homes
4	a. Does the purchase price being paid for the subject property reasonably reflect the fair market value?			х	
	b. If you conclude that there is a difference, have you considered whether the lower purchase price is because contamination is known or believed to be present at the subject property?			х	
5.	Are you aware of commonly known or reasonably ascertainable information about the subject property that would help the environmental professional to identify conditions indicative of releases or threatened releases? For example, a. Do you know the past uses of the subject property?	Х			
	b. Do you know of specific chemicals that are present or once were present at the subject property?	Х			
	c. Do you know of any spills or chemicals releases that have taken place at the subject property?		Х		
	d. Do you know of any environmental cleanups that have taken place at the Subject property		Х		
6.	Based on your knowledge and experience related to the subject property, are there any obvious indicators that point to the presence or likely presence of releases at the subject property?		х		

Please return completed questionnaire to info@ergrp.net or fax to 248-924-3108.

#### E309023-032223 - FOIA Request

#### Message History (3)

On 3/27/2023 9:55:18 AM, EGLE FOIA Request Center wrote:

**Subject:** FOIA Request :: E309023-032223

**Body:** 

March 27, 2023

Reference Number: E309023-032223

Mr. Donald Klingler ABF Environmental 28200 Orchard Lake Road, Suite 101 Farmington Hills, MI 48334

Dear Mr. Klingler:

This notice responds to your request for records received by the Department of Environment, Great Lakes, and Energy (EGLE), requesting information under the Freedom of Information Act (FOIA), MCL 15.231 et sea.

The request was written as follows:

- **Describe the Record(s) Requested:** Any records associated with environmental contamination from USTs or any other sources, and any records associated with generating or storing hazardous waste or hazardous materials.
- O Address of Requested Site: 727 Miller Road, Ann Arbor

The purpose of the FOIA is to provide the public with access to existing, nonexempt public records of public bodies. After a search, to the best of this public body's knowledge, information, and belief, the public record(s) do not exist as described by you, or by another name or description reasonably known to the public body; therefore, your request to examine or receive a copy of the documents described above is denied.

As to the denial, under Section 10 of the FOIA, MCL 15.240, EGLE is obligated to inform you that you may do the following:

- 1) Appeal this decision in writing to the Senior Deputy Director, EGLE, P.O. Box 30473, Lansing, Michigan 48909-7973. The writing must specifically state the word "appeal" and identify the requester's reason or reasons for the reversal of the denial. The Senior Deputy Director, or her delegated designee, must respond to the appeal within 10 business days of its receipt. Under unusual circumstances, the time for response to the appeal may be extended by 10 business days.
- 2) Commence a civil action in the Court of Claims within 180 days after the date of the final determination to partially deny the request. If you prevail in such an action, the court is to award reasonable attorney fees, costs, and disbursements, and possible damages.

If you have questions concerning this matter, please access your online account and reply to this message there. To review a copy of EGLE's FOIA policy and procedure, public written summary, and several online databases, go to www.michigan.gov/eglefoia.

Kind regards,

**EGLE FOIA** 



On 3/23/2023 8:05:20 AM, EGLE FOIA Request Center wrote:

**Subject:** Confirmation of FOIA Request:: E309023-032223

**Body:** 

Mr. Klingler:

Thank you for your interest in public records of the Department of Environment, Great Lakes, and Energy (EGLE). Your request, legally received on 3/23/2023, has been assigned reference number E309023-032223 for tracking purposes.

Description of Record(s) Requested: "Any records associated with environmental contamination from USTs or any other sources, and any records associated with generating or storing hazardous waste or hazardous materials."

Address of Requested Site: 727 Miller Road, Ann Arbor

EGLE will respond to a request within 5 business days. If necessary, the Department may issue an extension for up to 10 additional business days.

To monitor the progress of your request, please follow the link below. You will receive an email when your request has been completed.

#### FOIA Request Center

To review a copy of EGLE's FOIA policy and procedure, public written summary, and several online databases, go to www.michigan.gov/eglefoia

EGLE FOIA



On 3/22/2023 1:59:14 PM, Donald Klingler wrote:	
Request Created on Public Portal	





#### CITY OF ANN ARBOR, MICHIGAN

301 E. Huron Street, P.O. Box 8647, Ann Arbor, Michigan 48107-8647

Phone (734)794-6140 Fax (734)994-8296

www.a2gov.org

City Clerk

April 03, 2023

Donald A Klingler 28003 Center Oaks Court Suite 106 Wixom, Michigan 48393 Via Email: donald.klingler@ergrp.net

Subject: Freedom of Information Act Request received March 31, 2023 1882 A Klingler

Dear Donald A Klingler:

I am responding to your attached request under the Michigan Freedom of Information Act received March 31, 2023. Your request is denied to the extent that the records do not exist.

If you receive written notice that all or a portion of your request has been denied, then under Sec. 10 of the Freedom of Information Act (FOIA) and Sec. 16 of the City's FOIA Procedures and Guidelines you may, at your option, either 1) submit to the City Administrator, within 180 days of the date of this response, a written appeal that specifically states the word "appeal" and identifies the reason(s) for reversal of the denial; or 2) commence a civil action in the Washtenaw County Circuit Court to compel the City's disclosure of the record. If, after judicial review, the circuit court determines that the City has not complied with the Act and orders disclosure of all or a portion of a public record, you may be awarded reasonable attorney's fees and damages as specified under the FOIA.

The City's FOIA Procedures and Guidelines and Written Public Summary are available online at <a href="https://www.a2gov.org/FOIA">www.a2gov.org/FOIA</a>.

If you have any questions concerning this response, please contact the Ann Arbor City Clerk's Office at 734-794-6140.

Sincerely

Jacqueline Beaudry

City Clerk

## FOIA Request - 1882 - A Klingler

Records are for 727 Miller Road (Miller Manor). Interested in Fire Department Records associated with underground storage tanks, spills, hazmat incidents, storage or hazardous materials or waste, flammable liquids

# APPENDIX 6 PROFESSIONAL RESUMES





## DONALD A. KLINGLER SENIOR PROJECT MANAGER

#### **EDUCATION**

B.S. Geological Engineering, Michigan Technological University, 1982

#### **CERTIFICATIONS**

State of Michigan Construction Storm Water Operator No. C-19038

#### **PROFESSIONAL EDUCATION COURSES**

Foster Wheeler Risk Based Corrective Action, 40-Hour Hazardous Waste Site Activities Initial Health and Safety Training, 8-Hour Health and Safety Refresher

#### **PROFESSIONAL EXPERIENCE**

#### **PROFESSIONAL EXPERIENCE: 32 YEARS**

**Environmental Due Diligence and Vapor Mitigation** – Completed due diligence and vapor mitigation at former gasoline station property in SE Michigan including passive venting and installation of vapor barrier after demolishing floor of existing building and constructing building addition.

**Environmental Due Diligence and Vapor Mitigation** – Completed due diligence and vapor mitigation at property with dry cleaner and multi-tenant commercial building. Sub-slab depressurization system installed in occupied tenant space, and vapor barrier installed in dry cleaner building and vacant tenant space.

**Environmental Due Diligence** — Completed due diligence including Phase I/Phase II ESAs, BEAs, and DDCCs associated with development of natural gas compressor station in northern Michigan. Project included 9 parcels up to 35 acres in area spanning two civil townships, and identified impacts from historical production wells and storage areas identified in aerial photograph review.

Part 201 Regulatory Closure of LNAPL Site – Developed investigation strategy for regulatory closure with LNAPL body in place resulting from historical dumping of machine oil into industrial septic system. LNAPL was analyzed for VOCs, SVOCs and metals to evaluate toxicological risk; for carbon chain analysis to determine appropriate TPH analysis; and for fingerprint analysis to determine source. Extent of LNAPL delineated with over 40 soil borings using laser induced fluorescence (LIF) technology. Soil vapor samples were collected to evaluate risk to on-site building and building on adjoining property. Site was granted regulatory closure under Michigan Part 201 program with NAPL Restrictive Covenant.

Remedial Investigation Oversight and Groundwater Modeling – Directed installation of monitoring well network to delineate natural gas condensate release in sand and gravel aquifer at 200 feet. Performed groundwater modeling based on aquifer characteristics and pilot test data to assist in remediation system design and evaluate risk to nearby drinking water wells. Oversaw installation of groundwater recirculation wells screened in multiple zones to depth of 230 feet.

**Utility Worker Exposure Risk Assessment** – Developed strategy to evaluate exposure risk to environmental contamination for utility workers involved in relocating natural gas lines along two 1.5-mile corridors for construction of Gordie Howe International Bridge. Reviewed historical fire insurance maps and city directory listings to evaluate

adjoining property use for evidence of activities associated with hazardous materials or wastes. A total of 32 soil borings were subsequently installed, with locations and contaminants of concern based on the RECs identified in the review. Data from the investigation was used to determine locations where personal protective equipment (PPE) necessary.



# ROBERT T. REICHENBACH, C.P.G. PRESIDENT SENIOR GEOLOGIST

Phone: 248•773•7986

#### **EDUCATION**

B.S. Geology, Western Michigan University, 1985

#### **CERTIFICATIONS**

Certified Professional Geologist, #9090, American Institute of Professional Geologists Certified Underground Storage Tank Professional, #236, State of Michigan Certified Waste Treatment Plant Operator, #W-4176, Classification A-2d, B-3b

#### PROFESSIONAL EDUCATION COURSES

- "Environmental Remediation and Risk Management Conference", Michigan Department of Environmental Quality (MDEQ), October 14, 2015
- "Remediation Workshop", Association of Environmental & Engineering Geologists, September 9, 2015 "Understanding and Accelerating Remediation of Contaminated Groundwater," Regenesis, April 28, 2004
- "8-Hour Health and Safety Refresher," Safety Unlimited Jules Griggs, January 23, 2015
- "Sampling Strategies and Statistics Training for Part 201 Cleanup Criteria," MDEQ
- "Michigan Air Emissions Reporting System (MAERS) Workshop, MDEQ
- "M & A Advisory Services Lead Assessor Course," Environmental Resources Management Group (ERM)
- "Project Management Course," ERM, January 1998
- "Risk Based Corrective Action," Foster Wheeler, July 12, 13, 1995
- "Site Remediation Case Study Michigan Environmental Health Association," Groundwater Conference, October 1991
- "Confined Space Entry Training Course," Competent Entrant, Attendant & Entry Supervisor, Groundwater Technology, Inc., February 9, 1994
- "DOT/HM 126F H.A.Z.M.A.T. Employee Training," Groundwater Technology, Inc.
- "OSHA Excavation and Trenching Safety Regulations, Competent Person Training Seminar," Groundwater Technology, Inc., May 13, 1994
- "Managers Health and Safety Training," Groundwater Technology, Inc.
- "40-Hour Hazardous Waste Site Activities Initial Health and Safety Training," Groundwater Technology, Inc., July 8, 1988
- "Geology Field Studies", San Diego State University, January-April, 1986

#### **PROFESSIONAL EXPERIENCE**

**Petroleum Pipeline Pump Station: Southeast Michigan –** Project Director responsible for completing the final assessment/closure activities for a release of diesel fuel from an aboveground storage tank on the

property during construction of a pipeline pump station. Activities included review of previously collected data, meeting with the regulatory agency representatives, conducting a site assessment, data analysis, and preparation of a No Further Action request on behalf of the PRP for the release.

**Newspaper Production Facility: Midwest United States** – Project Director responsible for completing compliance reporting involving wastewater discharge to the POTW, annual air emissions reporting, preparation of spill prevention, control, and counter-measures, and slug control/spill prevention plans and other associated regulatory compliance services.

**Automotive Service Center: Clinton Township, Michigan** - Project Manager responsible for final assessment and remediation activities of multiple releases of fuels from leaking underground storage tanks and historic operations at a former automotive service facility.

The Michigan Department of Environment Great Lakes and Energy (EGLE) was the responsible for addressing the environmental impacts of the site as a result of a bankruptcy of the former property owner.

The overall project goal was to eliminate free product from the groundwater and reduce the sources contributing to the groundwater contamination. A total of 49,535.26-tons of petroleum contaminated soil were excavated and disposed of at a Class II landfill. A total of 1,052,865-gallons of groundwater were treated and discharged to the sanitary sewer system. Removal of petroleum contaminated soil by excavation and dewatering petroleum impacted groundwater significantly reduced the levels of contamination at the Former Montgomery Ward site.

Solid Waste Landfill: Waterford, Michigan - Administration of the contract on behalf of the State of Michigan and evaluation of the monitoring and maintenance of a leachate pretreatment system. Activities also include leachate discharge monitoring in accordance with a Detroit Water and Sewer Department (DWSD) wastewater discharge permit. The DWSD permit requires semi-annual self-monitoring reports, semi-annual sampling of the system following the accepted time weighted application, and annual site meetings with DWSD personnel. Contaminants of concern related to this site include VOCs, metals, and PFAS compounds. The leachate pre-treatment system was recently modified to address PFAS compounds. The pre-treatment system is sampled on a semi-annual basis for the compounds required by the Great Lake Water Authority (GLWA) Industrial discharge permit and has recently been modified to include PFAS.

This project also includes operation and maintenance of a landfill gas recovery system, reviewing data collected by the service contractor, summarizing gas monitoring results and preparing on a quarterly basis figures that summarize vacuum influence at monitoring locations. Mr. Reichenbach works with the service contractor to assess flare operation, trouble shoot the flare system as needed in order to maximize gas capture and flare operation, directs the contractor to monitor and re-balance the landfill gas collection system, as needed and to the extent practicable, to distribute vacuum to the areas where the system is not currently delivering vacuum.

ERG samples 33 groundwater monitoring wells at this site at regular intervals. Sample analysis includes VOC, metals, and PFAS compounds. The low flow sampling for the PFAS compounds is conducted in accordance with ERG's PFAS Sampling Procedure Matrix.

Former Sanicem Landfill Brownfield Redevelopment, Dutton Corporate Centre, LLC, Auburn Hills, Michigan — Performed due care requirements for this former unregulated landfill facility. This project involved the redevelopment of the former Sanicem Landfill and adjoining property. The proposed site use will be a high technology office and industrial park. The site consisted of approximately 145 acres in Oakland County, Michigan. The landfill was never appropriately lined or capped, nor were adequate leachate collection or methane venting systems installed. The landfill ceased operation in the early 1980s. Based on the results of the preliminary due diligence study, it was determined that the site would be suitable for redevelopment, provided the appropriate remedial measures and due care obligations were instituted. Currently Mr. Reichenbach manages landfill gas monitoring/venting, leachate collection and treatment, compliance with the POTW discharge permit, soil erosion control, and ongoing monitoring and reporting.

State of Michigan Statewide Expanded TRIAGE (SWET) Program — Project support/data QA/QC review for State of Michigan LUST TRIAGE projects. Environmental Resources Group, LLC (ERG) was retained by the Michigan Department of Technology, Management and Budget (DTMB) to provide limited site investigation and sampling services on behalf of the EGLE under their Expanded Triage Program (ETP). The SWET projects involve targeted investigations of several orphan LUST sites to determine current environmental conditions and remaining risks posed by any contamination. The limited site investigation activities performed by ERG included geophysical and subsurface drilling as well as soil and groundwater sampling activities performed in accordance with a work plan prepared for and approved by the EGLE for multiple orphan LUST sites in the Kalamazoo and Warren District areas. Upon completion of the field work, ERG provided the SWET program coordinator and district project managers with a summary report of each site's investigation activities.

**Municipal Government-Keego Harbor DPW: Southeast Michigan** - Senior Project Manager responsible for final assessment/closure activities for a release of gasoline from a leaking underground storage tank. Activities included subsurface assessment, development of a corrective action plan and implementation of a groundwater monitoring plan.

Manufacturing Company-Lyon Gear: Rochester, Michigan - Senior Project Manager responsible for completing a spill prevention control and countermeasures (SPCC) plan for an industrial manufacturing client. Project activities included completion of a facility audit to review chemical, oil and waste storage practices, completion of the draft SPCC plan and review and approval of same by a professional engineer. Mr. Reichenbach completed the facility walk-through, recommended some improvements and finalized the SPCC plan. The company is now working toward ISO 14001 certification of which the SPCC plan was a requirement.

**Automotive Supplier: Rochester, Michigan** – Project Director responsible for completing the closure-inplace of three unregulated underground storage tanks (USTs) which were buried beneath the facility's interior floor. Mr. Reichenbach was responsible for direction of contractors during UST location and cleaning activities. He directed personnel to collect samples from beneath each UST for analysis in a laboratory. Following sample collection, the USTs were filled with inert fill and the floor was replaced.

**Publishing: Mid-Michigan** - Regulatory compliance support including SPCC plan preparation, air emissions inventory/reporting, air permits and interfacing with the applicable regulatory agencies for a daily major newspaper production facility. Mr. Reichenbach also supplies regulatory compliance services related to wastewater discharge at the facility. Site assessment/site remediation activities were completed at this facility by Mr. Reichenbach in the mid-1990s.

**Petroleum Spill:** Luna Pier, Michigan - Senior Project Manager responsible for initial and final assessment activities for a release of gasoline and diesel fuel to the subsurface via a breach in a petroleum distribution pipe. Abatement activities included subsurface assessment and development of a corrective action plan to remediate the impacted soil and groundwater to acceptable levels protective of surface water. The remediation of this site involved the excavation and removal of severely impacted soil, deployment of a dual-phase soil vapor extraction system, free product recovery and injection of oxygen releasing compounds. Emergency response activities were coordinated with EGLE, USEPA and US Coast Guard.

**EGLE Project Management Contract: Romulus, Michigan - ERG's** Senior Project Manager responsible for direction of final assessment, completion of a feasibility analysis of remedial options, implementing corrective action involving excavation, dewatering and deployment of oxygen releasing compounds. The Part 201 project was completed for the State of Michigan under the project management program. Mr. Reichenbach's role was as a professional consultant. Mr. Reichenbach was responsible for all soil and groundwater characterization, development of a corrective action plan, preparation of a bid package and selection of trade contractors for the remedial activities and coordinating remedial activities. Activities were culminated with the submittal of an activity report summarizing the site project activities.

Multi-Site Divestment Project: Southeast Michigan - Senior Project Manager responsible for completing real estate divestiture assessments at 26 locations in the metropolitan Detroit area. The site assessments commenced at intervals of four sites per week and work was completed for all 26 properties in a period of three months. The site assessments involved placement and installation of an average of six soil borings/monitoring wells per location. Mr. Reichenbach collected soil and groundwater samples from each soil boring/monitoring well. Following receipt of the analytical results, Mr. Reichenbach prepared site divestment assessment reports for each property. Mr. Reichenbach supervised five full-time professional staff (four senior scientists and one project manager) to complete this assignment. All project personnel were required to attend two 8-hour client specific health and safety training sessions for this project. The clients schedule was achieved and all work was completed without a health or safety incident.

Multi-Site Phase I Environmental Site Assessments: Southeast Michigan - Senior Project Manager responsible for completing phase I environmental site assessments (ESAs) at 13 locations in the metropolitan Detroit area. The phase I ESAs were completed for all 13 locations in a 30-day period. The assessments were completed in accordance with the ASTM standard for phase I ESAs. The client required that reports be completed in a specified format and two levels of client review were completed prior to reports being finalized. Mr. Reichenbach dedicated five professionals to this project to meet the client's short timeline for completion of the project.

Multiple Water Supply - Residential: Southeast Michigan - Coordinate test well installation, aquifer testing, sampling and analysis as part of a water supply evaluation. Complete hydrogeological data

evaluation and groundwater quality assessment for the purpose of supplying drinking water for large residential developments. The assessments were completed in accordance with the EGLE and local health department requirements for water quality and quantity.

Plastic Recycling Company: Livingston County, Michigan - Senior Project Manager responsible for completing a Phase I ESA and, if necessary, a baseline environmental assessment (BEA) for an industrial property. During the completion of the Phase I ESA, Mr. Reichenbach determined the property met the definition of a "facility" due to former manufacturing operations. Mr. Reichenbach was contracted to complete a BEA for the property on behalf of our client, the purchaser, to obtain liability protection for the existing contamination. Mr. Reichenbach also prepared a due care plan for our client which was included with the BEA. This site is currently being utilized by Mr. Reichenbach's client as a warehouse.

**Private Airport: Southeast Michigan -** Mr. Reichenbach was contacted by the owner of a private small to medium-sized airport to review available project files pertaining to a release of jet fuel. The property was being sold and the client negotiated that remediation of impacted areas on the property would be completed by the purchaser with funding from an escrow account established by the owner. Our role expanded to review the remediation (excavation) activities taking place. It was determined that the purchaser substantially over-excavated the property. Mr. Reichenbach was then required to assist with negotiating, on behalf of the property owner, an appropriate settlement for expenditures.

**Insurance Provider: Multiple Claims** - Mr. Reichenbach was contracted by a major insurance company to perform ongoing reviews of several environmental claims related to the release of petroleum compounds at leaking underground storage tank sites. As the project manager responsible for completing the review of these projects, advised the client on payment, billing rates, project direction, technical aspects and allocation of expenditures.

**Dry Cleaning Facility: Canton, Michigan** - Senior Project Manager responsible for negotiating and implementing a Part 201 closure plan with the EGLE on behalf of a dry cleaning company. Mr. Reichenbach saved the client a substantial amount of money by negotiating with the regulatory agency to reduce the amount of investigation required, as well as eliminating some rework requested by the agency. Mr. Reichenbach implemented the work plan completed the field activities, which involved investigation of utility corridors at the property. Following receipt of the results of the Part 201 investigation, regulatory closure was obtained for this property.

**Former Manufacturing Facility: Shelby, Oceana County, Michigan** - Senior Project Manager responsible for completing a BEA for a former manufacturing facility. The property was classified as a leaking underground storage tank site, which was known by our client prior to our involvement. Mr. Reichenbach completed a Category N BEA for the property on behalf of our client, the purchaser, to obtain liability protection for the existing contamination that had resulted from the leaking underground storage tank. Mr. Reichenbach also prepared a due care plan for our client which was included with the BEA.

**Active Distribution Center: Dearborn, Michigan -** Senior Project Manager responsible for direction of final assessment and implementation of corrective action involving excavation and dewatering. Mr. Reichenbach directed removal of impacted soil and groundwater from four separate locations on the property. The site was impacted by historic industrial activities associated with previous property uses. Additionally, the site was impacted by a release of diesel fuel resulting from a leaking underground storage

tank. Activities were completed and each area was characterized to confirm that closure was possible. Mr. Reichenbach's closure was approved by the EGLE.

**Residential Development: Brighton, Michigan** - Senior Project Manager responsible for completion of a residential water supply evaluation for a multi-unit development in Brighton, Michigan. Mr. Reichenbach was responsible for coordinating drilling and analytical services, determining the areas of investigation, and data review. He completed an environmental assessment of the surrounding area to determine potential sources of groundwater contamination. The successful evaluation offered the client the ability to move forward with the development plans. The evaluation was approved by the local unit of government and the EGLE.

**Automotive Dealership: Michigan** - Senior Project Manager responsible for completion of assessment and remediation of petroleum and solvent contamination in Michigan. Mr. Reichenbach was responsible for coordinating drilling and analytical services, determining the areas of investigation, and data review. He completed a feasibility analysis to remedy the site and implemented the remediation activities.

#### **EMPLOYMENT**

Environmental Resources Group, LLC. (Principal Geologist), 2009 to Present

Wiley Professional Services LLC (Senior Project Manager/Environmental Services L

Wilcox Professional Services, LLC (Senior Project Manager/Environmental Services Manager), 2009 to 2013

Geo Trans, Inc./Tetra Tech, Inc. (Senior Geologist/Midwest Marketing Manager), 2007 to 2009

BCI Engineers And Scientists, Inc., formerly Insight Environmental Services, Inc. (Senior Geologist/Service Area Manager), 2000 to 2007

Environmental Resources Management-Midstates (Branch Manager), 1997 to 2000

Fluor Daniel GTI, Inc., Formerly Groundwater Technology, Inc., (Operations Manager/Project Manager/Geologist), 1986 to 1997

#### **PROFESSIONAL AFFILIATIONS**

American Institute of Professional Geologists-Michigan Chapter Engineering Society of Detroit
Michigan Association of Environmental Professionals
Michigan Cleaners Association
Michigan Manufacturers Association
Michigan Petroleum Association
Muskegon Area Chamber of Commerce
Huron Valley Chamber of Commerce
West Michigan Air and Waste Management Association
Society of American Military Engineers

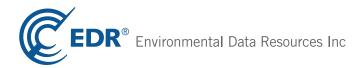
Miller Manor 727 Miller Road Ann Arbor, MI 48103

Inquiry Number: 7279986.2s

March 31, 2023

# **EDR Vapor Encroachment Screen**

**Prepared using EDR's Vapor Encroachment Worksheet** 



#### **TABLE OF CONTENTS**

SECTION	PAGE
Executive Summary	ES1
Primary Map	2
Secondary Map	3
Map Findings	4
Record Sources and Currency	GR-1

# **Thank you for your business.** Please contact EDR at 1-800-352-0050 with any questions or comments.

#### **Disclaimer - Copyright and Trademark Notice**

The EDR Vapor Encroachment Worksheet enables EDR's customers to make certain online modifications that effects maps, text and calculations contained in this Report. As a result, maps, text and calculations contained in this Report may have been so modified. EDR has not taken any action to verify any such modifications, and this report and the findings set forth herein must be read in light of this fact. Environmental Data Resources shall not be responsible for any customer's decision to include or not include in any final report any records determined to be within the relevant minimum search distances.

This report contains information obtained from a variety of public and other sources reasonably available to Environmental Data Resources, Inc. It cannot be concluded from this Report that coverage information for the target and surrounding properties does not exist from other sources. NO WARRANTY EXPRESSED OR IMPLIED, IS MADE WHATSOEVER IN CONNECTION WITH THIS REPORT. ENVIRONMENTAL DATA RESOURCES, INC. SPECIFICALLY DISCLAIMS THE MAKING OF ANYSUCH WARRANTIES, INCLUDING WITHOUT LIMITATION, MERCHANTABILITY OR FITNESS FOR A PARTICULAR USE OR PURPOSE. ALL RISK IS ASSUMED BY THE USER. IN NO EVENT SHALL ENVIRONMENTAL DATA RESOURCES, INC. BE LIABLE TO ANYONE, WHETHER ARISING OUT OF ERRORS OR OMISSIONS, NEGLIGENCE, ACCIDENT OR ANY OTHER CAUSE, FOR ANY LOSS OR DAMAGE, INCLUDING, WITHOUT LIMITATION, SPECIAL, INCIDENTAL, CONSEQUENTIAL, OR EXEMPLARY DAMAGES.ANY LIABILITY ON THE PART OF ENVIRONMENTAL DATA RESOURCES, INC. IS STRICTLY LIMITED TO A REFUND OF THE AMOUNT PAID FOR THIS REPORT. Purchaser accepts this report "AS IS". Any analyses, estimates, ratings, or risk codes provided in this report are provided for illustrative purposes only, and are not intended to provide, nor should they be interpreted as providing any facts regarding, or rediction or forecast of, any environmental risk for any property. Only a Phase I Environmental Site Assessment performed by an environmental professional can produce information regarding the environmental risk for any property. Additionally, the

Copyright 2023 by Environmental Data Resources, Inc. All rights reserved. Reproduction in any media or format, in whole or in part, of any report or map of Environmental Data Resources, Inc., or its affiliates, is prohibited without prior written permission.

information provided in this Report is not to be construed as legal advice.

EDR and its logos (including Sanborn and Sanborn Map) are trademarks of Environmental Data Resources, Inc. or its affiliates. All other trademarks used herein are the property of their respective owners.

A search of available environmental records was conducted by EDR. The report was designed to assist parties seeking to meet the search requirements of the ASTM Standard Practice for Assessment of Vapor Encroachment into Structures on Property Involved in Real Estate Transactions (E 2600).

STANDARD ENVIRONMENTAL RECORDS	Default Area of Concern (Miles)*	property	1/10	> 1/10
Lists of Federal NPL (Superfund) sites	1.0	0	0	0
Lists of Federal Delisted NPL sites	1.0	0	0	0
Lists of Federal sites subject to CERCLA removals and CERCLA orders	0.5	0	0	0
Lists of Federal CERCLA sites with NFRAP	0.5	0	0	0
Lists of Federal RCRA facilities undergoing Corrective Action	1.0	0	0	0
Lists of Federal RCRA TSD facilities	0.5	0	0	0
Lists of Federal RCRA generators	0.25	1	0	0
Federal institutional controls / engineering controls registries	0.5	0	0	0
Federal ERNS list	0.001	0	0	-
Lists of state- and tribal (Superfund) equivalent sites	not searched	-	-	-
Lists of state- and tribal hazardous waste facilities	1.0	0	0	0
Lists of state and tribal landfills and solid waste disposal facilities	0.5	0	0	0
Lists of state and tribal leaking storage tanks	0.5	0	0	0
Lists of state and tribal registered storage tanks	0.25	0	0	0
State and tribal institutional control / engineering control registries	0.5	0	0	0
Lists of state and tribal voluntary cleanup sites	0.5	0	0	0
Lists of state and tribal brownfield sites	0.5	0	0	0

#### ADDITIONAL ENVIRONMENTAL RECORDS

Local Brownfield lists	0.5	0	0	0
Local Lists of Landfill / Solid Waste Disposal Sites	0.5	0	0	0
Local Lists of Hazardous waste / Contaminated Sites	1.0	0	0	0
Local Lists of Registered Storage Tanks	not searched	-	-	-
Local Land Records	0.001	0	0	-
Records of Emergency Release Reports	0.001	0	0	-
Other Ascertainable Records	1.0	4	0	0

#### **EDR HIGH RISK HISTORICAL RECORDS**

EDR Exclusive Records	1.0	0	0	0
Exclusive Recovered Govt. Archives	0.001	0	0	-

#### **EDR RECOVERED GOVERNMENT ARCHIVES**

EDR Exclusive Records	1.0	0	0	0	
Exclusive Recovered Govt. Archives	0.001	0	0	-	

<sup>\*</sup>The Default Area of Concern may be adjusted by the environmental professional using experience and professional judgement. Each category may include several databases, and each database may have a different distance. A list of individual databases is provided at the back of this report.

#### TARGET PROPERTY INFORMATION

#### **ADDRESS**

MILLER MANOR 727 MILLER ROAD ANN ARBOR, MI 48103

#### **COORDINATES**

Latitude (North): 42.284913 - 42° 17′ 5.6835938″ Longitude (West): 83.756697 - 83° 45′ 24.11499″ Elevation: 840 ft. above sea level

#### TARGET PROPERTY SEARCH RESULTS

The target property was identified in the following records.

Site Database(s)

MILLER MANOR ASBESTOS

727 MILLER AVENUE ANN ARBOR, MI 48103

MAPLE TOWER LDHA LP RCRA-VSQG

727 MILLER AVE EPA ID:: MID985612050 ANN ARBOR, MI 48103

ECHO

Registry ID: 110003656847

**FINDS** 

Registry ID:: 110003656847

MILLER MANOR ASBESTOS

727 MILLER AVENUE ANN ARBOR, MI 48103

MILLER MANOR APARTMENTS LEAD

727 MILLER AVENUE ANN ARBOR, MI 48103 WDS

WMD ld: 405093 Site ld: MID985612050

**ASBESTOS** 

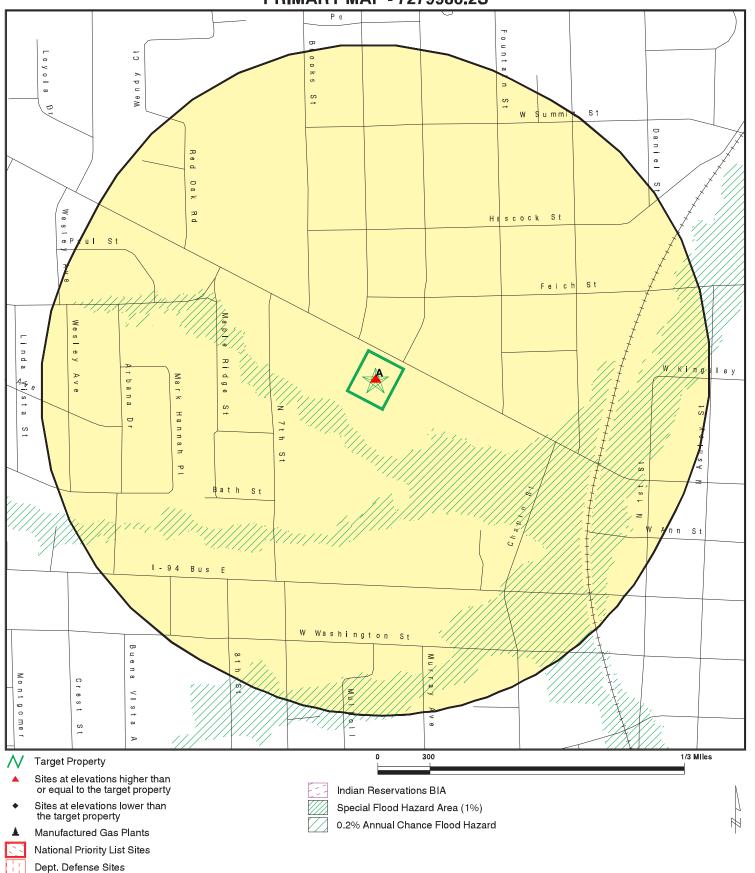
#### SEARCH RESULTS

Unmappable (orphan) sites are not considered in the foregoing analysis.

#### STANDARD ENVIRONMENTAL RECORDS

Name	Address	Dist/Dir	Map ID	Page
MAPLE TOWER LDHA LP  RCRA-VSQG: RCRA-VSQG ECHO: ECHO FINDS: FINDS	727 MILLER AVE	Property	▲ A2	9
ADDITIONAL ENVIRONMENTAL RECORDS				
Name	Address	Dist/Dir	Map ID	Page
MILLER MANOR ASBESTOS: ASBESTOS	727 MILLER AVENUE	Property	▲ A1	8
MAPLE TOWER LDHA LP  RCRA-VSQG: RCRA-VSQG  ECHO: ECHO  FINDS: FINDS	727 MILLER AVE	Property	▲ A2	9
MILLER MANOR ASBESTOS: ASBESTOS	727 MILLER AVENUE	Property	▲ A3	13
MILLER MANOR APARTMENTS  LEAD: LEAD CERT WDS: WDS ASBESTOS: ASBESTOS  EDR HIGH RISK HISTORICAL RECORDS	727 MILLER AVENUE	Property	▲ A4	15
Name	Address	Dist/Dir	Map ID	Page
Not Reported  EDR RECOVERED GOVERNMENT ARCHIVES				
Name	Address	Dist/Dir	Map ID	Page
Not Reported				

#### **PRIMARY MAP - 7279986.2S**



This report includes Interactive Map Layers to display and/or hide map information. The legend includes only those icons for the default map view.

SITE NAME: Miller Manor

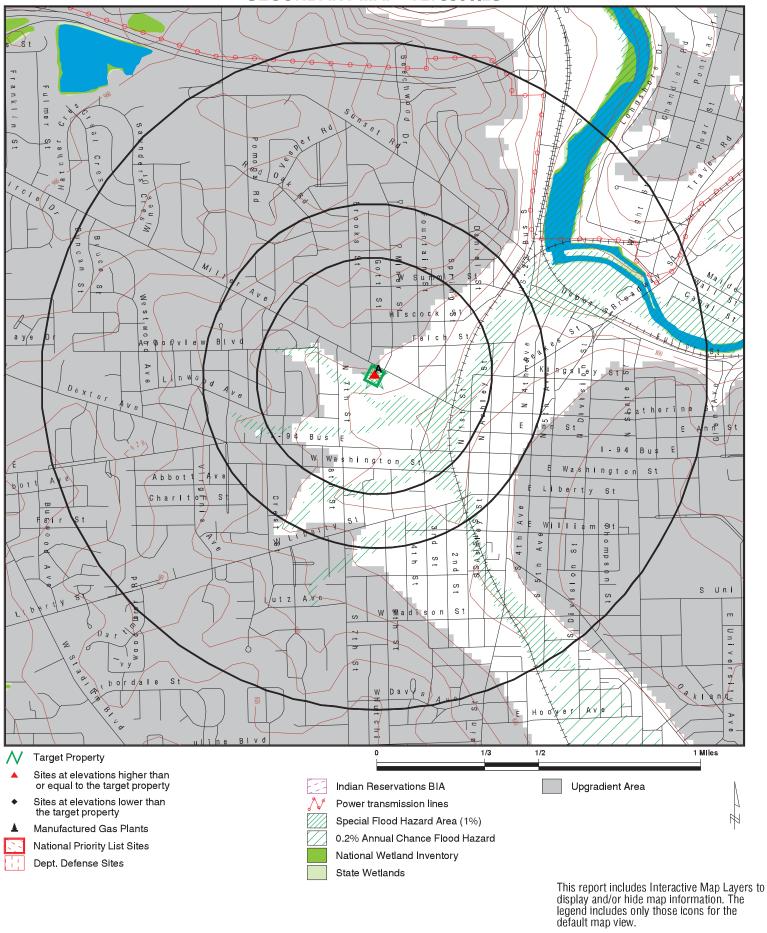
ADDRESS: 727 Miller Road
Ann Arbor MI 48103

CLIENT: Environmental Resources Group, Inc.
CONTACT: Donald A Klingler
INQUIRY #: 7279986.2s

LAT/LONG: 42.284913 / 83.756697 DATE: March 15, 2023 11:47 am

Copyright © 2023 EDR, Inc. © 2015 TomTom Rel. 2015.

#### **SECONDARY MAP - 7279986.2S**



SITE NAME: Miller Manor

ADDRESS: 727 Miller Road
Ann Arbor MI 48103

CLIENT: Environmental Resources Group, Inc. CONTACT: Donald A Klingler INQUIRY #: 7279986.2s

LAT/LONG: 42.284913 / 83.756697 DATE: March 15, 2023 11:45 am

#### **LEGEND**

FACILITY NAME FACILITY ADDRESS, CITY, ST, ZIP			EDR SITE ID NUMBER		
◆ MAP ID#	Direction Distance Range Relative Elevation	(Distance feet / miles) Feet Above Sea Level	ASTM 2600 Record Sources found in this report. Each database searched has been assigned to one or more categories. For detailed information about categorization, see the section of the report Records Searched and Currency.		
Worksheet:					
Comments:  Comments may be added on the online Vapor Encroachment Worksheet.					

DATABASE ACRONYM: Applicable categories (A hoverbox with database description).

MILLER MANOR 727 MILLER AVENUE, ANN ARBOR, MI, 48103		S122251252
▲ A1	Target Property	Other Ascertainable Records
	840 ft. Above Sea Level	

#### Worksheet:

#### **ASBESTOS: Other Ascertainable Records**

Notification ID: 130978

Name: MILLER MANOR
Address: 727 MILLER AVENUE
City,State,Zip: ANN ARBOR, MI 48103

Contractor Name: TURNKEY Environmental Services

Project Number: Cl300/113

Notification Type and Date: Emergency 04/10/2018

 Start Date:
 04/16/2018

 End Date:
 04/19/2018

 Linear Feet:
 Not Reported

Square Feet: 1930

Notification ID: 150291

Name: MILLER MANOR
Address: 727 MILLER AVENUE
City, State, Zip: ANN ARBOR, MI 48103

Contractor Name: Environmental Maintenance Engineers, Inc.

Project Number: 20-580

Notification Type and Date: Emergency 11/25/2020

 Start Date:
 11/26/2020

 End Date:
 11/26/2020

 Linear Feet:
 Not Reported

Square Feet: 10

MAPLE TOWER LDHA LP 727 MILLER AVE, ANN ARBOR, MI, 48103		1000528779
▲ A2	Target Property	Lists of Federal RCRA generators Other Ascertainable Records
	840 ft. Above Sea Leve	

#### Worksheet:

#### RCRA Listings: Lists of Federal RCRA generators

Date Form Received by Agency: 20150604

Handler Name: MAPLE TOWER LDHA LP

Handler Address: 727 MILLER AVE Handler City, State, Zip: ANN ARBOR, MI 48103

EPA ID: MID985612050 LANCE R MITCHELL Contact Name:

Contact Address: Not Reported Contact City, State, Zip: Not Reported Contact Telephone: 734-794-6720 47229 Contact Fax: 734-994-0781

Contact Email: LMITCHELL@A2GOV.ORG

Contact Title: Not Reported

EPA Region: 05 Land Type: Private

Federal Waste Generator Description: Conditionally Exempt Small Quantity Generator

Non-Notifier: Not Reported Biennial Report Cycle: Not Reported Accessibility: Not Reported Active Site Indicator: Handler Activities State District Owner: Not Reported State District: Not Reported 727 MILLER AVE Mailing Address: Mailing City, State, Zip: ANN ARBOR, MI 48103 Owner Name: MAPLE TOWER LDHA LP

Owner Type: Private

Operator Name: MAPLE TOWER LDHA LP

Operator Type: Private Short-Term Generator Activity: No Importer Activity: No Mixed Waste Generator: No Transporter Activity: No Transfer Facility Activity: No Recycler Activity with Storage: No Small Quantity On-Site Burner No Exemption: Smelting Melting and Refining Furnace Exemption: No

**Underground Injection Control:** No Off-Site Waste Receipt: No Universal Waste Indicator: No Universal Waste Destination Facility: No Federal Universal Waste: No

#### MAPLE TOWER LDHA LP, 727 MILLER AVE, ANN ARBOR, MI 48103 (Continued)

Active Site Fed-Reg Treatment Storage and Disposal Facility:

Not Reported

Active Site Converter Treatment storage and Disposal Facility:

Not Reported

Active Site State-Reg Treatment Storage and Disposal Facility:

Not Reported

Active Site State-Reg Handler:

Federal Facility Indicator:

Not Reported

Hazardous Secondary Material

NN

Indicator:

Not Reported Sub-Part K Indicator:

Commercial TSD Indicator: No

Not Reported

Treatment Storage and Disposal Type:

2018 GPRA Permit Baseline: Not on the Baseline 2018 GPRA Renewals Baseline: Not on the Baseline

Permit Renewals Workload Universe: Not Reported Permit Workload Universe: Not Reported Permit Progress Universe: Not Reported Post-Closure Workload Universe: Not Reported Closure Workload Universe: Not Reported

202 GPRA Corrective Action

Baseline:

Corrective Action Workload Universe: No Subject to Corrective Action Universe: No Non-TSDFs Where RCRA CA has Been Imposed Universe:

TSDFs Potentially Subject to CA Under 3004 (u)/(v) Universe:

No

TSDFs Only Subject to CA under Discretionary Auth Universe:

No

Corrective Action Priority Ranking:

No NCAPS ranking

**Environmental Control Indicator:** No Institutional Control Indicator: No Human Exposure Controls Indicator: N/A Groundwater Controls Indicator:

Operating TSDF Universe: Not Reported Full Enforcement Universe: Not Reported

Significant Non-Complier Universe: Unaddressed Significant Non-No

Complier Universe:

Addressed Significant Non-Complier

Significant Non-Complier With a Compliance Schedule Universe:

No

Not Reported Financial Assurance Required: 20150609 Handler Date of Last Change: Recognized Trader-Importer: No Recognized Trader-Exporter: No Importer of Spent Lead Acid Batteries: No Exporter of Spent Lead Acid

Batteries:

No

Not Reported Recycler Activity Without Storage: Manifest Broker: Not Reported

#### MAPLE TOWER LDHA LP, 727 MILLER AVE, ANN ARBOR, MI 48103 (Continued)

Sub-Part P Indicator: No

#### **Hazardous Waste Summary:**

Waste Code: D001

Waste Description: IGNITABLE WASTE

#### **Handler - Owner Operator:**

Owner/Operator Indicator: Owner

Owner/Operator Name: MAPLE TOWER LDHA LP

Legal Status: Private 20140926 Date Became Current: Date Ended Current: Not Reported Owner/Operator Address: Not Reported Owner/Operator City, State, Zip: Not Reported Owner/Operator Telephone: Not Reported Not Reported Owner/Operator Telephone Ext: Owner/Operator Fax: Not Reported Owner/Operator Email: Not Reported

Owner/Operator Indicator: Owner

Owner/Operator Name: CITY OF ANN ARBOR HOUSING COMM

Legal Status: Municipal Date Became Current: 19700101 Date Ended Current: Not Reported Owner/Operator Address: Not Reported Owner/Operator City, State, Zip: Not Reported Owner/Operator Telephone: Not Reported Owner/Operator Telephone Ext: Not Reported Owner/Operator Fax: Not Reported Owner/Operator Email: Not Reported

Owner/Operator Indicator: Operator

Owner/Operator Name: MAPLE TOWER LDHA LP

Legal Status: Private Date Became Current: 20140926 Date Ended Current: Not Reported Owner/Operator Address: Not Reported Owner/Operator City, State, Zip: Not Reported Not Reported Owner/Operator Telephone: Owner/Operator Telephone Ext: Not Reported Owner/Operator Fax: Not Reported Owner/Operator Email: Not Reported

Owner/Operator Indicator: Operator

Owner/Operator Name: CITY OF ANN ARBOR HOUSING COMM

Legal Status:MunicipalDate Became Current:19700101Date Ended Current:Not ReportedOwner/Operator Address:Not ReportedOwner/Operator City,State,Zip:Not Reported

#### MAPLE TOWER LDHA LP, 727 MILLER AVE, ANN ARBOR, MI 48103 (Continued)

Owner/Operator Telephone: Not Reported
Owner/Operator Telephone Ext: Not Reported
Owner/Operator Fax: Not Reported
Owner/Operator Email: Not Reported

#### **Historic Generators:**

Receive Date: 19910502

Handler Name: CITY OF ANN ARBOR HOUSING COMM
Federal Waste Generator Description: Conditionally Exempt Small Quantity Generator

No

State District Owner: Not Reported

Large Quantity Handler of Universal

Waste:

Recognized Trader Importer: No
Recognized Trader Exporter: No
Spent Lead Acid Battery Importer: No
Spent Lead Acid Battery Exporter: No
Current Record: No

Non Storage Recycler Activity: Not Reported Electronic Manifest Broker: Not Reported

Receive Date: 20150604

Handler Name: MAPLE TOWER LDHA LP

Federal Waste Generator Description: Conditionally Exempt Small Quantity Generator

No

State District Owner: Not Reported

Large Quantity Handler of Universal

Waste:

Recognized Trader Importer: No
Recognized Trader Exporter: No
Spent Lead Acid Battery Importer: No
Spent Lead Acid Battery Exporter: No
Current Record: Yes

Non Storage Recycler Activity: Not Reported Electronic Manifest Broker: Not Reported

#### **List of NAICS Codes and Descriptions:**

NAICS Code: 11131

NAICS Description: ORANGE GROVES

NAICS Code: 531110

NAICS Description: LESSORS OF RESIDENTIAL BUILDINGS AND DWELLINGS

#### **Facility Has Received Notices of Violations:**

Violations: No Violations Found

**Evaluation Action Summary:** 

Evaluations: No Evaluations Found

**FINDS: Other Ascertainable Records** 

Registry ID: 110003656847

#### MAPLE TOWER LDHA LP, 727 MILLER AVE, ANN ARBOR, MI 48103 (Continued)

Click Here for FRS Facility Detail

https://ofmpub.epa.gov/frs\_public2/fii\_query\_detail.disp\_program\_facility?p\_registry\_id=110003656847

Report:

#### **Environmental Interest/Information System:**

RCRAInfo is a national information system that supports the Resource Conservation and Recovery Act (RCRA) program through the tracking of events and activities related to facilities that generate, transport, and treat, store, or dispose of hazardous waste. RCRAInfo allows RCRA program staff to track the notification, permit, compliance, and corrective action activities required under RCRA.

The Click here to access additional FINDS: detail in the EDR Site Report. database contains http://www.edrnet.com/srf2/FinalSiteReport.aspx?ID=4tf40NtuCfDd2qS0hSNke9JmuPuCZaAlND6Gd6q2OUqYUSlo3HLhaqS883sckrfe856p9Jjg mFL3XRPktuTJ2N9ZSlaUv4nRtPSfe.2MW0XvNH08U5uYJCeC2ELDdydHk5kTqiJSa73CRhqqSKL7iXkZdetJ4XRJbImTw5uBP5kuz24JXtBbfVV 30i0VwN0E2wsu0TCHT9ngDypd8S4jUqpASvO9YNh3dSccB4KkJDez.BTLJ4Lm9lAnmPXXuMX84bZDCasC1qZlUZNLg4Q765RGq7uH26Ocq0a 4y8t0Yf0U3qy0eeNTa2zzuH5CNY3h.DzjdFv2FHqlaSyY2xrhdESYx2BFkZxeOO7AoJAsmeD4UBPmeumkA5OZyQaY.9YGlzRNc39Bz6V9G3KB hx6hqqUF2 additional records for this site. Please contact your EDR Account Executive for more information.

#### **ECHO: Other Ascertainable Records**

Envid: 1000528779 Registry ID: 110003656847

DFR URL: http://echo.epa.gov/detailed-facility-report?fid=110003656847

Name: MAPLE TOWER LDHA LP

Address: 727 MILLER AVE
City, State, Zip: ANN ARBOR, MI 48103

MILLER MANOR 727 MILLER AVENUE, ANN ARBOR, MI, 48103		S119789825
▲ A3	Target Property	Other Ascertainable Records
	840 ft. Above Sea Level	

#### Worksheet:

#### **ASBESTOS: Other Ascertainable Records**

Notification ID: 143418

Name: MILLER MANOR
Address: 727 MILLER AVENUE
City, State, Zip: ANN ARBOR, MI 48103

Contractor Name: Environmental Maintenance Engineers, Inc.

Project Number: 19-490

Notification Type and Date: Emergency 07/31/2019

 Start Date:
 07/31/2019

 End Date:
 07/31/2019

 Linear Feet:
 Not Reported

Square Feet: 30

Notification ID: 141702

Name: MILLER MANOR
Address: 727 MILLER AVENUE
City, State, Zip: ANN ARBOR, MI 48103

Contractor Name: Environmental Maintenance Engineers, Inc.

Project Number: 19-317

Notification Type and Date: Emergency 05/13/2019

Start Date: 05/14/2019

#### MILLER MANOR, 727 MILLER AVENUE, ANN ARBOR, MI 48103 (Continued)

End Date: 05/14/2019
Linear Feet: Not Reported

Square Feet: 16

Notification ID: 120189

Name: MILLER MANOR
Address: 727 MILLER AVENUE
City, State, Zip: ANN ARBOR, MI 48103

Contractor Name: Environmental Maintenance Engineers, Inc.

Project Number: Not Reported

Notification Type and Date: Emergency 08/04/2016

 Start Date:
 08/05/2016

 End Date:
 08/05/2016

 Linear Feet:
 Not Reported

Square Feet: 15

Notification ID: 146739

Name: MILLER MANOR
Address: 727 MILLER AVENUE
City, State, Zip: ANN ARBOR, MI 48103

Contractor Name: Environmental Maintenance Engineers, Inc.

Project Number: 20-035

Notification Type and Date: Emergency 01/15/2020

 Start Date:
 01/17/2020

 End Date:
 01/17/2020

 Linear Feet:
 Not Reported

Square Feet: 20

Notification ID: 145625

Name: MILLER MANOR
Address: 727 MILLER AVENUE
City, State, Zip: ANN ARBOR, MI 48103

Contractor Name: Environmental Maintenance Engineers, Inc.

Project Number: 19-663

Notification Type and Date: Emergency 10/31/2019

 Start Date:
 10/31/2019

 End Date:
 11/01/2019

 Linear Feet:
 Not Reported

Square Feet: 25

Notification ID: 148826

Name: MILLER MANOR
Address: 727 MILLER AVENUE
City, State, Zip: ANN ARBOR, MI 48103

Contractor Name: Environmental Maintenance Engineers, Inc.

Project Number: 20-347

Notification Type and Date: Emergency 07/20/2020

 Start Date:
 07/21/2020

 End Date:
 07/21/2020

 Linear Feet:
 Not Reported

Square Feet: 12

#### MILLER MANOR, 727 MILLER AVENUE, ANN ARBOR, MI 48103 (Continued)

Notification ID: 128683

Name: MILLER MANOR
Address: 727 MILLER AVENUE
City, State, Zip: ANN ARBOR, MI 48103

Contractor Name: Environmental Maintenance Engineers, Inc.

Project Number: 17-017B

Notification Type and Date: Regular 11/09/2017

 Start Date:
 11/27/2017

 End Date:
 11/27/2017

 Linear Feet:
 Not Reported

Square Feet: 160

Notification ID: 128420

Name: MILLER MANOR
Address: 727 MILLER AVENUE
City, State, Zip: ANN ARBOR, MI 48103

Contractor Name: Environmental Maintenance Engineers, Inc.

Project Number: 17-017

Notification Type and Date: Regular 10/26/2017

Start Date: 11/09/2017
End Date: 11/10/2017
Linear Feet: Not Reported
Square Feet: Not Reported

MILLER MANOR APARTMENTS 727 MILLER AVENUE, ANN ARBOR, MI, 48103		S111939673
	Target Property	Other Ascertainable Records
▲ A4	840 ft. Above Sea Level	

#### Worksheet:

### **ASBESTOS: Other Ascertainable Records**

Notification ID: 159398

Name: MILLER MANOR APARTMENTS

Address: 727 MILLER AVENUE
City, State, Zip: ANN ARBOR, MI 48103

Contractor Name: Environmental Maintenance Engineers, Inc.

Project Number: 22-158

Notification Type and Date: Emergency 04/06/2022

 Start Date:
 04/07/2022

 End Date:
 04/07/2022

 Linear Feet:
 Not Reported

Square Feet: 20

Notification ID: 161125

Name: MILLER MANOR APARTMENTS

Address: 727 MILLER AVENUE
City,State,Zip: ANN ARBOR, MI 48103
Contractor Name: Asbestos Abatement Inc.

#### MILLER MANOR APARTMENTS, 727 MILLER AVENUE, ANN ARBOR, MI 48103 (Continued)

Project Number: 1838

Notification Type and Date: Regular 08/04/2022

 Start Date:
 09/12/2022

 End Date:
 09/23/2022

 Linear Feet:
 Not Reported

Square Feet: 30

Notification ID: 155116

Name: MILLER MANOR APARTMENTS

Address: 727 MILLER AVENUE
City, State, Zip: ANN ARBOR, MI 48103

Contractor Name: Environmental Maintenance Engineers, Inc.

Project Number: 21-435

Notification Type and Date: Emergency 08/31/2021

 Start Date:
 09/01/2021

 End Date:
 09/01/2021

 Linear Feet:
 Not Reported

Square Feet: 24

Notification ID: 152021

Name: MILLER MANOR APARTMENTS

Address: 727 MILLER AVENUE
City, State, Zip: ANN ARBOR, MI 48103

Contractor Name: Environmental Maintenance Engineers, Inc.

Project Number: 21-075C

Notification Type and Date: Emergency 04/07/2021

 Start Date:
 04/08/2021

 End Date:
 04/08/2021

 Linear Feet:
 Not Reported

Square Feet: 20

Notification ID: 152613

Name: MILLER MANOR APARTMENTS

Address: 727 MILLER AVENUE
City, State, Zip: ANN ARBOR, MI 48103

Contractor Name: Environmental Maintenance Engineers, Inc.

Project Number: 21-075D

Notification Type and Date: Emergency 05/10/2021

 Start Date:
 05/10/2021

 End Date:
 05/10/2021

 Linear Feet:
 Not Reported

Square Feet: 12

Notification ID: 152612

Name: MILLER MANOR APARTMENTS

Address: 727 MILLER AVENUE
City, State, Zip: ANN ARBOR, MI 48103

Contractor Name: Environmental Maintenance Engineers, Inc.

Project Number: 21-223

Notification Type and Date: Emergency 05/10/2021

 Start Date:
 05/10/2021

 End Date:
 05/10/2021

#### MILLER MANOR APARTMENTS, 727 MILLER AVENUE, ANN ARBOR, MI 48103 (Continued)

Linear Feet: Not Reported

Square Feet: 15

#### **LEAD CERT: Other Ascertainable Records**

Name: Not Reported
Address: 727 MILLER RD
City,State,Zip: ANN ARBOR, MI

SR #: 4058

Property Type: MULTIPLE FAMILY UNIT

Number Of Bedrooms:
Vear Of Construction:
Last Inspection Date:
Unknown
Last Inspection Type:
Unknown
Inspected By:
Unknown
Hazard Control:
Ves

Address 2: Not Reported Notification Date: Not Reported Start Date: Not Reported End Date: Not Reported Revision #: Not Reported Contractor Name: Not Reported MI Cert # - 1: Not Reported MI Cert # - 2: Not Reported MI Cert # - 3: Not Reported Contact Person - 1: Not Reported Phone # - 1: Not Reported Phone # - 2: Not Reported Phone # - 3: Not Reported Project Supervisor: Not Reported Occupant Type: Not Reported Housing Agency: Not Reported Scope of Work Column1: Not Reported Number of Service: Not Reported Lead Based Paint Present: Not Reported Lead Based Hazards Present: Not Reported

#### Owner:

SR #: 4058

Owner Name/Tele: ANN ARBOR HOUSING COMMISSION, PH: UNKNOWN

Owner Address: UNKNOWN

Owner City/State/Zip: UNKNOWN, MI-UNKNOWN

#### Inspection:

SR #: 4058

Inspection Date: Not Reported Inspection Type: Not Reported Inspected By: Not Reported Phone: Not Reported Hazards Found: Not Reported

#### MILLER MANOR APARTMENTS, 727 MILLER AVENUE, ANN ARBOR, MI 48103 (Continued)

#### **Haz Control:**

SR #: 4058
Start Date: 07/15/2013
End Date: 07/15/2013

Contractor Name Owner: ENVIRONMENTAL MAINTENANCE ENGINEERS INC.

Phone: (313)791-2600
Description: Abatement

#### **WDS: Other Ascertainable Records**

Name: MAPLE TOWER LDHA LP

Address: 727 MILLER AVE
City,State,Zip: ANN ARBOR, MI 48103

Site Id: MID985612050

WMD ld: 405093

Site Specific Name: MAPLE TOWER LDHA LP

Mailing Address: 727 MILLER AVE

Mailing City/State/Zip: 48103

Mailing County: WASHTENAW

St Acronym	Full Name	Government Agency	Gov Date	Arvl. Date	Active Date
ENVIRONMENTAL RECORDS					
Federal NPL site list US NPL US Proposed NPL US NPL LIENS	National Priority List Proposed National Priority List Sites Federal Superfund Liens	EPA EPA EPA	01/25/2023 01/25/2023 10/15/1991	02/03/2023 02/02/2023 02/02/1994	02/28/2023 02/28/2023 03/30/1994
Federal CERCLIS list US SEMS	Superfund Enterprise Management System	EPA	01/25/2023	02/02/2023	02/28/2023
Federal RCRA CORRACTS facilities I US CORRACTS	list Corrective Action Report	EPA	11/21/2022	11/21/2022	12/05/2022
Federal RCRA TSD facilities list US RCRA-TSDF	RCRA - Treatment, Storage and Disposal	Environmental Protection Agency	11/21/2022	11/21/2022	12/05/2022
Federal RCRA generators list US RCRA-LQG US RCRA-SQG US RCRA-VSQG	RCRA - Large Quantity Generators RCRA - Small Quantity Generators RCRA - Very Small Quantity Generators (Formerly Conditionall	Environmental Protection Agency Environmental Protection Agency Environmental Protection Agency	11/21/2022 11/21/2022 11/21/2022	11/21/2022 11/21/2022 11/21/2022	12/05/2022 12/05/2022 12/05/2022
Federal institutional controls / engine US LUCIS US US ENG CONTROLS US US INST CONTROLS	Land Use Controls registries  Land Use Control Information System  Engineering Controls Sites List Institutional Controls Sites List	Department of the Navy Environmental Protection Agency Environmental Protection Agency	11/02/2022 10/27/2022 10/27/2022	11/08/2022 11/16/2022 11/16/2022	01/10/2023 02/09/2023 02/09/2023
Federal ERNS list US ERNS	Emergency Response Notification System	National Response Center, United States Coast	12/12/2022	12/14/2022	12/19/2022
State and tribal - equivalent CERCLIS MI SHWS	This state does not maintain a SHWS list. See the Federal CE	Department of Environment, Great Lakes, and E		10/31/2013	11/20/2013
State and tribal landfill / solid waste of MI SWF/LF	disposal Solid Waste Facilities Database	Department of Environment, Great Lakes, and E	12/15/2022	12/15/2022	03/03/2023
State and tribal leaking storage tank MI LUST US INDIAN LUST R1 US INDIAN LUST R7 US INDIAN LUST R8 US INDIAN LUST R9 US INDIAN LUST R5 US INDIAN LUST R6 US INDIAN LUST R6 US INDIAN LUST R10 US INDIAN LUST R4	Leaking Underground Storage Tank Sites Leaking Underground Storage Tanks on Indian Land	Department of Environment, Great Lakes, and E EPA Region 1 EPA Region 7 EPA Region 8 Environmental Protection Agency EPA, Region 5 EPA Region 6 EPA Region 10 EPA Region 4	11/09/2022 10/19/2022 10/14/2022 11/23/2022 11/23/2022 10/14/2022 11/23/2022 04/20/2022 11/26/2022	12/06/2022 12/06/2022 12/06/2022 12/06/2022 12/06/2022	01/17/2023 03/03/2023 03/03/2023 03/03/2023 03/03/2023 03/03/2023 08/16/2022 03/03/2023

St	Acronym	Full Name	Government Agency	Gov Date	Arvl. Date	Active Date
Sta	te and tribal registered storage tan	ık lists				
MI	UST	Underground Storage Tank Facility List	Department of Licensing & Regulatory Affairs	09/30/2022	11/03/2022	01/24/2023
MI	UST 2	Underground Storage Tank Listing	Department of Licensing & Regulatory Affairs	01/28/2022	02/01/2022	04/25/2022
MI	AST	Aboveground Tanks	Department of Licensing & Regulatory Affairs	07/05/2022	08/11/2022	10/31/2022
US	INDIAN UST R10	Underground Storage Tanks on Indian Land	EPA Region 10	04/20/2022	06/13/2022	08/16/2022
US	INDIAN UST R6	Underground Storage Tanks on Indian Land	EPA Region 6	11/23/2022	12/06/2022	03/03/2023
US	INDIAN UST R9	Underground Storage Tanks on Indian Land	EPA Region 9	11/23/2022	12/06/2022	03/03/2023
US	INDIAN UST R4	Underground Storage Tanks on Indian Land	EPA Region 4	11/23/2022	12/06/2022	03/03/2023
US	INDIAN UST R5	Underground Storage Tanks on Indian Land	EPA Region 5	10/14/2022	12/06/2022	03/03/2023
US	INDIAN UST R1	Underground Storage Tanks on Indian Land	EPA, Region 1	10/19/2022	12/06/2022	03/03/2023
US	INDIAN UST R7	Underground Storage Tanks on Indian Land	EPA Region 7	10/14/2022	12/06/2022	03/03/2023
US	INDIAN UST R8	Underground Storage Tanks on Indian Land	EPA Region 8	11/23/2022	12/06/2022	03/03/2023
US	FEMA UST	Underground Storage Tank Listing	FEMA	10/14/2021	11/05/2021	02/01/2022
Sta	te and tribal institutional control / e	enaineerina control reaistries				
	AUL	Engineering and Institutional Controls	Department of Environment, Great Lakes, and E	11/18/2022	11/22/2022	02/13/2023
Sta	te and tribal voluntary cleanup site	es				
US	INDIAN VCP R7	Voluntary Cleanup Priority Lisitng	EPA, Region 7	03/20/2008	04/22/2008	05/19/2008
US	INDIAN VCP R1	Voluntary Cleanup Priority Listing	EPA, Region 1	07/27/2015	09/29/2015	02/18/2016
Sta	te and tribal Brownfields sites					
MI	BROWNFIELDS	Brownfields and USTfield Site Database	Department of Environment, Great Lakes, and E	08/25/2022	10/18/2022	01/04/2023
MI	BROWNFIELDS 2	Brownfields Building and Land Site Locations	Economic Development Corporation	10/17/2022	10/20/2022	01/04/2023
Oth	er Records					
US	CONSENT	Superfund (CERCLA) Consent Decrees	Department of Justice, Consent Decree Library	09/30/2022	10/21/2022	01/10/2023
US	ROD	Records Of Decision	EPA	01/25/2023	02/02/2023	02/28/2023
US	LIENS 2	CERCLA Lien Information	Environmental Protection Agency	01/25/2023	02/02/2023	02/28/2023
US	DEBRIS REGION 9	Torres Martinez Reservation Illegal Dump Site Locations	EPA, Region 9	01/12/2009	05/07/2009	09/21/2009
MI	SWRCY	Recycling Facilities	Department of Environment, Great Lakes, and E	03/18/2022	03/21/2022	06/16/2022
MI	HIST LF	Inactive Solid Waste Facilities	Department of Environment, Great Lakes, and E	03/01/1997	02/28/2003	03/06/2003
US	SCRD DRYCLEANERS	State Coalition for Remediation of Drycleaners Listing	Environmental Protection Agency	07/30/2021	02/03/2023	02/10/2023
US	PCB TRANSFORMER	PCB Transformer Registration Database	Environmental Protection Agency	09/13/2019	11/06/2019	02/10/2020
US	US AIRS MINOR	Air Facility System Data	EPA	10/12/2016	10/26/2016	02/03/2017
US	US AIRS (AFS)	Aerometric Information Retrieval System Facility Subsystem (	EPA	10/12/2016	10/26/2016	02/03/2017
US	EPA WATCH LIST	EPA WATCH LIST	Environmental Protection Agency	08/30/2013	03/21/2014	06/17/2014
US	LEAD SMELTER 2	Lead Smelter Sites	American Journal of Public Health	04/05/2001	10/27/2010	12/02/2010
US	COAL ASH EPA	Coal Combustion Residues Surface Impoundments List	Environmental Protection Agency	01/12/2017	03/05/2019	11/11/2019
US	LEAD SMELTER 1	Lead Smelter Sites	Environmental Protection Agency	01/25/2023	02/02/2023	02/28/2023
US	US FIN ASSUR	Financial Assurance Information	Environmental Protection Agency	12/13/2022	12/14/2022	03/10/2023
US	2020 COR ACTION	2020 Corrective Action Program List	Environmental Protection Agency	09/30/2017	05/08/2018	07/20/2018
US	US HIST CDL	National Clandestine Laboratory Register	Drug Enforcement Administration	01/06/2023	02/02/2023	02/10/2023
US	FUSRAP	Formerly Utilized Sites Remedial Action Program	Department of Energy	07/26/2021	07/27/2021	10/22/2021
US	COAL ASH DOE	Steam-Electric Plant Operation Data	Department of Energy	12/31/2020	11/30/2021	02/22/2022
US	Delisted NPL	National Priority List Deletions	EPA	01/25/2023	02/02/2023	02/28/2023

St	Acronym	Full Name	Government Agency	Gov Date	Arvl. Date	Active Date
US	SEMS-ARCHIVE	Superfund Enterprise Management System Archive	EPA	01/25/2023	02/02/2023	02/28/2023
US	RCRA NonGen / NLR	RCRA - Non Generators / No Longer Regulated	Environmental Protection Agency	11/21/2022	11/21/2022	12/05/2022
US	HMIRS	Hazardous Materials Information Reporting System	U.S. Department of Transportation	12/13/2022	12/14/2022	03/10/2023
US	DOT OPS	Incident and Accident Data	Department of Transporation, Office of Pipeli	01/02/2020	01/28/2020	04/17/2020
US	US CDL	Clandestine Drug Labs	Drug Enforcement Administration	01/06/2023	02/02/2023	02/10/2023
US	US BROWNFIELDS	A Listing of Brownfields Sites	Environmental Protection Agency	02/23/2022	03/10/2022	03/10/2022
US	DOD	Department of Defense Sites	USGS	06/07/2021	07/13/2021	03/09/2022
US	FEDLAND	Federal and Indian Lands	U.S. Geological Survey	04/02/2018	04/11/2018	11/06/2019
US	FUDS	Formerly Used Defense Sites	U.S. Army Corps of Engineers	11/01/2022	11/10/2022	02/09/2023
US	UMTRA	Uranium Mill Tailings Sites	Department of Energy	08/30/2019	11/15/2019	01/28/2020
US	ODI	Open Dump Inventory	Environmental Protection Agency	06/30/1985	08/09/2004	09/17/2004
US	MINES VIOLATIONS	MSHA Violation Assessment Data	DOL, Mine Safety & Health Admi	11/29/2022	11/30/2022	12/22/2022
US	US MINES	Mines Master Index File	Department of Labor, Mine Safety and Health A	11/07/2022	11/17/2022	02/10/2023
US	US MINES 2	Ferrous and Nonferrous Metal Mines Database Listing	USGS	05/06/2020	05/27/2020	08/13/2020
US	US MINES 3	Active Mines & Mineral Plants Database Listing	USGS	04/14/2011	06/08/2011	09/13/2011
US	PRP	Potentially Responsible Parties	EPA	10/27/2022	11/01/2022	11/15/2022
US	TRIS	Toxic Chemical Release Inventory System	EPA	12/31/2021	11/01/2022	02/09/2023
US	TSCA	Toxic Substances Control Act	EPA	12/31/2016	06/17/2020	09/10/2020
US	FTTS	FIFRA/ TSCA Tracking System - FIFRA (Federal Insecticide, Fu	EPA/Office of Prevention, Pesticides and Toxi	04/09/2009	04/16/2009	05/11/2009
US	FTTS INSP	FIFRA/ TSCA Tracking System - FIFRA (Federal Insecticide, Fu	EPA	04/09/2009	04/16/2009	05/11/2009
US	HIST FTTS	FIFRA/TSCA Tracking System Administrative Case Listing	Environmental Protection Agency	10/19/2006	03/01/2007	04/10/2007
US	HIST FTTS INSP	FIFRA/TSCA Tracking System Inspection & Enforcement Case Lis	Environmental Protection Agency	10/19/2006	03/01/2007	04/10/2007
US	SSTS	Section 7 Tracking Systems	EPA	10/17/2022	10/18/2022	01/10/2023
US	ICIS	Integrated Compliance Information System	Environmental Protection Agency	11/18/2016	11/23/2016	02/10/2017
US	PADS	PCB Activity Database System	EPA	01/20/2022	01/20/2022	03/25/2022
US	MLTS	Material Licensing Tracking System	Nuclear Regulatory Commission	10/26/2022	11/22/2022	12/05/2022
US	RADINFO	Radiation Information Database	Environmental Protection Agency	07/01/2019	07/01/2019	09/23/2019
US	FINDS	Facility Index System/Facility Registry System	EPA	08/03/2022	08/25/2022	10/24/2022
US	RAATS	RCRA Administrative Action Tracking System	EPA	04/17/1995	07/03/1995	08/07/1995
US	RMP	Risk Management Plans	Environmental Protection Agency	04/27/2022	05/04/2022	05/10/2022
US	BRS	Biennial Reporting System	EPA/NTIS	12/31/2019	03/02/2022	03/25/2022
US	PWS	Public Water System Data	EPA	12/17/2013	01/09/2014	10/15/2014
US	INDIAN RESERV	Indian Reservations	USGS	12/11/2013	07/14/2015	01/10/2017
US	INDIAN ODI	Report on the Status of Open Dumps on Indian Lands	Environmental Protection Agency	12/31/2014	12/03/2007	01/24/2008
US	IHS OPEN DUMPS	Open Dumps on Indian Land	Department of Health & Human Serivces, Indian	04/01/2014	08/06/2014	01/29/2015
US	ABANDONED MINES	Abandoned Mines	Department of Interior	12/20/2022	12/20/2022	03/10/2023
MI	AIRS	Permit and Emissions Inventory Data	Department of Environment, Great Lakes, and E	12/07/2022	12/12/2022	03/03/2023
MI	ASBESTOS	Asbestos Notification Listing	Department of Licensing & Regulatory Affairs	01/31/2023	02/09/2023	03/02/2023
MI	BEA	Baseline Environmental Assessment Database	Department of Environment, Great Lakes, and E	11/09/2022	11/09/2022	01/24/2023
MI	CDL	Clandestine Drug Lab Listing	Department of Community Health	10/31/2022	11/08/2022	01/24/2023
MI	COAL ASH	Coal Ash Disposal Sites	Department of Environment, Great Lakes, and E	04/01/2021	04/06/2021	06/24/2021
MI	DEL PART 201	Delisted List of Contaminated Sites	Department of Environment, Great Lakes, and E	08/01/2021	08/01/2013	09/11/2013
MI	DRYCLEANERS	Drycleaning Establishments	Department of Environment, Great Lakes, and E	06/01/2013	07/14/2022	09/11/2013
MI	Financial Assurance 1	Financial Assurance Information Listing	Department of Environment, Great Lakes, and E	09/29/2022	09/30/2022	12/13/2022
MI	Financial Assurance 2	Financial Assurance Information Listing Financial Assurance Information Listing	Department of Environment, Great Lakes, and E	12/06/2022	12/09/2022	03/02/2023
MI	FINANCIAL ASSURANCE 3	Financial Assurance Information Listing  Financial Assurance Information Listing	Department of Licensing & Regulatory Affairs	09/22/2022	10/12/2022	12/29/2022
MI	INVENTORY	Inventory of Facilities	Department of Environment, Great Lakes, and E	10/17/2022	10/12/2022	01/04/2023
IVII	INVENTORT	inventory or radiillies	Department of Environment, Great Lakes, and E	10/17/2022	10/10/2022	01/04/2023

St	Acronym	Full Name	Government Agency	Gov Date	Arvl. Date	Active Date
MI	LEAD CERT	Lead Safe Housing Registry	Department of Community Health	03/25/2020	03/25/2020	06/15/2020
MI	LIENS	Lien List	Department of Environment, Great Lakes, and E	11/17/2022	11/21/2022	12/30/2022
MI	NPDES	List of Active NPDES Permits	Department of Environment, Great Lakes, and E	07/05/2022	09/27/2022	12/13/2022
MI	PART 201	Part 201 Site List	Department of Environment, Great Lakes, and E	10/01/2013	10/03/2014	10/03/2014
MI	PEAS	Pollution Emergency Alerting System	Department of Environment, Great Lakes, and E	09/27/2022	10/18/2022	01/05/2023
MI	UIC	Underground Injection Wells Database	Department of Environment, Great Lakes, and E	10/14/2022	10/19/2022	01/04/2023
MI	WDS	Waste Data System	Department of Environment, Great Lakes, and E	08/11/2022	08/11/2022	10/31/2022
US	PFAS FEDERAL SITES	Federal Sites PFAS Information	Environmental Protection Agency	02/23/2022	03/31/2022	11/08/2022
US	PFAS TSCA	PFAS Manufacture and Imports Information	Environmental Protection Agency	01/03/2022	03/31/2022	11/08/2022
US	PFAS ECHO	Facilities in Industries that May Be Handling PFAS Listing	Environmental Protection Agency	01/03/2022	03/31/2022	11/08/2022
US	AQUEOUS FOAM NRC	Aqueous Foam Related Incidents Listing	Environmental Protection Agency	02/23/2022	03/31/2022	11/08/2022
US	PFAS PART 139 AIRPORT	All Certified Part 139 Airports PFAS Information Listing	Environmental Protection Agency	08/22/2018	10/26/2022	11/08/2022
US	PFAS ECHO FIRE TRAINING	Facilities in Industries that May Be Handling PFAS Listing	Environmental Protection Agency	08/22/2018	03/31/2022	11/08/2022
US	PFAS WQP	Ambient Environmental Sampling for PFAS	Environmental Protection Agency	01/03/2022	03/31/2022	11/08/2022
US	PFAS NPL	Superfund Sites with PFAS Detections Information	Environmental Protection Agency	02/23/2022	07/08/2022	11/08/2022
US	FUELS PROGRAM	EPA Fuels Program Registered Listing	EPA	11/10/2022	11/10/2022	02/09/2023
US	UXO	Unexploded Ordnance Sites	Department of Defense	11/09/2021	10/20/2022	01/10/2023
US	PFAS RCRA MANIFEST	PFAS Transfers Identified In the RCRA Database Listing	Environmental Protection Agency	01/03/2022	03/31/2022	11/08/2022
US	PFAS NPDES	Clean Water Act Discharge Monitoring Information	Environmental Protection Agency	01/03/2022	03/31/2022	11/08/2022
US	PFAS ATSDR	PFAS Contamination Site Location Listing	Department of Health & Human Services	06/24/2020	03/17/2021	11/08/2022
US	MINES MRDS	Mineral Resources Data System	USGS	08/23/2022	11/22/2022	02/28/2023
US	ECHO	Enforcement & Compliance History Information	Environmental Protection Agency	09/25/2022	09/30/2022	12/22/2022
US	DOCKET HWC	Hazardous Waste Compliance Docket Listing	Environmental Protection Agency	05/06/2021	05/21/2021	08/11/2021
US	FEDERAL FACILITY	Federal Facility Site Information listing	Environmental Protection Agency	12/20/2022	12/21/2022	03/10/2023
MI	PFAS	PFAS Contaminated Sites Listing	Department of Environment, Great Lakes & Ener	08/25/2022	11/07/2022	01/24/2023
HIS	TORICAL USE RECORDS					
US	EDR MGP	EDR Proprietary Manufactured Gas Plants	EDR, Inc.			
US	EDR Hist Auto	EDR Exclusive Historical Auto Stations	EDR, Inc.			
US	EDR Hist Cleaner	EDR Exclusive Historical Cleaners	EDR. Inc.			
MI	RGA PART 201	Recovered Government Archive State Hazardous Waste Facilitie	Department of Environment, Great Lakes, and E		07/01/2013	12/24/2013
MI	RGA LF	Recovered Government Archive Solid Waste Facilities List	Department of Environment, Great Lakes, and E		07/01/2013	01/13/2014
MI	RGA LUST	Recovered Government Archive Leaking Underground Storage Tan	Department of Environment, Great Lakes, and E		07/01/2013	12/24/2013
		Control Colored	2 Spartment of Environment, Groat Earloo, and E		3.70172010	, _ ,, _ 0 . 0

#### STREET AND ADDRESS INFORMATION

© 2015 TomTom North America, Inc. All rights reserved. This material is proprietary and the subject of copyright protection and other intellectual property rights owned by or licensed to Tele Atlas North America, Inc. The use of this material is subject to the terms of a license agreement. You will be held liable for any unauthorized copying or disclosure of this material.

# APPENDIX 7 NEPA EVLAUATION



# **Environmental Review for Activity/Project that is Categorically Excluded Subject to Section 58.5**

Pursuant to 24 CFR 58.35(a)

#### **Project Information**

Project Name: Miller Manor

Responsible Entity: Ann Arbor Housing Development Corporation

Project Location: 727 Miller Avenue, Ann Arbor

Description of the Proposed Project [24 CFR 50.12 & 58.32; 40 CFR 1508.25]: Rental Renovations

#### **Level of Environmental Review Determination:**

Categorically Excluded per 24 CFR 58.35(a), and subject to laws and authorities at §58.5:58.35 (a)(1)

#### Compliance with 24 CFR 50.4, 58.5, and 58.6 Laws and Authorities

Compliance Factors: Statutes, Executive Orders, and Regulations listed at 24 CFR §58.5 and §58.6	Are formal compliance steps or mitigation required?	Compliance determinations
STATUTES, EXECUTIVE ORDERS, AND F	REGULATIONS L	ISTED AT 24 CFR 50.4 & 58.6
Airport Hazards  24 CFR Part 51 Subpart D	Yes No	According to the EDR NEPASearch Map Report, the project site is not within 15,000 feet of a military airport or 2,500 feet of a civilian airport. The project is in compliance with Airport Hazards requirement.
Coastal Barrier Resources  Coastal Barrier Resources Act, as amended by the Coastal Barrier Improvement Act of 1990 [16 USC 3501]	Yes No	According to the EGLE Coastal Zone Management List, there are no coastal zone management areas. Therefore, this project has no potential to impact a CBRS Unit and is in compliance with the Coastal Barrier Resources Act.
Flood Insurance  Flood Disaster Protection Act of 1973 and National Flood Insurance Reform Act of 1994 [42 USC 4001-4128 and 42 USC 5154a]	Yes No	The project location is not in a floodplain. Based on the project description the project includes no activities that would require further evaluation under this section. The project does not require flood insurance or is excepted from flood insurance. The project is in compliance with Flood Insurance requirements.

Clean Air  Clean Air Act, as amended, particularly section 176(c) & (d); 40  CFR Parts 6, 51, 93	Yes No	The project location meets National Ambient Air Quality Standards. Based on the project description, this project includes no activities that would require further evaluation under the Clean Air Act. The project is in compliance with the Clean Air Act.
Coastal Zone Management  Coastal Zone Management Act, sections 307(c) & (d)	Yes No	Based on the project description the project does not include any activities that would affect a Coastal Zone. The project is in compliance with the Coastal Zone Management Act.
Contamination and Toxic Substances  24 CFR Part 50.3(i) & 58.5(i)(2)	Yes No	Site contamination was evaluated via on-site inspection of the project site, and review of ready accessible government database of contaminated sites. No on-site or nearby toxic, hazardous, or radioactive substances that could affect the health and safety of project occupants or conflict with the intended use of the property were found. The project is in compliance with contamination and toxic substances requirements.
Endangered Species  Endangered Species Act of 1973, particularly section 7; 50 CFR Part 402	Yes No	This project will have no effect on listed species due to the nature of the activities involved in the project. This project is in compliance with the Endangered Species Act.
Explosive and Flammable Hazards  24 CFR Part 51 Subpart C	Yes No	Based on the project description the project includes no activities that would require further evaluation under this section. The project is in compliance with explosive and flammable hazard requirements.
Farmlands Protection  Farmland Protection Policy Act of 1981, particularly sections 1504(b) and 1541; 7 CFR Part 658	Yes No	This project does not include any activities that could potentially convert agricultural land to a non-agricultural use. The project is in compliance with the Farmland Protection Policy Act.
Floodplain Management  Executive Order 11988, particularly section 2(a); 24 CFR Part 55	Yes No	This project does not occur in a floodplain. The project is in compliance with Executive Order 11988.
Historic Preservation  National Historic Preservation Act of 1966, particularly sections 106 and 110; 36 CFR Part 800	Yes No	The project has no potential to cause any impacts. The project is in compliance with Section 106.

Noise Abatement and Control  Noise Control Act of 1972, as amended by the Quiet Communities Act of 1978; 24 CFR Part 51 Subpart B	Yes No	Based on the project description, this project includes no activities that would require further evaluation of noise regulation. The project is in compliance with the Noise Control Act of 1972.
Sole Source Aquifers  Safe Drinking Water Act of 1974, as amended, particularly section 1424(e); 40 CFR Part 149	Yes No	The project is not located in a sole source aquifer area. The project is in compliance with Sole Source Aquifer requirements. No Sole Source Aquifers are present in the State of Michigan.
Wetlands Protection  Executive Order 11990, particularly sections 2 and 5	Yes No	Based on the project description this project includes no activities that would require further evaluation under this section. The project is in compliance with Executive Order 11990.
Wild and Scenic Rivers  Wild and Scenic Rivers Act of 1968, particularly section 7(b) and (c)	Yes No	This project is not within proximity of a NWSRS river. The project is in compliance with the Wild and Scenic Rivers Act.
it does not require any mitigative requires any formal permit or certification of this part for this.  This categorically excluded activistatutes or authorities listed at Sconsultation/mitigation protocol Grant Funds" (HUD 7015.16) per any funds; OR  This project is not categorically excluded activity statutes or authorities listed at Sconsultation/mitigation protocol Grant Funds" (HUD 7015.16) per any funds; OR	ion for compliant license; Fund (now) EXEMPT ity/project cannuction 58.5 requirements, per Section 58.70 excluded OR, if complete according	erts to <b>EXEMPT</b> per Section 58.34(a)(12), because ince with any listed statutes or authorities, nor is may be committed and drawn down after project; OR ot convert to Exempt status because one or more uires formal consultation or mitigation. Complete publish NOI/RROF and obtain "Authority to Use of and 58.71 before committing or drawing down priginally categorically excluded, is now subject to to Part 58 Subpart E due to extraordinary
Preparer Signature:	du	Date: April 5, 2023

Name/Title/Organization: Christina C. Schroeder, Project Manager, Environmental Resources Group, LLC

This original, signed document and related supporting material must be retained on file by the Responsible Entity in an Environmental Review Record (ERR) for the activity/project (ref: 24 CFR Part 58.38) and in accordance with recordkeeping requirements for the HUD program(s).

**Supporting Documentation Attached** 

Miller Manor 727 Miller Road Ann Arbor, MI 48103

Inquiry Number: 7279986.10s

March 15, 2023

# **EDR NEPASearch™ Map Report**



6 Armstrong Road, 4th floor Shelton, CT 06484 Toll Free: 800.352.0050 www.edrnet.com

# **TABLE OF CONTENTS**

SECTION	<u>PAGE</u>
EDR NEPASearch Description	1
Map Findings Summary	2
Natural Areas	. 3
Historic Sites	19
Flood Plain	31
Wetlands	36
Wetlands Classification System	38
FCC & FAA Sites	42
Key Contacts and Government Records Searched	48

# Thank you for your business.

Please contact EDR at 1-800-352-0050 with any questions or comments.

#### **Disclaimer - Copyright and Trademark Notice**

This Report contains certain information obtained from a variety of public and other sources reasonably available to Environmental Data Resources, LLC. It cannot be concluded from this Report that coverage information for the target and surrounding properties does not exist from other sources. This Report is provided on an "AS IS", "AS AVAILABLE" basis. NO WARRANTY EXPRESS OR IMPLIED IS MADE WHATSOEVER IN CONNECTION WITH THIS REPORT. ENVIRONMENTAL DATA RESOURCES, LLC AND ITS SUBSIDIARIES, AFFILIATES AND THIRD PARTY SUPPLIERS DISCLAIM ALL WARRANTIES, OF ANY KIND OR NATURE, EXPRESS OR IMPLIED, ARISING OUT OF OR RELATED TO THIS REPORT OR ANY OF THE DATA AND INFORMATION PROVIDED IN THIS REPORT, INCLUDING WITHOUT LIMITATION, ANY WARRANTIES REGARDING ACCURACY, QUALITY, CORRECTNESS, COMPLETENESS, COMPREHENSIVENESS, SUITABILITY, MERCHANTABILITY, FITNESS FOR A PARTICULAR PURPOSE, TITLE, NON-INFRINGEMENT, MISAPPROPRIATION, OR OTHERWISE. ALL RISK IS ASSUMED BY THE USER. IN NO EVENT SHALL ENVIRONMENTAL DATA RESOURCES, LLC OR ITS SUBSIDIARIES, AFFILIATES OR THIRD PARTY SUPPLIERS BE LIABLE TO ANYONE FOR ANY DIRECT, INCIDENTAL, INDIRECT, SPECIAL, CONSEQUENTIAL OR OTHER DAMAGES OF ANY TYPE OR KIND (INCLUDING BUT NOT LIMITED TO LOSS OF PROFITS, LOSS OF USE, OR LOSS OF DATA) INFORMATION PROVIDED IN THIS REPORT. Any analyses, estimates, ratings, environmental risk levels, or risk codes provided in this Report are provided for illustrative purposes only, and are not intended to provide, nor should they be interpreted as providing any facts regarding, or prediction or forecast of, any environmental risk for any property. Only an assessment performed by a qualified environmental professional can provide findings, opinions or conclusions regarding the environmental risk or conditions in, on or at any property.

Copyright 2023 by Environmental Data Resources, LLC. All rights reserved. Reproduction in any media or format, in whole or in part, of any report or map of Environmental Data Resources, LLC, or its affiliates, is prohibited without prior written permission.

EDR and its logos (including Sanborn and Sanborn Map) are trademarks of Environmental Data Resources, LLC or its affiliates. All other trademarks used herein are the property of their respective owners.

# **EDR NEPASearch DESCRIPTION**

The National Environmental Policy Act of 1969 (NEPA) requires that Federal agencies include in their decision-making processes appropriate and careful consideration of all environmental effects and actions, analyze potential environmental effects of proposed actions and their alternatives for public understanding and scrutiny, avoid or minimize adverse effects of proposed actions, and restore and enhance environmental quality as much as possible.

The EDR NEPASearch Map Report provides information which may be used, in conjunction with additional research, to determine whether a proposed site or action will have significant environmental effect.

#### **TARGET PROPERTY ADDRESS**

MILLER MANOR
727 MILLER ROAD
ANN ARBOR, MI 48103
Inquiry #: 7279986.10s
Date: 3/15/23

#### **TARGET PROPERTY COORDINATES**

Latitude (North): 42.284912 - 42^ 17' 5.7" Longitude (West): 83.756699 - 83^ 45' 24.1" Universal Tranverse Mercator: Zone 17

Universal Tranverse Mercator: Zone 17 UTM X (Meters): 272703.4 UTM Y (Meters): 4684877.0

The report provides maps and data for the following items (where available). Search results are provided in the Map Findings Summary on page 2 of this report.

Section Natural Areas Map  ´• Federal Lands Data:	Regulation
<ul> <li>Officially designated wilderness areas</li> <li>Officially designated wildlife preserves, sanctuaries and refuges</li> </ul>	47 CFR 1.1307(1) 47 CFR 1.1307(2)
<ul> <li>- Wild and scenic rivers</li> <li>- Fish and Wildlife</li> <li>• Threatened or Endangered Species, Fish and Wildlife, Critical Habitat Data (where available)</li> </ul>	40 CFR 6.302(e) 40 CFR 6.302 47 CFR 1.1307(3); 40 CFR 6.302
Historic Sites Map  • National Register of Historic Places • State Historic Places (where available) • Indian Reservations	47 CFR 1.1307(4); 40 CFR 6.302
Flood Plain Map  • National Flood Hazard Layer Data (where available)  • FEMA Q3 Flood Data (where available)	47 CFR 1.1307(6); 40 CFR 6.302 47 CFR 1.1307(6); 40 CFR 6.302
Wetlands Map  • National Wetlands Inventory Data (where available)  • State Wetlands Data (where available)	47 CFR 1.1307(7); 40 CFR 6.302 47 CFR 1.1307(7); 40 CFR 6.302
FCC & FAA Map  • FCC antenna/tower sites, FAA Markings and Obstructions, Airports, Topographic gradient	47 CFR 1.1307(8)

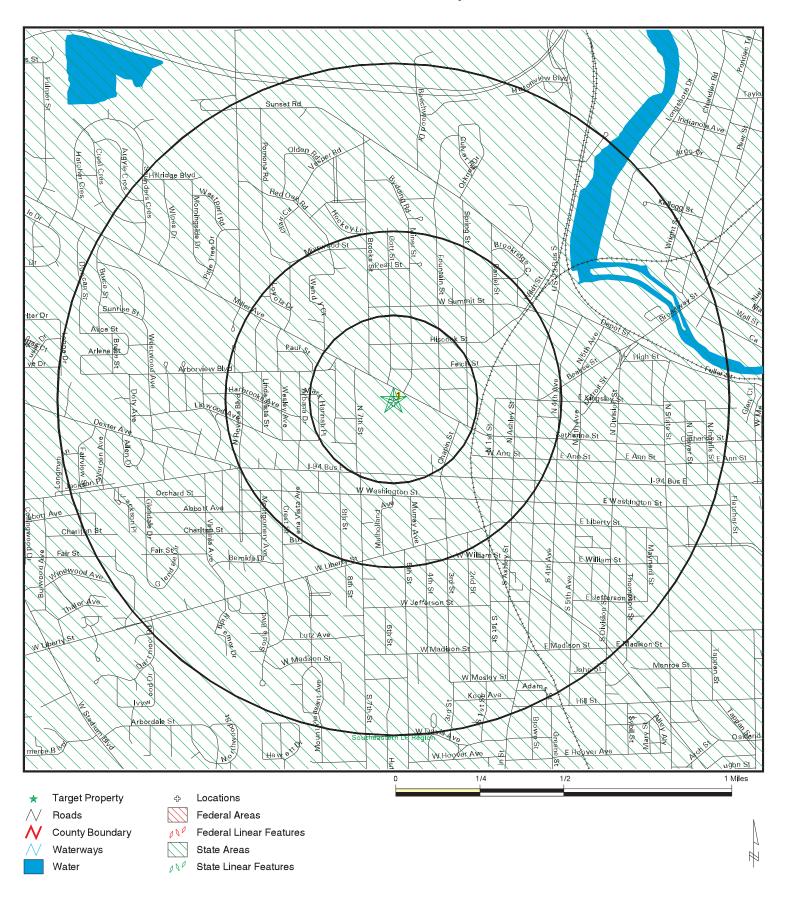
**Key Contacts and Government Records Searched** 

# **MAP FINDINGS SUMMARY**

The databases searched in this report are listed below. Database descriptions and other agency contact information is contained in the Key Contacts and Government Records Searched section on page 48 of this report.

Applicable Regulation from 47 CFR/FCC Checklist	Database	Search Distance (Miles)	Within Search	Within 1/8 Mile
NATURAL AREAS MAP				
1.1307a (1) Officially Designated Wilderness Area	US Federal Lands	1.00	NO	NO
1 1007 (0) 0(" : II D :	US Wilderness Preservation	1.00	NO	NO
1.1307a (2) Officially Designated Wildlife Preserve	US Federal Lands	1.00	NO	NO
	MI Park Facilities MI GAP Lower Land Stewardship	1.00 1.00	NO NO	NO NO
	US Scenic River	1.00	NO	NO
	US ACEC	1.00	NO	NO
	MI GAP Upper Land Stewardship	1.00	NO	NO
	US Proclamation Boundaries	1.00	NO	NO
	MI Wildlife Management Areas	1.00	YES	YES
	US NCED	1.00	NO	NO
	US Critical Water Habitat	1.00	NO	NO
4.4007- (0) Therestees does Forder manual Opensias and	US Critical Land Habitat	1.00	NO	NO N/A
1.1307a (3) Threatened or Endangered Species or Critical Habitat	US Endangered Species	County	YES	N/A
1.1307a (3) Threatened or Endangered Species or Critical Habitat	MI Endangered Species	County	YES	N/A
HISTORIC SITES MAP				
1.1307a (4) Listed or eligible for National Register	MI Historic Sites	1.00	YES	NO
1.1307a (4) Listed or eligible for National Register	Natchez Trace National Scenic	1.00	NO	NO
1.1307a (4) Listed or eligible for National Register	Potomac Heritage National Scen	1.00	NO	NO
	Indian Reservations	1.00	NO	NO
1.1307a (4) Listed or eligible for National Register	US Trails	1.00	NO	NO
1.1307a (4) Listed or eligible for National Register	National Register of Hist. Pla	1.00	YES	NO
FLOOD PLAIN MAP				
1.1307 (6) Located in a Flood Plain	Special Flood Hazard Area (1%)	1.00	YES	YES
1.1307 (6) Located in a Flood Plain	0.2% Annual Chance Flood Hazar	1.00	YES	YES
WETLANDS MAP				
1.1307 (7) Change in surface features (wetland fill)	NWI	1.00	YES	NO
1.1307 (7) Change in surface features (wetland fill)	STATE	1.00	YES	NO
FCC & FAA SITES MAP				
	Cellular	1.00	NO	NO
	Antenna Structure Registration	1.00	YES	NO
	AM Antenna	1.00	NO	NO
	FM Antenna	1.00	YES	NO
	FAA DOF	1.00	YES	NO
	Airports	1.00	NO	
	Power Lines	1.00	YES	

# **Natural Areas Map**



SITE NAME: Miller Manor CLIENT: Environmental Resources Group, Inc.

ADDRESS: 727 Miller Road CONTACT: Donald A Klingler

Ann Arbor MI 48103 INQUIRY #: 7279986.10s LAT/LONG: 42.284913 / 83.756697 DATE: March 15, 2023

March 15, 2023 TC7279986.10s Page 3 of 55

#### Federal Endangered Species from the U.S. Fish and Wildlife for MI State

Group:Birds

Common Name: Black Rail Scientific Name: Laterallus jamaicensis

Status: Under Review

Common Name: Golden-winged warbler Scientific Name: Vermivora chrysoptera

Status: Under Review

Common Name: Common tern Scientific Name: Sterna hirundo

Status: Species of Concern

Common Name: Migrant loggerhead shrike Scientific Name: Lanius ludovicianus migrans

Status: Species of Concern

Common Name: Black tern Scientific Name: Chlidonias niger

Status: Species of Concern

Group:Clams

Common Name: Purple lilliput Scientific Name: Toxolasma lividus

Status: Under Review

Common Name: Salamander mussel Scientific Name: Simpsonaias ambigua

Status: Under Review

Common Name: Round hickorynut Scientific Name: Obovaria subrotunda

Status: Under Review

Common Name: [Unnamed] elktoe Scientific Name: Alasmidonta marginata

Status: Species of Concern

Group:Ferns and Allies

Common Name: No common name Scientific Name: Botrychium mormo

Status: Species of Concern

Common Name: Prairie moonwort Scientific Name: Botrychium gallicomontanum

Status: Species of Concern

Group:Fishes

Common Name: Kiyi Scientific Name: Coregonus kiyi

Status: Species of Concern

Common Name: Eastern sand darter Scientific Name: Ammocrypta pellucida

Status: Species of Concern

Common Name: Greater redhorse Scientific Name: Moxostoma valenciennesi

Status: Species of Concern

Common Name: Shortjaw cisco Scientific Name: Coregonus zenithicus

Status: Species of Concern

Common Name: Shortnose cisco Scientific Name: Coregonus reighardi

Status: Species of Concern

Common Name: Lake sturgeon Scientific Name: Acipenser fulvescens

Status: Species of Concern

#### Federal Endangered Species from the U.S. Fish and Wildlife for MI State (Continued...)

Group:Flowering Plants

Common Name: [Unnamed] thistle Scientific Name: Cirsium hillii

Status: Species of Concern

Common Name: No common name Scientific Name: Prunus alleghaniensis davisii

Status: Species of Concern

Common Name: [Unnamed] milk-vetch Scientific Name: Astragalus neglectus

Status: Species of Concern

Common Name: No common name Scientific Name: Chamaerhodos nuttallii keweenawensis

Status: Species of Concern

Common Name: [Unnamed] sedge Scientific Name: Carex formosa

Status: Species of Concern

Common Name: [Unnamed] pondweed Scientific Name: Potamogeton confervoides

Status: Species of Concern

Common Name: No common name Scientific Name: Solidago sphathulata gillmanii

Status: Species of Concern

Common Name: Auriculate false-foxglove Scientific Name: Agalinis auriculata

Status: Species of Concern

Common Name: Alleghany plum Scientific Name: Prunus alleghaniensis

Status: Species of Concern

Common Name: Hall's bullrush Scientific Name: Schoenoplectus hallii

Status: Under Review

Common Name: No common name Scientific Name: Arabis missouriensis deamii

Status: Species of Concern

Common Name: Purple false-foxglove Scientific Name: Tomanthera skinneriana

Status: Species of Concern

Common Name: [Unnamed] birch Scientific Name: Betula murrayana

Status: Species of Concern

Group:Insects

Common Name: Tawny crescent Scientific Name: Phyciodes batesii

Status: Species of Concern

Common Name: [Unnamed] noctuid moth Scientific Name: Schinia indiana

Status: Species of Concern

Common Name: Doll's merolonche Scientific Name: Merolonche dolli

Status: Species of Concern

Common Name: Lake Huron locust Scientific Name: Trimerotropis huroniana

Status: Species of Concern

Common Name: Monarch buttefly Scientific Name: Danaus plexippus plexippus

#### Federal Endangered Species from the U.S. Fish and Wildlife for MI State (Continued...)

Status: Under Review

Common Name: Laricis tree cricket Scientific Name: Oecanthus Iaricis

Status: Species of Concern

Common Name: Douglas stenelmis riffle beetle Scientific Name: Stenelmis douglasensis

Status: Species of Concern

Common Name: [Unnamed] noctuid moth Scientific Name: Papaipema aweme

Status: Species of Concern

Common Name: Sixbanded long-horned beetle Scientific Name: Dryobius sexnotatus

Status: Species of Concern

Common Name: Elusive clubtail Scientific Name: Stylurus notatus

Status: Species of Concern

Common Name: Regal fritillary Scientific Name: Speyeria idalia

Status: Under Review

Common Name: Michigan bog grasshopper Scientific Name: Appalachia arcana

Status: Species of Concern

Common Name: Grizzled skipper Scientific Name: Pyrgus centaureae

Status: Species of Concern

Common Name: [Unnamed] noctuid moth Scientific Name: Papaipema aerata

Status: Species of Concern

Common Name: Black lordithon rove beetle Scientific Name: Lordithon niger

Status: Species of Concern

Group:Reptiles

Common Name: Wood turtle Scientific Name: Glyptemys insculpta

Status: Under Review

Common Name: Blanding's turtle Scientific Name: Emydoidea blandingii

Status: Under Review

Common Name: Kirtland's snake Scientific Name: Clonophis kirtlandii

Status: Under Review

Group:Snails

Common Name: Acorn rams-horn Scientific Name: Planorbella multivolvis

Status: Species of Concern

Federal Endangered Species from the U.S. Fish and Wildlife for WASHTENAW County

Group:Clams

Common Name: Snuffbox mussel Scientific Name: Epioblasma triquetra

Status: Endangered

Group:Flowering Plants

Federal Endangered Species from the U.S. Fish and Wildlife for WASHTENAW County (Continued...)

Common Name: Eastern prairie fringed orchid Scientific Name: Platanthera leucophaea

Status: Threatened

Group:Insects

Common Name: Mitchell's satyr Butterfly Scientific Name: Neonympha mitchellii mitchellii

Status: Endangered

Common Name: Poweshiek skipperling Scientific Name: Oarisma poweshiek

Status: Endangered

Group:Mammals

Common Name: Northern Long-Eared Bat Scientific Name: Myotis septentrionalis

Status: Threatened

Common Name: Indiana bat Scientific Name: Myotis sodalis

Status: Endangered

Group:Reptiles

Common Name: Eastern Massasauga (=rattlesnake) Scientific Name: Sistrurus catenatus

Status: Proposed Threatened

MI Endangered species for WASHTENAW County

Common Name: A land snail (no common name) Scientific Name: Catinella protracta

Global Rank: G2Q State Rank: SNR

Common Name: American bittern Scientific Name: Botaurus lentiginosus

Global Rank: G4 State Rank: S3S4

Common Name: American burying beetle Scientific Name: Nicrophorus americanus

Global Rank: G2G3 State Rank: SH

Common Name: Angular spittlebug Scientific Name: Lepyronia angulifera

Global Rank: G3 State Rank: S1S2

Common Name: Bald eagle Scientific Name: Haliaeetus leucocephalus

Global Rank: G5 State Rank: S4

Common Name: Bald-rush Scientific Name: Rhynchospora scirpoides

Global Rank: G4 State Rank: S2

Common Name: Banded globe Scientific Name: Anguispira kochi

Global Rank: G5 State Rank: SU

Common Name: Barrens buckmoth Scientific Name: Hemileuca maia

Global Rank: G5 State Rank: S2S3

Common Name: Beaked agrimony Scientific Name: Agrimonia rostellata

Global Rank: G5 State Rank: S2

Common Name: Black haw Scientific Name: Viburnum prunifolium

Global Rank: G5 State Rank: S3

Common Name: Black sandshell Scientific Name: Ligumia recta

MI Endangered species for WASHTENAW County (Continued...)

Global Rank: G5 State Rank: SNR

Common Name: Blanchard's cricket frog Scientific Name: Acris crepitans blanchardi

Global Rank: G5T5 State Rank: S2S3

Common Name: Blanding's turtle Scientific Name: Emydoidea blandingii

Global Rank: G4 State Rank: S3

Common Name: Blazing star borer Scientific Name: Papaipema beeriana

Global Rank: G2G3 State Rank: S1S2

Common Name: Bog bluegrass Scientific Name: Poa paludigena

Global Rank: G3 State Rank: S2

Common Name: Brindled madtom Scientific Name: Noturus miurus

Global Rank: G5 State Rank: S2S3

Common Name: Broad-leaved puccoon Scientific Name: Lithospermum latifolium

Global Rank: G4 State Rank: S2

Common Name: Brown walker Scientific Name: Pomatiopsis cincinnatiensis

Global Rank: G4 State Rank: SU

Common Name: Campeloma spire snail Scientific Name: Cincinnatia cincinnatiensis

Global Rank: G5 State Rank: SNR

Common Name: Canadian burnet Scientific Name: Sanguisorba canadensis

Global Rank: G5 State Rank: S1

Common Name: Canadian milk vetch Scientific Name: Astragalus canadensis

Global Rank: G5 State Rank: S1S2

Common Name: Cerulean warbler Scientific Name: Dendroica cerulea

Global Rank: G4 State Rank: S3

Common Name: Climbing fumitory Scientific Name: Adlumia fungosa

Global Rank: G4 State Rank: S3

Common Name: Clinton's bulrush Scientific Name: Scirpus clintonii

Global Rank: G4 State Rank: S3

Common Name: Common moorhen Scientific Name: Gallinula chloropus

Global Rank: G5 State Rank: S3

Common Name: Compass plant Scientific Name: Silphium laciniatum

Global Rank: G5 State Rank: S1S2

Common Name: Cooper's milk vetch Scientific Name: Astragalus neglectus

Global Rank: G4 State Rank: S3

Common Name: Copper button Scientific Name: Mesomphix cupreus

Global Rank: G5 State Rank: SU

Common Name: Corylus dagger moth Scientific Name: Acronicta falcula

Global Rank: G2G4 State Rank: S2S3

MI Endangered species for WASHTENAW County (Continued...)

Common Name: Creeping whitlow grass Scientific Name: Draba reptans

Global Rank: G5 State Rank: S1

Common Name: Culvers root borer Scientific Name: Papaipema sciata

Global Rank: G3G4 State Rank: S2S3

Common Name: Cup plant Scientific Name: Silphium perfoliatum

Global Rank: G5 State Rank: S2

Common Name: Davis's sedge Scientific Name: Carex davisii

Global Rank: G4 State Rank: S3

Common Name: Depressed ambersnail Scientific Name: Oxyloma peoriense

Global Rank: G4G5 State Rank: SNR

Common Name: Dickcissel Scientific Name: Spiza americana

Global Rank: G5 State Rank: S3

Common Name: Domed disc Scientific Name: Discus patulus

Global Rank: G5 State Rank: SU

Common Name: Downy gentian Scientific Name: Gentiana puberulenta

Global Rank: G4G5 State Rank: S1

Common Name: Dukes' skipper Scientific Name: Euphyes dukesi

Global Rank: G3 State Rank: S1

Common Name: Dwarf hackberry Scientific Name: Celtis tenuifolia

Global Rank: G5 State Rank: S3

Common Name: Dwarf-bulrush Scientific Name: Hemicarpha micrantha

Global Rank: G5 State Rank: S3

Common Name: Eastern box turtle Scientific Name: Terrapene carolina carolina

Global Rank: G5T5 State Rank: S2S3

Common Name: Eastern massasauga Scientific Name: Sistrurus catenatus catenatus

Global Rank: G3G4T3T4Q State Rank: S3S4

Common Name: Edible valerian Scientific Name: Valeriana edulis var. ciliata

Global Rank: G5T3 State Rank: S2

Common Name: Elktoe Scientific Name: Alasmidonta marginata

Global Rank: G4 State Rank: S2S3

Common Name: Ellipse Scientific Name: Venustaconcha ellipsiformis

Global Rank: G4 State Rank: S2S3

Common Name: False hop sedge Scientific Name: Carex lupuliformis

Global Rank: G4 State Rank: S2

Common Name: Fescue sedge Scientific Name: Carex festucacea

Global Rank: G5 State Rank: S1

Common Name: Flat dome Scientific Name: Ventridens suppressus

Global Rank: G5 State Rank: SNR

MI Endangered species for WASHTENAW County (Continued...)

Common Name: Ginseng Scientific Name: Panax quinquefolius

Global Rank: G3G4 State Rank: S2S3

Common Name: Goldenseal Scientific Name: Hydrastis canadensis

Global Rank: G4 State Rank: S2

Common Name: Grasshopper sparrow Scientific Name: Ammodramus savannarum

Global Rank: G5 State Rank: S3S4

Common Name: Gravel pyrg Scientific Name: Pyrgulopsis letsoni

Global Rank: G5 State Rank: SU

Common Name: Gray ratsnake Scientific Name: Pantherophis spiloides

Global Rank: G5T5 State Rank: S3

Common Name: Green violet Scientific Name: Hybanthus concolor

Global Rank: G5 State Rank: S3

Common Name: Hairy angelica Scientific Name: Angelica venenosa

Global Rank: G5 State Rank: S3

Common Name: Hairy wild petunia Scientific Name: Ruellia humilis

Global Rank: G5 State Rank: S1

Common Name: Hairy-fruited sedge Scientific Name: Carex trichocarpa

Global Rank: G4 State Rank: S2

Common Name: Henslow's sparrow Scientific Name: Ammodramus henslowii

Global Rank: G4 State Rank: S2S3

Common Name: Hickorynut Scientific Name: Obovaria olivaria

Global Rank: G4 State Rank: S2S3

Common Name: Hooded warbler Scientific Name: Wilsonia citrina

Global Rank: G5 State Rank: S3

Common Name: Horsetail spike rush Scientific Name: Eleocharis equisetoides

Global Rank: G4 State Rank: S3

Common Name: Indiana bat Scientific Name: Myotis sodalis

Global Rank: G2 State Rank: S1

Common Name: Jacob's ladder Scientific Name: Polemonium reptans

Global Rank: G5 State Rank: S2

Common Name: Kidney shell Scientific Name: Ptychobranchus fasciolaris

Global Rank: G4G5 State Rank: SNR

Common Name: King rail Scientific Name: Rallus elegans

Global Rank: G4 State Rank: S1

Common Name: Kirtland's snake Scientific Name: Clonophis kirtlandii

Global Rank: G2 State Rank: S1

Common Name: Lake herring or Cisco Scientific Name: Coregonus artedi

Global Rank: G5 State Rank: S3

MI Endangered species for WASHTENAW County (Continued...)

Common Name: Lambda snaggletooth Scientific Name: Gastrocopta holzingeri

Global Rank: G5 State Rank: S1

Common Name: Laura's snaketail Scientific Name: Stylurus laurae

Global Rank: G4 State Rank: S1S2

Common Name: Leafhopper Scientific Name: Dorydiella kansana

Global Rank: GNR State Rank: S1S2

Common Name: Least bittern Scientific Name: Ixobrychus exilis

Global Rank: G5 State Rank: S2

Common Name: Least pinweed Scientific Name: Lechea minor

Global Rank: G5 State Rank: SX

Common Name: Least shrew Scientific Name: Cryptotis parva

Global Rank: G5 State Rank: S1S2

Common Name: Leiberg's panic grass Scientific Name: Dichanthelium leibergii

Global Rank: G5 State Rank: S2

Common Name: Lesser ladies'-tresses Scientific Name: Spiranthes ovalis

Global Rank: G5? State Rank: S1

Common Name: Louisiana waterthrush Scientific Name: Seiurus motacilla

Global Rank: G5 State Rank: S2S3

Common Name: Love grass Scientific Name: Eragrostis capillaris

Global Rank: G5 State Rank: SH

Common Name: Low-forked chickweed Scientific Name: Paronychia fastigiata

Global Rank: G5 State Rank: SX

Common Name: Marsh wren Scientific Name: Cistothorus palustris

Global Rank: G5 State Rank: S3S4

Common Name: Mat muhly Scientific Name: Muhlenbergia richardsonis

Global Rank: G5 State Rank: S2

Common Name: Mitchelli's satyr Scientific Name: Neonympha mitchellii mitchellii

Global Rank: G1G2T1T2 State Rank: S1

Common Name: Murray birch Scientific Name: Betula murrayana

Global Rank: G1Q State Rank: S1

Common Name: Northern appressed clubmoss Scientific Name: Lycopodiella subappressa

Global Rank: G2 State Rank: S2

Common Name: Northern bayberry Scientific Name: Myrica pensylvanica

Global Rank: G5 State Rank: S2

Common Name: Northern long-eared bat Scientific Name: Myotis septentrionalis

Global Rank: G4 State Rank: SNR

Common Name: Northern madtom Scientific Name: Noturus stigmosus

Global Rank: G3 State Rank: S1

MI Endangered species for WASHTENAW County (Continued...)

Common Name: Northern prostrate clubmoss Scientific Name: Lycopodiella margueritae

Global Rank: G2 State Rank: S2

Common Name: Orange- or yellow-fringed orchid Scientific Name: Platanthera ciliaris

Global Rank: G5 State Rank: S1S2

Common Name: Orangethroat darter Scientific Name: Etheostoma spectabile

Global Rank: G5 State Rank: S3

Common Name: Ornamanted peaclam Scientific Name: Pisidium cruciatum

Global Rank: GU State Rank: SNR

Common Name: Pale avens Scientific Name: Geum virginianum

Global Rank: G5 State Rank: S1S2

Common Name: Pale beard tongue Scientific Name: Penstemon pallidus

Global Rank: G5 State Rank: S3

Common Name: Paper pondshell Scientific Name: Utterbackia imbecillis

Global Rank: G5 State Rank: SNR

Common Name: Peregrine falcon Scientific Name: Falco peregrinus

Global Rank: G4 State Rank: S1

Common Name: Pipevine swallowtail Scientific Name: Battus philenor

Global Rank: G5 State Rank: S1S2

Common Name: Poweshiek skipperling Scientific Name: Oarisma poweshiek

Global Rank: G1 State Rank: S1

Common Name: Prairie buttercup Scientific Name: Ranunculus rhomboideus

Global Rank: G5 State Rank: S2

Common Name: Prairie dropseed Scientific Name: Sporobolus heterolepis

Global Rank: G5 State Rank: S3

Common Name: Prairie warbler Scientific Name: Dendroica discolor

Global Rank: G5 State Rank: S1

Common Name: Prairie white-fringed orchid Scientific Name: Platanthera leucophaea

Global Rank: G3 State Rank: S1

Common Name: Pugnose shiner Scientific Name: Notropis anogenus

Global Rank: G3 State Rank: S3

Common Name: Purple coneflower Scientific Name: Echinacea purpurea

Global Rank: G4 State Rank: SX

Common Name: Purple milkweed Scientific Name: Asclepias purpurascens

Global Rank: G5? State Rank: S2

Common Name: Purple turtlehead Scientific Name: Chelone obliqua

Global Rank: G4 State Rank: S1

Common Name: Purple twayblade Scientific Name: Liparis liliifolia

Global Rank: G5 State Rank: S3

MI Endangered species for WASHTENAW County (Continued...)

Common Name: Purple wartyback Scientific Name: Cyclonaias tuberculata

Global Rank: G5 State Rank: S2S3

Common Name: Rainbow Scientific Name: Villosa iris

Global Rank: G5Q State Rank: S2S3

Common Name: Ram's head lady's-slipper Scientific Name: Cypripedium arietinum

Global Rank: G3 State Rank: S3

Common Name: Red mulberry Scientific Name: Morus rubra

Global Rank: G5 State Rank: S2

Common Name: Red-legged spittlebug Scientific Name: Prosapia ignipectus

Global Rank: G4 State Rank: S2S3

Common Name: Red-shouldered hawk Scientific Name: Buteo lineatus

Global Rank: G5 State Rank: S3S4

Common Name: Redside dace Scientific Name: Clinostomus elongatus

Global Rank: G3G4 State Rank: S1S2

Common Name: Regal fritillary Scientific Name: Speyeria idalia

Global Rank: G3 State Rank: SH

Common Name: River fingernail clam Scientific Name: Sphaerium fabale

Global Rank: G5 State Rank: SNR

Common Name: Rosepink Scientific Name: Sabatia angularis

Global Rank: G5 State Rank: S2

Common Name: Rosinweed Scientific Name: Silphium integrifolium

Global Rank: G5 State Rank: S2

Common Name: Round pigtoe Scientific Name: Pleurobema sintoxia

Global Rank: G4G5 State Rank: S2S3

Common Name: Satin brome Scientific Name: Bromus nottowayanus

Global Rank: G3G5 State Rank: S3

Common Name: Sedge Scientific Name: Carex squarrosa

Global Rank: G4G5 State Rank: S1

Common Name: Sedge Scientific Name: Carex seorsa

Global Rank: G4 State Rank: S2

Common Name: Showy orchis Scientific Name: Galearis spectabilis

Global Rank: G5 State Rank: S2

Common Name: Side-oats grama grass Scientific Name: Bouteloua curtipendula

Global Rank: G5 State Rank: S1

Common Name: Silphium borer moth Scientific Name: Papaipema silphii

Global Rank: G3G4 State Rank: S1S2

Common Name: Silver shiner Scientific Name: Notropis photogenis

Global Rank: G5 State Rank: S1

MI Endangered species for WASHTENAW County (Continued...)

Common Name: Slippershell Scientific Name: Alasmidonta viridis

Global Rank: G4G5 State Rank: S2S3

Common Name: Small love grass Scientific Name: Eragrostis pilosa

Global Rank: G4 State Rank: SH

Common Name: Smallmouth salamander Scientific Name: Ambystoma texanum

Global Rank: G5 State Rank: S1

Common Name: Smokey rubyspot Scientific Name: Hetaerina titia

Global Rank: G5 State Rank: SNR

Common Name: Snuffbox Scientific Name: Epioblasma triquetra

Global Rank: G3 State Rank: S1

Common Name: Southern redbelly dace Scientific Name: Phoxinus erythrogaster

Global Rank: G5 State Rank: S1

Common Name: Spike rush Scientific Name: Eleocharis radicans

Global Rank: G5 State Rank: SX

Common Name: Spike-rush Scientific Name: Eleocharis geniculata

Global Rank: G5 State Rank: SX

Common Name: Spotted gar Scientific Name: Lepisosteus oculatus

Global Rank: G5 State Rank: S2S3

Common Name: Spotted turtle Scientific Name: Clemmys guttata

Global Rank: G5 State Rank: S2

Common Name: Stiff gentian Scientific Name: Gentianella quinquefolia

Global Rank: G5 State Rank: S2

Common Name: Sullivant's milkweed Scientific Name: Asclepias sullivantii

Global Rank: G5 State Rank: S2

Common Name: Swamp metalmark Scientific Name: Calephelis mutica

Global Rank: G3 State Rank: S1S2

Common Name: Swamp or Black cottonwood Scientific Name: Populus heterophylla

Global Rank: G5 State Rank: S1

Common Name: Tall nut rush Scientific Name: Scleria triglomerata

Global Rank: G5 State Rank: S3

Common Name: Tamarack tree cricket Scientific Name: Oecanthus laricis

Global Rank: G1G2 State Rank: S1S2

Common Name: Toadshade Scientific Name: Trillium sessile

Global Rank: G4G5 State Rank: S2S3

Common Name: Trailing wild Bean Scientific Name: Strophostyles helvula

Global Rank: G5 State Rank: S3

Common Name: Trumpeter swan Scientific Name: Cygnus buccinator

Global Rank: G4 State Rank: S3

MI Endangered species for WASHTENAW County (Continued...)

Common Name: Twinleaf Scientific Name: Jeffersonia diphylla

Global Rank: G5 State Rank: S3

Common Name: Umbrella-grass Scientific Name: Fuirena pumila

Global Rank: G4 State Rank: S2

Common Name: Upland boneset Scientific Name: Eupatorium sessilifolium

Global Rank: G5 State Rank: S1

Common Name: Virginia flax Scientific Name: Linum virginianum

Global Rank: G4G5 State Rank: S2

Common Name: Virginia snakeroot Scientific Name: Aristolochia serpentaria

Global Rank: G4 State Rank: S2

Common Name: Virginia spiderwort Scientific Name: Tradescantia virginiana

Global Rank: G5 State Rank: S2

Common Name: Wahoo Scientific Name: Euonymus atropurpurea

Global Rank: G5 State Rank: S3

Common Name: Water willow Scientific Name: Justicia americana

Global Rank: G5 State Rank: S2

Common Name: Wavyrayed lampmussel Scientific Name: Lampsilis fasciola

Global Rank: G5 State Rank: S2

Common Name: Western mugwort Scientific Name: Artemisia Iudoviciana

Global Rank: G5 State Rank: S1

Common Name: Whiskered sunflower Scientific Name: Helianthus hirsutus

Global Rank: G5 State Rank: S3

Common Name: White gentian Scientific Name: Gentiana flavida

Global Rank: G4 State Rank: S1

Common Name: White lady slipper Scientific Name: Cypripedium candidum

Global Rank: G4 State Rank: S2

Common Name: White or prairie false indigo Scientific Name: Baptisia lactea

Global Rank: G4Q State Rank: S3

Common Name: Whorled pogonia Scientific Name: Isotria verticillata

Global Rank: G5 State Rank: S2

Common Name: Widespread column Scientific Name: Pupilla muscorum

Global Rank: G5 State Rank: SU

Common Name: Wild indigo duskywing Scientific Name: Erynnis baptisiae

Global Rank: G5 State Rank: S2S3

Common Name: Wild rice Scientific Name: Zizania aquatica var. aquatica

Global Rank: G5T5 State Rank: S2S3

Common Name: Willow aster Scientific Name: Aster praealtus

Global Rank: G5 State Rank: S3

MI Endangered species for WASHTENAW County (Continued...)

Common Name: Woodland vole Scientific Name: Microtus pinetorum

Global Rank: G5 State Rank: S3S4

Map ID Direction

Distance Distance (ft.) EDR ID Database

1 North 0-1/8 mi 0

Management Unit: Southeastern LP Region

Mgmt Office: Southfield

TC7279986.10s Page 16 of 55

MIMWMU200001197

MI Wildlife Management Areas

# **Endangered Species Codes**

#### Global Imperilment Rank Codes - GRANK: Priority rank (1-5) based on number of occurrences through element's range.

- G1 Critically imperiled globally because of extreme rarity (5 or fewer occurrences or very few remaining individuals or acres) or because of some factor(s) making it especially vulnerable to extinction.
- G2 Imperiled globally because of rarity (6-20 occurrences or few remaining individuals or acres) or because of some factor(s) making it especially vulnerable to extinction.
- G3 Vulnerable. Either very rare and local throughout its range or found locally (even abundantly at some of its locations) in a restricted range. (e.g., a single western state, a physiographic region in the East) or because of other factors making it vulnerable to extinction throughout its range; in terms of occurrences, in the range of 21 100.
- G4 Apparently secure globally, though it may be quite rare in parts of its range, especially at the periphery.
- G5 Demonstrably secure globally, though it may be quite rare in parts of its range, especially at the periphery.
- GH Possibly extinct or eliminated. Of historical occurrence throughout its range, i.e., formerly part of the established biota, with the expectation that it may be rediscovered (e.g., Bachman's Warbler). For historic and ecological communities, no likelihood for rediscovery, but possibility of restoration (e.g., American Chestnut Forest).
- GNA Not applicable to the element at a global level. Includes Hybrids, Invasive species, species of Domestic Origin, Cultural communities, and communities that have been managed.
- GNR Rank not assigned.
- GU Unrankable. Possibly in peril range-wide but status uncertain; more information is needed.
- GX Believed to be extinct throughout range (e.g., Passenger Pigeon) with virtually no likelihood that it will be rediscovered. For an ecological community, no restoration potential.
- G#G# Rank with a range. Used to show the range of uncertainty, will not skip more than 1 rank.
- T-RANKS T subranks are given to global ranks when a subspecies, variety, or race is considered at the state level. The subrank is made up of a "T" plus a number or letter (1, 2, 3, 4, 5, H, U, X) with the same ranking rules as a full species.

# State Rank Codes - SRANK: Priority rank (1-5) based on number of occurrences through element's range.

- S1 Critically imperiled, Extremely rare. Typically 5 or fewer estimated occurrences in the state, or only a few remaining individuals, may be especially vulnerable to extirpation.
- S2 Imperiled, very rare. Typically between 5 and 20 estimated occurrences or with many individuals in fewer occurrences, often susceptible to becoming extirpated.
- S3 Vulnerable, rare to uncommon. Typically between 21 and 100 estimated occurrences, may have fewer occurrences but with large number of individuals in some populations, may be susceptible to large-scale disturbances.
- S4 Common, apparently secure under present conditions. Typically 100 or more estimated occurrences, but may be fewer with many large populations, may be restricted to only a portion of the state, usually not susceptible to immediate threats.
- S5 Demonstrably widespread, common, and secure in the state and essentially ineradicable under present conditions.
- SA Accidental.
- SH Historically known from the state, but not verified for an extended period, usually 15 years.
- SU Unrankable, not assessed. Possibly in peril in the state, but status uncertain, more information is needed. When possible, the most likely rank is assigned and a question mark is added to show uncertainty.
- SX Apparently extirpated from state.
- SNR Unranked. The state rank not yet assessed.
- SRF Reported falsely in the state.
- SE Exotic for local area.
- SZ Birds that migrate through the state but have no identifiable location.
- S#S# State level of G#G#.

# **Endangered Species Codes, (Continued...)**

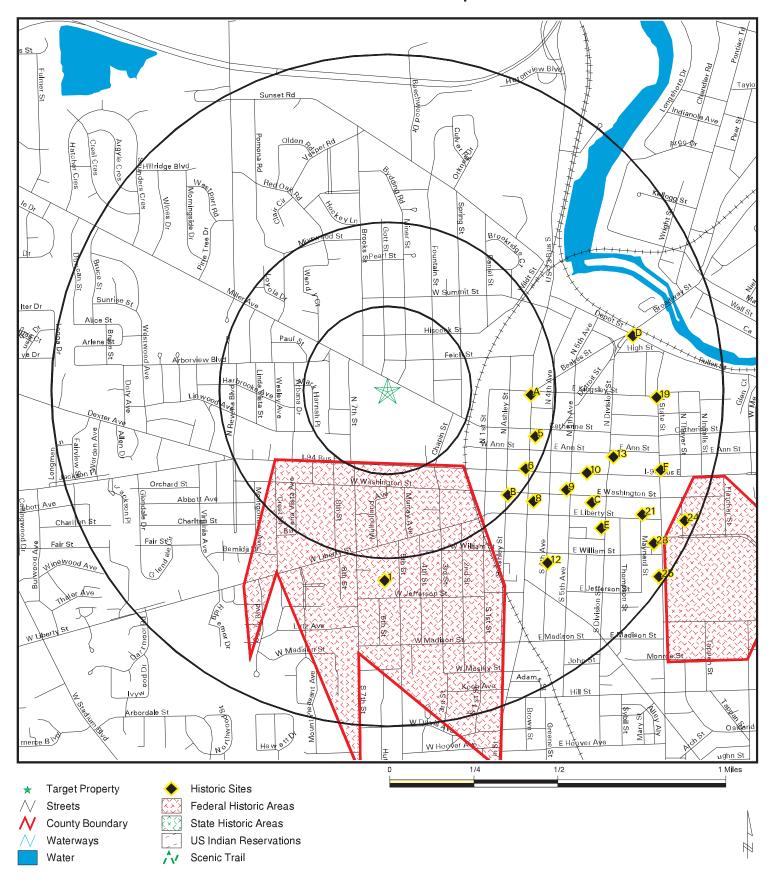
# **General Ranking Notes**

- Q A "Q" in the global rank indicates the element's taxonomic classification as a species is a matter of conjecture among scientists.
- A Accidental far outside usual range
- C Captive or Cultivated only
- HYB Element represents an interspecific hybrid, not a species
- R Reported but not confirmed
- Z Zero Occurrences

# **Breeding Status Qualifiers (animals only)**

- B Breeding population of the element
- N Nonbreeding population of the element
- M Migrant population

# **Historic Sites Map**



SITE NAME: Miller Manor
ADDRESS: 727 Miller Road

CLIENT: Environmental Resources Group, Inc.
CONTACT: Donald A Klingler

ADDRESS: 727 Miller Road CONTACT: Donald A Klingler INQUIRY#: 7279986.10s Page 19 of 55

# HISTORIC SITES MAP FINDINGS

Map ID Direction Distance Distance (ft.)

EDR ID Database

1 Old West Side Historic District

South 1/8-1/4 mi 1147

Bounded roughly by 7th, Main, and Huron Sts., Pauline Blvd., and Crest Ave.

USHDCNP00003759 National Register of Hist. Places

7 Ann Arbor, MI

Ref #: 72000661 Multiple Property Name: Not Reported County: Washtenaw Restricted: Not Reported

Certification: LISTED IN THE NATIONAL REGISTER

Certification Date: 19720414
Type: District
# of Contrib Bldgs: 1300
# of Contrib Sites: 0
# of Contrib Objects: 0
# of Contrib Structs: 0

Documents: https://npgallery.nps.gov/AssetDetail/NRIS/72000661

A2 East 1/4-1/2 mi 2190 Earl, Thomas, House 415 N. Main St. Ann Arbor, MI

USHBX0000033961 National Register of Hist. Places

Ref #: 91002000
Multiple Property Name: Not Reported
County: Washtenaw
Restricted: Not Reported

Certification: LISTED IN THE NATIONAL REGISTER

Certification Date: 19920625
Type: Building
# of Contrib Bldgs: 1
# of Contrib Sites: 0
# of Contrib Objects: 0

# of Contrib Sites. 0
# of Contrib Objects: 0
# of Contrib Structs: 0
Pocuments: btt

Documents: https://npgallery.nps.gov/AssetDetail/NRIS/91002000

A3 East 1/4-1/2 mi 2336 Kellogg--Warden House 500 N. Main St. Ann Arbor, MI

USHBX0000033977 National Register of Hist. Places

Ref #: 94000754
Multiple Property Name: Not Reported
County: Washtenaw
Restricted: Not Reported

Certification: LISTED IN THE NATIONAL REGISTER

# HISTORIC SITES MAP FINDINGS

Map ID Direction Distance Distance (ft.)

EDR ID
Database

Certification Date: 19940722
Type: Building
# of Contrib Bldgs: 1
# of Contrib Sites: 0
# of Contrib Objects: 0
# of Contrib Structs: 0

Documents: https://npgallery.nps.gov/AssetDetail/NRIS/94000754

B4 SE 1/4-1/2 mi 2424 Central Title Service Building 213 East Washington Ann Arbor, MI 48104

MIHM20160000292 MI Historic Sites

HM ID: MHC811986002

Marker ID: S0584C Year Listed: 1986 Date Erected: 1986

National Register Date: Not Reported Marker Status: Pending Good Issues: On Site Addtl Location Info: Not Reported

5 ESE 1/4-1/2 mi 2439 Main Street Post Office 220 N. Main St. Ann Arbor, MI

USHBX0000033676 National Register of Hist. Places

Ref #: 78001512

Multiple Property Name: Not Reported
County: Washtenaw
Restricted: Not Reported

Certification: LISTED IN THE NATIONAL REGISTER

Certification Date: 19780522
Type: Building
# of Contrib Bldgs: 1

# of Contrib Bldgs: 1
# of Contrib Sites: 0
# of Contrib Objects: 0
# of Contrib Structs: 0

Documents: https://npgallery.nps.gov/AssetDetail/NRIS/78001512

6 ESE 1/4-1/2 mi 2499 Michigan Becomes a State North Main and East Huron Ann Arbor, MI 48104

MIHM20160000273 MI Historic Sites

Map ID Direction Distance Distance (ft.)

EDR ID Database

USHBX0000033812

National Register of Hist. Places

HM ID: MHC811964003

Marker ID: S0261 Year Listed: 1964 Date Erected: 1966

National Register Date:
Marker Status:
Condition:
Issues:
Addtl Location Info:
Not Reported
Pending
Good
On Site
Not Reported

B7 Germania Building Complex

SE 119-123 W. Washington St. and 209-211 Ashley St.

1/4-1/2 mi Ann Arbor, MI 2591

Ref #: 83000893 Multiple Property Name: Not Reported

County: Washtenaw Restricted: Not Reported

Certification: LISTED IN THE NATIONAL REGISTER

Certification Date: 19830310
Type: Building
# of Contrib Bldgs: 2
# of Contrib Sites: 0
# of Contrib Objects: 0
# of Contrib Structs: 0

Documents: https://npgallery.nps.gov/AssetDetail/NRIS/83000893

8 First National Bank Building

SE 201 S. Main St. 1/2-1 mi Ann Arbor, MI 2883 USHBX0000033813 National Register of Hist. Places

Ref #: 82000547

Multiple Property Name: Not Reported
County: Washtenaw
Restricted: Not Reported

Certification: LISTED IN THE NATIONAL REGISTER

Certification Date: 19821124
Type: Building
# of Contrib Bldgs: 1
# of Contrib Sites: 0
# of Contrib Objects: 0
# of Contrib Structs: 0

Documents: https://npgallery.nps.gov/AssetDetail/NRIS/82000547

Map ID Direction Distance Distance (ft.)

EDR ID Database

9 Weinmann Block ESE 219-223 E. Washington St.

1/2-1 mi 3219 219-223 E. Washington St. Ann Arbor, MI

USHBX0000033599 National Register of Hist. Places

Ref #: 83000891

Multiple Property Name: Not Reported
County: Washtenaw
Restricted: Not Reported

Certification: LISTED IN THE NATIONAL REGISTER

Certification Date: 19830908
Type: Building
# of Contrib Bldgs: 1
# of Contrib Sites: 0
# of Contrib Objects: 0
# of Contrib Structs: 0

Documents: https://npgallery.nps.gov/AssetDetail/NRIS/83000891

10 Anti-slavery Society ESE 340 East Huron Street 1/2-1 mi Ann Arbor, MI 48104 3396

MIHM20160000280 MI Historic Sites

HM ID: MHC811976047

Marker ID: S0488 Year Listed: 1976 Date Erected: 1976

National Register Date: Not Reported Marker Status: Pending Condition: Good Issues: On Site Addtl Location Info: Not Reported

C11 ESE 1/2-1 mi 3601 Hoffstetter, Jacob, House 322 E. Washington St. Ann Arbor, MI

USHBX0000033726 National Register of Hist. Places

Ref #: 82002886

Multiple Property Name: Not Reported
County: Washtenaw
Restricted: Not Reported

Certification: LISTED IN THE NATIONAL REGISTER

Certification Date: 19820319
Type: Building
# of Contrib Bldgs: 1
# of Contrib Sites: 0

Map ID Direction Distance Distance (ft.)

EDR ID Database

# of Contrib Objects: 0 # of Contrib Structs: 0

Documents: https://npgallery.nps.gov/AssetDetail/NRIS/82002886

12 SE 1/2-1 mi 3700 Bethlehem United Church of Christ 423 South Fourth Avenue Ann Arbor, MI 48104

MIHM20160000287 MI Historic Sites

HM ID: MHC811982020

Marker ID: L1046A Year Listed: 1982 Date Erected: 1983

National Register Date: Not Reported Pending Good Issues: On Site Addtl Location Info: Not Reported Pending Good Not Reported

13 ESE 1/2-1 mi 3703 Wilson, Judge Robert S., House

126 N. Division St. Ann Arbor, MI USHBX0000033682 National Register of Hist. Places

Ref #: 72000663

Multiple Property Name: Not Reported
County: Washtenaw
Restricted: Not Reported

Certification: LISTED IN THE NATIONAL REGISTER

Certification Date: 19720316 Type: Building

# of Contrib Bldgs: 1
# of Contrib Sites: 0
# of Contrib Objects: 0
# of Contrib Structs: 0

Documents: https://npgallery.nps.gov/AssetDetail/NRIS/72000663

C14

3732

Methodist Episcopal Church Parsonage

ESE 1/2-1 mi 322 E. Washington St.

Ann Arbor, MI

USHBX0000033731 National Register of Hist. Places

Ref #: 82002887

Map ID Direction **Distance** 

**EDR ID** Distance (ft.) **Database** 

> Multiple Property Name: Not Reported County: Washtenaw Restricted: Not Reported

Certification: LISTED IN THE NATIONAL REGISTER

Certification Date: 19820318 Building Type: # of Contrib Bldgs: # of Contrib Sites: 0

# of Contrib Objects: 0 # of Contrib Structs: 0

Documents: https://npgallery.nps.gov/AssetDetail/NRIS/82002887

D15 Michigan Central Railroad Depot

**ENE 401 Depot Street** 1/2-1 mi Ann Arbor, MI 48104 3898

MIHM20160000277 **MI Historic Sites** 

HM ID: MHC811974013

Marker ID: L0339 Year Listed: 1974 Date Erected: 1975

National Register Date: Not Reported Marker Status: Pending Condition: Good Issues: On Site Addtl Location Info: Not Reported

E16 Bennett, Henry, House 312 S. Division St. ESE 1/2-1 mi Ann Arbor, MI 3998

USHBX0000033816 National Register of Hist. Places

73000959 Ref#: Multiple Property Name: Not Reported County: Washtenaw Restricted: Not Reported

Certification: LISTED IN THE NATIONAL REGISTER

Certification Date: 19730301 Building Type: # of Contrib Bldgs: # of Contrib Sites: 0 # of Contrib Objects: 0

# of Contrib Structs:

Documents: https://npgallery.nps.gov/AssetDetail/NRIS/73000959

E17 **ESE** 1/2-1 mi 4004

**Kempf House** 312 South Division Ann Arbor, MI 48104

MIHM20160000093 **MI Historic Sites** 

Map ID Direction **Distance** Distance (ft.)

**EDR ID Database** 

MHC811973002 HM ID:

Marker ID: L0236 1973 Year Listed: Date Erected: 1988

National Register Date: Not Reported Marker Status: Pending Condition: Good On Site Issues: Addtl Location Info: Not Reported

D18 Michigan Central Railroad Depot **ENE** 

1/2-1 mi 4007

401 Depot St.

USHBX0000033809 National Register of Hist. Places Ann Arbor, MI

75000963 Multiple Property Name: Not Reported County: Washtenaw Restricted: Not Reported

LISTED IN THE NATIONAL REGISTER Certification:

Certification Date: 19750310 Building Type: # of Contrib Bldgs: 3 # of Contrib Sites: 0 0 # of Contrib Objects: # of Contrib Structs:

Documents: https://npgallery.nps.gov/AssetDetail/NRIS/75000963

East 1/2-1 mi 4233

19

St. Thomas the Apostle Church **East Kingsley and North State Streets** Ann Arbor, MI 48104

MIHM20160000290 **MI Historic Sites** 

HM ID: MHC811984001

Marker ID: L1181A Year Listed: 1984 Date Erected: 1985

National Register Date: Not Reported Marker Status: Pending Condition: Good Issues: On Site Not Reported Addtl Location Info:

F20 **ESE**  **Harris Hall** 

1/2-1 mi 4398

617 East Huron St. Ann Arbor, MI

USHBX0000033673 **National Register of Hist. Places** 

Map ID Direction **Distance** 

**EDR ID** Distance (ft.) **Database** 

> 82002885 Ref #: Multiple Property Name: Not Reported County: Washtenaw Restricted: Not Reported

Certification: LISTED IN THE NATIONAL REGISTER

Certification Date: 19820422 Building Type: # of Contrib Bldgs: # of Contrib Sites: 0 # of Contrib Objects: 0 # of Contrib Structs:

Documents: https://npgallery.nps.gov/AssetDetail/NRIS/82002885

21 **ESE** 1/2-1 mi 4457

Michigan Theater Building 521-109 E. Liberty St. Ann Arbor, MI

USHBX0000033808 **National Register of Hist. Places** 

80001917 Ref#: Multiple Property Name: Not Reported Washtenaw County: Restricted: Not Reported

Certification: LISTED IN THE NATIONAL REGISTER

Certification Date: 19801128 Type: Building # of Contrib Bldgs: # of Contrib Sites: 0 # of Contrib Objects: 0

# of Contrib Structs:

https://npgallery.nps.gov/AssetDetail/NRIS/80001917 Documents:

F22 **ESE**  **Unitarian Universalist Church** 

100 N. State St. 1/2-1 mi Ann Arbor, MI 4555

USHBX0000033689 National Register of Hist. Places

78001513 Multiple Property Name: Not Reported County: Washtenaw Restricted: Not Reported

LISTED IN THE NATIONAL REGISTER Certification:

Certification Date: 19781004 Building Type: # of Contrib Bldgs: 2 # of Contrib Sites: 0 # of Contrib Objects: 0 # of Contrib Structs: 0

Map ID Direction Distance Distance (ft.)

EDR ID Database

Documents: https://npgallery.nps.gov/AssetDetail/NRIS/78001513

23 Nick ESE 326--1/2-1 mi Ann 4829

Nickels Arcade 326--330 S. State St. Ann Arbor, MI

USHBX0000033916 National Register of Hist. Places

Ref #: 87001180

Multiple Property Name: Not Reported
County: Washtenaw
Restricted: Not Reported

Certification: LISTED IN THE NATIONAL REGISTER

Certification Date: 19870709 Type: Building

# of Contrib Bldgs: 1
# of Contrib Sites: 0
# of Contrib Objects: 0
# of Contrib Structs: 0

Documents: https://npgallery.nps.gov/AssetDetail/NRIS/87001180

24 ESE 1/2-1 mi 4930 **University Of Michigan Central Campus Historic District** 

University of Michigan campus

Ann Arbor, MI

USHDCNP00003764 National Register of Hist. Places

Ref #: 78001514

Multiple Property Name: Not Reported
County: Washtenaw
Restricted: Not Reported

Certification: LISTED IN THE NATIONAL REGISTER

Certification Date: 19780615
Type: District
# of Contrib Bldgs: 30
# of Contrib Sites: 0
# of Contrib Objects: 0
# of Contrib Structs: 0

Documents: https://npgallery.nps.gov/AssetDetail/NRIS/78001514

25 SE 1/2-1 mi 5177 Newberry Hall 434 S. State St. Ann Arbor, MI

USHBX0000033727 National Register of Hist. Places

Map ID Direction Distance Distance (ft.)

EDR ID Database

Ref #: 72000660

Multiple Property Name: Not Reported
County: Washtenaw
Restricted: Not Reported

Certification: LISTED IN THE NATIONAL REGISTER

Certification Date: 19720324
Type: Building
# of Contrib Bldgs: 1
# of Contrib Sites: 0
# of Contrib Objects: 0
# of Contrib Structs: 0

Documents: https://npgallery.nps.gov/AssetDetail/NRIS/72000660

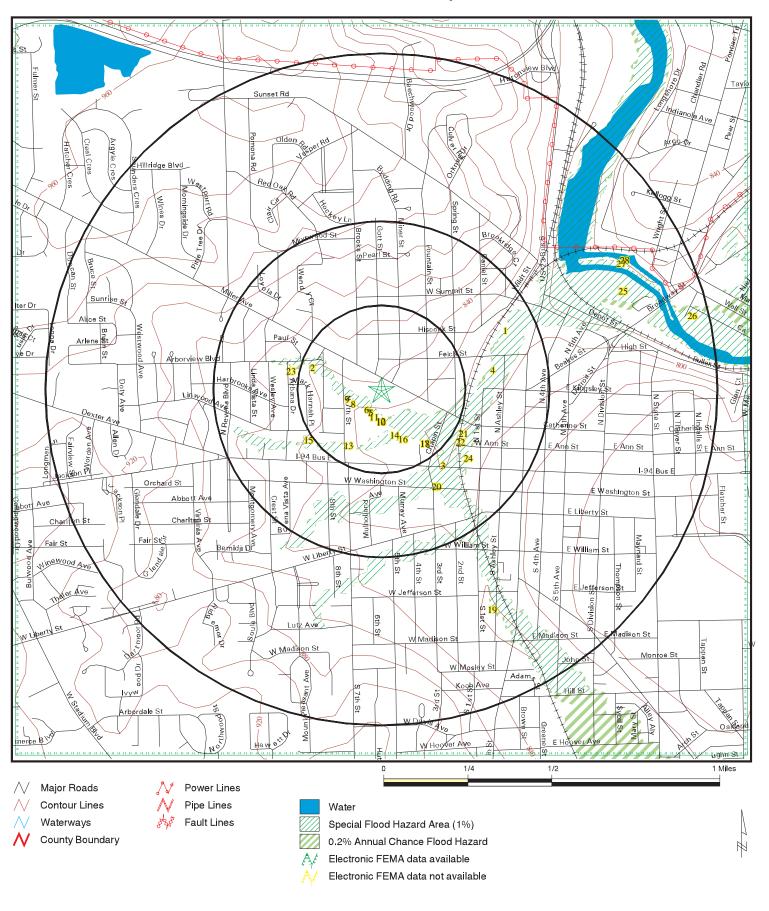
# **UNMAPPABLE HISTORIC SITES**

Due to poor or inadequate address information, the following sites were not mapped:

Status EDR ID Database

No unmapped sites were found in EDR's search of available government records.

# Flood Plain Map



SITE NAME: Miller Manor

ADDRESS: 727 Miller Road

CLIENT: Environmental Resources Group, Inc.
CONTACT: Donald A Klingler

Ann Arbor MI 48103 INQUIRY #: 7279986.10s LAT/LONG: 42.284913 / 83.756697 DATE: March 15, 2023 TC7279986.10s Page 31 of 55

Source: FEMA FIRM Flood Data, FEMA Q3 Flood Data

Flood Panel Number FEMA Source Type

Flood Plain panel at target property:

26161C0242E (FEMA FIRM Flood data)

Additional Flood Plain panel(s) in search area:

26161C0261E (FEMA FIRM Flood data) 26161C0244E (FEMA FIRM Flood data) 26161C0263E (FEMA FIRM Flood data)

Map ID Direction Distance

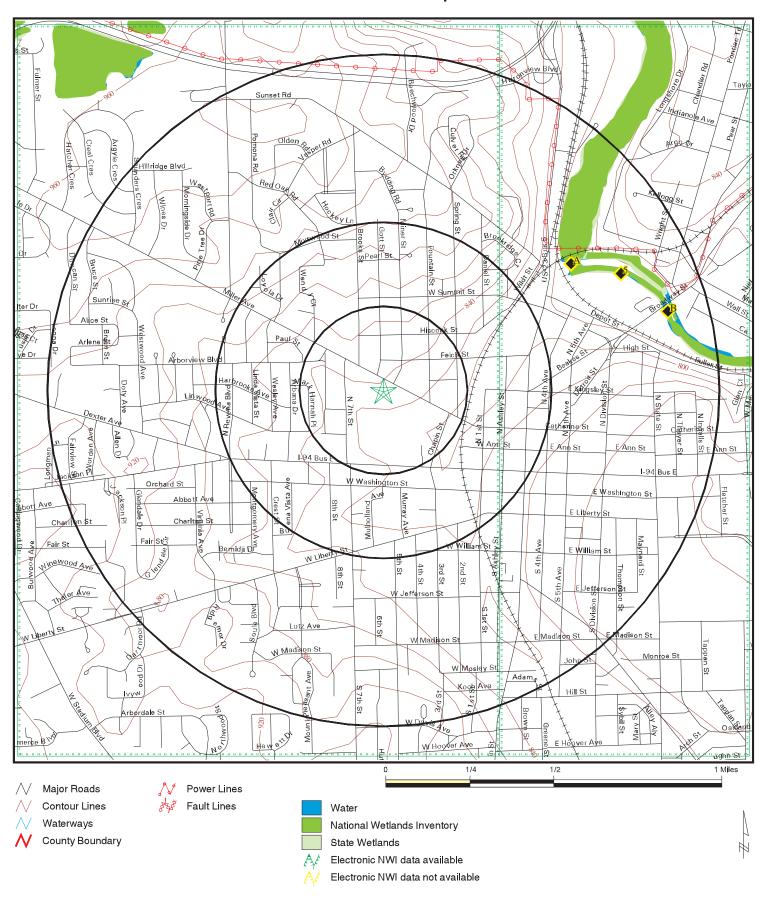
Distance (ft.) Description Database **FLOODPLAIN** Special Flood Hazard Area: Flood Hazard Area: SW 0.2% Annual Chance Flood Hazard 0-1/16 mi Flood Zone: 247 Sub Type: 0.2 PCT ANNUAL CHANCE FLOOD HAZARD 2 **FLOODPLAIN** Special Flood Hazard Area: Yes SW Flood Hazard Area: Special Flood Hazard Area (1%) 0-1/16 mi Flood Zone: ΑE 249 Sub Type: Not Reported **FLOODPLAIN** 3 Special Flood Hazard Area: Yes SW Flood Hazard Area: Special Flood Hazard Area (1%) 0-1/16 mi Flood Zone: ΑE Sub Type: **FLOODWAY** 273 Special Flood Hazard Area: **FLOODPLAIN** SSW Flood Hazard Area: Special Flood Hazard Area (1%) 0-1/16 mi Flood Zone: Sub Type: 315 Not Reported Special Flood Hazard Area: **FLOODPLAIN** SSW Flood Hazard Area: Special Flood Hazard Area (1%) Flood Zone: 1/16-1/8 mi 345 Sub Type: Not Reported

Map ID Direction Distance Distance (ft.)	Descript	ion	Database
6 SW 1/16-1/8 mi 358	Special Flood Hazard Area: Flood Hazard Area: Flood Zone: Sub Type:	Yes Special Flood Hazard Area (1%) AE Not Reported	FLOODPLAIN
7 SSW 1/16-1/8 mi 366	Special Flood Hazard Area: Flood Hazard Area: Flood Zone: Sub Type:	No 0.2% Annual Chance Flood Hazard X 0.2 PCT ANNUAL CHANCE FLOOD HAZA	FLOODPLAIN RD
8 SW 1/16-1/8 mi 425	Special Flood Hazard Area: Flood Hazard Area: Flood Zone: Sub Type:	No 0.2% Annual Chance Flood Hazard X 0.2 PCT ANNUAL CHANCE FLOOD HAZA	FLOODPLAIN RD
9 SW 1/16-1/8 mi 426	Special Flood Hazard Area: Flood Hazard Area: Flood Zone: Sub Type:	Yes Special Flood Hazard Area (1%) AE Not Reported	FLOODPLAIN
10 SSW 1/16-1/8 mi 430	Special Flood Hazard Area: Flood Hazard Area: Flood Zone: Sub Type:	No 0.2% Annual Chance Flood Hazard X 0.2 PCT ANNUAL CHANCE FLOOD HAZA	FLOODPLAIN RD
11 SSW 1/16-1/8 mi 429	Special Flood Hazard Area: Flood Hazard Area: Flood Zone: Sub Type:	Yes Special Flood Hazard Area (1%) AE Not Reported	FLOODPLAIN
12 South 1/16-1/8 mi 447	Special Flood Hazard Area: Flood Hazard Area: Flood Zone: Sub Type:	Yes Special Flood Hazard Area (1%) AE Not Reported	FLOODPLAIN
13 South 1/16-1/8 mi 536	Special Flood Hazard Area: Flood Hazard Area: Flood Zone: Sub Type:	No 0.2% Annual Chance Flood Hazard X 0.2 PCT ANNUAL CHANCE FLOOD HAZA	FLOODPLAIN RD

Map ID Direction Distance Distance (ft.)	Descript	tion	Database
14	Special Flood Hazard Area:	Yes	FLOODPLAIN
South	Flood Hazard Area:	Special Flood Hazard Area (1%)	
1/16-1/8 mi	Flood Zone:	AE	
541	Sub Type:	Not Reported	
15	Special Flood Hazard Area:	Yes	FLOODPLAIN
South	Flood Hazard Area:	Special Flood Hazard Area (1%)	
1/16-1/8 mi	Flood Zone:	AE	
657	Sub Type:	Not Reported	
16	Special Flood Hazard Area:	Yes	FLOODPLAIN
South	Flood Hazard Area:	Special Flood Hazard Area (1%)	
1/8-1/4 mi	Flood Zone:	AE	
798	Sub Type:	Not Reported	
17	Special Flood Hazard Area:	Yes	FLOODPLAIN
SE	Flood Hazard Area:	Special Flood Hazard Area (1%)	
1/8-1/4 mi	Flood Zone:	AE	
1072	Sub Type:	Not Reported	
18	Special Flood Hazard Area:	Yes	FLOODPLAIN
SE	Flood Hazard Area:	Special Flood Hazard Area (1%)	
1/8-1/4 mi	Flood Zone:	AE	
1075	Sub Type:	Not Reported	
19 SE 1/8-1/4 mi 1080	Special Flood Hazard Area: Flood Hazard Area: Flood Zone: Sub Type:	No 0.2% Annual Chance Flood Hazard X 0.2 PCT ANNUAL CHANCE FLOOD HAZA	FLOODPLAIN ARD
20	Special Flood Hazard Area:	Yes	FLOODPLAIN
SE	Flood Hazard Area:	Special Flood Hazard Area (1%)	
1/8-1/4 mi	Flood Zone:	AE	
1083	Sub Type:	Not Reported	
21	Special Flood Hazard Area:	Yes	FLOODPLAIN
ESE	Flood Hazard Area:	Special Flood Hazard Area (1%)	
1/4-1/2 mi	Flood Zone:	AE	
1339	Sub Type:	Not Reported	

Map ID Direction Distance Distance (ft.)	Descript	tion	Database
22 ESE 1/4-1/2 mi 1339	Special Flood Hazard Area: Flood Hazard Area: Flood Zone: Sub Type:	No 0.2% Annual Chance Flood Hazard X 0.2 PCT ANNUAL CHANCE FLOOD HA	FLOODPLAIN ZARD
23	Special Flood Hazard Area:	Yes	FLOODPLAIN
WNW	Flood Hazard Area:	Special Flood Hazard Area (1%)	
1/4-1/2 mi	Flood Zone:	AE	
1433	Sub Type:	Not Reported	
24 ESE 1/4-1/2 mi 1584	Special Flood Hazard Area: Flood Hazard Area: Flood Zone: Sub Type:	No 0.2% Annual Chance Flood Hazard X 0.2 PCT ANNUAL CHANCE FLOOD HA	FLOODPLAIN ZARD
25	Special Flood Hazard Area:	Yes	FLOODPLAIN
ENE	Flood Hazard Area:	Special Flood Hazard Area (1%)	
1/2-1 mi	Flood Zone:	AE	
3430	Sub Type:	FLOODWAY	
26	Special Flood Hazard Area:	Yes	FLOODPLAIN
ENE	Flood Hazard Area:	Special Flood Hazard Area (1%)	
1/2-1 mi	Flood Zone:	AE	
3701	Sub Type:	Not Reported	
27 ENE 1/2-1 mi 3701	Special Flood Hazard Area: Flood Hazard Area: Flood Zone: Sub Type:	No 0.2% Annual Chance Flood Hazard X 0.2 PCT ANNUAL CHANCE FLOOD HA	FLOODPLAIN ZARD
28	Special Flood Hazard Area:	Yes	FLOODPLAIN
ENE	Flood Hazard Area:	Special Flood Hazard Area (1%)	
1/2-1 mi	Flood Zone:	AE	
3787	Sub Type:	Not Reported	

# **Wetlands Map**



SITE NAME: Miller Manor

ADDRESS: 727 Miller Road

CLIENT: Environmental Resources Group, Inc.
CONTACT: Donald A Klingler

Ann Arbor MI 48103 INQUIRY #: 7279986.10s LAT/LONG: 42.284913 / 83.756697 DATE: March 15, 2023 TC7279986.10s Page 36 of 55

# **WETLANDS MAP FINDINGS**

Source: Fish and Wildlife Service NWI data

NWI hardcopy map at target property: Ann Arbor West Additional NWI hardcopy map(s) in search area: Ann Arbor East

Map ID Direction Distance Distance (ft.)

Distance Distance (ft	.) Code and Description*	Database
A1 ENE 1/2-1 mi 3454	R2UBH [R] Riverine [2] Lower Perennial [UB] Unconsolidated Bottom [H] Permanently Flooded Lat/Lon: 42.289845 / -83.745804	NWI
A2 NE 1/2-1 mi 3488	L1UBHh [L] Lacustrine [1] Limnetic [UB] Unconsolidated Bottom [H] Permanently Flooded [h] Diked/Impounded Lat/Lon: 42.290497 / -83.746231	NWI
A3 NF	MI State Wetlands	STATE WETLANDS
1/2-1 mi 3502	Lat/Lon: 42.290524 / -83.746193	
A4 ENE 1/2-1 mi 3797	PUBH [P] Palustrine [UB] Unconsolidated Bottom [H] Permanently Flooded Lat/Lon: 42.290627 / -83.744965	NWI
5 5	MI State Wetlands	STATE WETLANDS
ENE 1/2-1 mi 4161	Lat/Lon: 42.289951 / -83.742905	
B6 ENE 1/2-1 mi 4587	R2UBH [R] Riverine [2] Lower Perennial [UB] Unconsolidated Bottom [H] Permanently Flooded Lat/Lon: 42.288467 / -83.740440	NWI
B7 ENE 1/2-1 mi 4695	PUBG [P] Palustrine [UB] Unconsolidated Bottom [G] Intermittently Exposed Lat/Lon: 42.288177 / -83.739914	NWI

<sup>\*</sup>See Wetland Classification System for additional information.

## WETLANDS CLASSIFICATION SYSTEM

National Wetland Inventory Maps are produced by the U.S. Fish and Wildlife Service, a sub-department of the U.S. Department of the Interior. In 1974, the U.S. Fish and Wildlife Service developed a criteria for wetland classification with four long range objectives:

- · to describe ecological units that have certain homogeneous natural attributes,
- · to arrange these units in a system that will aid decisions about resource management,
- · to furnish units for inventory and mapping, and
- · to provide uniformity in concepts and terminology throughout the U.S.

High altitude infrared photographs, soil maps, topographic maps and site visits are the methods used to gather data for the productions of these maps. In the infrared photos, wetlands appear as different colors and these wetlands are then classified by type. Using a hierarchical classification, the maps identify wetland and deepwater habitats according to:

- system
- subsystem
- · class
- subclass
- modifiers

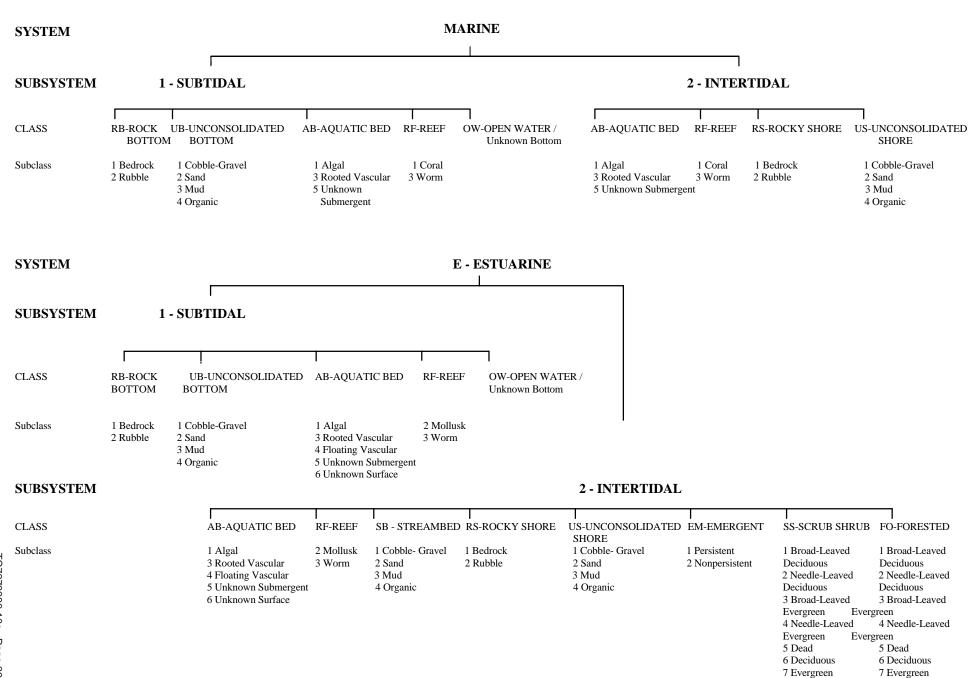
(as defined by Cowardin, et al. U.S. Fish and Wildlife Service FWS/OBS 79/31. 1979.)

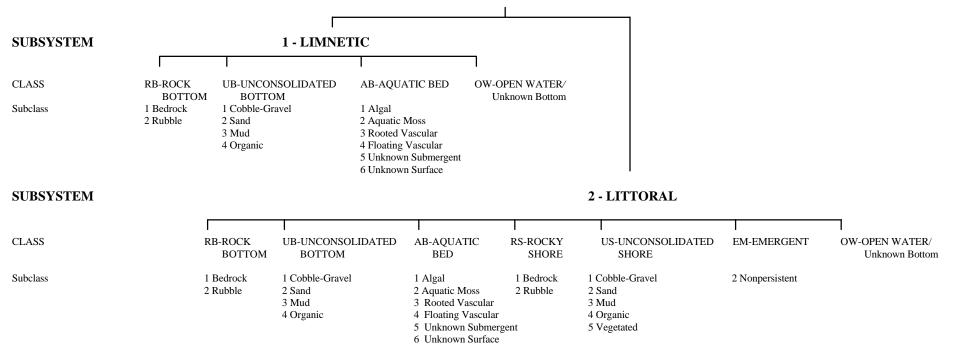
The classification system consists of five systems:

- 1. marine
- 2. estuarine
- 3. riverine
- 4. lacustrine
- 5. palustrine

The marine system consists of deep water tidal habitats and adjacent tidal wetlands. The riverine system consists of all wetlands contained within a channel. The lacustrine systems includes all nontidal wetlands related to swamps, bogs & marshes. The estuarine system consists of deepwater tidal habitats and where ocean water is diluted by fresh water. The palustrine system includes nontidal wetlands dominated by trees and shrubs and where salinity is below .5% in tidal areas. All of these systems are divided in subsystems and then further divided into class.

National Wetland Inventory Maps are produced by transferring gathered data on a standard 7.5 minute U.S.G.S. topographic map. Approximately 52 square miles are covered on a National Wetland Inventory map at a scale of 1:24,000. Electronic data is compiled by digitizing these National Wetland Inventory Maps.



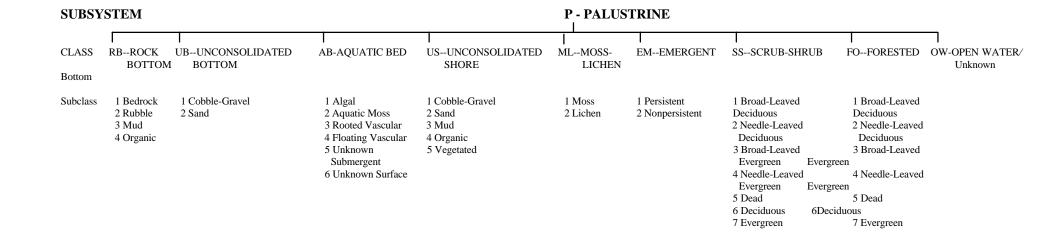


L - LACUSTRINE

**SYSTEM** 

<sup>\*</sup> STREAMBED is limited to TIDAL and INTERMITTENT SUBSYSTEMS, and comprises the only CLASS in the INTERMITTENT SUBSYSTEM.

<sup>\*\*</sup>EMERGENT is limited to TIDAL and LOWER PERENNIAL SUBSYSTEMS.

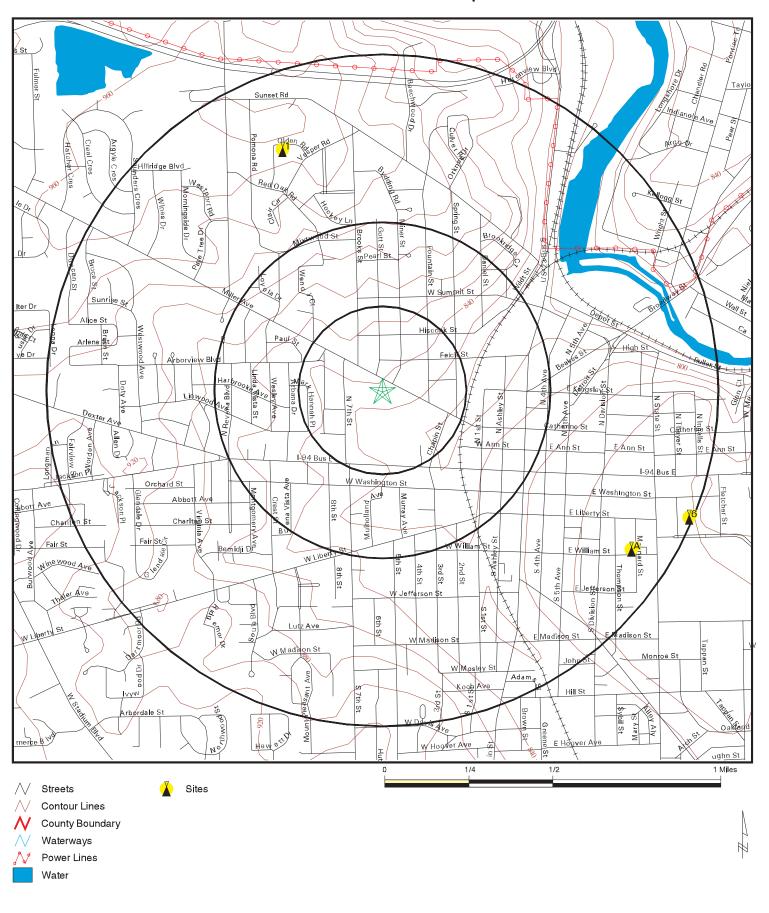


#### **MODIFIERS**

In order to more adequately describe wetland and deepwater habitats one or more of the water regime, water chemistry, soil, or special modifiers may be applied at the class or lower level in the hierarchy. The farmed modifier may also be applied to the ecological system.

WATER REGIME			WATER CHEMISTRY			SOIL	SPECIAL MODIFIERS	
Non-Tidal  A Temporarily Flooded B Saturated C Seasonally Flooded D Seasonally Flooded/ Well Drained E Seasonally Flooded/		AlinityInlandSalinitypHMo  K Artificially Flooded L Subtidal M Irregularly Exposed N Regularly Flooded P Irregularly Flooded		1 Hyperhaline 2 Euhaline 3 Mixohaline (Brackish) 4 Polyhaline 5 Mesohaline 6 Oligohaline	7 Hypersaline 8 Eusaline	all Fresh Water  a Acid t Circumneutral i Alkaline	g Organic n Mineral	
Saturated F Semipermanently Flooded G Intermittently Exposed	Seasonal Z Intermittently Exposed/Permanent U Unknown		gimes are only used in ed, freshwater systems.	0 Fresh				x Excavated

# **FCC & FAA Sites Map**



SITE NAME: Miller Manor ADDRESS: 727 Miller Road

Ann Arbor MI 48103 LAT/LONG: 42.284913 / 83.756697 CLIENT: Environmental Resources Group, Inc.

CONTACT: Donald A Klingler

INQUIRY #: 7279986.10s DATE: March 15, 2023

TC7279986.10s Page 42 of 55

# FCC & FAA SITES MAP FINDINGS TOWERS

Map ID Direction Distance

Distance (ft.)

EDR ID Database

1 NNW ANT130000000311 ANTREG

1/2-1 mi 4099

Registration #: 1000396 File #: A0722804 Issue Date: 4/4/2011

Entity: ANN ARBOR, CITY OF

Height: 57

Address: 919 SUNSET
FAA Study: Not Reported
FAA Circular: Not Reported
License ID: L00032534
Contact Name: CHUCK FOJTIK

Contact Address: 4251 STONE SCHOOL RD

Contact City: ANN ARBOR

Contact State: MI Contact Zip: 48108

ASR Search: http://wireless2.fcc.gov/UlsApp/AsrSearch/asrRegistrationSearch.jsp

This record is for a license, and it may or may not indicate a site which has been built.

A2 ANT130000099128 ESE ANTREG

1/2-1 mi 4617

Registration #: 1256888 File #: A0535966 Issue Date: 1/25/2007

Entity: TELETECH, INC.

Height: 79.2

Address: 555 E WILLIAM ST FAA Study: 2006-AGL-7794-OE FAA Circular: Not Reported License ID: L00018283

Contact Name: MARK W DOBRONSKI

Contact Address: Not Reported Contact City: WESTLAND

Contact State: MI

Contact Zip: 481850567

ASR Search: http://wireless2.fcc.gov/UlsApp/AsrSearch/asrRegistrationSearch.jsp

This record is for a license, and it may or may not indicate a site which has been built.

# FCC & FAA SITES MAP FINDINGS TOWERS

Map ID Direction Distance

Distance (ft.)

EDR ID Database

A3 ESE ANT130000001444 ANTREG

1/2-1 mi 4644

Registration #: 1002150 File #: A0717228 Issue Date: 3/8/2011

Entity: Cumulus Broadcasting LLC

Height: 74

Address: 555 E WILLIAMS ST FAA Study: 93-AGL-2209-OE FAA Circular: Not Reported License ID: L00200377 Contact Name: Not Reported

Contact Address: 3280 Peachtree Road, NW

Contact City: Atlanta
Contact State: GA
Contact Zip: 303054601

ASR Search: http://wireless2.fcc.gov/UlsApp/AsrSearch/asrRegistrationSearch.jsp

This record is for a license, and it may or may not indicate a site which has been built.

A4 ESE DOF161200148895 FAA DOF

1/2-1 mi 4645

Obstacle #: 26-000798
Obstacle Type: BLDG-TWR

Quantity:

Ft Above Ground: 313 Ft Above Sea Level: 1187 Verification Status: Verified Lighting: Red Horizontal Accuracy: +/- 500 ft Vertical Accuracy: +/- 50 ft Markings: None Action: Change Action Date: 2007168

# **FCC & FAA SITES MAP FINDINGS TOWERS**

Map ID Direction Distance Distance (ft.)

**EDR ID Database** 

A5 **ESE** 1/2-1 mi 4652

FMT130000016919 FM\_ANTENNA

Call Sign: **WQKL** Frequency: 107.1 MHz Service: FΜ Class: Α

Status: LIC BLH -19911119KA 47117 File #:

Facility ID:

**CUMULUS LICENSING LLC** Licensee:

This record is for a license, and it may or may not indicate a site which has been built.

6 **ESE** 

1/2-1 mi 5216

Obstacle #: 26-000905 Obstacle Type: **BLDG** Quantity: 1 Ft Above Ground: 212 Ft Above Sea Level: 1092 Verified Verification Status: Lighting: None Horizontal Accuracy: +/- 20 ft +/- 50 ft Vertical Accuracy: Markings: None Action: Change Action Date: 2014138

DOF161200148901 FAA DOF

# FCC & FAA SITES MAP FINDINGS AIRPORTS

EDR ID Database

No Sites Reported.

# FCC & FAA SITES MAP FINDINGS POWERLINES

EDR ID Database

130464 POWERLINES

Voltage: 0

Range: Not Reported

Hi voltage: 0

Volt cat: 0-69 kV

Type: Alternating current

Status: Active Corridor: Single line

Owner: ITC Holdings Corp.

Owner id: ITCH

Num owners: Single Owner

Operator: Michigan Electric Transmission Company

Operator id: METC
Last owner: Not Reported
Last own id: Not Reported
Last oper: Not Reported
Last oper: Not Reported
Last oper id: Not Reported

Mileage: 2.391035979999998

115045 POWERLINES

Voltage: 0

Range: Not Reported

Hi voltage: 0 Volt cat: 0-69 kV

Type: Alternating current

Status: Active Corridor: Single line

Owner: ITC Holdings Corp.

Owner id: ITCH

Num owners: Single Owner

Operator: Michigan Electric Transmission Company

Operator id: METC
Last owner: Not Reported
Last own id: Not Reported

Last own id:

Not Reported

Not Reported

Not Reported

Not Reported

Not Reported

Mileage: 4.8604733800000002

Various Federal laws and executive orders address specific environmental concerns. NEPA requires the responsible offices to integrate to the greatest practical extent the applicable procedures required by these laws and executive orders. EDR provides key contacts at agencies charged with implementing these laws and executive orders to supplement the information contained in this report.

# NATURAL AREAS Wilderness Areas

Government Records Searched in This Report

FED\_LAND: Federal Lands

Source: USGS

Telephone: 703-648-5094

Federal data from Bureau of Land Management, National Park Service, Forest Service, and Fish and Wildlife

Service.

- National Parks

- Forests
- Monuments
- Wildlife Sanctuaries, Preserves, Refuges
- Federal Wilderness Areas.

Date of Government Version: 12/31/2005

US NWP: National Wilderness Preservation System

This map layer consists of National Wilderness Preservation System areas of 320 acres or more, in the United States, Puerto Rico, and the U.S. Virgin Islands. Some established wilderness areas which are larger than 320 acres are not included in this map layer because their boundaries were not available from the owning or administering agency.

Source: U.S. Geological Survey. Telephone: 888-275-8747

#### Federal Contacts for Additional Information

USDA Forest Service, Eastern 310 West Wisconsin Avenue Milwaukee WI 53203 414-297-3693

BLM - Eastern States Office 7450 Boston Blvd. Springfield VA 22153 703-440-1713

Fish & Wildlife Service, Fish & Wildlife Region 3 BHW Federal Building One Federal Drive Fort Snelling MN 55111-4056 612-713-5230

#### Wildlife Preserves, Sanctuaries and Refuges

Government Records Searched in This Report

FED\_LAND: Federal Lands

Source: USGS

Telephone: 703-648-5094

Federal data from Bureau of Land Management, National Park Service, Forest Service, and Fish and Wildlife

Service.

- National Parks
- Forests
- Monuments
- Wildlife Sanctuaries, Preserves, Refuges
- Federal Wilderness Areas.

Date of Government Version: 12/31/2005

MI Park Facilities: Facilities Database

Dept. of Natural Resources facilities for the state of Michigan. Facilities include: linear state parks, state parks,

state game areas, wildlife research areas, state forest, and state fish hatcheries.

Source: Department of Natural Resources.

Telephone: 517-373-2534

MI GAP Upper Land Stewardship: MI GAP Upper Land Stewardship

State, federal, and trust (The Nature Conservancy) land boundaries for Upper Peninsula

Source: Department of Natural Resources.

Telephone: 517-241-9045

MI GAP Lower Land Stewardship: MI GAP Lower Land Stewardship

State, federal, and trust (The Nature Conservancy) land boundaries for Lower Peninsula

Source: Department of Natural Resources.

Telephone: 517-241-9045

MI Wildlife Management Areas: MI Wildlife Management Areas

This data was developed to identify management units administered by MDNR Wildlife Bureau

Source: Department of Natural Resources.

Telephone: 517-241-2254

US ACEC: Areas of Critical Environmental Concern Designated Polygons

The designated ACECs are "areas within the public lands where special management attention is required to protect and prevent irreparable damage to important historic, cultural, or scenic values, fish and wildlife resources or other natural systems of processes, or to protect life and safety from natural hazards

Source: Bureau of Land Management.

Telephone: 202-912-7352

US Critical Water Habitat: US Critical Water Habitat

When a species is proposed for listing as endangered or threatened under the Endangered Species Act, the U.S. Fish and Wildlife Service must consider whether there are areas of habitat believed to be essential the species conservation. Those areas may be proposed for designation as critical habitat. Critical habitat is a term defined and used in the Act.

Source: US Fish & Wildlife Services.

Telephone: 970-226-9468

US Proclamation Boundaries: US Proclamation Boundaries

Approved, Proclamation or Extent Boundary

Source: USGS.

Telephone: 208-301-8288

US Scenic River: National Wild and Scenic River System

National Wild and Scenic Rivers System

Source: USGS National Atlas and the Interagency Wild and Scenic River Coordinating Council.

Telephone: 509-546-8333

US NCED: National Conservation Easement Database

NCED shows a comprehensive picture of privately owned conservation easement lands in the U.S. The NCED will allow better strategic planning for conservation and development by merging data on land protection with biodiversity and resources, improving ecological and economic plans and investments.

Source: U.S Endowment for Forestry and Communities.

Telephone: 202-621-1647

US Critical Land Habitat: US Critical Land Habitat

When a species is proposed for listing as endangered or threatened under the Endangered Species Act, the U.S. Fish and Wildlife Service must consider whether there are areas of habitat believed to be essential the species conservation. Those areas may be proposed for designation as critical habitat. Critical habitat is a term defined and used in the Act. Source: US Fish & Wildlife Services.

Telephone: 970-226-9468

Federal Contacts for Additional Information

Fish & Wildlife Service, Fish & Wildlife Region 3 BHW Federal Building One Federal Drive Fort Snelling MN 55111-4056 612-713-5230

State Contacts for Additional Information

Dept. of Natural Resources 517-373-1280

#### Wild and scenic rivers

Government Records Searched in This Report

FED\_LAND: Federal Lands

Source: USGS

Telephone: 703-648-5094

Federal data from Bureau of Land Management, National Park Service, Forest Service, and Fish and Wildlife

Service.

- National Parks

- Forests
- Monuments
- Wildlife Sanctuaries, Preserves, Refuges
- Federal Wilderness Areas.

Date of Government Version: 12/31/2005

Federal Contacts for Additional Information

Fish & Wildlife Service, Fish & Wildlife Region 3 BHW Federal Building One Federal Drive Fort Snelling MN 55111-4056 612-713-5230

#### **Endangered Species**

#### Government Records Searched in This Report

MI Endangered Species by County: County Element Data

The lists include all elements (species and natural communities) for which locations have been recorded in the MNFI database for each county.

Source: Michigan Natural Features Inventory.

Telephone: 517-284-6200

Federal Endangered Species by County: Threatened and Endangered Species Listing

Endangered, Threatened, Emergency Listing (Endangered), Emergency Listing (Threatened), Experimental Population (Essential), Experimental Population (Non-Essential), Similarity of Appearance (Endangered), Similarity of Appearance (Threatened).

Source: US Fish and Wildlife Services.

Telephone: 800-344-9453

Federal Contacts for Additional Information

Fish & Wildlife Service, Fish & Wildlife Region 3 BHW Federal Building One Federal Drive Fort Snelling MN 55111-4056 612-713-5230

State Contacts for Additional Information

Natural Features Inventory 517-373-1552

# LANDMARKS, HISTORICAL, AND ARCHEOLOGICAL SITES Historic Places

Government Records Searched in This Report

National Register of Historic Places:

The National Register of Historic Places is the official federal list of districts, sites, buildings, structures, and objects significant in American history, architecture, archeology, engineering, and culture. These contribute to an understanding of the historical and cultural foundations of the nation. The National Register includes:

- All prehistoric and historic units of the National Park System;

- National Historic Landmarks, which are properties recognized by the Secretary of the Interior as possessing national significance; and

- Properties significant in American, state, or local prehistory and history that have been nominated by State Historic Preservation Officers, federal agencies, and others, and have been approved for listing by the National Park Service.

Date of Government Version: 07/19/2015

MI Historic Sites: National Historic Landmarks National and State Register Listings

Listing of historic sites included on the National and State Register. Source: State Historic Preservation Office. Michigan Historical Center

Telephone: 517-373-1630

Potomac Heritage National Scenic Trail: Potomac Heritage National Scenic Trail

Source: Potomac Heritage NST Office.

Telephone: 304-535-4014

Natchez Trace National Scenic Trail: Natchez Trace National Scenic Trail

Source: Natchez Trace Parkway.

Telephone: 800-305-7417

Indian Reservations: Indian Reservations

This map layer portrays Indian administered lands of the United States that have any area equal to

or greater than 640 acres.

Source: USGS.

Telephone: 202-208-3710

US Trails: US Trails

This dataset contains a baseline inventory and condition assessment of all non-motorized trails on U.S. Fish and Wildlife Service lands as part of the National Trails Inventory Program conducted by the US Dept.

of Transportation, Federal Highway Administration, Federal Lands Highway Division.

Source: U.S. Fish and Wildlife. Telephone: 703-358-2205

Federal Contacts for Additional Information

Park Service; Advisory Council on Historic Preservation

1849 C Street NW Washington, DC 20240 Phone: (202) 208-6843

State Contacts for Additional Information

State Historic Preservation Office

517-373-1630

#### **Indian Religious Sites**

Government Records Searched in This Report

Indian Reservations:

This map layer portrays Indian administrated lands of the United States that have any area

equal to or greater than 640 acres.

Source: USGS Phone: 888-275-8747

Date of Government Version: 12/31/2005

Federal Contacts for Additional Information

Department of the Interior- Bureau of Indian Affairs
Office of Bublic Affairs

Office of Public Affairs 1849 C Street, NW

Washington, DC 20240-0001

Office: 202-208-3711 Fax: 202-501-1516

National Association of Tribal Historic Preservation Officers

1411 K Street NW, Suite 700 Washington, DC 20005 Phone: 202-628-8476 Fax: 202-628-2241

State Contacts for Additional Information

A listing of local Tribal Leaders and Bureau of Indian Affairs Representatives can be found at:

http://www.doi.gov/bia/areas/agency.html

Minneapolis Area Office, Bureau of Indian Affairs 331 S. Second Avenue Minneapolis MN 55401 612-373-1000

#### **Scenic Trails**

State Contacts for Additional Information North County Trail Association 49 Monroe Center Suite 200B Grand Rapids, Michigan 49503 616-454-5506

#### FLOOD PLAIN, WETLANDS AND COASTAL ZONE

#### Flood Plain Management

Government Records Searched in This Report

Flood Zone Data: This data was obtained from the Federal Emergency Management Agency (FEMA). It depicts Special Flood Hazard Areas (1%) and 0.2% Annual Chance of Flood Hazard as defined by FEMA. It includes the National Flood Hazard Layer (NFHL) which incorporates Flood Insurance Rate Map (FIRM) data and Q3 data from FEMA in areas not covered by NFHL.

Source: FEMA Phone: 877-336-2627

Date of Government Version: 2015, 2003

Federal Contacts for Additional Information Federal Emergency Management Agency 877-3362-627

State Contacts for Additional Information

Dept. of State Police, Emergency Management Div. 517-333-5041

#### **Wetlands Protection**

Government Records Searched in This Report

NWI: National Wetlands Inventory. This data, available in select counties across the country, was obtained by EDR in 2002, 2005, 2010, and 2015 from the U.S. Fish and Wildlife Service.

Source: U.S. Fish and Wildlife Service. Phone: 608-238-9333

Date of Government Version: 05/28/2015

State Wetlands Data: Wetlands Inventory Source: Department of Natural Resources

Telephone: 517-241-2254

Federal Contacts for Additional Information Fish & Wildlife Service 813-570-5412

State Contacts for Additional Information
Dept. of Natural Resources
517-373-1280

#### **Coastal Zone Management**

Government Records Searched in This Report

CAMA Management Areas Dept. of Env., Health & Natural Resources 919-733-2293

#### Federal Contacts for Additional Information

Office of Ocean and Coastal Resource Management N/ORM, SSMC4 1305 East-West Highway Silver Spring, Maryland 20910 301-713-3102

#### State Contacts for Additional Information

Land & Water Management Division 517-373-1950

#### **FCC & FAA SITES MAP**

For NEPA actions that come under the authority of the FCC, the FCC requires evaluation of Antenna towers and/or supporting structures that are to be equipped with high intensity white lights which are to be located in residential neighborhoods, as defined by the applicable zoning law.

#### Government Records Searched in This Report

#### Cellular

Federal Communications Commission 445 12th Street, SW Washington, DC 20554 888-225-5322

#### **Antenna Structure Registration**

Federal Communications Commission 445 12th Street, SW Washington, DC 20554 888-225-5322

#### **AM Antenna**

Federal Communications Commission 445 12th Street, SW Washington, DC 20554 888-225-5322

#### **FM Antenna**

Federal Communications Commission 445 12th Street, SW Washington, DC 20554 888-225-5322

#### **FAA Digital Obstacle File**

Federal Aviation Administration (FAA) 1305 East-West Highway, Station 5631 Silver Sprinng, MD 20910-3281 Telephone: 301-713-2817

Describes known obstacles of interest to aviation users in the US. Used by the Federal Aviation Administration (FAA) and the National Oceanic and Atmospheric Administration to manage the National Airspace System.

#### **Airport Landing Facilities**

Federal Aviation Administration Telephone (800) 457-6656 Private and public use landing facilities.

#### **Electric Power Transmission Line Data**

PennWell Corporation

This map includes information copyrighted by PennWell Corporation. This information is provided on a best effort basis and PennWell Corporation does not guarantee its accuracy nor warrant its fitness for any particular purpose. Such information has been reprinted with the permission of PennWell.

#### **Excessive Radio Frequency Emission**

For NEPA actions that come under the authority of the FCC, Commission actions granting construction permits, licenses to transmit or renewals thereof, equipment authorizations or modifications in existing facilities, require the determination of whether the particular facility, operation or transmitter would cause human exposure to levels of radio frequency in excess of certain limits.

#### Federal Contacts for Additional Information

Office of Engineering and Technology Federal Communications Commission 445 12th Street SW Washington, DC 20554 Phone: 202-418-2470

#### **OTHER CONTACT SOURCES**

Southeast Michigan Council of Governments 660 Plaza Drive, Suite 1900 Detroit MI 48226 313-961-4266

#### STREET AND ADDRESS INFORMATION

(c) 2015 TomTom North America, Inc. All rights reserved. This material is proprietary and the subject of copyright protection and other intellectual property rights owned by or licensed to TomTom North America, Inc. The use of this material is subject to the terms of a license agreement. You will be held liable for any unauthorized copying or disclosure of this material.